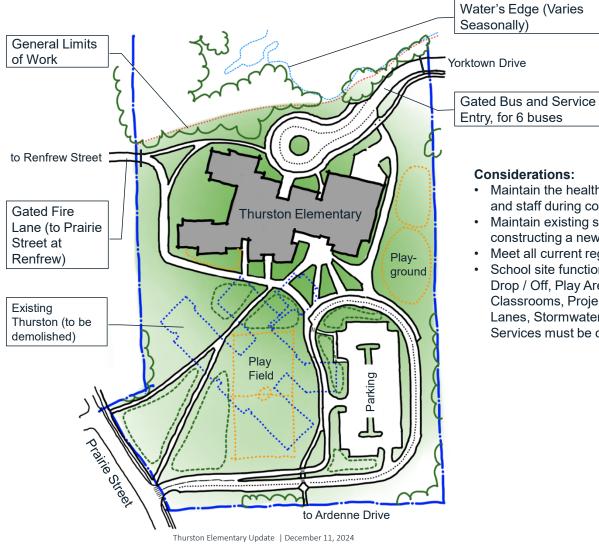
Thurston Site Plan Adjustments

Thurston Site Plan, 07.23.24



- Maintain the health and safety of all students and staff during construction.
- Maintain existing school operations while constructing a new facility.
- Meet all current regulatory requirements.
- School site functions, including Pick-Up / Drop / Off, Play Areas, Garden, Outdoor Classrooms, Project Terraces, Parking, Fire Lanes, Stormwater, and Utilities and Services must be optimized.

Invitees included representatives of the Thurston Nature Center Committee, Orchard Hills Athletic Club, and the Orchard Hills / Maplewood Homeowners Associations

ANN ARBOR PUBLIC SCHOOLS LEAD. CARE. INSPIRE.

2

Thurston Site Plan, 09.03.24 (Tree **Impacts**)

Street

Invitees included representatives of the **Thurston Nature Center** Committee, Orchard Hills Athletic Club, and the Orchard Hills / Maplewood Homeowners Associations

ANN ARBOR PUBLIC SCHOOLS 🗾 LEAD. CARE. INSPIRE



Yorktown Drive

Impacts:

- Smaller trees can be transplanted Winter / Spring of 2025 and between 76 and 81 other trees north of the new building will be felled / harvested.
- Many other trees on campus, south of the new building, will also be felled / harvested, including those which are less than 6" dbh (not shown to the left).
- · Impacts 0.02 acre Wetland Buffer at new entrance from Yorktown Drive.

Thurston – Conceptual Site Plan, 09.03.24 to Ren Alt. 1

to Renfrew Street



Yorktown Drive

Considerations:

• Compresses the Bus Entrance Plaza.

Impacts:

- Between 9 and 12 trees north of the new building will remain unaffected, as compared to original conceptual plan.
- All else remains the same.



Thurston – Conceptual Site Plan, 09.03.24 to Ren Alt. 2

to Renfrew Street



Yorktown Drive

Considerations:

• Requires acquisition of neighboring residence on Yorktown Drive.

Impacts:

- Between 9 and 11 trees north of the new building will remain unaffected, as compared to original conceptual plan.
- Note: Alternates 1 and 2 could be combined, resulting in between 18 and 23 trees north of the new building remaining unaffected, as compared to original conceptual plan.
- All else remains the same.



Thurston Elementary Update | December 11, 2024

5

Thurston – Conceptual Site Plan, 09.03.24 to Ref Alt. 3

to Renfrew Street



Yorktown Drive

Considerations:

- Moves Bus Entrance south of the new building, requiring temporary bus access for a year, and placing access to the school for bus riders at a greater distance than in the original conceptual plan.
- Moves Service Drive access to the Parent Drop-Off Loop, increasing vehicle traffic near Play Areas.
- Creates a Fire Lane to the north of the new building, which will double as a Community Space.

Impacts:

- Between 50 and 55 trees north of the building remain unaffected, as compared to July, 2024 conceptual plan.
- Eliminates the 0.02 acre Wetland Buffer impact



Thurston Elementary Update | December 11, 2024

6

Thurston Site Plan, 09.03.24, 09.26.24, and 10.15.24

09.03.24 Invitees included representatives of the **Thurston Nature Center** Committee, Orchard Hills Athletic Club, and the Orchard Hills / Maplewood Homeowners Associations.

09.26.24 Invitees included anyone living within 0.5 mile of the school.

10.15.24 was a presentation to the Thurston PTO at their request. ANN ARBOR PUBLIC SCHOOLS 📈 🏹



Water's Edge (Varies Seasonally)

Yorktown Drive

Building:

- Present Enrollment: 525
- Max Enrollment in the Past Decade: 526
- Projected Growth: fewer than 20 Students
- Target Design Enrollment: 552, plus 2 pK
- Target Max Enrollment: 624, plus 2 pK
- Number of Stories: 2

Site:

- · On-Site Queuing Length: Sized to avoid regular back-ups on adjoining streets.
- Parking Capacity: Staff plus Visitors
- Setback from Adjacent Residences: ~80' in one location, exceeding 100' elsewhere.

Timeline:

- Construction Start: Spring, 2025
- Occupancy Date: Fall, 2027
- Phase 2: Through Spring, 2028

Thurston Site Plan, 11.20.24



Water's Edge (Varies Seasonally)

Yorktown Drive

Invitees included representatives of the Thurston PTO, the Thurston Nature Center Committee, and the Orchard Hills Athletic Club

ANN ARBOR PUBLIC SCHOOLS

8







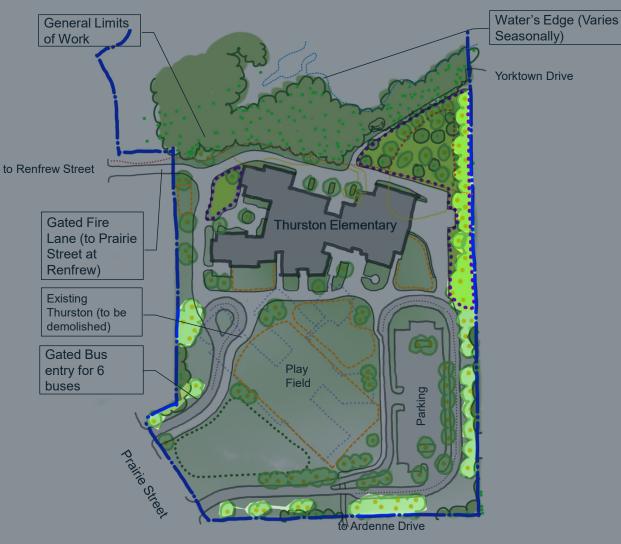
Thurston Setbacks and Natural Buffers

Thurston Setbacks, (unchanged)





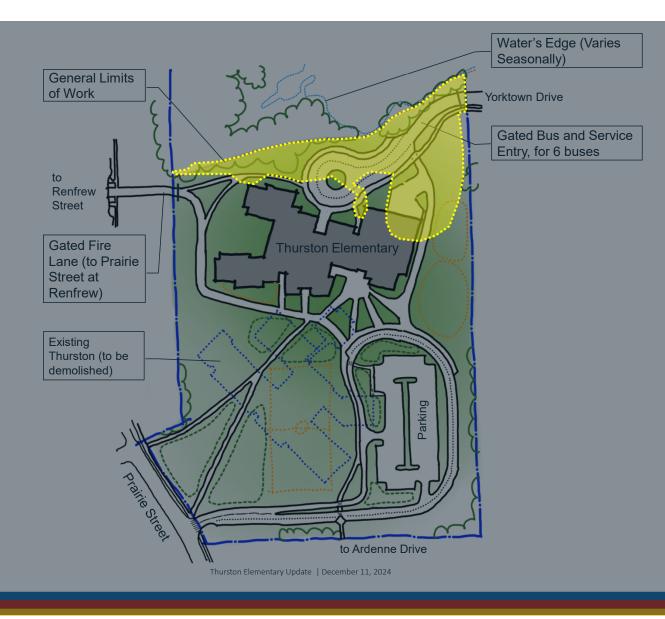


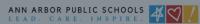


ANN ARBOR PUBLIC SCHOOLS









Thurston Site Plan, 09.03.24, 09.26.24, and 10.15.24





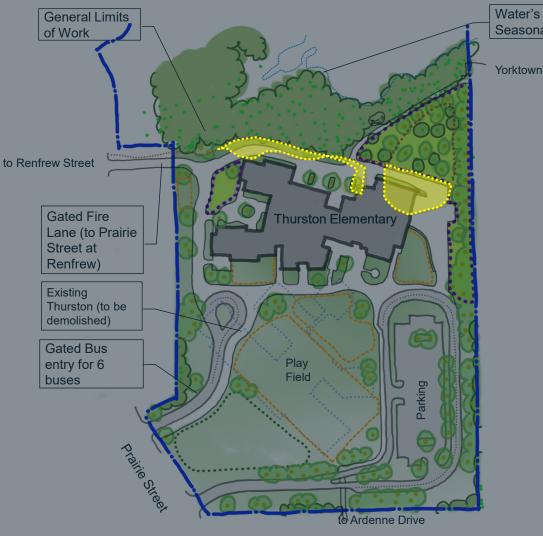
Thurston Habitat Impact, 11.20.24





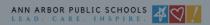






Water's Edge (Varies Seasonally)

Yorktown Drive




Thurston Oak Savannah and Butterfly Garden





Water's Edge (Varies Seasonally)

Yorktown Drive





ANN ARBOR PUBLIC SCHOOLS




Thurston Playspaces, 07.23.24





Thurston Playspaces, 09.03.24, 09.26.24, and 10.15.24

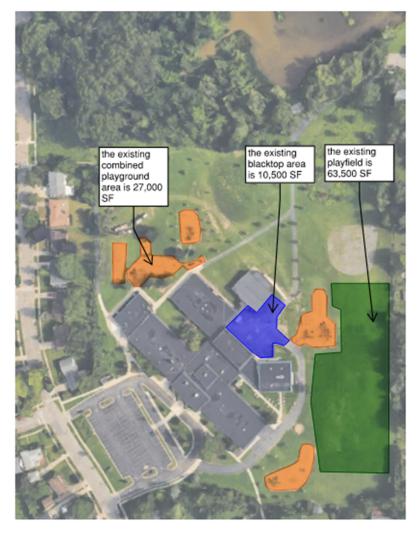








Thurston Playspaces, Today





Thurston Playspaces, As Planned









Thank You!

Please visit the Bond Website or use this QR Code to subscribe for regular updates

https://a2schoolsbond.org



