# PHASE I ENVIRONMENTAL SITE ASSESSMENT

for

# Old Greenwich School 285 Sound Beach Avenue Greenwich, Connecticut

Prepared For:

Silver/Petrucelli & Associates 3190 Whitney Avenue, Building 2 Hamden, CT 06518-2340

Prepared By:

Langan CT, Inc. 555 Long Wharf Drive New Haven, Connecticut 06511

David Granucci, L.E.P. Project Engineer

V Jamie P. Barr, L.E.P. Principal/Vice President

Report Date: 25 May 2023

180-Day Viability Date: 5 September 2023

140265801

LANGAN

# **TABLE OF CONTENTS**

EXE	CUTIV	E SUMMARY	1	
1.	INTRODUCTION		3	
	1.1.	Purpose	3	
	1.2.	Scope of Services	3	
	1.3.	USER RESPONSIBILITIES	4	
2.	SUBJECT PROPERTY DESCRIPTION AND CURRENT USE			
	2.1.	Location, Legal Description, and Ownership	5	
	2.2.	Physical Setting	5	
	2.3.	SUBJECT PROPERTY DESCRIPTION	6	
	2.4.	CURRENT SUBJECT PROPERTY USE	6	
	2.5.	HAZARDOUS SUBSTANCES AND PETROLEUM PRODUCTS	7	
	2.6.	AIR EMISSIONS	7	
	2.7.	Waste Management	8	
	2.8.	Wastewater	8	
	2.9.	STORM WATER	8	
3.	SUBJECT PROPERTY HISTORY AND RECORDS REVIEW			
	3.1.	HISTORICAL SUMMARY	9	
	3.2.	REGULATORY DATABASE REVIEW	9	
	3.3.	Prior Report Review	12	
4.	ADJOINING PROPERTIES AND SURROUNDING AREA			
	4.1.	CURRENT USE OF ADJOINING PROPERTIES AND SURROUNDING AREA	13	
	4.2.	Adjoining Properties and Surrounding Area History	13	
	4.3.	Regulatory Database Review	14	
<b>5</b> .	CON	ICLUSIONS, FINDINGS, AND OPINIONS	19	
6.	ENV	IRONMENTAL PROFESSIONAL STATEMENT	20	
<b>7</b> .	REF	ERENCES	21	
8.	LIMITATIONS AND DEFINITIONS			
	8.1.	ASTM DEFINITIONS	23	
	8.2.	STANDARD ENVIRONMENTAL RECORD SOURCES	26	
	8.3.	Limiting Conditions/Deviations	26	
	8.4.	Data Gaps	27	



# **TABLES**

Table ES-1	Conclusions, Findings, and Opinions
Table 2-1	Utility Providers
Table 3-1	Subject Property History
Table 4-1	Current Use of Adjoining Properties and Surrounding Area
Table 4-2	Historical Use of Adjoining Properties
Table 7-1	Dates of Assessment Components

# **APPENDICES**

# Appendix A Figures

Figure 1 Subject Property Location Map

Figure 2 Subject Property Layout

Figure 3 Nearby Properties Map

Appendix B User Provided Information

Appendix C Site Reconnaissance Photographs and Checklist

Appendix D Agency Records and Other Reports

Appendix E Historical Resources

Appendix F Environmental Database Report

Appendix G Resumes of Environmental Professionals



#### **EXECUTIVE SUMMARY**

Langan CT, Inc. (Langan) completed a Phase I Environmental Site Assessment (ESA) of the Old Greenwich School property at 285 Sound Beach Avenue in Greenwich, Fairfield County, Connecticut (the "subject property") under the written authorization of Silver/Petrucelli & Associates ("Client" and the "user").

The Phase I ESA was completed following the guidelines of ASTM International Standard Practice E1527-21 (ASTM E1527-21), the U.S. Environmental Protection Agency's (EPA) All Appropriate Inquiries (AAI) Rule, and industry standard practice. The user requested this ESA as part of their environmental due diligence related to a potential transaction involving the subject property.

#### Subject Property Layout

The subject property is improved with an approximately 68,500-square-foot school building. The eastern portion of the building is three stories; the rest of the building is one story. The one-story portions of the building are on slab with no basements; the first story of the three-story area is at basement level. The building is in the eastern portion of the subject property along Sound Beach Avenue.

The school grounds are developed with a parking lot to the north of the school building, an asphalt-paved recreation area and a playground to the south of the school building, and two baseball diamonds to the west of the school. An area west of the baseball diamonds remains undeveloped.

## Subject Property Current Use

Old Greenwich School operates as an elementary school with approximately 400 students from kindergarten to 5<sup>th</sup> grade. The subject property is owned by the town of Greenwich.

#### Subject Property History

The subject property was first developed with a portion of the current school building in 1902; the school was expanded in 1925, 1950, 1957 and 1995. No transfers of ownership are listed in town records.

Langan completed environmental due diligence of the subject property using the scope guidelines and inherent limitations of ASTM E1527-21. Table ES-1 presents the conclusions of the Phase I ESA.



# Table ES-1 Conclusions, Findings and Opinions

#### **ASTM E1527-21 Scope Items**

## **Recognized Environmental Conditions (RECs)**

Northern Underground Storage Tank (UST): An underground storage tank (UST) identified as "T1" was reportedly installed on July 1, 1950. The tank is listed as "currently in use" on the state UST database; however, the school building is heated with natural gas, and a Tank Closure Report prepared by HYGENIX, Inc, and dated July 17, 2018, and undated figures indicate that the UST was removed, and another tank identified as "T1R1" was installed in the same location. A third undated figure prepared by an unidentified entity indicates that "T1" was in an area adjacent to "T1R1". A letter from the facilities director, dated September 21, 1988, requested a three-year extension on replacing an unnamed UST at Old Greenwich School. A formal response from the Connecticut Department of Energy and Environmental Protection (CTDEEP) was not available for review, but a handwritten note on the letter indicated that the request would not be granted. Based on the conflicting location information for "T1", it is not clear if the closure report for the replacement tank, "T1R1", would be sufficient to consider "T1" closed. Therefore, it is considered a recognized environmental condition (REC) based on a material threat of a release due to its age, construction details, and lack of tightness testing results.

# **Controlled Recognized Environmental Conditions (CRECs)**

Langan did not identify controlled RECs (CRECs).

## **Historical Recognized Environmental Conditions (HRECs)**

Historical Release of Fuel: An Environmental Response Notification (ERNS) listing is associated with the property, dated February 26, 1991, with a report number of 71779. According to the listing, fuel was discharged to a creek due to an equipment failure (broken gauge). Approximately 120 gallons of No. 2 fuel oil was discharged; the listing does not indicate how much of the fuel reached the creek or where the release occurred. The listing notes that cleanup was performed but does not specify the actions taken. This release was not identified on the CTDEEP spills database. As cleanup was performed and record of an ongoing spill case was not identified, the release is considered an historical REC (HREC).

#### **De Minimis Conditions**

Langan did not identify de minimis conditions.

#### Significant Data Gaps

As noted above, information regarding the location and removal of one UST previously located on the subject property was requested but not available for review.



#### 1. INTRODUCTION

Langan CT, Inc. (Langan) completed a Phase I Environmental Site Assessment (ESA) of the Old Greenwich School property at 285 Sound Beach Avenue in Greenwich, Fairfield County, Connecticut (the "subject property") under the written authorization of Silver/Petrucelli & Associates ("Client" and the "user").

The Phase I ESA was completed following the guidelines of ASTM International Standard Practice E1527-21 (ASTM E1527-21), the U.S. Environmental Protection Agency's (EPA) All Appropriate Inquiries (AAI) Rule, and industry standard practice. The user requested this ESA as part of their environmental due diligence associated with a potential transaction involving the subject property.

# 1.1. Purpose

The purpose of this Phase I ESA is to identify recognized environmental conditions (RECs) associated with the subject property. This purpose also includes identifying controlled RECs (CRECs), historical RECs (HRECs), de minimis conditions, and significant data gaps. The definitions of REC, CREC, HREC, de minimis condition, and other select ASTM terms used in this report are in Section 8.

## 1.2. Scope of Services

Langan's scope of services consisted of the completion of a Phase I ESA following the guidelines of ASTM E1527-21. Langan's scope of services as it pertains to the elements of a Phase I ESA as specified in ASTM E1527-21 is described below.

#### 1.2.1 Records Review and Local Government Interviews

Langan contracted a third-party provider to search environmental regulatory databases and provide historical records. The database search included select federal, state, local, and tribal standard source environmental databases within the approximate search radii specified by ASTM E1527-21.

Langan submitted Freedom of Information Act (FOIA) requests to supplement environmental database listing information. The FOIA requests were submitted to the town of Greenwich town clerk, fire marshal, and health department, as well as to the Connecticut Department of Energy and Environmental Protection (CTDEEP) file room. Langan also reviewed online records including the CTDEEP Document Online Search Portal (DOSP), Environmental Land Use Restriction (ELUR) Map, Spill Incidents database, CTDEEP Registered Underground Storage Tanks (USTs) and Hazardous Waste Manifest databases, United States Geological Survey (USGS) mapping, and US EPA databases. Agency FOIA-requested information, where received, is discussed in relevant sections of this report, and referenced in Section 7.

Langan supplemented the third party-provided historical records with review of online historical record sources including Google Earth Pro and NETR Online.



## 1.2.2 Site Reconnaissance and Owner/Operator/Occupant Interviews

Langan completed the site reconnaissance on April 12, 2023. Elyssa Schwendy of Langan was largely unaccompanied during the site reconnaissance; Jennifer Bencivengo (Old Greenwich School principal) was available for a brief interview at the start of the site reconnaissance, and custodial staff provided access to locked areas when necessary. The site reconnaissance focused on the spatial extent of the subject property and associated structures and progressed to the adjoining and surrounding properties. The adjoining properties were observed from the subject property or from public right-of-ways. The weather at the time of the site reconnaissance was approximately 70 degrees Fahrenheit (°F) and sunny. Limiting conditions encountered during the site reconnaissance, if any, are discussed in Section 8.3.

As noted, Langan interviewed Jennifer Bencivengo during the site reconnaissance, and interviewed Daniel Watson (Director of Facilities for Greenwich Public Schools) via email on March 23, 2023.

# 1.2.3 Evaluation, Report and Parts Used in Concert

Langan evaluated the pieces of information obtained from the records reviews, site reconnaissance, and interviews described above, and from the user as described in Section 1.3 in concert with each other. Langan's findings, opinions, and conclusions are discussed throughout this report. Significant assumptions, or deletions, deviations, or exceptions to ASTM E1527-21 are noted in Sections 5. and 8.3, respectively.

# 1.2.4 Non-ASTM Scope Services

The scope of services for the Phase I ESA did not include non-scope ASTM considerations, including perfluoroalkyl and polyfluoroalkyl substances (PFAS).

#### 1.3. User Responsibilities

Langan requested that the user provide the results of tasks the user is responsible for completing to satisfy the requirements of AAI. The tasks include: searching for known environmental liens and activity and use limitations (AULs) filed or recorded against the subject property, and provision of information related to specialized knowledge or experience of the user or the degree of obviousness relative to conditions indicative of releases or threatened releases; actual knowledge of the user regarding environmental liens or AULs related to the subject property; specialized knowledge or experience of the user; reasons for significantly lower purchase prices, and commonly known or reasonably ascertainable information within the local community about the subject property. Langan also requested that the user state the reason the Phase I ESA was requested. A summary of the user's responses is provided in Appendix B and relevant information provided by the user is discussed in applicable sections of this report.

Unless specifically included in the scope of services, Langan did not complete a title search or a search for environmental liens or AULs, as that is the responsibility of the user. If the user requested that Langan complete such searches on the user's behalf, the information



was supplied to Langan by a vendor, and to the vendor by government sources; therefore, neither Langan nor the vendor can verify the completeness or accuracy of the title search, or AUL searches.

#### 2. SUBJECT PROPERTY DESCRIPTION AND CURRENT USE

# 2.1. Location, Legal Description, and Ownership

The approximately 11-acre subject property is along the western side of Sound Beach Avenue. The subject property is identified by Parcel ID 06-4503/S and is owned by the town of Greenwich.

A Subject Property Location Map (Figure 1) is included in Appendix A of this report.

## 2.2. Physical Setting

The physical setting that includes the geologic, hydrogeologic, hydrologic, and topographic characteristics of the subject property and surrounding area are discussed below.

#### 2.2.1. Topography

The 2018 U.S. Geological Survey (USGS) 7.5-minute quadrangle topographic map for Stamford depicts the subject property at an elevation of approximately 9 feet above mean sea level (amsl) with a gentle slope downward toward the west. The regional topography slopes downward toward Greenwich Cove, which adjoins the subject property to the southwest.

#### 2.2.2. Geology

According to the U.S. Department of Agriculture's (USDA) Natural Resources Conservation Service (NRCS) Soil Survey Geographic (SSURGO) data for Fairfield County, soils at the subject property are primarily comprised of Westbrook mucky peat, udorthents (smoothed), urban land, and Charlton-Urban land complex.

According to review of the Bedrock Map of Connecticut the subject property is within the Harrison Gneiss of the Hawley Formation, which consists of interlayered dark- and light-gray, medium-grained, well-foliated gneiss, composed of andesine, quartz, hornblende, and biotite.

#### 2.2.3. Hydrogeology

Streams associated with Greenwich Cove are present throughout the western undeveloped portion of the subject property. According to the CTDEEP Water Quality Map for Greenwich (dated October 2018), groundwater beneath the subject property is classified as "GA." Class GA designated uses are "the existing private and potential public or private supplies of water suitable for drinking without treatment and baseflow for hydraulically-connected surface water bodies." The streams present on the subject property are classified as "SA." Class SA designated uses are "habitat for marine fish, other aquatic life and wildlife; shellfish harvesting for direct human consumption; recreation; industrial water supply; and navigation."



According to the CTDEEP Connecticut Aquifer Protection Areas (APAs) Interactive Map, the subject property is not within a mapped APA.

Information regarding subject property-specific groundwater flow direction is unavailable. Groundwater flow can be influenced by several factors such as surface water bodies, wetlands, hydrogeologic, and anthropogenic variables. However, based on topographic gradient and proximity to Greenwich Cove, it is expected that groundwater generally flows to the west.

A review of the Geocheck section of the Environmental Data Resources (EDR) Regulatory Database Report (Appendix F) did not identify any groundwater monitoring wells on the subject property. However, a figure from a report concerning an adjoining property (see Section 4.3) indicates that a groundwater monitoring well was historically located in the northeast portion of the subject property, along Sound Beach Avenue. The well (identified as T-3) is labeled as "destroyed" and no other information was provided. Evidence of this well was not identified during the site reconnaissance. Groundwater at the adjoining property (280 Sound Beach Avenue) was reportedly observed between 6 to 8 feet below ground surface (bgs) and flows to the west.

# 2.3. Subject Property Description

The subject property is improved with an approximately 68,500-square-foot school building. The eastern portion of the building is three stories; the rest of the building is one story. The one-story portions of the building are on slab with no basements; the first story of the three-story area is at basement level. The building is in the eastern portion of the subject property along Sound Beach Avenue.

The school grounds are developed with a parking lot to the north of the school building, an asphalt-paved recreation area and a playground to the south of the school building, and two baseball diamonds to the west of the school. An area west of the baseball diamonds remains undeveloped.

A Subject Property Layout Map is provided in Figure 2 of Appendix A. Photographs of the subject property and a checklist documenting Langan's observations relative to the features, activities, uses, and conditions outlined in Section 9.4 of ASTM E1527-21 are in Appendix C.

#### 2.4. Current Subject Property Use

Old Greenwich School operates as an elementary school, with approximately 400 students from kindergarten to fifth grade.

The following table summarizes subject property utility providers.

Table 2-1 Utility Providers

Utility	Providers
Electricity	Eversource
Natural gas (used for heating)	Connecticut Natural Gas



Utility	Providers
Water	Aquarion
Sewer	Town of Greenwich

#### 2.5. Hazardous Substances and Petroleum Products

According to Daniel Watson, Old Greenwich School follows recommendations laid out by a "green school" initiative and does not store any hazardous substances on-site.

# 2.5.1. <u>Underground Storage Tanks (USTs)</u>

Langan did not observe any evidence of USTs at the subject property. Historical USTs are discussed in Section 3.2.

## 2.5.2. Aboveground Storage Tanks (ASTs)

Langan did not observe any aboveground storage tanks (ASTs) at the subject property.

### 2.5.3. <u>Drums, Totes, and Intermediate Bulk Containers</u>

Langan did not observe any drums, totes, or intermediate bulk containers at the subject property.

#### 2.5.4. Other Chemical Storage, Containers, or Equipment

Langan observed shelves and storage cabinets containing retail-size containers of maintenance-related products and janitorial products throughout the interior of the building. The containers appeared to be in good condition, and no evidence of release was noted.

Langan observed a pad-mounted transformer along the northern subject property boundary, and pole-mounted transformers were observed along Sound Beach Avenue. The pad-mounted transformer was not labeled to indicate whether it contained polychlorinated biphenyls (PCBs), and labeling could not be identified on the pole-mounted transformers. Langan did not observe indications of leaks or releases from the transformers.

Minor staining was observed in asphalt-paved parking areas throughout the subject property. The staining appeared consistent with regular use, and the asphalt was observed to be in good condition.

#### 2.6. Air Emissions

Air emission sources at the subject property include heating, ventilation, and air condition (HVAC) equipment and natural gas-fired boiler units. Langan did not identify obvious impacts, such as visible emissions or odors, from air emission sources at the subject property.

Langan does not consider the air emissions an environmental concern for the subject property.



# 2.7. Waste Management

#### 2.7.1. Hazardous Waste

Langan did not observe any hazardous waste on the subject property.

#### 2.7.2. Non-Hazardous Waste

Non-hazardous municipal waste generated at the subject property is collected in trash cans throughout the interior and exterior of the subject property and disposed of in dumpsters at the northern exterior of the school building. Some staining was observed on the outside of the dumpsters; however, Langan observed the non-hazardous waste containers to be intact without obvious indications of a release or material threat of a future release.

A subsurface grease trap was observed in the kitchen of the cafeteria. According to Daniel Watson, the grease trap is serviced annually by an outside vendor (Highland Sewer).

## 2.7.3. Fill Areas or Solid Waste

Langan did not observe areas that were apparently filled or graded by non-natural causes (or filled with material of unknown origin) that suggest the presence of garbage, construction debris, demolition debris, or other solid waste disposal, or mounds or depressions suggesting solid waste disposal.

#### 2.8. Wastewater

Sanitary wastewater is discharged to the public sewer system. Floor drains were noted within the boiler room, located in the northern portion of the building, and within the bathrooms throughout the building. No chemicals or petroleum products were noted in these areas, and no evidence of release was observed in the vicinity of the floor drains. What appeared to be a sump was located within the boiler room; it was covered by a metal sheet, which appeared to be in good condition. No evidence of release was noted in the vicinity of the sump.

A second sump pump was observed in a designated sump room, accessed from the western exterior of the building. No chemical or petroleum storage was observed within this area, and no evidence of release to the sump was noted.

The Greenwich Health Department provided an inspection report that discusses a sewage backup in May 2014. Two classrooms and one hallway on the ground floor were impacted. The report notes that porous materials were disposed of, and nonporous materials were bleached; the rooms themselves were bleached and disinfected.

Langan did not identify evidence of septic systems or cesspools at the subject property.

#### 2.9. Storm Water

Storm water at the subject property percolates through pervious areas or sheet flows to onsite storm drains or the adjoining roadways into the municipal storm sewer system.

Langan did not observe obvious evidence of impacts to storm water pathways such as sheens, residue, or stressed vegetation at the subject property.



# 3. SUBJECT PROPERTY HISTORY AND RECORDS REVIEW

# 3.1. Historical Summary

Langan compiled the following summary of the subject property history based on a review of readily available and reasonably ascertainable sources and interviews. Historical resources are provided in Appendix E.

Table 3-1 Subject Property History

Time Period	Historical Discussion
1892 – 1899	The subject property is depicted as undeveloped on topographic maps.
1920s – 1940s	After 1899, there is a gap in coverage until 1920. According to the property card, the school was constructed in 1902.
	The 1920 Sanborn map shows the three-story portion of the school building along South Beach Avenue; the school is labeled "Sound Beach Public School." No other development is shown on the parcel. Aerial photographs from the early 1930s to late 1940s show the same building, along with a parking lot and a baseball diamond west of the school. Streams are shown in the undeveloped western portion of the property.
1950s – 2000s	Sanborns and aerial imagery from the early 1950s show several additions to the school, including three-story wings to the north and south of the original building, one-story additions to the north and south of the wings, and a one-story auditorium to the northwest, along with additional parking to the northwest. Historical records indicate that the additions were constructed in 1925, 1950, 1957, and 1995. Two additional baseball diamonds are shown to the west of the school in the late 1950s; this area is labeled as a playground. Between 1990 and 1992, the Sanborn map indicates that the name of the school changed from Sound Beach Public School to Old Greenwich Public School; however, the earliest available city directories from 1961 identify the school as Old Greenwich School. The 1992 city directory also lists the subject property address as the "Registrar of Voters", and the 2014 city directory also lists the subject property address as "International Brotherhood of Teamsters."
2000s – Present	In the mid-2000s, two additional one-story additions are shown along the western and southern exteriors of the auditorium; based on the construction dates of the various expansion projects, it is likely these additions were constructed in 1995. One of the baseball diamonds is no longer shown, and playground equipment is shown in the southeastern portion of the recreational area. No transfers of ownership are indicated on the property card, and the subject property is zoned as "R-12 single family."

Environmental concerns related to historical operations are discussed further in Section 3.3.

# 3.2. Regulatory Database Review

The subject property is identified on the Facility Index System (FINDS), Enforcement and Compliance History Online (ECHO), Connecticut Aerometric Information Retrieval System



(CT AIRS), U.S. AIRS, Environmental Response Notification (ERNS), CT UST, CT Leaking UST (LUST), and CT Asbestos databases. The listings are related to air emissions, a release, tanks, and asbestos abatements. The environmental database report is attached as Appendix F.

The subject property as "Old Greenwich Elementary School" is listed on the FINDS and ECHO databases under the registry ID 110001728872. Information regarding these listings was accessed through the environmental database report and through the EPA MyProperty database. The listings are associated with the CT UST program and an operating minor Clean Air Act permit (CT0000000900103438). The compliance status of the permit is listed as "No Violation Identified" and was reportedly issued on December 1, 1986; no other information was available.

The ERNS listing is dated February 26, 1991, with a report number of 71779. According to the listing, fuel was discharged to a creek due to an equipment failure (broken gauge). Approximately 120 gallons of No. 2 fuel oil was discharged; the listing does not indicate how much of the fuel reached the creek or where the release occurred. The listing notes that cleanup was performed but does not specify the actions taken. This release was not identified on the CTDEEP spills database. As cleanup was performed and the release does not appear to be open, the release is considered an HREC.

Three 5,000-gallon heating oil USTs are associated with the subject property (IDs A1, T1, and T1R1). "T1" was reportedly installed on July 1, 1950, while tanks "A1" and "T1R1" were reportedly installed on August 1, 1990. All three USTs are listed as "currently in use;" however, according to a Tank Closure Report prepared by HYGENIX, Inc, and dated July 17, 2018, "T1R1" was removed from the subject property in 2018. This removal is associated with the LUST listing, which is marked as "completed". Former UST locations are shown on Figure 2.

According to HYGENIX, an out-of-service 5,000-gallon heating oil UST ("T1R1") was removed from the asphalt-paved parking area adjacent to the boiler room on the northern side of the school building on July 17, 2018. Approximately 5,000 gallons of liquid product were reportedly removed from the UST before it was rinsed, cleaned, and removed. The UST was noted to be in good condition with no evidence of release observed in the tank grave. Two samples were collected from the base of the excavation and one from each of the sidewalls; an additional sample was collected from beneath the associated piping. All samples were analyzed for extractable total petroleum hydrocarbons (ETPH); the east end base sample was also analyzed for semi-volatile organic compounds (SVOCs) and the west end base sample was also analyzed for volatile organic compounds (VOCs). No exceedances of applicable criteria were noted, and the excavated area was backfilled with clean soil and crushed stone. The report notes that the building was heated by natural gas at the time of the report.

Additional information about the subject property USTs was available at the CTDEEP file room visited on March 22, 2023. Three Underground Storage Facilities Program forms were available; a form from 1986 only lists "T1" as present at the subject property; a form from



1991 only lists "T1R1"; and a form from 2007 only lists "T1", which is likely an error. Two undated figures, one prepared by Fisher & Kuegler, PC and the other prepared by an unidentified entity, indicate that "T1R1" was installed in the same location as "T1" when it was removed; a third undated figure prepared by an unidentified entity indicates that "T1" was in an area adjacent to "T1R1". A letter from the facilities director, dated September 21, 1988, requested a three-year extension on replacing an unnamed UST at Old Greenwich School. A formal response from CTDEEP was not available for review, but a handwritten note on the letter indicated that the request would not be granted.

According to a "UST Removal Closure Report" prepared by Big East Environmental, LLC and dated 7 August 2019. Big East Environmental oversaw the removal of UST A1, which they describe as a 5,000-gallon #6 fuel oil UST. The UST was reported to be in good condition at the time of the removal and contained a mixture of sand and water. Big East Environmental collected closure samples from the excavation sidewalls and bottom and analyzed them for ETPH, polycyclic aromatic hydrocarbons (PAHs) and VOCs. No contamination was indicated in any of the samples collected, and no visual or olfactory evidence of contamination was reported in the UST grave. Big East Environmental noted that "a minor amount of apparent fuel oil impacted soil" was observed in the area of the UST supply lines; this material was excavated, placed in "two drums" (volume not provided), and disposed of offsite.

Based on the above information and the lack of closure documentation, UST "T1" is considered a REC.

The following CT Asbestos projects are associated with the subject property:

- ID 38244: Start date October 21, end date October 23, 2005
- ID 38344: Start date October 28, end date October 30, 2005
- ID 38420: Start date November 4, end date November 6, 2005
- ID 38521: Start date November 10, end date November 13, 2005
- ID 38592: Start date November 18, end date November 20, 2005
- ID 4930: Start date June 25, end date July 25, 2007
- ID 8908: Start date June 26, end date August 8, 2008
- ID 47233: Start date July 21, end date August 24, 2013
- ID 48930: Start date December 20, end date December 22, 2013
- ID 49272: Start date February 8, end date February 15, 2014
- ID 50598: Start date June 24, end date July 24, 2014
- ID 54881: Start date July 1, end date August 24, 2015
- ID 82734: Start date December 27, end date December 31, 2021

A document associated with an asbestos abatement task in December 2021 was provided by the health department.

In addition to the above-described review, Langan also queried or reviewed the following CTDEEP online resources – the DOSP, ELUR Map, Spill Incidents database, Registered USTs and Hazardous Waste Manifest databases on March 9, 2023. USTs associated with the



subject property are discussed above. No ELURs, spills, or manifests were found to be associated with the subject property.

# 3.3. Prior Report Review

Langan was not provided with any prior reports for the subject property.



# 4. ADJOINING PROPERTIES AND SURROUNDING AREA

# 4.1. Current Use of Adjoining Properties and Surrounding Area

The use of adjoining and surrounding properties is summarized as follows

Table 4-1 Current Use of Adjoining Properties and Surrounding Area

Direction	Adjoining Properties	Surrounding Area		
North	Palmer Island (street) followed by a church (38 West End Avenue); South End Court; residential properties (25 South End Court; 12, 14, 16, and 18 West End Avenue, and 257 and 269 Sound Beach Avenue); an asphalt-paved parking lot (no address); a CVS (225 Sound Beach Avenue); and a realty/law office (279 Sound Beach Avenue).	Residential properties and retail establishments		
East	Sound Beach Avenue followed by a tailor and drycleaner (280 Sound Beach Avenue) and residential properties (282, 284, 286, 292, and 296 Sound Beach Avenue).	Residential properties		
South	A church (293 Sound Beach Avenue), single family residences (5, 7, 9, 11, 13, 15, 17, 19, 21, 23, 25, 27, 33, 35, 45, 47, 49, 51, and 53 Edgewater Drive), and an unnamed stream associated with Greenwich Cove.	Residential properties		
West	Undeveloped land (no address) and a residential property (10 South End Cove)	Residential properties and a tributary of Greenwich Cove		

The eastern adjoining drycleaner is discussed below.

# 4.2. Adjoining Properties and Surrounding Area History

Langan compiled the following summaries of the adjoining properties and surrounding area history based on a review of historical resources and interviews. Historical resources are provided in Appendix E.



Table 4-2 Historical Use of Adjoining Properties

Direction	Adjoining Properties		
North	Most of the northern adjoining properties from the 1920s onward are labeled as residential properties. The 1950 Sanborn identifies an undertaker at 279 Sound Beach Avenue; other surrounding properties that appear to be commercial use are either unlabeled or the labels are not legible. The property at 279 Sound Beach Avenue is identified in city directories as a funeral home from 1961 to 1980, and then multiple realtors from 1980 onward, as well as Hydrocarbon Products Co. Inc in 1988; orthodontist offices in 2000, 2014, and 2020; and Roofers Mart of Wisconsin in 2020. Langan does not consider the historical use of the northern adjoining property an environmental concern for the subject property.		
East	Sound Beach Avenue is shown adjoining the subject property to the east from the earliest available records (late 1800s) onward. In the 1920s, the eastern adjoin properties across Sound Beach Avenue are shown to either be undeveloped developed with residential properties.  The property at 280 Sound Beach Avenue is first depicted in the 1960s; this properties is listed as Old Greenwich Tailors from 1961 and as Old Greenwich Tailors & Clean from 1980 onward.  More information on the eastern adjoining properties is provided below.		
South	The southern adjoining properties are depicted as residential properties from the 1920s onward. The southeastern adjoining property is identified as a church from the same time onward.  Langan does not consider the historical use of the southern adjoining properties an environmental concern for the subject property.		
West	The western adjoining properties are depicted as residential and undeveloped properties from the 1920s onward.  Langan does not consider the historical use of the western adjoining properties an environmental concern for the subject property.		

The surrounding area was depicted as developed with residential and commercial properties, with increased commercial development through the 1950s and 1960s. Surrounding businesses include service stations, retail entities, medical facilities, and pharmacies.

Surrounding area properties of potential environmental concern for the subject property are discussed below.

# 4.3. Regulatory Database Review

Langan reviewed the environmental database report to evaluate if adjoining or surrounding area properties identified in the database report are suspected to represent an environmental concern for the subject property. If further information was deemed necessary to evaluate a potential REC for the subject property, Langan contacted an applicable regulatory agency to obtain additional records. Database and agency record information associated with



adjoining properties are discussed in Section 4.3.1. and database and agency record information for surrounding properties of potential environmental concern for the subject property (see Section 8.2.) are discussed in Section 4.3.2.

## 4.3.1. Adjoining Properties

# CVS #1898 - 225 Sound Beach Avenue (northern adjoining, inferred up gradient)

This facility was identified on the Resource Conservation and Recovery Act (RCRA) Very Small Quantity Generator (VSQG), CT Spills, CT Manifest, and PA Manifest databases. The facility most recently entered the RCRA-VSQG database on June 10, 2022, as a generator of 25 categories of hazardous waste. No violations are noted. The spill case (#2019-01832) is associated with the release of approximately 15 gallons of hydraulic oil to the parking lot at the rear of the building on April 23, 2019. According to the CTDEEP spills database, the spill case is marked as closed. The environmental database report lists one CT manifest from 2016 and two PA manifests from 2014.

The CTDEEP spills database identified a second spill case not noted in the environmental database report, associated with a No. 2 fuel oil LUST case from February 2002 (#2002-01131). The 1,000-gallon UST and associated soil were removed, and the case is marked as closed.

Based on the lack of violations and the closed regulatory status of both releases, the facility at 225 Sound Beach Avenue is unlikely to represent an environmental concern for the subject property.

# <u>Thomas J. Leary Funeral Home – 279 Sound Beach Avenue (northern adjoining, inferred up gradient)</u>

This facility was identified on the EDR Historical Cleaner database as a drycleaning plant in 1979. The name of the alleged drycleaner is "Thomas J. Leary Funeral Home," and no other information is provided. Historical city directories list the funeral home from 1961 to 1980; no entities suggestive of a drycleaning business are listed for this address. Therefore, the facility at 279 Sound Beach Avenue is unlikely to represent an environmental concern for the subject property.

# Old Greenwich Tailors and Cleaners – 280 Sound Beach Avenue (eastern adjoining across Sound Beach Avenue, inferred up gradient)

This facility was identified on the EDR Historical Cleaners, CT UST, FINDS, ECHO, RCRA Small Quantity Generator (SQG), CT Contaminated or Potentially Contaminated Sites (CPCS), CT Site Discovery and Assessment Database (SDADB), CT National Pollutant Discharge Elimination System (NPDES), CT Underground Injection Control Listing (UIC), CT Manifest, NY Manifest, and RI Manifest databases.

The facility is listed as a drycleaner from 1990 to 2014; however, based on observations made during the site reconnaissance, the business is still in operation. A 500-gallon heating oil UST installed in 1958 is reportedly in use at the facility.



The facility is listed on the FINDS and ECHO databases under the registry ID 110002479309 in association with their active RCRA-SQG status (CTD980916712). The facility is listed as a generator of spent halogenated solvents, and no violations are noted.

The CT CPCS listing is associated with the Connecticut Property Transfer Program; the environmental database report references a Form III filing but does not provide additional information. According to documents reviewed through the CTDEEP DOSP, a Form III was filed on December 29, 2021. The most recent available report was a 2022 Annual Progress Report, prepared by Arcadis U.S., Inc. (Arcadis) and dated October 18, 2022. The report notes that groundwater at the facility flows west, towards the subject property, and has been measured at depths of 6 to 8 feet bgs. According to Arcadis, concentrations of tetrachloroethylene (PCE) have decreased "significantly" since initial investigation in 1999 and associated remediation (which reportedly consisted of soil excavation, soil vapor extraction, and Hydrogen Releasing Compound [HRC] injections, which according to the NPDES and UIC database listings were conducted in early 2011); however, PCE, trichloroethene (TCE), and vinyl chloride concentrations continue to exceed applicable CTDEEP Remediation Standard Regulation (RSR) criteria in some on-site wells. Arcadis notes that groundwater samples have not been collected from off-site monitoring wells since 2012, when no exceedances were detected. A groundwater well (T-3) is shown to have been present on the subject property; this well was reportedly destroyed. Arcadis also notes that the soil vapor extraction system at the facility is no longer operable, and that PCE was detected above applicable CTDEEP RSRs in soil vapor in 2022. Arcadis concludes that further active remediation is not warranted and that monitored natural attenuation (MNA) remains ongoing.

Due to the ongoing remediation and the continued use of the facility as a drycleaner, the facility at 280 Sound Beach Avenue presents a low to medium risk to the subject property. However, as there is no evidence of a plume migrating onto the subject property, it is not considered a REC.

# John Tsi – 25 Edgewater Drive (southern adjoining, inferred up gradient)

This facility, a residential property, was identified on the CT Manifest database, for one manifest dated May 22, 1998. The manifest is for the off-site transport of 300 pounds of lead waste. A copy of the manifest was available through the CTDEEP DOSP, but no additional information was available. Based on the one-time nature of the waste disposal event, this property is unlikely to represent an environmental concern for the subject property.

#### 4.3.2. Surrounding Area

Langan evaluated each of the database listings for surrounding area properties. Those warranting further discussion in the context of potential to represent an environmental concern for the subject property are discussed below.



# <u>Multiple Entities – 264 Sound Beach Avenue (approximately 150 feet northeast, inferred up gradient)</u>

This facility is listed as Village Chevron, Exxon Mobil, BP Gas Station, or Old Greenwich Auto Service in the EDR Historical Auto, CT UST, CT LUST, CT Spills, CT CPCS, and NY Manifest databases.

The facility is listed in the EDR Historical Auto database from 1969 to 2007. According to aerial footage, the property appears to have been redeveloped to the current retail use circa 2010. All four of the USTs associated with the historical use have reportedly been removed from the facility, and a LUST case and associated spills case from 1996 are marked as completed and closed.

Based on the closure status of the LUST and spills cases associated with this facility and the facility's redevelopment into a retail establishment, this facility is unlikely to represent an environmental concern for the subject property.

# <u>J&S Cleaners Corp – 256 Sound Beach Avenue (approximately 190 feet northeast, inferred up gradient)</u>

This facility is listed in the FINDS, ECHO, RCRA-VSQG, NY Manifest, and CT Manifest databases. According to observations made during the site reconnaissance, the business remains in operation.

The facility is listed on the FINDS and ECHO databases under the registry ID 110002491483 in association with their active RCRA-VSQG status (CTD983884982). The facility is listed as a generator of spent halogenated solvents, and no violations are noted. Due to the lack of evidence of any release or regulatory action at this facility, it is unlikely to represent an environmental concern for the subject property.

# <u>Multiple Entities – 201-205 Sound Beach Avenue (approximately 450 feet northeast, inferred</u> up gradient)

This facility is listed as Mobil Oil Corp Service Station and John Mackey's Mobile (also spelled John Meckey's) in the EDR Historical Auto, FINDS, ECHO, RCRA-SQG, CT SDADB, CT Spills, CT UST, CT LUST, and CT Manifest databases.

The EDR Historical Auto database lists the facility as a gasoline service station from 1969 to 1994. According to observations made during the site reconnaissance, the business remains in operation.

The facility is listed on the FINDS and ECHO databases under the registry ID 110002490830 in association with their active RCRA-SQG status (CTD983878208). The facility is listed as a generator of ignitable waste and lead, and no violations are noted.

Multiple USTs have been permanently removed from this facility; the following USTs reportedly remain in use:

- One 12,000-gallon gasoline UST
- One 10,000-gallon gasoline UST



- One 6,000-gallon diesel UST
- One 1,000-gallon heating oil UST

In addition to a closed spills case for less than 1 gallon of gasoline released to the ground surface, there is a spills case associated with weathered gasoline found in a monitoring well in 2005 and a LUST case from 2018. The most recent document available for the facility through CTDEEP DOSP is a 2020 Annual Progress Report prepared by Antea Group (Antea) and dated February 24, 2021. An associated figure indicates that groundwater at the facility flows towards the subject property. Non-aqueous phase liquid (NAPL) was reportedly detected in two groundwater wells in April 2020; absorbent socks were placed in these wells and Antea noted that they would continue to monitor them. VOCs and extractable petroleum hydrocarbons (EPH) were both detected in groundwater at concentrations above applicable RSRs.

Based on the distance from the facility to the subject property, and the lack of evidence that a plume has migrated off-site, the facility at 201-205 Sound Beach Avenue is unlikely to represent an environmental concern for the subject property.

Based on information in the environmental database report, Langan did not consider submitting FOIA requests to supplement the database listings for adjoining or surrounding area properties necessary, except as discussed above.



## 5. CONCLUSIONS, FINDINGS, AND OPINIONS

Langan completed a Phase I ESA in conformance with the scope and limitations of ASTM E1527-21 for the Old Greenwich School property at 285 Sound Beach Avenue in Greenwich, Fairfield County, Connecticut. Exceptions to, or deletions from, ASTM E1527-21 are described in Section 8 of this report. This assessment has revealed the RECs, CRECs, HRECs, de minimis conditions, and significant data gaps presented in Table 5-1.

# Table 5-1 Conclusions, Findings, and Opinions

#### **ASTM E1527-21 Scope Items**

## Recognized Environmental Conditions (RECs)

Northern UST: A UST identified as "T1" was reportedly installed on July 1, 1950. The tank is listed as "currently in use" on the state UST database; however, the school building is heated with natural gas, and a Tank Closure Report prepared by HYGENIX, Inc, and dated July 17, 2018, and undated figures indicate that the UST was removed, and another tank identified as "T1R1" was installed in the same location. A third undated figure prepared by an unidentified entity indicates that "T1" was in an area adjacent to "T1R1". A letter from the facilities director, dated September 21, 1988, requested a three-year extension on replacing an unnamed UST at Old Greenwich School. A formal response from the CTDEEP was not available for review, but a handwritten note on the letter indicated that the request would not be granted. Based on the conflicting location information for "T1", it is not clear if the closure report for the replacement tank, "T1R1", would be sufficient to consider "T1" closed. Therefore, it is considered a REC based on a material threat of a release due to its age, construction details, and lack of tightness testing results.

#### Controlled Recognized Environmental Conditions (CRECs)

Langan did not identify CRECs.

#### **Historical Recognized Environmental Conditions (HRECs)**

Historical Release of Fuel: An Environmental Response Notification (ERNS) listing is associated with the property, dated February 26, 1991, with a report number of 71779. According to the listing, fuel was discharged to a creek due to an equipment failure (broken gauge). Approximately 120 gallons of No. 2 fuel oil was discharged; the listing does not indicate how much of the fuel reached the creek or where the release occurred. The listing notes that cleanup was performed but does not specify the actions taken. This release was not identified on the CTDEEP spills database. As cleanup was performed and the release does not appear to be open, the release is considered an historical REC (HREC).

#### **De Minimis Conditions**

Langan did not identify de minimis conditions.

# Significant Data Gaps

As noted above, information regarding the location and removal of one UST previously located on the subject property was requested but not available for review.



#### 6. ENVIRONMENTAL PROFESSIONAL STATEMENT

I declare that to the best of my professional knowledge and belief, I meet the definition of Environmental Professional as defined in Section 312.10 of 40 Code of Federal Regulations (CFR) Part 312 and I have the specific qualifications based on my education, training, and experience to assess a property of the nature, history, and setting of the subject property. I have developed and performed all appropriate inquiries in conformance with the standards and practices set forth in 40 CFR Part 312.

🕽amie P. Barr, L.E.P.

Principal/Vice President (Environmental Professional)

17 May 2023

Date



#### 7. REFERENCES

Langan used the following sources to complete this Phase I ESA.

- ASTM E1527-21, Standard Practice for Environmental Property Assessments: Phase I Environmental Property Assessment Process, published 16 November 2021
- EDR, Inc., Radius Map Report with GeoCheck, 9 March 2023
- EDR, Inc., City Directory Image Report, 13 March 2023
- EDR, Inc., Aerial Photographs, 9 March 2023
- EDR, Inc., Historical Topographic Map Report, 8 March 2023
- EDR, Inc., Sanborn Map Report, 9 March 2023
- CTDEEP EUR Map, https://ctdeep.maps.arcgis.com/apps/webappviewer/index.html?id=d37eccb2a5c3491d8f0d389a96d9a912 (accessed 9 March 2023)
- CTDEEP Aquifer Protection Areas Map, https://ctdeep.maps.arcgis.com/ apps/webappviewer/index.html?id=6b33fc05fcce4c5286fafae1b2cccbfb (accessed 9 March 2023)
- CTDEEP Document Online Search Portal, https://filings.deep.ct.gov/DEEPDocumentSearchPortal/ (accessed 9 March 2023)
- CTDEEP CT Hazardous Waste Manifest Data 1984-2008, https://data.ct.gov/Environment-and-Natural-Resources/Hazardous-Waste-Manifest-Data-CT-1984-2008/h6d8-qiar/data (accessed January 31, 2023) (accessed 9 March 2023)
- CTDEEP Spill Incidents Dataset, https://data.ct.gov/Environment-and-Natural-Resources/Spill-Incidents/wr2a-rnsg (accessed 9 March 2023)
- Hygenix, Inc., Tank Closure Report, Old Greenwich School, 285 Sound Beach Avenue, Old Greenwich, CT, 17 July 2018
- Bedrock Geological Map of Connecticut compiled by John Rodgers, Yale University, dated 1985.
- Surficial Materials Map of Connecticut, United States Geological Survey/State of Connecticut Department of Environmental Protection, Connecticut Geological and Natural History Survey, 1992.
- CTDEEP, Water Quality Classifications Map, Greenwich, Connecticut, October 2018.
- US EPA ECHO database: http://echo.epa.gov/facilities searched 13 March 2023
- US EPA ENVIROFACTS database: https://www3.epa.gov/enviro/ searched 13 March 2023
- US EPA MyProperty database: https://www3.epa.gov/enviro/facts/myproperty/ searched 13 March 2023



**Table 7-1 Dates of Assessment Components** 

COMPONENT	DATE
Interviews	23 March 2023
Review of government records	9 March 2023
Site reconnaissance	12 April 2023
Declaration by Environmental Professional	17 May 2023



#### 8. LIMITATIONS AND DEFINITIONS

This Phase I ESA report was prepared for the Client and is intended to be used in its entirety. Excerpts taken from this report are not necessarily representative of the assessment findings. The Client is the sole intended beneficiary of the report. The user requested no special terms or conditions regarding this Phase I ESA.

Langan's scope of services, which is described in Section 1.2 and in the contract executed between Langan and the Client, was limited to that agreed to with the Client/user and no other services beyond those explicitly stated are implied. To the extent possible, the services performed and agreed upon for this Phase I ESA are consistent with the guidelines of ASTM E1527-21.

This report is not intended to be an exhaustive assessment of the subject property. The purpose of the Phase I ESA is to reduce uncertainty about unknown conditions at the subject property. No environmental site assessment can wholly eliminate uncertainty regarding the potential for RECs in connection with a subject property. Therefore, Langan cannot "verify", "insure", "certify", or "guarantee" that the subject property is free of environmental concerns.

No expressed or implied representation or warranty is included or intended in this report, except that our services were completed using the care and skill ordinarily followed by professionals providing similar services under similar circumstances in similar locations at the same point in time.

The conclusions provided in this report are based solely on information obtained through completing the standard activities required by ASTM E1527-21 and are intended exclusively for the purpose stated herein, at the specified subject property, as it existed at the point in time the assessment was completed. The conclusions provided in this report do not apply to conditions and features of which Langan was not made aware of through good faith efforts to complete the activities required by ASTM E1527-21 and did not have the opportunity to evaluate.

#### 8.1. ASTM Definitions

The following definitions are provided in ASTM E1527-21 and presented below for reference. This section is not a comprehensive list of definitions provided in ASTM E1527-21 and is intended to summarize those pertinent to this Phase I ESA report.

Activity and use limitations (AULs): legal or physical restrictions or limitations on the use of, or access to, a site or facility: (1) to reduce or eliminate potential exposure to hazardous substances or petroleum products in the soil, soil vapor, groundwater, and/or surface water on the property, or (2) to prevent activities that could interfere with the effective-ness of a response action, in order to ensure maintenance of a condition of no significant risk to public health or the environment. These legal or physical restrictions, which may include institutional and/or engineering controls, are intended to prevent adverse impacts to individuals or populations that may be exposed to hazardous substances and petroleum products in the soil, soil vapor, groundwater, and/or surface water on a property.



<u>Adjoining properties</u>: any real property or properties the border of which is contiguous partially contiguous with that of the subject property, or that would be contiguous or partially contiguous with that of the subject property but for a street, road, or other public thoroughfare separating them.

All Appropriate Inquiries (AAI): that inquiry constituting all appropriate inquiries into the previous ownership and uses of the subject property consistent with good commercial and customary practice as defined in the Comprehensive Environmental Response, Compensation, and Liability Act (CERCLA), 42 U.S. Code (USC) § 9601(35)(B) and 40 CFR. Part 312, that will qualify a party to a commercial real estate transaction for one of the threshold criteria for satisfying the Landowner Liability Protections (LLPs) to CERCLA liability (42 USC §§ 9601(35)(A) & (B), § 9607(b)(3), § 9607(q), and§ 9607I), assuming compliance with other elements of the defense.

<u>Approximate minimum search distance</u>: the area for which records must be obtained and reviewed pursuant to ASTM E1527-21 Section 8 subject to the limitations provided in that section. This may include areas outside the subject property and shall be measured from the nearest subject property boundary. This term is used in lieu of radius to include irregularly shaped properties.

<u>Business environmental risk (BER)</u>: a risk which can have a material environmental or environmentally driven impact on the business associated with the current or planned use of commercial real estate, not necessarily related to those environmental issues required to be investigated in this practice. Consideration of BER issues may involve addressing one or more non-scope considerations.

<u>Controlled recognized environmental condition (CREC)</u>: recognized environmental condition affecting the subject property that has been addressed to the satisfaction of the applicable regulatory authority or authorities with hazardous substances or petroleum products allowed to remain in place subject to implementation of required controls (for example, activity and use limitations or other property use limitations).

<u>Data gap</u>: a lack of or inability to obtain information required by this practice despite good faith efforts by the environmental professional to gather such information. Data gaps may result from incompleteness in any of the activities required by this practice, including, but not limited to, site reconnaissance (for example, an inability to conduct the site visit), and interviews (for example, an inability to interview the key site manager, regulatory officials, etc.).

<u>De minimis condition</u>: a condition related to a release that generally does not present a threat to human health or the environment and that generally would not be the subject of an enforcement action if brought to the attention of appropriate governmental agencies. A condition determined to be a de minimis condition is not a REC nor a CREC.

<u>Engineering controls</u>: physical modifications to a site or facility (for example, capping, slurry walls, or point of use water treatment) to reduce or eliminate the potential for exposure to



hazardous substances or petroleum products in the soil or groundwater on a property. Engineering controls are a type of AUL.

<u>Environment</u>: environment shall have the same meaning as the definition of environment in CERCLA 42 USC § 9601(8).

<u>Historical recognized environmental condition (HREC)</u>: previous release of hazardous substances or petroleum products affecting the subject property that has been addressed to the satisfaction of the applicable regulatory authority or authorities and meeting unrestricted use criteria established by the applicable regulatory authority or authorities without subjecting the subject property to any controls (for example, activity and use limitations or other property use limitations). An HREC is not a REC.

<u>Institutional controls (IC)</u>: a legal or administrative mechanism (for example, "deed restrictions," restrictive covenants, easements, or zoning) on the use of, or access to, a site or facility to (1) reduce or eliminate potential exposure to hazardous substances or petroleum products in the soil or groundwater on the property, or (2) to prevent activities that could interfere with the effectiveness of a response action, in order to ensure maintenance of a condition of no significant risk to public health or the environment. An institutional control is a type of AUL.

<u>Key site manager</u>: the person identified by the owner or operator of a subject property as having good knowledge of the uses and physical characteristics of the subject property.

<u>Material threat</u>: obvious threat which is likely to lead to a release and that, in the opinion of the environmental professional, would likely result in impact to public health or the environment.

<u>Obvious</u>: that which is plain or evident; a condition or fact that could not be ignored or overlooked by a reasonable observer.

<u>Property use limitation</u>: limitation or restriction on current or future use of a property in connection with a response to a release, in accordance with the applicable regulatory authority or authorities that allows hazardous sub-stances or petroleum products to remain in place at concentrations exceeding unrestricted use criteria.

Reasonably ascertainable: information that is (1) publicly available, (2) obtainable from its source within reasonable time and cost constraints, and (3) practically reviewable.

Recognized environmental conditions: (1) the presence of hazardous substances or petroleum products in, on, or at the subject property due to a release to the environment; (2) the likely presence of hazardous substances or petroleum products in, on, or at the subject property due to a release or likely release to the environment; or (3) the presence of hazardous substances or petroleum products in, on, or at the subject property under conditions that pose a material threat of a future release to the environment. For the purposes of this definition, "likely" is that which is neither certain nor proved but can be expected or believed by a reasonable observer based on the logic and/or experience of the environmental professional, and/or available evidence, as stated in the report to support the



opinions given therein.

<u>Release</u>: a release of any hazardous substance or petroleum product shall have the same meaning as the definition of "release" in CERCLA 42 USC § 9601(22). There are several statutory exclusions from the definition of release that may impact the environmental professional's opinions and conclusions, such as the normal application of fertilizer.

<u>Significant data gap</u>: a data gap that affects the ability of the environmental professional to identify a recognized environmental condition.

<u>Site reconnaissance</u>: that part that is contained in Section 9 of ASTM E1527-21 and addresses what should be done in connection with the site visit. The site reconnaissance includes, but is not limited to, the site visit done in connection with such a Phase I Environmental Site Assessment.

<u>Site visit</u>: the visit of the subject property during which observations are made constituting the site reconnaissance section of this practice.

<u>Subject property</u>: the property that is the subject of the environmental site assessment described in this practice.

<u>User</u>: the party seeking to use ASTM E1527-21 to complete an environmental site assessment of the subject property.

#### 8.2. Standard Environmental Record Sources

Langan reviewed an environmental database search report prepared by an environmental database search provider for the subject property and surrounding area. The database search report includes a listing of properties identified on select federal, state, local and tribal standard source environmental databases within the approximate minimum search radii outlined in ASTM E1527-21. This information was supplied to Langan by the environmental database search provider, and to the environmental database search provider by government sources; therefore, neither Langan nor the environmental database search provider can verify the completeness and accuracy of the database information. Appendix F contains a copy of the report, with specific source and property descriptions, and the dates of the last update for each database searched. Langan reviewed the database search report on a record-by-record basis to evaluate if certain properties identified in the database report are likely to represent an environmental concern for the subject property. The evaluation criteria included factors such as distance, groundwater gradient, nature of the listing, and regulatory status. Unless specifically discussed in the body of this report, the facilities listed on the database do not appear to represent an environmental concern to the subject property.

#### 8.3. Limiting Conditions/Deviations

Langan did not encounter any limiting conditions or delete or deviate from the ASTM E1527-21 guidelines during this Phase I ESA.

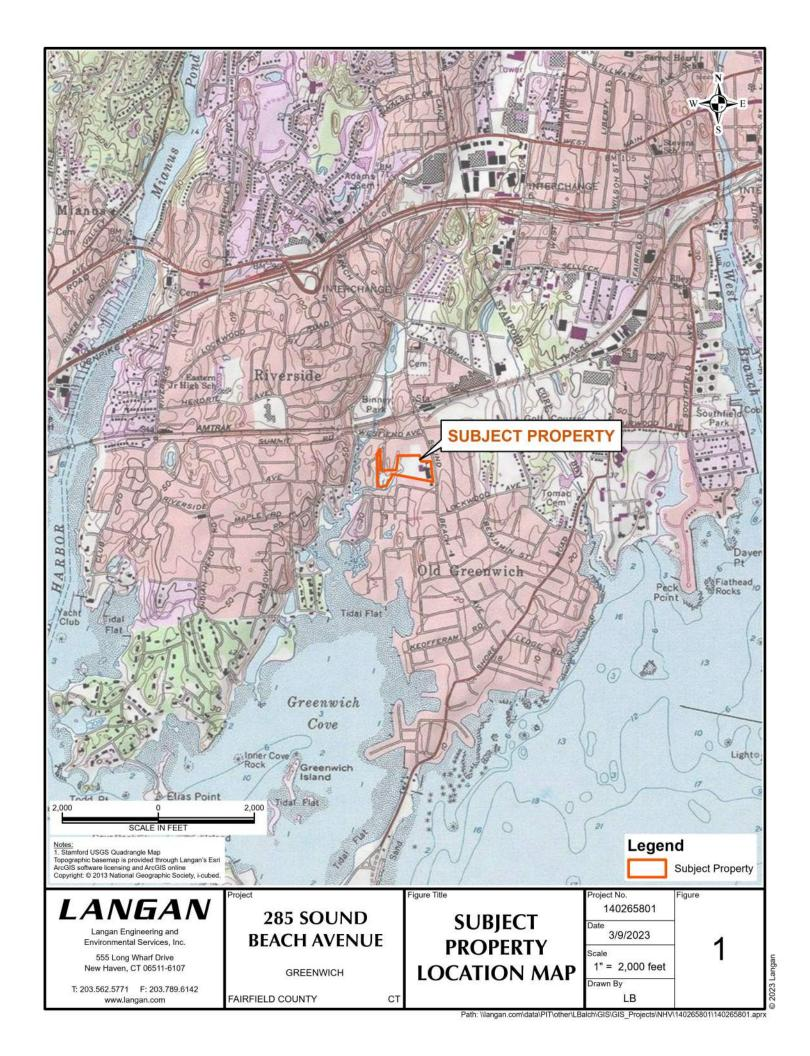


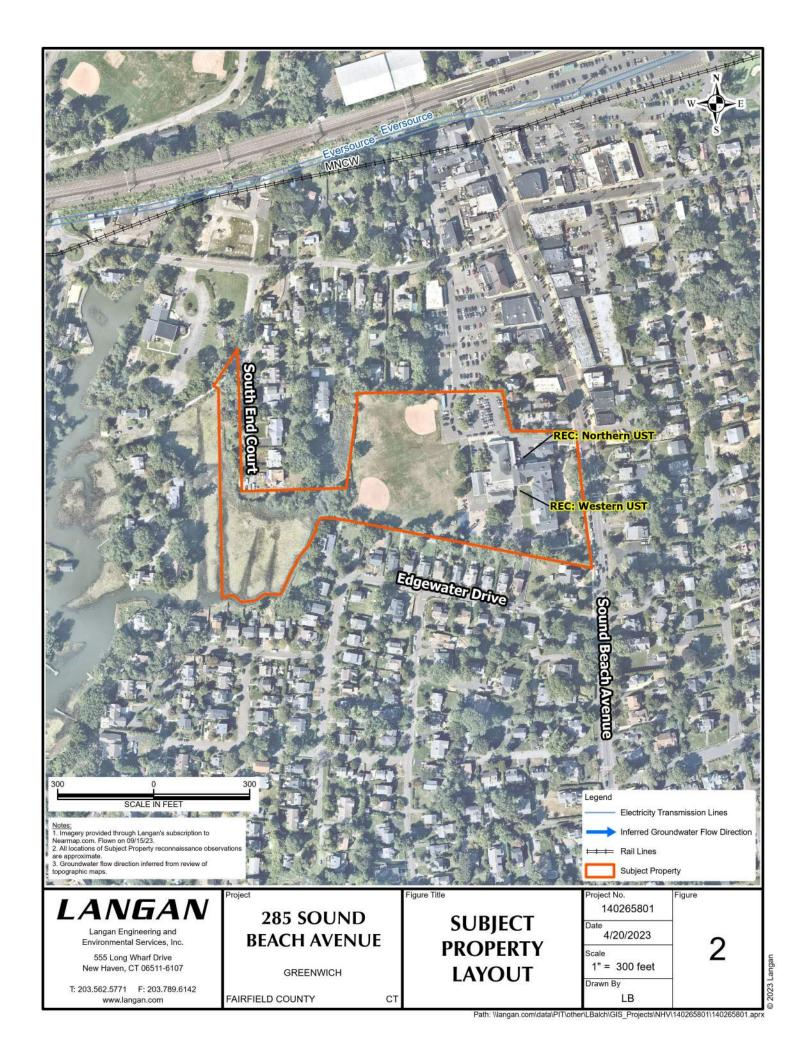
# 8.4. Data Gaps

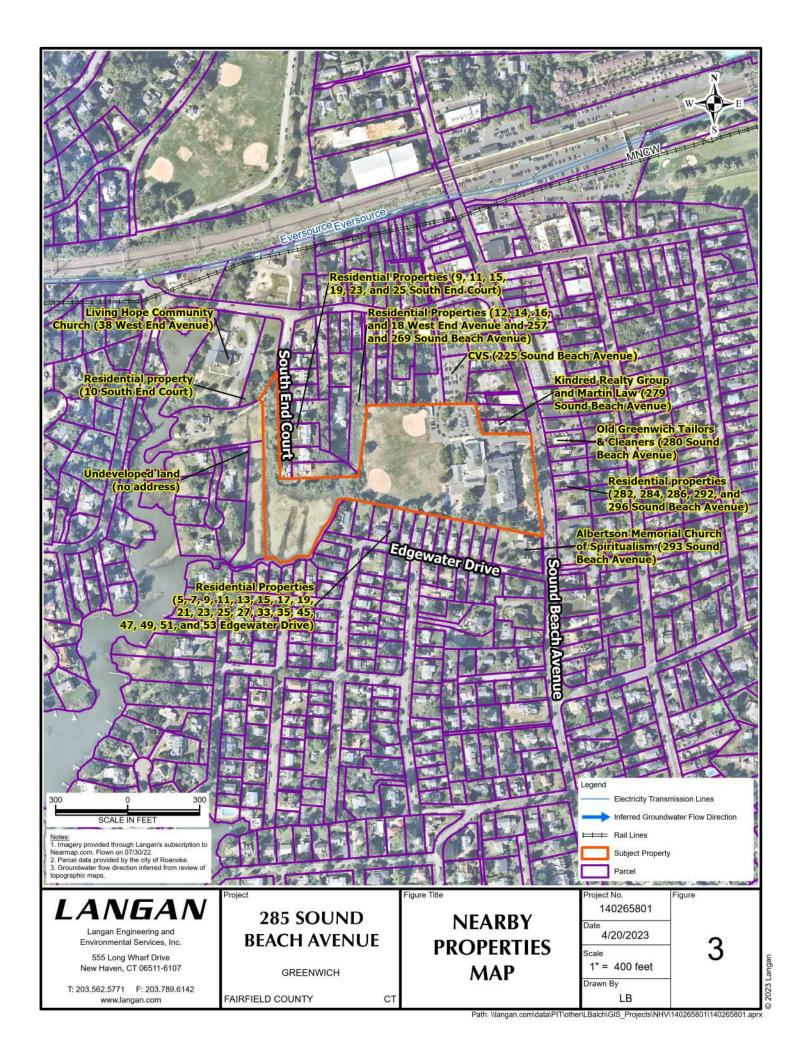
Langan identified one significant data gap related to a historical UST, which is summarized in Section 5.

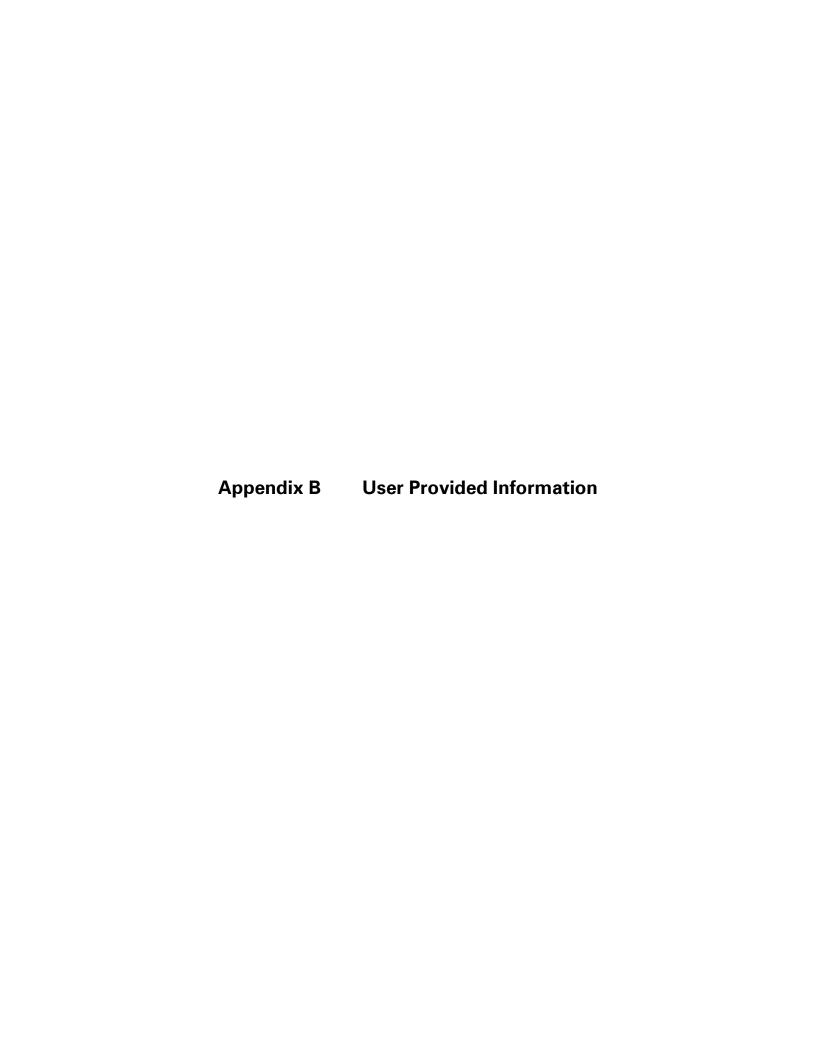












Appendix C	Site Reconnaissance Photographs	



### PHASE I ESA SITE RECONNAISSANCE CHECKLIST

# **GENERAL INFORMATION**

Langan personnel: Elyssa S. Schwendy Date of site reconnaissance: April 12, 2023

Business name / subject property occupant: Old Greenwich School

Full subject property address: 285 Sound Beach Avenue, Greenwich, Connecticut

Weather conditions: 70s °F, clear

Features, Activities, Uses, and Conditions	ld	entified/	Observe	d?	Donout Continu(s)		
General Subject Property Setting	Υ	es	N	lo	Report Section(s)		
Current use(s) of the subject property		X	[		2.		
Past use(s) of the subject property				$\boxtimes$	3.1		
Current use(s) of adjoining properties		$\times$	[		4.1		
Past use(s) of adjoining properties				×	4.2		
Current or past uses in the surrounding area		X	[		4.1 and 4.2		
Geologic, hydrogeologic, hydrologic, and topographic conditions		$\times$	[		2.2		
Structures and other improvements at the subject property		$\boxtimes$	[		2.3		
Roads		$\boxtimes$	[		2.3		
Potable water supply/source for the subject property		$\times$	[		2.4		
Sewage disposal system for the subject property		X	[		2.4		
Total Confliction Conflictions	At Interior?		At Ex	terior?	Report Section(s)		
Interior/Exterior Features	Yes	No	Yes	No	(if yes)		
Hazardous substances and petroleum products in connection with identified uses		$\boxtimes$		$\boxtimes$	2.5		
Storage tanks		$\boxtimes$		$\boxtimes$	2.5.1 and 2.5.2		
Strong, pungent, or noxious odors and their sources		$\boxtimes$		$\boxtimes$	2.6		
Standing surface water and pools or sumps containing liquids likely to be hazardous substances or petroleum products		$\boxtimes$		$\boxtimes$	2.5		
Drums, totes, and intermediate bulk containers		$\boxtimes$		$\boxtimes$	2.5.3		
Hazardous substance and petroleum product containers not in connection with identified uses		$\boxtimes$			2.5.4		
Unidentified substance containers		$\boxtimes$		$\boxtimes$	2.5.4		
PCB-containing items		$\boxtimes$		$\boxtimes$	2.5.4		
Heating/cooling	$\boxtimes$		$\boxtimes$		2.4		
Stains or corrosion on floors, walls, or ceilings		$\boxtimes$		$\boxtimes$	2.5 and 2.7		
Drains and sumps	$\boxtimes$			$\boxtimes$	2.8		
Pits, ponds, or lagoons		$\boxtimes$		$\boxtimes$	2.2.3		
Stained soil or pavement		$\boxtimes$	$\boxtimes$		2.5 and 2.7		
Stressed vegetation		$\boxtimes$		$\boxtimes$	2.9		
Solid waste	$\boxtimes$		$\boxtimes$		2.7		
Water/wastewater		$\boxtimes$	$\boxtimes$		2.8 and 2.9		
Wells		$\boxtimes$		$\boxtimes$	2.2.3		
Septic systems or cesspools		$\boxtimes$		$\boxtimes$	2.8		

# Site Reconnaissance Photographs

### **Client Name:**

Silver/Petrucelli & Associates

# **Subject Property Location:**

Old Greenwich School, 285 Sound Beach Avenue, Greenwich CT Project No.

140265801

**Date** 13 April 2023 Photo No.

# **Direction Photo Taken:**

Southwest

# **Description:**

Subject property building along Sound Beach Avenue



Date

Photo No.

13 April 2023 2

**Direction Photo Taken:** 

North

# **Description:**

Gymnasium in the northern portion of the school building



# Site Reconnaissance Photographs

### **Client Name:**

Silver/Petrucelli & Associates

# **Subject Property Location:**

Old Greenwich School, 285 Sound Beach Avenue, Greenwich CT **Project No.** 140265801

**Date** 13 April 2023 Photo No.

## **Direction Photo Taken:**

West

# **Description:**

Typical classroom in the school building



**Date** 13 April 2023 Photo No.

4

## **Direction Photo Taken:**

North

# **Description:**

Hallway in the school building



# Site Reconnaissance Photographs

### **Client Name:**

Silver/Petrucelli & Associates

# **Subject Property Location:**

Old Greenwich School, 285 Sound Beach Avenue, Greenwich CT Project No.

140265801

Date Photo No. 13 April 2023 5

## **Direction Photo Taken:**

West

# **Description:**

Bathroom with floor drain in the school building



Date PI 13 April 2023

Photo No.

## **Direction Photo Taken:**

West

# **Description:**

Typical janitorial closet in the school building



# Site Reconnaissance Photographs

### **Client Name:**

Silver/Petrucelli & Associates

# **Subject Property Location:**

Old Greenwich School, 285 Sound Beach Avenue, Greenwich CT **Project No.** 140265801

**Date** 13 April 2023 Photo No.

# **Direction Photo Taken:**

Southwest

# **Description:**

Storage of maintenance supplies in the school building



**Date** 13 April 2023 Photo No.

## **Direction Photo Taken:**

Northwest

# **Description:**

Grease trap in the kitchen area of the cafeteria in the school building



# **Site Reconnaissance Photographs**

### **Client Name:**

Silver/Petrucelli & Associates

# **Subject Property Location:**

Old Greenwich School, 285 Sound Beach Avenue, Greenwich CT

Project No. 140265801

Date 13 April 2023 Photo No.

# **Direction Photo Taken:**

Northwest

# **Description:**

Sump in the boiler room of the school building



Date

Photo No.

13 April 2023

# **Direction Photo Taken:**

North

# **Description:**

Boiler room of the school building



# Site Reconnaissance Photographs

### **Client Name:**

Silver/Petrucelli & Associates

# **Subject Property Location:**

Old Greenwich School, 285 Sound Beach Avenue, Greenwich CT **Project No.** 140265801

**Date** 13 April 2023 Photo No.

## **Direction Photo Taken:**

East

# **Description:**

Sump room at the western exterior of the school building



**Date** 13 April 2023 Photo No.

## **Direction Photo Taken:**

East

# **Description:**

Attic of the school building



# Site Reconnaissance Photographs

### **Client Name:**

Silver/Petrucelli & Associates

# **Subject Property Location:**

Old Greenwich School, 285 Sound Beach Avenue, Greenwich CT **Project No.** 140265801

**Date** 13 April 2023 Photo No.

## **Direction Photo Taken:**

South

# **Description:**

Dumpster area and reported location of USTs "T1" and "T1R1" at the northern exterior of the school building



**Date** 13 April 2023 Photo No.

## **Direction Photo Taken:**

Northeast

# **Description:**

Reported location of UST "A1" at the western exterior of the school building



# Site Reconnaissance Photographs

### **Client Name:**

Silver/Petrucelli & Associates

# **Subject Property Location:**

Old Greenwich School, 285 Sound Beach Avenue, Greenwich CT **Project No.** 140265801

**Date** 13 April 2023 Photo No.

## **Direction Photo Taken:**

Northwest

# **Description:**

Playground at the southwestern exterior of the school building



**Date** 13 April 2023 Photo No.

## **Direction Photo Taken:**

Northeast

# **Description:**

Athletic field and parking area to the west of the school building



# Site Reconnaissance Photographs

### **Client Name:**

Silver/Petrucelli & Associates

# **Subject Property Location:**

Old Greenwich School, 285 Sound Beach Avenue, Greenwich CT **Project No.** 140265801

Date Photo No.
13 April 2023 17

**Direction Photo Taken:** 

East

# **Description:**

Athletic field to the west of the school building



Date Photo No. 13 April 2023 18

**Direction Photo Taken:** 

East

# **Description:**

Parking area to the north of the school building



# Site Reconnaissance Photographs

### **Client Name:**

Silver/Petrucelli & Associates

# **Subject Property Location:**

Old Greenwich School, 285 Sound Beach Avenue, Greenwich CT **Project No.** 140265801

Date Photo No.
13 April 2023 19

**Direction Photo Taken:** 

East

# Description:

Pad-mounted transformer at the northern exterior of the school building



DatePhoto No.13 April 202320

## **Direction Photo Taken:**

West

# **Description:**

Running water in the western portion of the subject property



# Site Reconnaissance Photographs

### **Client Name:**

Silver/Petrucelli & Associates

# **Subject Property Location:**

Old Greenwich School, 285 Sound Beach Avenue, Greenwich CT **Project No.** 140265801

**Date** 13 April 2023 Photo No.

# **Direction Photo Taken:**

West

# **Description:**

Undeveloped area in the western portion of the subject property



**Date** 13 April 2023 Photo No.

## **Direction Photo Taken:**

South

# **Description:**

Undeveloped area in the western portion of the subject property



# Site Reconnaissance Photographs

### **Client Name:**

Silver/Petrucelli & Associates

# **Subject Property Location:**

Old Greenwich School, 285 Sound Beach Avenue, Greenwich CT **Project No.** 140265801

DatePhoto No.13 April 202323

**Direction Photo Taken:** 

West

# **Description:**

Northern adjoining church (38 West End Avenue)



DatePhoto No.13 April 202324

**Direction Photo Taken:** 

West

# **Description:**

Northern adjoining residential properties



# **Site Reconnaissance Photographs**

### **Client Name:**

Silver/Petrucelli & Associates

# **Subject Property Location:**

Old Greenwich School, 285 Sound Beach Avenue, Greenwich CT

Project No. 140265801

Date Photo No. 13 April 2023

# **Direction Photo Taken:**

Northeast

# **Description:**

Northern adjoining parking lot (no address)



Date 13 April 2023 Photo No.

## **Direction Photo Taken:**

North

# **Description:**

Northern adjoining realty/law office (279 Sound Beach Avenue)



# Site Reconnaissance Photographs

### **Client Name:**

Silver/Petrucelli & Associates

# **Subject Property Location:**

Old Greenwich School, 285 Sound Beach Avenue, Greenwich CT **Project No.** 140265801

Date Photo No. 13 April 2023 27

**Direction Photo Taken:** 

Northwest

# **Description:**

Northern adjoining CVS (225 Sound Beach Avenue)



DatePhoto No.13 April 202328

**Direction Photo Taken:** 

East

# **Description:**

Sound Beach Avenue and eastern adjoining tailor and drycleaner (280 Sound Beach Avenue)



# Site Reconnaissance Photographs

### **Client Name:**

Silver/Petrucelli & Associates

# **Subject Property Location:**

Old Greenwich School, 285 Sound Beach Avenue, Greenwich CT **Project No.** 140265801

Date Photo No.
13 April 2023 29

**Direction Photo Taken:** 

Southeast

# **Description:**

Eastern adjoining residential properties



**Date** 13 April 2023 Photo No.

**Direction Photo Taken:** 

Southwest

# **Description:**

Southern adjoining church (293 Sound Beach Avenue)



# Site Reconnaissance Photographs

### **Client Name:**

Silver/Petrucelli & Associates

# **Subject Property Location:**

Old Greenwich School, 285 Sound Beach Avenue, Greenwich CT **Project No.** 140265801

Date Photo No.
13 April 2023 31

**Direction Photo Taken:** 

Southwest

# **Description:**

South adjoining residential properties



DatePhoto No.13 April 202332

**Direction Photo Taken:** 

Northeast

# **Description:**

Western adjoining residential properties



Appendix D	Agency Records and Other Reports	

TRANSFER OF OWNERSHIP

Tax ID 426/038

Date

ADMINISTRATIVE INFORMATION

PARCEL NUMBER

Parent Parcel Number

Property Address SOUND BEACH AVENUE 0285

Neighborhood

111060 DISTRICT 6 S OLD GREENWICH [1]

Property Class

299 Exempt Commercial

Area 001 057 Corporation District 06 Section & Plat 356 Routing Number 7880W0051

Site Description

Topography:

Public Utilities:

Street or Road:

Neighborhood:

R-12 Single Fam 12,000  $^{1}_{\text{S1}}$  Residential Land Zoning: Legal Acres: 11.0500

TAXING DISTRICT INFORMATION

Jurisdiction 57 Greenwich, CT

Sewer, Electric

Land Type

-or-

VALUATION

70% Assessed

Actual Effective Frontage Frontage 11.0500

L

В

Rating Measured

Soil ID Acreage

Effective Depth

Table

-or-Square Feet

44109200

1.00 1077945.00 1077945.00

44109200

42307500

19296300

299

BP14: 14-3235, Updated Cafeteria A/C, \$150,000 BP15: 15-1750: nvc \$200,000 elec

BP18: 17-2187: \$100,000 Classroom Lights & Ceilings 18-1212; Part. Roof \$160,000

BP19: 19-2130: \$22,000 Remove Underground Oil Tank

DBA: Old Greenwich Elementary School GEN: Built 1902, 1950's, &1996.

P: 74 spcs VC: COST

Permit Number

Type

FilingDate Est. Cost Field Visit Est. SqFt

Supplemental Cards

TRUE TAX VALUE

19296300

Supplemental Cards TOTAL LAND VALUE

19296300

06-4503/S

101 FIELD POINT RD GREENWICH, CT 06830

TOWN OF GREENWICH

C/O FINANCE DEPT

LOT NO 13 5A SND BCH AVE W51

**EXEMPT** 

43884100

15388380

15330490

30718870

VALUATION RECORD

10/01/2017 10/01/2018 10/01/2019 10/01/2020 10/01/2021 10/01/2021 Assessment Year Reason for Change 2017 List 2018 List 2019 List 2020 List 2021 Prelim 2021 Final VALUATION 21983400 21983400 21983400 21983400 19296300 19296300 Market В 22125800 21900700 22125800 22125800 23011200 23011200

> 15388380 15388380 15388380 13507410 13507410 13507410 15488060 15488060 15488060 16107840 16107840 16107840 30876440 30876440 30876440 29615250 29615250 29615250

42307500

LAND DATA AND CALCULATIONS Prod. Factor

44109200

-or-Depth Factor Extended Influence Base Adjusted Rate Rate Value Factor

11911300 B 80% F -10%

Value

of 1

10/01/2022

2022 List

19296300

23011200

42307500

06-4503/S

Rounded Total

TOTAL VALUE

Total Exterior Features Value

Depreciated Ext Features

Total Before Adjustments

Neighborhood Adjustment

OMP

OMP

Property Class: 299

14751100

12220

4640

14770

7382930 50.00

14765870

22148800

16860

# SOUND BEACH AVENUE 0285

### Item Description Units Cost Total Pct M & S Cost Database Date: 07/2020 Base Cost 70242 181.51 12749544 Exterior Walls 70242 33.78 2372979 Heating & Cooling 71742 23.98 1720253 Basic Structure Cost 70242 239.78 16842776 Physical 0.00 2091697 12.42 0 Depreciated Cost 70242 210.00 14751079

0

325

112

0.00

37.60

41.43

# IMPROVEMENT DATA

# PHYSICAL CHARACTERISTICS U Yes 0 7717 15657 15657 0 38928 15657 15657

ROOFING

WALLS

Frame

Brick

Metal

Guard

FRAMING

Wd Jst

F Res

Heat A/C

Slate/Tile

Yes

0 31211

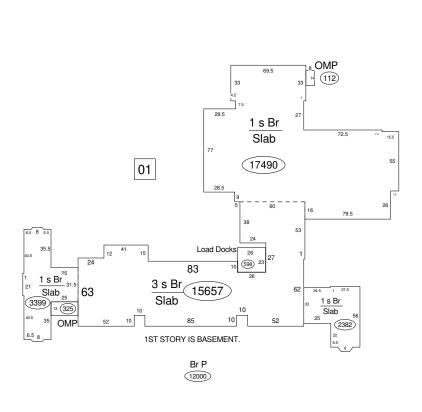
HEATING AND AIR CONDITIONING

0

Yes

0

0 1500



(LCM: 150.00)

							(=====
SPECIAL FEATURES			SUMMARY C	F IMPROVEM	ENTS		
Description Value	ID Use	Stry Const Hgt Type Grade	Year Eff Const Year Cond			puted PhysObsolMarke lue Depr Depr Adj	
C : Remod 2013	C SCHCLASS 01 PAVING 02 LOADDOCK 03 BRP	0.00 Goc 0.00 85 Goc 3.50 6 Avg 0.00 Exe	d 1996 1996 AV 1975 1985 AV	0.00 N 2.90 N 25.80 N 0.00 N	0.00 38928 5.45 55000 38.70 23 DIA 0.00 0	23140 45 0 1	.50 100 2214880 .00 100 20980 .00 100 1270 .00 100 63990
	Data Collector	r/Date Apprai	.ser/Date	Neigh		plemental Cards AL IMPROVEMENT VALUE	23011
	TD 11/30/2018	TOG 1	.0/01/2021	Neigh	111060 AV	III IOTEMI VALOE	23011



# **File Request Form**

Requestor Name: Elyssa Schwendy Company Name: Langan CT Address: 555 Long Wharf Drive, New Haven CT 06511 Phone Number: 860-930-3689			Date: 14 Ma	IICII 2023		
Facility/Co Name: Old Greenwich School Address: 285 Sound Beach Avenue Town: Greenwich	X REM X OCS X PER	☐ IND  【 COR ☐ PRG	☐ P5 <b>X</b> HAZ ☐ SII	☐ ORD  X SOL ☐ PIQ	SW UST	
Facility/Co Name:	X REM X OCS X PER	☐ IND  X COR ☐ PRG	☐ P5 <b>X</b> HAZ ☐ SII	☐ ORD  X SOL ☐ PIQ	☐ SW X UST X TCR	
Facility/Co Name:	X REM X OCS X PER	☐ IND  X COR ☐ PRG	☐ P5 X HAZ ☐ SII	☐ ORD  X SOL ☐ PIQ	SW UST TCR	
Facility/Co Name:	X REM X OCS X PER	☐ IND  【 COR ☐ PRG	☐ P5 <b>X</b> HAZ ☐ SII	☐ ORD  X SOL ☐ PIQ	☐ SW ※ UST ※ TCR	
Facility/Co Name:	X REM X OCS X PER	☐ IND  IX COR ☐ PRG	☐ P5 <b>X</b> HAZ ☐ SII	☐ ORD  SOL ☐ PIQ	☐ SW ※ UST ※ TCR	
Facility/Co Name:Address: _205 Sound Beach Avenue Town: _Greenwich	X REM X OCS X PER	☐ IND  X COR ☐ PRG	☐ P5 <b>X</b> HAZ ☐ SII	☐ ORD  X SOL ☐ PIQ	☐ SW X UST X TCR	
Facility/Co Name: Address: Town: Comments:	☐ REM ☐ OCS ☐ PER	☐ IND ☐ COR ☐ PRG	☐ P5 ☐ HAZ ☐ SII	☐ ORD ☐ SOL ☐ PIQ	☐ SW ☐ UST ☐ TCR	
						_

**REM** - Remediation

**ORD** – Water Orders

OCS - Oil & Chemical Spills Reports

**COR** - Oil & Chemical Spills Correspondence

**PER** – Air Permits

**PRG** – Air Enforcement

**STK** – Air Stack Tests

IND - Industrial Water Corr'dence Files

**SW** – Stormwater Correspondence Files

SOL - Solid Waste

PIQ - Air Pre-Inspection Questionnaire

**OB** – Air Open Burning

CRA – CT Resource Recovery Authority
SII – Gas Station Vapor Recovery

**P5** – Water Industrial Survey

**HAZ** – Hazardous Waste

**UST** – Underground Storage Tanks **TCR** – Tank Closure Report

SS - Sub-Surface

WPA -Water Perm Application

**DMR** - Discharge Monitoring

Reports



# STATE OF CONNECTICUT DEPARTMENT OF ENVIRONMENTAL PROTECTION

STATE OFFICE BUILDING

HARTFORD, CONNECTICUT 06115



August 30, 1983

Mr. Michael Botticello Sanitary Refuse Company Perrett Place Manchester, CT 06040

Dear Mr. Botticello:

This letter is to authorize the disposal of asbestos pursuant to Section 19-524-6 (1) of the Administrative Regulations of the Department of Environmental Protection, Solid Waste Management Unit, and Section I (a) of Connecticut Public Act No. 79-605.

The asbestos must be disposed of in accordance with requirements as set forth in the Department of Environmental Protection, Hazardous Materials Management Unit's "Guidelines For The Land Disposal Of Asbestos Waste At Solid Waste Disposal Areas", and as set forth in this letter.

Only 'Asbestos from the following generator, hauler, and source shall be accepted for disposal in the NORCAP landfill.

ary Refuse Company tt Place ester, Conn.
sed of:
Quantity: 42yd <sup>3</sup>

The following special requirements must be met:

This authorization is only valid during the following time period:

for indicated quan only.

1) As per our Department's guidelines.

Any questions concerning this authorization should be addressed to the Hazardous Wast nagement Section (203) 566-5712.

Verystruly yours, lead of Stephen W. Hitchcock

Director

Hazardous Materials Management Unit

KPV: mv

C. Kurker - Solid Waste Unit, Director









# STATE OF CONNECTICUT DEPARTMENT OF ENVIRONMENTAL PROTECTION

STATE OFFICE BUILDING HARTIORD, CONNECTICUT 06115



August 31, 1983

Mr. Michael Botticello Sanitary Refuse Co. Perrett Place Manchester, CT 06040

Dear Mr. Botticello:

This letter is to authorize the disposal of asbestos pursuant to Section 19-524-6 (1) of the Administrative Regulations of the Department of Environmental Protection, Solid Naste Management Unit, and Section I (a) of Connecticut Public Act No. 79-605.

The asbestos must be disposed of in accordance with requirements as set forth in the Department of Environmental Protection, Hazardous Materials Management Unit's "Guidelines or The Land Disposal Of Asbestos Waste At Solid Waste Disposal Areas", and as set forth in this letter.

Only Asbestos from the following generator, hauler, and source shall be accepted for disposal in the NORCAP landfill.

ienerator	
-----------	--

Old Greenwich School Greenwich, Conn.

llauler: Sanitary Refuse Company

Perrett Place

Manchester, CT 06040

ource:

ceilings/walls

Only the following type and quantity of asbestos may be disposed of:

ype:

blown insulation

Quantity: 42yd3

This authorization is only valid during the following time period: for indicated quant The following special requirements must be met: only.

1) As per our Department's guidelines.

Any questions concerning this authorization should be addressed to the Hazardous Waste agement Section (203) 566-5712.

Stephen W. Hitchcock

Director

Hazardous Materials Management Unit

KV:mv

C. Kurker - Solid Waste Unit, Director







MAILING	S NAME A		OLD GREE	NWI	CH SC	CHOOL.				AND STR	NEARESTI	NTERSE	CTING STREET		CITY	OR TOW	V	ich			CT	Z) cone	47 " 73	3 34 04 "
ACILITY O	ADDRESS	ND NA	ME			of Educat	ior	n	NO.	AND STRE	er Building, 290 Green		er Driv		CITY (	ld Gr Green					CT	16830	TELEPHO	625-7400
	OWNER	NAI	SAME							AND STR					CITY	OR TOWI	٧				-		TELEPHI (	ONE
	OWNER			PRIVA	TE	☐ STAT	E	5	J MUNI	CIPAL	FEDERAL	(G.S.A	. No				_).				STATE	ZICODE		
RSON	R/CONTAI	CT NAA	Fred Kr	eute	er				NO.	and stre	Facilities Dept yer Building, 290 Green	nwich	n Avenu	e		or town				17 IN	CT	1	203	) 625-7437
K ID.	DATE OF	Z CTANCY rears)	TOTAL	IN USE	ABANDONED IN PLACE	EST. QUANTITY LEFT STORED (if any). (Gals.)	MOVED	DATE TANK LAST USED (Mo./Yr.)	PRODUCT O EL	PE OF TENTS	14. CONTENTS-  CHEMICAL NAME OF PRINCIPAL SUBSTANCE (not trade name.)	15. CO	RGLASS WASTIC ASTIC STRIP	o list A)	CALINED OSMINO	CATHODIC 91 PROTECTION	COATED/ WRAPPED F 12	CATHODIC XX Z		CONSTRUCTION AND MATERIAL (See list A) O O	NG SYS	B. DATE OF NSTALLATION OR REPUCEMENT	MONITORING SYSTEM (Specify type	19. FAILURE DETERMINATION CONDUCTED? (If "YES", enter DATE" and attach results). (If "NO", enter "NO")
ple	5/75	30	5000	X					X		Heating fuel #2		X		X				H	3	H	5/75	U	NO
ple	7/60	-	8000				X	8/78		X	I, I, I, - Trichloroethane CAS #79016	X			X				E	7	W	7/60	U	
R1 8	8/90	30	5000	X					X		Heating Fuel #2	х		X		X	X	X	The second second		C,E	8/90	I,K,Q,	R
																			I,K, Q,R					
											OUP													
									EPU	37 6	1091													
									JU	150	NED													
									R	ECE														
																00	OLONIA						The state state	UED.
		SKETC	H OF TANKS	AND	LOCATI	ON? YES					22. CERTIFICATION: I certify under per and am familiar with the information submitted	enalty of	law that I have	personally documen	examined ts and tha	d	-		1	9	9	1	b. DATE SIGN	NED -17-91
K	YOU A	DATE OF INSTALLATION (Mo./Yr.)  DIE 5/75  DIE 7/60  RI 8/90  YOU ATTACHED: MMENTS:	DATE OF INSTALLATION (Mo./Yr.)  DIE 5/75 30  DIE 7/60 -  RE 8/90 30  YOU ATTACHED SKETCHMENTS:	DATE OF INSTALLATION (Mo./Yr.)  DIE 5/75 30 5000  RI 8/90 30 5000  AND SETCH OF TANKS	DATE OF INSTALLATION (Mo./Yr.)  DATE OF INSTALLATION (Mo./Yr.)  DIE 5/75 30 5000 X  DIE 7/60 - 8000  RI 8/90 30 5000 X  YOU ATTACHED SKETCH OF TANKS AND INMENTS:	DATE OF INSTALLATION (Mo./Yr.)  DIE 5/75 30 5000 X  DIE 7/60 - 8000  RI 8/90 30 5000 X  YOU ATTACHED SKETCH OF TANKS AND LOCATION (MENTS:	DATE OF INSTALLATION (Mo./Yr.)  DATE OF INSTALLATION (Mo./Yr.)  DIE 5/75 30 5000 X  DIE 7/60 - 8000  RI 8/90 30 5000 X  POU ATTACHED SKETCH OF TANKS AND LOCATION? YES  WMENTS:	DATE OF INSTALLATION (Mo./Yr.)  Date 5/75 30 5000 X  Date 5/760 - 8000 X  RI 8/90 30 5000 X  POUR ATTACHED SKETCH OF TANKS AND LOCATION? YES  WHENTS:	DATE OF INSTALLATION (Mo./Yr.)  DATE OF INSTALLATION (Mo./Yr.)  DIE 5/75 30 5000 X  DIE 7/60 - 8000 X  8/78  8/90 30 5000 X  POUL ATTACHED SKETCH OF TANKS AND LOCATION? YES  WMENTS:	DATE OF INSTALLATION (Mo./Yr.)  DATE OF INSTALLATION (Gals.)  DATE CAPACITY (Gals.)  DATE CAPACITY (Gals.)  DATE CAPACITY (Gals.)  DATE TANK LAST USED (H any).  Gale 5/75 30 5000 X  X 8/78  R 8/90 30 5000 X  X 8/78  YOU ATTACHED SKETCH OF TANKS AND LOCATION? YES	DATE OF INSTALLATION (Mo./Yr.)  DATE OF INSTALLATION (Mo./Yr.)	TOTAL  TOTAL  TOTAL  TOTAL  CAPACITY  (Gols.)  DATE  TOTAL  CAPACITY  (Gols.)  DATE  TOTAL  CAPACITY  (Gols.)  DATE  TOTAL  CAPACITY  (Gols.)  DATE  TANK  LAST  USED  UND  DATE  TANK  LAST  LAST	TOTAL CAPACITY (Gols.)  Date of INSTALLATION (Mo./Yr.)  Date of INSTALLATION (Gols.)  Date of INSTALLATION (Enter C.A.S. No., If known)  Date of Ins	TOTAL CAPACITY (Gols.)  DATE OF INSTALLATION (Mo./Yr.)  Sets. Quantity (Gols.)  DATE OF INSTALLATION (Mo./Yr.)  Sets. Quantity (Gols.)  DATE OF INSTALLATION (Gols.)  DATE (Instruction and Installation (Installation (Installati	DATE OF INSTALLATION (Mo./Yr.)  DATE ON THE OF INSTALLATION (Mo./Yr.)  DATE OF INSTALLATION	TID. DATE OF INSTALLATION (Mo./Yr.) TOTAL CAPACITY (Gols.) TOTAL CAP	TIG. THE IZE. TOTAL CAPACITY (Gols.)  DATE OF INSTALLATION (Mo./Yr.)  DATE OF INSTALLATION (Mo./Yr.)  DATE OF INSTALLATION (Gols.)  DATE OF INSTALLATION (Go	TOTAL CAPACITY (Gels.)  DATE CONTENTS (Gels.)  DATE CAPACITY (Gels.)	DATE OF INSTALLATION (Mo./Yr.)  DATE OF INSTALLATION (Gol.)  DATE OF INSTA	DATE OF INSTALLATION (Gelt.)  DATE O	TOTAL CAPACITY (Geh.)	DATE OF TOTAL CAPACITY (Geh.)  DATE OF INSTALLATION (Geh.)  DATE OF INSTAL	TOTAL CAPACITY (Gel.)  DATE OF	13   175 OF   13   15   15   15   15   15   15   15



# मिरिधिति प्राणिति प्राणिति ।

Tanks For All Purposes • General Steel Plate Construction 

1850 STEINWAY ST. • LONG ISLAND CITY, N.Y. 11105 718-274-3700

# 30 Year Limited WARRANTY

The below listed underground AT-5 Epoxykote Cathodic Protected fuel tank is warranted against failure due to defective materials and workmanship for a period of (1) year after delivery date to the job site. In addition the tank is also warranted against failure due to exterior corrosion caused by reaction with the surrounding soil environment for a period of (30) years after delivery date to the job site.

The tank must be installed in accordance with the applicable local codes and regulations in effect and installation guidelines supplied with the tank. In the event of a suspected tank leak or failure, the purchaser must promptly inform us in writing so we can inspect the tank site prior to or during excavation, and the tank after it is excavated.

Our obligation under this warranty is limited to at our option:

a) repair of the original tank

b) delivery of a replacement tank of the same size and quality as the original tank

c) refund of the original purchase price

We are not liable for failure of the piping system connected to the tank, labor or other installation costs associated with the replacement tank, nor for any consequential damages to person or property resulting from or attributed to the failure of the tank system regardless of the cause of failure.

No other limited warranty of any kind, expressed and or implied which exceed the aforesaid obligations are hereby disclaimed and excluded from this agreement.

(3) Und. 5,000 gal. 96" dia. AT-5 Double Wall Arnie's Plbg. Htg. TANK SIZE & SERIAL NUMBER

J-370466, J-370468 & J-370469

DELIVERED TO: 7/18 & 7/19/90 Schools in Conn.

DATE DELIVERED;

PURCHASER:

135 Island Brook Ave

Bridgeport, Ct. 06609

BY: Neil A. Wegman Neil H. wegman

General Manager

7/18 & 7/19/90

OGOES 681

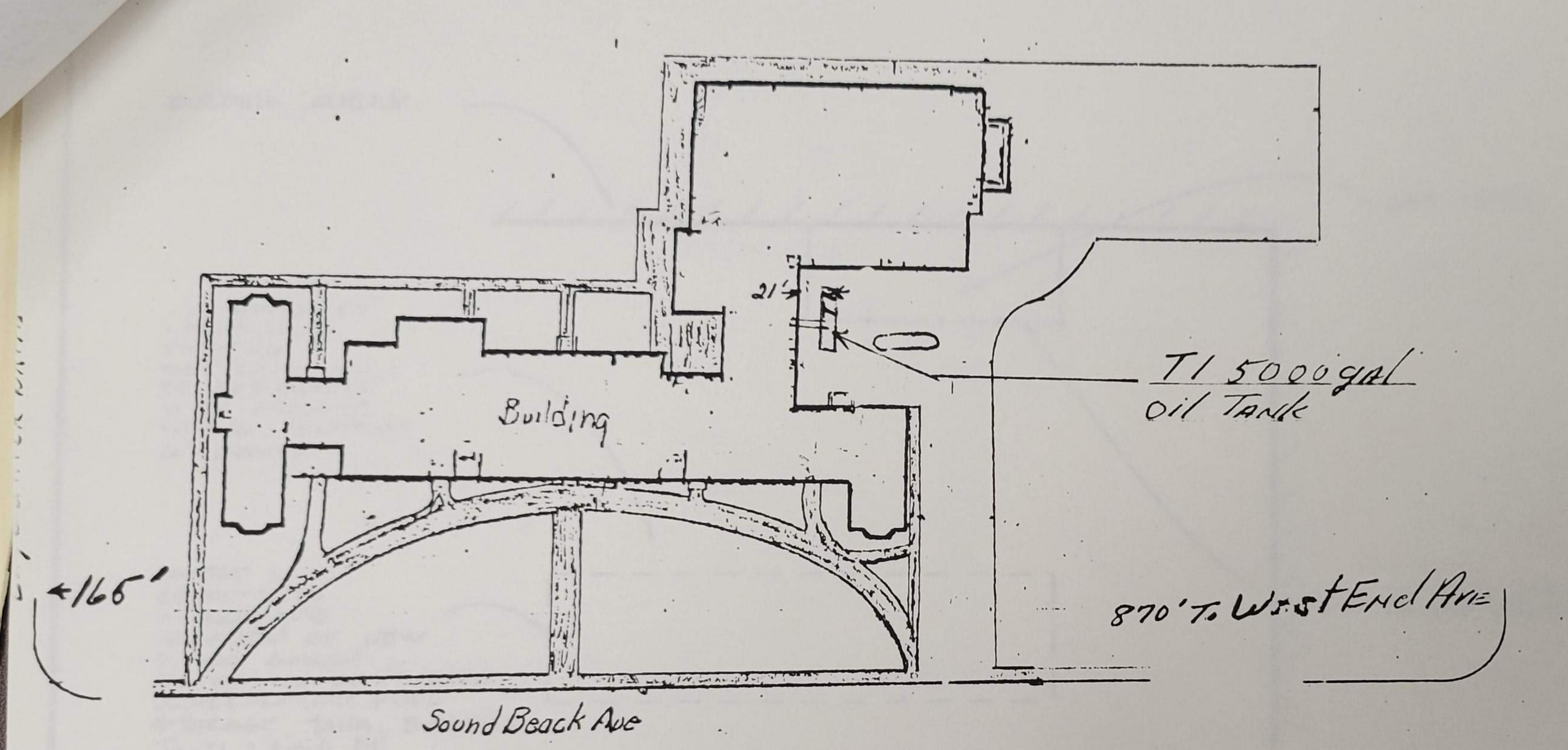
WICH SCHOOL

ND BEACH AVENUE

REENWICH, CT.

LONGITUDE: 73 34' 04"

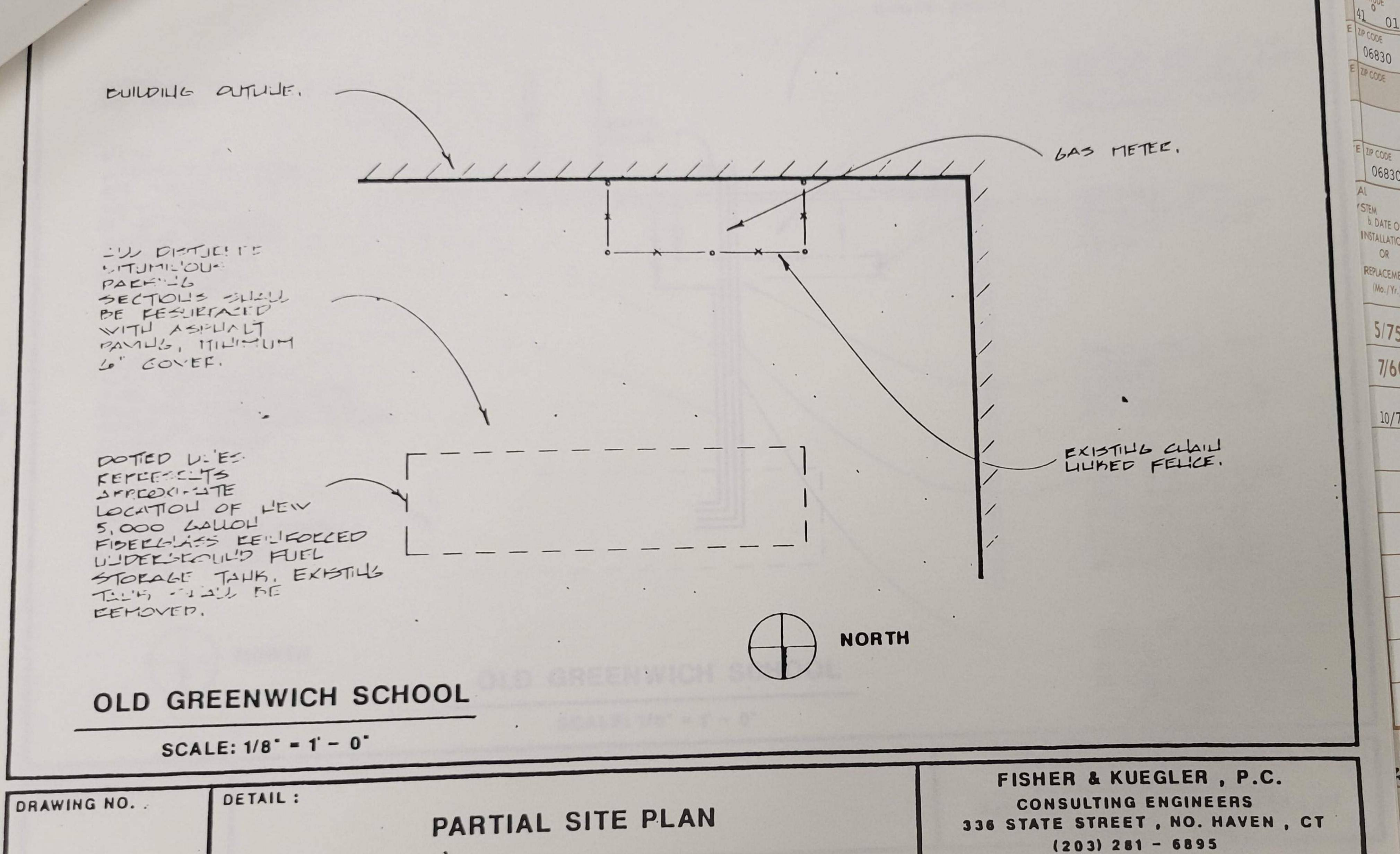
LATITUDE: 41 01' 47



NC

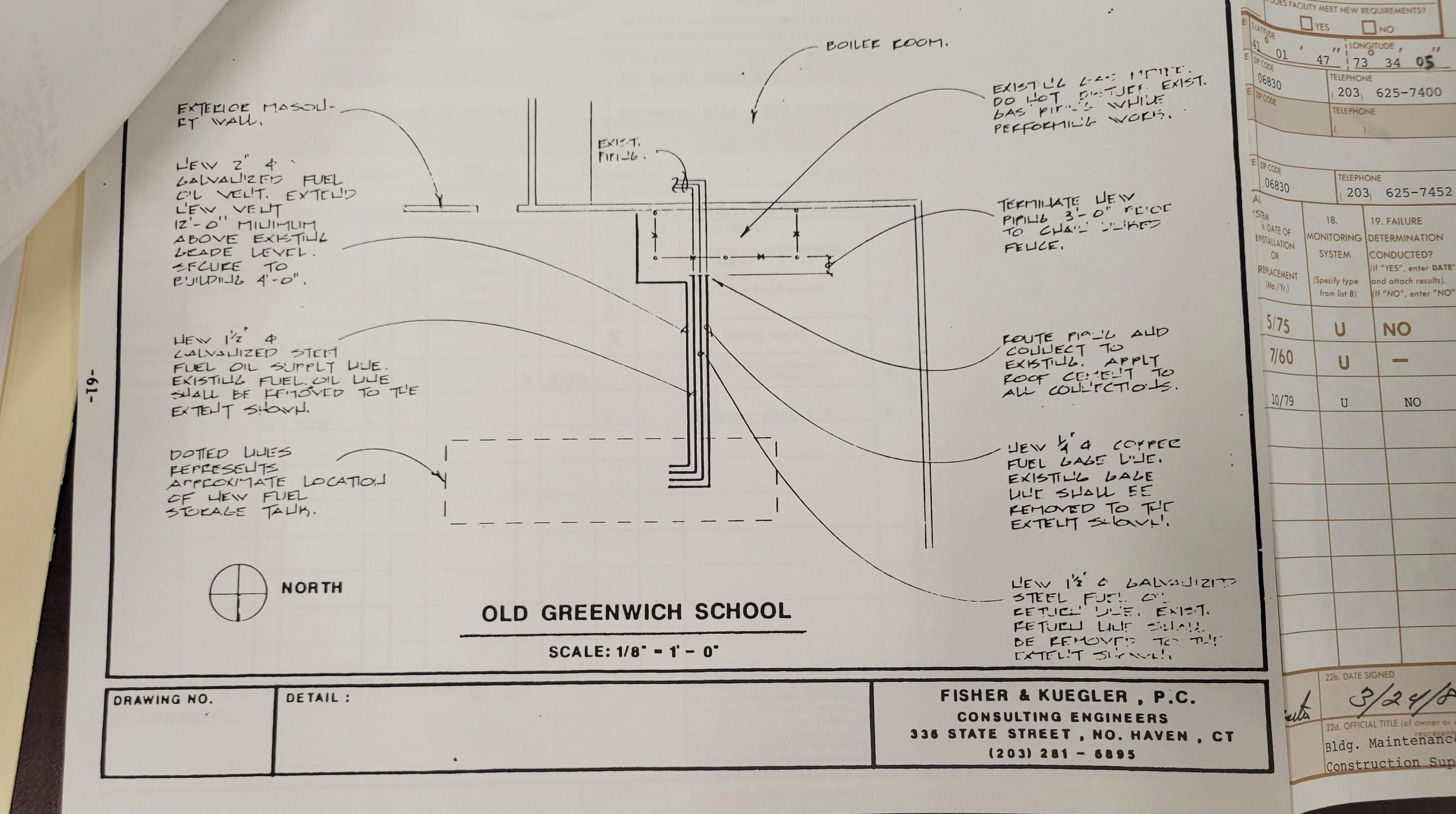
Old Greenwich School

OR STATE		
	A. SITE I.D.	
ATE RCVD BY D.E.P	C. DATE ENTERE	ED
7-86		
E DOES FA	CILITY MEET NEW	REQUIREMENTS?
5. LATITUDE	YES	NO
41 01	, ,,,	NGITUDE, D.K.
SIP CODE	47 17	
06830	(203)	625-7400
ZIP CODE	TELEPHO	NE
	( )	
E ZIP CODE	TELEPHO	ONE
06830	203	
AL STEM	18.	19. FAILURE
b. DATE OF		DETERMINATION
INSTALLATION OR		CONDUCTED?
REPLACEMENT		(If "YES", enter DATE" and attach results).
(Mo./Yr.)		(If "NO", enter "NO")
5/70	11	010
5/75	U	NO
7/60	U	
10/79	U	NO
	22b. DATE SIGNE	D
1		24/26
:uta		
	22d. OFFICIAL III	ntenance &
	construct	tion Supervisor
	COIISCIUCI	CTOIL DUPCT VIDOL



A POVD BY D.E.P C. DATE ENTERED DOES FACILITY MEET NEW REQUIREMENTS? (203) 625-7400 TELEPHONE TELEPHONE 203 625-7452 19. FAILURE MONITORING DETERMINATION INSTALLATION SYSTEM CONDUCTED? (If "YES", enter DATE" REPLACEMENT (Specify type and attach results). from list B) (If "NO", enter "NO") 7/60 NO 10/79 Bldg. Maintenance &

Construction Supervisor



ORAGE STATE OF CONNECTICUT
Department of Environmental Protection A. SITE I.D. HAZARDOUS MATERIALS MANAGEMENT UNIT C. DATE ENTERED 165 Capitol Avenue, Hartford, CT 06106 TEL. 556-4630 E DOES FACILITY MEET NEW REQUIREMENTS? PLEASE TYPE. ALL THREE COPIES MUST BE LEGIBLE! Refer to INSTRUCTIONS FOR FILING NOTIFICATION before completing form. SITE NAME CITY OR TOWN NO. AND STREET NEAREST INTERSECTING STREET OLD GREENWICH OLD GREENWICH SCHOOL EDGEWATER DRIVE 285 SOUND BEACH AVE. TELEPHONE CITY OR TOWN NESS NAME AND NO. AND STREET 203 625-7400 Greenwich AILING ADDRESS Greenwich Board of Education Havemeyer Bldg., 290 Greenwich Avenue CITY OR TOWN NO. AND STREET FACILITY OWNER SAME PRIVATE X MUNICIPAL STATE FEDERAL (G.S.A. No. 8. TYPE OF OWNER TELEPHONE CITY OR TOWN 06830 OPERATOR/CONTACT NAME NO. AND STREET 203 625-7452 Greenwich 17. INTEGRAL Havemeyer Bldg., 290 Greenwich Avenue 9. PERSON FRED KREUTER 16.PROTECTION PIPING SYSTEM 19. FAILURE 13. TYPE OF 14. CONTENTS-15. CONSTRUCTION 11a. 12 b. STATUS 1 b. DATE OF EXTERNAL MONITORING DETERMINATION MATERIALS CONTENTS TOTAL TANK ID. DATE OF CHEMICAL NAME OF PRINCIPAL EST. QUANTITY CONDUCTED? SUBSTANCE CAPACITY (not trade name.) (If "YES", enter DATE" (Gals.) (Specify type and attach results). (Enter C.A.S. No., If known) from list B) (If "NO", enter "NO") 5/75 Heating fuel #2 NO Example 5/75 30 5000 X 7/60 CAS #79016 7/60 - 8000 X 8/78 10/79 NO HEATING FUEL # 2 15 5000 7/50 22a. SIGNATURE 20. HAVE YOU ATTACHED SKETCH OF TANKS AND LOCATION? X YES 22. CERTIFICATION: I certify under penalty of law that I have personally examined and am familiar with the information submitted in this and all attached 21. COMMENTS: documents and that based on my inquiry of those individuals immediately responsible for obtaining the information, I believe that the submitted information is true, accurate and complete. Penalties: any owner who knowingly fails to notify shall be Bldg. Maintenance & subject to a civil penalty not to exceed \$10,000 for each tank for which notification 22c. NAME (Type or Print) is not given or for which false information is submitted. Frederick Kreuter Construction Supervisor

COPY 1: SEND TO DEP: 165 CAPITOL AVE. HARTFORD, CT 06106

LONGITUDE: 73 34' Q4" NWICH SCHOOL JUND BEACH AVENUE LATITUDE: 41 01' 47" GREENWICH, CT. I THE WAY TO THE PERSON WITH A PROPERTY OF THE PARTY OF THE 870'TO WISTENd AME

Old Greenwich School

#504ET1316

DEPARTMENT OF ENVIRONMENTAL PROTECTION
UNDERGROUND STORAGE FACILITIES TRACKING SYSTEM
DOCUMENT NUMBER CROSS REFERENCE

AGE:

16

SITE-ID: 057-04748

LATEST DOCUMENT NO:87302446
LATEST NOTIFICATION NO:002

GRID-X:000001

EXPIRATIONS FROM: 01-1950 THRU: 11-1988

BASIN: 999999 NO LAT/LONG

NO:002 GRID-Y:000001 PROPRIETARY?:N

LONGITUDE DEGREES: 073
MINUTES: 45
SECONDS: 59

LATITUDE DEGREES: 042
MINUTES: 15
SECONDS: 59

COMMENT: HF2

[LOCATION] NAME: OLD GREENWICH SCHOOL [OWNER] NAME: GREENWICH BOARD OF EDUCATION

STREET: 00285 SOUND BEACH AVE.

INTERSECT STREET: EDGEWATER DRIVE

CITY/STATE/ZIP: GREENWICH CT 06830-0000

CITY: GREENWICH PHONE: 203-625-7400

[BUSINESS] NAME: GREENWICH BOARD OF EDUCATION [CONTACT] NAME: FRED KREUTER

STREET: 00290 GREENWICH AVENUE STREET: 00290 GREENWICH AVENUE

CITY/STATE/ZIP: GREENWICH CT 06830-0000 CITY/STATE/ZIP: GREENWICH CT 06830-0000 PHONE: 203-625-7452

PREVIOUS NOTIFICATION/DOCUMENT NUMBERS:

001/87302445 002/87302446 003/87302333 004/87302334 005/87302335 006/87302336 007/87302337

[-----TANK DATA-----]

INSTALL LIFE LAST USED CONSTRUCT [--PROTECTION--] PIPING MONITOR MM-YY YRS CAPACITY USE STORED MM-YY CONTENTS CAS# MATERIAL INTRL EXTRL PIPE MM-YY SYSTEM

TANK MM-YY YRS CAPACITY USE STORED MM-YY CONTENTS CAS# S 1 H 7 10-79 U 07-70

# STATE OF CONNECTICUT DEPARTMENT OF ENVIRONMENTAL PROTECTION

GREENWICH BOARD OF EDUCATION
290 GREENWICH AVENUE
GREENWICH CT 06830

RE: Old Greenwich School

Dear UST owner/operator:

The following questionnaire should be completed as part of a joint state and federal compliance monitoring project. Please answer as accurately as possible all of the following which pertains to your particular UST site. Please be advised that the information herein provided will be compared with those data currently maintained as part of the Connecticut DEP/ Federal Environmental Protection Agency data management system. Please make as many copies of this form as needed.

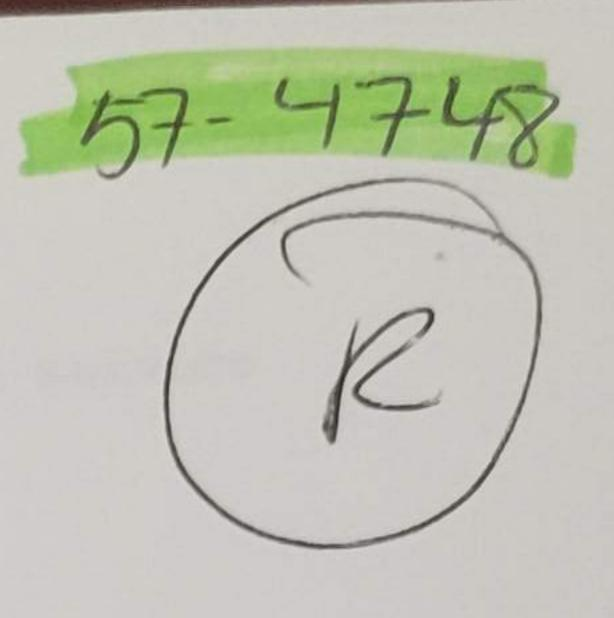
1) If you own ONLY heating fuel tanks for on-site consumptive use, please check here and

return this letter.			
2) How many UST(s) are in service at this site in total (including	g heating fuel	tanks for on-	-site
consumptive use)?			
How many are heating fuel tanks?			
Heating fuel tanks used for on-site consumption only are exempt from t	the rest of this	survey.	
Use one row vertically for each tank /container that is part of the facilit	y being report	ed.	
3) What are the tank I.D.'s?			
(as previously registered with CT DEP and EPA)			
4) What was the date of installation for each of your tanks?			
5) What do these tanks contain? C=hazardous materials			
G=gasoline, D=diesel fuel, W=waste oil			
6) What is the total capacity of these tanks (in gallons)?			
7) What type of UST(s) do you have? F= fiberglass, S=Steel, C= steel clad and cathodic protection O=other (please explain)			
8) Which of the following leak detection options are being used?			
a) inventory control (gauging / weekly reconciliation with water paste test) and annual failure determination			
b) double walled UST-interstitial monitoring			
c) automatic tank gauging (eg. Veeder root system)			
d) approved installation and monthly monitoring of			
ground water wells			
e) approved installation and monthly monitoring of			
"vapor sniffing" wells			
f) Manual tank gauging as defined in 22a-449(d)-104(e)2			
for UST systems ≤ 2000 gallons			
9) Do you have pressurized piping or suction			
piping? P = pressurized: S = suction			

10) Do you perform release detection o	n piping'?	
What kind and when?		
UST systems MUST be upgraded as survey and remediation, if necessary 13, please put a 'P' for upgrades that made prior to the 1998 deadline. (Pl	t have already been made a	and an 'F' for upgrades to be
11) Spill protection provided by a catchi	ment basin	
AND		
overfill protection provided by an avalarm, or ball float valve		
(See UST Regulations Sec.22a-449	(d)-102(a)(5))	
a) steel tank has corrosion resistant correction	ating and	
b) tank made of noncorrodible materia	1	
(such as fiberglass) (See UST Regulations Sec. 22a-449		
13) Corrosion protection for piping prov		
steel piping with a corrosion-resistar	nt coating and	
cathodic protection		
(See UST Regulations Sec. 22a-449		
14) Will you be or are you now in compare for spill, overfill, and corrosion prot		
If you decide not to upgrade your existing close the UST system. If you subsequent meet all the regulatory requirements for Failure to legally upgrade or to close appreports with sampling data) will be view environmental law.	ly install a new UST system installations after Decemb plicable UST systems (incl	er 22, 1998. uding submission of closure
Joseph Decom	128/95	202 625 7452
Signature	ate	Telephone
Please return this letter to:	Please return this	letter by:
Department of Environmental Protection Waste Management Bureau		
79 Elm Street	SFP	0 6 1995
Hartford, CT 06106 ATTN: Kelly Mo		
If you have any questions, please contact	this office at (203) 424-33	374.

Y A	UNDI	ERGROUI LITY NOT	ND S	STORAGI	E	2. PG	of	CTICU	DEPARTAGE		UN	STATE OF CONNECTICUT  Department of Environmental Prote  IDERGROUND STORAGE FACILITIES	ction	AM		THE WAY	6	~	3		FOR STATE AGENCY USE ONLY	Y A	DATE ENTER	5/07	
HE CLOON	<b>S</b> a.	FIRST	N		SITE	I.D.	OS EMMINIS		Now Now			Bureau of Waste Management 79 ELM STREET, Hartford, CT 0610 TEL. (860) 424-3374	6-5127		26	Character		O GR	DCOORDINA	ATES		FACILITY	MEET NEW RE	QUIREMENTS?	
	ь. Х	SUBSEQUENT	T V	(if checked, enter no.)	5	7-4	146	MENT	AL PROTE			YPE OR PRINT. ALL THREE COPIES UCTIONS FOR FILING NOTIFICATION	l before	completing form.		CITY OR	TOWN	nWir	h	STATE	5 LATITUE	Y	ES [	] NO	
4	4. OF FA	OF FACILITY Old Greenwich School  NAME AND NAME							28	NO. AND STREET  285 Soundbeach Ave Edgewater Drive							ch	1	CT	CT 41° 01' 47" 73° 34' 04" STATE ZIP CODE TELEPHONE					
1	6. MAILIN	ESS NAME AN	NAN	reenwi	ch	Boar	d of Edu	ıca	tion		290 Greenwich Avenue					Greenwi					D6830	20		25- 7450	
E	7. FACILI	TY OWNER	S	ame																).			)		
SEC		FOWNER	MALA		RIVA	TE	STA	TE		- 1	MUNI		EDER	AL (G.S.A. N	0	CITY OF	RTOWN			STAT	E ZIP CODE	Т	ELEPHONE		
	9. PERSO												15.00	NSTRUCTION		16. NTERNA	PROTE	CTION b. ET	ERNAL	1	17. INTEGRAL	18.	)	19. FAILURE	
	10.	11a.	11b.	12a.			12b. STATUS				PEOF	14. CONTENTS	MA	TERIALS	<u>a. II</u>	NTERNA	NO	03	NOI	St A)	PIPING SYSTEM b. DATE OF	MON		CONDUCTED?	
	TANK I.D.	DATE OF INSTALLATION (Mo./Yr.)	E EXPECTANCY (# of years)	TOTAL CAPACITY (Gals.)	IN USE	BANDONED IN PLACE	EST. QUANTITY LEFT STORED (If any) (Gals.)	EMOVE	TANK	OIL/PETRO- EUM PRODUCT	CHEMICAL	CHEMICAL NAME OF PRINCIPAL SUBSTANCE (not trade name) (Enter C.A.S. No., if known)	STEEL	FIBERGLASS REINFORCED PALSTIC OTHER- (Specify from List A)	LINED	UNLINED	PROTECTION	COATEL	PROTECT OTHER (Specify fr	CONSTRUCTIC MATERIAL (See L	OR REPLACEME (Mo./Yr.)	ON SY ENT (Sp		If "YES", enter "DATE" and attach results). (If "NO", enter "NO")	
	Example	5/75	30	5000	X	4				X		Heating fuel #2		X		X				1 3			U	NO	
	Example	7/60	_	8000				X	8/78		X	I,I,I, - Tricloroethane CAS #79016	X			X				E /	W 7/60		U		
	T1		30	5000	X					Χ		Heating Fuel #2	X		X		X	X	X B	, C :	3 C.D 12	2/06	I,K,G	, R	
	11																			I,K					
												PA								Q,R					
												By. M.													
												Store Con May 3 1	3												
												Tankendals Ma	(0)												
												TORCOMO!	oce me,					210111			1	22b.	DATE SIGNE	1	
21.	COMME	NTS:					ent CP &		iping	g Up		22. CERTIFICATION: I certify under and am familiar with the information submit based on my inquiry of those individuals implemented that the submitted information is Penalties: any owner who knowingly fails exceed \$10,000 for each tank for which no is submitted.	nediately true, acci	responsible for obta urate and complete	ining the	information	200	NAME (1	Type of Print	1	yene	22d	OFFICIALT	TLE (of owner or authorized representative).	
1	1011	D. NCN	21111							C	OP	Y 1: SEND TO DEP: 79 B	ELM S	T. HARTFOR	D, CT	0610	6	1 0000							





GREENWICH AVENUE
GREENWICH, CONNECTICUT 06830

(203) 625-7400

CERTIFIED MAIL R.R.R.

ROLF THORSTENSON Facilities Director

September 21, 1988

Mr. Scott Deshefy
Senior Environmental Analyst
Connecticut Department of Environmental Protection
122 Washington Street
Hartford, Connecticut 06106

RE: VARIANCE REQUEST GREENWICH BOARD OF EDUCATION Underground Tank Regulations (22a-449(d)-1)

Dear Mr. Deshefy:

The Greenwich Board of Education submits for your review and approval this variance request under sub-part (1) of Section 22a-449(d)-1 of the Regulations of Connecticut State Agencies.

# SUMMARY:

Aaron Environmental Specialists was contracted by the Town of Greenwich to perform hydrostatic "tightness" testing on public schools underground storage facilities. Tanks that pass such a test are defined by the Connecticut Department of Environmental Protection as being tight and thus not endangering the environment.

# REQUEST:

The Greenwich Board of Education requests that the Connecticut Department of Environmental Protection grant the approval of up to a three year extension for the abandonment and replacement of tanks that exceed 20 years of age as of November 1, 1988. Eight of a total of nine public school underground storage tanks have been tested and found to be tight. Twenty year old tanks that are to remain in service after November 1, 1988 are as follows:

LOCATION	SIZE (GAL)	CONTENTS	COMMENT
Central Jr. High School	5,000	No. 2 Oil	To Remain In Service
Old Greenwich School	5,000	No. 2 0il	To Remain In Service
North Street School	5,000	No. 2 0il	To Remain In Service
New Lebanon School	5,000	No. 2 Oil	To Remain In Service
Eastern Jr. High School	5,000	No. 2 0il	To Remain In Service
Hamilton Ave. School	5,000	No. 2 0il	To Remain In Service
Havemeyer Ave. Bldg.	5,000	No. 2 0il	To Remain In Service
Western Jr. High School	7,000	No. 2 Oil	To Remain In Service
Julian Curtiss School (*)	5,000	No. 2 Oil	Remove From Service

month for

Mr. Scott Deshefy

(\*) This tank has not passed a hydrostatic test, will be removed from service prior to November 1, 1988, and replaced.

VARIANCE REQUIREMENTS: Sub-Part L of Section 22a-449(d)1

(1) The commissioner may grant a variance or partial variance from one or more of the provisions of this section provided such variance will not endanger the public health, safety or welfare or allow pollution of the air, land or waters of the state. An application for a variance shall be submitted by the owner or operator on a form furnished or prescribed by the commissioner and shall include such information as he or she requires:

RESPONSE: The Greenwich Board of Education requests a variance to extend the useful life of eight of its underground tanks that exceed the 20 year life expectancy by up to three years beyond November 1, 1988. Tight tank certificates are enclosed for each of the eight tanks. This variance request is on the prescribed form to be used.

(2) Failure to supply all information necessary to enable the commissioner to make a determination regarding the application shall be cause for rejection of the application.

RESPONSE: Any additional information not contained herewith required by the Connecticut Department of Environmental Protection will be made available from either:

Rolf Thorstenson and Frederick Kreuter Greenwich Public Schools Havemeyer Building 290 Greenwich Avenue Greenwich, CT 06830 203-625-7436

or

Daniel R. Kogut
Environmental Manager
Aaron Environmental Specialists
772 South Main Street
Plantsville, CT 06479
203-628-9858

The Greenwich Board of Education requests a meeting with the Connecticut Department of Environmental Protection should additional information or changes in the application be required.

(3) In acting on a request for a variance, the commissioner shall balance the degree to which compliance with the requirement in question would create an undue hardship for the applicant, against the benefit to the environment and the public from the applicant's strict compliance with the requirement.

RESPONSE: Because of the number of tanks involved and the lack of financial resources in the 1988 fiscal year budget, it would be a hardship if strict compliance with the requirements of the law was mandated. A tightness certificate for each of the underground tanks is enclosed.

(4) The commissioner may reject an application for a variance as untimely if it is received less than ninety days prior to the required date of compliance for which the variance is sought or if the facility is not in compliance with the requirement for which the variance is sought.

RESPONSE: This application has been submitted after the necessary information to verify the integrity of the underground tanks has been obtained. Availability of qualified testing organization and school year calendar would not permit tank testing to occur other than during July and August.

(5) The commissioner may limit the duration of a variance and include in a variance any conditions which he or she deems necessary. A variance may be revoked or modified for failure to comply with any such conditions.

RESPONSE: The Greenwich Board of Education requests a three year extension for replacement of its 20 year old tanks for the purpose of obtaining necessary capital appropriation from the Town Finance Board. The Greenwich Board of Education requests that if conditions are to be added that it has the opportunity of meeting with the Connecticut Department of Environmental Protection.

The Greenwich Board of Education appreciates the Connecticut Department of Environmental Protection's consideration of this variance request. If there are any questions, please contact the undersigned.

2/

Rolf Thorstenson Facilities Director

RT:df

Enc. 8 Certificates of Compliance
cc: Aaron Environmental Specialists
School Facilities Unit, State Dept. of Education
Dr. Ernest B. Fleishman
Douglas Fainelli
Frederick Kreuter

(DISPLAY BY TANK) TEICATE OF COMPIA PRESENTED TO Greenwich Public Schools (COMPANY) FOR THE COMPLETION OF A PRECISION "TIGHTNESS" TEST ON AN UNDER-GROUND STORAGE TANK SYSTEM IN ACCORDANCE WITH LOCAL, STATE & FEDERAL REGULATIONS AND ORDINANCES. TEST METHOD HOrner EZY-Chek DATE OF TEST\_August 3, 1988 PLACE OF TEST \_\_ Old Greenwich School, Greenwich, Ct. DESCRIPTION OF TANK 5,000 gallon NO. 2 Oil Tank CONFIDENCE LEVEL 97% RESULT\_ Meets NFPA 329 Criteria AARON Environmental Specialists (CONTRACTOR) 772 South Main Street Tom McVeigh Plantsville, Ct. 06479 203-628-9858

# **Elyssa Schwendy**

**From:** Pratico, Christopher < Christopher. Pratico@greenwichct.org >

**Sent:** Tuesday, March 21, 2023 3:17 PM

**To:** Elyssa Schwendy

**Subject:** [External] F.O.I.A. - 285 Sound Beach Avenue - Old Greenwich School

Attachments: DOC.pdf; DOC000.pdf; DOC001.pdf; DOC002.pdf

Elyssa,

Attached please find information for UST's for the above mentioned property. We had no information on file of any hazardous spills or releases.

Chris Pratico Fire Marshal Greenwich Fire Department 15 Havemeyer Place Greenwich, CT 06830 203-618-8830

# TANK CLOSURE REPORT

SITE LOCATION:

Old Greenwich School

285 Sound Beach Avenue Old Greenwich, CT 06870

CLIENT:

Greenwich Public Schools

Havemeyer Building Attn: Dan Watson 290 Greenwich Avenue Greenwich, CT 06830

INVESTIGATOR:

Zachary Simmel, BS Arthur Morris, MS, LEP

PROJECT DURATION:

July 17, 2018

# INTRODUCTION

HYGENIX, Inc. was retained by Greenwich Public Schools to oversee the excavation and removal of one (1) 5,000 gallon out-of-service underground #2 heating oil storage tank (UST). The UST was located in an asphalt-paved parking area adjacent to the boiler room on the northern side of the building. Currently, the building is heated by natural gas.

Regulatory tank notification records on file at the Connecticut Department of Energy and Environmental Protection (CT DEEP) indicate the following:

Old Greenwich School -

Site ID No. 57-4748, size of tank 5,000 gallons,

Tank ID: T1R1; Date of installation 09/90

Greenwich Public Schools hired Connecticut Tank Removal Inc (CTR), an environmental excavation contractor, to remove the UST and HYGENIX, Inc. to collect confirmatory soil samples following the removal of the UST.

# **SCOPE OF WORK:**

The scope of the work included overseeing the removal of the underground storage tank and collecting confirmatory soil samples from the tank grave. HYGENIX staff was present to screen soil samples with a Mini-Rae Photoionization analyzer, collect soil samples from the base and sidewalls of the tank grave, submit representative samples to a state certified laboratory, provide verification of completeness of the work, and prepare a tank closure report.

# REMOVAL OF UST

Zach Simmel, a representative of Hygenix, was present on July 17, 2018 to monitor excavation activities, screen soils with a PID analyzer and to collect confirmatory soil samples. Upon Hygenix's arrival, asphalt and overburden soils over the top of the tank were already removed and the tank was being removed. As excavation proceeded, the soils were screened with a MiniRae 3000 Photoionization Detector (PID) with a 11.7 ev lamp. The analyzer is sensitive to volatile organic compounds and was used to assist with the screening and identification of any petroleum affected soil. The overburden material above the surface of the tank had no indication of any contamination. Upon unearthing the surface of the tank, CTR removed a section of the top of the tank and pumped the residual liquid product from the tank. According to Julio Garrachon, the Project Manager with CTR, approximately 5,000 gallons of liquid product was pumped from the tank. The tank and lines were then rinsed and cleaned.

The tank was then lifted from the tank grave by an excavator and inspected. There was no evidence of any staining on the exterior of the tank. The tank was in good condition with no visible evidence of any pinholes or leakage. The tank was a STI-P3 tank with a cathodic anode at each end. Soils around the tank, each sidewall and the base, were screened with the PID analyzer and showed no evidence of any contamination. The final dimensions of the excavation measured approximately 17' wide x 21' long x 10' deep.

Upon removal of the tank and soil screening, two (2) samples were collected from the base of the excavation, one from east and west. Four (4) samples were collected from the sidewalls of the excavation, one from the north, south, east and west. Additionally, one (1) sample was collected from beneath the piping associated with the UST. The collected samples showed no visible evidence of any impact and all had negligible PID readings. The west end base sample was analyzed for CT Extractable Petroleum Hydrocarbons (ETPH) and Volatile Aromatic Organic Compounds by EPA Method 8260 preserved in the field by EPA Method 5035. The east end base sample was analyzed for CT ETPH and Semi-volatile organic compounds (PAHs) by EPA Method 8270D. The sidewall samples and sample beneath the piping were analyzed for CT ETPH. The soil samples were submitted to Phoenix Environmental Laboratories, Inc. in Manchester, CT. Table 1 lists the analytical results. In brief, all of the sample results were either below the limits of laboratory detection or well below applicable regulatory soil criteria (Residential Direct Exposure Criteria and GA Pollutant Mobility Criteria).

TABLE 1. Summary of Analytical Results – 5,000 Gallon UST Confirmation Soil Samples

Location	Analytical Methods	Compounds Detected	Result	Standard RDEC (mg/kg)	Pollutant M (mg/kg) GA	obility Criteria GB
Base of Grave West End	CT ETPH	ND	BDL	500	500	-
@ 11-12 ft bg	EPA Method 8260 (Aromatics)	ND	BDL		W2	_

Base of Grave	CT ETPH	ND	BDL	500	500	-
East End @ 11-12 ft bg	EPA Method 8270D (PAHs)	Fluoranthene Pyrene	0.29 0.30	1000 1000	5.6 4.0	name d
North Sidewall @ 7-8 ft bg	CT ETPH	ND	BDL	500	500	
South Sidewall @ 7-8 ft bg	CT ETPH	ETPH	120	500	500	-
East Sidewall @ 7-8 ft bg	CT ETPH	ND	BDL	500	500	
West Sidewall @ 7-8 ft bg	CT ETPH	ND	BDL	500	500	_
Below Piping @ ±4 ft bg	CT ETPH	ND	BDL	500	500	

ND= none detected; BDL= Below Analytical Detection Limit; NA=Not applicable ETPH results in mg/kg

**Figure 1** is a street map showing the location of the site. **Figure 2** is a USGS map showing the location of the site. **Figure 3** details the location of the former underground tank and confirmation sampling locations.

# FINDINGS AND CONCLUSION

A 5,000 gallon out-of-service underground #2 heating oil tank was removed from the property located at Old Greenwich School at 285 Sound Beach Avenue, Old Greenwich, CT. The heating oil tank was located in an asphalt-paved parking area adjacent to the boiler room on the northern side of the building and had been used to heat the building on the site. The steel tank was intact with no observable staining, and the tank grave showed no evidence of any release from the tank.

Confirmatory soil sampling was conducted within the tank grave. A confirmatory soil sample was collected from each side-wall, and two (2) samples were collected from the bottom of the excavation. Additionally, a sample was collected beneath the piping associated with the UST. The initial samples were screened with a photoionization detector. The west end base sample was analyzed for CT ETPH and Volatile Aromatic Organic Compounds by EPA Method 8260 preserved in the field by EPA Method 5035. The east end base sample was analyzed for CT ETPH and Semi-Volatile Organic Compounds (PAHs) by EPA Method 8270D. The sidewall samples and sample beneath the piping were analyzed for CT ETPH. The samples were submitted to Phoenix Environmental Laboratories in Manchester, CT. In brief, all of the levels were either below respective analytical detection limits or well below the applicable regulatory soil criteria.

The tank grave area was back filled with clean soil and crushed stone to grade. The grave was then paved over with asphalt. In summary, the laboratory results of all of the confirmation samples demonstrate compliance with the applicable regulatory soil criteria.

the Residential Direct Exposure Criteria and the GA Pollutant Mobility Criteria. No further investigation of the tank grave is indicated.

# **LIMITATIONS**

HYGENIX, Inc. has performed its services, within the limits stated in the proposal, with the usual thoroughness and competence of the engineering/environmental profession.

The findings in this report are based upon visual observation of the site, documents reviewed and physical sampling or monitoring, as described in this report, and applied to site conditions existing at the time of investigation and those reasonably foreseeable. Our findings cannot necessarily apply to site changes of which this office is not aware and has not had the opportunity to evaluate. The conclusions in this report are professional opinions based solely upon these findings and are intended exclusively for the purpose outlined herein and at the site location or activities indicated. It should be noted that the sampling and testing was limited to areas subject to sampling and testing. The conclusions and recommendations are based upon the findings of this investigation which may change with new or additional findings. The levels detected have been compared against current standards set-forth in Sections 22a-133k-1 though 22a-133k-3 of the Regulations of Connecticut State Agencies, and subject to interpretations thereof.

This report is for the sole use of our client. The scope of services performed in execution of this investigation may not be appropriate to satisfy the needs of other users and reuse of this document or the findings, conclusions, or recommendations presented herein is at the sole risk of said user.

Senior Evaluator:

Date: July 27, 2018

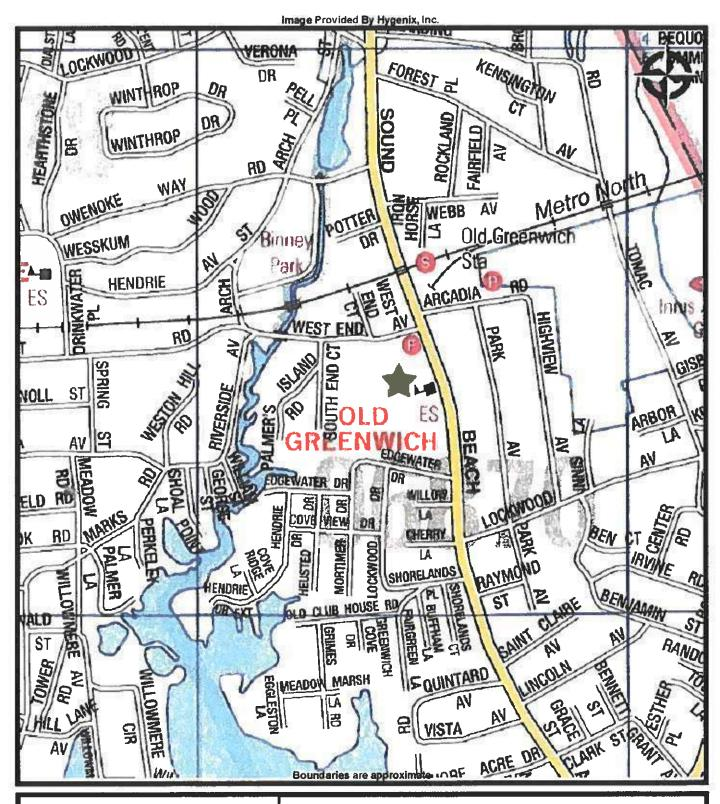
Arthur Morris, MS, LEP HYGENIX, Inc.

Principal Investigator:

Zachary Simmel, BS HYGENIX, Inc.

# LIST OF FIGURES

FIGURE 1: Street Map w/ Site Location FIGURE 2: USGS Map w/ Site Location FIGURE 3: Site Sketch



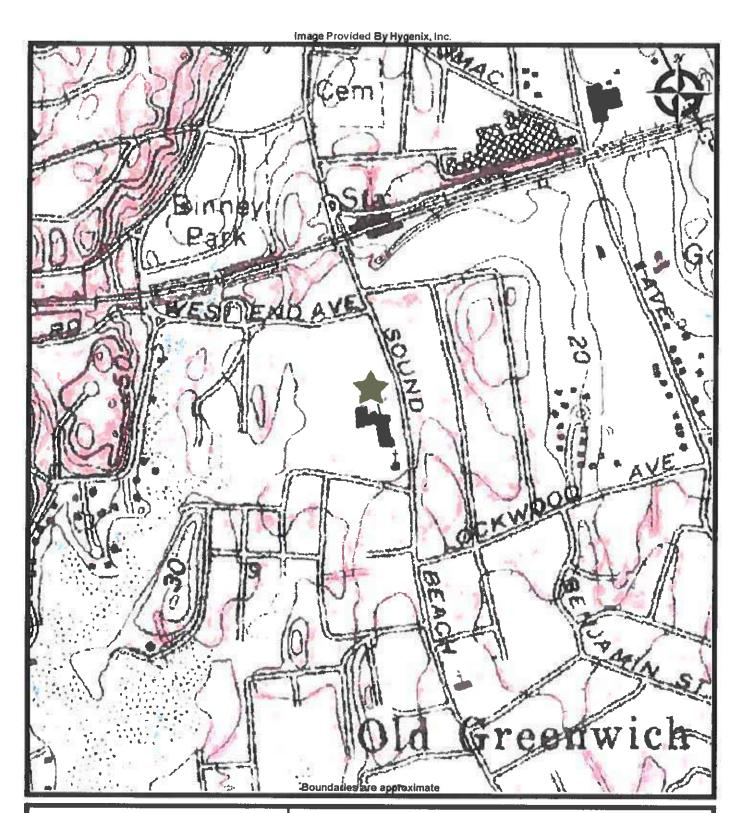


# HYGENIX, INC.

49 Woodside Street Stamford, CT 06902 Environmental Consultants & Laboratory Services

## FIGURE 1 - STREET MAP

285 Sound Beach Avenue Old Greenwich, Connecticut 06870





# HYGENIX, INC.

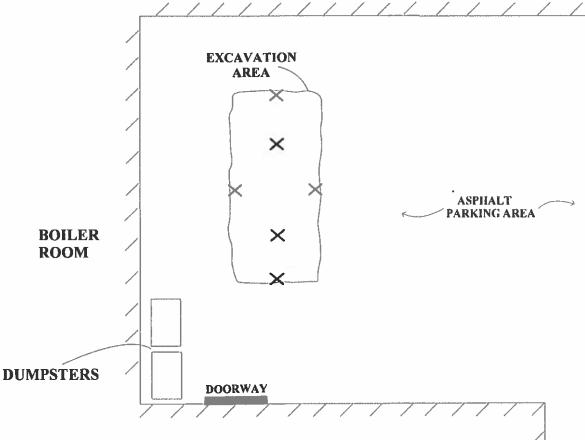
49 Woodside Street Stamford, CT 06902 Environmental Consultants & Laboratory Services

# FIGURE 2 - TOPO MAP

285 Sound Beach Avenue
Old Greenwich, Connecticut 06870



# BOYS LOCKER ROOM



SCHOOL BUILDING

CONCRETE SIDEWALK

# **LEGEND**

X CONFIRMATORY SOIL SAMPLE LOCATION

FORMER UNDERGROUND STORAGE TANK

# DRAWING NOT TO SCALE



49 Woodside Street, Stamford, CT 06902 Phone: (203) 324-2222 Fax: (203) 324-9857 Date: 7/26/18

Figure: 3

By: ZS

**Title: SITE SKETCH** 


Site: OLD GREENWICH SCHOOL, 285 SOUND BEACH AVENUE, OLD GREENWICH, CT

Client: GREENWICH PUBLIC SCHOOLS


# SITE PHOTOGRAPHS



View of UST on flatbed



View of UST on flatbed



Stockpiled overburden soil



View of partially filled tank grave

# PHOENIX ENVIRONMENTAL LABORATORY REPORT(S)



Monday, July 23, 2018

Attn: Art Morris Hygenix 49 Woodside St. Stamford, CT 06902

Project ID: OLD GREENWICH SCHOOL

Sample ID#s: CA92105 - CA92111

This laboratory is in compliance with the NELAC requirements of procedures used except where indicated.

This report contains results for the parameters tested, under the sampling conditions described on the Chain Of Custody, as received by the laboratory. This report is incomplete unless all pages indicated in the pagination at the bottom of the page are included.

All soils, solids and sludges are reported on a dry weight basis unless otherwise noted in the sample comments.

A scanned version of the COC form accompanies the analytical report and is an exact duplicate of the original.

If you have any questions concerning this testing, please do not hesitate to contact Phoenix Client Services at ext. 200.

Sincerely yours,

Phyllis/Shiller

**Laboratory Director** 

NELAC - #NY11301

CT Lab Registration #PH-0618

MA Lab Registration #M-CT007

ME Lab Registration #CT-007

NH Lab Registration #213693-A,B

NJ Lab Registration #CT-003 NY Lab Registration #11301 PA Lab Registration #68-03530

RI Lab Registration #63

UT Lab Registration #CT00007

VT Lab Registration #VT11301



587 East Middle Tumpike, P.O. Box 370, Manchester, CT 06045 Tel. (860) 645-1102 Fax (860) 645-0823

**Analysis Report** 

July 23, 2018

FOR:

Attn: Art Morris

Hygenix

49 Woodside St. Stamford, CT 06902

Sample Information

SOIL

Custody Information

Date

07/17/18

07/17/18

Time

Matrix: Location Code:

HYGENIX

Collected by: Received by:

SW

17:17

Rush Request:

72 Hour

Analyzed by:

see "By" below

SDG ID: GCA92105

P.O.#:

**Laboratory Data** 

Phoenix ID: CA92105

Project ID:

OLD GREENWICH SCHOOL

Client ID:

W END BASE (11-12 FT)

RL/

Parameter	Result	PQL	Units	Dilution	Date/Time	Ву	Reference
Percent Solid	86		%		07/17/18	Q	SW846-%Solid
Extraction of CT ETPH	Completed				07/17/18	NT/V	SW3545A
TPH by GC (Extractable	Products	3)					
Ext. Petroleum H C. (C9-C36)	ND	58	mg/Kg	1	07/19/18	JRB	CTETPH 8015D
dentification	ND		mg/Kg	1	07/19/18	JRB	CTETPH 8015D
QA/QC Surrogates							
% n-Pentacosane	92		%	1	07/19/18	JRB	50 - 150 %
Aromatic Volatiles							
1,2,3-Trichlorobenzene	ND	0.0096	mg/Kg	1	07/18/18	JLI	SW8260C
, 2,4-Trichlorobenzene	ND	0.0096	mg/Kg	1	07/18/18	JLI	SW8260C
2.4-Trimethylbenzene	ND	0.0096	mg/Kg	1	07/18/18	JLI	SW8260C
,2-Dichlorobenzene	ND	0 0096	mg/Kg	1	07/18/18	JLI	SW8260C
3.5-Trimethylbenzene	ND	0.0096	mg/Kg	1	07/18/18	JLI	SW8260C
,3-Dichlorobenzene	ND	0.0096	mg/Kg	1	07/18/18	JLI	SW8260C
,4-Dichlorobenzene	ND	0.0096	mg/Kg	1	07/18/18	JLI	SW8260C
Benzene	ND	0.0096	mg/Kg	1	07/18/18	JLI	SW8260C
Chlorobenzene	ND	0.0096	mg/Kg	1	07/18/18	JLI	SW8260C
Ethylbenzene	ND	0.0096	mg/Kg	1	07/18/18	JLI	SW8260C
sopropylbenzene	ND	0.0096	mg/Kg	1	07/18/18	JLI	SW8260C
n&p-Xylene	ND	0.0096	mg/Kg	1	07/18/18	JLI	SW8260C
Methyl t-butyl ether (MTBE)	ND	0.0096	mg/Kg	1	07/18/18	JLI	SW8260C
Naphthalene	ND	0.0096	mg/Kg	1	07/18/18	JLI	SW8260C
n-Butylbenzene	ND	0.0096	mg/Kg	1	07/18/18	JLI	SW8260C
n-Propylbenzene	ND	0.0096	mg/Kg	1	07/18/18	JLI	SW8260C
o-Xylene	ND	0.0096	mg/Kg	1	07/18/18	JLI	SW8260C
p-lsopropyltoluene	ND	0.0096	mg/Kg	1	07/18/18	JLI	SW8260C

Project ID: OLD GREENWICH SCHOOL Phoenix I.D.: CA92105
Client ID: W END BASE (11-12 FT)

Parameter	Result	RL/ PQL	Units	Dilution	Date/Time	Ву	Reference
sec-Butylbenzene	ND	0.0096	mg/Kg	1	07/18/18	JLI	SW8260C
Styrene	ND	0.0096	mg/Kg	1	07/18/18	JLI	SW8260C
tert-Butylbenzene	ND	0.0096	mg/Kg	1	07/18/18	JLI	SW8260C
Toluene	ND	0.0096	mg/Kg	1	07/18/18	JLI	SW8260C
Total Xylenes	ND	0,0096	mg/Kg	1	07/18/18	JLI	SW8260C
QA/QC Surrogates							
% 1,2-dichlorobenzene-d4	105		%	1	07/18/18	JLI	70 - 130 %
% Bromofluorobenzene	89		%	1	07/18/18	JLI	70 - 130 %
% Dibromofluoromethane	89		%	1	07/18/18	JLI	70 - 130 %
% Toluene-d8	100		%	1	07/18/18	JLI	70 - 130 %

RL/PQL=Reporting/Practical Quantitation Level ND=Not Detected BRL=Below Reporting Level QA/QC Surrogates: Surrogates are compounds (preceeded with a %) added by the lab to determine analysis efficiency. Surrogate results(%) listed in the report are not "detected" compounds.

### Comments:

All soils, solids and sludges are reported on a dry weight basis unless otherwise noted in the sample comments.

If there are any questions regarding this data, please call Phoenix Client Services.

This report must not be reproduced except in full as defined by the attached chain of custody.

Phyllis Shiller, Laboratory Director

July 23, 2018



587 East Middle Turnpike, P.O.Box 370, Manchester, CT 06045 Tel. (860) 645-1102 Fax (860) 645-0823

**Analysis Report** 

July 23, 2018

FOR:

Attn: Art Morris

Hygenix

49 Woodside St. Stamford, CT 06902

Sample Information

SOIL

Time

Matrix:

**HYGENIX** 

Collected by:

Date 07/17/18 07/17/18

**Location Code:** 

Received by: Analyzed by:

**Laboratory Data** 

**Custody Information** 

SW see "By" below 17:17

Rush Request:

72 Hour

SDG ID: GCA92105

Phoenix ID: CA92106

P.O.#:

OLD GREENWICH SCHOOL

Project ID: Client ID:

**E END BASE (11-12 FT)** 

RL/

Parameter	Result	PQL	Units	Dilution	Date/Time	Ву	Reference
Percent Solid	89		%		07/17/18	Q	SW846-%Solid
Soil Extraction SVOA PAH	Completed				07/17/18	JJ/V	SW3545A
Extraction of CT ETPH	Completed				07/17/18	NT/V	SW3545A
TPH by GC (Extractable	e Products	<u>.)</u>					
Ext. Petroleum H.C. (C9-C36)	ND	54	mg/Kg	1	07/18/18	JRB	CTETPH 8015D
Identification	ND		mg/Kg	1	07/18/18	JRB	CTETPH 8015D
QA/QC Surrogates							
% n-Pentacosane	83		%	1	07/18/18	JRB	50 - 150 %
Polynuclear Aromatic I	<del>IC</del>						
2-Methylnaphthalene	 ND	0.26	mg/Kg	1	07/18/18	НМ	SW8270D
Acenaphthene	ND	0.26	mg/Kg	1	07/18/18	НМ	SW8270D
Acenaphthylene	ND	0.26	mg/Kg	1	07/18/18	HM	SW8270D
Anthracene	ND	0.26	mg/Kg	1	07/18/18	НМ	SW8270D
Benz(a)anthracene	ND	0.26	mg/Kg	1	07/18/18	НМ	SW8270D
Benzo(a)pyrene	ND	0.26	mg/Kg	1	07/18/18	НМ	SW8270D
Benzo(b)fluoranthene	ND	0.26	mg/Kg	1	07/18/18	НМ	SW8270D
Benzo(ghi)perylene	ND	0.26	mg/Kg	1	07/18/18	НМ	SW8270D
Benzo(k)fluoranthene	ND	0.26	mg/Kg	1	07/18/18	НМ	SW8270D
Chrysene	ND	0.26	mg/Kg	1	07/18/18	НМ	SW8270D
Dibenz(a,h)anthracene	ND	0.26	mg/Kg	1	07/18/18	НМ	SW8270D
Fluoranthene	0.29	0.26	mg/Kg	1	07/18/18	НМ	SW8270D
Fluorene	ND	0.26	mg/Kg	1	07/18/18	НМ	SW8270D
Indeno(1,2,3-cd)pyrene	ND	0.26	mg/Kg	1	07/18/18	НМ	SW8270D
Naphthalene	ND	0.26	mg/Kg	1	07/18/18	нм	SW8270D
Phenanthrene	ND	0.26	mg/Kg	1	07/18/18	НМ	SW8270D
Pyrene	0.3	0.26	mg/Kg	1	07/18/18	нм	SW8270D

Project ID: OLD GREENWICH SCHOOL
Client ID: E END BASE (11-12 FT)
Phoenix I.D.: CA92106

Parameter	Result	RL/ PQL	Units	Dilution	Date/Time	Ву	Reference
QA/QC Surrogates							
% 2-Fluorobiphenyl	69		%	1	07/18/18	НМ	30 - 130 %
% Nitrobenzene-d5	84		%	1	07/18/18	НМ	30 - 130 %
% Terphenyl-d14	72		%	1	07/18/18	НМ	30 - 130 %

RL/PQL=Reporting/Practical Quantitation Level ND=Not Detected BRL=Below Reporting Level QA/QC Surrogates: Surrogates are compounds (preceded with a %) added by the lab to determine analysis efficiency. Surrogate results(%) listed in the report are not "detected" compounds.

### **Comments:**

All soils, solids and sludges are reported on a dry weight basis unless otherwise noted in the sample comments.

If there are any questions regarding this data, please call Phoenix Client Services.

This report must not be reproduced except in full as defined by the attached chain of custody.

Phyllis Shiller, Laboratory Director

July 23, 2018



587 East Middle Tumpike, P.O.Box 370, Manchester, CT 06045 Tel. (860) 645-1102 Fax (860) 645-0823

**Analysis Report** 

July 23, 2018

FOR:

Attn: Art Morris

Hygenix

49 Woodside St. Stamford, CT 06902

Sample Information

SOIL

**Custody Information** 

Date

Time

Matrix:

Collected by:

07/17/18

17:17

**Location Code:** 

**HYGENIX** 

Received by:

07/17/18

Rush Request:

72 Hour

Analyzed by:

see "By" below

SDG ID: GCA92105

P.O.#:

Laboratory Data

Phoenix ID: CA92107

Project ID: Client ID:

**OLD GREENWICH SCHOOL** 

NORTH SIDEWALL (7-8 FT)

DI /

Parameter	Result	PQL	Units	Dilution	Date/Time	Ву	Reference
Percent Solid	88		%		07/17/18	Q	SW846-%Solid
Extraction of CT ETPH	Completed				07/17/18	NT/V	SW3545A
TPH by GC (Extractable	e Products	3)					
Ext Petroleum H.C. (C9-C36)	ND	55	mg/Kg	1	07/19/18	JR8	CTETPH 8015D
Identification	ND		mg/Kg	1	07/19/18	JR8	CTETPH 8015D
QA/QC Surrogates % n-Pentacosane	70		%	1	07/19/18	JRB	50 - 150 %
70 II-I CIIIQUUSAIIC	70		79	•			•

RL/PQL=Reporting/Practical Quantitation Level ND=Not Detected BRL=Below Reporting Level QA/QC Surrogates: Surrogates are compounds (preceeded with a %) added by the lab to determine analysis efficiency. Surrogate results(%) listed in the report are not "detected" compounds.

### **Comments:**

All soils, solids and sludges are reported on a dry weight basis unless otherwise noted in the sample comments.

If there are any questions regarding this data, please call Phoenix Client Services.

This report must not be reproduced except in full as defined by the attached chain of custody

Phyllis Shiller, Laboratory Director

July 23, 2018



587 East Middle Turnpike, P.O. Box 370, Manchester, CT 06045 Tel. (860) 645-1102 Fax (860) 645-0823

**Analysis Report** 

July 23, 2018

FOR: Attn: Art Morris

Hygenix

49 Woodside St. Stamford, CT 06902

Sample Information

**Custody Information** 

Date

Time

Matrix:

SOIL

Collected by:

07/17/18 07/17/18

**Location Code:** 

**HYGENIX** 

Received by:

SW

17:17

Rush Request:

72 Hour

Analyzed by: see "By" below

**Laboratory Data** 

SDG ID: GCA92105

Phoenix ID: CA92108

Project ID: Client ID:

P.O.#:

OLD GREENWICH SCHOOL SOUTH SIDEWALL (7-8 FT)

Parameter	Result	RL/ PQL	Units	Dilution	Date/Time	Ву	Reference
Percent Solid	87		%		07/17/18	Q	SW846-%Solid
Extraction of CT ETPH	Completed				07/17/18	NT/V	SW3545A
TPH by GC (Extractabl	e Products	<u>s)</u>					
Ext. Petroleum H.C. (C9-C36)	120	57	mg/Kg	1	07/20/18	JRB	CTETPH 8015D
Identification	40		mg/Kg	1	07/20/18	JRB	CTETPH 8015D
QA/QC Surrogates							
% n-Pentacosane	50		%	1	07/20/18	JRB	50 - 150 %

RL/PQL=Reporting/Practical Quantitation Level ND=Not Detected BRL=Below Reporting Level

QA/QC Surrogates: Surrogates are compounds (preceded with a %) added by the lab to determine analysis efficiency. Surrogate results(%) listed in the report are not "detected" compounds.

### Comments:

TPH Comment:

All soils, solids and sludges are reported on a dry weight basis unless otherwise noted in the sample comments.

If there are any questions regarding this data, please call Phoenix Client Services.

This report must not be reproduced except in full as defined by the attached chain of custody.

Phyllis Shiller, Laboratory Director

July 23, 2018

<sup>\*\*</sup>Petroleum hydrocarbon chromatogram contains a multicomponent hydrocarbon distribution in the range of C16 to C36. The sample was quantitated against a C9-C36 alkane hydrocarbon standard.



587 East Middle Tumpike, P.O.Box 370, Manchester, CT 06045 Tel. (860) 645-1102 Fax (860) 645-0823

**Analysis Report** 

July 23, 2018

FOR:

Attn: Art Morris

Hygenix

49 Woodside St. Stamford, CT 06902

Sample Information

SOIL

Custody Information

Date

Time

Matrix: Location Code:

HYGENIX

Collected by: Received by:

CIM

07/17/18 07/17/18

17:17

Rush Request:

72 Hour

Analyzed by:

see "By" below

SDG ID: GCA92105

P.O.#:

**Laboratory Data** 

Phoenix ID: CA92109

Project ID: Client ID: **OLD GREENWICH SCHOOL** 

EAST SIDEWALL (7-8 FT)

RI /

Parameter	Result	PQL	Units	Dilution	Date/Time	Ву	Reference
Percent Solid	90		%		07/17/18	Q	SW846-%Solid
Extraction of CT ETPH	Completed				07/20/18	IG/IG	SW3545A
TPH by GC (Extractable	e Products	<u>s)</u>					
Ext. Petroleum H.C. (C9-C36)	ND	55	mg/Kg	1	07/20/18	JRB	CTETPH 8015D
Identification	ND		mg/Kg	1	07/20/18	JRB	CTETPH 8015D
QA/QC Surrogates							
% n-Pentacosane	80		%	1	07/20/18	JRB	50 - 150 %

RL/PQL=Reporting/Practical Quantitation Level ND=Not Detected BRL=Below Reporting Level QA/QC Surrogates: Surrogates are compounds (preceeded with a %) added by the lab to determine analysis efficiency. Surrogate results(%) listed in the report are not "detected" compounds.

### Comments:

All soils, solids and sludges are reported on a dry weight basis unless otherwise noted in the sample comments.

If there are any questions regarding this data, please call Phoenix Client Services

This report must not be reproduced except in full as defined by the attached chain of custody.

Phyllis Shiller, Laboratory Director

July 23, 2018



587 East Middle Tumpike, P.O.Box 370, Manchester, CT 06045 Tel. (860) 645-1102 Fax (860) 645-0823

**Analysis Report** 

July 23, 2018

FOR:

Attn: Art Morris

Hygenix

49 Woodside St. Stamford, CT 06902

Sample Information

\_\_\_

**Custody Information** 

**Laboratory Data** 

<u>Date</u> 07/17/18

07/17/18

Time

Matrix:

SOIL HYGENIX Collected by:

17.17

Location Code: Rush Request:

70.14

Received by:

SW

17:17

P.O.#:

72 Hour

Analyzed by:

see "By" below

SDG ID: GCA92105

Phoenix ID: CA92110

**OLD GREENWICH SCHOOL** 

Project ID: Client ID:

WEST SIDEWALL (7-8 FT)

RI/

Parameter	Result	PQL	Units	Dilution	Date/Time	Ву	Reference
Percent Solid	83		%		07/17/18	Q	SW846-%Solid
Extraction of CT ETPH	Completed				07/17/18	NT/V	SW3545A
TPH by GC (Extractable	e Products	<u>s)</u>					
Ext. Petroleum H.C. (C9-C36)	ND	59	mg/Kg	1	07/19/18	JRB	CTETPH 8015D
Identification	ND		mg/Kg	1	07/19/18	JRB	CTETPH 8015D
QA/QC Surrogates							
% n-Pentacosane	69		%	1	07/19/18	JRB	50 - 150 %

RL/PQL=Reporting/Practical Quantitation Level ND=Not Detected BRL=Below Reporting Level QA/QC Surrogates: Surrogates are compounds (preceded with a %) added by the lab to determine analysis efficiency. Surrogate results(%) listed in the report are not "detected" compounds.

### **Comments:**

All soils, solids and sludges are reported on a dry weight basis unless otherwise noted in the sample comments.

If there are any questions regarding this data, please call Phoenix Client Services.

This report must not be reproduced except in full as defined by the attached chain of custody.

Phyllis Shiller, Laboratory Director

July 23, 2018



587 East Middle Tumpike, P.O Box 370, Manchester, CT 06045 Fax (860) 645-0823 Tel (860) 645-1102

**Analysis Report** 

July 23, 2018

Attn: Art Morris

Hygenix

49 Woodside St. Stamford, CT 06902

Sample Information

**Custody Information** 

Date

Time

Matrix:

P.O.#:

SOIL

Collected by:

07/17/18

Location Code:

**HYGENIX** 

Received by:

SW

07/17/18

17:17

Rush Request:

72 Hour

Analyzed by:

Laboratory Data

see "By" below

SDG ID: GCA92105

Phoenix ID: CA92111

Project ID:

OLD GREENWICH SCHOOL

Client ID:

**UNDER PIPING +1-4 FT** 

_		RL/				_	
Parameter	Result	PQL	Units	Dilution	Date/Time	Ву	Reference
Percent Solid	96		%		07/17/18	Q	SW846-%Solid
Extraction of CT ETPH	Completed				07/17/18	NT/V	SW3545A
TPH by GC (Extractable	e Products	3)					
Ext. Petroleum H.C. (C9-C36)	ND	52	mg/Kg	1	07/19/18	JRB	CTETPH 8015D
Identification	ND		mg/Kg	1	07/19/18	JRB	CTETPH 8015D
QA/QC Surrogates							
% n-Pentacosane	76		%	1	07/19/18	JRB	50 - 150 %

RL/PQL=Reporting/Practical Quantitation Level ND=Not Detected BRL=Below Reporting Level QA/QC Surrogates: Surrogates are compounds (preceeded with a %) added by the lab to determine analysis efficiency. Surrogate results(%) listed in the report are not "detected" compounds.

### Comments:

All soils, solids and sludges are reported on a dry weight basis unless otherwise noted in the sample comments.

If there are any questions regarding this data, please call Phoenix Client Services.

This report must not be reproduced except in full as defined by the attached chain of custody.

Phyllis Shiller, Laboratory Director

July 23, 2018



RIk

0.005

0.005

0.001

0.005

0.001

0.005

0.005

0.001

0.005

0.001

0.001

0.002

0.001

0.005

0.001

0.001

0.002

0.001

0.001

0.005

0.001

0.001

%

%

%

%

Blank RI

ND

101

92

99

98

587 East Middle Turnpike, P.O.Box 370, Manchester, CT 06045 Tel. (860) 645-1102 Fax (860) 645-0823

# QA/QC Report

July 23, 2018

Parameter

Volatiles - Soil 1,2,3-Trichlorobenzene

1,2,4-Trichlorobenzene

1,2,4-Trimethylbenzene

1,3,5-Trimethylbenzene

1,2-Dichlorobenzene

1,3-Dichlorobenzene

1,4-Dichlorobenzene

Benzene

Chlorobenzene

Isopropylbenzene

Methyl t-butyl ether (MTBE)

Ethylbenzene

m&p-Xylene

Naphthalene

o-Xylene

Styrene

Toluene

n-Butylbenzene

n-Propylbenzene

p-Isopropyltoluene

sec-Butylbenzene

tert-Butylbenzene

% Toluene-d8

Comment:

% 1,2-dichlorobenzene-d4

% Dibromofluoromethane

% Bromofluorobenzene

# QA/QC Data

RPD Rec LCS LCSD LCS MSD MS MS % RPD % % RPD Limits Limits QA/QC Batch 439232 (mg/Kg), QC Sample No: CA92105 (CA92105) 111 123 10.3 114 70 - 130 30 115 129 11.5 118 70 - 130 30 112 120 6.9 118 70 - 130 30 107 114 6.3 116 70 - 130 30 112 120 6.9 117 70 - 130 30 79 109 118 116 70 - 13030 106 117 9.9 113 70 - 130 30 104 106 1.9 104 70 - 130 30 106 111 46 103 70 - 130 30 111 116 4.4 110 70 - 130 30 113 119 5.2 119 70 - 130 30 108 114 5.4 106 70 - 130 30 103 105 1.9 107 70 - 130 30 117 125 6.6 118 70 - 130 30 115 126 9.1 120 70 - 130 30 112 119 6.1 117 70 - 130 30 113 119 5.2 109 70 - 130 30 116 124 6.7 120 70 - 130 30 117 124 5.8 121 70 - 130 112 118 5.2 105 70 - 130 30 113 118 4.3 118 70 - 130 30 104 108 3.8 102 70 - 130 30 98 97 101 1.0 30 70 - 130 96 97 1.0 96 70 - 130 30 95 96 1.0 89 70 - 130 30 99 99 0.0 98 70 - 13030

SDG I.D.: GCA92105

The MSD is not reported for this batch.

Additional 8260 criteria: 10% of LCS/LCSD compounds can be outside of acceptance criteria as long as recovery is 40-160%.

QA/QC Batch 439136 (mg/Kg), QC Sample No: CA92106 (CA92105, CA92106, CA92107, CA92108, CA921010, CA92111)

### TPH by GC (Extractable Products) - Soil

Ext. Petroleum H.C. (C9-C36)	ND	50	78	68	13.7	81	89	9.4	60 - 120	30
% n-Pentacosane	74	%	81	70	14.6	79	86	8.5	50 - 150	30

Comment:

Additional surrogate criteria: LCS acceptance range is 60-120% MS acceptance range 50-150%. The ETPH/DRO LCS has been normalized based on the alkane calibration.

QA/QC Batch 439115 (mg/Kg), QC Sample No: CA92106 (CA92106)

## Polynuclear Aromatic HC - Soil

2-Methylnaphthalene ND 0.23 53 59 10.7 66 30 - 130 30

# QA/QC Data

SDG I.D.: GCA92105 % Blk LCS LCSD LCS MS MSD MS Rec **RPD** RPD RPD Blank RL % % Limits % Limits Parameter ND 0.23 79 64 21.0 65 30 - 130 30 Acenaphthene 0.0 ND 0.23 65 65 69 30 - 130 30 Acenaphthylene ND 0.23 76 71 6.8 73 30 130 30 Anthracene Benz(a)anthracene ND 0.23 79 73 7.9 73 30 - 130 30 75 ND 0.23 63 17.4 57 Benzo(a)pyrene 30 - 130 30 Benzo(b)fluoranthene ND 0.23 80 73 9.2 63 30 130 30 72 70 2.8 Benzo(ghi)perylene ND 0.23 52 30 - 130 30 77 Benzo(k)fluoranthene ND 0.23 80 3.8 54 30 - 130 30 Chrysene ND 0.23 76 72 5.4 72 30 - 130 30 Dibenz(a,h)anthracene ND 0.23 75 74 1.3 74 30 - 130 30 ND 0.23 91 71 24.7 79 Fluoranthene 30 - 13030 Fluorene ND 0.23 82 70 15.8 59 30 - 130 30 ND 0.23 76 76 0.0 30 - 130 Indeno(1,2,3-cd)pyrene 72 30 Naphthalene ND 0.23 63 62 1.6 70 30 - 130 30 ND 72 4.3 71 Phenanthrene 0.23 69 30 - 130 30 93 72 25.5 Pyrene ND 0.23 81 30 - 130 30 66 65 3.1 57 % 2-Fluorobiphenyl 63 30 - 130 30 % % 78 % Nitrobenzene-d5 81 67 15.2 84 30 - 130 30 71 % 91 68 28.9 71 % Terphenyl-d14 30 - 130 30

This batch consists of a Blank, LCS, and MS

Additional 8270 criteria: 20% of compounds can be outside of acceptance criteria as long as recovery is at least 10%. (Acid surrogates acceptance range for aqueous samples: 15-110%; for soils 30-130%)

QA/QC Batch 439728 (mg/Kg), QC Sample No: CA94567 (CA92109)

### TPH by GC (Extractable Products) - Soil

Ext. Petroleum H.C. (C9-C36)	ND	50	67	60	11.0	71	64	10.4	60 - 120	30
% n-Pentacosane	70	%	63	64	1.6	70	66	5.9	50 - 150	30
Comment:										

Additional surrogate criteria: LCS acceptance range is 60-120% MS acceptance range 50-150%. The ETPH/DRO LCS has been normalized based on the alkane calibration.

If there are any questions regarding this data, please call Phoenix Client Services at extension 200

RPD - Relative Percent Difference

LCS - Laboratory Control Sample

LCSD - Laboratory Control Sample Duplicate

MS - Matrix Spike

Comment:

MS Dup - Matrix Spike Duplicate

NC - No Criteria

Intf - Interference

Phyllis/Shiller, Laboratory Director

July 23, 2018

Monday, July 23, 2018 Criteria: CT: GAM

# Sample Criteria Exceedances Report GCA92106 - HYGENIX

State: CT

RL Analysis
SampNo Acode Phoenix Analyte Criteria Result RL Criteria Units

\*\*\* No Data to Display \*\*\*

Phoenix Laboratories does not assume responsibility for the data contained in this exceedance report. It is provided as an additional tool to identify requested criteria exceedences. All efforts are made to ensure the accuracy of the data (obtained from appropriate agencies). A lack of exceedence information does not necessarily suggest conformance to the criteria. It is ultimately the site professional's responsibility to determine appropriate compliance.



# REASONABLE CONFIDENCE PROTOCOL LABORATORY ANALYSIS QA/QC CERTIFICATION FORM

Laboratory Name: Phoenix Environmental Labs, Inc.

Client: Hygenix

Project Location:

OLD GREENWICH SCHOOL

Project Number:

Laboratory Sample ID(s): CA92105-CA92111

Sampling Date(s): 7/17/2018

List RCP Methods Used (e.g., 8260, 8270, et cetera) 8260, 8270, ETPH

1	For each analytical method referenced in this laboratory report package, were all specified QA/QC performance criteria followed, including the requirement to explain any criteria falling outside of acceptable guidelines, as specified in the CT DEP method-specific Reasonable Confidence Protocol documents?	✓ Yes □ No
1A	Were the method specified preservation and holding time requirements met?	Yes No
1B	<u>VPH and EPH methods only:</u> Was the VPH or EPH method conducted without significant modifications (see section 11.3 of respective RCP methods)	Yes No
2	Were all samples received by the laboratory in a condition consistent with that described on the associated Chain-of-Custody document(s)?	✓ Yes □ No
3	Were samples received at an appropriate temperature (< 6 Degrees C)?	Yes No
4	Were all QA/QC performance criteria specified in the CTDEP Reasonable Confidence Protocol documents achieved?	Yes [] No
5	a) Were reporting limits specified or referenced on the chain-of-custody?      b) Were these reporting limits met?	✓ Yes □ No ✓ Yes □ No
6	For each analytical method referenced in this laboratory report package, were results reported for all constituents identified in the method-specific analyte lists presented in the Reasonable Confidence Protocol documents?	Yes V No
7	Are project-specific matrix spikes and laboratory duplicates included in the data set?	✓ Yes 🗆 No

Notes: For all questions to which the response was "No" (with the exception of question #7), additional information must be provided in an attached narrative. If the answer to question #1, #1A or 1B is "No", the data package does not meet the requirements for "Reasonable Confidence". This form may not be altered and all questions must be answered.

I, the undersigned, attest under the pains and penalt knowledge and belief and based upon my personal in information contained in this analytical report, such	equiry of those responsible for providing the
Authorized Signature: Roshui nakol	Position: Project Manager
Printed Name: Rashmi Makol	Date: Monday, July 23, 2018
Name of Laboratory Phoenix Environmental Labs, Inc.	OWNER STREET, AND ADDRESS OF THE STREET, T

This certification form is to be used for RCP methods only.

CTDEP RCP Laboratory Analysis QA/QC Certification Form - November 2007 Laboratory Quality Assurance and Quality Control Guidance Reasonable Confidence Protocols



587 East Middle Turnpike, P.O.Box 370, Manchester, CT 06045 Tel. (860) 645-1102 Fax (860) 645-0823



# **RCP Certification Report**

July 23, 2018

SDG I.D.: GCA92105

### SDG Comments

8260 Volatile Organics:

The client requested a short list for 8260 RCP Volatiles. Only the volatile aromatic constituents are reported as requested on the chain-of-custody.

8270 Semi-volatile Organics:

The client requested a short list for 8270 RCP Semivolatile. Only the PAH constituents are reported as requested on the chain-of-custody.

### ETPH Narration

Were all QA/QC performance criteria specified in the Reasonable Confidence Protocol documents achieved? Yes.

#### Instrument:

### AU-FID1 07/18/18-1

Jeff Bucko, Chemist 07/18/18

CA92106

The initial calibration (ETPH717I) RSD for the compound list was less than 30% except for the following compounds: None. The continuing calibration %D for the compound list was less than 30% except for the following compounds: None.

### AU-FID1 07/20/18-1

Jeff Bucko, Chemist 07/20/18

CA92109

The initial calibration (ETPH717I) RSD for the compound list was less than 30% except for the following compounds: None. The continuing calibration %D for the compound list was less than 30% except for the following compounds:

Samples: CA92109
Preceding CC 720A003 - None.

Succeeding CC 720A016 - Pentacosane 39%H (30%)

# AU-FID21 07/19/18-1

Jeff Bucko, Chemist 07/19/18

CA92105, CA92107, CA92110, CA92111

The initial calibration (ETPH620I) RSD for the compound list was less than 30% except for the following compounds: None. The continuing calibration %D for the compound list was less than 30% except for the following compounds: None.

### AU-FID22 07/20/18-1

Jeff Bucko, Chemist 07/20/18

CA92108

The initial calibration (ETPH621I) RSD for the compound list was less than 30% except for the following compounds: None. The continuing calibration %D for the compound list was less than 30% except for the following compounds: None.

### QC (Batch Specific):

### Batch 439728 (CA94567)

CA92109

All LCS recoveries were within 60 - 120 with the following exceptions: None.

All LCSD recoveries were within 60 - 120 with the following exceptions: None

All LCS/LCSD RPDs were less than 30% with the following exceptions. None.

Additional surrogate criteria: LCS acceptance range is 60-120% MS acceptance range 50-150%. The ETPH/DRO LCS has been normalized based on the alkane calibration.

### QC (Site Specific):

### Batch 439136 (CA92106)

CA92105, CA92106, CA92107, CA92108, CA92110, CA92111



587 East Middle Turnpike, P.O.Box 370, Manchester, CT 06045 Tel. (860) 645-1102 Fax (860) 645-0823



# RCP Certification Report

July 23, 2018

SDG I.D.: GCA92105

### **ETPH Narration**

All LCS recoveries were within 60 - 120 with the following exceptions; None.

All LCSD recoveries were within 60 - 120 with the following exceptions: None.

All LCS/LCSD RPDs were less than 30% with the following exceptions: None,

All MS recoveries were within 50 - 150 with the following exceptions: None.

All MSD recoveries were within 50 - 150 with the following exceptions; None.

All MS/MSD RPDs were less than 30% with the following exceptions. None.

Additional surrogate criteria: LCS acceptance range is 60-120% MS acceptance range 50-150%. The ETPH/DRO LCS has been normalized based on the alkane calibration.

### SVOA Narration

Were all QA/QC performance criteria specified in the Reasonable Confidence Protocol documents achieved? Yes

#### Instrument:

## CHEM06 07/17/18-2

Matt Richard, Chemist 07/17/18

CA92106

The benzidine peak tailing was evaluated in the DFTPP tune and was found to be in control

Initial Calibration Verification (CHEM06/BN\_0627):

100% of target compounds met criteria.

The following compounds had %RSDs >20%: None.

The following compounds did not meet recommended response factors: None.

The following compounds did not meet a minimum response factors. None

Continuing Calibration Verification (CHEM06/0717\_11A-BN\_0627):

Internal standard areas were within 50 to 200% of the initial calibration with the following exceptions: None

100% of target compounds met criteria.

The following compounds did not meet % deviation criteria: None,

The following compounds did not meet maximum % deviations: None

The following compounds did not meet recommended response factors: None

The following compounds did not meet minimum response factors: None

### QC (Site Specific):

### Batch 439115 (CA92106)

CA92106

All LCS recoveries were within 30 - 130 with the following exceptions: None.

All LCSD recoveries were within 30 - 130 with the following exceptions: None.

All LCS/LCSD RPDs were less than 30% with the following exceptions. None

All MS recoveries were within 30 - 130 with the following exceptions: None.

This batch consists of a Blank, LCS, and MS

Additional 8270 criteria: 20% of compounds can be outside of acceptance criteria as long as recovery is at least 10%. (Acid surrogates acceptance range for aqueous samples: 15-110%, for soils 30-130%)

### **VOA Narration**

Were all QA/QC performance criteria specified in the Reasonable Confidence Protocol documents achieved? Yes

### Instrument:



587 East Middle Turnpike, P.O.Box 370, Manchester, CT 06045 Tel. (860) 645-1102 Fax (860) 645-0823



# **RCP Certification Report**

July 23, 2018

SDG I.D.: GCA92105

### **VOA Narration**

### CHEM26 07/17/18-2

Jane Li, Chemist 07/17/18

CA92105

Initial Calibration Verification (CHEM26/VT-0716):

100% of target compounds met criteria.

The following compounds had %RSDs >20%: None.

The following compounds did not meet recommended response factors: None

The following compounds did not meet a minimum response factors: None.

Continuing Calibration Verification (CHEM26/0717 33-VT-0716):

Internal standard areas were within 50 to 200% of the initial calibration with the following exceptions; None.

99% of target compounds met criteria.

The following compounds did not meet % deviation criteria: None.

The following compounds did not meet maximum % deviations. None.

The following compounds did not meet recommended response factors: None

The following compounds did not meet minimum response factors: None.

### QC (Site Specific):

### Batch 439232 (CA92105)

CA92105

All LCS recoveries were within 70 - 130 with the following exceptions: None.

All LCSD recoveries were within 70 - 130 with the following exceptions: None.

All LCS/LCSD RPDs were less than 30% with the following exceptions: None

All MS recoveries were within 70 - 130 with the following exceptions: None.

The MSD is not reported for this batch.

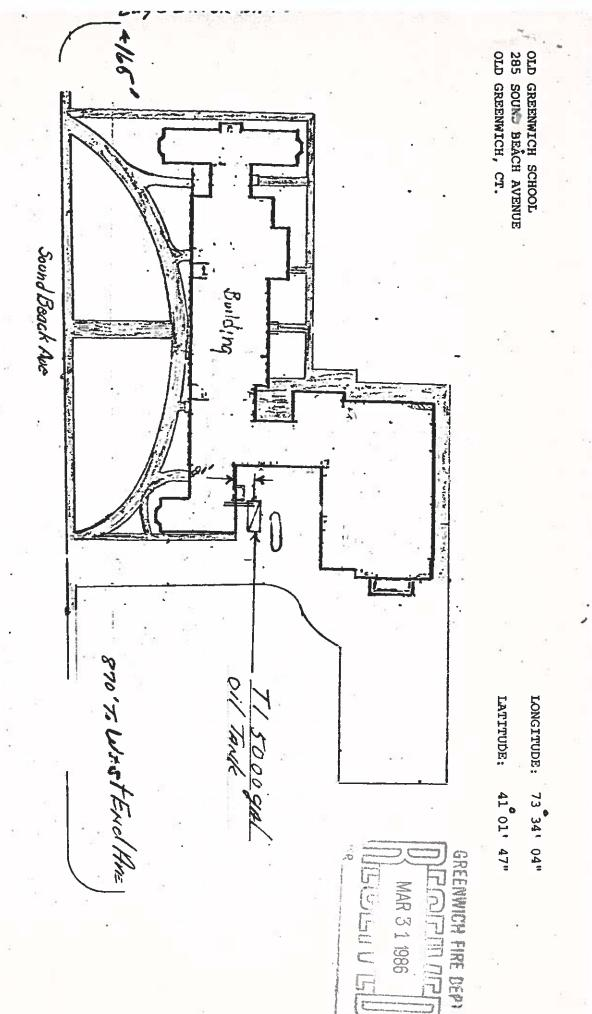
Additional 8260 criteria: 10% of LCS/LCSD compounds can be outside of acceptance criteria as long as recovery is 40-160%

### Temperature Narration

The samples were received at 1.4C with cooling initiated.
(Note acceptance criteria for relevant matrices is above freezing up to 6°C)

Coolant IPK (See Into Into Into Into Into Into Into Into	is the like con		This section MUST be completed with	Bottle Quantities.		1 ( 1 ( 1 ( ) ( ) ( ) ( ) ( ) ( ) ( ) (	Triags large	And Prints										Data Format	Por	Fours	Data Package  Tier II Checklist	Full Data Package*     Phoenix Std Report     Other	* SURCHARGE APPLIES
Coolant of Temp ( Data Deliveryi	Phone: amorcis.	Project P.O.	E	<b>QQ</b> →		Car	18 4 14 14 14 14 14 14 14 14 14 14 14 14 1	ST REST										MCP Certification			. 23 □ □	S-3 MWRA ESMART Other	llected: CT
2D		School	CT.				1	ON SON TO SERVICE STREET	3 -		-		-	-				CT Source (XI by p.	<u> </u>	SW Protection	GB Mobility Residential DEC	☐ I/C DEC	State where samples were collected:
Ö &	nfo@phoenixlabs.com Fax (860) 645-0823 Client Services (860) 645-8726		O: Art Hamis				CHAP OF STREET	QUE									-	Time: RI  Direct Exposure		Other			
CHAIN OF CL	Email: info@phoenixlabs.com Client Services (8	Project:	Report to: Invoice to:			Ana	THE TOTAL	13	XX	×	×	×	*	×	×			7	4~		Turnaround:	2 Days*	Other SURCHARGE APPLIES
C) 587 East M	Email:					21-11-18	Vaste Water Wrpe OłL⇒O≀l	e Time	ı	-13	3/-	1/6	24	مع	-16								
	[] ડું		06102		ntification	Date	e Water WW=V CD=Solid W≈	Sample Date	-	Soil 7-17-18	50:1 7-17-18	Soil 7-17-18	Seil 7-17-18	Soil 7-17-18	Spil 7-7-16			h					
)ENIX	Environmental Laboratories, Inc.	Hyeenix Inc.	Stanfind GT 06		Client Sample - Information - Identification	Mech Sweet	Matrix Code: DW=Crinking Water GW=Ground Water SW=Surface Water WW=Waste Water RW=Raw Water SE=Sediment SL=Sludge S=Soil SD=Soild W=Wipe ONL=Oil B=Bulk L=Liquid	Customer Sample	(1-12.)	(11-11)	th Sidewell (7-8")		(2-0)	Mest Sidowall (7-6") S	Under praises 74 4' S			Acce hed by			Comments, Special Requirements or Regulations:	Shave 5K UST	
	Environme	Customer:	Address:			Sampler's Signature	Matrix Code: DW=Drinking Wate RW=Raw Water Si B=Bulk L=Liquid	PHOENIX USE ONLY	92105	Galor	93101	9310 b	9310 cl	93110	11160			Relinquished by			Comments, Specia	Tank Grave	

	SECTIO	DN D					S	ECTIC	N C	1		24.2				SECT	ION B		No.	SECT	TON A
		20. HAVE YOU ATTACH 21. COMMENTS:						3		H	Example	Example	TANK ID.	Y. I ENGOIN	OPERATO O PERSON	8. TYPE OF OWNER	7. FACILITY OWNER	6. MAILING	4. OF FACILITY	. Substitution	ON A FACILITY
		OU ATTACH						Han I		7/50	7/60	5/75	DATE OF INSTALLATION (Mo./Yr.)		OPERATOR/CONTAC	OWNER	OWNER	BUSINESS NAME AND MAILING ADDRESS,	NON ALL		FACILITY NOTIFICATION  FIRST
ı		ED SKE								15	1	30	LIFE EXPECTANCY (# of years)		NAME	TAN	NAME			4 6 7	STO
١		20. HAVE YOU ATTACHED SKETCH OF TANKS AND LOCATION?  21. COMMENTS:					100			5000	8000	5000	TOTAL CAPACITY (Gals.)	3	רשמים		AMA	Greenwi	QTO		RAGE
١		KS At	+	-						R	8 1	×	IN USE	- CT	य जाना भावत प	PRIVATE		ch E	GREI	SITE I.D.	8
۱		<u>6</u>									- Harris		ABANDONED IN PLACE	- 25	ð	THE .		oar	IMI		<b>३</b> है
ı		CATIO									10.00		EST.	3				of	80 HC		N S
		VES YES											EST. QUANTITY LEFT STORED (if ony). (Gals.)	STATILE		STATE		Greenwich Board of Education	GREENWICH SCHOOL		THE REAL PROPERTY.
											×		REMOVED					9		HENTAL	Photogram of the state of the s
											8/78		DATE TANK LAST USED (Mo./Yr.)							Refer to	
ı										×		×	CHEMICAL LIQUID	אד בו	NO.	MUNICIPAL	NO.	Hay	200	PLE	Ş
200	2. 20 0	2 6 8 N									×			_ [	NO. AND STREET	IPAL	NO. AND STREET	Havemeyer	285 SOUND	ASE TYPE.	Depart VDERGROU HAZARDO 165 Co
W 0.	22. CERTIFICATION: I certify under penalty of low that I have personally examined and am familiar with the information submitted in this and all attached documents and that based on my inquiry of those individuals immediately responsible for obtaining the information, I believe that the submitted information is true, accurate and complete. Penalties: any owner who knowingly fails to notify shall be subject to a civil penalty not to exceed \$10,000 for each tank for which notification is not given or for which folse information is submitted.	2. CERTIFICATION: I certify comined and am familiar with the comments and that based on my to obtaining the information. I be								HEATING FUEL # '	1, 5,1,- Trichloroethane CAS #79016	Heating fuel #2	CHEMICAL NAME OF PRINCIPAL SUBSTANCE (not trade name.) (Enter C.A.S. No., If known)	- 1	290			Bldg., 290	BEACH AVE.	MUST E	STATE OF CONNECTICUT Department of Environmental Protection UNDERGROUND STORAGE FACILITIES PROGRAM HAZARDOUS MATERIALS MANAGEMENT UNIT 165 Capitol Avenue, Hartford, CT 06106 TEL. 556-4630
-		under penalty under penalty information singuiry of those that the s												<del>-</del> .	Greenwich A	FEDERAL (G		Greenwich Avenue	EDGEWATER DRIV	E LEGIBLE!	ROGRAM UNIT
	o knowi or each t sitted.	of law ubmitted individ							- 01	×	×		STEEL FIBERGLASS \$	SNO	Avenue	G.S.A. No.		Aver	TER	ting fo	
******	ngly fails to notify shall but ank for which notification	that I have pe d in this and a uals immediate d information i							0			×	FIBERGLASS REINFORCED PLASTIC OTHER (Specify from list A)	S CONSTRUCTION	0	0.		ant	EDGEWATER DRIVE PER	3	
	notifica	rsonally Il ottach sly respo								×			LINED D						7		福
004	ll be	ed onsible									×	×	UNLINED UNLINED	1	<u>ල</u> ද		S	Q.	9	使 勇	力要
	22.	×.											CATHODIC PROTECTION	16.PR	Greenwich		CITY OR TOWN	Greenwich	STATE OF THE	MR 3 1 1986	CH FIRE DE
	PT 00	M										7	COATED/ WRAPPED	16. PROTECTION	r o	L	Z	ich	GREENWICH	986	
	22c. NAME (Type or Print) Frederick R	A VATURE				7 101							CATHODIC PROTECTION	2					H	22	里
	r Print)	ha					8				m	I	CATHODIC PROTECTION OTHER (Specify from list 8)			L.				89 6	N. N.
	** Kreuter	0							3	7	7	5	CONSTRCTION	17. IN					3	COORDINATES	NCH FIRE DEFINE ONEW 10/85
	ř	Eld.	S-0-12-1	Sylve	evel)	HEFE		200					(See list A&B) G	7. INTEGRAL	CH		2	Q	STATE	TES L	
		A			:				19	10/79	7/60	5/75	STEM b. DATE OF INSTALLATION OR REPLACEMENT (Mo./Yr.)			_	600	4	ZIP CODE		FOR STATE AGENCY USE ONLY B. DATE RCVD BY D.E.P
	0 E 2	2					2001			9	0	5	TION MENT		06830		ò	06830	2	E. DOE	D BY D.
	22d. OFFIC Bldg. Const.	226. DAT			Ė				-		1		MON Si fro							S FACE	
THE STREET	22d. OFFICIAL TITLE (of. saldg. Maintel Construction	STE SIGNED		1 1					E -	d	<b>C</b>	C	MONITORING SYSTEM (Specify type from list 8)	10	(A)	1	~ ;	i î	47 "	DOES FACILITY MEET NEW  PES  1100	A. SITE I.D.
	<b>25</b> 6 €	10,0		12.54				1 1				7	30300	10	(203)		_	(203)	70		D. ENTERED
The state	Maintenative five.	186								NO		NO	DETERMINATION CONDUCTED? (If "YES", enter DATE" and attach results). (If "NO", enter "NO")	EARLIBE	625-7452	n.		625-7400	73 34 04 HONE	ENTS?	0



\$\bar{\Pi}\$

Old Greenwich School

SECTION D SECTION C SECTION B SECTION A 21. COMMENTS: 20. HAVE YOU ATTACHED SKETCH OF TANKS AND LOCATION? YES Example Example 17a., 0 9. PERSON 8. TYPE OF OWNER 6. MAILING ADDRESS **FACILITY NOTIFICATION** 16b. 4. OF FACILITY UNDERGROUND STORAGE ā TANK I.D. FACILITY OWNER OPERATOR/CONTACT BUSINESS NAME AND H LOCATION \* SUBSEQUENT FIRST DATE OF INSTALLATION 0 A T5 Epoxykote 11a. 8/90 5/75 7/60 (Mo./Yr.) New Impressed Current CP LIFE EXPECTANCY
(# of years) 30 30 NAME 1 " Old Greenwich School SITE NAME 115 Same Greenwich Board of Education (if checked, enter no.) CAPACITY (Gals.) 12a 5000 8000 5000 PRIVATE SITE I.D. × × IN USE ABANDONED IN PLACE PG of EST. QUANTITY LEFT STORED 12b. STATUS (If any) (Gals.) STATE & Piping Upgrade exceed \$10.000 for each tank for which not REMOVED 8/78 (Mo.Yr.) TANK LAST USED OIL/PETRO-LEUM PRODUCT 13 TYPE OF CONTENTS × × Refer to INSTRUCTIONS FOR FILING NOTIFICATION before completing form. 290 Greenwich Avenue 285 Soundbeach Ave Edgewater Drive NO. AND STREET MUNICIPAL PLEASE TYPE OR PRINT. ALL THREE COPIES MUST BE LEGIBLE CHEMICAL LIQUID × COPY 2. SENIO TO LOCAL GIDE MADOUAL UNDERGROUND STORAGE FACILITIES PROGRAM 14. CONTENTS and am familiar with the information submitted in this and all attached documents and tha 22. CERTIFICATION: I certify under penalty of law that I have personally examined Penalties: any owner who knowingly fails to notify shall be subject to a civil penalty not based on my inquiry of those individuals immediately responsible for obtaining the information Heating Fuel #2 believe that the submitted information is true, accurate and complete. (not trade name) (Enter C.A.S. No., if known) SUBSTANCE CHEMICAL NAME OF PRINCIPAL 79 ELM STREET, Hartford, CT 06106-5127 Department of Environmental Protection I,I,I, - Tricloroethane Bureau of Waste Management Heating fuel #2 CAS #79016 STATE OF CONNECTION TEL. (860) 424-3374 NEAREST INTERSECTING STREET FEDERAL (G.S.A. NO. cation is not given or for which false informa 15. CONSTRUCTION  $\times$ × STEEL FIBERGLASS REINFORCED PALSTIC OTHER-× (Specify from List A)  $\times$ LINED a. INTERNAL × × CITY OR TOWN **Greenwich** Hd Greenwich CITY OR TOWN UNLINED 16. PROTECTION × COATED/ WRAPPED  $\times$ b. EXTERNAL CATHODIC EPHM-6 Rev 5/94 OTHER-(Specify from List B) CONSTRUCTION MATERIAL (See List A) E H 9-B,C m I 7 STATE 5. LATITUDE CTE 206830 GATE ZIP CODE 01 STATE ZIP CODE PIPING SYSTEM € C I 17. INTEGRAL 3. FEE BILLED b DATE OF INSTALLATION OR REPLACEMENT FOR STATE AGENCY USE ONLY 7/60 5/75 (Mo./Yr.) 12/06 22d, OFFICIA E. DOES FACILITY MEET NEW REQUIREMENTS? MONITORING (Specify type from list B) 8 47 TELEPHONE 34 04 SYSTEM I,K,Q,R ☐ YES 203-01625- 7450 C C TELEPHONE LONGITUDE DATE ENTERED wner or authorized (If "YES", enter "DATE DETERMINATION CONDUCTED? (If "NO", enter "NO") and attach results) 19. FAILURE NO ı

	SECTI	ON D				S	ECTIC	DN C					e e e	SECT	ION B			SECTIO	NA
The second second	16b. A	20. HAVE YOU ATTACH 21. COMMENTS:							Ħ	Example	Example	TANK ID.	9. PERSON	8. TYPE OF OWNER	7. FACILITY OWNER	6. MAILING	4. OF FACILITY	P. SUR COTE	FACHITY
1	A T5 Epoxykote	OU ATTACHE							8/90	7/60	5/75	DATE OF INSTALLATION (Mo./Yr.)	OPERATOR/CONTACT PERSON	OWNER	OWNER	BUSINESS NAME AND MAILING ADDRESS	7,	NOTIFICATION OR SUBSEQUENT NOTIFICATION (III	FACILITY NOTIFICATION
	Syk.	DSK							30	1	30	LIFE EXPECTANCY = (# of years)	NAME		NAME	NAME	SITE	(If checked, enter No.)	10
	čte	20. HAVE YOU ATTACHED SKETCH OF TANKS AND LOCATION? 21. COMMENTS:					200		5000	8000	5000	TOTAL CAPACITY (Gals.)	Fred		SAMB	Greenwich	OLD GREENWICH SCHOOL		≃√ m̃
		S >							M	The state of	×	IN USE	Kreuter	PRIVATE			WIC	SITE I.D	N
1	100	5		= 8							Fa	ABANDONED IN PLACE	Ä	m		Board	S		<b>≔</b> 8
ı		CATIO												1		of	OE		O S
	Ġ.	ON? YES	8									EST. QUANTITY LEFT STORED (if ony). (Gali.)		□ STATE		Education	a.		M
	188									×		REMOVED				8		ETTAL	Ba
Service Comment			100							8/78		DATE TANK LAST USED (Mo./Yr.)		Ð				Refer to	Boom
5		- 1							M		×	OIL/PETRO-	<b>E</b>	MUNICIPAL	NO.	E S	NO	NST PL	С
201	7:0 = =									×		CHEMICAL LIQUID	Haveneye	CIPAL	NO. AND STREET	Haveneyer	285 Sound	EASE TYPE.	Depar NDERGROU HAZARD
/ 9" nrun to 1 novi	Information, I believe that the submitted information is true, eccurate and compose, Penalties: any owner who knowingly fails to notify shall be subject to a civil penalty not to exceed \$10,000 for each tank for which notification is not given or for which false information is submitted.	22. CERTIFICATION: I certify under penalty of law that I have personally examined and am familiar with the information submitted in this and all attached documents and that based on my inquiry of those informations in the information in the property of the companion of the comp	375	2				A STANFORM	Heating Fuel #2	l, l, l, - Trichloraethane CAS #79016	Heating fuel #2	CHEMICAL NAME OF PRINCIPAL SUBSTANCE (not trade name.) (Enter C.A.S. No., If known)	Haveneyer Building, 290 Greenwich	FEDERAL		Building, 290 Greenwich	Beach Avenue	TEL. 566-4630  PLEASE TYPE. ALL THREE COPIES MUST BE LEGIBLE!  Refer to INSTRUCTIONS FOR FILING NOTIFICATION before completing form.	STATE OF CONNECTICUT  Department of Environmental Protection  UNDERGROUND STORAGE FACILITIES PROGRAM  HAZARDOUS MATERIALS MANAGEMENT UNIT  165 Capital Avenue, Hartford, CT 06106
- 811	notify shall b	nalty of law in this and immediately						WA.	M	×		STEEL CO		G.S.A. No.			VIERSECTI	pleting to	
EIDE MADOUAI	bs (tube, accurate and compress) be subject to a civil penalty not to given or for which falsa information	that I have persall attached doc									×	FIBERGLASS A TENTO TO THE CONTROL OF	Avenue	0.		Avenue	Rdgewater Drive	, M	and A
	/il pena	onally e uments							M			LINED 2							BAG
	fly not to ormation									×	×	UNUNED UNUNED	Gr	CHACL GO ALL	CITY OR TOWN	Green	Old Gr		
	Fre	22a. SI							M			CATHODIC PROTECTION	Greenwich	ZWOT	4 TOW	Greenwich	Old Greenwich		
	Frederick	SIGNATURE							M			COATED/ WRAPPED	10	ب		wic	Ben		
	ick						li .	1	M		8 6	CATHODIC PROTECTION	2			9	wich	׺	m P
	Frint)			=	+			D, K	B,C,	Ш	I	CATHODIC PROTECTION OTHER (Specify				H		D. GRID COORDINATES	ЕРНМ-6 REV. 3/90
	Kreuter	Ed		-	7			<b>D</b> X	C . 7	7	ယ	from list 8)	17					0080	EV. 3
	utei	30					7		C	8	I	PROTECTION (see list B)	CT:	2	· · ·	0 4	o vi	→ NATES	-
		11					Ì		<b>5</b> 7			MATERIAL PROTECTION (see list B)  REPLA		STATE	STATE		m	9	200
		M		= 15					8/90	7/60	5/75	STEM b. DATE OF INSTALLATION OR REPLACEMENT (Mo./Yr.)	96	ZIP CODE	ZiP CODE	390	41 °		CYUS
	22d.	226.		1	1				0			LENT OF	06830	m l	OE.	06830	21	E. DOES FACILITY MEET NEW	FOR STATE AGENCY USE ONLY
	Director,	DATE SIGNED				-			H			MONI SY (Spec						ACIUN (	>
	AL TIT	SIGNE							I,K,Q,R	C	_	18. MONITORING SYSTEM (Specify type from list 8)	N	Ħ	^ I	N	47 "	YES	40.00
	Director, Fac lanning & Op	7	State to the State		372				<b>[30]</b>		-		203	TELEPHON	( )	203	73 §	NEW	SITE I.D.
	22d. OFFICIAL TITLE (of owner or sufficience)  Director, Facilities  Planning & Operations									1	O	DETERMINATION CONDUCTED? (If "YES", onter DATE" and attach results). (If "NO", onter "NO")	<b>O</b>	in .	N	625-7400	34 04 "		



# ALPHA TANK COMPANY INC.

Tanks For All Purposes • General Steel Plate Construction

1850 STEINWAY ST. • LONG ISLAND CITY, N.Y. 11105 718-274-3700

## 30 Year Limited WARRANTY

The below listed underground AT-5 Epoxykote Cathodic Protected fuel tank is warranted against failure due to defective materials and workmanship for a period of (1) year after delivery date to the job site. In addition the tank is also warranted against failure due to exterior corrosion caused by reaction with the surrounding soil environment for a period of (30) years after delivery date to the job site.

The tank must be installed in accordance with the applicable local codes and regulations in effect and installation guidelines supplied with the tank. In the event of a suspected tank leak or failure, the purchaser must promptly inform us in writing so we can inspect the tank site prior to or during excavation, and the tank after it is excavated.

Our obligation under this warranty is limited to at our option:

a) repair of the original tank

b) delivery of a replacement tank of the same size and quality as the original tank

c) refund of the original purchase price

We are not liable for failure of the piping system connected to the tank, labor or other installation costs associated with the replacement tank, nor for any consequential damages to person or property resulting from or attributed to the failure of the tank system regardless of the cause of failure.

No other limited warranty of any kind, expressed and or implied which exceed the aforesaid obligations are hereby disclaimed and excluded from this agreement.

<u>TANK SIZE & SERIAL NUMBER</u>

(3) Und. 5,000 gal. 96" dia. AT-5 Double Wall J-370466, J-370468 & J-370469

DELIVERED TO: 7/18 & 7/19/90

Schools in Conn.

DATE DELIVERED:

7/18 & 7/19/90

**PURCHASER:** 

Arnie's Plbg. Htg.

& Air Condit.

135 Island Brook Ave

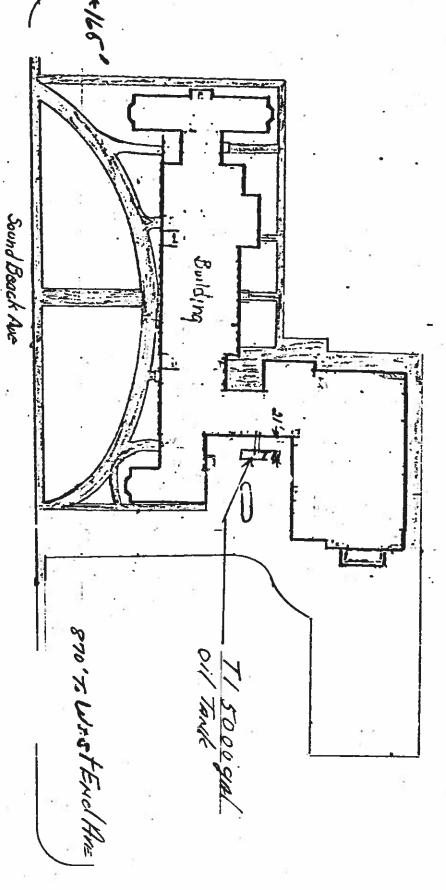
Bridgeport, Ct. 06609

Neil H. wegman

General Manager

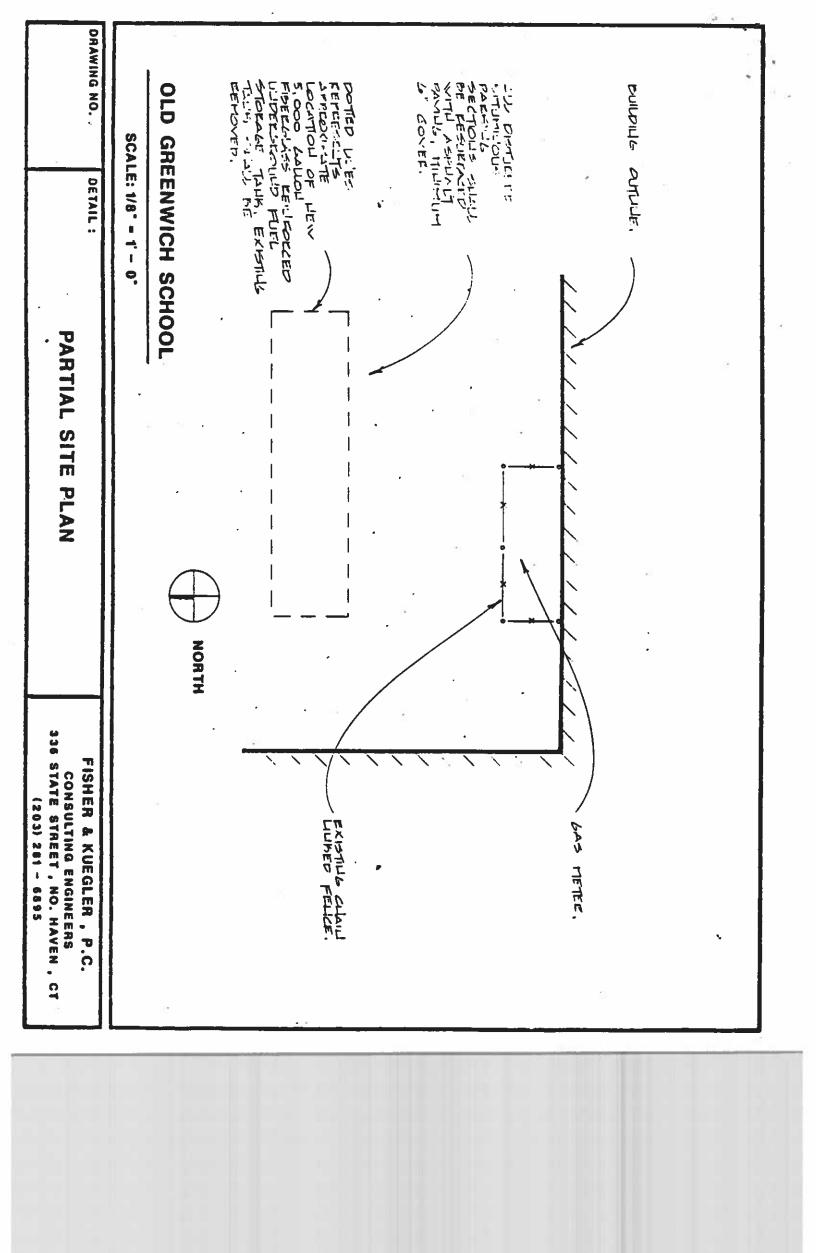
LONGITUDE: 73 34' 04"

LATITUDE: 41 01' 47"

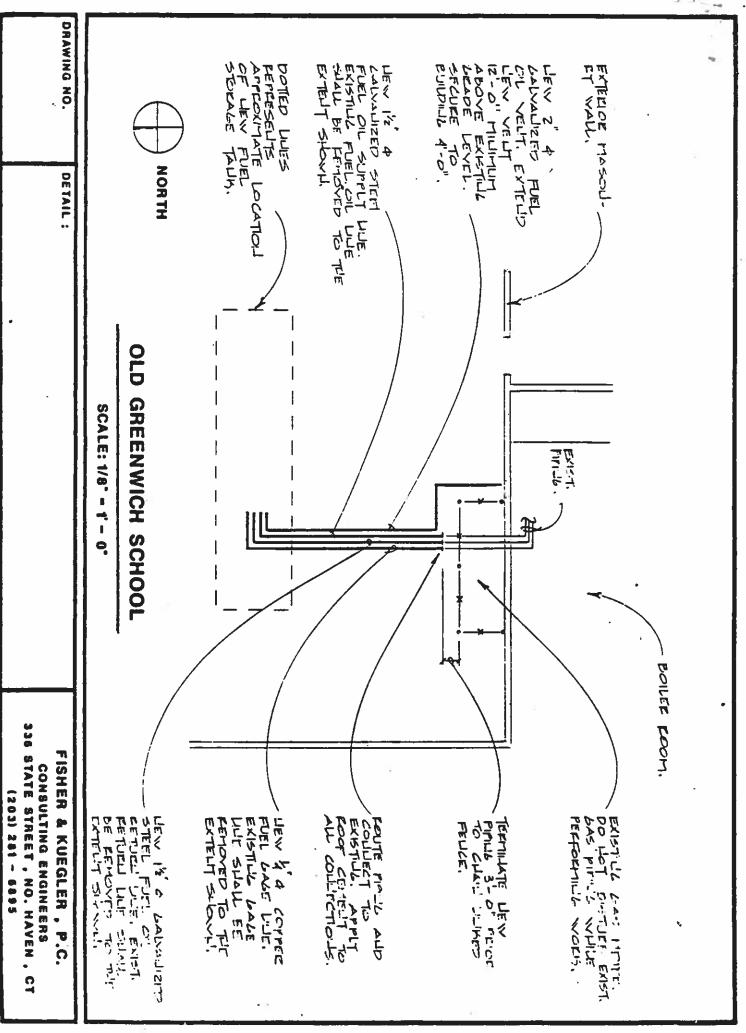


₹

Old Greenwich School







### **Elyssa Schwendy**

From: Long, Michael < Michael.Long@greenwichct.org >

**Sent:** Friday, March 24, 2023 8:28 AM

To: Elyssa Schwendy

Cc:Baisley, Caroline; Ceglio, PatriciaSubject:[External] 285 Sound Beach Ave

Attachments: ES - Complaints for Parcel 06-4503-S - 285 SOUND BEACH AVENUE - SEWAGE Rec d

5-1-2014.pdf; ESL - Environmental Reports for GREENWICH PUBLIC SCHOOLS, - 285

SOUND BEACH AVENUE - 12-8-2021 - ASBESTOS.pdf

Elyssa, see the attached concerning your FOIA request regarding the above address. Based on our conversation this morning you are already working with the Board of Education regarding information they have on the property.

Michael Long Greenwich Health Department

### STATE OF CONNECTICUT DEPARMENT OF PUBLIC HEALTH

### Town Old Greenwich

Only

### ASBESTOS ABATEMENT NOTIFICATION FORM

See Instructions on our program website. Checks made payable to "Treasurer, State of Connecticut"

Post Mark	12/8/2021
Check No	1607
Check Amt \$	100.00
Trans	22-289
Rec #	Contraction and a state

1. TYPE OF NOTIFICATI	ION		Trans 22-289
		E. Emergency	Rec#
A. New B. Blanket	C. Cancelation D. Revised  Revision # ITEMS REVISE		F. Postponed
	NEVISION #		
Explain Emergency			
2. ABATEMENT CONTRA	ACTOR		
Contractor_Name	AAIS, a division of Spectrum Environmental, LLC DBA AI	oy Group Licens	se # <b>53.000879</b>
Contractor_Address	P.O. Box 26066	C C	ith Codragu
Contractor_City Contractor_State	West Haven CT C_Zipcode 06516		ith Godreau 03) 932-2992
	CT C_Zipcode 06516	C_Phone (20	33) 932-2992
3. FACILITY OWNER Owner_Name	Greenwich Public Schools		
Owner_Address	290 Greenwich Ave		
Owner_City	Greenwich	O Contact Dar	niel Watson
Owner_State	CT O Zipcode 06830-	-	35851777
4. PROJECT			
Name of Facility	d Greenwich School		
Floject_Address	5 Sound Beach Ave	V <u>-</u>	3 T 3 S
Troject_city	d Greenwich		Robert Brown
Project State C7	Project_Zipcode 06870	Project_Phone 20	039880771
5A. ABATEMENT START I	DATE 2021-12-27 5B. AB	ATEMENT END DA	ATE 2021-12-31
REVISED ST	ART	REVISED E	ND
6. ONLY FOR PROJECTS OF	160 SQUARE FEET OR GREATER	TOTAL C	OST \$0.00
6A. 1% of TOTAL COST	\$0.00 plus \$100 6B.	(Notification Fee Due)	\$100.00
FOR REVISIONS, ADDITIONAL O	COST \$0.00 Additional 1%	Fee Owed \$0.00	Paid to Date F   W   F
7. FACILITY USE A.	School (K-12) D. Office	G. Religious	111111
COSER DAVID Y	Public E. College	H. Residential	# of Units
c. N	Manufacturing F. Commercial	I. Other, Specify	DEC 1 0 2021
8. BUILDING DATA	Sq. Ft. <b>70242</b>	Age 119 Years	Number Floors 3 Public Health
9. CLASSIFICATION	Renovation Dem	olition Order	ed Demo (ATTACH ORDER)
	Full Containment with New Pressure		. Exterior
10. TECHNIQUE	Full Containment with Neg Pressure		
В.	Alternative Work Practice (pre-approv	<b>-</b>	. Spot Repair
В.	Alternative Work Practice (pre-approv	ed) D	. Spot Repair Lic # 48
В.	NOTIFICATION TO THE CONTRACT OF THE CONTRACT O	ert Brown	A 110
B. If	Alternative Work Practice (pre-approv  AWP, Name of Project Designer Robe  A. Removal   B. Encape	ert Brown	Lic # 48

### 13. TYPE AND AMOUNT OF ASBESTOS CONTAINING MATERIAL TO BE ABATED

### FRIABLE MATERIAL (report in square footage)

A. Sprayed/Troweled on	E. Duct Insul	
B. Boiler Insulation	F. Ceiling Tiles	
C. Tank Insulation	G. Other (Specify) Other	20-6-16
D. Breeching Insulation	O. Other (Specify) Other	Zusi piaster

PIPE INSULATION: Measure outside diameter (OD) of pipe, multiply the length of pipe (linear feet) times the CF to report total pipe insulation in square feet (add all SF quantities below) **Conversion Factor** 

Total Columns 0

H. Pipe Insulation SF

SPECIFY TYPE

SQ FT

OD	QTY LF	x CF	= SQ FT	OD	QTY LF	x CF	= SQ FT
1	0	0.26	0	0	0	0	0
2	0	0.52	0	0	0	0	0
3	0	0.78	0	0	0	0	0

SQ FT SPECIFY TYPE NONFRIABLE CATEGORY 2 I. Floor Coverings/Tiles Transite board J. Roofing, Specify M. Other NF, Specify K. Packings, Gaskets N. Other NF, Specify

14. HAULER \*list up to 3 haulers

Hauler 1 Name	TRANSWASTE, Inc.	Hauler 2 Name	ITS ABOUT TIME LOGISTICS (IAT)
Hauler 1 Address	3 Barker Drive	Hauler 2 Address	174 South Road, Suite 111
Hauler 1 City	Wallingford	Hauler 2 City	Enfield
Hauler 1State,Zip	CT, 06492	Hauler 2 State, Zip	CT, 06082
Hauler 1 Contact	Cindy Devaglia	Hauler 2 Contact	Louise Cadavid

Hauler 3 Name Strategic Environmental Services Hauler 3 Address 27 Kreiger LaneUnit 10 Hauler 3 City Glastonbury CT, 06033 Hauler 3 State, Zip Jennifer Mancini Hauler 3 Contact

**NONFRIABLE CATEGORY 1** 

Landfill 1 Name	Modern Landfill	Landfill 2 Name	Hakes Landfill			
Landfill 1 Address	4400 Mount Pisgah Road	Landfill 2 Address	4376 Manning Ridge Road			
Landfill 1 City	York	Landfill 2 City	Painted Post			
Landfill 1 State,Zip	PA, 17406	Landfill 2 State,Zip	NY, 14870			
Landfill 1Contact	Jim Kuhn	Landfill 2 Contact				
Landfill 3 Name	Minerva Enterprises, LLC	Form P	repared by (printed)			
Landfill 3 Address	8955 Minerva Road	Keith Godreau				
Landfill 3 City	Waynesburg	Signature				
Landfill 3 State, Zip	OH, 44688					
Landfill 3 Contact	Bruce Sullivan					

Sawid BEACH AUB AND

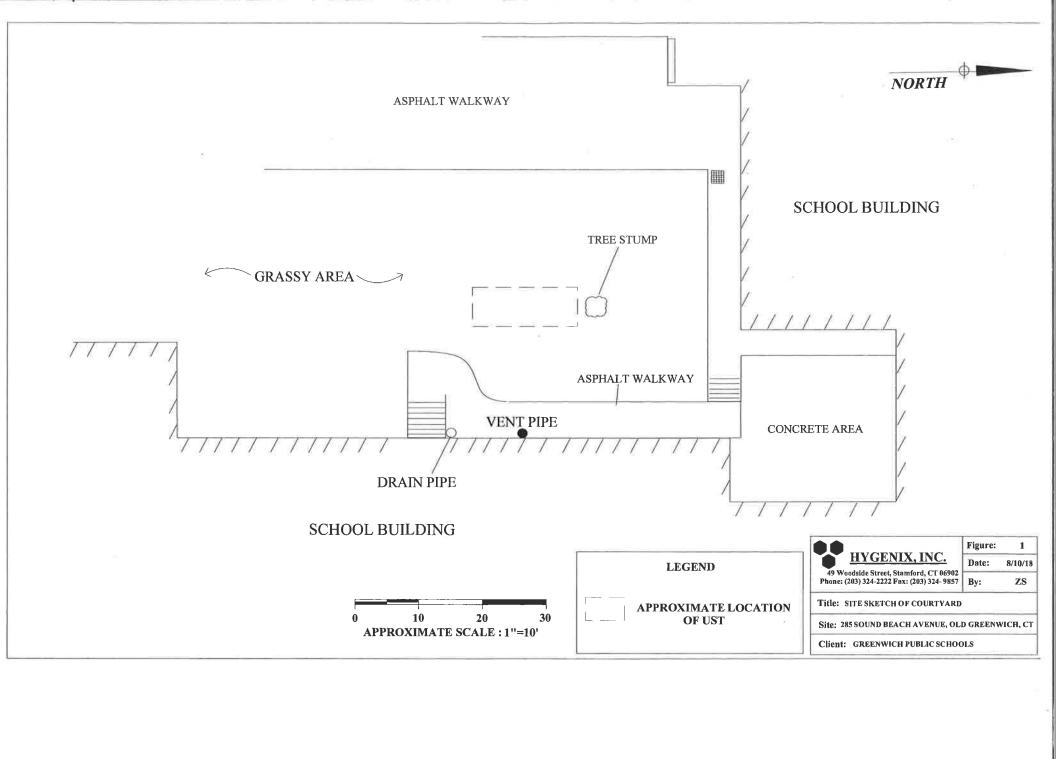
Hafalir Sevent 5/1/14

Page\_\_\_\_ of \_\_\_\_

ECTION REPORT FOOD SERVICE ESTABLISHMENTS

STATE OF CONNECTICUT DEPARTMENT OF PUBLIC HEALTH

CONTINUA	TION SHEET	Guen	
NAME OF E	STABLISHMENT	TOWN 2 FEMA FOOT Sheets	
- Do	in trangione	2 EPA - School Cleanup	Koger
INSPECTION FORM #	O	REMARKS	
	May 1st Ok	H Greenwich School -	· Sevage Backup Level
9:20	2 Classroom	s + 1 Hall way affect	Sewage Backup Front Led by backerp
	All porous	- items removed?	from classrooms
	1	to be discon	
	All NON DOC	ous- 7tems being	removed from
		class room for	
			n clean area until
		classrooms co	en be used.
	Hallmay + 21	Classrooms-all se	wage has been
		wet vacrimed	
tans	on Hallway		ach + water and
	· · · · · · · · · · · · · · · · · · ·	commercal de	esinfectate Floor
		Cleaner.	
	Hygonix will	be coming back	out to inspection.
	walls behin		Dalls only affects
	2-3". No	contact w/ items?	n cabruets+
	shelving.		
DUTIAL (DIC			crea citter Clean up.
INITIAL (INS	OFECTOR)	INITIAL (PERSON IN C	narue)
	Distribution: 1st	- White - Health Department 2nd - Yellow - 0	Owner/Manager





# Electronic Transmittal Form for DEEP Remediation and LUST Secure File Transfer (SFT)

DEPARTMENT OF ENERGY AND ENVIRONMENTAL PROTECTION REMEDIATION DIVISION LEAKING UNDERGROUND STORAGE TANK COORDINATION PROGRAM

www.ct.gov/deep

This Electronic Transmittal Form is to be used when submitting a document to the Connecticut SFT website. This form must be completed and included as the cover sheet of your electronic document.

Requirements for Transmittals through the SFT website:

- Only document types identified in Part III below may be submitted through the SFT website.
- Documents submitted through the SFT website must include all applicable figures, tables and laboratory data.
- Files must be formatted as PDF/A and use the appropriate naming convention:
  - For Remediation Filings: REM\_RemID\_DocumentType\_DateofDocument Example: REM\_1234\_MonitoringReport 01-01-2001
  - o For LUST Filings: LUST\_SiteAddress\_Town\_AbbreviationForDocumentType\_DateofDocument

Example: LUST\_1MainStreet\_Hartford\_ESA\_01-01-2001

Note: For AbbreviationForDocumentType" use appropriate abbreviation on page 2 of this form

### Part I: Program Type (Select either Remediation or LUST as your Primary Program Type)

Remediation	□ LUST
Primary Program: Select Primary Program	UST Facility ID: 57-4748 (if applicable)
*Rem ID: (required)	Spill Case Number: N/A (if known)

#### Part II: Site Information

Site Name: Old Greenwich School

Site Address: 285 Sound Beach Avenue

City/Town: Old Greenwich State: CT Zip Code: 06870

Secondary Programs (complete as many as applicable for this document):

Program: Select Secondary Program

Project ID:

Provide Project ID for each secondary program if it is known.

Each program has a unique ID (i.e. Rem ID, Spill Case #, UST Facility ID, PCB File #, etc.)

#### Part III: Document Information

LUST - Tank Closure Assessment Report/UST Closure Report

Date of Document: 7/27/2018

### Part IV: Submitter Information

Name: Zach Simmel \*\*E-mail: zsimmel34@yahoo.com

\*\*By providing this e-mail address you are agreeing to receive official correspondence from the department, at this electronic address, concerning the subject document. Please remember to check your security settings to be sure you can receive e-mails from "ct.gov" addresses. Also, please notify the department if your e-mail address changes.

Name of company/business this document is being submitted on behalf of: HYGENIX, Inc.

### TANK CLOSURE REPORT

SITE LOCATION: Old Greenwich School

285 Sound Beach Avenue Old Greenwich, CT 06870

CLIENT:

Greenwich Public Schools

Havemeyer Building
Attn: Dan Watson

290 Greenwich Avenue Greenwich, CT 06830

**INVESTIGATOR:** 

Zachary Simmel, BS Arthur Morris, MS, LEP

PROJECT DURATION:

July 17, 2018

### **INTRODUCTION**

HYGENIX, Inc. was retained by Greenwich Public Schools to oversee the excavation and removal of one (1) 5,000 gallon out-of-service underground #2 heating oil storage tank (UST). The UST was located in an asphalt-paved parking area adjacent to the boiler room on the northern side of the building. Currently, the building is heated by natural gas.

Regulatory tank notification records on file at the Connecticut Department of Energy and Environmental Protection (CT DEEP) indicate the following:

Old Greenwich School -

Site ID No. 57-4748, size of tank 5,000 gallons,

Tank ID: T1R1; Date of installation 09/90

Greenwich Public Schools hired Connecticut Tank Removal Inc (CTR), an environmental excavation contractor, to remove the UST and HYGENIX, Inc. to collect confirmatory soil samples following the removal of the UST.

### **SCOPE OF WORK:**

The scope of the work included overseeing the removal of the underground storage tank and collecting confirmatory soil samples from the tank grave. HYGENIX staff was present to screen soil samples with a Mini-Rae Photoionization analyzer, collect soil samples from the base and sidewalls of the tank grave, submit representative samples to a state certified laboratory, provide verification of completeness of the work, and prepare a tank closure report.

### REMOVAL OF UST

Zach Simmel, a representative of Hygenix, was present on July 17, 2018 to monitor excavation activities, screen soils with a PID analyzer and to collect confirmatory soil samples. Upon Hygenix's arrival, asphalt and overburden soils over the top of the tank were already removed and the tank was being removed. As excavation proceeded, the soils were screened with a MiniRae 3000 Photoionization Detector (PID) with a 11.7 ev lamp. The analyzer is sensitive to volatile organic compounds and was used to assist with the screening and identification of any petroleum affected soil. The overburden material above the surface of the tank had no indication of any contamination. Upon unearthing the surface of the tank, CTR removed a section of the top of the tank and pumped the residual liquid product from the tank. According to Julio Garrachon, the Project Manager with CTR, approximately 5,000 gallons of liquid product was pumped from the tank. The tank and lines were then rinsed and cleaned.

The tank was then lifted from the tank grave by an excavator and inspected. There was no evidence of any staining on the exterior of the tank. The tank was in good condition with no visible evidence of any pinholes or leakage. The tank was a STI-P3 tank with a cathodic anode at each end. Soils around the tank, each sidewall and the base, were screened with the PID analyzer and showed no evidence of any contamination. The final dimensions of the excavation measured approximately 17' wide x 21' long x 10' deep.

Upon removal of the tank and soil screening, two (2) samples were collected from the base of the excavation, one from east and west. Four (4) samples were collected from the sidewalls of the excavation, one from the north, south, east and west. Additionally, one (1) sample was collected from beneath the piping associated with the UST. The collected samples showed no visible evidence of any impact and all had negligible PID readings. The west end base sample was analyzed for CT Extractable Petroleum Hydrocarbons (ETPH) and Volatile Aromatic Organic Compounds by EPA Method 8260 preserved in the field by EPA Method 5035. The east end base sample was analyzed for CT ETPH and Semi-volatile organic compounds (PAHs) by EPA Method 8270D. The sidewall samples and sample beneath the piping were analyzed for CT ETPH. The soil samples were submitted to Phoenix Environmental Laboratories, Inc. in Manchester, CT. **Table 1** lists the analytical results. In brief, all of the sample results were either below the limits of laboratory detection or well below applicable regulatory soil criteria (Residential Direct Exposure Criteria and GA Pollutant Mobility Criteria).

TABLE 1. Summary of Analytical Results - 5,000 Gallon UST Confirmation Soil Samples

Location	Analytical Methods	Compounds Detected	Result	Standard RDEC (mg/kg)	Pollutant M (mg/kg) GA	obility Criteria GB
Base of Grave West End	CT ETPH	ND	BDL	500	500	-
@ 11-12 ft bg	EPA Method 8260 (Aromatics)	ND	BDL		-	-

Base of Grave East End	CT ETPH	ND	BDL	500	500	=
@ 11-12 ft bg	EPA Method 8270D (PAHs)	Fluoranthene Pyrene	0.29 0.30	1000 1000	5.6 4.0	
North Sidewall @ 7-8 ft bg	CT ETPH	ND	BDL	500	500	-
South Sidewall @ 7-8 ft bg	CT ETPH	ETPH	120	500	500	
East Sidewall @ 7-8 ft bg	CT ETPH	ND	BDL	500	500	<del></del> :
West Sidewall @ 7-8 ft bg	CT ETPH	ND	BDL	500	500	u <del>- 1</del> 1
Below Piping @ ±4 ft bg	CT ETPH	ND	BDL	500	500	.57

ND= none detected; BDL= Below Analytical Detection Limit; NA=Not applicable ETPH results in mg/kg

**Figure 1** is a street map showing the location of the site. **Figure 2** is a USGS map showing the location of the site. **Figure 3** details the location of the former underground tank and confirmation sampling locations.

### **FINDINGS AND CONCLUSION**

A 5,000 gallon out-of-service underground #2 heating oil tank was removed from the property located at Old Greenwich School at 285 Sound Beach Avenue, Old Greenwich, CT. The heating oil tank was located in an asphalt-paved parking area adjacent to the boiler room on the northern side of the building and had been used to heat the building on the site. The steel tank was intact with no observable staining, and the tank grave showed no evidence of any release from the tank.

Confirmatory soil sampling was conducted within the tank grave. A confirmatory soil sample was collected from each side-wall, and two (2) samples were collected from the bottom of the excavation. Additionally, a sample was collected beneath the piping associated with the UST. The initial samples were screened with a photoionization detector. The west end base sample was analyzed for CT ETPH and Volatile Aromatic Organic Compounds by EPA Method 8260 preserved in the field by EPA Method 5035. The east end base sample was analyzed for CT ETPH and Semi-Volatile Organic Compounds (PAHs) by EPA Method 8270D. The sidewall samples and sample beneath the piping were analyzed for CT ETPH. The samples were submitted to Phoenix Environmental Laboratories in Manchester, CT. In brief, all of the levels were either below respective analytical detection limits or well below the applicable regulatory soil criteria.

The tank grave area was back filled with clean soil and crushed stone to grade. The grave was then paved over with asphalt. In summary, the laboratory results of all of the confirmation samples demonstrate compliance with the applicable regulatory soil criteria,

the Residential Direct Exposure Criteria and the GA Pollutant Mobility Criteria. No further investigation of the tank grave is indicated.

### **LIMITATIONS**

HYGENIX, Inc. has performed its services, within the limits stated in the proposal, with the usual thoroughness and competence of the engineering/environmental profession.

The findings in this report are based upon visual observation of the site, documents reviewed and physical sampling or monitoring, as described in this report, and applied to site conditions existing at the time of investigation and those reasonably foreseeable. Our findings cannot necessarily apply to site changes of which this office is not aware and has not had the opportunity to evaluate. The conclusions in this report are professional opinions based solely upon these findings and are intended exclusively for the purpose outlined herein and at the site location or activities indicated. It should be noted that the sampling and testing was limited to areas subject to sampling and testing. The conclusions and recommendations are based upon the findings of this investigation which may change with new or additional findings. The levels detected have been compared against current standards set-forth in Sections 22a-133k-1 though 22a-133k-3 of the Regulations of Connecticut State Agencies, and subject to interpretations thereof.

This report is for the sole use of our client. The scope of services performed in execution of this investigation may not be appropriate to satisfy the needs of other users and reuse of this document or the findings, conclusions, or recommendations presented herein is at the sole risk of said user.

Senior Evaluator:

Date: July 27, 2018

Arthur Morris, MS, LEP HYGENIX, Inc.

Principal Investigator:

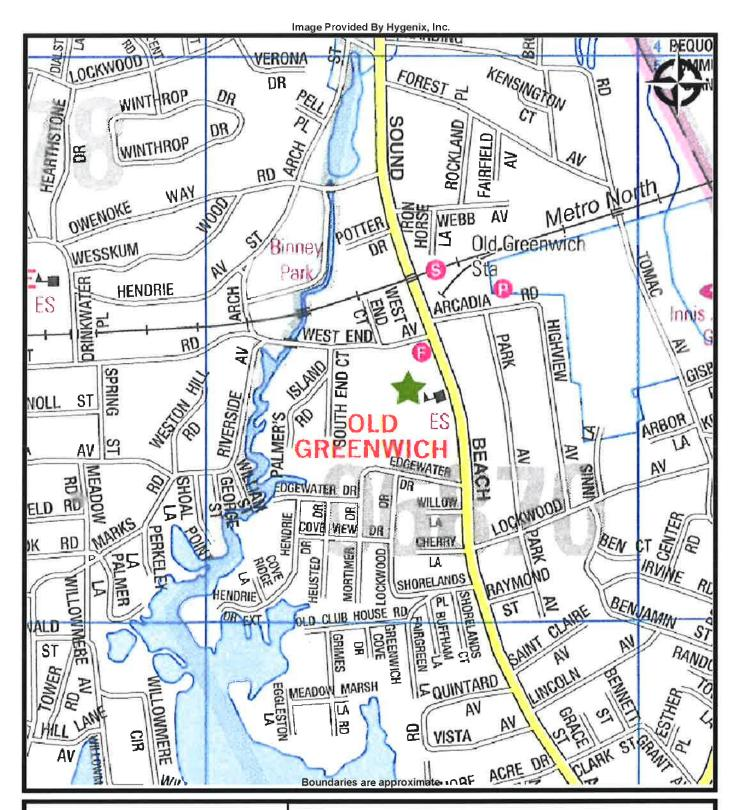
Zachary Simmel, BS

HYGENIX, Inc.

### **LIST OF FIGURES**

FIGURE 1: Street Map w/ Site Location FIGURE 2: USGS Map w/ Site Location

FIGURE 3: Site Sketch



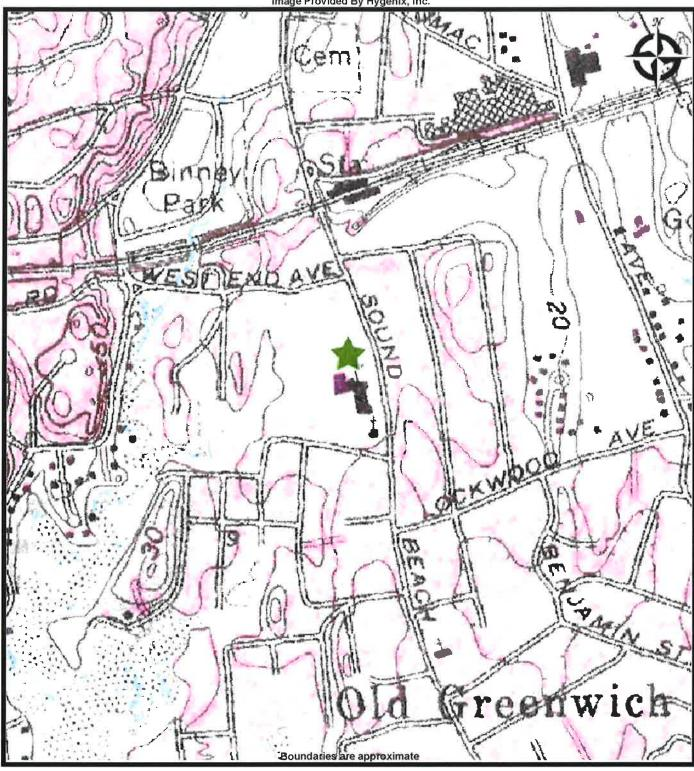


49 Woodside Street Stamford, CT 06902 Environmental Consultants & Laboratory Services

### FIGURE 1 - STREET MAP

285 Sound Beach Avenue
Old Greenwich, Connecticut 06870

Image Provided By Hygenix, Inc.



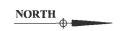


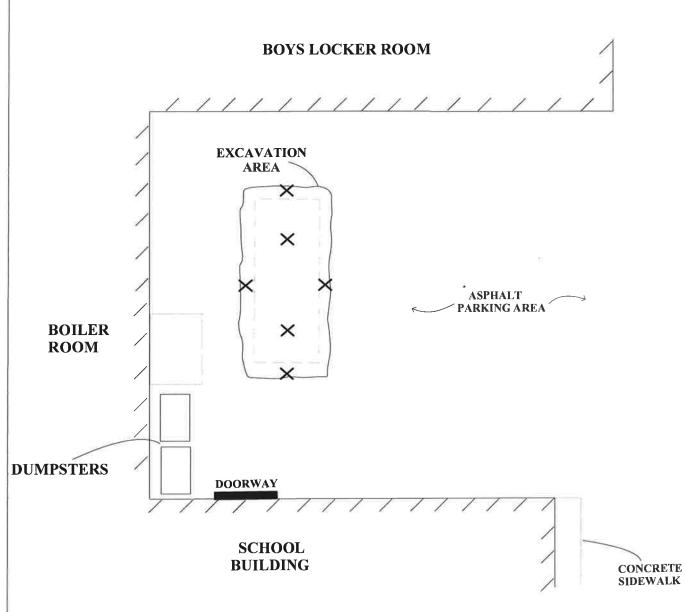
HYGENIX, INC.

49 Woodside Street Stamford, CT 06902 Environmental Consultants & Laboratory Services

**FIGURE 2 - TOPO MAP** 

285 Sound Beach Avenue **Old Greenwich, Connecticut 06870** 





### DRAWING NOT TO SCALE

### **LEGEND**

X CONFIRMATORY SOIL SAMPLE LOCATION

FORMER UNDERGROUND STORAGE TANK



49 Woodside Street, Stamford, CT 06902 Phone: (203) 324-2222 Fax: (203) 324- 9857 Date: 7/26/18

Figure: 3

By: ZS

Title: SITE SKETCH

Site: OLD GREENWICH SCHOOL, 285 SOUND BEACH AVENUE, OLD GREENWICH, CT

**Client: GREENWICH PUBLIC SCHOOLS** 


## SITE PHOTOGRAPHS



View of UST on flatbed



View of UST on flatbed



Stockpiled overburden soil



View of partially filled tank grave

## PHOENIX ENVIRONMENTAL LABORATORY REPORT(S)



Monday, July 23, 2018

Attn: Art Morris Hygenix

49 Woodside St. Stamford, CT 06902

Project ID:

**OLD GREENWICH SCHOOL** 

Sample ID#s: CA92105 - CA92111

This laboratory is in compliance with the NELAC requirements of procedures used except where indicated.

This report contains results for the parameters tested, under the sampling conditions described on the Chain Of Custody, as received by the laboratory. This report is incomplete unless all pages indicated in the pagination at the bottom of the page are included.

All soils, solids and sludges are reported on a dry weight basis unless otherwise noted in the sample comments.

A scanned version of the COC form accompanies the analytical report and is an exact duplicate of the original.

If you have any questions concerning this testing, please do not hesitate to contact Phoenix Client Services at ext. 200.

Sincerely yours,

Phyllis/Shiller

**Laboratory Director** 

**NELAC - #NY11301** 

CT Lab Registration #PH-0618 MA Lab Registration #M-CT007

ME Lab Registration #CT-007

NH Lab Registration #213693-A,B

NJ Lab Registration #CT-003

NY Lab Registration #11301

PA Lab Registration #68-03530

RI Lab Registration #63

UT Lab Registration #CT00007

VT Lab Registration #VT11301



587 East Middle Tumpike, P.O. Box 370, Manchester, CT 06045 Fax (860) 645-0823 Tel. (860) 645-1102

**Analysis Report** 

July 23, 2018

FOR:

Attn: Art Morris

Hygenix

49 Woodside St. Stamford, CT 06902

Sample Information

SOIL

**HYGENIX** 

Rush Request:

Location Code:

72 Hour

Collected by:

Received by:

Analyzed by:

SW

see "By" below

07/17/18

Time

Date

07/17/18

17:17

P.O.#:

Matrix:

**Laboratory Data** 

**Custody Information** 

SDG ID: GCA92105

Phoenix ID: CA92105

Project ID:

**OLD GREENWICH SCHOOL** 

Client ID:

W END BASE (11-12 FT)

RL/

Parameter	Result	PQL	Units	Units Dilution		Ву	Reference	
Percent Solid	86		%		07/17/18	Q	SW846-%Solid	
Extraction of CT ETPH	Completed				07/17/18	NT/V	SW3545A	
TPH by GC (Extractable	e Products	s)						
Ext. Petroleum H.C. (C9-C36)	ND	 58	mg/Kg	1	07/19/18	JRB	CTETPH 8015D	
Identification	ND		mg/Kg	1	07/19/18	JRB	CTETPH 8015D	
QA/QC Surrogates								
% n-Pentacosane	92		%	1	07/19/18	JRB	50 - 150 %	
Aromatic Volatiles								
1,2,3-Trichlorobenzene	ND	0.0096	mg/Kg	1	07/18/18	JLI	SW8260C	
1,2,4-Trichlorobenzene	ND	0.0096	mg/Kg	1	07/18/18	JLI	SW8260C	
1,2,4-Trimethylbenzene	ND	0.0096	mg/Kg	1	07/18/18	JLI	SW8260C	
1,2-Dichlorobenzene	ND	0.0096	mg/Kg	1	07/18/18	JLI	SW8260C	
1,3,5-Trimethylbenzene	ND	0.0096	mg/Kg	1	07/18/18	JLI	SW8260C	
1,3-Dichlorobenzene	ND	0.0096	mg/Kg	1	07/18/18	JLI	SW8260C	
1,4-Dichlorobenzene	ND	0.0096	mg/Kg	1	07/18/18	JLI	SW8260C	
Benzene	ND	0.0096	mg/Kg	1	07/18/18	JLI	SW8260C	
Chlorobenzene	ND	0.0096	mg/Kg	1	07/18/18	JLI	SW8260C	
Ethylbenzene	ND	0.0096	mg/Kg	1	07/18/18	JLI	SW8260C	
Isopropylbenzene	ND	0.0096	mg/Kg	1	07/18/18	JLI	SW8260C	
m&p-Xylene	ND	0.0096	mg/Kg	1	07/18/18	JLI	SW8260C	
Methyl t-butyl ether (MTBE)	ND	0.0096	mg/Kg	1	07/18/18	JLI	SW8260C	
Naphthalene	ND	0.0096	mg/Kg	1	07/18/18	JLI	SW8260C	
n-Butylbenzene	ND	0.0096	mg/Kg	1	07/18/18	JLI	SW8260C	
n-Propylbenzene	ND	0.0096	mg/Kg	1	07/18/18	JLI	SW8260C	
o-Xylene	ND	0.0096	mg/Kg	1	07/18/18	JLI	SW8260C	
p-lsopropyltoluene	ND	0.0096	mg/Kg	1	07/18/18	JLI	SW8260C	
20								

Project ID: OLD GREENWICH SCHOOL Phoenix I.D.: CA92105
Client ID: W END BASE (11-12 FT)

Parameter	Result	RL/ PQL	Units	Dilution	Date/Time	Ву	Reference
*	ND	0.0096	mg/Kg	3	07/18/18	JLI	SW8260C
sec-Butylbenzene	_		•	1			
Styrene	ND	0.0096	mg/Kg	3	07/18/18	JLI	SW8260C
tert-Butylbenzene	ND	0.0096	mg/Kg	1	07/18/18	JLI	SW8260C
Toluene	ND	0.0096	mg/Kg	1	07/18/18	JLI	SW8260C
Total Xylenes	ND	0.0096	mg/Kg	1	07/18/18	JLI	SW8260C
QA/QC Surrogates							
% 1,2-dichlorobenzene-d4	105		%	1	07/18/18	JLI	70 - 130 %
% Bromofluorobenzene	89		%	1	07/18/18	JLI	70 - 130 %
% Dibromofluoromethane	89		%	1	07/18/18	JLI	70 - 130 %
% Toluene-d8	100		%	1	07/18/18	JLI	70 - 130 %

RL/PQL=Reporting/Practical Quantitation Level ND=Not Detected BRL=Below Reporting Level QA/QC Surrogates: Surrogates are compounds (preceeded with a %) added by the lab to determine analysis efficiency. Surrogate results(%) listed in the report are not "detected" compounds.

### Comments:

All soils, solids and sludges are reported on a dry weight basis unless otherwise noted in the sample comments.

If there are any questions regarding this data, please call Phoenix Client Services.

This report must not be reproduced except in full as defined by the attached chain of custody.

Phyllis Shiller, Laboratory Director

July 23, 2018



587 East Middle Turnplke, P.O.Box 370, Manchester, CT 06045 Tel. (860) 645-1102 Fax (860) 645-0823

**Analysis Report** 

July 23, 2018

FOR: Attn: Art Morris

Hygenix

49 Woodside St. Stamford, CT 06902

see "By" below

Sample Information

SOIL

**HYGENIX Location Code:** 

Rush Request:

Matrix:

P.O.#:

72 Hour

**Laboratory Data** 

**Custody Information** 

Collected by:

Received by:

Analyzed by:

SDG ID: GCA92105

Time

17:17

Phoenix ID: CA92106

Date

07/17/18

07/17/18

Project ID: Client ID:

**OLD GREENWICH SCHOOL** 

E END BASE (11-12 FT)

RI/

Parameter	Result	PQL	Units	Dilution	Date/Time	Ву	Reference
Percent Solid	89		%		07/17/18	Q	SW846-%Solid
Soil Extraction SVOA PAH	Completed				07/17/18	JJ/V	SW3545A
Extraction of CT ETPH	Completed				07/17/18	NT/V	SW3545A
TPH by GC (Extractable	e Products	<u>s)</u>					
Ext. Petroleum H.C. (C9-C36)	ND	54	mg/Kg	1	07/18/18	JRB	CTETPH 8015D
Identification	ND		mg/Kg	1	07/18/18	JRB	CTETPH 8015D
QA/QC Surrogates							
% n-Pentacosane	83		%	1	07/18/18	JRB	50 - 150 %
Polynuclear Aromatic I	HC						
2-Methylnaphthalene	 ND	0.26	mg/Kg	1	07/18/18	НМ	SW8270D
Acenaphthene	ND	0.26	mg/Kg	1	07/18/18	НМ	SW8270D
Acenaphthylene	ND	0.26	mg/Kg	1	07/18/18	НМ	SW8270D
Anthracene	ND	0.26	mg/Kg	1	07/18/18	НМ	SW8270D
Benz(a)anthracene	ND	0.26	mg/Kg	1	07/18/18	HM	SW8270D
Benzo(a)pyrene	ND	0.26	mg/Kg	1	07/18/18	HM	SW8270D
Benzo(b)fluoranthene	ND	0.26	mg/Kg	1	07/18/18	HM	SW8270D
Benzo(ghi)perylene	ND	0.26	mg/Kg	1	07/18/18	HM	SW8270D
Benzo(k)fluoranthene	ND	0.26	mg/Kg	1	07/18/18	НМ	SW8270D
Chrysene	ND	0.26	mg/Kg	1	07/18/18	НМ	SW8270D
Dibenz(a,h)anthracene	ND	0.26	mg/Kg	1	07/18/18	НМ	SW8270D
Fluoranthene	0,29	0.26	mg/Kg	1	07/18/18	нМ	SW8270D
Fluorene	ND	0.26	mg/Kg	1	07/18/18	НМ	SW8270D
Indeno(1,2,3-cd)pyrene	ND	0.26	mg/Kg	1	07/18/18	НМ	SW8270D
Naphthalene	ND	0.26	mg/Kg	1	07/18/18	HM	SW8270D
Phenanthrene	ND	0.26	mg/Kg	1	07/18/18	HM	SW8270D
Pyrene	0.3	0.26	mg/Kg	1	07/18/18	НМ	SW8270D

Project ID: OLD GREENWICH SCHOOL Phoenix I.D.: CA92106

Client ID: E END BASE (11-12 FT)

Parameter	Result	RL/ PQL	Units	Dilution	Date/Time	Ву	Reference
QA/QC Surrogates							
% 2-Fluorobiphenyl	69		%	1	07/18/18	нм	30 - 130 %
% Nitrobenzene-d5	84		%	1	07/18/18	нм	30 - 130 %
% Terphenyl-d14	72		%	1	07/18/18	НМ	30 - 130 %

RL/PQL=Reporting/Practical Quantitation Level ND=Not Detected BRL=Below Reporting Level QA/QC Surrogates: Surrogates are compounds (preceeded with a %) added by the lab to determine analysis efficiency. Surrogate results(%) listed in the report are not "detected" compounds.

### Comments:

All soils, solids and sludges are reported on a dry weight basis unless otherwise noted in the sample comments.

If there are any questions regarding this data, please call Phoenix Client Services.

This report must not be reproduced except in full as defined by the attached chain of custody.

Phyllis Shiller, Laboratory Director

July 23, 2018



587 East Middle Tumpike, P.O.Box 370, Manchester, CT 06045 Tel. (860) 645-1102 Fax (860) 645-0823

**Analysis Report** 

July 23, 2018

FOR: Attn: Art Morris

Hygenix

49 Woodside St. Stamford, CT 06902

<u>Sample Information</u> <u>Custody Information</u> <u>Date</u> <u>Time</u>

Matrix: SOIL Collected by: 07/17/18

Location Code: HYGENIX Received by: SW 07/17/18 17:17

Rush Request: 72 Hour Analyzed by: see "By" below

P.O.#: Laboratory Data

Laboratory Data

SDG ID: GCA92105
Phoenix ID: CA92107

07/19/18

JRB 50 - 150 %

Project ID: OLD GREENWICH SCHOOL
Client ID: NORTH SIDEWALL (7-8 FT)

RL/ Parameter Result PQL Units Dilution Date/Time By Reference % 07/17/18 SW846-%Solid Percent Solid 88 Q 07/17/18 SW3545A Completed NT/V Extraction of CT ETPH TPH by GC (Extractable Products) Ext. Petroleum H.C. (C9-C36) ND 55 mg/Kg 07/19/18 JRB CTETPH 8015D ND 07/19/18 JRB CTETPH 8015D Identification mg/Kg **QA/QC Surrogates** 

RL/PQL=Reporting/Practical Quantitation Level ND=Not Detected BRL=Below Reporting Level QA/QC Surrogates: Surrogates are compounds (preceeded with a %) added by the lab to determine analysis efficiency. Surrogate results(%) listed in the report are not "detected" compounds.

### **Comments:**

% n-Pentacosane

All soils, solids and sludges are reported on a dry weight basis unless otherwise noted in the sample comments.

If there are any questions regarding this data, please call Phoenix Client Services.

This report must not be reproduced except in full as defined by the attached chain of custody.

70

Phyllis Shiller, Laboratory Director

July 23, 2018



587 East Middle Tumpike, P.O. Box 370, Manchester, CT 06045 Tel. (860) 645-1102 Fax (860) 645-0823

**Analysis Report** 

July 23, 2018

FOR:

Custody Information

Attn: Art Morris

Hygenix

SW

49 Woodside St. Stamford, CT 06902

Sample Information

SOIL

**HYGENIX** 

Location Code: Rush Request:

Matrix:

P.O.#:

72 Hour

Analyzed by: Laboratory Data

Collected by: Received by: Date

Time

07/17/18

07/17/18

17:17

see "By" below

SDG ID: GCA92105 Phoenix ID: CA92108

Project ID: Client ID:

OLD GREENWICH SCHOOL

SOUTH SIDEWALL (7-8 FT)

DI /

		KL/					
Parameter	Result	PQL	Units	Dilution	Date/Time	Ву	Reference
Percent Solid	87		%		07/17/18	Q	SW846-%Solid
Extraction of CT ETPH	Completed				07/17/18	NT/V	SW3545A
TPH by GC (Extractabl	e Products	)					
Ext. Petroleum H.C. (C9-C36)	120	57	mg/Kg	1	07/20/18	JRB	CTETPH 8015D
Identification	***		mg/Kg	1	07/20/18	JRB	CTETPH 8015D
QA/QC Surrogates							
% n-Pentacosane	50		%	1	07/20/18	JRB	50 - 150 %

RL/PQL=Reporting/Practical Quantitation Level ND=Not Detected BRL=Below Reporting Level QA/QC Surrogates: Surrogates are compounds (preceeded with a %) added by the lab to determine analysis efficiency. Surrogate results(%) listed in the report are not "detected" compounds.

### **Comments:**

**TPH Comment:** 

\*\*Petroleum hydrocarbon chromatogram contains a multicomponent hydrocarbon distribution in the range of C16 to C36. The sample was quantitated against a C9-C36 alkane hydrocarbon standard.

All soils, solids and sludges are reported on a dry weight basis unless otherwise noted in the sample comments.

If there are any questions regarding this data, please call Phoenix Client Services.

This report must not be reproduced except in full as defined by the attached chain of custody.

Phyllis Shiller, Laboratory Director

July 23, 2018



587 East Middle Tumpike, P.O.Box 370, Manchester, CT 06045 Fax (860) 645-0823 Tel. (860) 645-1102

**Analysis Report** 

July 23, 2018

FOR:

Attn: Art Morris

Hygenix

SW

49 Woodside St. Stamford, CT 06902

Sample Information

Matrix:

P.O.#:

SOIL

**HYGENIX** 

Location Code: Rush Request:

72 Hour

**Laboratory Data** 

**Custody Information** 

Collected by:

Received by:

Analyzed by:

Date

Time

07/17/18 07/17/18

17:17

see "By" below

SDG ID: GCA92105 Phoenix ID: CA92109

Project ID: Client ID:

**OLD GREENWICH SCHOOL** EAST SIDEWALL (7-8 FT)

Parameter	Result	RL/ PQL	Units	Dilution	Date/Time	Ву	Reference
Percent Solid	90		%		07/17/18	Q	SW846-%Solid
Extraction of CT ETPH	Completed				07/20/18	IG/IG	SW3545A
TPH by GC (Extractable	e Products)	<u>)</u>					
Ext. Petroleum H.C. (C9-C36)	ND	55	mg/Kg	1	07/20/18	JRB	CTETPH 8015D
Identification	ND		mg/Kg	1	07/20/18	JRB	CTETPH 8015D
QA/QC Surrogates							
% n-Pentacosane	80		%	1	07/20/18	JRB	50 - 150 %

RL/PQL=Reporting/Practical Quantitation Level ND=Not Detected BRL=Below Reporting Level QA/QC Surrogates: Surrogates are compounds (preceeded with a %) added by the lab to determine analysis efficiency. Surrogate results(%) listed in the report are not "detected" compounds.

### **Comments:**

All soils, solids and sludges are reported on a dry weight basis unless otherwise noted in the sample comments.

If there are any questions regarding this data, please call Phoenix Client Services,

This report must not be reproduced except in full as defined by the attached chain of custody.

Phyllis Shiller, Laboratory Director

July 23, 2018



587 East Middle Tumpike, P.O.Box 370, Manchester, CT 06045 Tel. (860) 645-1102 Fax (860) 645-0823

**Analysis Report** 

July 23, 2018

FOR: Attn: Art Morris

Hygenix

49 Woodside St. Stamford, CT 06902

Sample Information

**Custody Information** 

Date

Time

Matrix:

P.O.#:

SOIL

Collected by:

07/17/18

Location Code:

**HYGENIX** 

Received by:

07/17/18

17:17

Rush Request:

72 Hour

Analyzed by:

**Laboratory Data** 

see "By" below

SDG ID: GCA92105

Phoenix ID: CA92110

Project ID:

OLD GREENWICH SCHOOL

Client ID:

WEST SIDEWALL (7-8 FT)

Popult	RL/ POI	Unito	Dilution	Date/Time	D.,	Reference
Result	FQL	Office	Dilution	Date/Tille	Бу	
83		%		07/17/18	Q	SW846-%Solid
Completed				07/17/18	NT/V	SW3545A
e Products	)	20				
ND	59	mg/Kg	1	07/19/18	JRB	CTETPH 8015D
ND		mg/Kg	1	07/19/18	JRB	CTETPH 8015D
69		%	1	07/19/18	JRB	50 - 150 %
	Completed  Products  ND  ND	Result PQL  83 Completed  Products  ND 59 ND	Result         PQL         Units           83         %           Completed         %           Products)         mg/Kg           ND         59         mg/Kg           ND         mg/Kg	Result         PQL         Units         Dilution           83         %           Completed         **           Products         **           ND         59         mg/Kg         1           ND         mg/Kg         1	Result         PQL         Units         Dilution         Date/Time           83         %         07/17/18           Completed         07/17/18           Products         Products         Products           ND         59         mg/Kg         1         07/19/18           ND         mg/Kg         1         07/19/18	Result         PQL         Units         Dilution         Date/Time         By           83         %         07/17/18         Q           Completed         07/17/18         NT/V           In Products         ND         59         mg/Kg         1         07/19/18         JRB           ND         mg/Kg         1         07/19/18         JRB           ND         mg/Kg         1         07/19/18         JRB

RL/PQL=Reporting/Practical Quantitation Level ND=Not Detected BRL=Below Reporting Level QA/QC Surrogates: Surrogates are compounds (preceeded with a %) added by the lab to determine analysis efficiency. Surrogate results(%) listed in the report are not "detected" compounds.

#### **Comments:**

All soils, solids and sludges are reported on a dry weight basis unless otherwise noted in the sample comments.

If there are any questions regarding this data, please call Phoenix Client Services,

This report must not be reproduced except in full as defined by the attached chain of custody.

Phyllis Shiller, Laboratory Director

July 23, 2018



587 East Middle Turnpike, P.O.Box 370, Manchester, CT 06045 Fax (860) 645-0823 Tel. (860) 645-1102

**Analysis Report** 

July 23, 2018

FOR:

Attn: Art Morris

Hygenix

49 Woodside St. Stamford, CT 06902

Sample Information

SOIL

**Custody Information** 

Date Time

Matrix:

Collected by:

07/17/18

Location Code:

**HYGENIX** 

Received by:

07/17/18 17:17

Rush Request:

72 Hour

Analyzed by:

see "By" below

SDG ID: GCA92105

P.O.#:

Laboratory Data

Phoenix ID: CA92111

Project ID:

OLD GREENWICH SCHOOL

Client ID:

UNDER PIPING +1-4 FT

Parameter	Result	RL/ PQL	Units	Dilution	Date/Time	Ву	Reference
Percent Solid	96		%		07/17/18	Q	SW846-%Solid
Extraction of CT ETPH	Completed				07/17/18	NT/V	SW3545A
TPH by GC (Extractable	Products	)					
Ext. Petroleum H.C. (C9-C36)	ND	52	mg/Kg	1	07/19/18	JRB	CTETPH 8015D
Identification	ND		mg/Kg	1	07/19/18	JRB	CTETPH 8015D
QA/QC Surrogates % n-Pentacosane	76		%	1	07/19/18	JRB	50 - 150 %

RL/PQL=Reporting/Practical Quantitation Level ND=Not Detected BRL=Below Reporting Level QA/QC Surrogates: Surrogates are compounds (preceeded with a %) added by the lab to determine analysis efficiency. Surrogate results(%) listed in the report are not "detected" compounds.

### Comments:

All soils, solids and sludges are reported on a dry weight basis unless otherwise noted in the sample comments.

If there are any questions regarding this data, please call Phoenix Client Services.

This report must not be reproduced except in full as defined by the attached chain of custody.

Phyllis Shiller, Laboratory Director



Environmental Laboratories, Inc. 587 East Middle Turnpike, P.O.Box 370, Manchester, CT 06045 Tel. (860) 645-1102 Fax (860) 645-0823

## QA/QC Report

July 23, 2018

### QA/QC Data

SDG I.D.: GCA92105

Parameter	Blank	Blk RL		LCS %	LCSD %	LCS RPD	MS %	MSD %	MS RPD	% Rec Limits	% RPD Limits
QA/QC Batch 439232 (mg/Kg	g), QC Sam	ple No: CA	92105 (CA92105	)							
Volatiles - Soil											
1,2,3-Trichlorobenzene	ND	0.005		111	123	10.3	114			70 - 130	30
1,2,4-Trichlorobenzene	ND	0.005		115	129	11.5	118			70 - 130	30
1,2,4-Trimethylbenzene	ND	0.001		112	120	6.9	118			70 - 130	30
1,2-Dichlorobenzene	ND	0.005		107	114	6.3	116			70 - 130	30
1,3,5-Trimethylbenzene	ND	0.001		112	120	6.9	117			70 - 130	30
1,3-Dichlorobenzene	ND	0.005		109	118	7.9	116			70 - 130	30
1,4-Dichlorobenzene	ND	0.005		106	117	9.9	113			70 - 130	30
Benzene	ND	0.001		104	106	1.9	104			70 - 130	30
Chlorobenzene	ND	0.005		106	111	4.6	103			70 - 130	30
Ethylbenzene	ND	0.001		111	116	4.4	110			70 - 130	30
Isopropylbenzene	ND	0,001		113	119	5.2	119			70 - 130	30
m&p-Xylene	ND	0.002		108	114	5.4	106			70 - 130	30
Methyl t-butyl ether (MTBE)	ND	0.001		103	105	1.9	107			70 - 130	30
Naphthalene	ND	0.005		117	125	6.6	118			70 - 130	30
n-Butylbenzene	ND	0.001		115	126	9.1	120			70 - 130	30
n-Propylbenzene	ND	0.001		112	119	6.1	117			70 - 130	30
o-Xylene	ND	0.002		113	119	5.2	109			70 - 130	30
p-Isopropyltoluene	ND	0.001		116	124	6.7	120			70 - 130	30
sec-Butylbenzene	ND	0.001		117	124	5.8	121			70 - 130	30
Styrene	ND	0.005		112	118	5.2	105			70 - 130	30
tert-Butylbenzene	ND	0.001		113	118	4.3	118			70 - 130	30
Toluene	ND	0.001		104	108	3.8	102			70 - 130	30
% 1,2-dichlorobenzene-d4	101	%		98	97	1.0	101			70 - 130	30
% Bromofluorobenzene	92	%		96	97	1.0	96			70 - 130	30
% Dibromofluoromethane	99	%		95	96	1.0	89			70 - 130	30
% Toluene-d8	98	%		99	99	0.0	98			70 - 130	30
Comment:											
The MSD is not reported for this	s batch.										
Additional 8260 criteria: 10% of	LCS/LCSD	compounds o	can be outside of a	cceptance cr	riteria as	long as	recover	y is 40-1	60%.		
QA/QC Batch 439136 (mg/Kg	g), QC Sam	iple No: CA	92106 (CA92105	, CA92106	, CA921	107, CA	92108,	CA921	10, CA	(92111)	
TPH by GC (Extractable	e Produc	ts) - Soil									
Ext. Petroleum H.C. (C9-C36)	ND	50		78	68	13.7	81	89	9.4	60 - 120	30
% n-Pentacosane	74	%		81	70	14.6	79	86	8.5	50 - 150	30
Comment:											
Additional surrogate criteria: LC normalized based on the alkane			0-120% MS accepta	ance range	50-150%	o. The E	TPH/DR	O LCS ł	nas bee	n	
QA/QC Batch 439115 (mg/Kg	g), QC Sam	ple No: CA	92106 (CA92106	)							
Polynuclear Aromatic H	IC - Soil										
2-Methylnaphthalene	ND	0.23		53	59	10.7	66			30 - 130	30
z-woutymaphinalene	140	0.20		55	00	10.7	00			30 - 100	50

### QA/QC Data

RPD Blk LCS LCSD LCS MS MSD MS Rec Blank % % RPD % % RPD Limits Limits Parameter 0,23 79 64 21.0 65 30 ND 30 - 130 Acenaphthene 65 30 ND 0.23 65 0.0 69 30 - 130 Acenaphthylene Anthracene ND 0.23 76 71 6.8 73 30 - 130 30 79 73 ND 0:23 7.9 73 30 - 130 30 Benz(a)anthracene 75 63 17.4 ND 57 30 Benzo(a)pyrene 0.23 30 - 130Benzo(b)fluoranthene ND 0.23 80 73 9.2 63 30 - 130 30 72 70 2.8 52 Benzo(ghi)perylene ND 0.23 30 - 130 30 80 77 3.8 54 30 ND 0.23 30 - 130 Benzo(k)fluoranthene 72 ND 0.23 76 72 5.4 30 - 130 30 Chrysene 75 ND 0.23 74 1.3 74 30 - 130 30 Dibenz(a,h)anthracene 71 79 91 24.7 30 Fluoranthene ND 0.23 30 - 130 Fluorene ND 0.23 82 70 15.8 59 30 - 130 30 76 72 Indeno(1,2,3-cd)pyrene ND 0.23 76 0.0 30 - 130 30 70 Naphthalene ND 0.23 63 62 1.6 30 - 130 30 Phenanthrene ND 0.23 72 69 4.3 71 30 - 130 30 ND 0.23 93 72 25.5 81 30 - 130 30 Pyrene 65 63 57 66 3.1 30 - 130 30 % 2-Fluorobiphenyl % % Nitrobenzene-d5 81 % 78 67 15.2 84 30 - 130 30 71 % Terphenyl-d14 71 % 91 68 28.9 30 - 130 30

This batch consists of a Blank, LCS, and MS

Additional 8270 criteria: 20% of compounds can be outside of acceptance criteria as long as recovery is at least 10%. (Acid surrogates acceptance range for aqueous samples: 15-110%, for soils 30-130%)

QA/QC Batch 439728 (mg/Kg), QC Sample No: CA94567 (CA92109)

### TPH by GC (Extractable Products) - Soil

Ext. Petroleum H.C. (C9-C36)	ND	50	67	60	11.0	71	64	10.4	60 - 120	30
% n-Pentacosane	70	%	63	64	1.6	70	66	5.9	50 - 150	30
Comment:										

Additional surrogate criteria: LCS acceptance range is 60-120% MS acceptance range 50-150%. The ETPH/DRO LCS has been normalized based on the alkane calibration.

If there are any questions regarding this data, please call Phoenix Client Services at extension 200.

RPD - Relative Percent Difference

LCS - Laboratory Control Sample

LCSD - Laboratory Control Sample Duplicate

MS - Matrix Spike

Comment:

MS Dup - Matrix Spike Duplicate

NC - No Criteria

Intf - Interference

Phyllis Shiller, Laboratory Director

SDG I.D.: GCA92105

July 23, 2018

Monday, July 23, 2018 Criteria: CT: GAM

### Sample Criteria Exceedances Report

GCA92105 - HYGENIX

State: CT

RL Criteria Analysis Units Phoenix Analyte Criteria Result RL Criteria SampNo Acode

\*\*\* No Data to Display \*\*\*

Phoenix Laboratories does not assume responsibility for the data contained in this exceedance report. It is provided as an additional tool to identify requested criteria exceedences. All efforts are made to ensure the accuracy of the data (obtained from appropriate agencies). A lack of exceedence information does not necessarily suggest conformance to the criteria. It is ultimately the site professional's responsibility to determine appropriate compliance.



# REASONABLE CONFIDENCE PROTOCOL LABORATORY ANALYSIS QA/QC CERTIFICATION FORM

Laboratory Name:Phoenix Environmental Labs, Inc.Client:HygenixProject Location:OLD GREENWICH SCHOOLProject Number:

Laboratory Sample ID(s): CA92105-CA92111 Sampling Date(s): 7/17/2018

*List RCP Methods Used (e.g., 8260, 8270, et cetera)* 8260, 8270, ETPH

1	For each analytical method referenced in this laboratory report package, were all specified QA/QC performance criteria followed, including the requirement to explain any criteria falling outside of acceptable guidelines, as specified in the CT DEP method-specific Reasonable Confidence Protocol documents?	✓ Yes □ No
1A	Were the method specified preservation and holding time requirements met?	✓ Yes □ No
1B	<u>VPH and EPH methods only:</u> Was the VPH or EPH method conducted without significant modifications (see section 11.3 of respective RCP methods)	☐ Yes ☐ No ✓ NA
2	Were all samples received by the laboratory in a condition consistent with that described on the associated Chain-of-Custody document(s)?	✓ Yes □ No
3	Were samples received at an appropriate temperature (< 6 Degrees C)?	✓ Yes □ No □ NA
4	Were all QA/QC performance criteria specified in the CTDEP Reasonable Confidence Protocol documents achieved?	✓ Yes □ No
5	a) Were reporting limits specified or referenced on the chain-of-custody?	✓ Yes □ No
	b) Were these reporting limits met?	✓ Yes □ No
6	For each analytical method referenced in this laboratory report package, were results reported for all constituents identified in the method-specific analyte lists presented in the Reasonable Confidence Protocol documents?	☐ Yes 🗹 No
7	Are project-specific matrix spikes and laboratory duplicates included in the data set?	✓ Yes □ No

Notes: For all questions to which the response was "No" (with the exception of question #7), additional information must be provided in an attached narrative. If the answer to question #1, #1A or 1B is "No", the data package does not meet the requirements for "Reasonable Confidence". This form may not be altered and all questions must be answered.

I, the undersigned, attest under the pains and penalties of perjury that, to the best of my knowledge and belief and based upon my personal inquiry of those responsible for providing the information contained in this analytical report, such information is accurate and complete.										
Authorized Signature: Rashui Wakol	Position: Project Manager									
Printed Name: Rashmi Makol	Date: Monday, July 23, 2018									
Name of Laboratory Phoenix Environmental Labs, Inc.										

This certification form is to be used for RCP methods only.



#### **Environmental Laboratories, Inc.**

587 East Middle Turnpike, P.O.Box 370, Manchester, CT 06045 Tel. (860) 645-1102 Fax (860) 645-0823



### **RCP Certification Report**

July 23, 2018

SDG I.D.: GCA92105

#### SDG Comments

8260 Volatile Organics:

The client requested a short list for 8260 RCP Volatiles. Only the volatile aromatic constituents are reported as requested on the chain-of-custody.

8270 Semi-volatile Organics:

The client requested a short list for 8270 RCP Semivolatile. Only the PAH constituents are reported as requested on the chain-of-custody.

#### ETPH Narration

Were all QA/QC performance criteria specified in the Reasonable Confidence Protocol documents achieved? Yes.

#### Instrument:

AU-FID1 07/18/18-1

Jeff Bucko, Chemist 07/18/18

CA92106

The initial calibration (ETPH717I) RSD for the compound list was less than 30% except for the following compounds: None. The continuing calibration %D for the compound list was less than 30% except for the following compounds:None.

AU-FID1 07/20/18-1

Jeff Bucko, Chemist 07/20/18

CA92109

The initial calibration (ETPH717I) RSD for the compound list was less than 30% except for the following compounds: None. The continuing calibration %D for the compound list was less than 30% except for the following compounds:

Samples: CA92109

Preceding CC 720A003 - None.

Succeeding CC 720A016 - Pentacosane 39%H (30%)

#### AU-FID21 07/19/18-1

Jeff Bucko, Chemist 07/19/18

CA92105, CA92107, CA92110, CA92111

The initial calibration (ETPH620I) RSD for the compound list was less than 30% except for the following compounds: None.

The continuing calibration %D for the compound list was less than 30% except for the following compounds: None.

#### AU-FID22 07/20/18-1

Jeff Bucko, Chemist 07/20/18

CA92108

The initial calibration (ETPH621I) RSD for the compound list was less than 30% except for the following compounds: None.

The continuing calibration %D for the compound list was less than 30% except for the following compounds:None.

#### QC (Batch Specific):

#### Batch 439728 (CA94567)

CA92109

All LCS recoveries were within 60 - 120 with the following exceptions: None.

All LCSD recoveries were within 60 - 120 with the following exceptions: None.

All LCS/LCSD RPDs were less than 30% with the following exceptions: None.

Additional surrogate criteria: LCS acceptance range is 60-120% MS acceptance range 50-150%. The ETPH/DRO LCS has been normalized based on the alkane calibration.

#### QC (Site Specific):

#### Batch 439136 (CA92106)

CA92105, CA92106, CA92107, CA92108, CA92110, CA92111



#### **Environmental Laboratories, Inc.**

587 East Middle Turnpike, P.O.Box 370, Manchester, CT 06045 Tel. (860) 645-1102 Fax (860) 645-0823



### **RCP Certification Report**

July 23, 2018 SDG I.D.: GCA92105

#### **ETPH Narration**

All LCS recoveries were within 60 - 120 with the following exceptions: None,

All LCSD recoveries were within 60 - 120 with the following exceptions: None.

All LCS/LCSD RPDs were less than 30% with the following exceptions: None,

All MS recoveries were within 50 - 150 with the following exceptions: None.

All MSD recoveries were within 50 - 150 with the following exceptions: None,

All MS/MSD RPDs were less than 30% with the following exceptions: None.

Additional surrogate criteria: LCS acceptance range is 60-120 MS acceptance range 50-150 MS. The ETPH/DRO LCS has been normalized based on the alkane calibration.

#### **SVOA Narration**

Were all QA/QC performance criteria specified in the Reasonable Confidence Protocol documents achieved? Yes,

#### Instrument:

#### CHEM06 07/17/18-2

Matt Richard, Chemist 07/17/18

CA92106

The benzidine peak tailing was evaluated in the DFTPP tune and was found to be in control.

Initial Calibration Verification (CHEM06/BN\_0627):

100% of target compounds met criteria.

The following compounds had %RSDs >20%: None.

The following compounds did not meet recommended response factors: None,

The following compounds did not meet a minimum response factors: None.

Continuing Calibration Verification (CHEM06/0717\_11A-BN\_0627):

Internal standard areas were within 50 to 200% of the initial calibration with the following exceptions. None.

100% of target compounds met criteria.

The following compounds did not meet % deviation criteria: None.

The following compounds did not meet maximum % deviations: None...

The following compounds did not meet recommended response factors: None.

The following compounds did not meet minimum response factors: None.

#### QC (Site Specific):

#### Batch 439115 (CA92106)

CA92106

All LCS recoveries were within 30 - 130 with the following exceptions: None

All LCSD recoveries were within 30 - 130 with the following exceptions: None,

All LCS/LCSD RPDs were less than 30% with the following exceptions: None.

All MS recoveries were within 30 - 130 with the following exceptions: None.

This batch consists of a Blank, LCS, and MS

Additional 8270 criteria: 20% of compounds can be outside of acceptance criteria as long as recovery is at least 10%. (Acid surrogates acceptance range for aqueous samples: 15-110%, for soils 30-130%)

#### **VOA Narration**

Were all QA/QC performance criteria specified in the Reasonable Confidence Protocol documents achieved? Yes.

#### Instrument:



#### **Environmental Laboratories, Inc.**

587 East Middle Turnpike, P.O.Box 370, Manchester, CT 06045 Tel. (860) 645-1102 Fax (860) 645-0823



### RCP Certification Report

July 23, 2018

SDG I.D.: GCA92105

#### **VOA Narration**

#### CHEM26 07/17/18-2

Jane Li, Chemist 07/17/18

CA92105

Initial Calibration Verification (CHEM26/VT-0716):

100% of target compounds met criteria.

The following compounds had %RSDs >20%: None.

The following compounds did not meet recommended response factors: None.

The following compounds did not meet a minimum response factors: None.

Continuing Calibration Verification (CHEM26/0717\_33-VT-0716):

Internal standard areas were within 50 to 200% of the initial calibration with the following exceptions: None

99% of target compounds met criteria.

The following compounds did not meet % deviation criteria: None.

The following compounds did not meet maximum % deviations: None.

The following compounds did not meet recommended response factors: None.

The following compounds did not meet minimum response factors: None.

#### QC (Site Specific):

#### Batch 439232 (CA92105)

CA92105

All LCS recoveries were within 70 - 130 with the following exceptions: None.

All LCSD recoveries were within 70 - 130 with the following exceptions: None.

All LCS/LCSD RPDs were less than 30% with the following exceptions: None.

All MS recoveries were within 70 - 130 with the following exceptions: None.

The MSD is not reported for this batch.

Additional 8260 criteria: 10% of LCS/LCSD compounds can be outside of acceptance criteria as long as recovery is 40-160%.

#### Temperature Narration

The samples were received at 1.4C with cooling initiated.

(Note acceptance criteria for relevant matrices is above freezing up to 6°C)

Data Delivery/Contact Options:	Project P.O:  This section MUST be completed with Bottle Quantities.		10 0 0 0 0 0 0 0 0 0 0 0 0 0 0 0 0 0 0					ertification	S-1 Data Package S-2 Tier II Checklist S-3 Tier II Data Package* MWRA eSMART Dien Data Package*  Other Other
Fax: Phone	vich School 1885 Sound		ON REGISTER					MA   MA   MA	GB Mobility Residential DEC I/C DEC Other
CHAIN OF CUSTODY RECORD 587 East Middle Tumpike, P.O. Box 370, Manchester, CT 06040 Email: info@phoenixlabs.com Fax (860) 645-0823 Client Services (860) 645-8726	Project: Old Great	Analysis Request Request OIL-Oil	Time Sampled X X	-	< ××	· × ·	*	Date: Time: RI 7-17-18 12-45   RI 1 1 1 1 1 1 1 1 1 1 1 1 1 1 1 1 1 1	Turnaround:  1 Day*  2 Days*  X 3 Days*  Standard  Other
PHOENIX SER	Hygenix Inc. 49 Hoodside St Stamfrid, CT 06102	Sampler's Signature Sample - Information - Identification Date: 7-  Signature Matrix Code: Date: 7-  Matrix Code: Date: 7-  Matrix Code: Count Water SW=Surface Water WW=Waste V RW=Raw Water SE=Sediment SL=Sludge S=Soll SD=Solid W=Wipe O B=Bulk L=Liquid	Customer Sample Sample Date Identification Matrix Sampled	End Bace (11-12) Soil	South Sidewall (7-8) Soil 7-17-18	.) Sei (	Under piping 1-4' Soil 7-17-18	Acceled by TIOLAN	Somments, Special Requirements or Regulations:  Tank Grave 5K UST
PHC	Customer: Address:	Sampler's Signature Matrix Code: DW-Ebrinking Wate RW-Raw Water Si B-Bulk L-Liquid	SAMPLE #	20106	3000	77		Relinquished by:	ents, Special Require <i>Tan'K Grave</i>

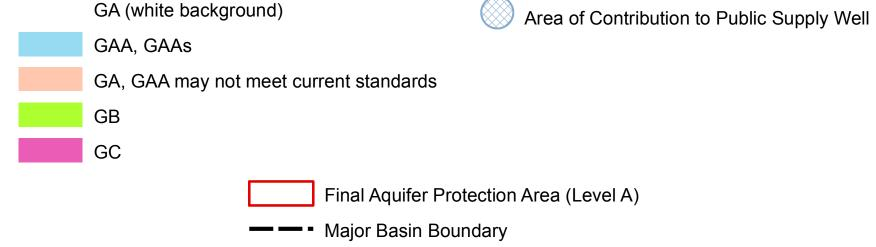
# WATER QUALITY CLASSIFICATIONS GREENWICH, CT

# SURFACE WATER QUALITY CLASSES



Surface Water Classifications beginning with S refer to Coastal and Marine Surface Water. B\* is a subset of Class B where no direct wastewater discharges are allowed other than those consistent with Class AA, A and SA surface waters.

# GROUND WATER QUALITY CLASSES



# **EXPLANATION**

of the elements of the Water Quality Standards (WQS) for the State of Connecticut. The WQS are a part of Connecticut's clean water program and are essential for protecting and improving water quality. The WQS follow the principles of Connecticut's Clean Water Act which is in Chapter 446K of the Connecticut General Statutes. The WQS provide policy guidance in many areas, for example decisions on acceptable discharges to water resources, siting of landfills, remediation or prioritization of municipal sewerage system projects. The first two elements of the WQS are the Standards, which set an overall policy for management of water quality, and the Criteria, which are descriptive and numerical standards that describe the allowable parameters and goals for various water quality classifications. A discussion of these two elements is found in the Water Quality Standards document available on the CT DEEP website. The third element is the Classifications and the Water Quality Classification Maps which show the Classification assigned to each surface and groundwater resource throughout the State. The WQS are adopted using a public participation process. The WQC maps are also adopted using a public participation process but go through hearings separately from the Standards and Criteria hearings. Revision and adoption of the WQC data occurs in accordance with the public participation procedures contained in Section 22a-426 of the Connecticut

WATER QUALITY CLASSIFICATIONS (WQC) MAPS are one

General Statutes. Ground WQC is subject to Connecticut regulation and changes must be reviewed and adopted. All changes to the Surface WQC require an adoption process which is subject to federal review and approval in addition to CT regulation. The adoption dates for the WQC by major drainage basin are: Housatonic River, Hudson River and Southwest Coastal Basins -March 1999; Connecticut River and South Central Coastal Basins -February 1993; Thames River, Pawcatuck River and Southeast Coastal Basins - December 1986. Surface Water Classifications do not change after the adoption date until the next major revision. Ground Water Classifications may change after the adoption date under specific circumstances. The map may have more than one WQC adoption date because a town may be in more than one major drainage basin.

SURFACE WATERS in Connecticut are divided into freshwater classified as AA, A, B or B\* and saline waters classified as SA or SB. Class AA designated uses are existing or proposed drinking water supplies; habitat for fish and other aquatic life and wildlife; recreation; and water supply for industry and agriculture. Class A designated uses are habitat for fish and other aquatic life and wildlife; potential drinking water supplies; recreation; navigation; and water supply for industry and agriculture. Class SA designated uses are habitat for marine fish, other aquatic life and wildlife; shellfish harvesting for direct human consumption; recreation; industrial water supply; and navigation. Class B designated uses are habitat for fish and aquatic life and wildlife; recreation; navigation; and industrial and agricultural water supply. Class B\*, applicable to Candlewood Lake, is a subset of Class B and is identical in all ways to the designated uses, criteria and standards for Class B waters except for the restriction on direct discharges. Class SB designated uses are habitat for marine fish and aquatic life and wildlife; commercial shellfish harvesting; recreation;

industrial water supply; and navigation.

Surface waters which are not specifically classified shall be considered as Class A or Class AA. Surface waters in GA ground water areas are assumed Class A or Class SA unless otherwise indicated. Surface waters in GAA ground water areas are assumed Class AA unless otherwise indicated.

On the WQC map a surface water quality goal of A is represented by blue colored water bodies. Surface water quality goal of AA is goal of B is represented by gold colored water bodies.

GROUND WATERS in Connecticut are classified as GAA, GA, GB and GC. Class GAA designated uses are existing or potential public supply of water suitable for drinking without treatment and baseflow for hydraulically-connected surface water bodies. The Class GAAs is a subclass of GAA for ground water that is tributary to a public water supply reservoir. The area of contribution to a public water supply well is represented by a 500-foot radius around the well and is assumed to be Class GAA unless otherwise classified. Class GA designated uses are existing private and potential public or private supplies of water suitable for drinking without treatment and baseflow for hydraulically-connected surface water bodies. All ground waters not specifically classified are considered as Class GA. Class GB designated uses are industrial process water and cooling waters and baseflow for hydraulically-connected water bodies and is presumed not suitable for human consumption without treatment. Class GC designated uses are assimilation of discharges authorized by the Commissioner pursuant to Section 22a-430 of the General Statutes.

On the WQC map GA is represented by white colored land areas. Class GAA and class GAAs are represented by blue colored land areas. The area of contribution to a public water supply well is shown by a blue cross-hatch overprint. A notation of GAA followed by a state abbreviation indicates a watershed that contributes to the public water supply for a state other than Connecticut. Class GA or Class GAA areas that currently may not be meeting the GA or GAA standards are represented on the WQC maps by tan colored land areas. Class GB is represented by green colored land areas. Class GC is represented by magenta colored

FINAL AQUIFER PROTECTION AREAS (Level A) are included on the WQC maps for informational purposes. These areas are anticipated to be reclassified GAA during the next major basin updates, subject to public participation. The Aquifer Protection Program helps protect Connecticut's public drinking water resources by delineating aquifer protection areas (also called wellhead protection areas) for public supply wells and establishing land use regulations within these areas. These areas represent the land area contributing ground water to active public water supply wells or well fields that serve more than 1000 people and are set in sand and gravel aquifers (stratified drift deposits).

# DATA SOURCES

WATER QUALITY CLASSIFICATIONS DATA – Water quality classifications shown on this map are based on information from the following digital spatial datasets that are typically shown together - Ground Water Quality Classifications Poly, Surface Water Quality Classifications Line, and Surface Water Quality Classifications Poly. The map legend above reflects the content of these three data sources. These WQC data were initially compiled on 1:24,000-scale 7.5 minute USGS topographic quadrangle maps and later digitized at 1:24,000 scale. For example, the Surface Water Quality Classifications Line and Surface Water Quality Classifications Poly digital data assigns surface water quality classifications to water bodies such as rivers, streams, reservoirs, lakes, ponds and coves found in 1:24,000-scale hydrography data available from CT DEEP. The hydrography may not include all the waterbodies in Connecticut. The Ground Water Quality Classifications Poly data assigns ground water quality classifications, at 1:24,000 scale, to the remaining land areas in

AQUIFER PROTECTION AREA DATA – Aquifer Protection Areas shown on this map are from the Aquifer Protection Area digital dataset which contains polygon data intended to be used at 1:24,000 scale. The dataset contains regulated areas classified as Level A Aquifer Protection Area (Final) and Level B Aquifer Protection Area (Preliminary). The Level B areas are not shown on the WQC maps. The data was collected from 1991 to the present and is actively updated as Final area mapping replaces earlier Preliminary areas. The Aquifer Protection Areas are delineated by the individual water companies owning the well fields and submitted to the CT DEEP for approval. Preliminary mapping provides a general estimate of the area contributing ground water to the well field. Final mapping is based on extensive, site-specific, detailed modeling of the ground water flow system. CT DEEP may adjust Final area boundaries to be consistent with 1:24,000 scale topography and base map data where appropriate during the

MAJOR DRAINAGE BASIN DATA – Major drainage basins CT DEEP and intended to be used at 1:24,000 scale.


BASE MAP DATA - Based on data originally from 1:24,000-scale USGS 7.5 minute topographic quadrangle maps published between 1969 and 1992. It includes political boundaries, railroads, airports, hydrography, geographic names and geographic places. Streets and street names are from Tele Atlas® copyrighted data. Base map information is neither current nor complete.

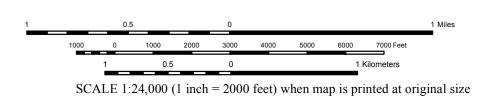
**RELATED INFORMATION** This map is intended to be printed at its original dimensions in order to maintain the 1:24,000 scale (1 inch = 2000 feet). WATER QUALITY STANDARDS - Go to the CT DEEP website for a summary and the full text of the "Water Quality Standards" and for other information on water quality. AQUIFER PROTECTION AREAS - Go to the CT DEEP website


## **ADOPTED DATES** Water Quality Standards February 25, 2011 Thames River, Pawcatuck River and Southeast Coastal Basins: December 1986

February 1993

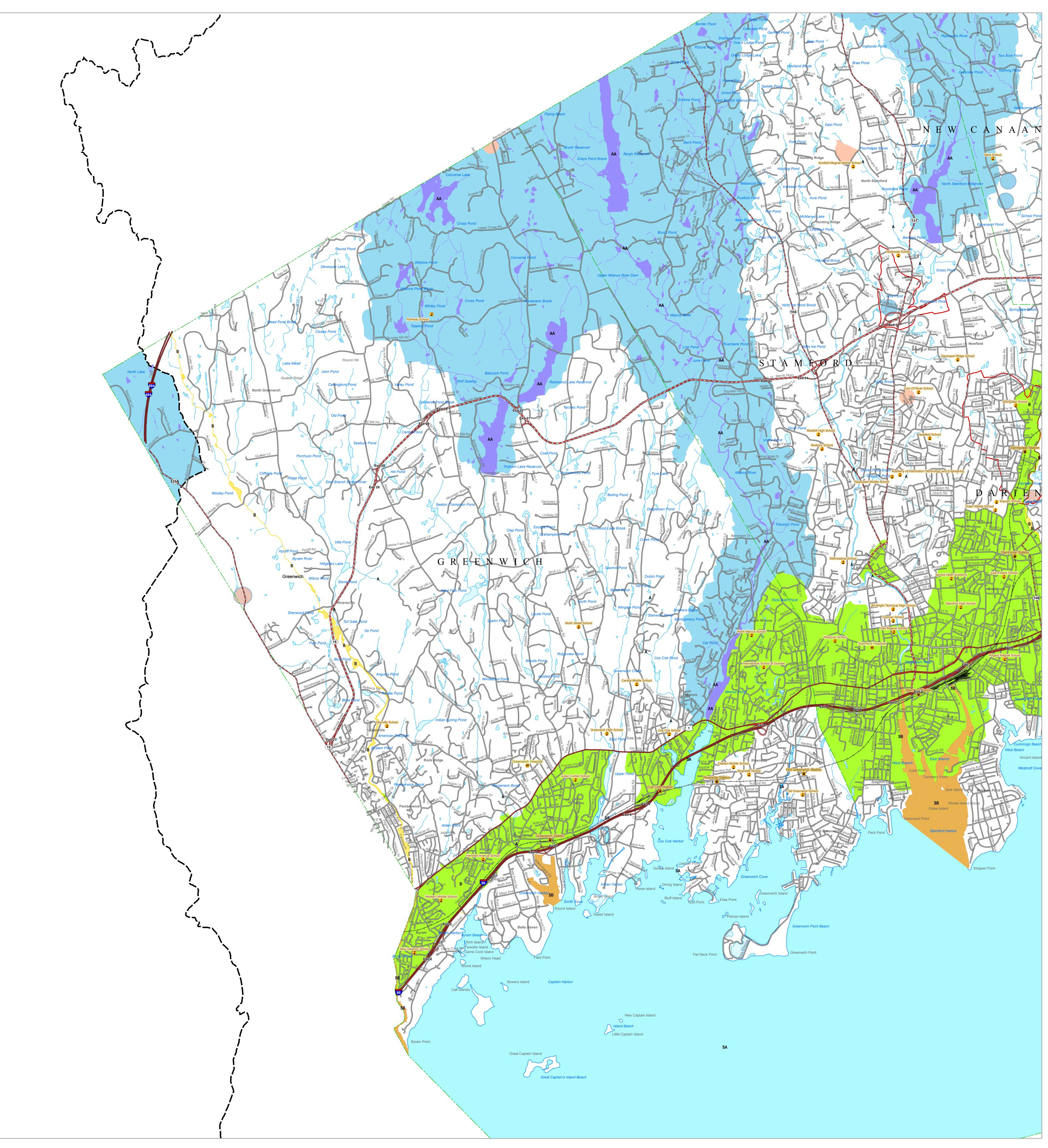
1 Pawcatuck 2 Southeast Coast Connecticut River and South Central Coastal Basins: 4 Connecticut 5 South Central Coast 6 Housatonic 7 Southwest Coast Housatonic River, Hudson River and Southwest Coastal Basins: March 1999







Map created by CT DEEP October 2018 Map is not colorfast Protect from light and moisture



Appendix E Historical Records

Old Greenwich School 285 Sound Beach Avenue Old Greenwich, CT 06870

Inquiry Number: 7273933.3

March 09, 2023

# **Certified Sanborn® Map Report**



6 Armstrong Road, 4th floor Shelton, CT 06484 Toll Free: 800.352.0050 www.edrnet.com

### **Certified Sanborn® Map Report**

03/09/23

Site Name: Client Name:

Old Greenwich School

285 Sound Beach Avenue
Old Greenwich, CT 06870

EDR Inquiry # 7273933.3

Langan Environmental Services
555 Long Wharf Drive
New Haven, CT 06511
Contact: Elyssa Schwendy



The Sanborn Library has been searched by EDR and maps covering the target property location as provided by Langan Environmental Services were identified for the years listed below. The Sanborn Library is the largest, most complete collection of fire insurance maps. The collection includes maps from Sanborn, Bromley, Perris & Browne, Hopkins, Barlow, and others. Only Environmental Data Resources Inc. (EDR) is authorized to grant rights for commercial reproduction of maps by the Sanborn Library LLC, the copyright holder for the collection. Results can be authenticated by visiting www.edrnet.com/sanborn.

The Sanborn Library is continually enhanced with newly identified map archives. This report accesses all maps in the collection as of the day this report was generated.

#### Certified Sanborn Results:

Certification # 3F0D-4732-8407

**PO #** 140265801

Project NA

#### Maps Provided:

1950

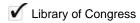
2002 1920 1996 1912 1995 1994 1993 1992



Sanborn® Library search results

Certification #: 3F0D-4732-8407

The Sanborn Library includes more than 1.2 million fire insurance maps from Sanborn, Bromley, Perris & Browne, Hopkins, Barlow and others which track historical property usage in approximately 12,000 American cities and towns. Collections searched:







The Sanborn Library LLC Since 1866™

#### **Limited Permission To Make Copies**

Langan Environmental Services (the client) is permitted to make up to FIVE photocopies of this Sanborn Map transmittal and each fire insurance map accompanying this report solely for the limited use of its customer. No one other than the client is authorized to make copies. Upon request made directly to an EDR Account Executive, the client may be permitted to make a limited number of additional photocopies. This permission is conditioned upon compliance by the client, its customer and their agents with EDR's copyright policy; a copy of which is available upon request.

#### **Disclaimer - Copyright and Trademark Notice**

This Report contains certain information obtained from a variety of public and other sources reasonably available to Environmental Data Resources, LLC. It cannot be concluded from this Report that coverage information for the target and surrounding properties does not exist from other sources. This Report is provided on an "AS IS", "AS AVAILABLE" basis. NO WARRANTY EXPRESS OR IMPLIED IS MADE WHATSOEVER IN CONNECTION WITH THIS REPORT. ENVIRONMENTAL DATA RESOURCES, LLC AND ITS SUBSIDIARIES, AFFILIATES AND THIRD PARTY SUPPLIERS DISCLAIM ALL WARRANTIES, OF ANY KIND OR NATURE, EXPRESS OR IMPLIED, ARISING OUT OF OR RELATED TO THIS REPORT OR ANY OF THE DATA AND INFORMATION PROVIDED IN THIS REPORT, INCLUDING WITHOUT LIMITATION, ANY WARRANTIES REGARDING ACCURACY, QUALITY, CORRECTNESS, COMPLETENESS, COMPREHENSIVENESS, SUITABILITY, MERCHANTABILITY, FITNESS FOR A PARTICULAR PURPOSE, TITLE, NON-INFRINGEMENT, MISAPPROPRIATION, OR OTHERWISE. ALL RISK IS ASSUMED BY THE USER. IN NO EVENT SHALL ENVIRONMENTAL DATA RESOURCES, LLC OR ITS SUBSIDIARIES, AFFILIATES OR THIRD PARTY SUPPLIERS BE LIABLE TO ANYONE FOR ANY DIRECT, INCIDENTAL, INDIRECT, SPECIAL, CONSEQUENTIAL OR OTHER DAMAGES OF ANY TYPE OR KIND (INCLUDING BUT NOT LIMITED TO LOSS OF PROFITS, LOSS OF USE, OR LOSS OF DATA), ARISING OUT OF OR IN ANY WAY CONNECTED WITH THIS REPORT OR ANY OF THE DATA AND INFORMATION PROVIDED IN THIS REPORT. Any analyses, estimates, ratings, environmental risk codes provided in this Report are provided for illustrative purposes only, and are not intended to provide, nor should they be interpreted as providing any facts regarding, or prediction or forecast of, any environmental risk for any property. Only an assessment performed by a qualified environmental professional can provide findings, opinions or conclusions regarding the environmental risk or conditions in, on or at any property

Copyright 2023 by Environmental Data Resources, Inc. All rights reserved. Reproduction in any media or format, in whole or in part, of any report or map of Environmental Data Resources, Inc., or its affiliates, is prohibited without prior written permission.

EDR and its logos (including Sanborn and Sanborn Map) are trademarks of Environmental Data Resources, LLC or its affiliates. All other trademarks used herein are the property of their respective owners.

page 2

This Certified Sanborn Map Report is based upon the following Sanborn Fire Insurance map sheets.



#### 2002 Source Sheets



Volume 1, Sheet 61 2002

#### 1996 Source Sheets



Volume 1, Sheet 61 1996



Volume 1, Sheet 63 1996

#### 1995 Source Sheets



Volume 1, Sheet 61 1995



Volume 1, Sheet 61 1994

This Certified Sanborn Map Report is based upon the following Sanborn Fire Insurance map sheets.



#### 1993 Source Sheets



Volume 1, Sheet 61 1993

#### 1992 Source Sheets



Volume 1, Sheet 61 1992

#### 1990 Source Sheets



Volume 1, Sheet 61 1990



Volume 1, Sheet 61 1950

This Certified Sanborn Map Report is based upon the following Sanborn Fire Insurance map sheets.



#### 1920 Source Sheets



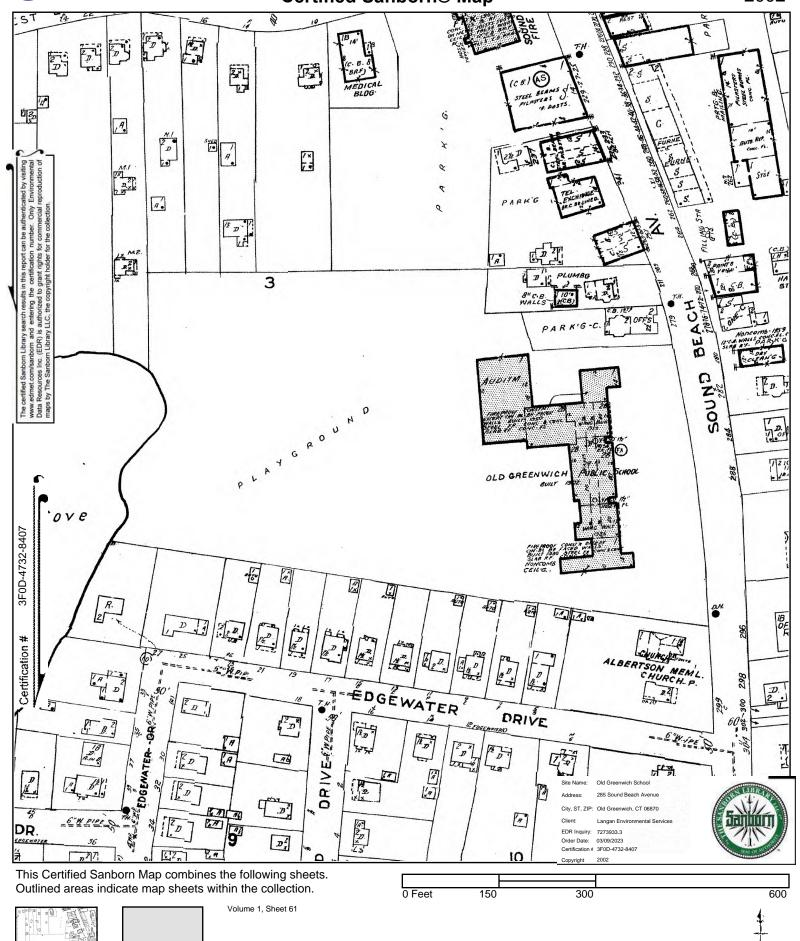
Volume 1, Sheet 61 1920



Volume 1, Sheet 19 1912



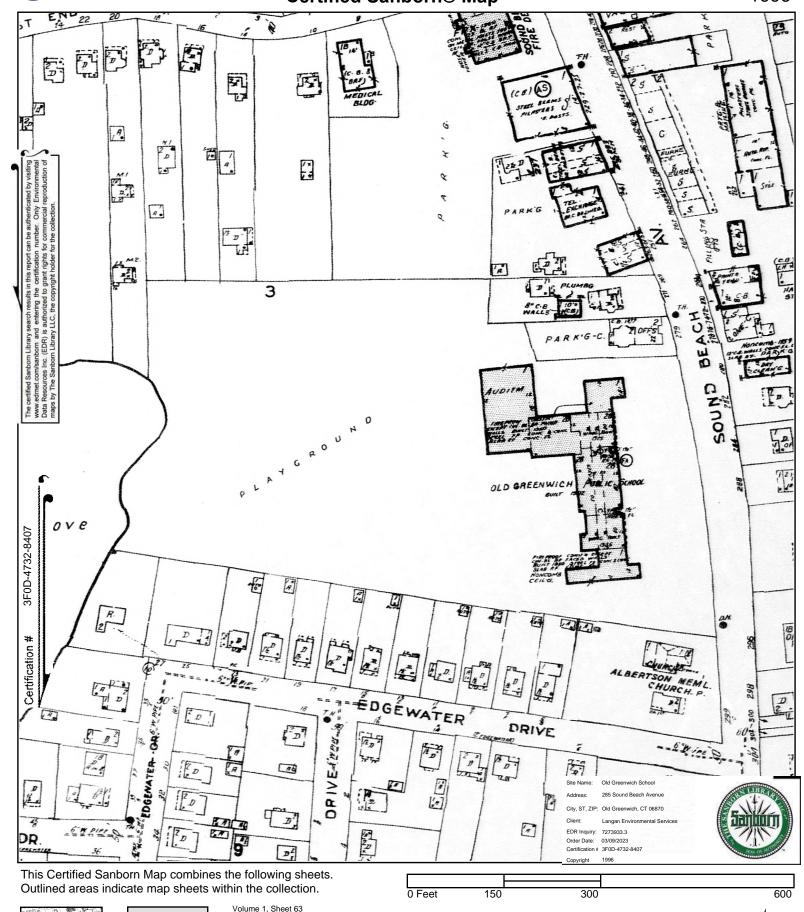




page 6








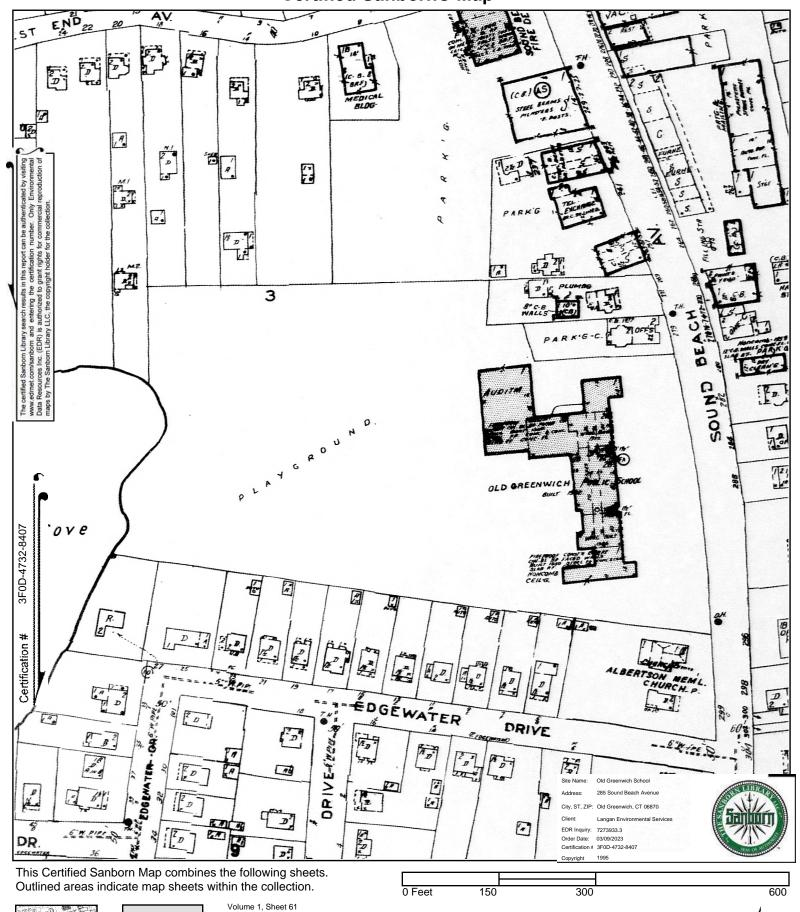




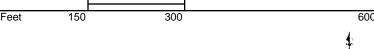
Volume 1, Sheet 63 Volume 1, Sheet 61





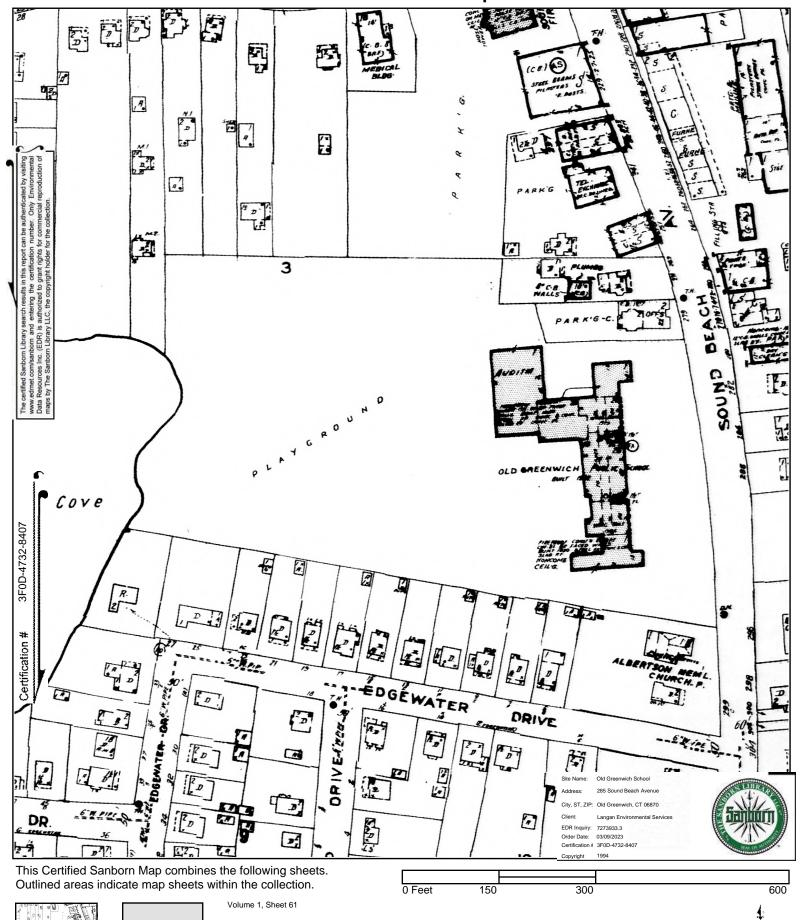










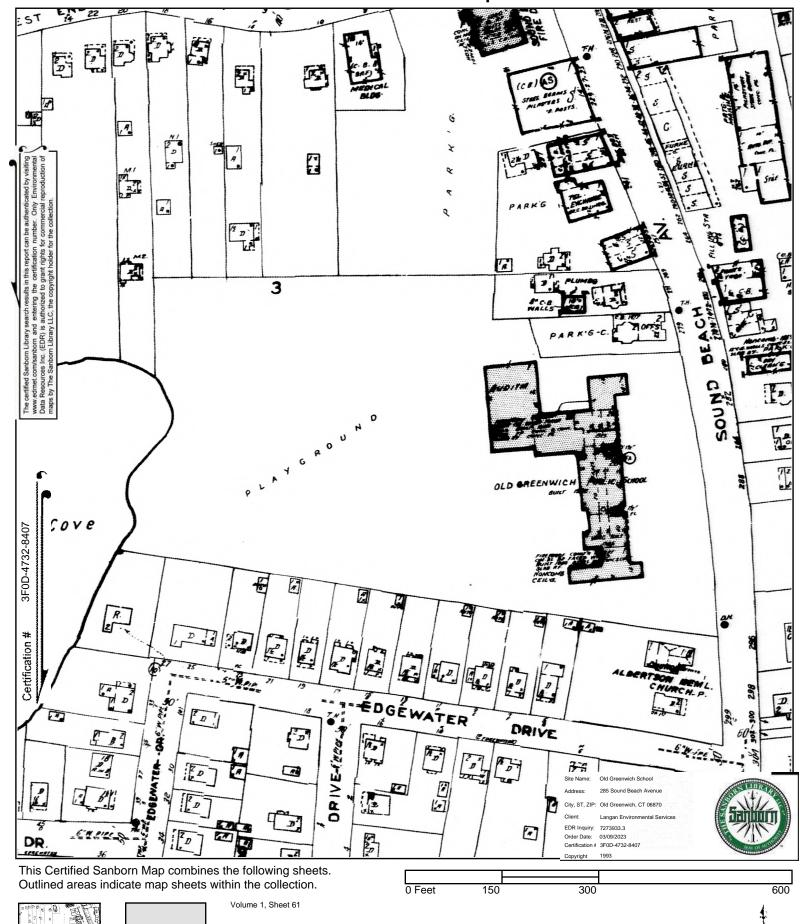






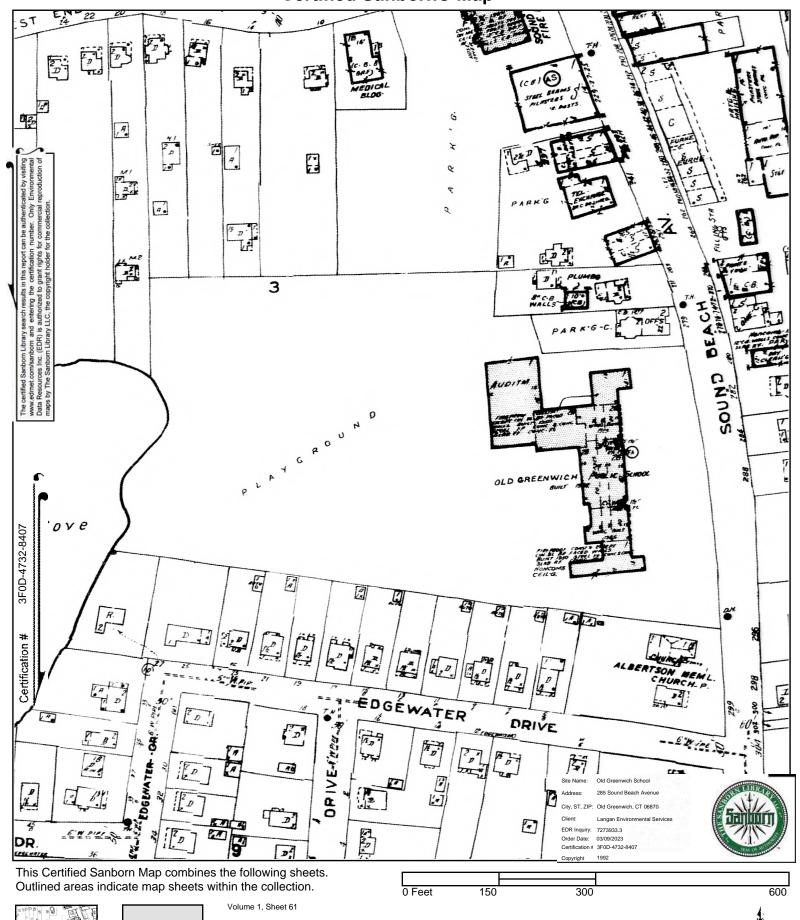








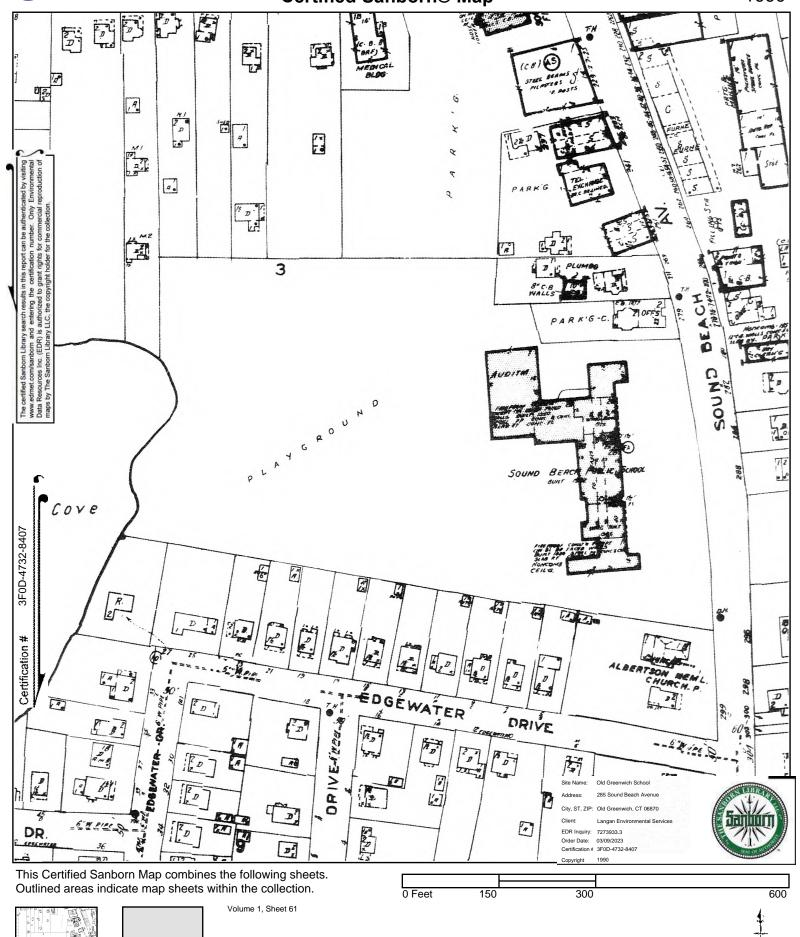








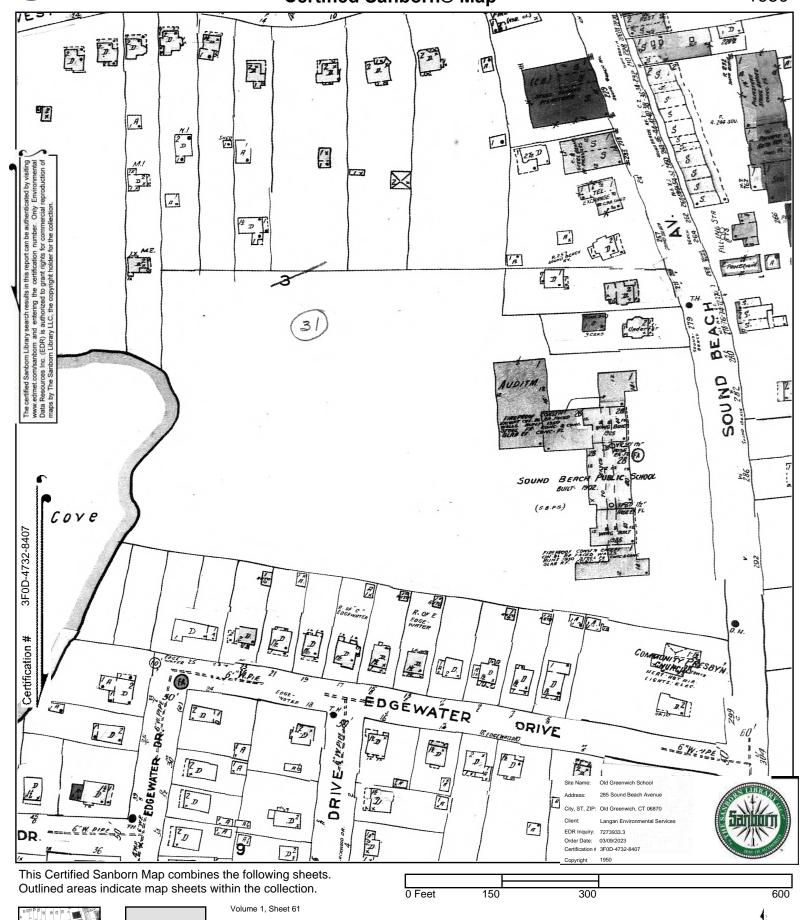




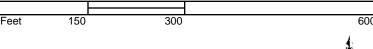
7273933 - 3 page 12













### **Certified Sanborn® Map**



Old Greenwich School 285 Sound Beach Avenue Old Greenwich, CT 06870

Inquiry Number: 7273933.3

March 09, 2023

# **Certified Sanborn® Map Report**



6 Armstrong Road, 4th floor Shelton, CT 06484 Toll Free: 800.352.0050 www.edrnet.com

### **Certified Sanborn® Map Report**

03/09/23

Site Name: Client Name:

Old Greenwich School

285 Sound Beach Avenue
Old Greenwich, CT 06870

EDR Inquiry # 7273933.3

Langan Environmental Services
555 Long Wharf Drive
New Haven, CT 06511
Contact: Elyssa Schwendy



The Sanborn Library has been searched by EDR and maps covering the target property location as provided by Langan Environmental Services were identified for the years listed below. The Sanborn Library is the largest, most complete collection of fire insurance maps. The collection includes maps from Sanborn, Bromley, Perris & Browne, Hopkins, Barlow, and others. Only Environmental Data Resources Inc. (EDR) is authorized to grant rights for commercial reproduction of maps by the Sanborn Library LLC, the copyright holder for the collection. Results can be authenticated by visiting www.edrnet.com/sanborn.

The Sanborn Library is continually enhanced with newly identified map archives. This report accesses all maps in the collection as of the day this report was generated.

#### Certified Sanborn Results:

Certification # 3F0D-4732-8407

**PO #** 140265801

Project NA

#### Maps Provided:

2002 1920

1996

1995

1994

1993

1992

1990 1950



Sanborn® Library search results

Certification #: 3F0D-4732-8407

The Sanborn Library includes more than 1.2 million fire insurance maps from Sanborn, Bromley, Perris & Browne, Hopkins, Barlow and others which track historical property usage in approximately 12,000 American cities and towns. Collections searched:

Library of Congress

Library of Congress

University Publications of America

EDR Private Collection

The Sanborn Library LLC Since 1866™

#### **Limited Permission To Make Copies**

Langan Environmental Services (the client) is permitted to make up to FIVE photocopies of this Sanborn Map transmittal and each fire insurance map accompanying this report solely for the limited use of its customer. No one other than the client is authorized to make copies. Upon request made directly to an EDR Account Executive, the client may be permitted to make a limited number of additional photocopies. This permission is conditioned upon compliance by the client, its customer and their agents with EDR's copyright policy; a copy of which is available upon request.

#### **Disclaimer - Copyright and Trademark Notice**

This Report contains certain information obtained from a variety of public and other sources reasonably available to Environmental Data Resources, LLC. It cannot be concluded from this Report that coverage information for the target and surrounding properties does not exist from other sources. This Report is provided on an "AS IS", "AS AVAILABLE" basis. NO WARRANTY EXPRESS OR IMPLIED IS MADE WHATSOEVER IN CONNECTION WITH THIS REPORT. ENVIRONMENTAL DATA RESOURCES, LLC AND ITS SUBSIDIARIES, AFFILIATES AND THIRD PARTY SUPPLIERS DISCLAIM ALL WARRANTIES, OF ANY KIND OR NATURE, EXPRESS OR IMPLIED, ARISING OUT OF OR RELATED TO THIS REPORT OR ANY OF THE DATA AND INFORMATION PROVIDED IN THIS REPORT, INCLUDING WITHOUT LIMITATION, ANY WARRANTIES REGARDING ACCURACY, QUALITY, CORRECTNESS, COMPLETENESS, COMPREHENSIVENESS, SUITABILITY, MERCHANTABILITY, FITNESS FOR A PARTICULAR PURPOSE, TITLE, NON-INFRINGEMENT, MISAPPROPRIATION, OR OTHERWISE. ALL RISK IS ASSUMED BY THE USER. IN NO EVENT SHALL ENVIRONMENTAL DATA RESOURCES, LLC OR ITS SUBSIDIARIES, AFFILIATES OR THIRD PARTY SUPPLIERS BE LIABLE TO ANYONE FOR ANY DIRECT, INCIDENTAL, INDIRECT, SPECIAL, CONSEQUENTIAL OR OTHER DAMAGES OF ANY TYPE OR KIND (INCLUDING BUT NOT LIMITED TO LOSS OF PROFITS, LOSS OF USE, OR LOSS OF DATA), ARISING OUT OF OR IN ANY WAY CONNECTED WITH THIS REPORT OR ANY OF THE DATA AND INFORMATION PROVIDED IN THIS REPORT. Any analyses, estimates, ratings, environmental risk levels, or risk codes provided in this Report are provided for illustrative purposes only, and are not intended to provide, nor should they be interpreted as providing any facts regarding, or prediction or forecast of, any environmental risk for any property. Only an assessment performed by a qualified environmental professional can provide findings, opinions or conclusions regarding the environmental risk or conditions in, on or at any property.

Copyright 2023 by Environmental Data Resources, Inc. All rights reserved. Reproduction in any media or format, in whole or in part, of any report or map of Environmental Data Resources, Inc., or its affiliates, is prohibited without prior written permission.

EDR and its logos (including Sanborn and Sanborn Map) are trademarks of Environmental Data Resources, LLC or its affiliates. All other trademarks used herein are the property of their respective owners.

page 2

This Certified Sanborn Map Report is based upon the following Sanborn Fire Insurance map sheets.



#### 2002 Source Sheets



Volume 1, Sheet 61 2002

#### 1996 Source Sheets



Volume 1, Sheet 61 1996



Volume 1, Sheet 63 1996

#### 1995 Source Sheets



Volume 1, Sheet 61 1995



Volume 1, Sheet 61 1994

This Certified Sanborn Map Report is based upon the following Sanborn Fire Insurance map sheets.



#### 1993 Source Sheets



Volume 1, Sheet 61 1993

#### 1992 Source Sheets



Volume 1, Sheet 61 1992

#### 1990 Source Sheets



Volume 1, Sheet 61 1990



Volume 1, Sheet 61 1950

This Certified Sanborn Map Report is based upon the following Sanborn Fire Insurance map sheets.

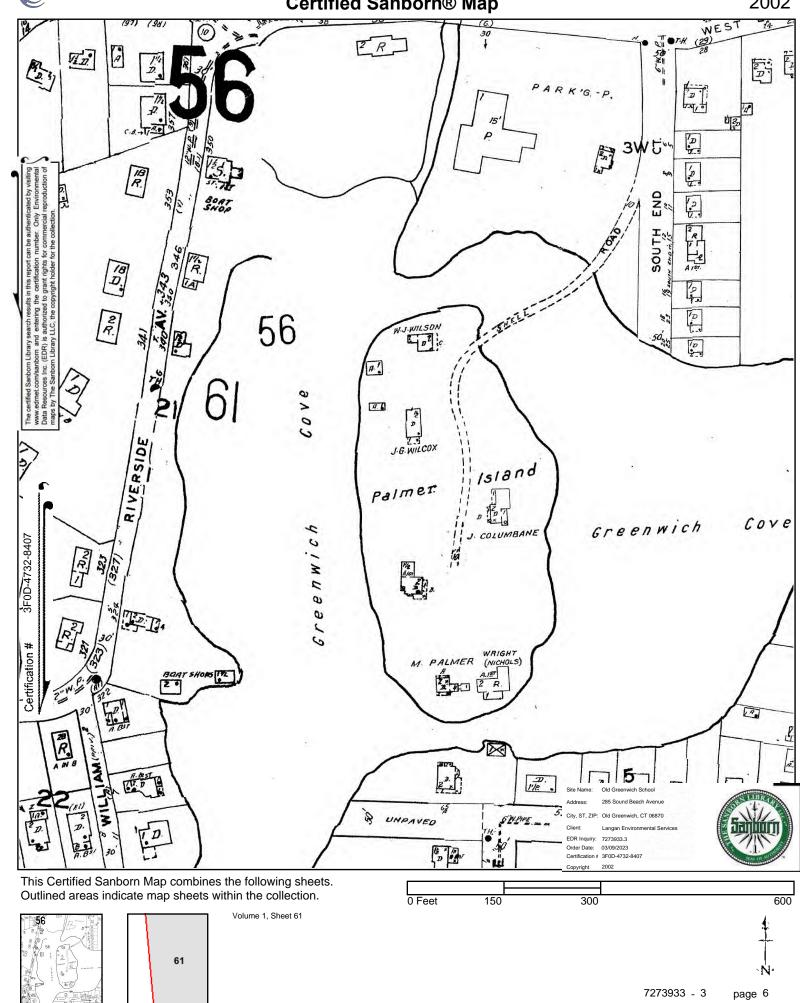




Volume 1, Sheet 61 1920

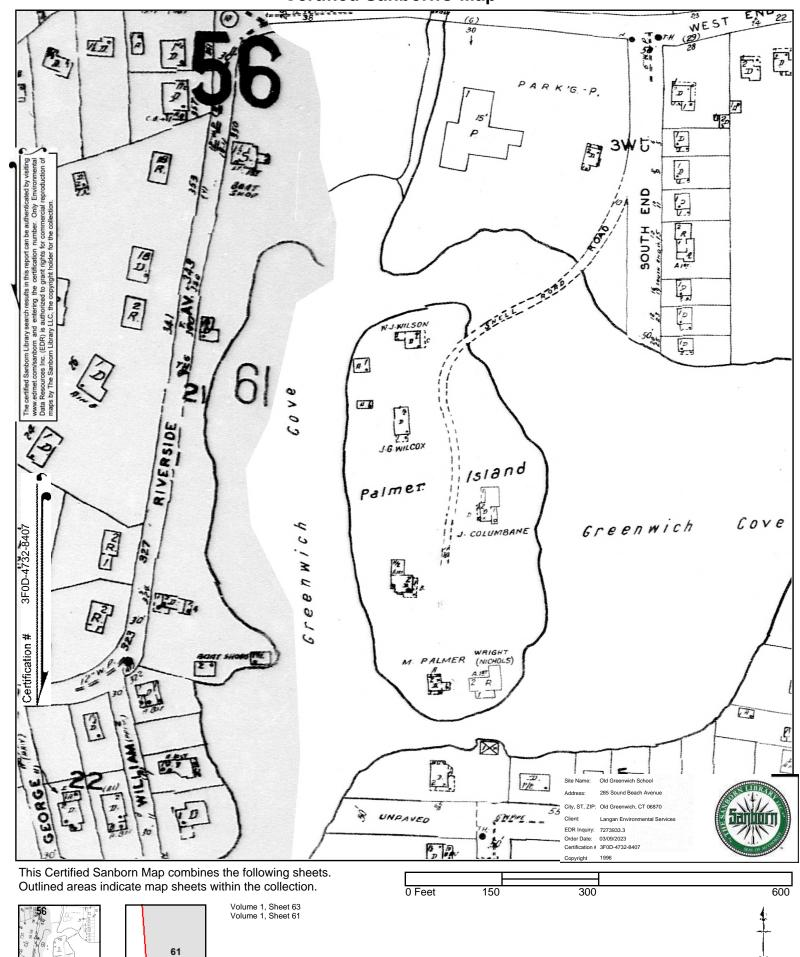






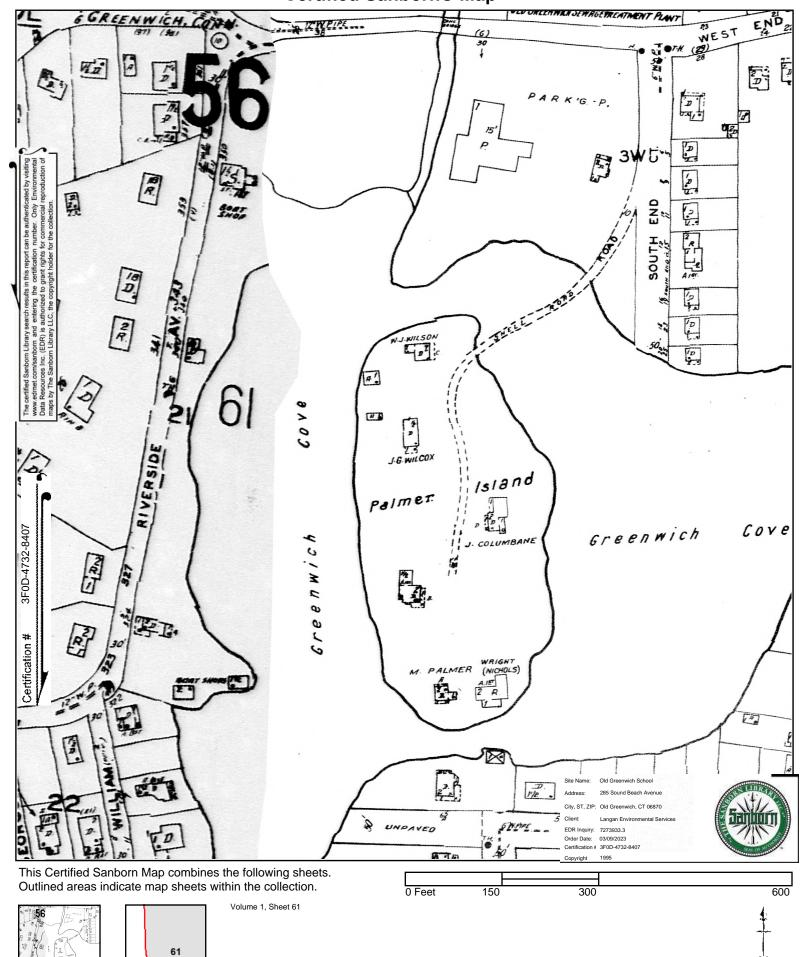






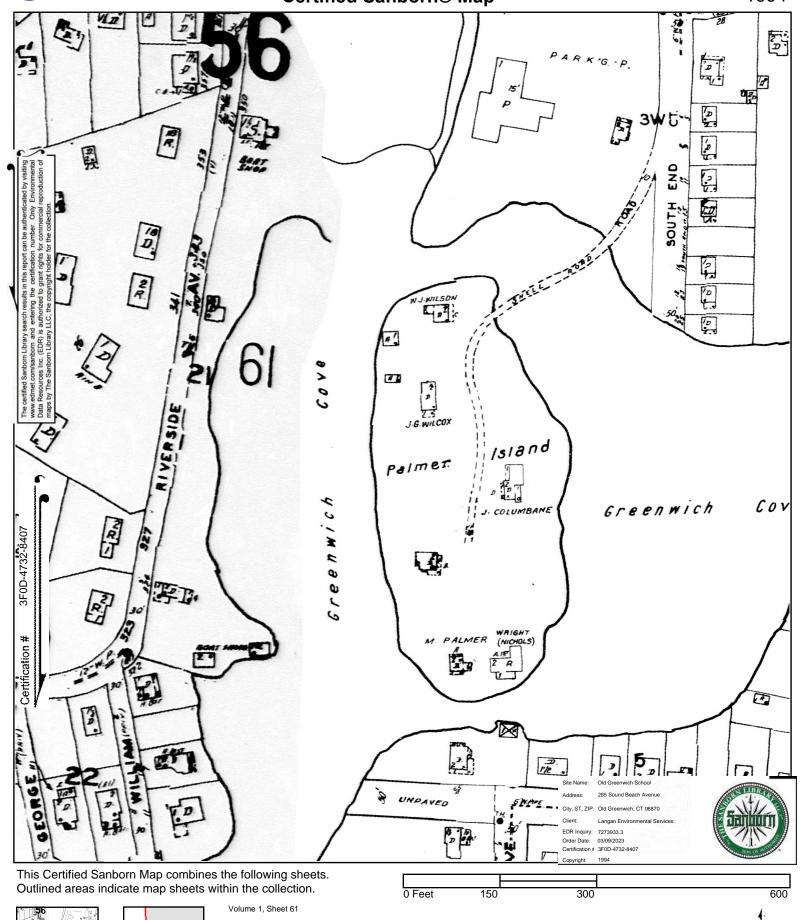












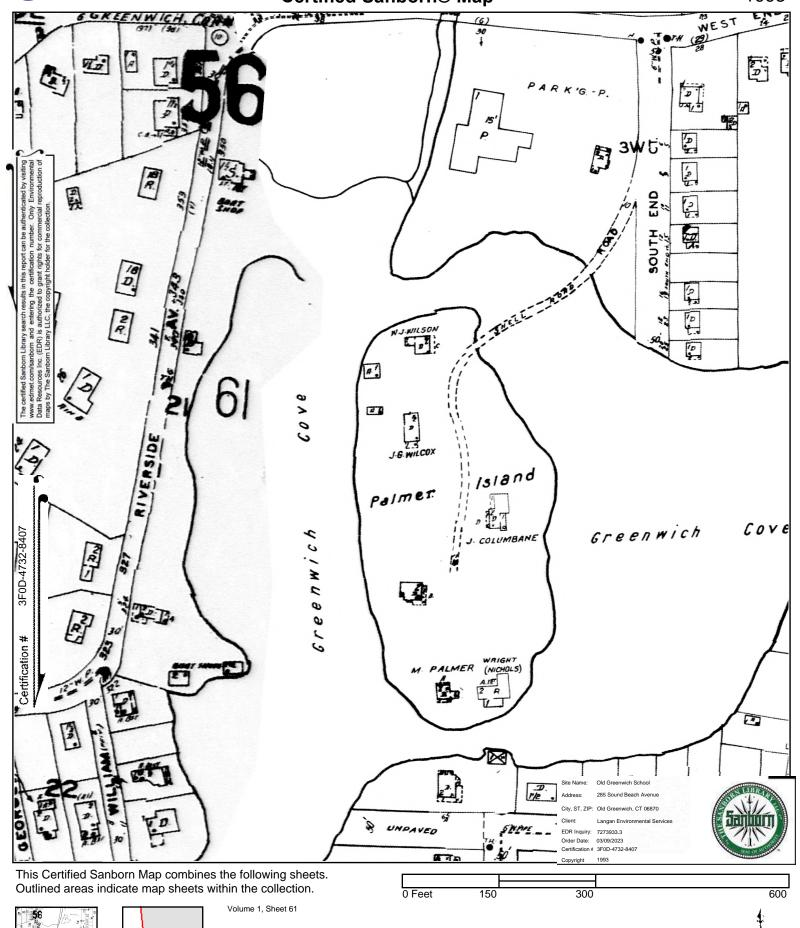








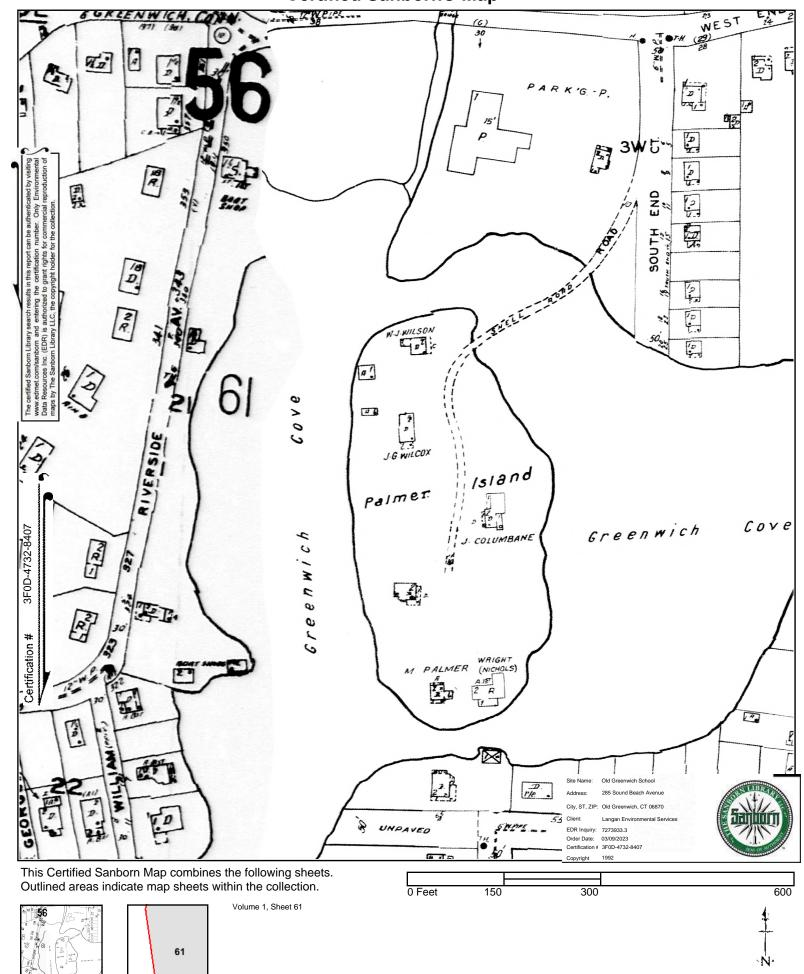




7273933 - 3

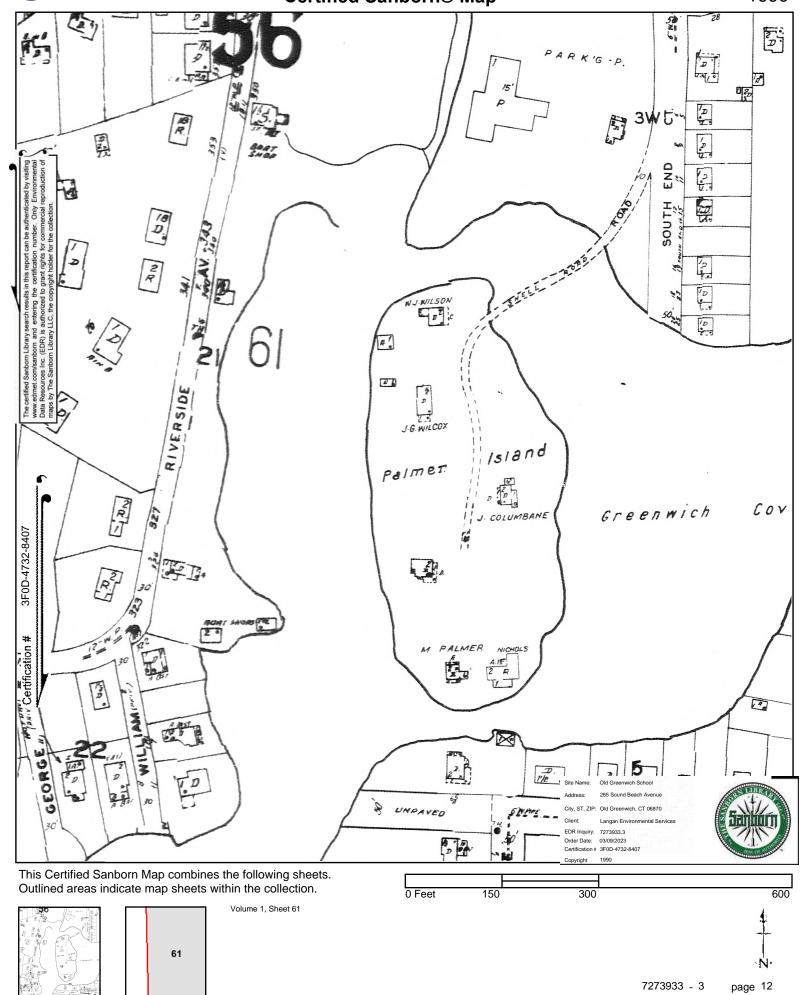
page 11



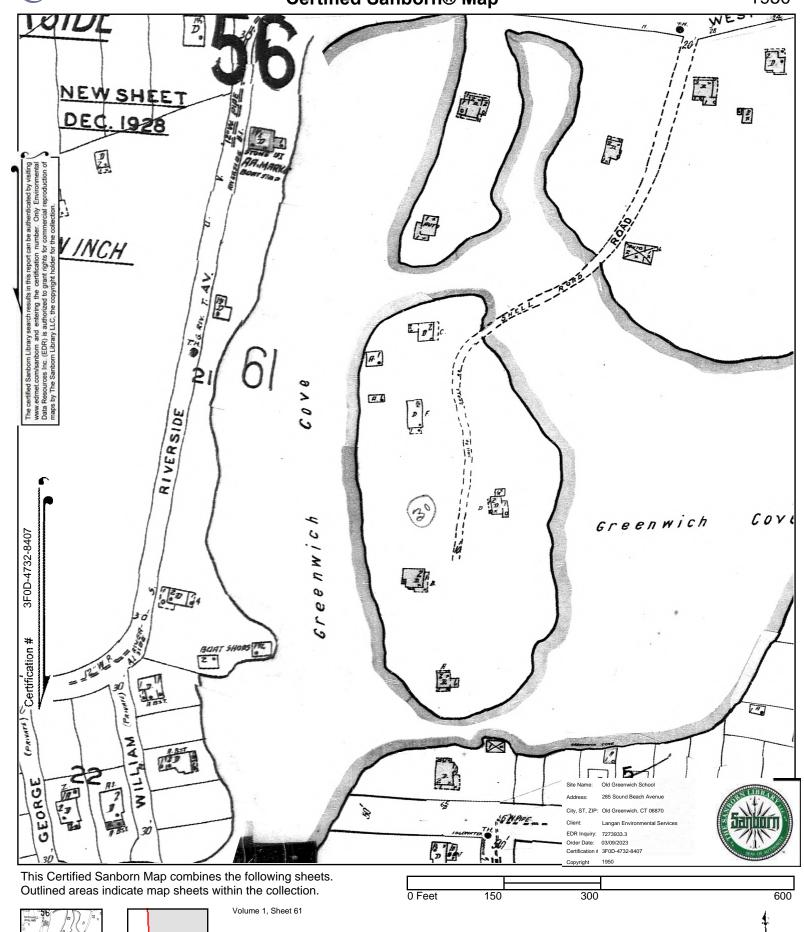






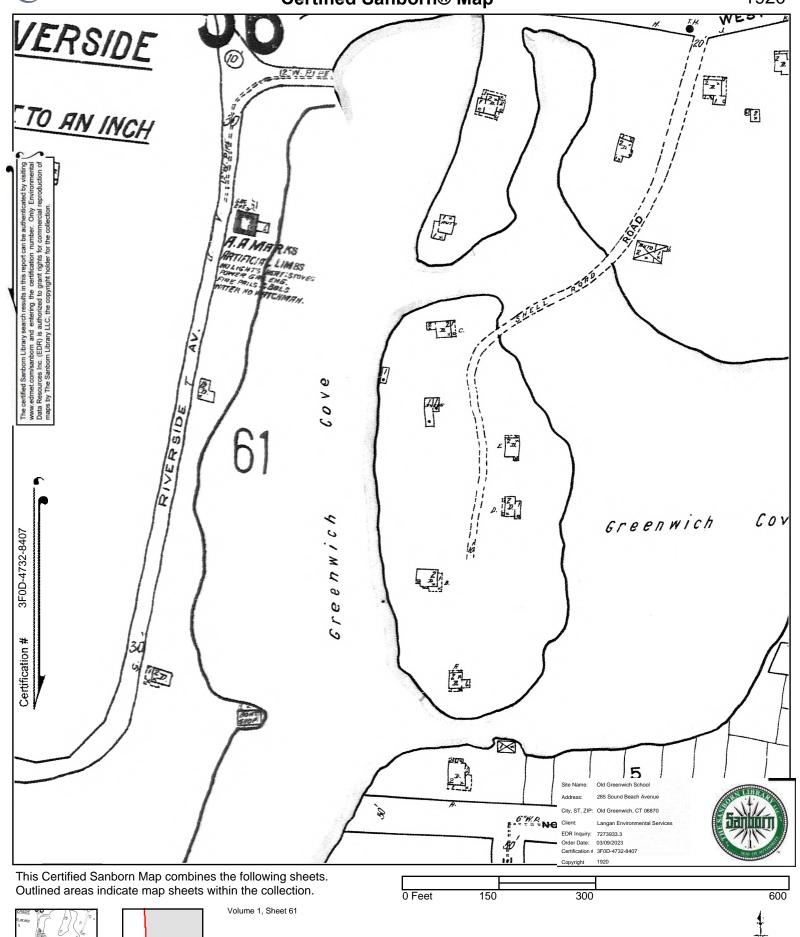












Old Greenwich School 285 Sound Beach Avenue Old Greenwich, CT 06870

Inquiry Number: 7273933.4

March 08, 2023

# **EDR Historical Topo Map Report**

with QuadMatch™



# **EDR Historical Topo Map Report**

03/08/23

Site Name: Client Name:

Old Greenwich School 285 Sound Beach Avenue Old Greenwich, CT 06870 EDR Inquiry # 7273933.4

Langan Environmental Services 555 Long Wharf Drive New Haven, CT 06511 Contact: Elyssa Schwendy



EDR Topographic Map Library has been searched by EDR and maps covering the target property location as provided by Langan Environmental Services were identified for the years listed below. EDR's Historical Topo Map Report is designed to assist professionals in evaluating potential liability on a target property resulting from past activities. EDRs Historical Topo Map Report includes a search of a collection of public and private color historical topographic maps, dating back to the late 1800s.

Search Res	ults:	Coordinates:	
P.O.#	140265801	Latitude:	41.029656 41° 1' 47" North
Project:	NA	Longitude:	-73.569142 -73° 34' 9" West
-		UTM Zone:	Zone 18 North
		UTM X Meters:	620285.15
		UTM Y Meters:	4543035.23
		Elevation:	8.92' above sea level
Maps Provid	ded:		
2018	1893		
2015	1892		
2012			

#### **Disclaimer - Copyright and Trademark Notice**

This Report contains certain information obtained from a variety of public and other sources reasonably available to Environmental Data Resources, LLC. It cannot be concluded from this Report that coverage information for the target and surrounding properties does not exist from other sources. This Report is provided on an "AS IS", "AS AVAILABLE" basis. NO WARRANTY EXPRESS OR IMPLIED IS MADE WHATSOEVER IN CONNECTION WITH THIS REPORT. ENVIRONMENTAL DATA RESOURCES, LLC AND ITS SUBSIDIARIES, AFFILIATES AND THIRD PARTY SUPPLIERS DISCLAIM ALL WARRANTIES, OF ANY KIND OR NATURE, EXPRESS OR IMPLIED, ARISING OUT OF OR RELATED TO THIS REPORT OR ANY OF THE DATA AND INFORMATION PROVIDED IN THIS REPORT, INCLUDING WITHOUT LIMITATION, ANY WARRANTIES REGARDING ACCURACY, QUALITY, CORRECTNESS, COMPLETENESS, COMPREHENSIVENESS, SUITABILITY, MERCHANTABILITY, FITNESS FOR A PARTICULAR PURPOSE, TITLE, NON-INFRINGEMENT, MISAPPROPRIATION, OR OTHERWISE. ALL RISK IS ASSUMED BY THE USER. IN NO EVENT SHALL ENVIRONMENTAL DATA RESOURCES, LLC OR ITS SUBSIDIARIES, AFFILIATES OR THIRD PARTY SUPPLIERS BE LIABLE TO ANYONE FOR ANY DIRECT, INCIDENTAL, INDIRECT, SPECIAL, CONSEQUENTIAL OR OTHER DAMAGES OF ANY TYPE OR KIND (INCLUDING BUT NOT LIMITED TO LOSS OF PROFITS, LOSS OF USE, OR LOSS OF DATA), ARISING OUT OF OR IN ANY WAY CONNECTED WITH THIS REPORT OR ANY OF THE DATA AND INFORMATION PROVIDED IN THIS REPORT. Any analyses, estimates, ratings, environmental risk levels, or risk codes provided in this Report are provided for illustrative purposes only, and are not intended to provide, nor should they be interpreted as providing any facts regarding, or prediction or forecast of, any environmental risk for any property. Only an assessment performed by a qualified environmental professional can provide findings, opinions or conclusions regarding the environmental risk or conditions in, on or at any property.

Copyright 2023 by Environmental Data Resources, Inc. All rights reserved. Reproduction in any media or format, in whole or in part, of any report or map of Environmental Data Resources, Inc., or its affiliates, is prohibited without prior written permission.

EDR and its logos (including Sanborn and Sanborn Map) are trademarks of Environmental Data Resources, LLC or its affiliates. All other trademarks used herein are the property of their respective owners.

# Topo Sheet Key

This EDR Topo Map Report is based upon the following USGS topographic map sheets.

### 2018 Source Sheets



Stamford 2018 7.5-minute, 24000

### 2015 Source Sheets



Stamford 2015 7.5-minute, 24000

### 2012 Source Sheets



Stamford 2012 7.5-minute, 24000

#### 1987 Source Sheets



Stamford 1987 7.5-minute, 24000 Aerial Photo Revised 1982

# Topo Sheet Key

This EDR Topo Map Report is based upon the following USGS topographic map sheets.

### 1984 Source Sheets



Stamford 1984 7.5-minute, 24000 Aerial Photo Revised 1982

### 1960 Source Sheets



Stamford 1960 7.5-minute, 24000 Aerial Photo Revised 1949

## 1951 Source Sheets



STAMFORD 1951 7.5-minute, 31680

#### 1899 Source Sheets



Stamford 1899 15-minute, 62500

# Topo Sheet Key

This EDR Topo Map Report is based upon the following USGS topographic map sheets.

### 1893 Source Sheets

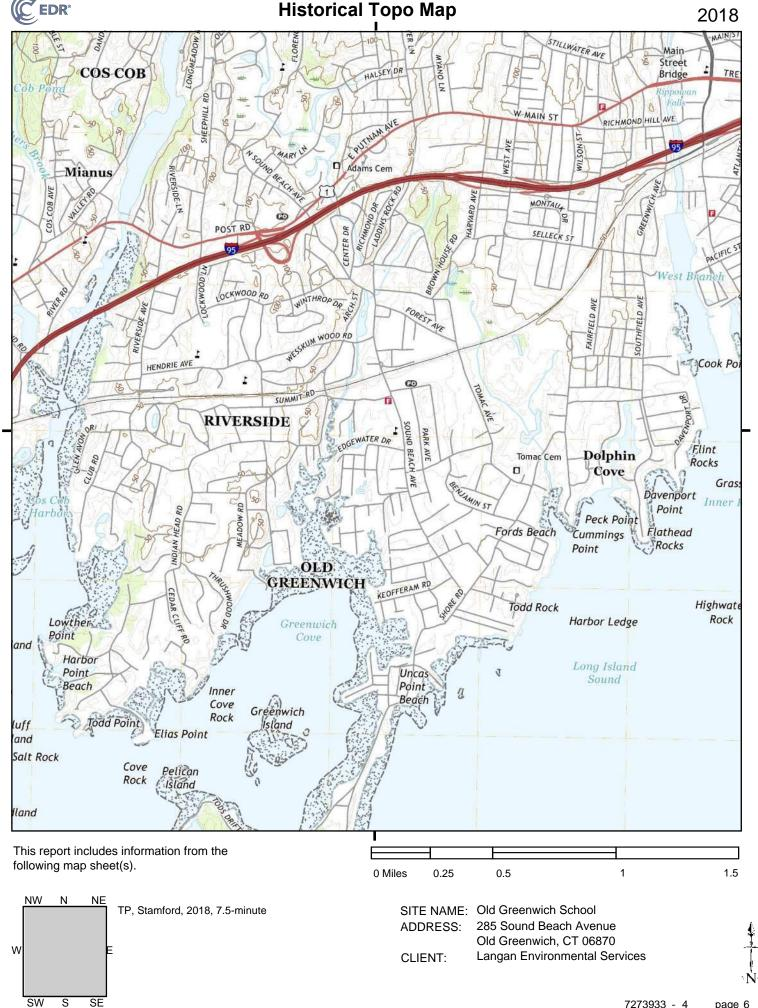


Stamford 1893 15-minute, 62500

### 1892 Source Sheets



Stamford 1892 15-minute, 62500

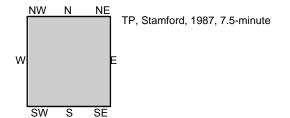


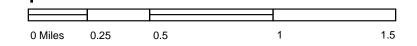
SW

S

SE

This report includes information from the following map sheet(s).





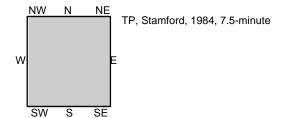
SITE NAME: Old Greenwich School ADDRESS: 285 Sound Beach Avenue

Old Greenwich, CT 06870

CLIENT: Langan Environmental Services



This report includes information from the following map sheet(s).



0 Miles 0.25 0.5 1 1.5

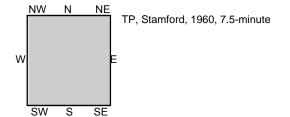
(17)

SITE NAME: Old Greenwich School ADDRESS: 285 Sound Beach Avenue

Old Greenwich, CT 06870

CLIENT: Langan Environmental Services

This report includes information from the following map sheet(s).



0 Miles 0.25 0.5 1.5

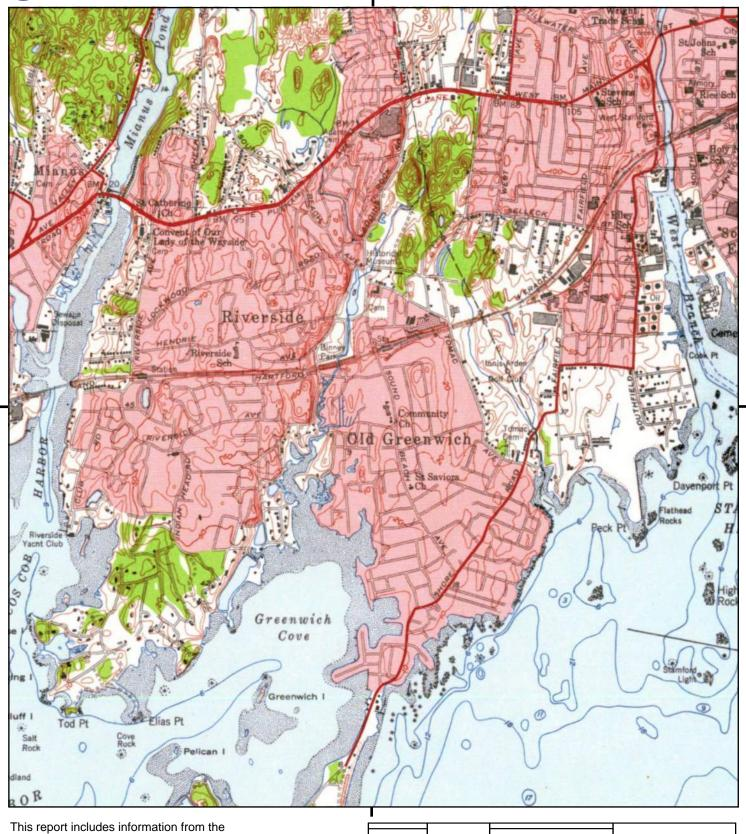
(17)

SITE NAME: Old Greenwich School ADDRESS: 285 Sound Beach Avenue

Old Greenwich, CT 06870

Langan Environmental Services CLIENT:

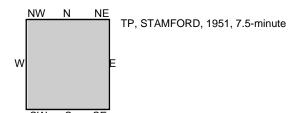




0 Miles

0.25

This report includes information from the following map sheet(s).



SITE NAME: Old Greenwich School
ADDRESS: 285 Sound Beach Avenue

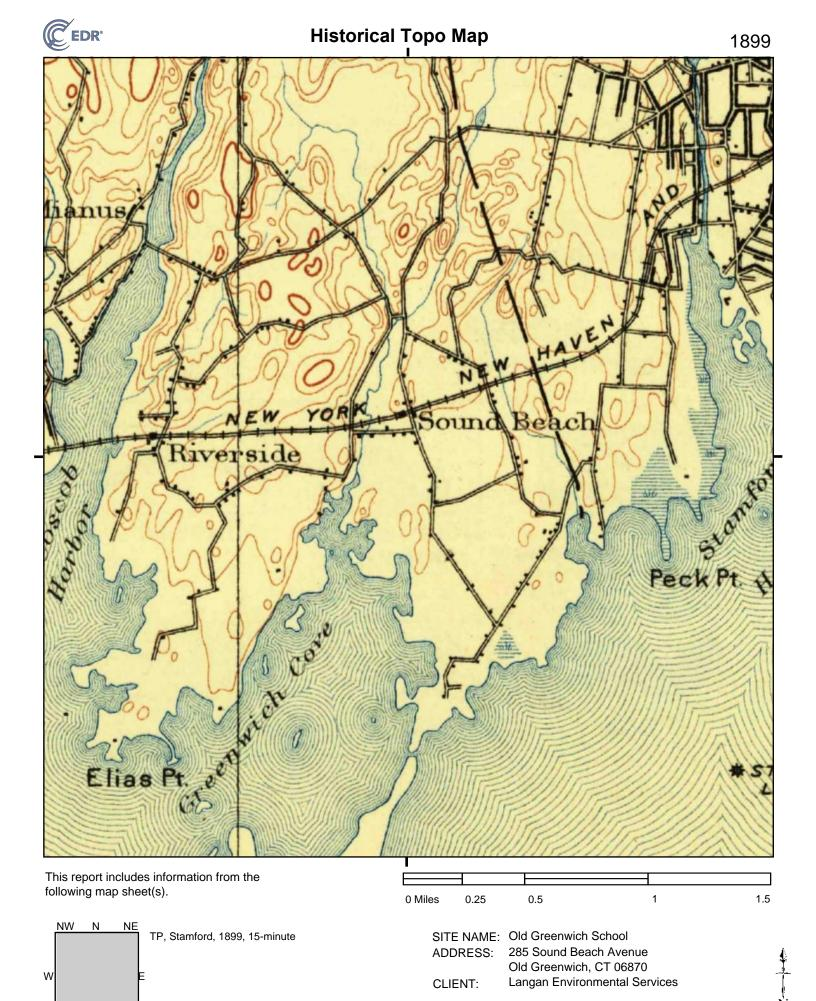
0.5

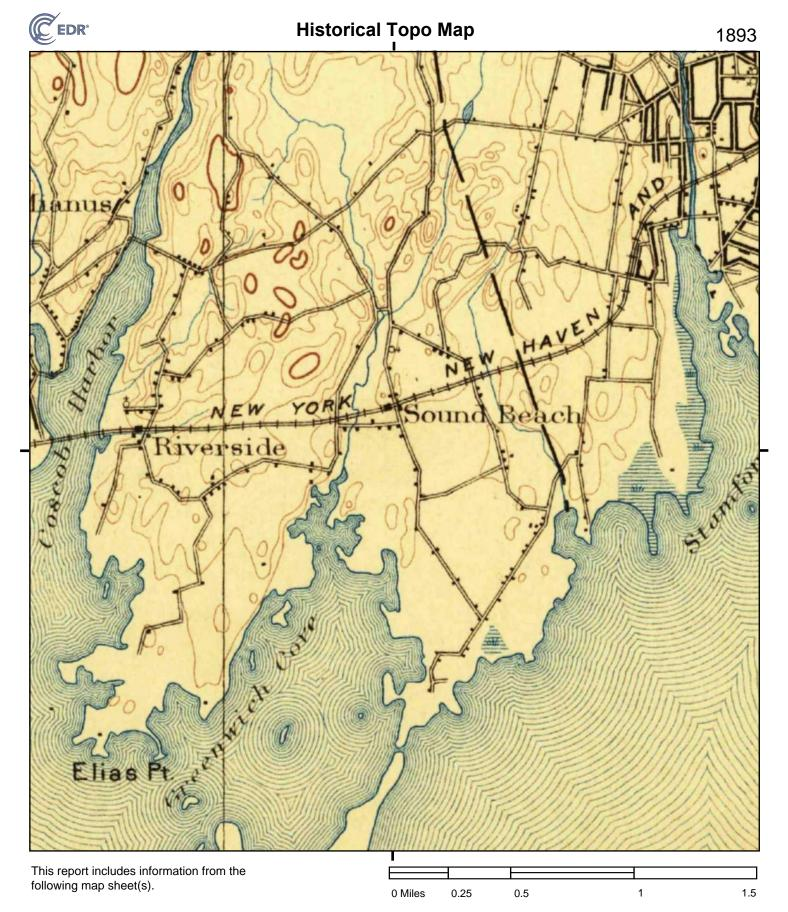
Old Greenwich, CT 06870

CLIENT: Langan Environmental Services



1.5





NW N NE TP, Stamford, 1893, 15-minute

SITE NAME: Old Greenwich School ADDRESS: 285 Sound Beach Avenue

Old Greenwich, CT 06870

CLIENT: Langan Environmental Services

page 14

0 Miles

0.25

TP, Stamford, 1892, 15-minute

following map sheet(s).

SITE NAME: Old Greenwich School ADDRESS:

0.5

285 Sound Beach Avenue Old Greenwich, CT 06870

Langan Environmental Services CLIENT:

1.5

**Old Greenwich School** 

285 Sound Beach Avenue Old Greenwich, CT 06870

Inquiry Number: 7273933.5

March 13, 2023

# **The EDR-City Directory Image Report**

#### **TABLE OF CONTENTS**

### **SECTION**

**Executive Summary** 

**Findings** 

**City Directory Images** 

Thank you for your business.

Please contact EDR at 1-800-352-0050 with any questions or comments.

#### **Disclaimer - Copyright and Trademark Notice**

This Report contains certain information obtained from a variety of public and other sources reasonably available to Environmental Data Resources, LLC. It cannot be concluded from this Report that coverage information for the target and surrounding properties does not exist from other sources. This Report is provided on an "AS IS", "AS AVAILABLE" basis. NO WARRANTY EXPRESS OR IMPLIED IS MADE WHATSOEVER IN CONNECTION WITH THIS REPORT. ENVIRONMENTAL DATA RESOURCES, LLC AND ITS SUBSIDIARIES, AFFILIATES AND THIRD PARTY SUPPLIERS DISCLAIM ALL WARRANTIES, OF ANY KIND OR NATURE, EXPRESS OR IMPLIED, ARISING OUT OF OR RELATED TO THIS REPORT OR ANY OF THE DATA AND INFORMATION PROVIDED IN THIS REPORT, INCLUDING WITHOUT LIMITATION, ANY WARRANTIES REGARDING ACCURACY, QUALITY, CORRECTNESS, COMPLETENESS, COMPREHENSIVENESS, SUITABILITY, MERCHANTABILITY, FITNESS FOR A PARTICULAR PURPOSE, TITLE, NON-INFRINGEMENT, MISAPPROPRIATION, OR OTHERWISE ALL RISK IS ASSUMED BY THE USER. IN NO EVENT SHALL ENVIRONMENTAL DATA RESOURCES. LLC OR ITS SUBSIDIARIES. AFFILIATES OR THIRD PARTY SUPPLIERS BE LIABLE TO ANYONE FOR ANY DIRECT. INCIDENTAL. INDIRECT. SPECIAL. CONSEQUENTIAL OR OTHER DAMAGES OF ANY TYPE OR KIND (INCLUDING BUT NOT LIMITED TO LOSS OF PROFITS, LOSS OF USE, OR LOSS OF DATA), ARISING OUT OF OR IN ANY WAY CONNECTED WITH THIS REPORT OR ANY OF THE DATA AND INFORMATION PROVIDED IN THIS REPORT. Any analyses, estimates, ratings, environmental risk levels, or risk codes provided in this Report are provided for illustrative purposes only, and are not intended to provide, nor should they be interpreted as providing any facts regarding, or prediction or forecast of, any environmental risk for any property. Only an assessment performed by a qualified environmental professional can provide findings, opinions or conclusions regarding the environmental risk or conditions in, on or at any property.

Copyright 2023 by Environmental Data Resources, LLC. All rights reserved. Reproduction in any media or format, in whole or in part, of any report or map of Environmental Data Resources, LLC, or its affiliates, is prohibited without prior written permission.

EDR and its logos (including Sanborn and Sanborn Map) are trademarks of Environmental Data Resources, LLC or its affiliates. All other trademarks used herein are the property of their respective owners.

### **EXECUTIVE SUMMARY**

#### **DESCRIPTION**

Environmental Data Resources, Inc.'s (EDR) City Directory Report is a screening tool designed to assist environmental professionals in evaluating potential liability on a target property resulting from past activities. EDR's City Directory Report includes a search of available business directory data at approximately five year intervals.

#### **RECORD SOURCES**

The EDR City Directory Report accesses a variety of business directory sources, including Haines, InfoUSA, Polk, Cole, Bresser, and Stewart. Listings marked as EDR Digital Archive access Cole and InfoUSA records. The various directory sources enhance and complement each other to provide a more thorough and accurate report.

EDR is licensed to reproduce certain City Directory works by the copyright holders of those works. The purchaser of this EDR City Directory Report may include it in report(s) delivered to a customer.

#### **RESEARCH SUMMARY**

The following research sources were consulted in the preparation of this report. A check mark indicates where information was identified in the source and provided in this report.

<u>Year</u>	Target Street	Cross Street	<u>Source</u>
2020	$\overline{\checkmark}$		EDR Digital Archive
2017	$\overline{\checkmark}$	$\overline{\checkmark}$	Cole Information
2014	$\overline{\checkmark}$	$\overline{\checkmark}$	Cole Information
2010	$\overline{\checkmark}$	$\overline{\checkmark}$	Cole Information
2005	$\overline{\checkmark}$	$\overline{\checkmark}$	Cole Information
2000	$\overline{\checkmark}$	$\overline{\checkmark}$	Cole Information
1995	$\overline{\checkmark}$	$\overline{\checkmark}$	Cole Information
1992	$\overline{\checkmark}$	$\overline{\checkmark}$	Cole Information
1988	$\overline{\checkmark}$	$\overline{\checkmark}$	Johnson's City Directory
1980	$\overline{\checkmark}$	$\overline{\checkmark}$	Price & Lee's City Directory
1977	$\overline{\checkmark}$	$\overline{\checkmark}$	Price & Lee's City Directory
1972	$\overline{\checkmark}$	$\overline{\checkmark}$	Price & Lee's City Directory
1967	$\overline{\checkmark}$	$\overline{\checkmark}$	Price & Lee's City Directory
1961	$\overline{\mathbf{V}}$		Price & Lee's City Directory

# **FINDINGS**

## TARGET PROPERTY STREET

285 Sound Beach Avenue Old Greenwich, CT 06870

<u>Year</u>	<u>CD Image</u>	<u>Source</u>
SOUND BE	EACH AVE	
2020	pg A5	EDR Digital Archive
2017	pg A15	Cole Information
2014	pg A24	Cole Information
2010	pg A33	Cole Information
2005	pg A42	Cole Information
2000	pg A50	Cole Information
1995	pg A60	Cole Information
1992	pg A69	Cole Information
1988	pg A80	Johnson's City Directory
1988	pg A81	Johnson's City Directory
1980	pg A86	Price & Lee's City Directory
1980	pg A87	Price & Lee's City Directory
1977	pg A91	Price & Lee's City Directory
1972	pg A95	Price & Lee's City Directory
1967	pg A100	Price & Lee's City Directory
1967	pg A99	Price & Lee's City Directory
1961	pg A105	Price & Lee's City Directory
1961	pg A106	Price & Lee's City Directory

7273933-5 Page 2

# **FINDINGS**

**Source** 

## **CROSS STREETS**

**CD** Image

<u>Year</u>

2014

2010

2005

2000

1995

1992

1988

1980

1977

pg. A23

pg. A32

pg. A41

pg. A49

pg. A59

pg. A68

pg. A79

pg. A85

pg. A90

<u>EDGEWAT</u>	ER DR		
2020	pg.A2	EDR Digital Archive	
2017	pg. A14	Cole Information	
2014	pg. A22	Cole Information	
2010	pg. A31	Cole Information	
2005	pg. A40	Cole Information	
2000	pg. A48	Cole Information	
1995	pg. A58	Cole Information	
1992	pg. A67	Cole Information	
1988	pg. A78	Johnson's City Directory	
1980	pg. A83	Price & Lee's City Directory	
1980	pg. A84	Price & Lee's City Directory	
1977	pg. A89	Price & Lee's City Directory	
1972	pg.A93	Price & Lee's City Directory	
1967	pg. A97	Price & Lee's City Directory	
1961	pg.A102	Price & Lee's City Directory	
1961	pg.A103	Price & Lee's City Directory	
S END CT			
2020	pg. <del>A4</del>	EDR Digital Archive	
2017	-	Cole Information	Street not listed in Source

Cole Information

Cole Information

Cole Information

Cole Information

Cole Information

Cole Information

Johnson's City Directory

Price & Lee's City Directory

Price & Lee's City Directory

7273933-5 Page 3

# **FINDINGS**

<u>Year</u>	<u>CD Image</u>	<u>Source</u>
1972	pg. A94	Price & Lee's City Directory
1967	. 5	
	pg. A98	Price & Lee's City Directory
1961	pg.A104	Price & Lee's City Directory
W END AVE		
2020	pg. A12	EDR Digital Archive
2017	pg. A20	Cole Information
2014	pg. A30	Cole Information
2010	pg. A38	Cole Information
2005	pg. A47	Cole Information
2000	pg. A56	Cole Information
1995	pg. A65	Cole Information
1992	pg. A76	Cole Information
1988	pg. A82	Johnson's City Directory
1980	pg. A88	Price & Lee's City Directory
1977	pg. A92	Price & Lee's City Directory
1972	pg. A96	Price & Lee's City Directory
1967	pg.A101	Price & Lee's City Directory
1961	pg.A107	Price & Lee's City Directory
1961	pg.A108	Price & Lee's City Directory

7273933-5 Page 4



Target Street Cross Street Source

- ✓ EDR Digital Archive

# EDGEWATER DR 2020

_		
5	MARC DUCRET	
	MAUREEN DUCRET	
	NICOLE DUCRET	
	REMARCABLE PC	
6	DAVID POGEMILLER	
_	STEPHANIE POGEMILLER	
7	JOANNE BITTENBENDER	
	MARGOT BITTENBENDER	
	RICHARD BITTENBENDER	
9	NANCY BOKSENBAUM	
	NANCY MELFA	
	STEVEN BOKSENBAUM	
10	ANDREAS MESSIS	
	JEAN SICLARE	
	LISA MESSIS	
11	ELEANOR GARNETT	
	KENNETH GARNETT	
40	MELANIE GARNETT	
12	CHAD PARSONS	
40	CHRISTINE PARSONS	
13	JEAN CUNNION	
4.4	MICHAEL CUNNION	
14	ALEXANDER ERCKLENTZ ALEXANDRA MACDONALD	
	CHRISTINA BAKER	
	CHRISTINA BAKER CHRISTINA ERCKLENTZ	
	DAVID HOFFMAN	
	TIMOTHY BAKER	
15	STEVEN GLAUBERMAN	
16	DANIEL DIPAOLO	
17	ROBERT RUSSO	
17	SARAH RUSSO	
18	CASSIDY NIBLO	
10	GLENN NIBLO	
	LAURETTE NIBLO	
	NICOLE NIBLO	
	SEBASTIAN RUSSO	
19	RANDOLPH RINGER	
21	LAURA KEMP	
	PETER KEMP	
23	JEFFREY NORTON	
	STEPHANIE NORTON	
24	EDWARD CARROLL	
	GEORGE STUCKEY	
	LAUREN CARROLL	
	LAUREN STUCKEY	
25	BARRY WENTWORTH	
	MARGARET WENTWORTH	
	RICHARD FRITZ	
30	CASEY FULTON	

# EDGEWATER DR 2020 (Cont'd)

30	KATHERINE FULTON
00	RICHARD FULTON
32	JOHN MAGOVERN
33	IGOR ZELENBERG
0.4	WHITNEY WILSON
34	COURTNEY DAY
	PETER DAY
	RICHARD DAY
25	TYLER DAY
35	BRIAN CULLEN
27	KARA IBRAHIM
37	ALEXANDER NANAI
	AMIRA MANTOURA AMIRA NANAI
39	MATTHEW WOOLF
39 40	ANTHONY GIOVATI
40	MAIVE GIOVATI
	MARIA SHRADY
	NORA GIOVATI
	RANSEL POTTER
	SAMANTHA GIOVATI
	WHITNEY POTTER
45	ANNE LINSKEY
.0	JANET LINSKEY
	PATRICK LINSKEY
47	JEFFREY PUCKETT
	ROMINA PUCKETT
49	AGNES LIGHTHILL
	BARBARA ASHE
51	BRYONY BROCK
	FREDERICK BROCK
	HARRIET BROCK
	MICHAEL BROCK
	SHAN BROCK
53	DAVID TASHIJAN
	TIMOTHY GILSON
55	ALAN ROOT
	CATHERINE CONNAL
	HARRISON ROOT
	KATELIND ROOT
	LAURA HIMELSTEIN
	LILLY ROOT
65	BECKY BIRDWELL
	CHRISTOPHER LYTLE

Target Street Cross Street Source

- ✓ EDR Digital Archive

		S END CT	2020	
5	BALERIE KEENEY VALERIE MAZE WAYNE KEENEY			
9	LILI LUO			
11	AMANDA BLIEBERG JON BLIEBERG MICHELLE BLIEBERG			
15	JOANNA PASTORE MICHAEL PASTORE ROBIN DUCHARME			
19	DARRELL GARBE JENNIFER AMBROSE KATA JANJIC	CCHIA		
23	DANIEL GOGGIN JENNIFER GOGGIN ROBERT GOGGIN			
25	SHEILA GOGGIN CHRISTOPHER JONE SHORELINE VIDEO LI			
30	BENJAMIN QUICK	-0		

Target Street Cross Street Source

- EDR Digital Archive

# SOUND BEACH AVE 2020

400	FIDAT GUUDOU PDEGGUOGI
108	FIRST CHURCH PRESCHOOL
	FIRST CONGREGATIONAL CHURCH
127	BRIAN SCHNELLE
	MEGHAN SCHNELLE
129	GIBSON GIB
	LISA GIBSON
	ROBERT GIBSON
131	ALLEN LOVEJOY
	EDWARD KELLEY
	ELIZABETH LOVEJOY
	LORAIN LOVEJOY
132	ELIZABETH CAHILLY
	JASON CAHILLY
	LIGADO SOCIETY INC
133	GARETH JENKINS
	ROBERT MILLER
	TOMOKO JENKINS
	WANDA MILLER
137	JAMES SANTALUCIA
	KERRI PARISI
	VICTOR PARISI
141	ASHLEY MARTIN
	MARIA MANOS
	STEVEN MANOS
142	RAMSEY SABA
143	GRONSKI KIMBERLY A PT
	I P CT LLC
	IVYREHAB GREENWICH LLC
	MANAFORT BROTHERS
	MCROBERTS GRIF JAMIE PT
	VOGEL ALYSSA M DPT
144	ACQUANETTA GARBARINO
	ISIDORO GARBARINO
	JAMES GARBARINO
	MONICA GARBARINO
	PAULA COLLINS
146	ALL-SPORTS APPAREL
	ATM
	BRIGHTON CLEANERS
	THALHEIM PETER A ATY
	THOMAS F BRAUN & ASSOC
	VIDEO TRAX INC
148	OG SOCIAL CLUB
151	GRO PRO LANDSCAPE CO
	OLD GREENWICH TENNIS ACADEMY
177	CULLINANE INC
	ENROLLMYGROUP
	GREENWICH DIVA STORE
	KARLAN MARY E
	LONGROAD ASSET MANAGEMENT

Target Street Cross Street Source

→ EDR Digital Archive

	,
177	OC TANNER CO
	POE FRANK OD
	SOUND BEACH OPTIKS
178	DELI & PIZZA
	OLD GREENWICH DELI
180	CHILLY BEAR
	CHILLYBEAR OF GREENWICH
182	AL PRIMO NEWS SVC
	OLD GREENWICH DENTAL ASSOC
	PANACHE
	TERABYTE TECH SOLUTIONS
184	DUNKIN'
185	AFFORDABLE SAMPLES INC
	BEAUX HOLDING LLC
	DARLENE'S HEAVENLY DESIRES
	GARDEN CATERING
	SMITH M E & ASSOC
187	ABIGAIL FOX DESIGNS
189	RICHARD PALMER
	SP PALMER & SON INC
	VOIT CO
	WILLIAM RAVEIS REAL ESTATE
190	ATM
	WELLS FARGO BANK
191	RUMMAGE ROOM
193	SAMUEL TELERICO
	WENDY PUTNAM
	WILLIAM SEROWIK
195	O G F W HOLDINGS LLC
	OLD GREENWICH FINE WINES
	SANTORO FAMILY ASSOC LLC
197	OLD GREENWICH BAGEL INC
	ROBERT GUERRIERI
	ROCKIN PRODUCTS LLC
	ROCKIN' APPALACHIAN MOM PRJCT
	UPPER CRUST BAGEL CO CATERING
199	APPLAUSI OSTERIA
	RUTHERFORD ASSOCIATES PC
	SOUND BEACH DATA CORP
	WHITE CONTRACTORS
200	BHHS NEW ENGLAND PROPERTIES
202	IMAGES
	MARCOS TORNO
204	INDULGE SALON & BEAUTY BAR LLC
0.5-	ISABEL BERNARDO
205	JOHN MACKEY'S SVC
	MACKEY'S MOBIL SVC STATION
000	MOBIL DANK OF AMERICA
206	BANK OF AMERICA
	BANK OF AMERICA MORTGAGE

<u>Target Street</u> <u>Cross Street</u>

<u>Source</u> EDR Digital Archive

		• •	
207	GREENWICH TOWN OFFICE		
207	SOUND BEACH VOLUNTEER FIRE		
210	DEARFIELD LLC		
	HOFFMAN ENGINEERING CONSLNT		
	LEROY & WEST LLC		
	NATURAL BALANCE REFLEX		
	NEW ENGLAND NAVIGATION INC		
	SOMETHING SPECIAL		
212	YORK & CO DECORATING CONTRS		
212	SWEET PEA'S BAKING CO LLC		
214	ORIENTAL GOURMET		
220 222	BEACH HOUSE CAFE ALISBERG PARKER ARCHITECT LLC		
225	CVS/PHARMACY		
223	UPS ACCESS POINT LOCATION		
228	CURRY'S SHADE SHOP		
230	SAM'S WINE & LIQUOR		
232	ALEXIS AVELLANET DESIGN		
234	CATHY RIGUTTO		
	DEBBIE YUEN		
235	ROSIE'S FROZEN YOGURT		
	YOFORIA YOFORIA		
236	FRED LLC		
237	DONNA WADMAN		
	SNIP DOGGY DOG		
239	SOUND BEACH SPORTSWEAR		
240	ALLISON SAGES		
242	ACTION ART SCHOOL OLD GREENWICH KARATE		
244	VILLAGE EWE		
245	GREENBERG CAROLE N		
248	ANNA BANANA		
254	BENNETT JEWLERS INC		
256	J & S CLEANERS CORP		
257	AISHA NINS		
	BRYCE ROHRER		
	DOROTHY NINS		
	JANE STEVENSON-CAMPBELL		
	MATEUSZ ROZBICKI		
	SARAH KRIMMEL		
050	SURGICAL RECOVERY SOLUTIONS		
259	HAIR CUT PLACE		
260	ATM CHASE		
	CHASE BANK		
	FALCO MATT PLUMBING & HEATING		
261	DESIGN IN CONCREATE		
	GREENWICH ORIGINALS LLC		
263	GRAND MASTER IK JO KANG		
264	BACK 40 MERCANTILE		

Target Street Cross Street Source

→ EDR Digital Archive

	000110 027(0117(12	 (Goine a)
004	DONINA MOOLIININ	
264	DONNA MCGUINN	
	ED MCGUINN	
	HOUSEWARMINGS	
	MEGHAN MCGUINN	
	MICHAEL MC GUINN	
268	FEINSOD HARDWARE CO INC	
269	VINCENT FERRARO	
271	JEAN ZEUG	
272	CHARME & CHEVEUX	
278	COLDWELL BANKER RESIDENTIAL	
	DIANA WHYTE	
279	ALIREZA NAMJOO FAMILY DNTSTRY	
	ARSCOTT JENNIFER J DDS	
	HIGGINS GROUP REAL ESTATE	
	ROOFERS MART OF WISCONSIN	
280	JOHN WECKERLING	
	OLD GREENWICH TAILORS-CLEANERS	
	PETER BERRISFORD	
	SUSAN PADERNAL	
282	LAURENCE WOLFE	
202	MARK WEITNER	
	MONICA MALTBY	
	PATRICIA MUNCY	
284	ERNEST WHITTLE	
204	JENNIFER SAUNDERS	
	REBECCA BELCHER	
	SEBASTIAN BURZACCHI	
	VELKYS WHITTLE	
	WHITTLE ERNEST J DDS	
285	GREENWICH PRESCHOOL	
200		
200	OLD GREENWICH SCHOOL	
286	WILLIAM PAFFIDO	
292	AMY GARDNER	
000	ELLEN ATKINSON	
293	ALBERTSON MEMORIAL CHURCH	
	STEPHEN NEVILLE	
295	INA BALL	
	MA CHANG	
296	EDWARD ABDELNOUR	
	KELLY SWAN	
	LAUREL ABDELNOUR	
	MARIAN ABDELNOUR	
298	JULIE ZIEME	
	ROBIN ZIEME	
300	CONNOR BOWMAN	
	ELEANOR BOWMAN	
	ELLIE BOWMAN	
	LARRY BOWMAN	
302	CARLA HABIB	
	RAMZI HABIB	

Target Street Cross Street Source

- EDR Digital Archive

	(6 6 1.1 )
304	DEBORAH STICKNEY
	DEIRDRE STEIN
	JASON STICKNEY
	ROBERT CALDWELL
	ROBERT STICKNEY
305	BARRY WENTWORTH
	MARGARET WENTWORTH
306	DONNA DAVIS
	KEVIN DAVIS
	MARK DAVIS
310	KEVIN NICHOLS
	LEAH NICHOLS
311	MARIA STEVENS
	STEVEN AST
312	JESSICA CLIFFORD
	RYAN CLIFFORD
313	KEVIN ERTEL
314	JOHN BAUER
	STEPHEN BAUER
315	ANNE MCBAIN
	KATHRYN MCBAIN
	NORBERT DELVILLE
316	ELIZABETH DEVLIN
	KATHERINE DEVLIN
	MARGARET DEVLIN
	THOMAS DEVLIN
317	NEIL LUCEY
	VIRGINIA LUCEY
318	BELINDA BENINCASA
	MORGAN BENINCASA
	RICHARD BENINCASA
	RYAN BENINCASA
319	LOGAN HORGAN
	MARK HORGAN
	MICHAEL HORGAN
	MICHELLE HORGAN
	SHEILA ROBBEN
320	ALEXIS REID
	JOOI CHOI
	WILLIAM REID
321	BETSY BERNSTEIN
	DAVID BERNSTEIN
	MICHAEL BERNSTEIN
322	BARBARA THOMAS
	GARY THOMAS
	IAN THOMAS
	JOAN FREDA
	JULIEN ADVANEY
	PATRICIA ADVANEY
	SUSHIL ADVANEY

Target Street Cross Street Source

→ EDR Digital Archive

	· ,
	MARK HOLDOWORTH
326	MARK HOLDSWORTH
200	SUSAN HOLDSWORTH
328	MARK IANTOSCA MARGARET KITTINGER
329	RICK PARISI
330	BRYN CRAVEN
330	SCOTT CRAVEN
333	ELENA ROWLEY
333	JAMES ROWLEY
336	GEORGE HANSEL
330	GREGORY HANSEL
	JAMES HANSEL
	PAUL HANSEL
	STACEY HANSEL
337	DANIEL BYRNE
337	KRISTINA BYRNE
	MEGAN BYRNE
	MICHAEL BYRNE
	THOMAS BYRNE
338	WILLAIM BUTZ
341	BRITT OLSEN-ECKER
341	RUTH SHERMAN
	RUTH SHERMAN ASSOC LLC
343	ELLEN BRAUN
0-10	GEORGE BRAUN
344	DEEPAK SRINIVASAN
011	JULIE PRUNIER
346	ALEXANDER HOLT
0.10	GEORG ALEXANDER
	GEORGE HOLT
	GWENDOLYN HOLT
347	CAROLINE SHEN
	RUSSELL LEE
	TOM WARD
348	JEAN RUBIN
	STEVEN RUBIN
	ZACHARY SHABEN
350	ELKIN MARIN
	GUILLERMO MARIN
	JORGE MARIN
	ST SAVIOUR'S NURSERY SCHOOL
	ST SAVIOUR'S SCHOOL OF DANCE
	ST SAVIOURS EPISCOPAL CHURCH
351	CAROL MARINELLI
	JOSEPH MARINELLI
353	JOSE INFANTE
	LINDSAY KIERNAN
	MARIA IRARRAZABAL
	WILLIAM KELLY
355	CORNELIS VANMEEL

Target Street Cross Street Source

→ EDR Digital Archive

355	KEES VANMEEL
	MADISON VAN MEEL
	MCKENZIE VAN MEEL
	VIRGINIA REED
357	ERIC LEE
	GRIFFIN LEE
366	MAUREEN BONANNO
	MIA BONANNO
	NEIL BONANNO
	NICK BONANNO
370	ALICIA COLLIER
	DAVID COLLIER
374	DOUBLE ANGEL PRODUCTIONS
	ELIZABETH GABRIEL
	MICHAEL GABRIEL
376	SARAH MILLER
	SEAN MILLER

### **W END AVE 2020**

3 CHAPAR GEORGE N PHD **DIXON BROS INC** E PAND MEDIA INTRIX CORP LLC KANE PATRICIA PC LEONARD I LEVEN MD PLLC **MOMAGENDA NEWSLETTER ACCESS** NOBLE INTERNATIONAL FOODS RIA CAPITAL SOLUTIONS LLC SARGEANT MARY E SOUND SOLAR SYSTEMS LLC 5 **ANDY BARR BENJAMIN BLAKE ELIZABETH EVOY ERIC BLAKE** JAMES BLAKE PATRICK BLAKE PRISCILLA BLAKE 8 BERNSTEIN THERESE A RN GREENWICH PEDIATRIC ASSOC GREENWICH PEDIATRIC ASSOC LLC MILLMAN JENNIFER S MD OLD GREENWICH MEDICAL GROUP POGODA DONALD A DMD WECHSLER CINDY R APN 9 ALEXANDRA CACCIARI BARBARA CACCIARI BARBARA HERROTT JACQUES CACCIARI PETER CACCIARI **TANFIELD MILLER** 10 ADAM LEVINE KERRI LEVINE 11 **CAROLYN GAMANOS** MICHAEL GAMANOS MICHELE BEUDERT MICHELE RICHARD 12 **BORJA RAFAEL DEBRA EVANS RAFAEL SAMPERIO** S RAFAEL BORJA TANYA CECCARELLI **BENJAMIN COLOMBO** 14 CARROLL CRYER MARY COLOMBO MICHAEL STERN RICHARD COLOMBO WILLIAM COLOMBO 15 CERULEAN COMMUNICATIONS LLC

Target Street Cross Street Source

- ✓ EDR Digital Archive

W END AVE 2020 (Cont'd)

15	LOUISE STIX
	MEAGAN BEALER
16	RYAN WILLIAMS
	SARAH WILLIAMS
17	DANA ARNOLD
	GEORGE ARNOLD
	ROBERT ARNOLD
	SEAN ARNOLD
18	CHIARA CARTER
.0	FRANCES KENYON
	GORDON KENYAN
	THIMMAPPAY HASANADKA
19	CRAIG ROBINSON
19	DEBRA ROBINSON
	KELLY ROBINSON
00	
20	CAROLINE COEN
	DAVID GLASS
	ERIN WALSH
	HUGH MURDOCH
	LANGDON COEN
0.4	LEONA MURDOCH
21	EUGENE TSUJI
00	HYUN CHO
22	ANNA FELGER
	EMILY FELGER
	GEOFFREY FELGER
	SUSAN FELGER
23	JULIE HADLEY
	ROBERT HADLEY
24	ANN WARFORD
	IAN WARFORD
	NATASHA KLOSTER
	RYAN KLOSTER
28	CRAIG WARWICK
	JENNIFER WARWICK
	RONALD HINER
	RYAN WELCH
30	ANDREY CUELLAR
	BETH CUELLAR
	JANAE CUELLAR
	MANUEL CUELLAR
	THAMES LIVERY
38	ELYON PROFESSIONAL COUNSELING
	JORDAN NORFLEET
	KAREN NORFLEET
	LIVING HOPE COMMUNITY CHURCH

Target Street Cross Street Source
- Cole Information

# **EDGEWATER DR 2017**

5	DUCRET, MM
6	POGEMILLER, STEPHANIE P
7	BITTENBENDER, RICHARD C
9	BOKSENBAUM, STEVEN I
10	MESSIS, ANDEAS S
11	GARNETT, KENNETH A
12	PARSONS, CHAD
13	CUNNION, MICHAEL C
14	BAKER, TIMOTHY M
15	BRODMAN, RICHARD F
16	SHAPIRO, EDWARD S
17	BUGGY, GLENN M
18	NIBLO, LAURETTE M
19	KENNEDY, JOHN P
21	KEMP, PETER W
23	NORTON, JEFF S
27	MARSHALL, DAVID D
30	FULTON, RICHARD A
32	MURPHY, ERIN M
33	KRUSS, KEN
34	DAY, RICHARD B
37	NANAI, ALEXANDER J
39	FISCHETTI, JACK
40	GIOVATI, RICHARD
45	LINSKEY, PATRICK F
47	PUCKETT, JEFFREY L
49	ASHE, BARBARA J
51	BROCK, MICHAEL J
53	CONNAL, CHRISTINE A

SIGAL, LAURA L BOYLAN, REBECCA B

55

65

<u>Target Street</u> <u>Cross Street</u> <u>Source</u>

✓ - Cole Information

# SOUND BEACH AVE 2017

07	MARZINI O JAMEOU
27	MARZULLO, JAMES H
29	SCANDIFFIO, SARAH A
30	KARSON, DAVID
31	GUZINSKI, ALEXANDER A
32	BALDAUF, LASSE
33	FAHEY, MICHAEL T
35	VILLEMURE, ALAIN
36	LIANG, JIONGDA
37	RAFFERTY, MARY J
38	SCHOLTES, PAUL
41	LOEWE, WAYNE M
43	CLAPS, FRANK X
45	SETTEMBRE, SABATIELLO
47	HOBBS, PAMELA H
48	ACHY-BROU, ARISTIDE C
49	WESTFALL, LAURA R
50	SMITH, AUDREY M
51	OGORMAN, FRANK G
53	AIDONE, CHRISTOPHER H
54	SUMMERS, COLBY
55	MORELLI, ROBERT A
56	HENRY, ROBERT A
57	CATALANO, RICHARD A
58	BLACKMAR, CAROLYN B
60	CLAPP, BRIAN J
67	RISSOLA, VIRGINIA
68	DOUGLAS E LEDERMAN ATTY
	LEDERMAN, DOUGLAS E
72	WASHKOWITZ, COURTENAY
90	TOWN OF GREENWICH
106	BOUDREAU, MICHAEL C
	COLLINS, KATHERINE M
	COLLINS, PAT M
	COLLINS, PAUL
108	FIRST CHURCH PRESCHOOL
	FIRST CONGREGATIONAL CHURCH
127	BAHR, CHRISTOPHER G
	JONES STREET INVESTMENT PARTNE
129	GIBSON, GIB C
131	LOVEJOY, LORAIN K
132	CAHILLY, ELIZABETH A
133	JENKINS, GARETH J
137	PARISI, VICTOR S
141	CHERIAN, ALEYANNA C
142	SAUNDERS, DONALD M
143	ANDREW SAMA MD
	HOSPITAL FOR SPECIAL SURGERY
	IVY REHAB GREENWICH
	MANAFORT BROTHERS
	MANZO, BARBARA
	······································

<u>Source</u>

Cole Information

SOUND BEACH AVE 2017 (Cont'd)

**NEW ENGLAND RETINA ASSOCIATES** 143 146 AFRICAN PORTFOLIO ALL SPORTS APPAREL **BRIGHTON CLEANERS** LONGFORDS OWNMADE ICE CREAM PETER A THALHEIM ATTORNEY AT LAW 148 MACKENZIES GRILL ROOM 151 GRO PRO LANDSCAPE CO OLD GREENWICH TENNIS ACADEMY INC **CANINE CORNER** 177 **EBT REALTY GREENWICH DIVA STORE** MARCIA JEAN FABRIC SOUND BEACH OPTIKS SOUND BEACH SERVICES 178 ATTENTIVE SOUTH BEACH AVE LOCKSMITH **DELI & PIZZA** 182 AL PRIMO NEWS SERVICE AL PRIMO NEWSERVICE INC DFM INSURANCE OLD GREENWICH DENTAL ASSOCIATES PANACHE PETTENGIL AGENCY 184 **DUNKIN DONUTS** AFFORDABLE SAMPLES INC 185 DARLENES HEAVENLY DESIRES CHOCOLATE **GARDEN CATERING** ABIGAIL FOX DESIGNS 187 THE LOCAL VAULT 188 **CATHERINE JEWELERS** CLEANING BY FREDRICKS **OLD GREENWICH ORTHODONTICS** ROBERT V KINOIAN DMD 189 SP PALMER & SON INC 190 **WELLS FARGO BANK** 193 KUEHNEL, ANN A 195 **OLD GREENWICH FINE WINES** 197 OLD GREENWICH BAGEL INC **ROCKIN PRODUCTS LLC** UPPER CRUST BAGEL COMPANY CATERING 199 APPLAUSI OSTERIA TOSCANA RUTHERFORD ASSOCIATES PC WHITE CONTRACTORS 200 BERKSHIRE HATHAWAY HOMESERVICES NEW 202 **IMAGES** 204 VISIBLE CHANGES SALON 205 JOHN MACKEYS SERVICE 206 **BANK OF AMERICA** BANK OF AMERICA FINANCIAL CENTER 207 TOWN OF GREENWICH

<u>Source</u>

Cole Information

# SOUND BEACH AVE 2017 (Cont'd)

210	HENDRIK VAN RIJSSEN
	HOFFMAN ENGIEERING CONSULTANT LLC
	NATURAL BALANCE REFLEX
	NEW ENGLAND NAVIGATION INC
	NYBERG DENTAL LABORATORY
	SOMETHING SPECIAL
	SUSAN ALISBERG AIA
	YORK & COMPANY DECORATING CONTRACTOR
212	FRED
	SWEET PEAS BAKING CO LLC
	SWEET PEAS BAKING COMPANY
214	ORIENTAL GOURMET
216	RE NAPOLI
220	ALISBERG PARKER ARCHITECT LLC
225	BEACH HOUSE CAFE
225 228	CVS PHARMACY CM ALMY & SON INC
230	SAMS WINE & LIQUOR
232	OLD GREENWICH FLOWER SHOP
234	CALDERARO, JOIA L
235	HOUSEWARMINGS
200	ROSIES FROZEN YOGURT
	YOFORIA
237	BRODY, ERIC A
	SMITH, DOUGLAS A
	SNIP DOGGY DOG
	STEPTON, TAMARA A
238	VILLAGE BARBERS
239	SOUND BEACH SPORTSWEAR
240	URSO, M
242	ACTION ARTS PHOTOGRAPHY
	K M MATOL
	OLD GREENWICH KARATE
	RICK ZIMMERMAN PHOTOGRAPHER
244	THE VILLAGE EWE
245	CAROLE N GREENBERG LMFT
	FIRESTONE COMPLETE AUTO CARE
246	SCODITTI, DAMIEN R
0.40	WINTERS, PHILIP W
248	ANNA BANANA
250	PASTICHE LTD
252	STRAUS, JESSE
254	BENNETT JEWELERS INC
255	CVS PHARMACY
256 258	J & S CLEANERS CORPORATION HEARN, BARBARA D
258 259	HAIRCUT PLACE
203	PAPER STICH
260	FALCO MATT PLUMBING & HEATING
261	DESIGN IN CONCREATE
_0.	DEGIGITING CONTONE/TIE

Street Source

Cole Information

SOUND BEACH AVE 2017 (Cont'd)

263 KANG TAE KWON DO & HAPKIDO 264 **HOUSEWARMINGS INC** THE BACK 40 MERCANTILE 268 FEINSOD VALUE HARDWARE TRUE VALUE VILLAGE WALLPAPER & DECORATING STUDI 269 NIJLAND, WILLEM C 271 CAPLAN, DAVID RUPPERT, SUSANNE L ZEUG, RICHARD A 272 **VILLA EAST** 276 CAROLE N GREENBERG LMFT 278 **COLDWELL BANKER DUBBY RL BOGDAN EST** JACQUELINE RL CHAMANDY EST 279 ALIREZA NAMJOO DDS HIGGINS GROUP REALESTATE NAMJOO ALIREZA ROBERT G DINMORE DMD 280 **OLD GREENWICH TAILORS & CLEANING** 282 WEITNER, PATRICIA A 285 OLD GREENWICH SCHOOL CHILD CARE 286 PAFFIDO, WILLIAM J 292 BARKER, ROBERT F GARDNER, ROBERT L 293 ALBERTSON MEMORIAL CHURCH THE SACRED SPIRIT 295 STOWELL, EVELYN G 296 ABDELNOUR, EDWARD D ARMENTANO MICHAEL ND 298 ZIEME, MARTIN T 300 BOWMAN, LARRY A 304 STICKNEY, ROBERT W 305 WENTWORTH, BARRY D 306 DAVIS, MARK F 310 NICHOLS, KEVIN F 312 CLIFFORD, RYAN M 313 LUDERS, JACK E MCBAIN, ANNIE 315 DELVIN, THOMAS 316 317 LUCEY, NEIL F 318 BENINCASA, RICHARD M 319 ROBBEN, PATRICK F 321 FEATHERSTON, WILLIAM A 322 ADVANEY, SUSHIL 326 ROBINS, ANTHONY P 328 BARTH, PATRICK V 329 KITTINGER, MARGARET 330 CHADWICK, SEAN A 333 ROWLEY, JAMES R

# SOUND BEACH AVE 2017 (Cont'd)

000	HANGEL JAMES S
336	HANSEL, JAMES C
337	BYRNE, THOMAS J EAGLE BAY COMPUTER SERVICES
338	BUTZ, WILLIAM F
341	OLSEN-ECKER, BRITT H
341	SHERMAN RUTH ASSOCIATES LLC
343	BRAUN, GEORGE E
344	SRINIVASAN, DEEPAK
347	CRAKES, MATTHEW W
349	HUDSON, JESSE H
350	ST SAVIOURS EPISCOPAL CHURCH
000	ST SAVIOURS NURSERY SCHOOL
	ST SAVIOURS SCHOOL OF DANCE
351	MARINELLI, JOSEPH A
353	CRISTOFFANINI, JORGE A
	CRISTOFFANINI, JORGE E
	KELLY, WILLIAM
	KIERNAN, LINDSAY
355	CORNELIS, H A
357	LEE, GRIFFIN
370	COLLIER, DAVID H
374	GABRIEL, MICHAEL
376	MILLER, SEAN J
380	DOWLING JOSEPH M CPA
	DOWLING, JOSEPH M
382	DIXON, JOHN M
390	JACKMAUH, PHILIP V
392	FENAROLI, MARK S
393	HEYWORTH, JAMES R
394	DEARING, STEVEN L
396	TAPSALL, CATHERINE
398	GOLDMAN, ALAN S
400	DIPPY, GEORGE B
402	ATHAN, KIMBERLY H
	ATHAN, THOMAS P
	HAINES, MARK J
400	PERRIELLO, LAURIE
403	SAAD, RAMY A STAMOS, NATHAN D
404 407	SMITH, STEPHEN D
408	SIMPSON, JOHN R
410	DARNOW, JAMIE A
411	CARLSON, DOUGLAS N
413	STRATEMAN, CHARLES M
414	KUTAI, ALON D
•	,

#### **W END AVE 2017**

3	A P SAVIGNO LLC
	DIXON BROTHERS INC
	E PAND MEDIA
	GEORGE N CHAPAR PHD
	INTNX CORPORATION LLC
	LEN LEVEN MD
	MOM AGENDA
	OLD GREEN CONSULTANTS
	OLD GREENWICH CONSULTANTS
	SOUND SOLAR SYSTEMS LLC
5	BLAKE, JAMES E
7	WHITE, SEAN M
8	ALISON M CASS MD
	AMY KAPPELMAN MD
	ARNOLD B KORVAL MD
	BURTON R RUBIN MD
	ELIZABETH Z KROWITZ MD
	FREDRICK E SIEFERT MD
	GREENWICH PEDIATRIC ASSOCIATES
	JAYNE F PINCUS MD
	NATASHA KHOSLA MD
	POGODA DONALD A
	POGODA, DONALD A
	STEPHEN H LEWIS MD
	STEVEN HERZIG MD
9	CACCIARI, PETER J
10	LEVINE, ADAM M
11	BEUDERT, MICHELE B
12	RAFAEL, BORJA S
14	COLOMBO, RICHARD A
	CULLINANE INC
15	STIX, LOUISE A
16	WILLIAMS, RYAN M
17	ARNOLD, GEORGE W
18	CARTER, ROBERT W
	KENYON, GORDON W
	KENYON, KELLY
	NANDA, RAKESH A
19	ROBINSON, CRAIG G
20	JONES, YVONNE M
	MURDOCH, HUGH W
	MURDOCH, VALORIA
21	TSUJI, EUGENE
22	FELGER, GEOFFREY H
23	HADLEY, ROBERT W
24	WARFORD, IAN J
2 <del>4</del> 26	CRAWFORD, PETER
26 28	WARWICK, CRAIG D
30	OCONNOR, MICHAEL A
	THAMES LIVERY

W END AVE 2017 (Cont'd)

38	PRESBYTERIAN CHURCH YOUNG LIFE	

### EDGEWATER DR 2014

5	DUCRET, MM
6	OCCUPANT UNKNOWN,
7	BITTENBENDER, RICHARD C
9	BOKSENBAUM, STEVEN I
10	MESSIS, LISA C
11	GARNETT, KENNETH A
12	PARSONS, CHAD
13	CUNNION, MICHAEL C
14	BAKER, TIMOTHY M
15	BRODMAN, RICHARD F
16	OCCUPANT UNKNOWN,
17	BUGGY, GLENN M
18	BOUKLAS, ANDREA D
19	OCCUPANT UNKNOWN,
21	KEMP, PETER W
24	OCCUPANT UNKNOWN,
25	MARSHALL, DAVID D
27	OCCUPANT UNKNOWN,
30	FULTON, RICHARD A
32	MURPHY, JOHN
33	COFFEE, HEIKE
	ROBINSON, VICTORIA
	WHITTLE, SAM
34	OCCUPANT UNKNOWN,
37	NANAI, ALEXANDER J
39	OCCUPANT UNKNOWN,
45	OCCUPANT UNKNOWN,
47	PUCKETT, JEFFREY L
49	LIGHTHILL, AGNES M
51	BROCK, MICHAEL J
55	HIMELSTEIN, MICHAEL E
65	LYTLE CHRISTOPHER

#### **S END CT 2014**

	S END CT 2	014
5 FA 9 PE 10 W 11 BL 15 PA 19 EL 23 TU 25 JC	IIXON, JANE AY, KEVIN J PETERS, SUSAN E VILSON, JULIA S BLIEBERG, JON E PASTORE, MICHAEL N BLLIOTT-MAXWEL, BARBARA L FUCK, FRED W ONES, DAVID W OCCUPANT UNKNOWN,	U14

<u>Source</u>

Cole Information

### SOUND BEACH AVE 2014

27	MARZULLO, JAMES H
29	OCCUPANT UNKNOWN,
30	MARCHETTI, JOHN W
31	GARCIA, JULIANA
32	BALDAUF, LASSE
33	OCCUPANT UNKNOWN,
35	MADIGAN, RICHARD E
36	
	OCCUPANT UNKNOWN,
37	RAFFERTY, MARY J
38	SCHOLTES, PAUL
41	LOEWE, WAYNE M
43	CLAPS, FRANK X
44	DELUCA, MARY A
45	ZHOU, XINFENG
47	HOBBS, PAMELA H
48	BEGOLE, ERIC
49	PASCALE, JOHN C
50	SMITH, GREGORY R
51	OGORMAN, FRANK G
52	POHL, HENRY H
53	CRISTOFFANINI, JORGE A
54	BERNARD, CHRISTEEN C
55	MORELLI, ROBERT A
56	HENRY, ROBERT A
57	CATALANO, RICHARD A
58	OCCUPANT UNKNOWN,
60	JOHNSON, KEITH A
61	LIFRED, KC
62	WEISS, CHARLES
63	YU, GANG
64	ROBERTS, STUART
67	MOUGHTY, JOHN J
68	LEDERMAN DOUGLAS E ATTY
	LEDERMAN, DOUGLAS E
72	PALMER, GERALDINE S
86	GUPTA, RITA
90	PERROT MEMORIAL LIBRARY
	PERROT MEMORIAL LIBRARY REFERENCE OF
	TOWN OF GREENWICH
106	OCCUPANT UNKNOWN,
100	WACHSMAN, ANN Y
108	FIRST CHURCH PRESCHOOL
100	FIRST CONGREGATIONAL CHURCH
107	
127	OCCUPANT UNKNOWN,
129	GIBSON, GIB
131	LOVEJOY, LORAIN K
132	CAHILLY, JASON G
133	JENKINS, GARETH
137	PARISI, VICTOR S
141	CHERIAN, ALEYANNA C

#### SOUND BEACH AVE 2014 (Cont'd)

	SOUND BEACH AVE	2014	(Cont a)	
141	MANOS, STEVEN M			
143	HOSPITAL FOR SPECIAL SURGERY THE			
	IVY REHAB GREENWICH			
	MANZO, BARBARA			
	MOLEY PETER J			
	NEW ENGLAND RETINA ASSOCIATES			
	SAMA ANDREW MD			
144	GARBARINO, JA			
146	AFRICAN PORTFOLIO			
	ALL SPORTS APPAREL			
	BRIGHTON CLEANERS			
	LONGFORDS OWNMADE ICE CREAM			
	PEOPLES UNITED BANK			
	THALHEIM PETER A ATTORNEY AT LAW			
148	MACKENZIES GRILL ROOM			
151	GRO PRO LANDSCAPE CO			
	OLD GREENWICH TENNIS ACADEMY INC			
177	CANINE CORNER THE			
	CULLINANA INC			
	EBT REALTY			
	MARCIA JEAN FABRIC			
	SAUNDERS DONALD MORGAN			
	SAUNDERS, DONALD M			
	SOUND BEACH OPTIKS			
	SOUND BEACH SERVICES			
178	DELI & PIZZA			
	OLD GREENWICH DELI			
	SOUND BEACH PIZZA & GRILL			
182	AL PRIMO NEWS SERVICE			
	AL PRIMO NEWSERVICE INC			
	DFM INSURANCE			
	OLD GREENWICH DENTAL ASSOCIATES			
	PANACHE			
	PETTENGIL AGENCY INS			
183	BOLES A M RL EST & INS			
185	AFFORDABLE SAMPLES INC			
	DARLENES HEAVENLY DESIRES CHOCOLATE			
	GARDEN CATERING			
187	ABIGAIL FOX DESIGNS			
	FOX, ABIGAIL			
	SCHACHNER GERALD			
188	CLEANING BY FREDRICKS			
	KINOIAN ROBERT V DMD			
	OLD GREENWICH ORTHODONTICS			
189	QUALITY STAFFING HOME CARE			
	SP PALMER & SON INC			
400	SP PALMER & SONS			
190	WELLS FARGO			
400	WELLS FARGO BANK			
193	PUTNAM, WENDY E			

<u>Source</u>

Cole Information

# SOUND BEACH AVE 2014 (Cont'd)

400	SEDOWIK WILLIAM
193	SEROWIK, WILLIAM
40-	VANKEUREN, ROB
195	AOC WINES
197	GRASS RXOOTS
	OLD GREENWICH BAGEL INC
	UPPER CRUST BAGEL COMPANY
	UPPER CRUST BAGEL COMPANY CATERING
199	APPLAUSI OSTERIA TOSCANA
	MARVEL ASSOCIATES
	RUTHERFORD ASSOCIATES PC
	RUTHERFORD JOHN R
	WHITE CONTRACTORS
200	BHHS PROPERTIES
202	IMAGES
204	VISIBLE CHANGES
205	JOHN MACKEYS SERVICE
206	BANK OF AMERICA
207	SOUND BEACH FIRE DEPT INC
	TOWN OF GREENWICH
210	ALISBERG SUSAN AIA
	HENDRIK VAN RIJSSEN
	HOFFMAN ENGINEERING CONSULTANT LLC
	NATURAL BALANCE REFLEX
	NEW ENGLAND NAVIGATION INC
	PARKER EDWARD RA
	SOMETHING SPECIAL
	YORK & COMPANY DECORATING CONTRACTOR
212	FRED
	SWEET PEAS BAKING CO LLC
214	ORIENTAL GOURMET
216	RE NAPOLI
220	ALISBERG PARKER ARCHITECT LLC
	BEACH HOUSE CAFE
224	MATOL, M
228	CM ALMY & SON INC
230	SAMS WINE & LIQUOR
232	OLD GREENWICH FLOWER SHOP
234	CALDERARO, JOIA L
	OCCUPANT UNKNOWN,
235	YOFORIA
237	SMITH, DOUGLAS A
238	VILLAGE BARBERS
239	SOUND BEACH SPORTSWEAR
240	OCCUPANT UNKNOWN,
	STIVITTS, PAUL L
242	ACTION ARTS LLC
	OLD GREENWICH KARATE
244	VILLAGE EWE THE
246	OCCUPANT UNKNOWN,
	WINTERS, PHILIP W

Target Street Cross

<u>Cross Street</u> <u>Source</u>

Cole Information

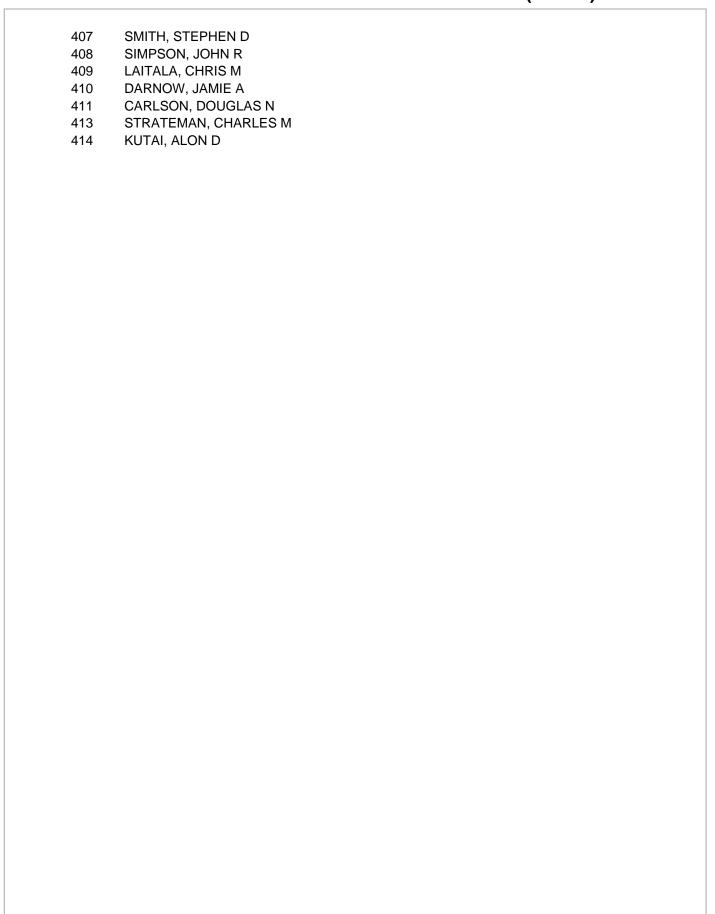
SOUND BEACH AVE 2014 (Cont'd)

248 ANNA BANANA 250 PASTICHE LTD 252 OCCUPANT UNKNOWN, 256 J & S CLEANERS CORPORATION 258 OCCUPANT UNKNOWN, WASHBURN, LAURA 259 PAPER STITCH 260 **CHASE** CHASE BANK **FALCO MATT PLUMBING & HEATING** 261 BENNETT JEWELERS INC 263 KANG TAE KWON DO & HAPKIDO 264 HOUSEWARMINGS INC 268 FEINSOD TRUE VALUE HARDWARE OLD GREENWICH HARDWARE CO VILLAGE WALLPAPER STUDIO WATTS HARDWARE 269 NIJLAND, WILLEM C 271 CAPLAN, DAVID OCCUPANT UNKNOWN, RUPPERT, SUSANNE L 272 VILLA EAST 276 GREENBERG CAROLE N LMFT 278 **BOGDAN DUBBY RL EST** CHAMANDY JACQUELINE RL EST **COLDWELL BANKER** 279 DINMORE ROBERT G DMD HIGGINS GROUP REALESTATE MANTZIKOS THEO DR ORTHDNTST NAMJOO ALIREZA DDS **OLD GREENWICH TAILORS & CLEANING** 280 284 WHITTLE ERNEST J DR DNTST 285 INTERNATIONAL BROTHERHOOD OF TEAMSTE OLD GREENWICH SCHOOL CHILD CARE 286 PAFFIDO, WILLIAM J 293 ALBERTSON MEMORIAL CHURCH 295 YING, KON 296 ARMENTANO, MICHAEL J 298 OCCUPANT UNKNOWN, 300 BOWMAN, LARRY A JHL IMAGING SERVICES OF CT LLC 304 STICKNEY, ROBERT W 305 WENTWORTH, BARRY D 306 DAVIS, MARK F HARRIS, JOHN A 310 311 STEVENS, ROBERT A 313 LUDERS, JACK E 314 OCCUPANT UNKNOWN, 315 MCBAIN, KATHRYN D 316 OCCUPANT UNKNOWN,

# SOUND BEACH AVE 2014 (Cont'd)

	OOOND BLACITAVE	2017	(Oont a)
317	LUCEY, NEIL F		
318	BENINCASA, RICHARD M		
319	ROBBEN, JOHN F		
320	CHOI, JOOI		
321	FEATHERSTON, WILLIAM A		
322	ADVANEY, SUSHIL		
323	OCCUPANT UNKNOWN,		
326	ROBINS, ANTHONY P		
328	BARTH, PATRICK V		
329	KITTINGER, MARGARET		
330	OCCUPANT UNKNOWN,		
333	FLEISHMAN, ERNEST B		
336	HANSEL, JAMES C		
337	BYRNE, THOMAS J		
338	FLOYD, RAYMOND L		
341	SHERMAN RUTH ASSOCIATES LLC		
0.40	SHERMAN, RUTH A		
343	OCCUPANT UNKNOWN,		
344	SRINIVASAN, DEEPAK		
346	HOLT, GEORGE A		
347	CRAKES, MATTHEW W		
349	OCCUPANT UNKNOWN,		
350	ST SAVIOURS EPISCOPAL CHURCH		
	ST SAVIOURS NURSERY SCHOOL		
251	ST SAVIOURS SCHOOL OF DANCE		
351 353	OCCUPANT UNKNOWN,		
333	LAFEVRE, MARGARET L LOHR, FRANKLYN H		
355	VANMEEL, CORNELIS H		
357	LEE, MARIANNE K		
366	OCCUPANT UNKNOWN,		
370	COLLIER, DAVID H		
374	GABRIEL, MICHAEL		
376	OCCUPANT UNKNOWN,		
380	DOWLING, SEAN M		
382	DIXON, JOHN M		
390	JACKMAUH, PHILIP V		
392	FENAROLI, MARK E		
393	ADRIANI, RUDY T		
394	DEARING, STEVEN L		
396	OCCUPANT UNKNOWN,		
	SHAW, SIMON		
398	GOLDMAN, ALAN S		
400	DIPPY, GEORGE B		
402	ATHAN, THOMAS P		
	HAINES, MARK J		
	OCCUPANT UNKNOWN,		
403	SAAD, RAMY A		
404	STAMOS, NATHAN D		
406	BUSSMANN, MARGARET		

SOUND BEACH AVE 2014 (Cont'd)



#### **W END AVE 2014**

3	CHAPAR DOYLE KATHRYN CISW CHAPAR GEORGE N PHD
	COOK CHARLIE
	DIXON BROTHERS INC
	E PAND MEDIA
	INTRIX CORPORATION LLC
	LEVEN LEN MD
	MOM AGENDA
	OLD GREEN CONSULTANTS
	OLD GREENWICH CONSULTANTS
5	BLAKE, JAMES E
7	IMBO, ANTHONY J
8	CASS ALISON M MD
	GREENWICH PEDIATRIC ASSOCIATES
	HERZIG STEVEN MD
	KAPPELMAN AMY MD
	KHOSLA NATASHA MD
	KORVAL ARNOLD B MD
	KROWITZ ELIZABETH Z MD
	LEWIS STEPHEN H MD
	PINCUS JAYNE F MD
	POGODA DONALD A DMD
	POGODA, DONALD A
	RUBIN BURTON R MD
	SIEFERT FREDRICK E MD
9	CACCIARI, PETER J
10	CARTWRIGHT, GUY C
11	BEUDERT, MICHELE B
12	JOLLY, HUBERT P
14	COLOMBO, BEN W
	CULLINANE, ROBERT W
	LANE, RICH T
	MARTIN, W D
	RILEY, ANN P
15	STIX, LOUISE A
16	IVARSON, JAN A
17	ARNOLD, GEORGE W
18	WALSH, ROBERT J
	WHEELER, BENJAMIN F
19	ROBINSON, CRAIG S
20	MURDOCH, HUGH W
21	FIGNAR, EUGENE M
22	FELGER, GEOFFREY H
23	HADLEY, ROBERT W
24	BEERLI, ANDREAS H
26	SWASEY, COURTENAY B
28	WARWICK, CRAIG D
30	THAMES LIVERY
38	IMPERIALE MICHAEL
50	PRESBYTERIAN CHURCH

### **EDGEWATER DR 2010**

5	DUCRET, MARC L
6	COLEGROVE, THELMA J
7	BITTENBENDER, RICHARD C
9	BOKSENBAUM, STEVEN I
10	NEIDHARDT, HARALD H
11	GARNETT, KENNETH A
12	PARSONS, CHRISTOPHER J
13	STRUCK, JOHN S
14	ERCKLENTZ, CHRISTINA T
15	BRODMAN, LOUISE A
	EDGEWATER ARCHITECTS
16	SHAPIRO, ALBERT A
17	STOWELL, ELDON
18	BOUKLAS, ANDREA D
19	PINNACLE CONSTRUCTION CO
	PINNACLE PAINTING SVC
21	KEMP, PETER W
23	BURKE, MARTIN J
24	SPELLANE, JOHN M
25	MARSHALL, DAVID D
30	FULTON, RICHARD A
32	WELLER, THOMAS P
33	KRAUS, KENNETH
	KRAUSE, K
	WHITTLE, SAM
37	MANTOURA, KARIM
39	DIPAOLA, EUGENE F
45	LINSKEY, PATRICK F
47	LOCKWOOD, ELVIN E
49	LIGHTHILL, ÁGNES M
51	BROCK, MICHAEL J
55	CONNAL, CATHERINE
	<i>,</i>

S END CT 2010

		2 END CI	2010	
5 9 10 11 15 19 23 25 30	FAY, KEVIN J SCHUERMANN, BALZ WILSON, JULIA S BLIEBERG, JON E PASTORE, MICHAEL N MAXWELL, TIM TUCK, FRED W JONES, DAVID W NIXON, JOHN D			

### SOUND BEACH AVE 2010

	200KB B2KB117K12
27	MARZULLO, JAMES H
29	HANDLEY, GEORGE A
30	MARCHETTI, JOHN
31	PIERRO, DOMINICK D
32	BALDAUF, LASSE
35	MADIGAN, RICHARD E
36	CONNOLLY, JAMES F
37	RAFFERTY, MARY J
38	SCHOLTES, PAUL J
41	LOEWE, WAYNE M
43	CLAPS, FRANK X
44	OGILVY, M G
45	SETTEMBRE, SABATIELLO
47	HOBBS, PAMELA H
48	BEGOLE, DENISE M
50	SMITH, AUDREY M
	,
51 52	OGORMAN, FRANK G
52 53	POHL, HENRY A
53	SMITH, ANDREW F
54	DUR, URS F
55	MORELLI, ROBERT A
57	CATALANO, RICHARD A
58	BLACKMAR, JOHN S
60	JOHNSON, KEITH A
61	LIFRED, KC
64	WHITNEY, MELISSA J
67	MOUGHTY, JOHN J
68	LEDERMAN DOUGLAS E
	LEDERMAN, DOUGLAS E
72	PALMER, GERALDINE S
86	GUPTA, RITA
90	PERROT LIBRARY
92	LOPARCO, DAVID M
106	BOUDREAU, MICHAEL
	WACHSMAN, ANNE Y
	YORK-WACHSMAN, ANNY
108	FIRST CHURCH PRESCHOOL
	FIRST CONGREGATIONAL CHURCH
129	GIBSON, GIB
132	CAHILLY, BETH A
137	PARISI, VICTOR S
141	CHERIAN, ALEYANNA C
142	SAUNDERS, DONALD M
143	CAMMISA JR FRANK P MD
1 10	CORNELL CHARLES N MD
	CRAIG EDWARD V MD
	GIRARDI FEDERICO P MD
	GREEN DANIEL W MD
	HOSPITAL FOR SPECIAL SURGERY
	HOSPITAL FOR SPECIAL SURGERY
	HOOF HALOF LOIAL SUNGLINE

**Target Street Source** Cross Street Cole Information

> SOUND BEACH AVE 2010

#### (Cont'd)

143 HOTCHKISS ROBERT MD JONES EDWARD C MD LUTZ CHRISTOPHER MD MAC GILLIVRAY JOHN D MD **NESTOR BRYAN J MD NEW ENGLAND RETINA ASSOC** RAGGIO CATHLEEN MD WARREN RUSSELL F MD GARBARINO, A 144 MIDDLE WAY BUDDIST FANGHA AFRICAN PORTFOLIO 146 ALLSPORTS APPAREL **BRIGHTON CLEANERS** LONGFORDS OWN MADE ICE CREAM **OLD GREENWICH VIDEO** PEOPLES UNITED BANK 148 MAC KENZIES GRILL ROOM 151 GRO PRO LANDSCAPE CO **OLD GREENWICH TENNIS ACADEMY** 176 **EGERTON & CAIRD** 177 **ARGUS TLL LLC** CANINE CORNER CULLINANA, Y **EBT REALTY** MAC DONALD CONSULTING CO LTD OMALLEY, T **ROBBEN FRAME STUDIO** SOLVENT MEDIA INC SOUND BEACH OPTIKS OLD GREENWICH DELI 178 SOUND BEACH PIZZA & GRILL 180 CHILLYBEAR OF GREENWICH 182 AL PRIMO NEWS SVC DFM INSURANCE **GROWTH CAPITAL PARTNERS** NAILS BY SHELLY OLD GREENWICH DENTAL ASSOC **PANACHE** 183 **BOLES A M** 184 PATRIOT NATIONAL BANK AFFORDABLE SAMPLES INC 185 DARLENES HEAVENLY DESIRES **GARDEN CATERING** THATCHER & LLOYD LTD 187 ABIGAIL FOX DESIGNS SCRENCI, FIORE A 188 **CATHERINE JEWELERS** OLD GREENWICH ORTHODONTICS 189 S P PALMER & SONS WILLIAM RAVEIS REAL ESTATE

Source
Cole Information

SOUND BEACH AVE 2010 (Cont'd)

**WACHOVIA BANK** 190 191 FIRST CONGREGATIONAL CHURCH 193 ODISEOS, PHYLIS R SEROWIK, WILLIAM 195 **AOC WINES** 197 LEXZEE GOURMET OLD GREENWICH BAGEL INC UPPER CRUST BAGEL CO CATERING 199 APPLAUSI OSTERIA TOSCANA MARVEL ASSOCIATES 200 CONNECTICUT REALTY 202 **IMAGES** 204 **VISIBLE CHANGES** 205 MACKEYS MOBIL SVC STATION 210 NYBERG DENTAL LABORATORY PETERSEN FINE ARTS LLC SOUND BEACH CREATIVE LTD YORK & CO DECORATING CONTRS 212 KERRS VILLAGE PHARMACY 214 ORIENTAL GOURMET SOUND BEACH CAFE 216 **BEYOND BREAD** 220 **BEACH HOUSE CAFE** 222 ALISBERG PARKER ARCHITECT LLC 224 ZIMMERMAN, PHOTOGRAPHR 225 **CVS PHARMACY** 228 C M ALMY 230 SAMS PACKAGE STORE 232 OLD GREENWICH FLOWER SHOP 235 **HOUSEWARMINGS** OLD GREENWICH VILLAGE PHARMACY 236 **FUNHOUSE** 237 SMITH, DOUGLAS A 238 VILLAGE BARBERS 239 SOUND BEACH SPORTSWEAR 240 HEINZ, KATHLYNN A MOON, SHERYL R 242 **ACTION ARTS PHOTOGRAPHY** OLD GREENWICH KARATE 244 **VILLAGE EWE** 246 AGOSTINE, L SMITH, CATHERINE M 248 ANNA BANANA JACOBSON, ADAM J 252 TRUESDELL, BROOKS 256 J & S CLEANERS CORP 257 JESSEN, MICHAEL D 259 HAIR CUT PLACE **QUELQUES CHOSES** QUELQUES, CHOSES

<u>Source</u>

Cole Information

# SOUND BEACH AVE 2010 (Cont'd)

	,
260	CHASE
	MATT FALCO PLUMBING & HEATING
261	BENNETT JEWELERS INC
263	KANG TAE KWON DO & HAPKIDO
268	FEINSOD TRUE VALUE HARDWARE
269	NIJLAND, WILLEM C
271	RUPPERT, SUSANNE L
272	VILLA EAST
276	GREENBERG CAROLE N
278	COLDWELL BANKER
279	DINMORE ROBERT G DDS
	MANTZIKOS THEO DDS
	NAMJOO ALIREZA DDS
	SOTHEBYS INTERNATIONAL REALTY
280	OLD GREENWICH TAILORS & CLNRS
282	WEITNER, MARK A
284	WHITTLE ERNEST J DDS
285	OLD GREENWICH SCHOOL
	OLD GREENWICH SCHOOL CHILD
286	PAFFIDO, WILLIAM J
292	DARDICK, LAUREN
	WINTERS, SHARON K
295	TANAKA, HIDEO M
296	GREENWICH COLON HYDROTHERAPY
	NATURAL MEDICINE & WELLNESS
000	SWAN, CRAIG R
298	KOGA, BOND K
300	BOWMAN, LARRY A
304	STICKNEY, ROBERT W
305	WENTWORTH, BARRY D
306	DAVIS, MARK F
311	STEVENS, ROBERT
312	MCKEON, PETER T
313	LUDERS, JACK E
314	BAUER, JOHN
315	MCBAIN, KATHRYN D
316	WILLARD, MARK D
317	LUCEY, NEIL F
318	BENINCASA, RICHARD M
319	ROBBEN, JOHN F
320	SINGSEN, JONATHAN P
321	FEATHERSTON, WILLIAM A
322	ADVANEY, SUSHIL L
326	ROBINS, ANTHONY
328	BARTH, PATRICK
330	STANTON, RONALD J
333 336	FLEISHMAN, ERNEST B EIGHT WINDS CAPITAL LLC
JJ0	
337	HANSEL, JAMES C BYRNE, THOMAS J
331	DITARE, ITIOIVIAG J

# SOUND BEACH AVE 2010 (Cont'd)

338	•
341	RUTH SHERMAN ASSOC LLC
	SHERMAN, RUTH A
343	•
344	,
346	•
348	•
349	,
350	
	ST SAVIOURS NURSERY SCHOOL
	ST SAVIOURS SCHOOL OF DANCE
353	•
355	•
357	,
374	GABRIEL, MICHAEL
376	EVERTSBERG, WILLIAM A
380	- ,
382	DIXON, JOHN M
384	MILLER, LANCE J
390	BAILEY, BRIAN C
392	•
394	DEARING, STEVEN L
396	CARLSON, MICHELLE
400	DIPPY, GEORGE B
401	HOPKINS, BOB A
402	HAINES, MARK J
403	SAAD, SHERIF
408	SIMPSON, JOHN R
409	SHAW, JEFFREY L
410	DARNOW, JAMIE A
411	CARLSON, DOUGLAS N
413	STRATEMAN, CHARLES M

#### **W END AVE 2010**

3	A P SAVINO LLC BRIDGE ATLANTIC CORP CHAPAR GEORGE N PHD DIGITAL SPRINGS INC DIXON BROTHERS INC DOYLE KATHRYN C IN MIND COMMUNICATIONS INTRIX CORP LLC JACOBS ROBERT L LEVEN LEN MD MOM AGENDA MOMAGENDA NOBLE INTERNATIONAL FOODS OLD GREENWICH GUTTERSWINDOWS OPERON WORKS PARKER FREDERIC W PATRICIA KANE PC
	SPECTRUM SPORTS INC
5	BLAKE, JAMES E
8	CENTER FOR GASTROINTESTINAL
	GREENWICH PEDIATRICS ASSOC
	KORVAL, ARNOLD B
	PINCUS JAYNE F MD
	POGODA DONALD A DDS
	RUBIN BURTON MD
	SIEFERT FREDERICK MD
_	TOMANELLI RICHARD A
9	CACCIARI, PETER J
11	BEUDERT, MICHELE F
12	JOLLY, ISABEL
14	BROWN, SERENA R
	COLOMBO, MARY H
	CULLINANE, ROBERT W
	HACKETT, PAUL M
	MARTIN, W D
	REED, DAVID E RILEY, ANN P
16	IVARSON, JAN A
16 17	ARNOLD, GEORGE W
18	WHEELER & CO
10	WHEELER, BENJAMIN F
19	ROBINSON, CRAIG S
20	KELLEY, EDWARD H
21	FIGNAR, EUGENE M
22	FELGER, GEOFFREY H
23	HADLEY, ROBERT W
24	OSBAND, KENT A
26	PUTMAN, WENDY E
28	HINER, RONALD
38	IMPERIATE, MICHAEL

W END AVE 2010 (Cont'd)

38 44	PRESBYTERIAN CHROLD GREENWICH DECK, DAVID

### **EDGEWATER DR 2005**

6	COLEGROVE, THELMA J
7	BITTENBENDER, RICHARD C
9	BOKSENBAUM, STEVEN I
10	NEIDHARDT, HARALD
11	GARNETT, KENNETH A
12	PARSONS, CHRISTINA H
13	STRUCK, JOHN S
14	ERCKLENTZ, ALEXANDER T
15	BRODMAN, LOUISE A
16	PIPER, SCOTT
17	STOWELL, ADELAIDE M
21	EDGEWATER CONSULTING INC
	SMITH, GEOFFREY S
23	OLIVER, JULIET
24	TANAKA, TERUAKI
25	TSAI, JOHN C
30	FULTON, RICHARD A
	WALGREENS DRUG STORES
32	WELLER, THOMAS P
33	KRAUS, KENNETH
	SPIWACK, NETTIE M
34	DAY, RICHARD B
35	WINOKUR, MARSHALL E
36	MARCHETTI, DONALD J
37	MANTOURA, KARIM
39	DIPAOLA, EUGENE F
40	COLLINS, THOMAS P
45	LINSKEY, PATRICK C
47	LOCKWOOD, ELVIN E
49	LIGHTHILL, AGNES M
51	ROSSI, PAUL
53	JUDITH JACKSON SEA SPAS LLC
55	SHULMAN, ALAN I
65	CONCOM INC

CONNAL, MATHILDE W

**S END CT 2005** 

FAY, KEVIN M 5 DECK, DAVID 11 PASTORE, MICHAEL N 15 19 MAXWELL, TIM 23 VIRGINIA, WARD

<u>Source</u>

Cole Information

#### SOUND BEACH AVE 2005

27	PALMER, RICHARD N
29	HANDLEY, GEORGE A
30	PIERRO, DOMINICK
32	SCANDINAVIAN STITCHES
33	TURNER, CHARLES L
45	SABATIELLOS HOLDINGS LLC
49	STEARNS, STEVEN P
51	GREENWICH HORTICULTURAL SERVICES
	OGORMAN, FRANK G
53	SMITH, BRIAN C
54	PIOTROWSKI, BOGDAN
55	SPEZZANO, PETER
56	HENRY, ROBERT
57	CATALANO, RICHARD A
61	GAFFNEY, CAROLYN M
72	OBRIEN, DANIEL W
76	RATHBUN, MERRILL H
80	HILDEBRAND, LAURIE A
86	KILLEEN, MICHAEL J
92	LOPARCO, DAVID M
106	PAINTBALL USA INC
	TOOGOOD, ANTHONY W
108	FIRST CONGREGATIONAL CHURCH OF GREEN
127	BAHR, CHRISTOPHER G
131	LOVEJOY, ALLEN P
132	CAHILLY, BETH A
133	ORMISTON, ANNE
141	HOMEOPATHIC RS & TREATMENT CENTER
	LOGUE, JOHN L
143	ALLIED DOMEQ USA INC
	HOSPITAL FOR SPECIAL SURGERY
	JOHN D MACGILLIVRAY MD
	PERFORMANCE METRICS LLC
144	COLLINS, CAROL H
146	151 RIVERSIDE AVENUE LLC
	AFRICAN PORTFOLIO INC
	BASKIN ROBBINS
	BRIGHTON CLEANERS
	CROSS RIDGE ASSOCIATES
	HARBOR BUILDERS LLC
	OLD GREENWICH VIDEO
	THALHEIM PETER A ATTORNEY AT LAW
	VIDEO TRAX INC
148	MAC KENZIES OF OLD GREENWCH
	MACKENZIES GRILL ROOM
151	GRO PRO LANDSCAPING
4	OLD GREENWICH TENNIS ACADEMY INC
177	PETRO PALS INC
	POE, FRANK
	PS AFFORDABLE PRODUCT INC

<u>Source</u>

Cole Information

# SOUND BEACH AVE 2005 (Cont'd)

		•	<b>,</b>	_
177	ROBTOY INC			
177	SAUNDERS, DONALD M			
	SISTERS SYNDICATE CO INC			ı
	SOUND BEACH SERVICES			ı
178	ARCURIS CATERING			ı
180	SUNDAZE TANNING			ı
.00	TAN FACTORY			ı
182	AL PRIMO NEWSERVICE INC			ı
	BUSH GREG M DDS			ı
	EYEWITNESS KIDS NEWS LLC			ı
	OLD GREENWICH DENTAL ASSOCIATES			ı
183	STRAIT A VANDIVEER DDS FAGO			ı
185	GARDEN CATERING			ı
	STROH ART ENTERPRISES			ı
187	COX ASSOCIATES			ı
	SANDPIPER THE			ı
188	VISIONS HOBBIES AND MOVIES LLC			ı
189	KLINE SANDY			ı
	PALMER S P & SONS			ı
	WILLIAM RAVEIS INTERNATIONAL			ı
190	WACHOVIA			ı
404	WACHOVIA SECURITIES I NC			ı
191	RUMMAGE ROOM THE			ı
193	ODISEOS, PHYLIS R			ı
195	AOC WINES			ı
197	AOCWINE LLC UPPER CRUST BAGEL CO			ı
197	APPLAUSI RESTAURANT CORP			ı
199	KEN DECK INTERIOR DESIGN ASSOCIATES			ı
	KENDECKINTERIOR DESIGN ASSOCIATES  KENDECKINTERIE			ı
	SOUND BEACH DATA CORP			ı
200	CARROLL W N ESQ			ı
	GREENWICH CUSTOM REAL ESTATE SERVICE			ı
	WELBY BRADY & GREENBLATT LLP			ı
202	IMAGES OF OLD GREENWICH INC			ı
	LISAS STUDIO			ı
	RETRATOS IMPORT EXPORT			ı
205	MACKEYS MOBIL SERVICE STATION			ı
206	FLEET NATIONAL BANK			ı
207	SOUND BEACH FIRE STATION			ı
210	DESILVA & PHILLIPS LLC			ı
	HENDRIE AVENUE LLC			ı
	RICHPORT ASSOCIATES INC			ı
	WELLDOME LLC			ı
	YORK & CO DECORATING CONTRACTORS INC			ı
214	CHINA HO			ı
	ORIENTAL GOURMET			
040	STEWARTS MARKET INC			
216	BEYOND BREAD INC			l
225	CVS PHARMACY # 1898			
				ĺ

eet Source

Cole Information

(Cont'd)

SOUND BEACH AVE 2005

228 C M ALMY 230 SAM MART INC 234 RIGUTTO, CATHY M 235 HOUSEWARMING 236 FUN HOUSE OF GREENWICH LLC **FUNHOUSE THE** 237 **COZY NAILS** GALLAGHER, SHARON L HUNTER, CAROLINE JUCIENE, A WADMAN, RICHARD W 238 VILLAGE BARBERS 240 DURKIN, CHRISTOPHER J GATES, CHRISTOPHER D 246 MILLER, STACEY B TOTERO, MATT A 248 JACOBSON, ADAM J 250 **NEW ENGLAND SHOP** 252 GRZYMSKI, MARK E 254 YOUNG MOTHERS 258 JACOBSON, BARRY J MORAN. M A 259 QUELQUES CHOSES QUELQUES, CHOSES THE HAIRCUT PLACE 260 **PUTNAM TRUST** 261 BENNETT JEWELERS INC 263 KANG KARATE & HAPKIDO 264 OLD GREENWICH AUTO SERVICE RIVERSIDE RENT A CAR SOUND BEACH AUTO SERVICE INC 268 **FEINSOD HARDWARE** VILLAGE WALLPAPER & DECORATING STUDI 269 NIJLAND, WILLEM C 271 BAUM, K 272 **VILLA EAST** 278 COLDWELL BANKER RESIDENTIAL BROKERAG 279 PITT WILLIAM 282 WEITNER, MARK A 285 **TOWNGREENWICH** 286 PAFFIDO, WILLIAM J 292 ATKINSON, THOMAS R WEINSTEIN, JONATHAN S WINTERS, SHARON K 293 ALBERTSONS MEMORIAL CHURCH 295 BRAILOWSKY, BARBARA G 296 ABDELNOUR, EDWARD D 298 SYMINGTON, RANDY 300 BOWMAN, LARRY A 302 ABI-HABIB, RAMZI Y

# SOUND BEACH AVE 2005 (Cont'd)

OOOND BLACITAVE	2003	(Cont a)	
STICKNEY POREDT W			
•			
•			
,			
•			
•			
•			
•			
·			
•			
•			
WIGHAILD, AINILITE U			
	STICKNEY, ROBERT W PICTON, JEFF DAVIS, MARK F HARRIS, JOHN C AST, STEVEN T MCKEON, PETER T LUDERS, JACK E BERNEY, ALEJANDRO MCBAIN, KATHRYN D WELL TRAVELED TREASURES WILLARD, MARK D LUCEY, NEIL P BENINCASA, RICHARD M SINGSEN, JONATHAN P BLAKE, DEXTER B ADVANEY, SUSHIL P CERIO, THOMAS D ROBINS, ANTHONY MASUDA, MASA D CONSULTING LLC CRANE, RAYMOND BEAR, MICHAEL J FLEISHMAN, ERNEST B EIGHT WINDS CAPITAL LLC HANSEL, JAMES C TISO, MARY P JUAREZ, MIGUEL A ECKER, BRADLEY O BRAUN, GEORGE E KEOHANE, MICHAEL J HOLT, GEORGE A MADISON, GEORGE W RUBIN, STEVEN P BURKE, JAMES C ST SAVIOURS EPISCOPAL CHURCH MARINELLI, ADRION J LOHR, FRANKLYN H MEEHAN, JAMES C LOCKWOOD, RUTH B MOORE, SYDNEY H MARSHALL, QUINTON G EVERTSBERG, WILLIAM A FIKE, MARY F DIXON, PETER M OMALLEY, T BAILEY, ROBERT W SETCHIM, DAVID M DEARING, STEVEN L TAPSALL, IAN B WISHARD, ANNETTE J	STICKNEY, ROBERT W PICTON, JEFF DAVIS, MARK F HARRIS, JOHN C AST, STEVEN T MCKEON, PETER T LUDERS, JACK E BERNEY, ALEJANDRO MCBAIN, KATHRYN D WELL TRAVELED TREASURES WILLARD, MARK D LUCEY, NEIL P BENINCASA, RICHARD M SINGSEN, JONATHAN P BLAKE, DEXTER B ADVANEY, SUSHIL P CERIO, THOMAS D ROBINS, ANTHONY MASUDA, MASA D CONSULTING LLC CRANE, RAYMOND BEAR, MICHAEL J FLEISHMAN, ERNEST B EIGHT WINDS CAPITAL LLC HANSEL, JAMES C TISO, MARY P JUAREZ, MIGUEL A ECKER, BRADLEY O BRAUN, GEORGE E KEOHANE, MICHAEL J HOLT, GEORGE A MADISON, GEORGE W RUBIN, STEVEN P BURKE, JAMES C ST SAVIOURS EPISCOPAL CHURCH MARINELLI, ADRION J LOHR, FRANKLYN H MEEHAN, JAMES C LOCKWOOD, RUTH B MOORE, SYDNEY H MARSHALL, QUINTON G EVERTSBERG, WILLIAM A FIKE, MARY F DIXON, PETER M OMALLEY, T BAILLY, ROBERT W SETCHIM, DAVID M DEARING, STEVEN L TAPSALL, IAN B	STICKNEY, ROBERT W PICTON, JEFF DAVIS, MARK F HARRIS, JOHN C AST, STEVEN T MCKEON, PETER T LUDERS, JACK E BERNEY, ALEJANDRO MCBAIN, KATHRYN D WELL TRAVELED TREASURES WILLARD, MARK D LUCEY, NEIL P BENINCASA, RICHARD M SINGSEN, JONATHAN P BLAKE, DEXTER B ADVANEY, SUSHIL P CCRIO, THOMAS D ROBINS, ANTHONY MASUDA, MASA D CONSULTING LLC CRANE, RAYMOND BEAR, MICHAEL J FLEISHMAN, ERNEST B EIGHT WINDS CAPITAL LLC HANSEL, JAMES C TISO, MARY P JUAREZ, MIGUEL A ECKER, BRADLEY O BRAUN, GEORGE E KEOHANE, MICHAEL J HOLT, GEORGE A MADISON, GEORGE W RUBIN, STEVEN P BURKE, JAMES C ST SAVIOURS EPISCOPAL CHURCH MARINELLI, ADRION J LOHR, FRANKLYN H MEEHAN, JAMES C LOCKWOOD, RUTH B MOORE, SYDNEY H MARSHALL, QUINTON G EVERTSBERG, WILLIAM A FIKE, MARY F DIXON, PETER M OMALLEY, T BAILLEY, ROBERT W SETCHIM, DAVID M DEARING, STEVEN L TAPSALL, IAN B

SOUND BEACH AVE 2005 (Cont'd)

GOLDMAN, ALAN S			
DIPPY, GEORGE B			
HOPKINS, BOB A			
ASKEW, G			
BEAN 46 LLC			
CAMPENNI, POLLY C			
CAMPENNI, THOMAS F			
HAWKSBY, DAVID S			
HOWKSBY, DAVID			
VILA, FREYER R			
VILA-FREYER, ROBERTO			
HARE, PAUL W			
LINDQUIST, ANDERS R			
HOME CHIC LLC			
PIERCE, JOEY T			
LANG, GRAYSON S			
HILTON, BURTON C			
MAZZONE, THERESA A			
CARLSON, DOUGLAS N			
STRATEMAN, CHARLES M			
MURRAY, SHEPHERD			
	DIPPY, GEORGE B HOPKINS, BOB A ASKEW, G BEAN 46 LLC CAMPENNI, POLLY C CAMPENNI, THOMAS F HAWKSBY, DAVID S HOWKSBY, DAVID VILA, FREYER R VILA-FREYER, ROBERTO HARE, PAUL W LINDQUIST, ANDERS R HOME CHIC LLC PIERCE, JOEY T LANG, GRAYSON S HILTON, BURTON C MAZZONE, THERESA A CARLSON, DOUGLAS N STRATEMAN, CHARLES M	DIPPY, GEORGE B HOPKINS, BOB A ASKEW, G BEAN 46 LLC CAMPENNI, POLLY C CAMPENNI, THOMAS F HAWKSBY, DAVID S HOWKSBY, DAVID VILA, FREYER R VILA-FREYER, ROBERTO HARE, PAUL W LINDQUIST, ANDERS R HOME CHIC LLC PIERCE, JOEY T LANG, GRAYSON S HILTON, BURTON C MAZZONE, THERESA A CARLSON, DOUGLAS N STRATEMAN, CHARLES M	DIPPY, GEORGE B HOPKINS, BOB A ASKEW, G BEAN 46 LLC CAMPENNI, POLLY C CAMPENNI, THOMAS F HAWKSBY, DAVID S HOWKSBY, DAVID VILA, FREYER R VILA-FREYER, ROBERTO HARE, PAUL W LINDQUIST, ANDERS R HOME CHIC LLC PIERCE, JOEY T LANG, GRAYSON S HILTON, BURTON C MAZZONE, THERESA A CARLSON, DOUGLAS N STRATEMAN, CHARLES M

#### **W END AVE 2005**

3 A P SAVIGNO LLC ARTUSGROUP LLC **BRIDGE ATLANTIC CORP** CASSIDY JOHN F K GEORGE N CHAPAR PHD INTRIX CORP LLC KANE PATRICIA PC **SUTTON & PATNERS** 5 BLAKE, JAMES E 7 IMBO, ANTHONY J 8 DONALD A POGODA DMD GREENWICH PEDIACTRIC ASCSTCTY KROWITZ ELIZABETH Z MD LEWIS STEPHEN H JR MD OLD GREENWICH MEDICAL LAB PINCUS RUBIN & SIEFERT MDS PINCUS, JAYNE F **ROSE BAZAKAS PHD** WEINER GAIL MD 9 CACCIARI, JACQUES R 14 REED, DAVID E SLOBE, WILHELMINA B 15 STIX, MURIEL M 16 IVARSON, JAN A 17 ARNOLD, GEORGE W 18 WHEELER CO WHEELER, BENJAMIN 20 MURDOCH, HUGH W 21 FIGNAR, EUGENE M 22 FELGER, GEOFFREY H 23 OBRIEN, DANIEL W 24 COWLEY, STEVEN J 26 CHABROL, VINCENT P 28 MERRILL, JOHN M 38 IMPERIATE, MICHAEL

DECK, DAVID

44

### EDGEWATER DR 2000

_	CANOVIC PRIANT
5	SANOVIC, BRIAN T
6	COLEGROVE, T J
7	BITTENBENDER, JOANNE G
9	OCCUPANT UNKNOWN,
10	OCCUPANT UNKNOWN,
11	OCCUPANT UNKNOWN,
12	PARSONS, C J
13	STRUCK, JOHN
14	OCCUPANT UNKNOWN,
15	BRODMAN, LOUISE A
4.0	EDGEWATER ARCHITECTS
16	GROSSMAN, KEITH D
17	STOWELL, A M
18	JANSEN, ERIC
19	PINNACLE PAINTING SERVICES
	ZEUG, L C
21	RANDOLPH, ALLEN
23	FUNKE, R
24	COLLINS, ROSS
25	TSAI, JOHN
27	SCHWARTZ, GAIL E
32	WELLER, THOMAS P
33	SMITH, MELVIN O
34	OCCUPANT UNKNOWN,
35	WINOKUR, M
36	MARCHETTI, DONALD
39	OCCUPANT UNKNOWN,
40	ROSE, N
45	LINSKEY, PATRICK
47	LOCKWOOD, ELVIN
49	LIGHTHILL, AGNES M
51	ROSSI, KATE
53	CONNAL, CHRISTI
	STERNE, HILLARY
55	CONNAL, C
65	CONNAL ALLAN B

CONNAL, M

	S END CT	2000
9	ABBOTT, JAMES J	
11	PASTORE, MIKE	
15	PARSHALL, RICHARD E POLIRER, S	
19	MAXWELL, TIM	
23	PARKER, F W	
25	JONES, DAVID W	
29	WRIGHT, WAYNE	

### SOUND BEACH AVE 2000

00	HEDDIOK THOY
29	HEDRICK, LUCY
32	ZEBROWSKI, C C
33	BATES, TAYLOR
	CONNOLLY, JAY T
	JOYCE, CHEE C
35	FISHER, BRAD
36	MARINER, THOMAS H
37	RAFFERTY, MARY J
38	SCHOLTES, PAUL J
41	LOEWE, WAYNE
43	CLAPS, FRANK
44	OGILVY, M G
4-	OZANNE, A M
45	OCCUPANT UNKNOWN,
47	OCCUPANT UNKNOWN,
48	BEGOLE, DENISE M
49	STEARNS, STEVEN
50	SILLIMAN, J
51	GREENWICH HORTICULTURAL SERVICES
F2	OCCUPANT UNKNOWN,
52 53	POHL, HENRY
53 54	BAIRD, JERRY P
54 55	IIZUKA, M MORELLI, ROBERT A
56	MULARONI, CARLO
57	LINN, BERNARD
57 58	GLOVER, B
60	DUNNE, BRIAN
00	SARGENT, JIM
	SEARGENT, JAMES O
64	ROBERTSON, BRUCE J
67	MOUGHTY, JOHN
68	LEDERMAN DOUGLAS E ATTORNEY
	LEDERMAN, DOUGLAS
72	PALMER, HAROLD J
90	GREENWICH LIBRARY BRANCHES
	LIBRARY PERROT MEMORIAL REFERENCE OFFICE
	PERROT MEMORIAL LIBRARY
	PERROT MEMORIAL LIBRARY CHILDRENS DEPARTMENT
	TOWN OF GREENWICH PERROT MEMORIAL LIBRARY
106	COLEGROVE, S
	KAHL, J
	MOORE, JAMES F
108	FIRST CHURCH PRESCHOOL
	FIRST CONGREGATIONAL CHURCH
127	WOODS, ANDREW
129	JOHNSON, HAZEL A
131	LOVEJOY, ALLEN P
	NORTHEAST FIREWOOD
132	OCCUPANT UNKNOWN,

# SOUND BEACH AVE 2000 (Cont'd)

	,
133	ESREY, STEVEN A
137	PARISI, VICTOR
141	CHERIAN THYPARAMBIL C MD
	CHERIAN, T C
	HOMEOPATHIC RESEARCH & TREATMENT CENTER
	JOHNSON, JUDITH
	MIGLIANO, ELAINE
142	OCCUPANT UNKNOWN,
143	DOMECQ IMPORTERS INCORPORATED
144	COLLINS, CAROL H
146	AVENUE OLSSON TRADING COMPANY INCORPORATED
	BASKIN ROBBINS 31 ICE CREAM
	OLD GREENWICH VIDEO
	PEOPLES SAVINGS BANK BRIDGEPORT
	THALHEIM PETER A ATTORNEY AT LAW
148	MACKENZIES GRILL ROOM
151	
177	
177	GLINTENKAMP, CAROL S
	INTERNATIONAL TOY CENTER DIRECTORY
	ORGANIC GOURMET
	PETRO PALS INCORPORATED
	ROBTOY INCORPORATED
	SAUNDERS DONALD MORGAN
	SAUNDERS, DONALD M
470	SOUND BEACH CLEANING INCORPORATED
178	ARCURIS DELI & PIZZA
	DELI & PIZZA
400	OLD GREENWICH DELI
180	
182	BURKE WILLIAM
	DENTAL CAREERS FOUNDATION
	GOLDMANN INSTITUTE THE
	OLD GREENWICH DENTAL ASSOCIATES
	PETTENGILL AGENCY INS
	PRIMO NEWSERVICE
	STRAIT A VANDIVEER DDS OFFICE
183	BOLES A M REAL ESTATE & INS
	GUERIN, M M
185	AFFORDABLE SAMPLES INCORPORATED
	FONES, B
	GARDEN CATERING
187	PINS & NEEDLES
	SCHACHNER, GERALD
188	ALL IN A BASKET
	KINOIAN ROBERT V DMD
	OLD GREENWICH ORTHODONTICS
189	GREATER GREENWICH PROPERTIES
	GREATER GREENWICH PROPERTIES INCORPORATED
	RAVEIS WILLIAM REAL ESTATE INCORPORATED

<u>Target Street</u> <u>Cross Street</u>

<u>Source</u> Cole Information

SOUND BEACH AVE 2000 (Cont'd)

	GOOND BEACH AVE 2000 (COIR d)		
190	KRAUSE ROBERT G ATTORNEY		
191	RUMMAGE ROOM THE		
193	MARSH, TAYLOR		
195	OLD GREENWICH LIQUOR SHOP INCORPORATED		
197	OLD GREENWICH BAGEL INCORPORATED		
	UPPER CRUST BAGEL COMPANY		
199	APPLAUSI OSTERIA TOSCANA		
	KEN DECK INTERIOR DESIGN ASSOCIATES INCORPORATED		
	KRAEMER DAVID H		
	RUTHERFORD JOHN R		
200	CARROLL WILLIAM NATHANIEL ATTORNEY		
	CUSTOM REAL ESTATE SERVICES		
	GREENWICH CUSTOM REAL ESTATE SERVICES		
202	IMAGES		
204	VISIBLE CHANGES		
205	MACKEYS MOBIL SERVICE STATION		
207	SOUND BEACH VOL FIRE DEPARTMENT		
210	BOSIDE NEIL MD		
	INTERNATIONAL SANDBAR LIMITED FOR NY		
	KOPARAN TULIN MD		
	NYBERG DENTAL LABORATORY		
	SOUND BEACH CREATIVE LIMITED		
212	CARE CENTER THE		
	KERRS VILLAGE PHARMACY		
	OLD GREENWICH PHARMACY		
	VILLAGE PHARMACY & COSMETICS		
214	ORIENTAL GOURMET		
	SOUND BEACH CAFE		
216	BEYOND BREAD		
220	ANGIES GREEK SPECIALTIES		
	COLONIAL INN		
	VISCARDIS COLONIAL INN		
228	C M ALMY		
	CURRY D W & COMPANY		
230	SAMS PACKAGE STORE		
232	OLD GREENWICH FLOWER SHOP		
234	MASOUREDIS, GARY		
235	BOOKSTORE OF OLD GREENWICH		
	HOUSEWARMINGS		
000	OLD GREENWICH BOOKSTORE		
236	FUNHOUSE THE		
007	SUNSPORT INCORPORATED		
237	BARTOLUCCI, CHRIS		
000	COZY NAILS		
239	SOUND BEACH SPORTSWEAR		
240	REED, AMANDA		
040	THE CARE CENTER		
242	OLD GREENWICH SCHOOL OF KARATE		
244	VILLAGE EWE THE		
246	MILLER, STACEY		

<u>Target Street</u> <u>Cross Street</u>

Source
Cole Information

SOUND BEACH AVE 2000 (Cont'd)

UNDERWOOD, V 246 WILKOV, BARBARA 248 **COPPER LANTERN THE** 250 **NEW ENGLAND SHOP** REAGAN BARBARA WICKE ANTIQ DLR 252 ALI, BASHAN **BOLES, MICHELE** SATTAR, ABDUL 254 CHILDRENS CLASSICS 255 CVS PHARMACY OLD GREENWICH 257 SOTZING, JAMES H PONTICELLI, MATTHEW S 258 SCHMIDT, JAMES WEED, L WILLIAMSON, FR 259 OFF CENTER BARBER SHOP 260 **FALCO MATT PLUMBING & HEATING** LISAS STUDIO PUTNAM TRUST COMPANY THE 261 BENNETT JEWELERS INCORPORATED 263 KANG TAEKWONDO & HAPKIDO PACKAGES PLUS INCORPORATED 264 OLD GREENWICH AUTO SERVICE RIVERSIDE RENT A CAR SOUND BEACH AUTO SERVICE INCORPORATED VILLAGE CHEVRON THE WYLIE SCOTT 268 FEINSOD SERVISTAR HARDWARE OLD GREENWICH HARDWARE COMPANY VILLAGE CARPET STUDIO VILLAGE WALLPAPER STUDIO 269 NYLAND, WILLEN C 271 BAUM, KEVIN HOES, CLAY MASTOLONI, JILL 272 VILLA EAST 276 MASINI SAMUEL ND 278 COLDWELL BANKER RESIDENTIAL BROKERAGE CRICHTON BARBARA J REAL ESTATE **CURTIS ASSOCIATES INCORPORATED REALTORS** MCCANN CHOI & ASSOCIATES LLC MCCARTHY GRACE D REAL ESTATE WHYTE DIANA REAL ESTATE WIDEN BROOKE C REAL ESTATE 279 ANZALONE THOMAS DDS MANTZIKOS THEO DR ORTHDNTST PITT WILLIAM REAL ESTATE SMICK ANDREW H ORTHDNTST 280 **OLD GREENWICH TAILORS & CLEANERS** 282 GILLOTT, BRIAN M

## SOUND BEACH AVE 2000 (Cont'd)

00.4	WALTER FRANCE AND DATEST
284	WHITTLE ERNEST J DR DNTST
285	OLD GREENWICH SCHOOL
	OLD GREENWICH SCHOOL CHILD CARE
	TOWN OF GREENWICH PROBATE COURT PUBLIC SCHOOLS
286	PAFFIDO, WILLIAM
292	DEJONG, IRWIN
	SCIOLLA, JULIANA
	WEDDLE, PETER D
293	ALBERTSON MEMORIAL CHURCH
295	BELLEHUMEUR, SUZANNE
	DOHERTY, KEVIN
296	ABDELNOUR, EDWARD D
298	KOGA, JANE C
300	BOWMAN, LARRY
302	ABI, CARLA R
304	STICKNEY, ROBERT
305	PIERCE, THOMAS J
306	DAVIS, MARK F
310	HARRIS, JOHN C
311	AST, STEVEN T
	STEVENS, MARIA K
312	OCCUPANT UNKNOWN,
313	LUDERS, CAROL H
314	ANGER, HARRY
315	MCBAIN, KATHY
316	LEEDS, D
317	LUCEY, NEIL P
318	BENINCASA, RICHARD
320	RANTA, JEFFREY
321	HUGHES, WILLIAM
322	CAPLAN, ALAN
326	ROBINS, LISETTE B
328	MASUDA, DAVID M
329	CRANE, RAYMOND
330	BEAR, MICHAEL J
333	VANECK, N
336	HANSEL, JAMES
337	BYRNE, THOMAS
	J M APPRAISAL
220	TISO, MARY
338 341	OCCUPANT UNKNOWN, OLSEN-ECKER, BRADLEY
341	SHERMAN RUTH & ASSOCIATES
242	
343 344	BRAUN, GEORGE E WAHRENBURG, WALTER
	·
346 347	HOLT, GEORGE A
347 348	KREPPEIN, DONALD U
348 349	RUBIN, STEVEN P BURKE, JAS C
349 350	MARIN, ELKIN
330	IVIZIALIN, LEMIN

## SOUND BEACH AVE 2000 (Cont'd)

350	ST SAVIOURS EPISCOPAL CHURCH
	ST SAVIOURS NURSERY SCHOOL ST SAVIOURS SCHOOL OF DANCE
351	MACKENZIE, K G
353	BOWEN, H B
	LOHR, FRANKLY H
355	MEEHAN, JAMES
	MODICA, GINA
357	SOPER, SCOTT
366	LOCKWOOD, RUTH B
370	MOORE, SYDNEY H
374	FOVARGUE, PETER
376	EVERTSBERG, WILLIAM
380	DEVOS JOSEPH E
	DOWLING, JOSEPH M FIKE, MARY
382	DIXON, JOHN M
384	MADLEY, CAROLYN D
385	ROBBEN, JOHN
390	OCCUPANT UNKNOWN,
392	VILVAL, JURI
393	ANDRIANI, RUDY T
394	DEARING, STEVE
396	MOHR, CHARLES
	STANLEY, G D
398	NIELSEN, BJORN
400	DIPPY, GEORGE B
401	MCKEITHEN, EDWIN T
402	CAMPENNI, THOMAS F
	CORMAN, POLLY F
	HAWKSBY, DAVID S
400	PAYRO, RAFAEL
403	HARE, PAUL W
404	OLSEN, ERIC LOREFICE LAURENCE S MD
404	LOREFICE LAURENCE 3 MID
406	KAGAN, JOEL H
407	OCCUPANT UNKNOWN,
408	LANG, F B
409	HILTON, BURTON C
411	CARLSON, DOUGLAS
413	STRATEMAN, CHARLES
414	PARKER, ALBERT C

#### W END AVE 2000

1	OBRIEN, S
3	CASSIDY JOHN F K ATTORNEY
Ū	CHAPAR GEORGE N PHD
	DIXON BROTHERS INCORPORATED
	IRELAND JOHN
	JACOBS ROBERT L PSYD
	KELLING NORTHCROSS NOBRIGA
	LEVEN LEN MD
	PACE MARKETING SYSTEMS
	SAUNDERS, THERESA P
	•
	SAVINO A P LLC CONSTRUCTION MANAGERS
	STAMLYN DIRECT MAIL MARKETING INCORPORATED
	SUTTON & PARTNERS ADVERTISING
5	SALOP, B D
7	BECKER, NEIL
	BETH BECKER ATTORNEY AT LAW
	HASLUN, JUDITH G
	LAW OFFICES OF BETH BECKER
8	CASS ALISON M MD
U	GREENWICH PEDIATRIC ASSOCIATES
	KORVAL ARNOLD B MD
	KROWITZ ELIZABETH Z MD
	LEWIS STEPHEN H JR MD
	PINCUS JAYNE F MD
	POGODA DONALD A DMD
	RUBIN BUTON MD
	RUSK ALICE H MD
	RUSK ALICE MD
	SIEFERT FREDRICK E MD
9	CACCIARI, JACQUES
9	CACCIARI, JACQUES R
10	•
10	BOBOWICZ, J
	BOBOWICZ, JOSEPH J
11	BEUDERT, MICHELE
	RICHARD, ADAM
14	HACKETT, PAUL
	OBRIEN, LAUREN
	SLOBE, W B
15	STIX, L A
	STIX, LOUISE A
16	IVARSSON, JAN
10	IVARSSON, JAN A
17	·
17	ARNOLD, GEORGE
4.0	OCCUPANT UNKNOWN,
18	HERSH, ROBERT
	KELLY, GEORGE J
	OCCUPANT UNKNOWN,
19	HANSEN, C K
	ROBINSON, CRAIG S
20	KELLEY, EDWARD H

	W END AVE 2000 (Cont'd)
20	MURDOCH, H W
21	FIGNAR, EUGENE M
22	FELGER, GEOFFRE H
23	BOVA, JOHN W
24	DECK, DAVID MALLAT, MARY M
28	CROUCH ARCHITECTS CROUCH, JOHN B
30	OCONNOR, M B
38	IMPERIALE, MICHAEL
	PRESBYTERIAN CHURCH OF OLD GREENWICH

#### **EDGEWATER DR 1995**

•	LEADY BORERTE
6	LEARY, ROBERT E
7	LANE, MICHAEL L
9	MONTGOMERY, PHILIP T
10	OCCUPANT UNKNOWNN
11	BOUCHER, FARRELL
4.0	SOPER, SCOTT
12	KERNER, JOHN C
13	STRUCK, JOHN
14	ALTMAN, JOHN
15	EDGEWATER ARCHITECTS
16	OCCUPANT UNKNOWNN
17	OCCUPANT UNKNOWNN
18	JANSEN, ERIK
19	ZEUG, L C
21	COMPTON, M
23	SHIRATORI, KENJI
24	HANSEN, PETER
25	HOLMES, ROBERT S
27	SCHWARTZ, GAIL E
30	OCCUPANT UNKNOWNN
32	WELLER, THOMAS P
33	MELVIN O SMITH
	SMITH, MELVIN O
34	DAY, RICHARD D
35	HARVERY, M
	MCGINTY, PATTEN L
36	SANDREUTER, WILLIAM
37	MANTOURA, AMIRA
39	OCCUPANT UNKNOWNN
40	ROSE, N
47	LOCKWOOD, ELVIN
49	OCCUPANT UNKNOWNN
51	CLOUGH, MICHAEL
53	CONNAL, C
	STERNE, HILLARY
55	CONNAL, C

CONNAL, ALLAN B

65

S END CT 1995

	S END CT	1995
5	FAY, KEVIN M	
0	MCCULLOUGHFAY, M	
9	ABBOTT, JAMES J	
11 15	PASTORE, ROBIN PARSHALL DICK PHOTO	
13	PARSHALL, RICHARD E	
19	MAXWELL, TIM	
23	CENTER FOR ART & EARTH	
	PARKER, F W	
25	JONES, DAVID W	

#### SOUND BEACH AVE 1995

90	PERROT LIBRARY
90	
	PERROT MEMORIAL LIBRARY
106	S COLEGROVE
108	FIRST CONGREGATIONAL CHURCH
143	DOMECQ IMPORTERS INC
	EQUITY DEVELOPMENT
	LAKE PARTNERS INC
	ONLY LEASING INC
146	BASKIN ROBBINS ICE CREAM
140	
	BRIGHTON CLEANERS
	INFINITI COMPONENTS INC
	JONATHAN LS GATES ASSOC
	OLD GREENWICH VIDEO
	OPSIS INC
	PEOPLES BANK
	PETER A THALHEIM
	QUME GROUP NORTH
	SWEDISH TRADE CNCL
148	MACKENZIES GRILL ROOM
151	GRO PRO LANDSCAPING
	OLD GREENWICH TENNIS ACADEMY
176	MOORE & EGERTON
177	AUDIOCOM
	AVALON NUKA INTL INC
	GLINTENKAMP, CAROL S
	OH GEE TOYS INC
	ORGANIC GOURMET
	PACE MARKETING SYS
	ROBTOY INC
	SAUNDERS, DONALD M
470	
178	ARCURIS DELI & PIZZA
180	OLD GREENWICH SPORT SHOP
182	JERRY LONG DDS
	OLD GREENWICH DENTAL ASSOC
	PANACHE INC
	PRIMO NEWSERVICE
	R CHRISTOPH ADAMS DDS
	TAYLOR LAWLOR INSURANCE
183	A M BOLES AGENCY
	BOLES, AMBROSE W
	SOUNDBEACH CLEANING SVC
404	
184	LEFT OF THE BANK
185	GARDEN CATERERS
	MAGUIRE, D C
	MINICUS & LINDER
	SMITH HEKKER & COLLINS INC
187	CHARLES A SCHARF
	GERALD SCHACHNER
	MARTIN KENT ASSOC
	MOHN, C D

	300ND BLACITAVE 1993	(Goilt d)
407	DINIC & MEEDLEC	
187	PINS & NEEDLES	
	SANDPIPER	
400	SCHACHNER, GERALD	
188	GARRICK F WONG DDS	
	GATEWAY TRAVEL	
	OLD GREENWICH ORTHODONTICS	
	ROBERT V KINOIAN DDS	
189	GREATER GREENWICH PROPERTIES	
	GREATER GREENWICH PROPERTIES INC	
	GRTR GREENWICH PROP	
	HUNT, JOSEPH	
	S P PALMER & SONS	
191	RUMMAGE ROOM	
193	ODISEOS, DEMETRI	
195	OLD GREENWICH LIQUOR SHOP INC	
197	LAKES DRUG STORE INC	
199	CAFE DU BEC FIN	
	JOYCE RUTHERFORD	
	KEN DECK INTERIOR DESIGN INC	
	MARVEL ASSOCIATES	
	RUTHERFORD ASSOCIATES	
200	CARROLL, WILLIAM NATHANIEL, ATTY	
	GREENWICH CUSTOM REAL ESTATE	
	WILLIAM N CARROLL	
202	BEADS ETCETERA	
	IMAGES	
	OLD CURIOSITY BOOKSHOP	
204	VISIBLE CHANGES	
205	JOHN MACKEYS SVC STATION	
206	FLEET BANK	~-
	FLEET BANK-BRANCH OFFICES-OLD GREENWICH OFFICE	CE
210	J K DESIGNS	
	MICHAEL S SHERMAN MD	
	SOUND BEACH CREATIVE LTD	
212	VILLAGE PHARMACY	
214	BEYOND BREAD	
000	ORIENTAL GOURMET	
220	COLONIAL INN	
228	CURRYS SHADE SHOP	
000	DW CURRY & CO	
230	SAMS PACKAGE STORE	
232	OLD GREENWICH FLOWER SHOP	
234	MASOUREDIS, GARY	
005	POTTER, MARK A	
235	BOOKSTORE OF OLD GREENWICH	
236	SUN SPORT INC	
237	ELEGANCE NAIL	
	KIM, YOUNG	
000	LAFORTE, CHRIS	
239	SOUND BEACH SPORTSWEAR	

		,
2	240	BANKS, M
		GANGI, BINA
_		MEYER, SUSAN J
Ž	242	ACTION ARTS PHOTOGRAPHY
,	0.4.4	ZIMMERMAN, RICK
	244	VILLAGE EWE
Ž	246	ABRAMS, TIMOTHY
_		UHLMAN, JAMES N
	248	COPPER LANTERN
2	250	NEW ENGLAND SHOP
,	050	REAGAN, BARBARA W
	252	ALI, BASHAN
	254	YOUNG MOTHERS
	255	CVS GREENWICH
	256	LOCAL TAILORS & CLEANERS
	257	ROTH, ALBERT J
2	258	DOBANDI, SUSAN
		DOLPH, ANDREW
		WILLEVER, MORTON
	050	WILLIAMSON, FRED R III
4	259	CHELLE BOWS
	000	OFF CENTER BARBER SHOP
	260	UNION TRUST CO
	261	BENNETT JEWELERS INC
	263	PACKAGES PLUS INC
	264	SOUND BEACH AUTO SVC
4	268	FEINSOD HARDWARD CO
,	260	VILLAGE WALLPAPER STUDIO
	269 271	SHUTTLEWORTH, ALBERT V MATT FALCO PLUMBING & HEATING
4	211	NOUGH, MAGDY
		TORNO, MARCOS
,	272	VILLA EAST
	272 276	CAROLE N GREENBERG
	278	CURTIS ASSOCIATES REALTORS INC
	270 279	ANDREW H SMICK DDS
2	213	ANTHONY ILARDO DDS
		ROBERT G DINMORE DDS
		THOMAS ANZALONE DDS
		WILLIAM PITT REAL ESTATE
-	280	OLD GREENWICH TAILORS
	282	ALBONIZIO, D
	284	ERNEST J WHITTLE DDS
2	204	OCCUPANT UNKNOWNN
		WHITTLE ERNEST J OR
	285	OLD GREENWICH SCHOOL
2	200	OLD GREENWICH SCHOOL CHILD CR
	286	PAFFIDO, WILLIAM
	292	CRAIN, TERA
2		DEJONG, IRWIN
		DECOMO, INVIIII

	300ND BLACITAVL	1995	(Cont a)
222	OF DITOU DIANE		
292	SELDITCH, DIANE		
	TED SCHMIDT &ASSOCS		
000	ZELERMYER, B		
293	ALBERTSON MEMORIAL CHURCH		
295	BELLEHUMEUR, SUZANNE		
296	ABDELNOUR, EDWARD D		
	FRANK J RAFFAELE MD		
000	RAFFAELE, FRANK J		
298	CARTER, JAMES F		
300	BWOMAL, ELANOR		
304	STICKNEY, ROBERT		
306	CAMERON, PETER B		
310	HARRIS, JOHN C		
311	PORUBSZKY, JOZSEF		
312	SOTZING, JAMES H		
313	MILLER, F H		
314	GAANDERSE, RENE		
315	MCBAIN, KATHY		
316 317	WORLEY, ROBERT W JR LUCEY, V		
317	BENINCASA, RICHARD		
320	RANTA, JEFFREY		
320	NAZZARI, MURIEL S		
321	CAPLAN, ALAN		
323	ARNOLD, DONNA		
323	CERIO, THOMAS D III		
326	SEIBERT, B		
328	NEI, S		
329	CRANE, RAYMOND		
330	BEAR, MICHAEL J		
333	FLEISHMAN, ERNEST B		
336	HANSEL, JAMES		
337	BEE SYSTEMS		
	BYRNE, THOMAS		
	EAGLE BAY COMPUTER SVC		
	J M APPRAISAL		
	TISO, MARY T, RL EST		
338	MCLEOD, B H		
341	OLSENECKER, BRADLEY		
343	BRAUN, GEORGE E JR		
344	WAHRENBURG, WALTER		
346	HOLT, GEORGE A JR		
347	KREPPEIN, DONALD U		
349	HELM, ROBERT A		
350	ST SAVIOURS EPISCOPAL CHURCH		
	ST SAVIOURS NURSERY SCHOOL		
351	ITOH, SHIGERU		
353	BENNER, CHARLES D		
	LOHR, F H III		
355	WEBER, MICHAEL		

370	MOORE, SYDNEY H
374	FOVARGUE, PETER
376	RYAN, TIMOTHY
380	DOWLING, JOSEPH M
	FIKE, MARY
382	DIXON, JOHN M
384	ASHTON, J
390	BAILEY, ROBERT W
392	DAVIDSON, JOHN
394	ADAMS, WILLIAM
396	CROSSMAN, GEORGE
	DEAR, EDWARD P
	STANLEY, JEFFREY
398	NIELSEN, BJORN
400	DIPPY, GEORGE B
401	MCKEITHEN, EDWIN T JR
402	HAWKSBY, DAVID
	HYDROCARBON PRODUCTS CO
	MORGAN, GREGORY T
403	WILKINSON, ERIC
404	LAURENCE S LOREFICE MD
	LOREFICE, L S
406	HOMECORP
407	MURDOCK, ROBERT J
408	LANG, F B
409	BOWEN, ROBERT
410	INTRATER, J
411	CARLSON, DOUGLAS
413	STRATEMAN, CHARLES
414	PARKER, EILEEN M

#### **W END AVE 1995**

3	CHRISTOPHER FOUNTAIN
	DAVID SHIELDS
	DOYLE K CHAPAR
	FINANCIAL SERVICES
	FRANCES GINSBERG PHD
	GEORGE N CHAPAR PHD
	HALBRECHT & CO OF CONNECTICUT
	JACOBS, ROBERT L
	JOHN F CASSIDY
	LEVEN, LEN
	MARLOW & SHIELDS
	ROBERT L JACOBS
	ROSE BAZAKAS PHD
	SAYEGH, MIRIAM H
	STANWYN GROUP INC
	SUTTON & PARTNERS
5	SALOP, B D
7	HAMILTON, A D
8	A RICHARD TOMANELLI PHD
O	
	ARNOLD B KORVAL MD
	BURTON RUBIN MD
	DANIEL SCHMITT MD
	DONALD A POGODA DDS
	GREENWICH PEDIATRICS ASSOC
	INNES JAMES MD
	JAMES INNES MD
	JAYNE F PINCUS MD
	OLD GREENWICH MEDICAL ASSOC
	RUBIN, BURTON
	STEPHEN H LEWIS JR MD
9	CACCIARI, JACQUES
10	BOBOWICZ, JAY
11	BEUDERT, MICHELE
	RICHARD, ADAM
14	HOWARD, RUSS
14	OBRIEN, LAUREEN
	•
4-	RYAN, M
15	BEALER, R W
	STIX, L A
16	IVARSSON, JAN
17	LAFLECHE, M
18	KELLY, GEORGE J
	WATTS, V P
19	HANSEN, C K JR
20	KELLEY, EDWARD H JR
	MURDOCH, H W
21	FIGNAR, EUGENE M
22	FELGER, G H
24	KAPLAN, DAVID E
26	OCCUPANT UNKNOWNN

W END AVE 1995 (Cont'd)

		WENDAVE	1995	(Cont a)
28 30 38	CROUCH, JOHN B OCONNOR, M B PRESBYTERIAN CHU	RCH		

#### **EDGEWATER DR 1992**

5	SANOVIC, R N
6	LEARY, ROBERT E
7	LANE, MICHAEL L
9	MONTGOMERY, PHILIP T
10	CARTER, C M
11	FORESTER, RICHARD
12	KERNER, JOHN C
13	HUDOCK, B P
15	EDGEWATER ARCHITECT
16	SEAGRAM, VIVIAN
19	RINGER, RANDY
21	KARAFFA, MICHAEL
24	ABBETT, MURIEL R
25	HOLMES, ROBERT S
32	WELLER, THOMAS P
34	DAY, RICHARD D
35	HARVEY, M
	MCGINTY, PATTEN L
36	SANDREUTER, W
37	STEEN, ELLEN J
39	DIPAOLA, EUGENE F SR
40	ROSE, N
45	LINSKEY, PATRICK
47	LOCKWOOD, ELVIN
49	LIGHTHILL, AGNES M
51	CLOUGH, MICHAEL
53	CONNAL, C
	STERNE, HILLARY
55	ALEXANDER GAIL MD
	ALEXANDER, GAIL
	SHIRAPORI, KENJI
65	SAVERINE, BRUCE E

S END CT 1992

	S END CI	1992	
5	FAY, KEVIN M		
	MCCULLOUGHFAY, M		
9	ABBOTT, JAMES J		
11	WOYTOWICZ, JOHN		
15	PARSHALL PHOTOGRPHY		
	PARSHALL, RICHARD E		
19	MAXWELL, TIM		
23	PARKER, F W		

#### SOUND BEACH AVE 1992

27	JACOBS, CARL
29	HEDRICK, LUCY
32	DICHRISTINA, MICHAEL
33	FERNOW, L
	TURNER, LEROY
35	WINTHROP, BAYARD
36	MARINER, THOMAS H
37	RAFFERTY, MARY J
38	SCHOLTES, PAUL J
43	RAFFERTY, MARY J
44	OGILVY, M G
45	QUINN, CECILIA
	SLINK, WILLIAM
47	HOBBS, WILFRID N
48	BEGOLE, FRED H
50	BACON, E M
51	DEGRAY, CLYDE P
52	POHL, HENRY
53	BAIRD, JERRY P
55	MORELLI, ROBERT A
56	MULARONI, CARLO
57	LINN, BERNARD
58	GLOVER, B
64	SARLOS, JERRY
65	ENVIRMNT SITE DVLPR
67	FERRIS, GEORGE B
	MOUGHTY, JOHN
68	BOND J SEPTIC SVC
	MARENBACH, CHRIS
72	PALMER, HAROLD J JR
76	OHRING, PETER
	RATHBUN, MERRILL H
77	NARDI, L
80	PUCKETT, K
83	MCINTOSH, SCOTT
90	LIBRARY
	PERROT MMRL LIBRARY
92	FITZGIBBON, P
94	LANGMACK, SCOTT
106	COLEGROVE, SARAH
100	VOGT, RICHARD
108	BINNEY J MML PARISH
100	FIRST CONGRGTL CHUR
127	GROUT, THOMAS E
127	JOHNSON, G V
131	LOVEJOY, ALLEN P
132	POTTER, STUART M
133	EILERT, EDWIN
133	HARRINGTON, RAY H JR
137	PARISI, VICTOR S
13/	FAMOL VICTOR O

		,
141	CHERIAN T C MD	
	HOMEOPATHIC RESRCH	
	MIGLIANO, ELAINE	
142	BARTON, SCOTT C	
143	DOMECQ IMPORTERS	
	EQUITY DVLPMNT	
	ONLY LEASING	
	ONLY LEASING INC	
144	COLLINS, CAROL H	
	LEE, TONY J	
146	BASKIN ROBBINS	
140	BRAUN THOMAS F&ASSC	
	BRIGHTON CLEANERS	
	GATES J L S ASSOCS	
	OPSIS INC	
	PEOPLE'S BANK	
	PEOPLES BANK	
	SWEDISH TRADE CNCL	
	THALHEIM PETER	
	THALHEIM PETER A	
	VIDEO TRAX INC	
148	TRACKS RESTR	
151	KORDAS TREE SERVICE	
	OLD GRNWCH TENNIS	
176	MOORE & EGERTON	
	OLD GREENWICH OFC	
177	AUDIOCOM	
	AVALON BAY FOODS	
	AVALON-NUKA INT'L	
	INDEPENDENT PLANNG	
	LAKE PARTNERS INC	
	NUKA USA INC	
	OH GEE TOYS INC	
	ORGANIC GOURMET	
	OVERSEAS DEVELOPMNT	
	PACE MARKETING SYS	
	PILOT ROCK ADVISORS	
	PILOT ROCK INVSTMNT	
	ROBTOY INC	
470	VANLEER PLASTICS BV	
178	ARCURIS DELI	
	DELI & PIZZA	
	OLD GREENWICH DELI	
180	OLD GRNWCH SPORT SP	
182	ADAMS R CHRISTOPHER	
	AMERICAN INTERMEDTN	
	OLD GREENWCH DENTAL	
	OLER WILLIAM H &ASO	
	OSANN RICHARD	
	PANACHE	

	, , , , , , , , , , , , , , , , , , ,
182	PRIMO COMMUNICATION
102	
	PRIMO NEWSERVICE
	RONGO RICHARD R DDS
	STRAIT A V JR DDS
	TAYLOR LAWLOR GROUP
	WONG GARRICK F DMD
183	BOLES A M
	BOLES, AMBROSE W
184	LEFT OF THE BANK
185	FONES B
	GARDEN CATERERS
	MAGUIRE D C
	MAGUIRE, D C
	SMITH HEKKER&COLLIN
	SOFTWARE STRATEGY
	THATCHER&LLOYD LTD
186	ARC RESIDENTIAL SVC
187	COX ASSOCIATES RLTR
	MARTIN KENT ASSOCS
	SANDPIPER THE
	SCHACHNER, GERALD
	SEWING UNLIMITED
188	GATEWAY TRAVEL
	HOME OIL CO THE
	OLD GRNWCH ORTHODON
	WONG GARRICK F DMD
189	GREATER PROPERTIES
	HUNT JOSEPH P OFC
	PALMER S P & SON
190	KRAUSE ROBERT G
	UNION TRUST CO
191	RUMMAGE ROOM THE
193	ODISEOS DEMETRI
100	ODISEOS, DEMETRI
195	OLD GREENWICH LIQUR
197	LAKES DRUG STORE
101	OLD GREENWICH LAKES
199	CAFE DU BEC FIN
133	LE BEC FIN
	LEBEC FIN
	MARVEL ASSOCIATES
	RUTHERFORD ASSOC
	RUTHERFORD INC
	RUTHERFORD JOYCE
200	CARROLL W N ATTY
200	CUSTOM REAL EST SVC
	GREENWCH REAL EST
	GREENWICH REAL EST
202	IMAGE CENTER INC
202 204	VISIBLE CHANGES
20 <del>4</del>	VIOIDEE OF IANGEO

	(2.2.2.7)
205	JOHN MACKEYS SV STA
	MACKEYS JOHN MBL SV
206	CONN BANK & TRUST
	CONNECTICUT BANK
	FLEET BANK
210	BOREAN ASSOCS INC
	JK DESIGNS
	RIVERSIDE ASSOCS
	SHERMAN M S MD
	SHERMAN MICHAEL MD
	SOUND BEACH CREATVE
212	CARE CENTER THE
	KERRS VLG PHARMACY
	OLD GREENWCH PHAR
	OLD GRNWCH PHARMACY
	VILLAGE PHARMACY
214	STEWART'S MARKET
220	ANGIES GREEK SPECLT
	COLONIAL INN
	VISCARDIS COLNL INN
228	CURRY D W & CO
	CURRYS SHADE SHOP
230	SAMS PACKAGE STORE
232	OLD GREENWICH FLOWR
234	HELGESON, LARS E
235	BOOKSTORE
	OLD GREENWCH BKSTRE
	THORNHILL GALLERY
236	SUNSPORT INC
	SUNSPOT INC
237	ELEGANCE NAIL
	OLD GREENWICH BKSTR
239	SOUND BEACH SPRTSWR
240	MEYER, SUSAN J
242	ACTION ARTS PHOTO
	ZIMMERMAN RICK
	ZIMMERMAN, RICK
244	VILLAGE EWE THE
246	ABRAMS, TIMOTHY
	UHLMAN, JAMES N
248	COPPER LANTERN THE
	WILLIAMSON FRED
	WILLIAMSONS INC
250	NEW ENGLAND SHOP
	REAGAN BARBARA W
	REAGAN, BARBARA W
252	ALI, BASHAN
	NOUH, MAGDY
254	YOUNG MOTHERS
255	GRANCENTRAL MARKET

		 (Some a)
256	LOCAL TAILORS	
257	DOYNE, NINA	
	ROTH, ALBERT J	
258	DOLPH, ANDREW	
259	OFF CENTER BARBER	
	ROSEMARY'S	
260	GREENWICH FED SVNGS	
261	BENNETT JEWELERS	
	BENNETT JWLRS INC	
263	PACKAGES PLUS INC	
	TRANSLEGAL EXPRESS	
264	SOUND BEACH AUTO SV	
	VILLAGE CHEVRON THE	
268	FEINSOD HARDWARE CO	
	OLD GRNWCH HDWR CO	
	VILLAGE WALLPAPER	
	WATTS HARDWARE	
269	SHUTTLEWORTH, ALBERT V	
271	BABANIOTIS, D	
	FALCO MATT PLUMBING	
	PEREIRA, M	
272	VILLA EAST	
276	CONCERT TICKETS	
	H B I HABERMANN	
	HAMERSKI, JOHN W	
	KATZ, EVAN	
278	ARMSTRONG P RL EST	
	BLAIR JAMES F	
	BOGDAN DUBBY RL EST	
	BRODERICK CAROLYN	
	CAMERON PATRICIA	
	CHAMANDY JACQUELINE	
	CRICHTON BARBARA J	
	CURTIS ASSOC RLTRS	
	CURTIS ASSOCIATES	
	CURTIS ROBERT S	
279	ANZALONE T DDS	
	BENDER A D CO	
	BROWN JOSEPH E MRS	
	CHARD HILARY RL EST	
	CLEVELAND D & A CO	
	COFFIN R H MRS JR	
	CROSSMAN G W MRS	
	DERLETH RITA	
	DINMORE ROBT G DMD	
	FELICELLA VINCENT	
	FOUNTAIN GIDEON	
	GELB LUCY RL EST	
	HENRY CLAIRE	
	HOMECORP	

	,
279	ILARDO ANTHONY DDS
	JACKSON JOHN DMD
	PITT WILLIAM
	ROSEMONT PROPERTIES
000	SMICK ANDREW H DR
280	OLD GRNWCH TAILORS
282	ALBONIZIO, D
284	THIBAULT DAVID J DR WHITTLE E J DR DDS
	WHITTLE E J DR DDS WHITTLE, ERNEST J
285	OLD GREENWICH SCH
200	OLD GREENWICH SCHL
	REGISTRAR OF VOTERS
286	PAFFIDO, WILLIAM
293	ALBERTSON MEMRL CH
295	PETERS, C
296	ABDELNOUR, EDWARD D
	RAFFAELE F J MD
	RAFFAELE, FRANK J
298	LYNCH, MICHAEL
300	MACHIDA, H
302	RUSSELL, HAROLD G
304	LEE, STEVEN A
305	PIERCE, THOMAS J
310	HARRIS, JOHN C
311	PORUBSZKY, JOZSEF
312	SOTZING, JAMES H
313	MILLER, F H
314	GAANDERSE, RENE
317	CASTILLO, JOHN G
318	BENINCASA, RICHARD
320	RANTA, JEFFREY
321	HOLLERAN, GAYLE
	NAZZARI, MURIEL S
322	CAPLAN, ALAN
323	ARNOLD, DONNA
	CERIO, THOMAS D III
326	SEIBERT, EDWARD
328	NAKAJIMA, ICHIRO
330	WILKEY, JAMES
333	FLEISHMAN, ERNEST B
336	DANSDILL, JOHN J BEE SYSTEMS
337	
338	BYRNE, THOMAS MCLEOD, B H
341	BAKER, CHARLES P
341	OLSENECKER, BRADLEY
	SHERMAN, RUTH
343	BRAUN, GEORGE E JR
344	WAHRENBURG, WALTER
<b>-</b>	

346	HOLT, GEORGE A JR
347	KREPPEIN, DONALD U
349	HELM, ROBERT A
350	ST SAVIOURS CHURCH
	ST SAVIOURS DAY SCH
351	TURANO, LEWIS A
353	BENNER, C D
357	LOCKWOOD, FRANK M
366	LOCKWOOD, W R
374	FOVARGUE, PETER
380	DOWLING, JOSEPH M
	FIKE, MARY
382	DIXON, JOHN M
385	ROBBEN, JOHN
390	BAILEY, ROBERT W
392	OSTENSOE, K A
	SNELL, BART
394	ADAMS, WILLIAM
396	CONWAY, C B
	DEAR, EDWARD P
398	NIELSEN, BJORN
400	DIPPY, GEORGE B
402	HYDROCARBON PRODS
	MORGAN, GREGORY T
	PITMAN, F H
404	LOREFICE L S MD
	LOREFICE, L S
406	KAGAN, JOEL H
407	MURDOCK, ROBERT J
408	LANG, F B
409	BOWEN, ROBERT
410	INTRATER, J
411	CARLSON, DOUGLAS
414	PARKER, EILEEN M
2589	WILLIAMSON, MARK

#### **W END AVE 1992**

3 **ACUPUNCTURE** ADOLESCENT&FAM ASSO **BAZAKAS ROSE PHD** CHRISTOPHER F EISENBERG DEBRA CSW FOUNTAIN C C GINSBERG F PHD **GOLDRICH ANDREW PHD** H & D IMPORTERS INC HARRIS ACUPUNTURE JACOBS ROBERT L JACOBS, ROBERT L KANE PATRICIA ATTY MARLOW & SHIELDS MCBRIDE & CO STAMLYN MAIL MRKTNG STAMLYN PUBLISHING STANWYN GROUP INC STEVE WAXMAN CO INC 5 NASH, B D 7 HAMILTON, A D 8 CASS ALISON M MD **HYPNOSIS & CONSELIN INNES JAMES MD INNES JAMES W MD** KORVAL ARNOLD B MD KROWITZ ELIZABETH Z KROWITZ, E Z LEWIS S H JR MD MCCOLLOM ALAN B DR OLD GREENWICH MEDL PINCUS JAYNE F MD POGODA DONALD A DMD **RUBIN BURTON MD** RUBIN, BURTON SCHMITT DANIEL MD SIEFERT F E MD PC TOMANELLI A R DR 9 CACCIARI, JACQUES 10 BOBOWICZ, JAY 11 BEUDERT, MICHELE RICHARD, ADAM 14 GOLDBERG, WENDY HANNIGAN, JOHN P SLOBE, W B 15 BEALER, RW STIX, LA 16 IVARSSON, JAN WRIGHT BROS BLDRS 17 DAVIDSON, CS

W END AVE 1992 (Cont'd)

18	KELLY, GEORGE J	
	WATTS, V P	
19	HANSEN, C K JR	
20	KELLEY, EDWARD H JR	
	MURDOCH, H W	
	SANDREUTER, KIM	
21	FIGNAR, EUGENE M	
22	FELGER, G H	
23	BOVA, JOHN W	
26	MORGAN, FRANK	
28	CROUCH, JOHN B	
30	OCONNOR, M B	
38	IMPERIALE, MICHAEL	
	LIGHT INC	
	PRESBYTERN CHURCH	

## **EDGEWATER DR 1988**

FR	VATER DR (OG) OM 301 SOUND BEACH A	V W TO
	AD END ZIP CODE 06870	
5	No Information	
6	The state of the s	637-9839
7	LANE Michael L®	637-9902
9	MONTGOMERY Philip To	637-4812
10		
11		637-1755
3.2	KERNER John Co	
13	No Information TAYLOR Robert B®	627 2461
15	EDGEWATER ARCHITECTS.	698-0226
•	LOCKWOOD DR BEGINS	
17		
18	MECCA William	
19		031-1/31
21		637-4867
	SHERMAN Meg	637-4867
23	SAUVAGE Alain	
24		
24		637-3248
27	HOLMES Robert Se	637-3419
27		
27	SCHWARTZ Wendy H	
30	RIPPEL Genevieve F@	637-1496
32	No Information	
33	SMITH Melvin O Rev®	637-2115
34	No Information McGINTY Donald P	
35 35	McGINTY Lois®	637-2322
	McGINTY Shawn	
36	SANDREUTER William®	637-7919
37	STEEN James K@	637-2026
	MORTIMER DR BEGINS	
40	Street, Street	
40	HEUSTED DR BEGINS	
	Contraction as present delical angular and them.	
45	LINSKEY Patrick®	
47	LOCKWOOD Elvin E Jr	
49	LIGHTHILL A M	
49	POTTER William Ho.	637-1091
51	LOHMAN Laurence®	637-2702
53	No Information	
55	No Information	
	HENDRIE DR BEGINS	
65	KRALOVEC William	698-0879
65		
65		

S END CT 1988

	3 LND C1	1000
	1988 U S WEST Market	ting Resources Co
SOUTH	CROSSWAY (OG) (	Cont)
000111	MIDDLE WAY ENDS	voilty
2		1 53 4000
7	MANRIQUEZ Alvaro	637-4909
	COVE RD CROSSES	
	COAE ND CHOSSES	
-		
SOUTH	END CT (OG)	
	DM 28.5 WEST END AV	S TO DEAD
ENI	D ZIP CODE 06870	CINO
	PALMERS ISLAND BE	
	FAY Kevin M	637-4294
	No Information No Information	
	PARSHALL DICK	
-	PHOTOGRAPHY	637-5109
15	PARSHALL Richard E.	637-9262
19	ELLIOTT Barbara	637-9334
	ELLIOTT William Ro	
	PARKER Frederic W	
	JONES David W	
۵	JUNES HARD LA	
SOUTH	NEW	
	DM 45 N WATER E TO	AC UENDY
	CODE 06830	40 HERRI
	No Information	
	BLISKA Anna GO	531-1814
10	BLISKA Edward	
10	BLISKA Eleanor	531-1814
10	HECKER Raymond J	531-5635
16	BEAVER Claude T®	531 0122
17	GASPARRINI William	
	WAST ANTITUT WORDS.	
SOUTH	DADK AV (OC)	
	I PARK AV (OG) OM 7 LOCKWOOD AV S	TO DEAD
	D ZIP CODE 06870	TO DEAD
	PORTER John E Jro	637-1652
	SHULTZ Calvin Richard	
53	SMITH John Jo	637-2839
	SCHIRLING Martin	
	BUKOWY Jennie Jo	
58	GRAVES Helen M	637-4893 B 637-0806

## SOUND BEACH AVE 1988

	- DE/(U11/(VE
	00 (ofc:CARROLL WILLIAM NATHANIEL 637-772)
21	WILLIAM NATHANIEL
20	HAIRDESIGNERS INC
	SERVICE STATION
20	06 No Information
20	FIRE DEPARTMENT622-3974
21	
21	S MD
21	2 KERR'S VILLAGE PHARMACY, 637-0593 4 STEWART'S SUPER
22	S MD 637-0057 CUFF'S LUNCHEONETTE 637-0110 RERR'S VILLAGE PHARMACY 637-0593 STEWART'S SUPER MARKET INC 637-1741 AMGIE'S GREEK SPECIALTIFE 633-0307
22	SPECIALTIES 637-0367
22	SPECIALTIES
22	8 CURRY'S SHADE SHOP 637-3668 0 SAM'S PACKAGE STORE 637-1049
23	SHOP THE
23	SHOP THE 637-0492 4 HELGESON Earl 637-3548 4 HELGESON Sverre H 637-3548
23	6 No Information 7 BOOKSTORE OF
23	7 GALLAGHER S 637-5106
23 23 23 24	9 ROSE MARIE'S SHOES INC
24	Z ACTION ARTS
241 241 241	PHOTOGRAPHY 637-2685 2 ACTION PHOTOGRAPHY 637-0645 2 ACTION VIDEO 637-0645
247	PHOTO LAB MULTI-VISION
244	CORPORATION THE 637-4087 No Information
246	No Information UHI MAN J N 637-2647 COPPER LANTERN THE 637-2553 WILLIAMSON FRED & SUE INTERIOR DECORATORS 637-3553
240	INTERIOR DECORATORS 637-3553
248 250 250	
250	
252 254	WILLIAM HAROLD
256	LOCAL CLEANERS
257	& TAILORS 637-9752 STEVENSON A Elizabeth 637-1452
258 259 259	WILLIAMSON Mark 637-8264 GOOD EARTH THE 637-7774 OFF CENTER BARBER SHOP 637-1161
259	(ofc)SCHOYER DOREEN
261 263	BENNETT JEWELERS INC637-0217
264 264	OLD GREENWICH CHEVRON 637-0420
268	SERVICE INC
268	HOME CENTER 4.37, 3641
269 271	FEINSOD HARDWARE CO
271	BABANIOTIS Demetrois 637-1640
271	WILLOX Alexander
276 278	CURTIS Evelyn S Mrs 637-4430 CURTIS ASSOCIATES
278	CURTIS Evelyn S Mrs 637-4390 CURTIS ASSOCIATES INC REALTORS 637-4581 Loft ACTON LOUISE 637-4581 Loft ARMSTRONG PAMELA B 637-4581 Loft ARMSTRONG PAMELA B 637-4581 Loft ARMSTRONG PAMELA B 637-4581
278 278	
278	(ofc)BOGDAN DUBBY 637-4581 (ofc)BRODERICK CAROLYN 637-4581 (ofc)CAMERON PATRICIA 637-4581
278 278	(ofc)CHAMANDY
278 278	JACQUELINE 637-4581 (of: EURTIS ROBERT S 637-4581 (of: HENKES NANCY T 637-4581
278 278 278	lofc McCARTHY GRACE D 637-4581
279	COLEMENTS NAMEY T 637-4581  LOTE MACCARTHY GRACE D 637-4581  LOTE MACRATHY GRACE D 637-4581  CLEVELAND DUBLE & ARNOLD CORP PEAL TOPS 427-3620
279	HYDROCARBON PRODUCTS
279 279 279	CO INC
279	(of CCHARD HILLARY 637-1620 (of CCOFFIN RALSTON MRS 637-1620 (of CCROSSMAN GEORGE
279	W MRS
279	(ofc)DINMORE ROBERT DMD. 637-3102 (ofc)DUGAN B J MRS. 637-1620
279 279 279 279 279	(ofc)HENRY CLAIRE 6
	E MRS
279	(ofc)MOGER DANIEL W MRS637-1620 (Cont.)
	(COIIL)

Johnson's City Directory

#### SOUND BEACH AVE 1988

173	
COUNT	BEACH AV (OG) (Cont)
279	(ofc)POPE RICHARD L637-1620
279	(ofc)SMICK ANDREW H DDS637-2027
280	OLD GREENWICH TAILORS
200	& CLEANERS637-0038
280	GIBBONS N637-9937
280	(#1)LABERTRANDIE Emery J. 637-5046
282	ALBONIZIO Dominick J®637-2950
284	(ofc)THIBAULT DAVID
201	J DMD637-0007
284	(ofc)WHITTLE ERNEST
201	
285	J DDS
286	PAFFIDO William637-3864
292	No Information
293	ALBERTSON
	MEMORIAL CHURCH637-4615
295	No Information
296	ABDELNOUR Edward D637-9596
296	(ofc)RAFFAELE FRANK J MD. 637-0692
298	LUKASON Vincent & Sayre®637-0461
300	No Information
0.000	EDGEWATER DR BEGINS
202	RUSSELL Carol A637-9832
302	RUSSELL Harold G®
302 304	No Information
	PIERCE T J637-8248
305 306	DUCHAMP Patrick H698-0171
	HARRIS John C®637-3865
310 310	HARRIS John C Jr637-3865
311	PORUBSZKY Jozsef®637-8785
312	SOTZING Steven R
313	No Information
314	GAANDERSE Rene®637-7950
315	FERGUSON J E
316	MILLER C D
317	MEANEY E Robert®637-5513
	WILLOW LN BEGINS
220	1. See See See See See See See See See Se
318	BENINCASA Richard637-7967
	LOCKWOOD AV BEGINS
320	MILLER Bruce R®637-8405
320	MILLER Jon637-8405
	NAZZARI Muriel S®637-2656
321	NAZZARI Richard637-2656
The state of the s	No Information
323	0'BRYAN Helen C®637-0312
	CHERRY LN BEGINS
326	SEIBERT B637-9101
328	NAKAJIMA Ichiro637-8694
329	No Information
330	McKEOWN Stanley A®637-0435
333	FLEISHMAN Ernest B
336	DANSDILL John J®
337	(res)BYRNE Thomas J⊕637-4307
338	McLEOD Dorothy S Mrs®637-1422
-	SHORELANDS PL BEGINS
243	
341	(res)BAKER Charles P®637-9031
	RAYMOND ST ENDS

#### **W END AVE** 1988

					COCCIPINCUS JAYNE F MD PhD  CHOPPOGODO DONALD A DI OFCISCHMITT DANIEL MD PC. COFCISCHMITT DANIEL MD PC. COFCISCHMITT DANIEL MD PC. RICHARD PHD. RICHARD PHD. BOBOWICZ Jay MCCORMICK R Bruine MUNTER James. (rear)SLOBE Wilhelman Be BEALER Ronald W. STIX L A. No Information	THE RESERVE
WEST E	LM (Cont)			8	LOTE PINCUS JAYNE F	
25	(#4G)MANNLE Ursuk	a M6	61-8452	9	MD PhD	637-5406
25	(#4J)SEARS A M	ries W R	61-5160 60-6455	8	(ofc)SCHMITT DANIEL	MD, 637-0554
25	(#5BILANGLEY Patr	icia A Mrs. 8	69-8972	19	MD PC.	637-5406
25	145C KARROLL Flore	nce8	69-5079	8	(ofc)SIEFERT FREDERIC E	
25	(#50)COLSEY John 1	N Jr8	69-8872	8	(ofc)TOMANELLIA	637-5406
25	(#5E)DeWEERDT Et	hel Gb	61-7641		RICHARD Pho	637 0346
25	(#5HM:GFADY Mars	Daret V B	69-8969	9	No Information	1020
25	(#6A)BURGER Dougl	as H8	69-1588	10	BOBOWICZ J.	637-4439
25	(#6D)CARUSO S F	6	61-8953	10	MCCODMICK D D	637-1691
25	(#6E)WOODS Frank	J Jr6	61-8512	14	HUNTER James	637-056
25	LACHITHTTIE T	inor F	69.7147	14	(rear)SLOBE Withelmina Be	637-0494
10	DENEDICT DI DE	CINC	02-1141	15	BEALER Ronald W	637-7891
440	BEMEDICI PL DE	dires	22 1701	15 16	Mo Information	637-7891
40	Depai Ma Despuso	10	22-1/01	17	LANE AL	637,206
40	& COMPANY	8	69-5165	18	KELLY George J®	637-231
40	GREENWICH HARBO	R		18	KELLY John	637-231
-	VIEW CONDOMINIU	М	61-8539	19	DYFR Ken	637-0264
40	CONDOMINUMS		51-5784	19	HANSEN Christian K Jre	637-3120
40	HARBOR VIEW REA	LTY 6	61-8539	19	HANSEN Dean	637-312
40	ALBRACHT Joseph J	t	29-3450	19	HANSEN Drew	637-3120
40	ALONZO M J		869-0772	20	SANDREUTER Edwards	637-509
40	BERGER B G		22-0644	20	SANDREUTER Richard F	637 500
40	BUNSTING Charles	N	29.0671	20	(rear)MURDOCH Hugh We	637-023
40	DeFRUSCIO R A	3	369-5165	20	(rear)MURDOCH Timothy W	637-023
40	DONNER F GO		25-0278	20	FIGNAR FUNCTION	637-023
40	DOSCHER C M		22-1390	21	FELGER Gentleen Man	637-983
40	FRANTZ William F		569-1525	23	BOVA Jeffrey S	637-260
40	CRICG Print Kan	·	61.0835	23	BOVA John W®	637-260
40	HELLER Charles W		869-9429	24	No Information	
40	KANNEGEITER J		529-2346	26	No Information	
- 40	KMETZGER Edwin		529-4384		SOUTH END CT BEGIN	15
40	KOTECKI L		561-3246	30	ALFANO David	637-054
40	LI David		M1-4650	30	POESO VIEDIAN CHIESE	
40	LI Fred®		661-4650	20	OLD GREENWICH	637-364
40	MASCIOLI Fred		529-1169		ARCH ST FNDS	2. 200
40	MILLER Harry L Dr.		661-1257		THE ST LINES	
40	MONTGOMERY Barr	y	522-1781	-		
40	MUUKE Robert W		20.0545	WEST E	ND CT (OG)	
40	NOI AN Restrice		M1-8737	FRO	M WEST END AV NE &	NW TO
40	PARSONS Helen D®		(42 0401	DEA	D END ZIP CODE 0687	0
			1065-100			
40	RICKMAN Felicia		522-1729	1	No Information	£27 045
40 40	RICKMAN Felicia		622-1729 625-0278	3 5	No Information SAUNDERS D Morgan	637-845
40 40 40	RICKMAN Felicia ROSLER N SETTLE N R		622-1729 625-0278 869-7976	1 3 5 5	No Information SAUNDERS D Morgan CROSSMAN Bud® CROSSMAN Richard P®	637-845 637-423 637-423
40 40 40 40	RICKMAN Felicia ROSLER N SETTLE N R SHERMAN E SHERMAN M.		622-1729 625-0278 869-7976 622-1957	1 3 5 5 5	No Information SAUNDERS D Morgan CROSSMAN Bud® CROSSMAN Richard P® CROSSMAN Richard T®	637-845 637-423 637-423 698-010
40 40 40 40 40	RICKMAN Februa	rt	622-1729 625-0278 869-7976 622-1957 622-1957 622-5914	1 3 5 5 5 7	No Information SAUNDERS D Morgan	637-845 637-423 637-423 698-010
40 40 40 40 40 40 40	RICKMAN Feicia ROSLER N SETTLE N R SHERMAN E SHERMAN M SIVERTSSON Lenna TIMMS Douglas S40	ırt	622-1729 625-0278 869-7976 622-1957 622-1957 622-5914 869-6537	1 3 5 5 5 7	No Information SAUNDERS D Morgan	637-845 637-423 637-423 698-010
40 40 40 40 40 40 40	RICKMAN Felicia ROSLER N SETTLE N R SHERMAN E SHERMAN M. SIVERTSSON Lenna TIMMS Douglas S.W. WILMOT Clifford RO	ırı	622-1729 625-0278 869-7976 622-1957 622-1957 622-1957 622-5914 869-6537 869-7472	1 3 5 5 5 7	ITEAT/SUDE WINEHMAN BEALER RONAID W STIX L A NO Information LANE AI. KELLY George J® KELLY John WATTS Vera P® DUFER KIM. HANSEN Christian K Jr® HANSEN Christian K Jr® HANSEN Christian K Jr® HANSEN Christian K Jr® HANSEN Drew SANDREUTER Kimberty A SANDREUTER Kimberty A SANDREUTER Richard E (rear IMURDOCH Tranchty W (rear IMURDOCH Tranchty W (rear IMURDOCH Tranchty W (rear IMURDOCH Tranchty W FELGER Geoffrey H® BOVA John W® NO Information	637-845 637-423 637-423 698-010
40	RICKMAN Felicia ROSLER N SETTLE N R SHERMAN E SHERMAN M SIVERTSSON Lenna TIMMS Douglas S& WILMOT Clifford RG YANG Robert®	ırı	562-1729 622-1729 625-0278 869-7976 622-1957 622-1957 622-5914 869-6537 869-6537 869-7472 625-0636	FRO	M 214 BEDFORD RD N	W AND W
40 40 40 40 40 40 40 40 40 40	(ofc)DePALMA R P.		661-7401 622-1729 625-0278 869-7976 622-1957 622-1957 622-5914 869-6537 869-7472 625-0636 869-5165	FRO	M 214 BEDFORD RD N	W AND W
40 40 40	(ofc)DePALMA R P. (ofc)GASIOROWSKI C MD	HENRY	625-0636 869-5165 661-7546	FRO	M 214 BEDFORD RD N	W AND W
40	VANG Robert®	HENRY	625-0636 869-5165 661-7546	FRO	M 214 BEDFORD RD N OND NICHOLS LN TO I CODE 06831 PRATT Richard	W AND W DEAD END 869-655
40 40 40	YANG ROBERTO  (ofc)DEPALMA R P.  (ofc)GASIOROWSKI  C MD  (ofc)GASIOROWSKI  E MD	HENRY	625-0636 869-5165 661-7546 661-7546	FRO	M 214 BEDFORD RD N OND NICHOLS LN TO I CODE 06831 PRATT Richard L	W AND W DEAD END 869-655 869-771
40 40 40 40	YANG ROBERTO (OFC)DEPALMA R P. (OFC)GASIOROWSKI C MB (OFC)GASIOROWSKI E MD (#1E)CARROTT Joh	HENRY MICHELE	625-0636 869-5165 661-7546 661-7546 869-2632	FRO	M 214 BEDFORD RD N OND NICHOLS LN TO I CODE 06831 PRATT Richard L ROTH Albert M NICHOLS RD BEGINS	W AND W DEAD END 869-655 869-771
40 40 40 40	YANG ROBERTO (OFC)DEPALMA R P. (OFC)GASIOROWSKI C MB (OFC)GASIOROWSKI E MD (#1E)CARROTT Joh	HENRY MICHELE	625-0636 869-5165 661-7546 661-7546 869-2632	FRO	M 214 BEDFORD RD N OND NICHOLS LN TO I CODE 06831 PRATT Richard L	W AND W DEAD END 869-655 869-771
40 40 40 40 40 40 40	YAMG Robert®  (ofc) DEPALMAR P.  (ofc) GASIOROWSKI C MO  (ofc) GASIOROWSKI E MD  (#1E KARROTT Joh (#3A) FROST Freder  (#1Lofc) STARK RO	I HENRY I MICHELE	625-0636 869-5165 661-7546 661-7546 869-2632 869-8497	FRO BEY ZIP	M 214 BEDFORD RD N OND NICHOLS LN TO I CODE 06831 PRATT Richard L ROTH Albert M NICHOLS RD BEGINS RAVEN RD BEGINS	869-771
40 40 40 40 40 40 40	YAMG Robert®  (ofc) DEPALMAR P.  (ofc) GASIOROWSKI C MO  (ofc) GASIOROWSKI E MD  (#1E KARROTT Joh (#3A) FROST Freder  (#1Lofc) STARK RO	I HENRY I MICHELE	625-0636 869-5165 661-7546 661-7546 869-2632 869-8497	FRO BEY ZIP	M 214 BEDFORD RD N OND NICHOLS LN TO I CODE 06831 PRATT Richard L ROTH Albert M NICHOLS RD BEGINS RAVEN RD BEGINS	869-771
40 40 40 40 40 40 40	YAMG Robert®  (ofc) DEPALMAR P.  (ofc) GASIOROWSKI C MO  (ofc) GASIOROWSKI E MD  (#1E KARROTT Joh (#3A) FROST Freder  (#1Lofc) STARK RO	I HENRY I MICHELE	625-0636 869-5165 661-7546 661-7546 869-2632 869-8497	FRO BEY ZIP	M 214 BEDFORD RD N OND NICHOLS LN TO I CODE 06831 PRATT Richard L ROTH Albert M NICHOLS RD BEGINS RAVEN RD BEGINS	869-771
40 40 40 40 40 40 40	YAMG Robert®  (ofc) DEPALMAR P.  (ofc) GASIOROWSKI C MO  (ofc) GASIOROWSKI E MD  (#1E KARROTT Joh (#3A) FROST Freder  (#1Lofc) STARK RO	I HENRY I MICHELE	625-0636 869-5165 661-7546 661-7546 869-2632 869-8497	FRO BEY ZIP	M 214 BEDFORD RD N OND NICHOLS LN TO I CODE 06831 PRATT Richard L ROTH Albert M NICHOLS RD BEGINS RAVEN RD BEGINS	869-771
40 40 40 40 40 40 40	YAMG Robert®  (ofc) DEPALMAR P.  (ofc) GASIOROWSKI C MO  (ofc) GASIOROWSKI E MD  (#1E KARROTT Joh (#3A) FROST Freder  (#1Lofc) STARK RO	I HENRY I MICHELE	625-0636 869-5165 661-7546 661-7546 869-2632 869-8497	FRO BEY ZIP	M 214 BEDFORD RD N OND NICHOLS LN TO I CODE 06831 PRATT Richard L ROTH Albert M NICHOLS RD BEGINS RAVEN RD BEGINS	869-771
40 40 40 40 40 40 40	YAMG Robert®  (ofc) DEPALMAR P.  (ofc) GASIOROWSKI C MO  (ofc) GASIOROWSKI E MD  (#1E KARROTT Joh (#3A) FROST Freder  (#1Lofc) STARK RO	I HENRY I MICHELE	625-0636 869-5165 661-7546 661-7546 869-2632 869-8497	FRO BEY ZIP	M 214 BEDFORD RD N OND NICHOLS LN TO I CODE 06831 PRATT Richard L ROTH Albert M NICHOLS RD BEGINS RAVEN RD BEGINS	869-771
40 40 40 40 40 40 40	YAMG Robert®  (ofc) DEPALMAR P.  (ofc) GASIOROWSKI C MO  (ofc) GASIOROWSKI E MD  (#1E KARROTT Joh (#3A) FROST Freder  (#1Lofc) STARK RO	I HENRY I MICHELE	625-0636 869-5165 661-7546 661-7546 869-2632 869-8497	FRO BEY ZIP	M 214 BEDFORD RD N OND NICHOLS LN TO I CODE 06831 PRATT Richard L ROTH Albert M NICHOLS RD BEGINS RAVEN RD BEGINS	869-771
40 40 40 40 40 40 40	YAMG Robert®  (ofc) DEPALMAR P.  (ofc) GASIOROWSKI C MO  (ofc) GASIOROWSKI E MD  (#1E KARROTT Joh (#3A) FROST Freder  (#1Lofc) STARK RO	I HENRY I MICHELE	625-0636 869-5165 661-7546 661-7546 869-2632 869-8497	FRO BEY ZIP	M 214 BEDFORD RD N OND NICHOLS LN TO I CODE 06831 PRATT Richard L ROTH Albert M NICHOLS RD BEGINS RAVEN RD BEGINS	869-771
40 40 40 40 40 40 40	YAMG Robert®  (ofc) DEPALMAR P.  (ofc) GASIOROWSKI C MO  (ofc) GASIOROWSKI E MD  (#1E KARROTT Joh (#3A) FROST Freder  (#1Lofc) STARK RO	I HENRY I MICHELE	625-0636 869-5165 661-7546 661-7546 869-2632 869-8497	FRO BEY ZIP	M 214 BEDFORD RD N OND NICHOLS LN TO I CODE 06831 PRATT Richard L ROTH Albert M NICHOLS RD BEGINS RAVEN RD BEGINS	869-771
40 40 40 40 40 40 40	YAMG Robert®  (ofc) DEPALMAR P.  (ofc) GASIOROWSKI C MO  (ofc) GASIOROWSKI E MD  (#1E KARROTT Joh (#3A) FROST Freder  (#1Lofc) STARK RO	I HENRY I MICHELE	625-0636 869-5165 661-7546 661-7546 869-2632 869-8497	FRO BEY ZIP	M 214 BEDFORD RD N OND NICHOLS LN TO I CODE 06831 PRATT Richard L ROTH Albert M NICHOLS RD BEGINS RAVEN RD BEGINS	869-771
40 40 40 40 40 40 40	YAMG Robert®  (ofc) DEPALMAR P.  (ofc) GASIOROWSKI C MO  (ofc) GASIOROWSKI E MD  (#1E KARROTT Joh (#3A) FROST Freder  (#1Lofc) STARK RO	I HENRY I MICHELE	625-0636 869-5165 661-7546 661-7546 869-2632 869-8497	FRO BEY ZIP	M 214 BEDFORD RD N OND NICHOLS LN TO I CODE 06831 PRATT Richard L ROTH Albert M NICHOLS RD BEGINS RAVEN RD BEGINS	869-771
40 40 40 40 40 40 40	YAMG Robert®  (ofc) DEPALMAR P.  (ofc) GASIOROWSKI C MO  (ofc) GASIOROWSKI E MD  (#1E KARROTT Joh (#3A) FROST Freder  (#1Lofc) STARK RO	I HENRY I MICHELE	625-0636 869-5165 661-7546 661-7546 869-2632 869-8497	FRO BEY ZIP	M 214 BEDFORD RD N OND NICHOLS LN TO I CODE 06831 PRATT Richard L ROTH Albert M NICHOLS RD BEGINS RAVEN RD BEGINS	869-771
40 40 40 40 40 40 40	YAMG Robert®  (ofc) DEPALMAR P.  (ofc) GASIOROWSKI C MO  (ofc) GASIOROWSKI E MD  (#1E KARROTT Joh (#3A) FROST Freder  (#1Lofc) STARK RO	I HENRY I MICHELE	625-0636 869-5165 661-7546 661-7546 869-2632 869-8497	FRO BEY ZIP	M 214 BEDFORD RD N OND NICHOLS LN TO I CODE 06831 PRATT Richard L ROTH Albert M NICHOLS RD BEGINS RAVEN RD BEGINS	869-771
40 40 40 40 40 40 40	YAMG Robert®  (ofc) DEPALMAR P.  (ofc) GASIOROWSKI C MO  (ofc) GASIOROWSKI E MD  (#1E KARROTT Joh (#3A) FROST Freder  (#1Lofc) STARK RO	I HENRY I MICHELE	625-0636 869-5165 661-7546 661-7546 869-2632 869-8497	FRO BEY ZIP	M 214 BEDFORD RD N OND NICHOLS LN TO I CODE 06831 PRATT Richard L ROTH Albert M NICHOLS RD BEGINS RAVEN RD BEGINS	869-771
40 40 40 40 40 40 40	YAMG Robert®  (ofc) DEPALMAR P.  (ofc) GASIOROWSKI C MO  (ofc) GASIOROWSKI E MD  (#1E KARROTT Joh (#3A) FROST Freder  (#1Lofc) STARK RO	I HENRY I MICHELE	625-0636 869-5165 661-7546 661-7546 869-2632 869-8497	FRO BEY ZIP	M 214 BEDFORD RD N OND NICHOLS LN TO I CODE 06831 PRATT Richard L ROTH Albert M NICHOLS RD BEGINS RAVEN RD BEGINS	869-771
40 40 40 40 40 40 40	YAMG Robert®  (ofc) DEPALMAR P.  (ofc) GASIOROWSKI C MO  (ofc) GASIOROWSKI E MD  (#1E KARROTT Joh (#3A) FROST Freder  (#1Lofc) STARK RO	I HENRY I MICHELE	625-0636 869-5165 661-7546 661-7546 869-2632 869-8497	FRO BEY ZIP	M 214 BEDFORD RD N OND NICHOLS LN TO I CODE 06831 PRATT Richard L ROTH Albert M NICHOLS RD BEGINS RAVEN RD BEGINS	869-771
40 40 40 40 40 40 40	YAMG Robert®  (ofc) DEPALMAR P.  (ofc) GASIOROWSKI C MO  (ofc) GASIOROWSKI E MD  (#1E KARROTT Joh (#3A) FROST Freder  (#1Lofc) STARK RO	I HENRY I MICHELE	625-0636 869-5165 661-7546 661-7546 869-2632 869-8497	FRO BEY ZIP	M 214 BEDFORD RD N OND NICHOLS LN TO I CODE 06831 PRATT Richard L ROTH Albert M NICHOLS RD BEGINS RAVEN RD BEGINS	869-771
40 40 40 40 40 40 40	YAMG Robert®  (ofc) DEPALMAR P.  (ofc) GASIOROWSKI C MO  (ofc) GASIOROWSKI E MD  (#1E KARROTT Joh (#3A) FROST Freder  (#1Lofc) STARK RO	I HENRY I MICHELE	625-0636 869-5165 661-7546 661-7546 869-2632 869-8497	FRO BEY ZIP	M 214 BEDFORD RD N OND NICHOLS LN TO I CODE 06831 PRATT Richard L ROTH Albert M NICHOLS RD BEGINS RAVEN RD BEGINS	869-771
40 40 40 40 40 40 40	YAMG Robert®  (ofc) DEPALMAR P.  (ofc) GASIOROWSKI C MO  (ofc) GASIOROWSKI E MD  (#1E KARROTT Joh (#3A) FROST Freder  (#1Lofc) STARK RO	I HENRY I MICHELE	625-0636 869-5165 661-7546 661-7546 869-2632 869-8497	FRO BEY ZIP	M 214 BEDFORD RD N OND NICHOLS LN TO I CODE 06831 PRATT Richard L ROTH Albert M NICHOLS RD BEGINS RAVEN RD BEGINS	869-771
40 40 40 40 40 40 40	YAMG Robert®  (ofc) DEPALMAR P.  (ofc) GASIOROWSKI C MO  (ofc) GASIOROWSKI E MD  (#1E KARROTT Joh (#3A) FROST Freder  (#1Lofc) STARK RO	I HENRY I MICHELE	625-0636 869-5165 661-7546 661-7546 869-2632 869-8497	FRO BEY ZIP	M 214 BEDFORD RD N OND NICHOLS LN TO I CODE 06831 PRATT Richard L ROTH Albert M NICHOLS RD BEGINS RAVEN RD BEGINS	869-771
40 40 40 40 40 40 40	YAMG Robert®  (ofc) DEPALMAR P.  (ofc) GASIOROWSKI C MO  (ofc) GASIOROWSKI E MD  (#1E KARROTT Joh (#3A) FROST Freder  (#1Lofc) STARK RO	I HENRY I MICHELE	625-0636 869-5165 661-7546 661-7546 869-2632 869-8497	FRO BEY ZIP	M 214 BEDFORD RD N OND NICHOLS LN TO I CODE 06831 PRATT Richard L ROTH Albert M NICHOLS RD BEGINS RAVEN RD BEGINS	869-771
40 40 40 40 40 40 40	YAMG Robert®  (ofc) DEPALMAR P.  (ofc) GASIOROWSKI C MO  (ofc) GASIOROWSKI E MD  (#1E KARROTT Joh (#3A) FROST Freder  (#1Lofc) STARK RO	I HENRY I MICHELE	625-0636 869-5165 661-7546 661-7546 869-2632 869-8497	FRO BEY ZIP	M 214 BEDFORD RD N OND NICHOLS LN TO I CODE 06831 PRATT Richard L ROTH Albert M NICHOLS RD BEGINS RAVEN RD BEGINS	869-771
40 40 40 40 40 40 40	YAMG Robert®  (ofc) DEPALMAR P.  (ofc) GASIOROWSKI C MO  (ofc) GASIOROWSKI E MD  (#1E KARROTT Joh (#3A) FROST Freder  (#1Lofc) STARK RO	I HENRY I MICHELE	625-0636 869-5165 661-7546 661-7546 869-2632 869-8497	FRO BEY ZIP	M 214 BEDFORD RD N OND NICHOLS LN TO I CODE 06831 PRATT Richard L ROTH Albert M NICHOLS RD BEGINS RAVEN RD BEGINS	869-771
40 40 40 40 40 40 40	YAMG Robert®  (ofc) DEPALMAR P.  (ofc) GASIOROWSKI C MO  (ofc) GASIOROWSKI E MD  (#1E KARROTT Joh (#3A) FROST Freder  (#1Lofc) STARK RO	I HENRY I MICHELE	625-0636 869-5165 661-7546 661-7546 869-2632 869-8497	FRO BEY ZIP	M 214 BEDFORD RD N OND NICHOLS LN TO I CODE 06831 PRATT Richard L ROTH Albert M NICHOLS RD BEGINS RAVEN RD BEGINS	869-771
40 40 40 40 40 40 40	YAMG Robert®  (ofc) DEPALMAR P.  (ofc) GASIOROWSKI C MO  (ofc) GASIOROWSKI E MD  (#1E KARROTT Joh (#3A) FROST Freder  (#1Lofc) STARK RO	I HENRY I MICHELE	625-0636 869-5165 661-7546 661-7546 869-2632 869-8497	FRO BEY ZIP	M 214 BEDFORD RD N OND NICHOLS LN TO I CODE 06831 PRATT Richard L ROTH Albert M NICHOLS RD BEGINS RAVEN RD BEGINS	869-771
40 40 40 40 40 40 40	YAMG Robert®  (ofc) DEPALMAR P.  (ofc) GASIOROWSKI C MO  (ofc) GASIOROWSKI E MD  (#1E KARROTT Joh (#3A) FROST Freder  (#1Lofc) STARK RO	I HENRY I MICHELE	625-0636 869-5165 661-7546 661-7546 869-2632 869-8497	FRO BEY ZIP	M 214 BEDFORD RD N OND NICHOLS LN TO I CODE 06831 PRATT Richard L ROTH Albert M NICHOLS RD BEGINS RAVEN RD BEGINS	869-771
40 40 40 40 40 40 40	YAMG Robert®  (ofc) DEPALMAR P.  (ofc) GASIOROWSKI C MO  (ofc) GASIOROWSKI E MD  (#1E KARROTT Joh (#3A) FROST Freder  (#1Lofc) STARK RO	I HENRY I MICHELE	625-0636 869-5165 661-7546 661-7546 869-2632 869-8497	FRO BEY ZIP	M 214 BEDFORD RD N OND NICHOLS LN TO I CODE 06831 PRATT Richard L ROTH Albert M NICHOLS RD BEGINS RAVEN RD BEGINS	869-771
40 40 40 40 40 40 40	YAMG Robert®  (ofc) DEPALMAR P.  (ofc) GASIOROWSKI C MO  (ofc) GASIOROWSKI E MD  (#1E KARROTT Joh (#3A) FROST Freder  (#1Lofc) STARK RO	I HENRY I MICHELE	625-0636 869-5165 661-7546 661-7546 869-2632 869-8497	FRO BEY ZIP	M 214 BEDFORD RD N OND NICHOLS LN TO I CODE 06831 PRATT Richard L ROTH Albert M NICHOLS RD BEGINS RAVEN RD BEGINS	869-771
40 40 40 40 40 40 40	YAMG Robert®  (ofc) DEPALMAR P.  (ofc) GASIOROWSKI C MO  (ofc) GASIOROWSKI E MD  (#1E KARROTT Joh (#3A) FROST Freder  (#1Lofc) STARK RO	I HENRY I MICHELE	625-0636 869-5165 661-7546 661-7546 869-2632 869-8497	FRO BEY ZIP	M 214 BEDFORD RD N OND NICHOLS LN TO I CODE 06831 PRATT Richard L ROTH Albert M NICHOLS RD BEGINS RAVEN RD BEGINS	869-771
40 40 40 40 40 40 40	YAMG Robert®  (ofc) DEPALMAR P.  (ofc) GASIOROWSKI C MO  (ofc) GASIOROWSKI E MD  (#1E KARROTT Joh (#3A) FROST Freder  (#1Lofc) STARK RO	I HENRY I MICHELE	625-0636 869-5165 661-7546 661-7546 869-2632 869-8497	FRO BEY ZIP	M 214 BEDFORD RD N OND NICHOLS LN TO I CODE 06831 PRATT Richard L ROTH Albert M NICHOLS RD BEGINS RAVEN RD BEGINS	869-771
40 40 40 40 40 40 40	YAMG Robert®  (ofc) DEPALMAR P.  (ofc) GASIOROWSKI C MO  (ofc) GASIOROWSKI E MD  (#1E KARROTT Joh (#3A) FROST Freder  (#1Lofc) STARK RO	I HENRY I MICHELE	625-0636 869-5165 661-7546 661-7546 869-2632 869-8497	FRO BEY ZIP	M 214 BEDFORD RD N OND NICHOLS LN TO I CODE 06831 PRATT Richard L ROTH Albert M NICHOLS RD BEGINS RAVEN RD BEGINS	869-771
40 40 40 40 40 40 40	YAMG Robert®  (ofc) DEPALMAR P.  (ofc) GASIOROWSKI C MO  (ofc) GASIOROWSKI E MD  (#1E KARROTT Joh (#3A) FROST Freder  (#1Lofc) STARK RO	I HENRY I MICHELE	625-0636 869-5165 661-7546 661-7546 869-2632 869-8497	FRO BEY ZIP	M 214 BEDFORD RD N OND NICHOLS LN TO I CODE 06831 PRATT Richard L ROTH Albert M NICHOLS RD BEGINS RAVEN RD BEGINS	869-771
40 40 40 40 40 40 40	YAMG Robert®  (ofc) DEPALMAR P.  (ofc) GASIOROWSKI C MO  (ofc) GASIOROWSKI E MD  (#1E KARROTT Joh (#3A) FROST Freder  (#1Lofc) STARK RO	I HENRY I MICHELE	625-0636 869-5165 661-7546 661-7546 869-2632 869-8497	FRO BEY ZIP	M 214 BEDFORD RD N OND NICHOLS LN TO I CODE 06831 PRATT Richard L ROTH Albert M NICHOLS RD BEGINS RAVEN RD BEGINS	869-771
40 40 40 40 40 40 40	YAMG Robert®  (ofc) DEPALMAR P.  (ofc) GASIOROWSKI C MO  (ofc) GASIOROWSKI E MD  (#1E KARROTT Joh (#3A) FROST Freder  (#1Lofc) STARK RO	I HENRY I MICHELE	625-0636 869-5165 661-7546 661-7546 869-2632 869-8497	FRO BEY ZIP	M 214 BEDFORD RD N OND NICHOLS IN TO I CODE 06831 PRATT Richard L ROTH Abert M NICHOLS RD BEGINS RAVEN RD BEGINS	869-771

<u>Target Street</u> <u>Cross Street</u>

<u>Source</u>

Price & Lee's City Directory

## EDGEWATER DR 1980

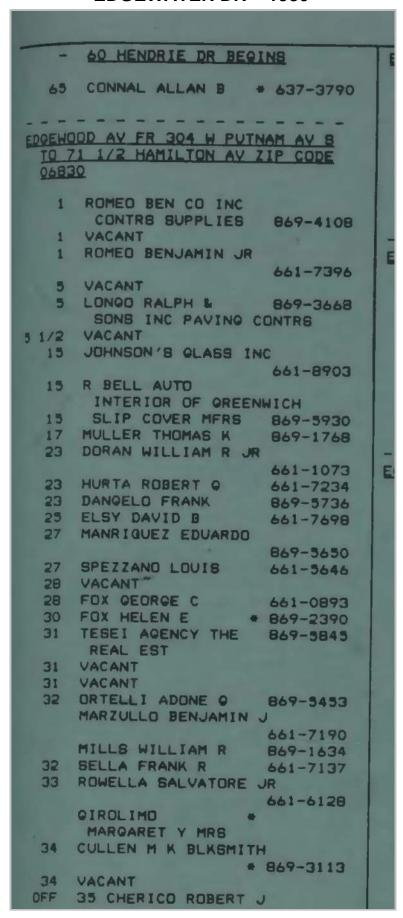
	•	869-2371
EDCAR	RD FR 1120 LAKE AV (	NEAR NY
RD Z	IP CODE 06830	118 118
EDGEWA	TER DR (OLD GREENWIC	H) FR
	SOUND BEACH AV W TO	DEAD
END	ZIP CODE 06870	377
	54151176 541501 511 11	
. 5	SANOVIC RANDOLPH N	637-0466
6	LEARY ROBERT E #	
7	LANE MICHAEL L #	
9		637-2956
10		637-5675
11	COTTER HELEN K MRS	
12		637-3337
13	WISHOM SELENA F MRS	Maria de la compania del compania del compania de la compania del compania de la compania de la compania del
14	TAYLOR ROBERT B *	637-0528
200		637-3529
16		
	16 1/2 LOCKWOOD DR	BEGINS
17	STOWELL ADELAIDE .	637-3040
	M MRS	
18	MCGUIGAN MARY J MRS	3
		637-0079
19	DAHLSTET FORREST .	637-0443
21		637-3891
23	FUNKE RUDOLPH H	637-2098
24	ABBETT G HAVEN	637-3248
25	HOLMES ROBERT S .	637-3417
30	RIPPEL GENEVIEVE *	437-1496
30	F MRS	007
32	BEHRINGER EDITH D	A7
		637-9516
33	SMITH MELVIN O REV	A Company of the Comp
34	TOOMY ELIZABETH H M	IRS
		637-1653
35	MC GINTY EDWIN J . SANDREUTER OLIVER	937-5366
36		637-0112
37	STEEN JAMES K .	637-2026
39	DIPADLA E	637-2433
-	39 1/2 MORTIMER DR	BEGINS
-		
40	ROSE TORE	637-4811
-	42 HEUSTED DR BEGIN	4S
	ADAM WILLIAM R	637-42/2
47	LOCKWOOD ELVIN E .	637-1091
49	POTTER WILLIAM H * LOHMAN LAURENCE *	637-2702
51 53	LILJEGREN ALBERT M	
33	LILDEGREN ALBERT H	0202
55	MAHAFFEY THOMAS O	
		637-4231

<u>Target Street</u> <u>Cross Street</u>

<u>Source</u>

Price & Lee's City Directory

#### **EDGEWATER DR 1980**



## S END CT 1980

	O LIND OI	1000
		85
3242	8 FRAQUE KATHERINE . AAT-1145	
1422	M MRS	9 ABBOTT JAMES J * 637-9348 11 CARPENTER TIMOTHY M
3.7.8.E		15 PARSHALL RICHARD E
2	SOUND VIEW DR FR B2 ARCH W TO 131	• 637-9262
9031	CODE 06830	19 ELLIOTT WILLIAM R
	24 WITEK ANNA P MRS . 869-3096	23 PARKER FREDERIC W
3359	WITEKS SOUND VIEW	25 JONES WALDO F # 637-1221
0.000	STUDIOS 869-3096 INTERIOR DECORATORS	
2914 5282	24 LEGO SADIE 661-3136	
consta	28 VACANT 28 DOUGHERTY	ID 46 HENRY (RIGHT EVEN) ZIP
101	DOUGHERTY & VECCHICLLA	No. of Contract Contr
1532	28 VECCHIGLA JOHN L LWYR	7 SHULTS FRANCES M 531-6127 7 VALLARDES ANA 531-6092
202	869-0290	7 WESSEL KENNETH C 531-6568
343	- 32 WOODLAND DR BEGINS	10 BLISKA ANNA G MRS * 531-1814
729	33 RICHTER JANE T MRS	10 HECKER RAYMOND J 531-5635
721	• B69-1756	SICLARI ROCCO F JR
1122212	35 WEBSTER PAUL R 661-4680 39 CASELLA NICKOLAS J	17 GASPARRINI WILLIAM 531-6842
218	44 ROSENBERG HAROLD J	17 VACANT
	* 869~2086	17 VACANT 41 VIDOVIC BLAZENKA 531-7027
	44 VACANT	1
247	VIRGINIA G MPS	SOUTH PARK AV (OLD GREENWICH) FR
551	44 BOWDEN ROGER DENTIST 869-3525	Z LOCKHOOD AV S TO DEAD END ZIP
551	44 VACANT	
	49 VACANT	52 PORTER JOHN E JR * 637-1652 53 SM1TH JOHN J * 637-2839
NS_	50 KELLY RICHARD S JR	55 PERRONE MARY MRS 637-1055
	51 CROSS J E WRITER * 869-5606	58 GRAVES HELEN M MRS
	56 ANDERSON W C 869-2057 CONSULTANT	59 QUASNOVSKY HATHILDA F
		* 637-0806 60 BEY OTTO F * 637-0323
306	- 59 SOUND VIEW TER BEGINS	61 HELLEY ARTHUR R # 637-9556
306	62 FAUGHT M C AUTHOR	64 ULREY MARK 637-0193 65 BRINCKERHOFF # 637-2342
55000	62 CHOMYN CHRIS 661-7451	MARQARET Q MRS
533	62 AQUECE VICTOR A 661-4789	- 65 1/2 RAYMOND ST BEGINS
321	62 CARROLL BRIDGET 661-1521 62 LORENTI PASGUALE 622-8680	
217	62 FRANCEFORT GEORGE J	67 ROWE CHARLES S JR
100000	65 GLINES L K MRS . 869-7549	68 MITCHELL BARBARA J
103	68 BENSON ANITA N 622-9043	* 637-0719
	68 RESNICK D P 661-2255	71 CONNELL ALMA H MRS 637-0059
27	OPTOMETRIST 68 VACANT	72 BROOKS MARY A MRS
	71 HULL MORTON D 661-8594	74 STACY THOMAS 637-4744
-	71 SNYDER JOHN F 661-8976	74 STACY THOMAS 637-4744 85 MINER ROBERT J 637-1577
23		
53	DR N TO DEAD END ZIP CODE 06830	SOUTH STANNICH RD FR 748 1/2 NORTH E TO 171 TACONIC RD IIP CODE 06830
		CODE 06830
11	2 PALMA ISIDORO 869-0388	4 FOSTER ALEX E
7.7	4 VACANT 5 JOHANSEN ROBERT A	22 ETTLINGER ROBERT N
21	• A22-9079	* 661-091B
2000	7 PARIC EMILE J *	- CROWN LA BEGINS
17		40 QERLI JOHN E JR # 869-9742
34	SOUTH (COS COB) FR 440 VALLEY RD	44 VACANT 46 MAC LEAN KENNETH J
35	(RIGHT EVEN) ZIP CODE 06807	
	1 RUDOLPH GREGORY 661-1839	BOUTH WATER (BYRAM) FR 112 MILL S
	1 BENNETT JOHN W	DEY CLIFF AV IQ DEAD END (RIGHT ODD) ZIP CODE GASSO
)B	- 3 MAPLE ST (CC) BEGINS	
7	- 6 CHESTNUT ST BEGINS	2 AMERICOS RESTAURANT 531-9890
A	8 WONG LINCOLN T + 869-3464	2 DI FILLIPO AMERICO
17	- NARTEN FREDRIK F	9 SARGEANT ROBERT G
6	- 11 ELM ST BEGINS	531-4757
	12 STOLFI CANTO F .	9 FEROUSON KELLY H 531-1730 11 THRU-WAY TV INC 531-9342
		11 THRU-WAY TV INC 531-9342 11 GREEN DONALD 531-5123 11 YOUNG REGINALD
	SOUTH CROSSMAY (OLD GREENWICH) FR. 211 SHORE RD H BEY COVE RD TO DEAD END (RIGHT ODD) ZIP CODE	13 VACANT
	DEAD END (RIGHT ODD) ZIP CODE	15 VACANT
- 1	96879	- 19 WILLIAM ST WEST BEGINS
5		30 STATE NATIONAL
	- 1 MIDDLE WAY ENDS	BANK OF CONN
В	2 CARNELL LAWRENCE W	34 CATALANO J & 531-9207
	7 BAKER GEORGE M = 637-3038	SONS INC FUEL DIL
	And the second section of the second section is a second section of the second section section is a second section of the second section secti	- 35 CHURCH ST HEST BEGINS
2	- 9 COVE RD CROSSES	37 HURTA ANNA MRS = 531-9456
9	MICHAELSEN EDWARD H	37 HENDERSON FREDERICK
3	* 637-0566	37 WALTER BERTHA 531-6967
3	SOUTH END CT (OLD GREENHICH) FR 28 1/2 H END AV S TO DEAD END	41 ESPINDZA LUCY
,	ZIP CODE 06870	41 TROMBLEY RITA 571-4754
	The second secon	43 PUTRING ALEXANDRIA
0	- 2 PALMERS ISLAND BEGINS	48 INTERSTATE
>	5 WARD MATTIE BELLE MRS	LUMBER & MILL CORP 4B WAREHOUSE
, A	* 637-0623	49 YADE MAUREEN

#### SOUND BEACH AVE 1980

_	חאו	BEACH AVE	
	-	190 1/2 ARCADIA RD	
	191	RUMMAGE ROOM THE USED MERCHANDISE	637-1875
	193	MEAD ROBERT C	637-5839
	193	VITIELLO ESTHER MR SIEGEL ANDREA M	S
	195	DLD GREENWICH	637-4541
	197	LIGUOR SHOP INC	
	197	LAKE DRUG CO INC	637-1753
	199	BEC-FEN REST CHASE HOWARD	
		ENTERPRISES INC	
	199	PUBLISHERS 2D FL CONVERSE H	637-1403
	1.23	PETER CONSULTANT	637-0080
	199	(2D FL) SOWERS LEWIS WOOD &	
		ASSOCIATES INC	637-3524
	199	ARGO COMPRESSOR SERVICE MACH	348-8269
		SPRATT JACK	637-3812
		MUSIC PUBLISHERS SPRATT JACK	637-3812
		WOODWIND SHOP MUS	10
	200	WHITMAN & RANSOM LWYRS	637-1788
	201	MACKET INTE	637-2822
	202	MOBILE SERVICE ST KERRS PHARMACY	ATION 637-0593
		WHARF THE GIFT SHO	P
	204	OLD GREENWICH	637-3990
	-0.00	CHILDRENS SHOP IN	C
	4	205 W END AV BEGIN	S
	204		
	206	BANK OF CONNECTION	UT
	206	THE OLD	869-7200
	207		637-1718
	210	VOLUNTEER FIRE DEL	PT INC
	210	GAZETTE THE NEWSPAL	
i i	210		637-1774 637-1774
		THE NEWSPAPER	
1	210	GAZETTE THE	637-1774
- 1	210	ELEGANCE HAIR FASHIONS BY MR JOH	637-3983
8	210	1 ILARDO A DENTIST	
3	210	1 DINMORE R DENTIS	637-3102 T
			637-3102
		2-3 SEYFERT E G DENTIST	63/-1363
	210	(5) VACANT	roc .
1	212	CUFF'S INC STATIONS	637-0110
3	214	STEWARTS MARKET GROCERS	637-1741
	220	COLONIAL INN THE RE	
	220	VISCARDI CHARLES J	637-0367
			637-0367
-	225	GRAN CENTRAL MARKET GROCERS	
i	558	CURRY D W CO	637-3668
-	230	VARIETY STORE SAMS PACKAGE STORE	
			637-1049
	232	OLD GREENWICH FLOWER SHOP	637-0492
-	535	BALLARD TED REALTY	477-5544
:	234	HELGESON SEVERRE	637-5564
-	234	GALASSO CARL	
	235	AND COSMETICS INC	637-1748
2	236	PORT OF CALL INC	637-0709
N.	237	THE GIFT SHOP BOOKSTORE OF OLD	637-5106
		GREENWICH	
*			637-9180
	200	BILEK EDWARD JR	637-4956
		SMART PAUL W	A37=330#

#### SOUND BEACH AVE 1980

242	ACTION ARTS 637-2685
	STUDIO OF PHOTOGRAPHY
244 246	
247	NEW YORK TELEPHONE CO SERVICE DEPT
248	NEW YORK TELEPHONE CO SERVICE DEPT COPPER LANTERN 637-3553 THE GIFT SHOP NEW ENGLAND SHOP 637-0326
250	NEW ENGLAND SHOP 637-0326 ANTIQUES
252 252	MACDONAL D. CURTOTTANA
252	OIANKOS HARALABOS YOUNG MOTHERS 637-3743 INFANTS WEAR
255	INFANTS WEAR VACANT
256	I DCAL TAIL DDG A
257	CLEANERS STEVENSON A 637-1452 ELIZABETH MRS
258	TOBIN WILLIAM
258 259	TOBIN WILLIAM REILLING HENRY F 637-3886 OFF-CENTER 637-1161 BARBER SHOP
259	BARBER SHOP JAY BIRDS GIFTS 637-4726
260	CONSIGNMENT
200	GREENHICH FEDERAL SAVINGS & LOAN
261	FEDERAL SAVINGS & LOAN ASSOCIATION 637-0757 BENNETT JEWELERS INC
263	577-0717
264	VILLAGE CHEUPON LOT-0400
268	WATTS STERLING E A37-3A41
269	SHUTTLEWORTH 637-0119
270	MARION MRS
271	WILLOX ALEXANDER 637-3804 BABANIDTIS DEMETROIS
	A37-0747
272	BEATUY SHOP
276	CURTIS EVELYN S MRS
276	CURTIS 637-4430
278	ASSOCIATES REAL EST MADELINE'S OF OLD GREENWICH CLOTHING
278	OLD GREENWICH CLOTHING WOMEN'S 637-0524
279	WOMEN'S 637-0524 LEARY THOMAS J 637-1080 LEARY THOMAS J 637-1080
280	
580	OLD GREENWICH 637-0038 TAILORS & CLEANERS
	637-5046
580	01880NS NORMA MRS 437-9937
585	ALBONIZIO DOMINICK J * 637-2950
284	MEROLLA T L DENTIST
285	OLD GREENWICH SCHOOL
	PAFFIDO WILLIAM J 637-3864
292	RAPHAEL CHARLES D 637-2237
292	VACANT
292 292 293	HUBER GARY P 637-4217
	MEMORIAL CHURCH
295 1	GRANT ALICE L 637-3753
298 L	LUNASON VINCENT H
298 L	UNASON SAYRE S 637-0461 MRS TCHR
300 6	208MAN THOMAS C + 637-9052
* 3	101 EDGEWATER DR BEGINS
302 A	
304 [	PANKER OTTO J 637-9591 SIMMONS CHESTER R
	SEYFERT ERNEST C 437-4035
310 H	SEYFERT ERNEST G 637-9861 ARRIS JOHN C 637-9865 IRDCK W H MD 637-0072
312 8	MILEUSSNEH # 637-4832
314 G	MABEL M MRS LIDEWELL POWELL W
	0771NG STEVEN 637-3288
	AMERICAN DESCRIPTION OF THE PROPERTY OF
	17 HILLOW LA BEGINS
318 A	BRAHAMS MICHAEL J
4 3	18 1/2 LOCKHOOD AV BEGINS
	ILTON D T DENTIST
	* 637-0106
353 OI	AZZARI GEORGE 637-2656 BRYAN HELEN MRS * 637-0312
- 38	25 CHERRY LA BEGINS
326 ME	EVERS GEGRGE A . ATT-9247
34	MLLARD EDWARD 0 = 637-0405 CHEDWN STANLEY H
330 MC	
	EISHMAN ERNEST B
333 FL	EISHMAN ERNEST B
333 FL	EISHMAN ERNEST B

#### W END AVE 1980

40	BETTY H MRS	661-7581	8	OLD GREENWICH	637-5406
40	(2K) CHRISTIE FREDERICK J			MEDICAL ASSOCIAT	637-0554
	2L MARTIN DOROTHY	nes	8	DENTIST REIN JOEL M PC	637-9543
40	(2M) SHEILS ROBERT	869-0038	6	KORVAL ARNOLD B H	637-3212
40	(3A) NICHOLSON E HE	661-4637 RS	8	SMICK A H DENTIST	637-2027
40		661-5079 869-6493	0	LEWIS STEPHEN H J	8 MD 637-0186
40	(3C) HAYES RENA C	661-1532	8	SCHMITT DANIEL MD	
40	30 FOTIS GEORGE W	661-4143	8	SIEFERT	637-5406
40	(3E) HANNON GENEVIEVE R HRS	001-4143	0	FREDERICK E MD SLUMBERG JOEL M MI	
40	(3F) HAGNER ARTHUR		9	FLEURY ALEXANDER	637-5406
40		869-6139 661-4670	10	MCCORMICK R BRIAN	
40	SLINGERLENDT V J M	IRS	14	HORSFALL ANNE S ME	637-5273
40		661-6694 869-6746	14	EDWARDS JEAN D HRS	637-3904
	3K GEYER MERCEDES	869-0126	148	SLOBE HILHELMINA	637-3220
40			15		637-0494
40		869-7426	16	STIX LOUISE A DEWAN LEON	637-4079
40			16	DEWAN DOROTHY C	637-9715
1	4C MARTIN EVELYN	869-5497	18 18R	WATTS VERA P MRS	637-0264
40	B MRS (4D) MERENHOLE	869-2372	20	SANDREUTER EDWARD	
	SOPHIE MRS 4E CLARK LEGNARD S		20	R MELLEY EDWARD H	637-5091
1		661-9108		MURDOCK HUGH W	637-1095
40		JR 869-8872	22	RUMFORD DOUGLAS J	637-0149
40	(4G) ARREDONDO ANGELES T		23	REFUSED INFO	
40	4H BAILEY HELEN MRS	661-8624	26		637-0787
40	THERESA H		28	CONTR WEISSLER FRANK	637-1127
1		869-1226	28		627-4827
700	4L HARRIS MYRTLE MR	661-8998	-	28 1/2 S END CT BE	CINS
40	(4M) PEARSON CELIA	991-5581	30	ALFAND FRANK SEHAGE PLANT	637-0543
	5A DOWD FLORENCE M MRS	969-1093	38	PRESBYTERIAN CHURCH CENTER	632-3669
	58 LIDDEL LETITIA H		200		
40	SC CLEMENT C A	661-8587 661-0629		39 ARCH ST ENDS	
40	(5D) BIERREGAARD	869-7947	WEST E	ND CT (QLD PREENWIC	H) FR
40		622-5916	3.1/	2 WEST END AV N THE END (RIGHT DDD) 21	N W TO
40	ANTHONY D		9687	0	AN.MCMA
40	5H BUTLER GLADYS MR	661-0127 IS	1	OHLAND GEOFFREY	637-5340
	5J FALLON JULIA P	869-2174	5	MILL TIMOTHY & DANIELS N ALAN	637-4402
40	SL RYAN A C	661-7968	5	MOTIVE MANAGEMENT CORP A	UTO
40	(5M) CHASEN ESTHER MRS	869-3568	7	ACCESSORIES WEIR JEFFREY	637-5792
40		661-8722			
40	(68) BELLA M	869-1506	H LYON	FARM DR FR 160 WEA	
		869-1809	150000		
40	(AE) FERNEDING	869-1226 622-1083	101	CONDOMINIUMS WEST	531-4220
40	JOSEPHINE AF RUNGEE BERNICE M	1000	101		531-4969 531-8595
40	and the second second second	869-0025 661-0311	103	MCCARTHY DANIEL P	531-8222
40	VLADINIR F		104	PLUNKETT H J ALTON ELEANOR P	531-5573
	the second of the second of	869-9610	106	CULLMAN C A .	531-6228
40	(6K) FITZPATRICK	661-5727 661-0465	107	SHANNON PHILIP M .	531-6195 531-8508
40	JOHN J MRS (6L) ANDERSON	869-6352	110	SHANNON PHILIP M . TOONE MARJORIE P . SNYDER MARCIA O	531-6877
40	RICHARD H		111	SAMBROOK ROY . MCKNIGHT DANIEL F	531-6135
41	DE GARMO MAJORIE	B69-4536	113		331-6446
41	LE FEVRE ADA M	661-8229	114	ARENA NICHOLAS H . SMART JOHN . FIELD VICTOR .	531-6654
			116	KAGEL LEWIS A	531-5585
HEST E	ND AV (OLD GREENHICH	35B	122	CONNELLY FRANK H .	531-6389
RIVE	ZIP CODE 06870	(RIGHT	123	MENNEG PAUL E .	531-4063
1		637-2822	125	HENIBUREL MOLT BANK	531-434B
	MOBILE SERVICE STA		126	HOHARD MARGUERITE	
3	BABCOCK BDG THE BABCOCK H NASH		201	HISEY ROBERT W .	531-4825
	ENGINEERING CO THE	637-3300	505		531-7109
3		637-4304	203	SUNDERMAN IRWIN G	531-5176
3	CONSTRUCTION	637-2002	205	MCPARTLAND CHARLES	531-5970
	PAGDUCTS RESEARCH			CONTRACTOR IN VICTOR AND	531-8149
	3 1/2 WEST END CT BE	GINS	204		531-7374
-			207	TURASCU HIRCEA M .	531-4068
5	MC ELVERY ARTHUR H	637-1626		EDWARDS JOHN .	501-5842
5 7	ARUPICKA ANTHONY K		209	STRAUS F 5 MRS * AHLGREN M R *	531-1816 531-3496
7	ARUPICKA ANTHONY K	637-1626		EDWARDS JOHN * STRAUS F S MRS * AHLGREN M R * VACANT VACANT	531-3642 531-1816 531-5496

### **EDGEWATER DR 1977**

EDGAR RD FR LAKE AV W TO ROUND HILL RD ZIP CODE 06830 - NY STATE LINE CROSSES EDGEWATER DR /OLD GREENWICH/ FR 301 SOUND BEACH AV W TO DEAD END ZIP CODE 06870 5 SAMOVIC RANDCLPH N \* 637-0466 6 LEARY ROBERT E \* 637-9839 \* 637-9902 LANE MICHAEL L \* 637-9902 HUISMAN JOHN D \* 637-2869 10 VACANT 637-3337 12 KERNERS JOHN C 13 WISNOM SELENA F MRS \* 637-0528 14 TAYLOR ROBERT B \* 637-3461 15 FERTIG ARTHUR A \* 637-3529 16 VACANT - 16 1/2 LOCKWOOD DR BEGINS 17 STOWELL ADELAIDE \* 637-3040 M MRS 18 BECOMER MARY JANE MRS \* 637-2071 19 DAHLSTET FORKEST \* 637-0443 21 JONES PHILLIP S 637-3891 23 BEENER JAMES F \* 637-2242 637-1620 JONES B ALEC 24 HOLMES ROBERT S # 637-3419 25 27 KULL CAROL S MRS \* 637-5032 RIPPEL GENEVIEVE 637-1496 30 F MRS 32 BEHRINGER EDITH D 637-9516 SMITH MELVIN D REV \* 637-2115 TOOMY ELIZABETH H MRS 34 \* 637-1653 35 MC GINTY EDWIN J \* 637-2322 SANDREUTER OLIVER # 637-0112 \* 637-2026 STEFEN JAMES K 37 637-9683 TAFT JAY L 39 39 1/2 MORTIMER DR BEGINS HOUSEMAN CHARLES T \* 637-2478 42 HEUSTED DR BEGINS 45 VACANT 47 LOCKWOOD ELVIN E \* 637-9460 49 POTTER WILLIAM H \* 637-1091 51 LCHMAN LAURENCE # 637-2702 LILJEGREN ALBERT M 53 ¥ 637-0382 55 VACANT 60 HENDRIE DR BEGINS 65 CONNAL ALLAN 8 \* 637-3790

# **S END CT** 1977

36	SOUTH CROSSWAY /OLD GREENWICH/ FR 211 SHORE RD W BEY COVE RD TO
17	DEAD END /RIGHT ODD/ ZIP CODE
	06870
27	
66	- 1 MIDDLE WAY ENDS
-	2 CARNELL LAWRENCE W
V	7 BAKER GEORGE M * 637-3038
	- 9 COVE RD CROSSES
75	WHIPPLE ADDISON B C # 637-0785
08	MICHAELSEN EDWARD H
78	* 637-0566
352	SOUTH END CT /OLD GREENWICH/ FR 28 1/2 W END AV S TO DEAD END
168	ZIP CODE 06870
483	
541	- 2 PALMERS ISLAND BEGINS
253	5 WARD MATTIE BELLE MRS
815	* 637-0623 9 ABBOTT JAMES J * 637-9348
889	11 WOYTOWICZ JJEANNE * 637-3938
815	15 PARSHALL RICHARD E
16C	# 657-9262 19 ELLIOTT WILLIAM R
	* 637-9334
-	23 PARKER FREDERIC W 637-0501
.31	25 JONES WALDO F * 637-1221
P	
2	SOUTH NEW /BYRAM/ FR 45 N WATER E TO 46 HENRY /RIGHT EVEN/ ZIP
3096	CODE 10573
3096	7 CRANDALL PAT 531-1863
3136	LOZADO WASHINGTON 531-1807
2933	KINGS FRANK
C290	10 BLISKA ANNA G MRS HECKER RAYMOND J
711	16 BEAVER CLAUDE T * 531-6350 SICLARI ROCCO F JR
1- 5	17 GASPARRINI WILLIAM
	* 551-6842 SENFT BEVERLY 531-6635
1756	VACANT
2722	
6647	SOUTH PARK AV /OLD GREENWICH/ FR
2086	7 LOCKWOOD AV S TO DEAD END ZIP
.9776	
2000000	52 RERTER JOHN E JR * 637-1652 53 SMITH JOHN J * 637-2839
-7743	55 PERRONE LAWRENCE P

SOUND BEACH AV (CONT)	293 ALERTSON 637-4013 MEMORIAL CHURCH 637-3753
VILLAGE CAZETTE 637-1774	205 VACANT
THE NEWSPAPER OLD GREENWICH 637-1774	LUKASON VINCENT M 637-0461
CAZETTE THE	300 GOEMAN THOMAS C 637-9052
ELEGANCE HATE 637-3963 EASHIONS BY MR JOHN	- 301 EDGEWATER DR BEGINS
1 TLANDO & DENTIST	
I DINMORE & DENTIST	305 SIMMONS CHESTER F
2-3 SEVERT F G 627-1363	637-4037
DENTIST	310 HARRIS JOHN C 637-3865
4 VECANT 210 5 GENERAL	341 BEDEK M H MD * 637-0072
INTERCONTINENTAL SALES CO INC GEN MOSE 437-4264	* 637-4032
INTERCONTINENTAL 637-5204	314 STRAGER MICHAEL * 316 DAVIS RONALD L 637-4716
SALES CO INC	
637-1967	- 317 WILLOW LA BEGINS
GRICER	318 VAN SLINGERLANDT * 637-1116 JESSIE M MAS H
220 COLUNIAL INN THE PEST	2000
VISCARDI C J HOTEL	- 318 1/2 LOCKWOOD AV BEGINS
235 GEAND CENTRAL MARKET	320 MILTON D T DENTIST # 637-0106
637-4400	THESEN JOHN MES 637-2458
VAFTETY STOPE	323 OFRYAN HELEN MRS * 637-0312
230 SAMS PACKAGE STORE 637-1049	- 325 CHERRY LA BEGINS
232 DED GREENWICH 637-0492	326 TAFFIN JAMES 8 637-6374
FLUNER SHOP	328 MUPPHY ARCHIBALD = 637-1425
DALASSO CARL 637-0316	330 VACANT
AND COSMETICS INC	333 VACANT 10HH 1 637-2754
ZAG PORT OF CALL INC 637-0705	37 VAN ECK NICHCLAS * 637-3242
237 BOOKSTORE OF OLD 637-5106	338 MCLEDO DOROTHY 5 MR5 . 637-1427
SPEENWICH R STRELE RUTH MFS	- 339 SHORELANDS RD BEGINS
E VECANT	The state of the s
239 MENGINELLI ANGELE F	341 SARGENTI PHILIP * 637-2161
5MART PAUL W 637-3562	- 342 RAYMOND ST ENDS
	343 VACANT
247 NEW YORK TELEPHONE CO SERVICE DEPT	344 WAHRENBURG WALTER # 637-2914
THE COURSE LANTEEN 637-3553	346 BEALS GARY 637-2910
250 WH ENGLAND SHUP 637-6326	347 KEESPPEIN DONALD U
ENTIQUES	166 FEND HENRY G 637-1310
VACANT	34% HELM ROBERT A 637-3532 350 ST SAVIDURS 637-2262
254 YOUNG MOTHERS 637-3743	EDISCOPAL CHURCH
255 VACANT	351 STEMART DONALD # * 637-4046 353 BENNER C D HES * 637-4729
250 LOCAL TAILORS & 637-9752 CLEANERS	355 HOFETS WILLIAM * 637-9721
207 STEVENSON A * 637-1452 ELIZABETH MRS B	357 LUCKWOOD M LUCILLE # 637-0216
SER TERTH WILLIAM	
259 OFF-CENTER 637-3886	- 360 ST CLAIRE AV BEGINS - 365 QUINTARD AV BEGINS
GALACE SHEP	
FEDERAL SAVINGS & LLAN ASS	366 LOCKHOOD W RALPH * 637-2247
DED GREENWICH PRANCH 637-0757	* 637-3551
	MCOOF P L MES AUTHOR * 637-3551
261 BETINE"T JEMELEES 637-0217 203 CAMERA CENTED 637-9780	- 372 LINCOLN AV /DG/ BEGINS
204 VILLAGE CHEVECH	The second secon
CASSLINE 208 WATTS STERLING E 637-3041	374 BURGESS JULIAN A 637-5280
1NC HDM - 637-0115	- 375 VISTA AV BEGINS
MAPION MRS	376 SHPCKLEY R B WINDOWS
270 P VACANT 271 WILLUX ALEXANDER 637-3604	* 637-1306
R ROUTON KENNETH B	* 637-2533
BEAUTY SHOP	380 515504 HELENE MES - 657-0821
276 VACENT EVELYN S HRS	382 DIXON JOHN MORRIS - 637-5217
637-4430	DIVON F N MPS ARTIST
ASSOCIATES WEAL EST	637-5217
328 MADEL THE S DE	284 1011111111111111111111111111111111111
OLD GREENWICH CLOTHING WOMEN S 637-0524	The state of the s
279 LEARY THOMAS J 637-1086 4 EARY THOMAS J 657-1080	385 ROBBEN JOHN P . 637-4277
FUNESAL HOME	THE PART ACCE OF BECINS
ZBO OLO GREENHICH 637-0038 TAILJPS & CLEANERS	The second secon
WARREN CAROLINE B LOBERTRANGIE EMFRY A	393 WEIGHT HEROLD 5 * 637-2506
637-5044	6 396 A VACANT
280 GIBBONS NORMA MRS 637-993	637-617
202 ALBONIZIO DOMINICE J	400 DIPPY GEDRGE 8 * 637-982
= 637-295	401 MCKEITHEN LEE 5 MRS
637-040	432 GREY JOHN J
285 OLD GREENWICH SCHOOL 286 PAFFIOD WILLIAM J	403 KENNEDY JAMES F 637-134
637-386	4 406 UPSHAW DAVID L 637-948 437 MURDOCK ROBERT J * 637-448
292 PAPHAEL CHARLES D 637-223	
VACANT GABOTELS LYNNE 637-945	- OG BEGINS
HOUFAHAN B ACCT 637-944	

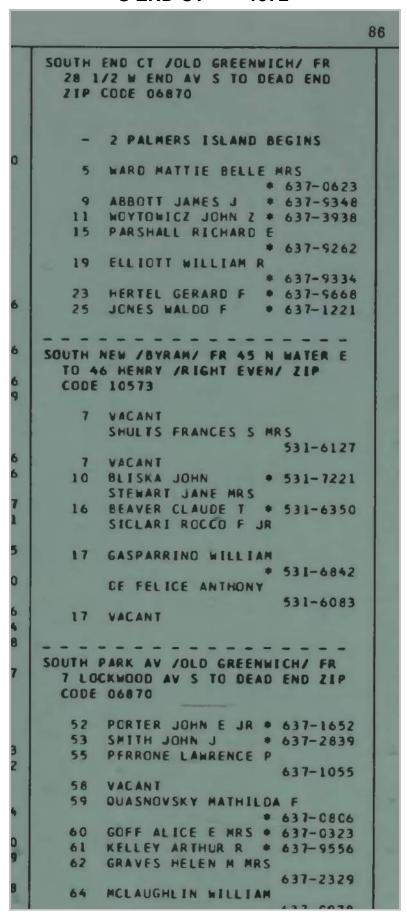
# **W END AVE** 1977

. 3	WEST	END AV /OLD GREENWICH/ FR
7	205	SOUND BEACH AV M TO 358
1	DDD	PERSIDE AV /RIVERSIDE / /RIGHT
5	ODL	7/ ZIP CODE 06870
	1	MACKEY 5 JUHN 657-2822
0		MOBILE SERVICE STA
2		
2		BABCICK H NASH
6		ENGINEERING CO THE
	3	US GOOUT CORP 637-3300
5		CONCRETE MERS
9		CONSTRUCTION 637-2002
		PRODUCTS RESEARCH THE
2/		
	-	3 1/2 WEST END CT BEGINS
	5	MC FLVERY ARTHUR W
		627-1626
	7	KEUPICKA ANTHONY K
	100	* 657-127H
	8	GLD GREENWICH
		SCHMITT D MO 017-5500
		CIECTOT P. P. V.
		WINCHESTER J D 637-0554
		OFNIIST
	ь	REIN JOEL MU 637-4397
-		KITCHEN R N MD 637-3212
	8	BLUMBERG JOEL & MD
		SMICK A H DENTIST
		637-2027
		LEWIS STEPHEN H JR
		637-0186
	9	FLEURY ALEXANDER 637-2335
	10	ATC VAL
	11	MISECUP JAMES J 637-0537
	A 18	MARSH DUROTHY D MRS
	148	SLOPE HILMELMINA B
		* 637-0664
	1.7	HUNTER AYRA MES 637-C564
	15	CONDIT MERRELL E * 637-4759
		MATTS VERA P MES = 637-0264
		R KELLY GEORGE J 657-2314
	20	SANDREUTER ECHAPD
		637-5051
1		R KELLEY EDWAFD H
		MUP DOCK HUGH W 637-0236
	22	BAXENDALE TERRENCE
		637-2081
	23	REFUSED INFO
	24	VACANT
	26	SPRAGUE DANIEL K + 637-0924
	58	HILLIAMSON DONALD R
		657-4613
	-	28 1/2 S END CT BEGINS
	30	ALFANO FRANK 637-0543
	200	SEWAGE PLANT
	38	PRESHYTER TAN 032-3669 CHURCH CENTER
1		VACANT
1		
14	-	39 ARCH ST ENDS
	EST EN	O CT /OLD GREENWICH/ FR
	3 1/2	WEST END AV N THEN W TO
	DEAD	END /RIGHT DOD/ ZIP CODE
	06870	
		VAPMER ALAN F 637-4117
		SCAFFANO 9 637-C488
	2.	7. DE 1114 G. S.

# **EDGEWATER DR** 1972

	The second second second
EDGEWAT	TER DR /OLD GREENWICH/ FR
CARCOLINE S	SOUND BEACH AV W TO DEAD
END	IP CODE 06870
	CALASSO ANTONIA
5 6	MUFLLER JOHN N * 637-0050 LEARY ROBERT E * 637-9839
7	LYTE VINCENT A 637-2473
9	VACANT
	ARBETT G HAVEN 637-3248 COTTER JOHN A 637-0620
12	SCHIER BERNARD F . 637-1847
13	WISNOM SELENA F MRS  # 637-C528
14	TAVI DE PORERT A . 637-3461
15	FERTIG ARTHUR A . 637-3525
16	SEAGRAM + 637-9576 MARGUERITE S MRS
-	16 1/2 LOCKWOOD OR BEGINS
17	STOWELL ACELAICE * 637-3040 M MRS
18	MC CORMICK SALLY A
15	BARTLETT VIVIAN L MRS
3000	* 637-9383
21	JENES PHILIP S * 637-3891 BURNS WILLIAM D 637-3861
23	
	F MRS
25	HCLMES ROBERT S * 637-3419 FURNO ROBERT G * 637-2760
30	HIGGINS EVERETT N
3.2	* 637-C183 BEHRINGER ECHIN H
33	* 637-9516 SMITH DUROTHY W REV
34	637-2115 TCOMY FLIZABETH H MRS • 637-1653
35	MC GINTY FORIN J * 637-2322
36	SANCREUTER CLIVER
2.7	* 637-0987 NESHEIM JCHN L 637-5136
39	
-	39 1/2 MORTIMER OR BEGINS
40	+CUSEMAN CHARLES T + 637-2478
-	42 HEUSTED DR BEGINS
	CRAVENS BENJAMIN B 637-C191
	LCCKWOOD ELVIN E . 637-5460
49	LIGHTHILL AGNES MRS
	LCHMAN LAURENCE * 637-2702
5.5	LILJEGRIN ALBERT M • 637-C382
- 55	WUNCERLICH GERCLO C + 637-2650
5.5	LEIPGLD PIERRE 637-265C
	60 HENDRIE DR BEGINS
65	CCNNAL ALLAN B + 637-375C
FOGEWI	OOD AV FR 304 M PUTNAM AV S
I K H	

### **S END CT** 1972



		85		
184	THE ART SUPPLIES 637-4000 4 I F/M RESEARCH INC		CLO GREENWICH 637-045 FLOWER SHOP	
	5 VACANT 637-36C3	234	HELGESON SVERRE 637-354	
I R	5 1/2 OLD 637-4447	234	VILLAGE PHARMACY 637-174	
186		236	PERT OF CALL THE 637-070	
180		237		328 MLRPHY ARCHIBALD • 637-1 329 EALLARD EDWARD G • 637-0
187		237	R VACANT	330 MCKEOWN ALEXANDER
187	637-4409	239	SPELKES SHOES 637-518	333 DEERING ALLAN 8 . 637-4
	637-0546	240	SMART PAUL W 637-358	
1479/4	BCLES A M AGENCY 637-0546 REAL EST	242		338 MICLEON DORDTHY S MRS
187	MILITARY ANTIQUES E		BOLES NORA W MRS 637-016	
187	RARE COINS 637-C126	247		Joy Shanceand No Bearns
189	ANTIQUES	248	CCPPER LANTERN 637-355	341 BROWN WILLIAM 8 * 637-26
	REERS NELSON 1 637-1764	250		- 342 RAYMOND ST ENDS
1898		252	MACGENALD CHRISTINA	343 BURNETT C DONALD * 637-48
189	SON INC PLUMBERS	252	TISKA ANTHONY 637-9568	• 637-29
190	UNION TRUST OLO 637-1793 GREENWICH OFFICE	254	YOUNG MOTHERS 637-3743 INFANTS WEAR	347 KREPPEIN DONALD 637-02
	OLD GREENWICH OFFICE	255	VACANT	349 VACANT 350 51 SAVIOURS 637-22
	637-1793	256	CLEANERS & 637-9752	351 STEWART DONALD # + 637-40
V	190 1/2 ARCADIA RD BEGINS	257	STEVENSON S B # 637-1452 REAL EST	353 FRAZER DONALD H REV 637-35
191	USED MERCHANDISE	258 258	TCBIN WILLIAM REILLING HENRY 637-3886	353 A SILVERMAN BARRY
193		259	OFF-CENTER 637-1161 BARBER SHOP	355 MCRRIS WILLIAM . 637-57
195	ELLER JANET MRS 637-C676	259	VACANT	357 LCCKWOOD H LUCILLE # 637-02
197	LIQUER SHEP INC		PHARMACY	- 360 ST CLAIRE AV BEGINS
199	VILLAGE DEN REST 637-2522	261 263	BENNETT JEWELERS 637-0217 CAMERA CENTER 637-9780	- 365 QUINTARD AV BEGINS
199	637-9524	264	VILLAGE CHEVRON 637-0420 GASOLINE	366 LCCKWOOD & RALPH + 637-224
199	2D FL SOUND BEACH TRADERS MAIL	268	MATTS STERLING 637-3641 INC HDM	* 637-35
199	ORDER HOUSE 637-3525 TEDLOW 637-3525	269	SHUTTLEWORTH ALBERT V	- 372 LINCOLN AV /OG/ BEGINS
199	PUBLISHING CO INC	270R	• 637-0119	374 BARRETT JOHN T 637-498
	LEASING CO INC TRUC	271 271	WILLOX ALEXANDER 637-3804 FERRMANN MARION T	- 375 VISTA AV BEGINS
199	2D FL 637-1571 WINGAERSHEEK CONTRS	272	CLD GREENWICH 637-0730	376 SHOCKLEY R B WINDOWS
	GREENWICH COVE MARINE	276	BEAUTY SHOP VAN TRAIN JAMES L	377 CRESCIO AMERICO F
	CC INC BUILDERS 637-2266 SPRATT JACK 637-3812		CLRTIS G M 637-9886	• 637-253
199	MUSIC PUBLISHERS 20 FL ARGO 348-8269		CLRT15 637-5886	• 637-082
	COMPRESSOR SERVICE	278	ASSOCIATES REAL EST MADELINES OF DLD 637-0524	382 JUNKIN BRUCE 637-254 384 MODRE RALPH P 6 637-312
1920	WOODWIND SHOP MUSIC	279	GREENWICH LEARY THOMAS J * 637-1080	- 384 1/2 CLARK ST BEGINS
201	MACKEYS JOHN 637-2822 MOBILE SERVICE STAT	279	FUNERAL HOME 637-1080	385 ROBBEN JOHN P . 637-427
200	HIRSCHBERG 637-1788 PETTENGILLESTRONG L	280	OLD GREENWICH TAILORS 637-0038	- 389 SHORE ACRE OR BEGINS
202	GRISTEDE BRDS 637-0593	280	MEGINTY EDWARD J 637-2750 LABERTRANDIE EMERY A	A CONTRACTOR OF THE PARTY OF TH
204	DIV SOUTHLAND THE LIQUORS 637-0023	282	ALBONIZIO DOMINICK J	393 WRIGHT HAROLD 5 . 637-256
	6120043 837-0023	0.500E3	* 637-2950	396 A SONLEY GRAEME * 637-104 396 A CONWAY RICHAED 637-C17
- 1	205 W END AV BEGINS	284	MEROLLA T L DENTIST 637-0907	398 BARKER WILLIAM + 637-209 400 DIPPY GEORGE B + 637-982
206	STATE NATIONAL		CLO GREENWICH SCHOOL	401 MCKEITHEN LEE S MRS + 637-904
V.56	BANK OF	286	PAFFIDO HILLIAM J 637-3864	407 TALBOTT PETER F 637-550
207	FIRE DEPARTMENT OLD	202	VACANT ROPHAFL MARCELL 8 MRS	406 KLINE FRANK E # 637-554
	GREENWICH STATION 637-1717	2.7.E		407 MURDOCK ROBERT J . 637-448
207	SOUND BEACH 637-1717		GRIFFITHS A MD 637-1643	- 407 1/2 KEDFFERAM NO /06/
210	VOLUNTEER FIRE DEPT 212 LGCKWOOD BDG	293	ALBERTSON 637-4615 MEMORIAL CHURCH	409 NC LISTING
	ARCADIA BARBER SHOP	295 298	PARKER LARRY 637-4652 NC LISTING	410 GRUNDH STEVEN 637-3431
210	1 BEAUFORD JONE 637-5176	298	GAMBLE K SMITH MRS 637-2344	• 637-1021
	MICHAEL PRINTER 2-3 SEYFERT E G 637-1383	300	HAMBRIM HOWARD & 637-5019	414 PARKER ALBERT + 637-2836
	OENTIST 4 VACANT	-	301 EDGEWATER DR BEGINS	
	5 GENERAL INTERCONTINENTAL 637-9264		RUSSELL HARDLD G 637-9832	W TO DEAD END 21P CODE 06830
212	SALES CO INC CUFFS STATIONERS 637-1962	306	SPITH GORDON R S * 637-0433 SEYFERT ERNEST G 637-9861	BYRNE JAMES J 661-8375
	STEWARTS MARKET 637-1741	311	HARRIS JOHN C 637-3865 BROCK W H MD + 637-0072	MALONE JOSEPH C . 869-C5C8
220	COLONIAL INN THE REST	312	SCHLEUSSNER M M 637-3251 HARRIS WESTON J * 637-2789	GUNNARSON MARY K HRS
222	VISCARDI CHARLES J		VACANT	ACAMS JCHN 661-6146
225	GRAND CENTRAL MARKET		317 WILLOW LA BEGINS	MUNNELLY GEORGE 869-0768 1 CARROLL ALBERT J = 869-9483
	GRISTEDE BRCS	318	VAN SLINGERLANDT . 637-1116	SCHIHITZ ALPA F MRS
	DIV SOUTLAND INC		JESSIE M MRS	3 KEMP WILLIAM C # 661-8253 4 MC GRATH JOHN J JR
	SAMS PACKAGE STORE	-	318 1/2 LOCKWOOD AV BEGINS	* 661-9819
232	0LD GREENWICH 637-1413	320	MILTON D T DENTIST	CODY J S NURSE 661-7889 6 FRANJE FLORENCE V MRS
	BARBER SHOP		* 637-0106	* 869-2815

### **W END AVE** 1972

	3K GEYER MERCEDES	The same of the sa
40	31 VACANT 865-C126	14R HUNTER MYRA HRS. 637-051 15 WILLIAMS PATRICIA H 637-23
40	3P BUTLER ALBERT S 661-8599 4A DERYCH DONALD 661-3199	16 DEWAN LEDN 18 WATTS VERA P NRS 0 637-021
	48 MUNRO ALEXANDER F	18 R VACANT 20 SANDREUTER EDWARD 637-509
	AC MARTIN EVELYN 869-5497 8 MRS	20R KELLEY FOWARD H JR
	4D SHAW J DUDLEY 661-7942 4E CLARK LEGNARD S 661-9108	PURDOCK HUGH W 637-02!
40	4F VACANT 4G JENSEN ARTHUR P	23 BCVA JOHN W 637-260 24 SARIN MARGARET MRS
40	4H VACANT 4J FEARNLEY 661-9417	26 VACANT * 637-078
40	KATHLEEN M 4K ALLEN EMMA M MRS	78 SPRAGUE DANIEL K · 637-092 - 28 1/2 S END CT BEGINS
	4L HARRIS MYRTLE MRS 661-8998	30 ALFONO FRANK 637-054 30 VACANT
40	4M HOUGHTON 661-5637	SFRAGE PLANT 38 PRESBYTERIAN 632-366
	54 DOND FLORENCE 869-1083 M MRS 58 LIDDEL LETITIA MRS	CHURCH CENTER VACANT
40	5C LARY MARY 661-7882	- 39 ARCH ST ENDS
40	5C GREY ALFRED 661-7426 5E MACCART KENNETH	MEST END CT /OLD GREENWICH/ FR
	5F EWING GERTRUDE MRS 869-1019	3 1/7 WEST END AV N THEN W TO DEAD END /RIGHT ODD/ ZIP CODE 06870
40	5G HOLMAN WILLIAM W 661-7750 5H AMUNDSEN DLE F	I VACANT
	SJ FALLON JULIA P	5 FIELD HENRY T 637-113.
	5K RICHARD EDWIN 5L RYAN AGNES C MRS	7 ENGBORG WILLIAM C 637-982
40	SM CHASON NATHAN	MEST PUTNAM AV /POST RO/ ALSO
40	68 VACANT 68 KELLEY AMELIA MRS 869-1393	KNOWN AS ROUTE 1 FR 2 LAFAYETTE PL M BEY BRYAM RD /B/ /RIGHT DDD/ /IRREGULARLY NUMBERED/ ZIP
10000	6C ANDERSON EDNA M 865-1869	CODE 06830
40	6F MACE RICHARD 661-1858 6F ADAMS VELMA A 865-4786	- 2 GREENWICH AV BEGINS
	6G JOHNSON BERNHARD W 661-8561	A PICKWICK CORNER BDG
	6F BRIGHT ROSANNA 6J BELCHER HELEN MRS	CCOKE THOMAS N 669-5263 INC REAL EST 5 CREENWICH FURS INC
	6K FELLOWS WILLIAM L	5 CREENWICH FURS INC 869-1421 6 TALBOT EVELYN M 661-9453
	6L SCHUSSER 661-749C MARGARET MRS	PICKWICK CORNER BDG  6 NUTMEGGER 869-8640
	6M ALLEN LE GRAND S 869-1047	PUBLISHING CORP THE 6 31-33 NORDHOLM H 865-7275
41	WELCH JEROME A 661-5555 MORTIMER & 869-2200	V INC CONTR 34 WEIR J G ARCHT 865-5789
	MORTIMER INC INS	6 35 VACANT ACCOUNTING SERVICE CO
WEST E	NO AV /OLD GREENWICH/ FR SOUND BEACH AV W TO 358	7 CHRISTIAN 869-2503 SCIENCE READING RDD
DDD/	RSIDE AV /RIVERSIDE/ /RIGHT ZIP CODE 06870	8 CODKE THOMAS N 661-3427 INSURANCE AGENCY INC
1	MACKEYS JOHN MOBILE SERVICE STAT	9 NEWHALL-REALTECH 865-8100 REALTORS
3	BABCOCK BOG THE BABCOCK H NASH ENGINEERING CO THE	GILDENS BETTY SILHOUETTE 869-1750
3	US GROUT CORP 637-4304	STUDIO CORSETTERE 11 QUILL STATIONERY SHOP 661-9348
	CONCRETE MFRS 3 1/2 WEST END CT BEGINS	12 CIRCLE ANTIQUE SHOP 869-3386 1/2 HOSACK JOHN G 869-9284
5	MC ELVERY ARTHUR W	MATT ISABEL N MRS 661-6074
7	637-1626 KRUPICKA ANTHONY K * 637-1278	BURKE ESTELLE S MRS 869-7148
8	PROFESSIONAL BOG	- 13 LAFAYETTE CT BEGINS
1	SCHMITT 0 M0 637-1751 SIEFERT F E M0 637-4397 WINCHESTER J 0 637-0554	14 GREENWICH BOOK SHOP 865-C817
	DENTIST BESAS & E DENTIST	15 RAYNOR T H REAL EST 865-4160
	637-2027 KITCHEN R N ND 637-3212 SMICK A A DENTIST	16 TRADITIONS AND 869-3757 TRENDS INC ANTIQUES 18 CAFE BAGATELLE REST
	LEWIS S J JA MD 637-2027	18 VACANT 869-8383
	FRASER DONALD 637-2067 VILLARREAL MANUEL 637-C197	19 NEWMAN JULIET 865-2230 STUDIO PHOTOGRAPHER NEWMAN 1 J 869-2230
	VACANT MARSH DOROTHY D MRS	PHOTOGRAPHER 19 PHUDENTIAL FUNDS INC
148	\$108E WILFELMINA 8 + 637-0454	20 DESIGN IMPORTS 865-3449 INC IMPORTERS

### **EDGEWATER DR 1967**

# IRECTORY-1967

881

EDGEWATER DR (Old Greenwich) fr 301 Sound Beach av W to dead

end Zip Code 06870

5⊚Mueller John W △ 637-0050

6⊙Leary Robert E A 637-9839 7⊙Kreimer Ralph C △ 637-0471

9⊙Hugus Wright Jr △ 637-9662

10⊚Masalski William J A 637-4408

11⊚Cotter John A △ 637-0620

12@Schier Bernard F \(\triangle\) 637-1847

13⊚Wisnom John O △ 637-0528 14⊙Taylor Robert B △ 637-3461

15@Fertig Arthur A \(\Delta\) 637-9717

16⊙Seagram M S Mrs △ 637-9576

161 Lockwood dr begins

17⊚Stowell Eldon △ 631-3040

18 Vacant

19@Bartlett Vivian L Mrs

△ 637-9383

21@Jones Philip S 🐧 637-3891

23 Burns William D Д 637-3861

24@Rippel Arthur W A 637-1496

25@Holmes Robert S A 637-3419 30@Higgins Everett W \(\triangle 637-0183\)

32@Behringer Edward H 🛆 637-9516

33⊚Miller Charles M △ 637-0243

34⊙Toomy Edmond F △ 637-1653

35 McGinty Edwin J

36 Sandreuter Oliver 🗘 637-0987

37⊚Thomas Noel △ 637-3458

39@Andruss Robert E

39\frac{1}{2} Mortimer dr begins

40⊙Houseman Charles T △ 637-2478

42 Heusted dr begins

45⊚Murphy Archibald △ 637-1425

47⊚Lockwood Elvin E △ 637-9460

49© Kenny Melvin J Д 637-3913

51@Lohman Laurence 🗘 637-2702

53⊙Liljegrin Albert M △ 637-0382

55@Wunderlick Gerold \( \Delta \) 637-2650

60 Hendrie dr begins

65@Connal Alan B A 637-3790

EDGEWOOD AV fr 304 W Putnam av

#### S END CT 1967

3 Maple st begins 6 Chestnut st begins 11 Elm st begins

-⊙Stolfi Canio F △ 869-3749

SOUTH CROSSWAY (Old Greenwich) fr 211 Shore rd W bey Cove rd to dead end (Right odd) Zip Code 06870

1 Middle Way ends

2@Hartman Joseph A 🛆 637-4149 7⊚Caulkins David S △ 637-0832

9 Cove rd crosses

-⊙Whipple A B C △ 637-0785

-OMichaelsen Edward H △ 637-0566

SOUTH END CT (Old Greenwich) fr 28½ W End av S to dead end Zip Code 06870

2 Palmer's Island begins 5@Ward Mattie Belle Mrs △ 637-0623

9⊙Abbott James J △ 637-9348

11 Woytowicz John Z A 637-3938 15⊙Parshall R E △ 637-9262

19© Elliott William R A 637-9334 23 Hertel Gerard F A 637-9668

25@Gilrov John J A 637-3071

SOUTH NEW (Byram) fr 45 N Water E to 46 Henry (Right even) Zip Code 10573

Sirbono Robert A Cristiano Marie I Mrs △ 531-7833

Shults Frances S Mrs A 531-6121 Stewart Jane Mrs 🗘 531-7597 10

⊗Bliska John 

△ 531-7221

Weber Ronald L A 531-8174 Beaver Claude T A 531-6350

17@Gasparrino William A 531-6842 Eller David T

SOUTH PARK AV (Old Greenwich) fr 7 Lockwood av S to dead end Zip Code 06870

52⊙ Moroso James C △ 637-9073

53@Smith John J A 637-2839

55 Perrone Lawrence Δ 637-1055

58@Bukowy H B

59© Quasnovsky M F A 637-0806

	d Beach Av (Old Greenwich)—	234 Farrell Annie Mrs A 637-0736
185	ottinued Old Greenwich Hobbies Inc pet	Sheridan William P A 637-3291 235 Village Pharmacy A 637-1748
100	shop	237 Old Greenwich Children's Shop
186	Mahoney J M real est	The clothing A 637-9084
MATERIAL	△ 637-2939	237r@VanTassel Evelyn S Mrs
	Artist Alley A 637-3990	Ellis Victoria O Mrs
187	Boles A M Mrs ins A 637-0546	239 Spelke L & Son shoes
	Koempel W P real est	△ 637-9180
	A 637-0546	240 Parker Byram N A 637-9224
	Cooke H S gift shop	Thibault Bernard J A 637-1009
	A 637-1860 Gisborne C C builder	242 Port of Call gifts A 637-0709 244 Bennett Jewelers A 637-0217
	△ 637-1258	244 Bennett Jewelers A 637-0217 246 Boles Nora W A 637-0384
	Boles A M Agency real est	Fulton M A Mrs A 637-0109
	△ 637-0546	Yarncraft Inc A 637-3953
	Boles M B Mrs ins A 637-0546	248 Copper Lantern The gifts
	Vacant	△ 637-3553
188	Home Oil Co The fuel oil	250 New England Shop antiques
100	△ 637-3606	△ 637-0326
189	Beers Nelson I Inc realtors	252 Foshay Charles E A 637-2259
	A 637-1784	Lockwood Mabele Mrs
180	Doyle D V ins Δ 637-1784 Palmer S P plumber	A 637-0310 254 Young Mothers clothing
1031	△ 637-0880	Δ 637-3743
190		256 Local Tailoring Co Д 637-1897
	The Д 637-1793	257⊚Stevenson S B △ 637-1452
1	90½ Arcadia rd begins	258 Hansen Elwin N △ 637-3970
191	Vacant	O'Rourke Cornelius M
193	Blackwell George P △ 637-9374	△ 637-2031
105	Sullaway Roebrt	259 Off-Center Barber Shop
195	Old Greenwich Liquor Shop	A 637-1161
199	Д 637-0446 Lake's Drug Store Д 637-1753	260 Old Greenwich Pharmacy
100	Flavorland rest A 637-2522	A 637-2482 261 Arcadia Tailors & Cleaners
	(2d fl) Vacant	△ 637-9124
200	Michael's Coiffures △ 637-3655	263 Camera Center A 637-9780
201	Mackey J J gasoline	264 Village Chevron gasoline
	△ 637-2822	△ 637-0420
202	Kerr's Pharmacy △ 637-0593	268 Watts Sterling Inc hdw
204	Gristede Bros Inc liquor	A 637-3641
9	05 W End av begins	269⊚Shuttleworth A V A 637-0119
206	State National Bank of Conn The	270r Vacant 271 Willox Alexander A 637-3804
	Greenwich office	⊙Herrmann Marion △ 637-2216
207	Sound Beach Fire Dept Inc	271r Shuttleworth A V Plumbing &
	Д 637-1717	Heating Co Д 637-0982
210	Arcadia Barber Shop △ 637-1830	272 Old Greenwich Beauty Shop
	(1) Besas A E dentist A 637-2027	△ 637-0730
	(2) Seyfert E G dentist	276 Curtis R S real est △ 637-9886
	△ 637-1383	McCullough John E A 637-9072
212	(4) Vacant	Curtis E S real est A 637-9886
214	Cuff's stationers $\triangle$ 637-1962 Stewart's Market $\triangle$ 637-1741	Curtis G M real est A 637-9886 278 Madeline's clothing A 637-0524
220	Village Inn The rest A 637-2545	
222	Costas Michael Z A 637-0970	279©Leary Thomas J A 637-1080
	Morris Richard E	Leary Thomas J Funeral Home △ 637-1080
225	Grand Central Market	280 Dane Robert A A 637-2819
000	Д 637-2227	Old Greenwich Tailors
228	Gristede Bros Inc grocers	△ 637-0038
000	Д 637-1733	Vacant
230	Stevenson's Liquor Store	282⊚Albonizio D J Å 637-2950
	A 637-1049	284 Merolla T L dentist A 637-0907
232	F & L Barber Shop A 637-1413	
	Old Greenwich Flower Shop	
	△ 637-0492	286⊚Larsen H Allen

#### SOUND BEACH AVE 1967

1026

1967—THE PRICE

Sound Beach Av (Old Greenwich) continued

Vacant

Siefert F E MD A 637-0657
Walters Rose L Mrs A 637-1533
293 Presbyterian Church of Old
Greenwich A 637-9828

295 Conover William △ 637-9152

301 Edgewater dr begins 305⊚Smith Gordon R S △ 637-0433 306 Seyfert Ernest G △ 637-1383

318 Van Slingerlandt J M Mrs

\$\int 637-1116\$
\$318\frac{1}{2}\$ Lockwood av begins\$
\$20\int Milton D T dentist \( \Delta \) 637-0106\$
\$21\int Lawder B T Mrs \( \Delta \) 637-9101
\$23\int O'Bryan John D \( \Delta \) 637-0312

325 Cherry la begins 326⊚Havenstein Paul A △ 637-0431 328 McCourt Robert Δ 637-4278
329 Ballard Edward G Δ 637-0405
330 McKeown Alexander Δ 637-2065
333 Deering Allen B Δ 637-4228
336 Mitchell Glen B Δ 637-2428

337 © Van Eck Nicholas A 637-3242 338 © Slater Richard J A 637-4243 339 Shoreland rd begins

341⊚Eberly Donald J △ 637-4071

342 Raymond st ends 343⊚Simpich William M △ 637-9098 344 Kendall George E △ 637-4244 346⊚Bradbury John C △ 637-0589

347⊚Madenford Mildred B Mrs ∆ 637-1369 349 Burke Richard J

350 St Saviours Episcopal Church Д 637-2262 353⊚Fonville Bryce M Д 637-4247

355⊚Morris William △ 637-9721 357⊙Lockwood F J △ 637-0218

360 St Claire av begins
365 Quintard av begins
366⊚Lockwood W Ralph A 637-2247
370⊚Moore Sydney Hart A 637-3551
372 Lincoln av begins
374⊚Wisniewski David E A 637-4412

375 Vista av begins

376 Shockley Robert B ↑ 637-1306 377 © Crescio Americo F ↑ 637-2533 380 © Sisson Helene Mrs ↑ 637-0821 382 © Miller Donald W ↑ 637-3286 384 © Moore Ralph P ↑ 637-3126

3841 Clark av begins

385⊙Sargeant John H △ 637-0729

389 Shore Acres dr begins

390 Vacant

393⊚Wright Harold S A 637-2566

394⊙Adams W J archt △ 637-0238

#### W END AVE 1967

Suffill Marie T Mrs A 661-9684 Миггау С Mrs Д 869-1156

WEST END AV (Old Greenwich) fr 205 Sound Beach av W to 358 Riverside av (Riverside) (Right odd) Zip Code 06870

Babcock Bdg The Babcock H N consulting eng △ 637-3300

3½ West end ct begins

5 McElvery Arthur W A 637-1626

7⊚Krupicka A K △ 637-1278 8 Palmer R J Mrs A 637-0268

9⊙Peterson Albert J △ 637-0302 10 Somyas Imre △ 637-2280 11 Rhines Dana W △ 637-1281 11 14 Davis Mary Mrs A 637-9637 Light John V A 637-4457

14r⊚Slobe Wilhelmina B A 637-0494 Hunter James △ 637-0564

Williams Patricia H 15

Danielson Eric G A 637-0856

18⊙Watts Vera P Mrs △ 637-0264

18r Watts Sterling E Jr ↑ 20⊚ Tammany Edward J ↑ 637-0653 20r Murdock Hugh W A 637-0236

Kelley Edward H Jr A 637-1095 22© Tammany Edward J A 637-9361

23⊙Bova John W △ 637-2604

24⊙Sarin Margaret Mrs A 637-0787

26 Marple Charles E △ 637-2362 28⊙Sprague Daniel K △ 637-0924

28 S End ct begins

30⊙Jones Waldo F △ 637-1221

Sewage Plant

Vacant

39 Arch st ends

WEST END CT (Old Greenwich) fr 3½ West End av N then W to dead end (Right odd) Zip Code 06870

Stehman Walter J A 637-1220 Schuler Frieda Mrs A 637-9921

Field Henry T A 637-1132

Engborg William C

WEST LAKE AV (Riverside) fr 82 Willowmere cir W then N to 119 do

WEST OLD MILL RD fr 370½ Round Hill rd NW to Porchuck rd Zip Code 06830

1 Rollins Alfred W Rev △ 896-6186

Round Hill Fire Dont

Target Street

Cross Street

<u>Source</u> Price & Lee's City Directory

# EDGEWATER DR 1961

EDGEWATER DR 1901
7AMcMurray Maurice
- Utterback John D (
—∆Crockett Jack G ⊚
—AHarding Alba W ⊚
EDGAR RD fr Lake av
W to Round Hill rd
1 — ∴Stearns Myron M ⊙
EDCEWATED DP (OU
EDGEWATER DR (Old Greenwich) fr 301
Sound Beach av W
5△Mueller John W ⊚
6∆Leary Robert E ⊙
7△Lane Robert M ⊙
9∆Campbell J P ⊚
10 Wilson M F Mrs (5)
11ACotter John A 🔘
12 A Schier Bernard F @
13 A Wisnom John A ① 14 A Taylor Robert B ②
15 Fertig Arthur A
16∆Seagram M Mrs ⊙
. 16} Lockwood dr be-
gins
17∆ Vance William C ⊙
18 Austin Kenneth L R
19 A Bartlett George Go
- 21 Å Jones Philip S ⊚ 23 Å Kendall David A ⊚
2021 Reinnel Arthur W 6
s 24 A Rippel Arthur W © 25 A Holmes Robert S ©
,

### **EDGEWATER DR 1961**

1961-772 Edgewater Dr (Old Greenwich)-continued 30∆Higgins Everett W 32 AMcNair Eben O 3do 33 A Miller Charles Mo 34△Toomy Edmond F ⊙ 35 A Callahan Paul A (1) 36 \ Sandreuter Oliver (1) 37△Rivas Costa S ⊙ 39△Rvdell Eva H 394 Mortimer William 40△Sandreuter Heusted dr begins 45△ Hittle Richard H ⊙ 47 A Hammond R A Mrs 49 Connal Allan B 51 A Lohman Laurence (1) 53 A Bonhage K W Mrs © 60 Hendrie dr begins 65△Wood John C ⊙ EDGEWOOD AV fr 304 W Putnam av S to 71½ Hamilton av 1 Bean Frank ARomeo John Jr ARomeo Ben Rock Bit Service Co contrs supplies

S END CT 1961

GREE SOUTH END CT (Old Greenwich) fr 281 W End av S to dead end 2 Palmer's Island begins 5 Shorey Clark W 9△Abbott James J ⊙ 11△Helweg Robert F ⊙ 15△Parshall R E ⊙ 19 A Elliott William R ( 23△Hertel Gerard F ⊙ 25 A Fitter James C 💿 SOUTH NEW (Byram) fr 45 N Water E to 46 Henry (Right even) 7 Carlough Goldie Mrs ACarroll Robert F Sirbono Robert A 10 A Bliska John (1) A Wolf Joseph 16\(\text{\textit{Bartos George}}\) (0) A Yanik John 17A Smith Emily Mrs 1 SOUTH PARK AV (Old Greenwich) fr 7 Lockwood av S (Right odd) 52A Moroso James C (1) 53△Smith John J ⊙ 55 A Perrone Lawrence 58 A Bukowy H B

	SOUND BEAC	
	WATCH DIKECIOKY-	-1961 859
d	188 Home Oil Co The fuel oil	242△Port of Call gifts
f	189∆Beers Nelson I Inc realtors	246 ABoles Nora W
	ADoyle D V ins	AFulton M A Mrs AYarneraft Inc
	189r A Palmer S P plumb- er	248 Modern Shoe Repair ATurnover Shop cloth-
3	190 Arcadia rd begins 191 △ Eaton Bros hdw	ing 250△New England Shop
	193 A Spezzano Dominick R A Blackwell George P	antiques 252∆Foshay Charles E
	195∆Old Greenwich Liq- uor Shop	ALockwood M E Mrs 254 A Young Mothers cloth-
0	199∆Lake's Drug Store ∆Stewart's Market	ing 256∆Local Tailoring Co
9	△Weising G J Jr sail- mkr	257 A Stevenson S B (6)
	200 △ Fairfield County	258 Dawson Donald W DO'Rourke Cornelius
)	Trust Company The	M 259△Off-Center Barber
25	AHirschberg Pettengill and Strong lwyrs	Shop 260∆Old Greenwich Phar-
	201 A Graves' Service Sta-	macy
S	tion gasoline 202 A Kerr's Pharmacy	260r Vacant 261 Arcadia Tailors &
1*	204△Gristede Bros Inc liq- uor	Cleaners 263∆Camera Center
S	205 W End av begins 206♠National Bank &	264 AOld Greenwich Calso Service gasoline
i	Trust Co of Fair- field County-Old	station 268△Watts S E Jr hdw
	Greenwich office 207△Sound Beach Fire	269∆Shuttleworth A V ⊚
D)	Dept Inc	271 △Clifford Francis P
-	210 △ Arcadia Barber Shop △(1) Besas A E dentist	ASheridan Peter F
)	A(2)Seyfert E G den- tist	271r∧Shuttleworth A V Plumbing & Heat-
t	△(4)Kohler A A adv 212△Cuff's stationers	ing Co 272∆Old Greenwich Beau-
	214 Stewart's Market 220∆Village Inn The rest	ty Shop 276∧Lucas Kenneth W
	222 Costas Michael Z	ACurtis E S real est ACurtis G M real est
S	Mrs	278△Madeline's clothing 279△Leary Thomas J
-	Market grocers	ALeary Thomas J Fu- neral Home
5	228 A Gristede Bros Inc	280 ∧ Mackey Thomas J
e	230∆Stevenson's Liquor Store	AOld Greenwich Tailors
3	232∆Carmen Barber Shop ČCopper Lantern The	ABircher Elizabeth W
2	musical instru- ments	282 ∧ Albonizio D J ⊚ 284 ∧ Merolla T L dentist
t	234 A Farrell Annie Mrs A Sheridan William P	285∆Old Greenwich School
1	235 A Village Pharmacy	286∆Paffido C Mrs ⊚
	236 Vacant 237r∆Hermann Marion T	292∆Oldford Frederick E ∧Montimurro J A MD
1	AOld Greenwich Children's Shop The	ARead F A MD AWalters Rose L Mrs
prt	clothing	295∆Presbyterian Church of Old Greenwich
t	239△Spelke L & Son shoes 240△Parker Byram N	△Mundell William E
	AThibault Bernard J	Rev
	1204 - 6 7	

Sound Beach Av (Old
Greenwich)—cont
301 Edgewater dr be-
gins
305∆Massoletti J D ⊚
306△Seyfert Ernest G ⊚
310∆Zint Frank M ⊚
311 ABrock W H MD (
312 Atkins R T MD   Schwitt D MD
ÄSchmitt D MD ÄEllef Helen Mrs
314 Vacant
316 Kaestner William J
317 Willow la begins
318 \( \text{VanSlingerlandt J M} \)
Mrs 💿
318½ Lockwood av be-
gins
320 △ Milton D T dentist⊙
321 Lawder B T Mrs 💿
323 O'Bryan John D ©
325 Cherry la begins 326∆Havenstein Paul A⊚
328 Murphy Archibald ©
229 A Rallard Edward G
329 A Ballard Edward G © 330 A Ingham Robert H
333∆Bowman Elizabeth C
Mrs
336△Rands Robert A ⊚
337∆VanEck Nicholas ⊙
338 ∆ Houck Louis T ⊚
339 Shorelands rd be-
gins 341△Leonard W M ⊚
342 Raymond st begins
343 A Simpich William M
0
344∆Jagodzinski Benja-
min F ⊚
346 Bradbury John C   247 A Made ford S. I.
347 A Madenford S J 💿
349 Å Horford James J ⊚ 350 St Saviour's Episco-
pal Church
355△Grey Sally M Mrs ⊚
357∆Lockwood F J ⊚
360 St Claire av begins
365 Quintard av begins
366∆Lockwood W Ralph⊚
370△MacKenzie M K ⊚
372 Lincoln av begins
374 Gilbert Richard L   275 Vista av begins
375 Vista av begins

<u>Target Street</u> <u>Cross Street</u>

eet Source

Price & Lee's City Directory

### **W END AVE 1961**

△(5G)Belcher Edwin S (5H) Valden Donald S A(5J) Gottofrey Jeanne Mrs A(5K)Newton F C Mrs A(5L) Miller I D Mrs A(5M)Rosenberg David (6A) Vacant A(6B)Kelley Amelia Mrs A(6C) Kimball Margaret Mrs A(6D) Hart Maude Mrs △(6E)Geyer Mary A A(6F)Bancroft PS A(6G)Johnson B W (6H) Bright Rosanna A(6J) Faught Irene Mrs △(6K)Merrill Paul O A(6L)Schusser M Mrs A(6M) Allen LeGrand 41△Glenen Margaret Mrs ABueb Jeanne Mrs △Beck E M MD AMurray C Mrs 1 AV (Old WEST END 205 fr Greenwich) Sound Beach av W 360 Riverside av (Riverside) (Right odd) 3 Babcock Bdg The ABabcock H N consulting eng 5AMcElvery Arthur W

#### W END AVE 1961

878 1961-West End Av (Old Greenwich)—continued 5r A Engborg W C Jr AGrant Rose L Mrs Engborg William C ASchuler Freda Mrs 7∆Krupicka A K ⊚ 8△Palmer R J Mrs ⊙ 9△Peterson Albert ⊚ 10 A Somyas Imre 11 ARhines Dana W 14△Beecher William 14r△Slobe Wilhelmina B A Hunter James 16 Howard Michael Jo 18△Watts Vera P Mrs⊚ 18r△Watts Sterling E Jr 20△Tammany E J ⊙ 20r Daugherty William H AKelley Edward H Jr 21△Pack George 22 A Tammany Edward J 23△Bova John W 24△Sariu Victor P ⊚ 28△Sprague Daniel K ⊙ 28½ South End ct begins 30△Jones Waldo F ⊚ Sewage Plant 38 Christie Leonard D 39 Arch st ends WEST OLD MILL RD fr Round Hill rd NW to N Porchuck rd —△Samuelson C L ⊚ -r Round Hill Fire Dept — △Gary Wistar —△Schulze Edward ⊚ —△Schulze William ⊙ —∴Irvine William J⊙ APrendergast A K Mrs -off Henkel David S

A Lookton John D @

### **Old Greenwich School**

285 Sound Beach Avenue Old Greenwich, CT 06870

Inquiry Number: 7273933.8

March 09, 2023

# The EDR Aerial Photo Decade Package



### **EDR Aerial Photo Decade Package**

03/09/23

Site Name: Client Name:

Old Greenwich School

285 Sound Beach Avenue

Old Greenwich, CT 06870

EDR Inquiry # 7273933.8

Langan Environmental Services

555 Long Wharf Drive

New Haven, CT 06511

Contact: Elyssa Schwendy



Environmental Data Resources, Inc. (EDR) Aerial Photo Decade Package is a screening tool designed to assist environmental professionals in evaluating potential liability on a target property resulting from past activities. EDR's professional researchers provide digitally reproduced historical aerial photographs, and when available, provide one photo per decade.

#### Search Results:

Year	Scale	Details	Source
2018	1"=500'	Flight Year: 2018	USDA/NAIP
2014	1"=500'	Flight Year: 2014	USDA/NAIP
2010	1"=500'	Flight Year: 2010	USDA/NAIP
2006	1"=500'	Flight Year: 2006	USDA/NAIP
1996	1"=500'	Flight Date: April 15, 1996	CTMAGIC
1991	1"=500'	Acquisition Date: January 01, 1991	USGS/DOQQ
1985	1"=500'	Flight Date: March 16, 1985	USDA
1979	1"=500'	Flight Date: June 14, 1979	USDA
1971	1"=500'	Flight Date: April 24, 1971	USGS
1960	1"=500'	Flight Date: February 04, 1960	USGS
1958	1"=500'	Flight Date: August 05, 1958	USGS
1951	1"=500'	Flight Date: September 24, 1951	CTMAGIC
1949	1"=500'	Flight Date: March 14, 1949	USGS
1941	1"=500'	Flight Date: October 06, 1941	USGS
1934	1"=500'	Flight Date: April 18, 1934	FAIR


When delivered electronically by EDR, the aerial photo images included with this report are for ONE TIME USE ONLY. Further reproduction of these aerial photo images is prohibited without permission from EDR. For more information contact your EDR Account Executive.

#### **Disclaimer - Copyright and Trademark Notice**

This Report contains certain information obtained from a variety of public and other sources reasonably available to Environmental Data Resources, LLC. It cannot be concluded from this Report that coverage information for the target and surrounding properties does not exist from other sources. This Report is provided on an "AS IS", "AS AVAILABLE" basis. NO WARRANTY EXPRESS OR IMPLIED IS MADE WHATSOEVER IN CONNECTION WITH THIS REPORT. ENVIRONMENTAL DATA RESOURCES, LLC AND ITS SUBSIDIARIES, AFFILIATES AND THIRD PARTY SUPPLIERS DISCLAIM ALL WARRANTIES, OF ANY KIND OR NATURE, EXPRESS OR IMPLIED, ARISING OUT OF OR RELATED TO THIS REPORT OR ANY OF THE DATA AND INFORMATION PROVIDED IN THIS REPORT, INCLUDING WITHOUT LIMITATION, ANY WARRANTIES REGARDING ACCURACY, QUALITY, CORRECTNESS, COMPLETENESS, COMPREHENSIVENESS, SUITABILITY, MERCHANTABILITY, FITNESS FOR A PARTICULAR PURPOSE, TITLE, NON-INFRINGEMENT, MISAPPROPRIATION, OR OTHERWISE. ALL RISK IS ASSUMED BY THE USER. IN NO EVENT SHALL ENVIRONMENTAL DATA RESOURCES, LLC OR ITS SUBSIDIARIES, AFFILIATES OR THIRD PARTY SUPPLIERS BE LIABLE TO ANYONE FOR ANY DIRECT, INCIDENTAL, INDIRECT, SPECIAL, CONSEQUENTIAL OR OTHER DAMAGES OF ANY TYPE OR KIND (INCLUDING BUT NOT LIMITED TO LOSS OF PROFITS, LOSS OF USE, OR LOSS OF DATA), ARISING OUT OF OR IN ANY WAY CONNECTED WITH THIS REPORT OR ANY OF THE DATA AND INFORMATION PROVIDED IN THIS REPORT. Any analyses, estimates, ratings, environmental risk levels, or risk codes provided in this Report are provided for illustrative purposes only, and are not intended to provide, nor should they be interpreted as providing any facts regarding, or prediction or forecast of, any environmental risk or conditions in, on or at any property.

Copyright 2023 by Environmental Data Resources, Inc. All rights reserved. Reproduction in any media or format, in whole or in part, of any report or map of Environmental Data Resources, Inc., or its affiliates, is prohibited without prior written permission.


EDR and its logos (including Sanborn and Sanborn Map) are trademarks of Environmental Data Resources, LLC or its affiliates. All other trademarks used herein are the property of their respective owners.


































Appendix F	Environmental Database Report	

**Old Greenwich School** 

285 Sound Beach Avenue Old Greenwich, CT 06870

Inquiry Number: 7273933.2s

March 09, 2023

The EDR Radius Map™ Report with GeoCheck®



6 Armstrong Road, 4th floor Shelton, CT 06484 Toll Free: 800.352.0050 www.edrnet.com

### **TABLE OF CONTENTS**

SECTION	PAGE
Executive Summary.	ES1
Overview Map.	2
Detail Map.	3
Map Findings Summary	<b>4</b>
Map Findings.	8
Orphan Summary	
Government Records Searched/Data Currency Tracking	GR-1
GEOCHECK ADDENDUM	
Physical Setting Source Addendum	A-1
Physical Setting Source Summary	A-2
Physical Setting SSURGO Soil Map.	A-5
Physical Setting Source Map	A-14
Physical Setting Source Map Findings.	A-16
Physical Setting Source Records Searched	PSGR-

Thank you for your business.
Please contact EDR at 1-800-352-0050
with any questions or comments.

#### **Disclaimer - Copyright and Trademark Notice**

This Report contains certain information obtained from a variety of public and other sources reasonably available to Environmental Data Resources, LLC. It cannot be concluded from this Report that coverage information for the target and surrounding properties does not exist from other sources. This Report is provided on an "AS IS", "AS AVAILABLE" basis. NO WARRANTY EXPRESS OR IMPLIED IS MADE WHATSOEVER IN CONNECTION WITH THIS REPORT. ENVIRONMENTAL DATA RESOURCES, LLC AND ITS SUBSIDIARIES, AFFILIATES AND THIRD PARTY SUPPLIERS DISCLAIM ALL WARRANTIES, OF ANY KIND OR NATURE, EXPRESS OR IMPLIED, ARISING OUT OF OR RELATED TO THIS REPORT OR ANY OF THE DATA AND INFORMATION PROVIDED IN THIS REPORT, INCLUDING WITHOUT LIMITATION, ANY WARRANTIES REGARDING ACCURACY, QUALITY, CORRECTNESS, COMPLETENESS, COMPREHENSIVENESS, SUITABILITY, MERCHANTABILITY, FITNESS FOR A PARTICULAR PURPOSE, TITLE, NON-INFRINGEMENT, MISAPPROPRIATION, OR OTHERWISE. ALL RISK IS ASSUMED BY THE USER. IN NO EVENT SHALL ENVIRONMENTAL DATA RESOURCES, LLC OR ITS SUBSIDIARIES, AFFILIATES OR THIRD PARTY SUPPLIERS BE LIABLE TO ANYONE FOR ANY DIRECT, INCIDENTAL, INDIRECT, SPECIAL, CONSEQUENTIAL OR OTHER DAMAGES OF ANY TYPE OR KIND (INCLUDING BUT NOT LIMITED TO LOSS OF PROFITS, LOSS OF USE, OR LOSS OF DATA) INFORMATION PROVIDED IN THIS REPORT. Any analyses, estimates, ratings, environmental risk levels, or risk codes provided in this Report are provided for illustrative purposes only, and are not intended to provide, nor should they be interpreted as providing any facts regarding, or prediction or forecast of, any environmental risk for any property. Only an assessment performed by a qualified environmental professional can provide findings, opinions or conclusions regarding the environmental risk or conditions in, on or at any property.

Copyright 2023 by Environmental Data Resources, LLC. All rights reserved. Reproduction in any media or format, in whole or in part, of any report or map of Environmental Data Resources, LLC, or its affiliates, is prohibited without prior written permission.

EDR and its logos (including Sanborn and Sanborn Map) are trademarks of Environmental Data Resources, LLC or its affiliates. All other trademarks used herein are the property of their respective owners.

A search of available environmental records was conducted by Environmental Data Resources, Inc (EDR). The report was designed to assist parties seeking to meet the search requirements of EPA's Standards and Practices for All Appropriate Inquiries (40 CFR Part 312), the ASTM Standard Practice for Environmental Site Assessments (E1527-21), the ASTM Standard Practice for Environmental Site Assessments for Forestland or Rural Property (E 2247-16), the ASTM Standard Practice for Limited Environmental Due Diligence: Transaction Screen Process (E 1528-14) or custom requirements developed for the evaluation of environmental risk associated with a parcel of real estate.

### TARGET PROPERTY INFORMATION

#### **ADDRESS**

285 SOUND BEACH AVENUE OLD GREENWICH, CT 06870

### **COORDINATES**

Latitude (North): 41.0296560 - 41<sup>^</sup> 1' 46.76" Longitude (West): 73.5691420 - 73<sup>^</sup> 34' 8.91"

Universal Tranverse Mercator: Zone 18 UTM X (Meters): 620288.4 UTM Y (Meters): 4542823.5

Elevation: 9 ft. above sea level

### USGS TOPOGRAPHIC MAP ASSOCIATED WITH TARGET PROPERTY

Target Property Map: 11730145 STAMFORD, CT

Version Date: 2018

#### **AERIAL PHOTOGRAPHY IN THIS REPORT**

Portions of Photo from: 20140718 Source: USDA

### MAPPED SITES SUMMARY

### Target Property Address: 285 SOUND BEACH AVENUE OLD GREENWICH, CT 06870

Click on Map ID to see full detail.

MAP ID	SITE NAME	ADDRESS	DATABASE ACRONYMS	RELATIVE ELEVATION	DIST (ft. & mi.) DIRECTION
A1	GREENWICH BOEUATION	285 SOUND BEACH AVE	CT ASBESTOS		TP
A2	GREENWICH PUBLIC SCH	285 SOUTH BEACH AVE	CT ASBESTOS		TP
A3	OLD GREENWICH ELEM S	285 SOUND BEACH AVE	CT AIRS		TP
A4	GREENWICH PUBLIC SCH	285 SOUND BEACH	CT ASBESTOS		TP
A5	GREENWICH PUBLIC SCH	285 SOUND BEACH AVE	CT ASBESTOS		TP
A6	GREENWICH PUBLIC SCH	285 SOUND BEACH AVE	CT ASBESTOS		TP
A7	GREENWICH PUBLIC SCH	285 SOUND BEACH AVE	CT ASBESTOS		TP
A8	GREENWICH PUBLIC SCH	285 SOUND BEACH AVE	CT ASBESTOS		TP
A9		285 SOUND BEACH AVE.	ERNS		TP
A10	OLD GREENWICH ELEMEN	285 SOUND BEACH AVE	US AIRS, FINDS, ECHO		TP
A11	OLD GREENWICH SCHOOL	285 SOUND BEACH AVEN	CT UST		TP
A12	GREENWICH PUBLIC SCH	285 SOUND BEACH AVE	CT ASBESTOS		TP
A13	GREENWICH PUBLIC SCH	285 SOUND BEACH AVE	CT ASBESTOS		TP
A14	OLD GREENWICH ELEM S	285 SOUND BEACH AVE	CT AIRS		TP
A15	GREENWICH PUBLIC SCH	285 SOUND BEACH AVE	CT ASBESTOS		TP
A16	GREENWICH PUBLIC SCH	285 SOUND BEACH AVE	CT ASBESTOS		TP
A17	OLD GREENWICH SCHOOL	285 SOUND BEACH AVEN	CT LUST		TP
A18	GREENWICH PUBLIC SCH	285 SOUND BEACH AVE	CT ASBESTOS		TP
B19	LEARY THOMAS J FUNER	279 SOUND BEACH AVE	EDR Hist Cleaner	Higher	23, 0.004, ENE
B20	SOUND BEACH AUTO	264 SOUND BEACH AVEN	CT SDADB	Higher	46, 0.009, East
B21	OLD GREENWICH CLEANE	270 SOUND BEACH AVE	CT MANIFEST	Higher	94, 0.018, ENE
B22	FEINSOD HARDWARE	268 SOUND BEACH AVE	CT MANIFEST	Higher	110, 0.021, ENE
C23	JOHN TSI	25 EDGEWATER DR OLD	CT MANIFEST	Lower	132, 0.025, SW
B24	OLD GREENWICH CLEANE	280 SOUND BEACH AVE	RCRA-SQG, CT SDADB, FINDS, ECHO, CT CPCS, NY	Higher	137, 0.026, ENE
B25	ALBONIZIO FRANK EST	280 SOUND BEACH AVE	CT MANIFEST	Higher	137, 0.026, ENE
B26	OLD GREEENWICH CLEAN	280 SOUND BEACH AVE	NY MANIFEST	Higher	137, 0.026, ENE
B27	MARIETTA R STONE ADM	280 SOUND BEACH AVE	CT MANIFEST	Higher	137, 0.026, ENE
B28	OLD GREENWICH TAILOR	280 SOUND BEACH AVE	CT UST	Higher	137, 0.026, ENE
B29	OLD GREENWICH TAILOR	280 SOUND BEACH AVE	CT MANIFEST, CT NPDES, CT UIC	Higher	137, 0.026, ENE
B30	OLD GREENWICH TAILOR	280 SOUND BEACH AVE	EDR Hist Cleaner	Higher	137, 0.026, ENE
C31	CONDEC CORP	41.028746/-73.569995	PFAS ECHO	Higher	140, 0.027, SW
B32	SNET	245 SOUND BEACH AVE	RCRA NonGen / NLR, FINDS, ECHO	Higher	155, 0.029, NE
B33	OLD GREENWICH CENTRA	245 SOUND BEACH AVE	CT UST	Higher	155, 0.029, NE
B34	VILLAGE CHEVRON	264 SOUND BEACH AVE	EDR Hist Auto	Higher	159, 0.030, ENE
B35	EXXON MOBIL	264 SOUND BEACH AVE	CT UST	Higher	159, 0.030, ENE
B36	BP GAS STATION	264 SOUND BEACH AVE.	CT LUST, CT SPILLS, CT CPCS	Higher	159, 0.030, ENE
B37	OLD GREENWICH AUTO S	264 SOUND BEACH AVEN	NY MANIFEST	Higher	159, 0.030, ENE
B38	J & S CLEANERS CORP	256 SOUND BEACH AVE	RCRA-VSQG, FINDS, ECHO, NY MANIFEST	Higher	187, 0.035, NE
B39	J & S CLEANERS CORP	256 SOUND BEACH AVE	CT MANIFEST	Higher	187, 0.035, NE

### MAPPED SITES SUMMARY

### Target Property Address: 285 SOUND BEACH AVENUE OLD GREENWICH, CT 06870

Click on Map ID to see full detail.

MAP ID	SITE NAME	ADDRESS	DATABASE ACRONYMS	RELATIVE ELEVATION	DIST (ft. & mi.) DIRECTION
D40	CVS01898	225 SOUND BEACH AVEN	CT SPILLS, CT MANIFEST	Higher	250, 0.047, NNE
D41	CVS # 1898	225 SOUND BEACH AVE	PA MANIFEST	Higher	250, 0.047, NNE
D42	CVS PHARMACY 1898	225 SOUND BEACH AVE	RCRA-VSQG	Higher	250, 0.047, NNE
E43	MOBIL OIL CORP SERV	205 SOUND BEACH AVE	RCRA-SQG, CT SDADB, CT SPILLS, FINDS, ECHO	Higher	499, 0.095, NNE
E44	MACKEYS JOHN MOBIL S	205 SOUND BEACH AVE	EDR Hist Auto	Higher	499, 0.095, NNE
E45		205 SOUND BEACH AVEN	CT LUST, CT SPILLS	Higher	499, 0.095, NNE
E46	MOBIL OIL SERVICE ST	205 SOUND BEACH AVE	CT UST	Higher	499, 0.095, NNE
E47	MOBIL OIL CORP	205 SOUND BEACH AVE	CT MANIFEST	Higher	499, 0.095, NNE
E48	JOHN MECKEYS SERVICE	205 SOUNDBEACH AVE	CT MANIFEST	Higher	499, 0.095, NNE
E49	MACKEYS JOHN MOBILE	201-205 SOUND BEACH	EDR Hist Auto	Higher	544, 0.103, NNE
F50	WONG JAMES LAUNDRY &	21 ARCADIA RD	RCRA-SQG, FINDS, ECHO	Higher	588, 0.111, NNE
51	TIM LUFKIN	9 WILLOW RD.	CT LUST, CT CPCS	Higher	628, 0.119, SSE
E52	OLD GREENWICH FIRE S	SOUND BEACH AVENUE	CT UST	Higher	672, 0.127, North
F53	SOUNDVIEW NORTH SERV	35 ARCADIA RD	CT UST	Higher	686, 0.130, NE
F54	APACHE OIL	35 ARCADIA RD	CT LUST, CT SPILLS, CT ENF, CT MANIFEST, CT NPDE	S Higher	686, 0.130, NE
F55	ABBOTT ATLANTIC SERV	35 ARCADIA RD.	CT CPCS	Higher	686, 0.130, NE
F56	KINGS 3635	26 ARCADIA ROAD	RCRA-VSQG	Higher	741, 0.140, NNE
G57	KINGS SHOPPING CENTE	178-188 SOUND BEACH	CT UST	Higher	757, 0.143, NNE
G58	PORRICELLI PROPERTIE	184 188 SOUND BEACH	CT LUST, CT CPCS	Higher	757, 0.143, NNE
59	CROWN FUEL	321 RIVERSIDE AV	RCRA-VSQG	Higher	761, 0.144, West
F60	FRED DURANTE CONSTRU	PARK & ARCADIA	CT MANIFEST	Higher	781, 0.148, NE
61	ESTATE OF WILLIAM HA	24 HENDRIE DR. EXT.	CT LUST, CT CPCS	Higher	796, 0.151, SSW
62	TOM BURKE	40 ARCADIA RD.	CT LUST, CT CPCS	Higher	905, 0.171, NE
63	CHARLES CONKLIN	27 LOCKWOOD AVE.	CT LUST, CT CPCS	Higher	1069, 0.202, ESE
64	MRS. LANGER	8 COVE RIDGE LN	CT LUST, CT CPCS	Higher	1076, 0.204, SW
H65	L. HICKS	19 BENJAMIN ST.	CT LUST, CT CPCS	Higher	1180, 0.223, ESE
<b>I66</b>	BRIGHTON CLEANERS	146 SOUND BEACH AVE	CT MANIFEST	Higher	1211, 0.229, North
167	BRIGHTON CLEANERS	146 SOUND BEACH AVE	RCRA-SQG, FINDS, ECHO, NY MANIFEST, RI MANIFES	T Higher	1211, 0.229, North
68	KOHNES RES.	24 INNIS LANE	CT LUST, CT CPCS	Higher	1216, 0.230, East
69	GREG LUTHER	4 RAYMOND ST	CT LUST, CT CPCS	Higher	1262, 0.239, SE
H70	GILBERT ESTATE ATTNY	27 BENJAMIN PL.	CT LUST, CT SPILLS, CT CPCS	Higher	1263, 0.239, SE
H71	MR. DERMOT WALSH	22 BENJAMIN ST.	CT LUST, CT CPCS	Higher	1308, 0.248, ESE
72	R. TEARE	5 EAGGLESTON LANE	CT LUST, CT SPILLS, CT CPCS	Higher	1400, 0.265, SSW
73	MICHAEL KARP	9 BEN COURT	CT LUST, CT CPCS	Higher	1440, 0.273, ESE
74	PHILIPS RESIDENCE	2 WESKUM WOOD ROAD	CT LUST, CT CPCS	Higher	1650, 0.312, NW
J75	CHRIS CHRISEAE	7 MEADOW RD	CT LUST, CT SPILLS, CT CPCS, CT ENF	Higher	1741, 0.330, West
J76	BURKE RESIDENCE	92 MEADOW ROAD & RIV	CT LUST, CT SPILLS, CT CPCS	Higher	1765, 0.334, West
77	MIKE TUSHMAN	63 LOCKWOOD AVE.	CT LUST, CT CPCS	Higher	1829, 0.346, East
78	AZOFF RESIDENCE	7 SAINT CLAIRE AVENU	CT LUST, CT SPILLS, CT CPCS	Higher	1871, 0.354, SSE

### MAPPED SITES SUMMARY

Target Property Address: 285 SOUND BEACH AVENUE OLD GREENWICH, CT 06870

Click on Map ID to see full detail.

MAP ID	SITE NAME	ADDRESS	DATABASE ACRONYMS	RELATIVE ELEVATION	DIST (ft. & mi.) DIRECTION
79	BUDINGTON ESTATE	3 QUINTARD AVE	CT LUST, CT CPCS	Higher	1872, 0.355, SSE
80	FIS RESIDENCE	11 PELL PLACE	CT LUST, CT CPCS	Higher	1885, 0.357, NNW
K81	BACON, MARGE	58 WINTHROP DRIVE	CT LUST, CT CPCS	Higher	2029, 0.384, NW
82	MR. & MRS. PHILLIPS	2 WESSKUM WOOD RD	CT LUST, CT CPCS	Higher	2120, 0.402, WNW
83	FISS	11 PELL PL RIVERSIDE	CT LUST, CT CPCS	Higher	2136, 0.405, NNW
K84	ROGERS, RAY	61 WINTHROP DRIVE	CT LUST, CT CPCS	Higher	2153, 0.408, NNW
85	INNIS ARDEN GOLF	TOMACK AVE.	CT LUST, CT CPCS	Higher	2502, 0.474, ESE
86	STREET RESIDENCE	25 TOWER ROAD	CT LUST	Higher	2594, 0.491, SW
87	E. J. GAISSER INC	49 LIBERTY PLACE	SEMS-ARCHIVE, CORRACTS, RCRA-TSDF, CT SDADB	, CT Higher	5167, 0.979, ENE

### TARGET PROPERTY SEARCH RESULTS

The target property was identified in the following records. For more information on this property see page 8 of the attached EDR Radius Map report:

Site	Database(s)	EPA ID
GREENWICH BOEUATION 285 SOUND BEACH AVE OLD GREENWICH, CT	CT ASBESTOS	N/A
GREENWICH PUBLIC SCH 285 SOUTH BEACH AVE GREENWICH, CT 06870	CT ASBESTOS	N/A
OLD GREENWICH ELEM S 285 SOUND BEACH AVE OLD GREENWICH, CT 06870	CT AIRS	N/A
GREENWICH PUBLIC SCH 285 SOUND BEACH OLD GREENWICH, CT 06870	CT ASBESTOS	N/A
GREENWICH PUBLIC SCH 285 SOUND BEACH AVE GREENWICH, CT 06870	CT ASBESTOS	N/A
GREENWICH PUBLIC SCH 285 SOUND BEACH AVE GREENWICH, CT 06870	CT ASBESTOS	N/A
GREENWICH PUBLIC SCH 285 SOUND BEACH AVE GREENWICH, CT 06870	CT ASBESTOS	N/A
GREENWICH PUBLIC SCH 285 SOUND BEACH AVE GREENWICH, CT 06870	CT ASBESTOS	N/A
285 SOUND BEACH AVE. 285 SOUND BEACH AVE. OLD GREENWICH, CT 06870	ERNS NRC Report #: 71779 Incident Date Time: 1991-02-26 08:03:00	N/A
OLD GREENWICH ELEMEN 285 SOUND BEACH AVE GREENWICH, CT 06830	US AIRS Database: US AIRS MINOR, Date of Government Version: 10	N/A 1/12/2016

EPA plant ID:: 110001728872

**FINDS** 

Registry ID:: 110001728872

**ECHO** 

Registry ID: 110001728872

OLD GREENWICH SCHOOL CT UST N/A 285 SOUND BEACH AVEN Facility Id: 57-4748 GREENWICH, CT 06830 Tank Status: Currently In Use CT ASBESTOS GREENWICH PUBLIC SCH N/A 285 SOUND BEACH AVE GREENWICH, CT 06870 CT ASBESTOS GREENWICH PUBLIC SCH N/A 285 SOUND BEACH AVE GREENWICH, CT 06870 OLD GREENWICH ELEM S **CT AIRS** N/A 285 SOUND BEACH AVE OLD GREENWICH, CT 06870 CT ASBESTOS GREENWICH PUBLIC SCH N/A 285 SOUND BEACH AVE GREENWICH, CT 06870 GREENWICH PUBLIC SCH CT ASBESTOS N/A 285 SOUND BEACH AVE GREENWICH, CT 06870 OLD GREENWICH SCHOOL CT LUST N/A LUST Id: 61460 285 SOUND BEACH AVEN GREENWICH, CT 06830 GREENWICH PUBLIC SCH CT ASBESTOS N/A

285 SOUND BEACH AVE GREENWICH, CT 06870

### **DATABASES WITH NO MAPPED SITES**

No mapped sites were found in EDR's search of available ("reasonably ascertainable ") government records either on the target property or within the search radius around the target property for the following databases:

### STANDARD ENVIRONMENTAL RECORDS

Lists of Federal NPL (Superfund) sites				
	Proposed National Priority List Sites			
NPL LIENS	Federal Superfund Liens			
Lists of Federal Delisted NP	L sites			
Delisted NPL	National Priority List Deletions			
Lists of Federal sites subject	ct to CERCLA removals and CERCLA orders			
	Federal Facility Site Information listing Superfund Enterprise Management System			
Lists of Federal RCRA gene	rators			
RCRA-LQG	RCRA - Large Quantity Generators			
	s / engineering controls registries			
US ENG CONTROLS	Land Use Control Information System Engineering Controls Sites List Institutional Controls Sites List			
OS INST CONTROLS	Institutional Controls Sites List			
Lists of state- and tribal haz	ardous waste facilities			
CT SHWS	Inventory of Hazardous Disposal Sites			
Lists of state and tribal land	fills and solid waste disposal facilities			
CT SWF/LF	List of Landfills/Transfer Stations			
Lists of state and tribal leak	ing storage tanks			
INDIAN LUST	Leaking Underground Storage Tanks on Indian Land			
Lists of state and tribal regis	stered storage tanks			
CT AST	Underground Storage Tank Listing Marine Terminals and Tank Information			
INDIAN UST	. Underground Storage Tanks on Indian Land			
	control / engineering control registries			
CT ENG CONTROLS	Engineering Controls Listing			

CT AUL..... ELUR Sites

#### Lists of state and tribal voluntary cleanup sites

CT VCP.......Voluntary Remediation Sites INDIAN VCP......Voluntary Cleanup Priority Listing

#### Lists of state and tribal brownfield sites

CT BROWNFIELDS..... Brownfields Inventory

### ADDITIONAL ENVIRONMENTAL RECORDS

#### Local Brownfield lists

US BROWNFIELDS..... A Listing of Brownfields Sites

### Local Lists of Landfill / Solid Waste Disposal Sites

CT SWRCY...... Recycling Facilities

ODI....... Open Dump Inventory IHS OPEN DUMPS...... Open Dumps on Indian Land

#### Local Lists of Hazardous waste / Contaminated Sites

US HIST CDL..... Delisted National Clandestine Laboratory Register

CT CDL..... Clandestine Drug Lab Listing

US CDL...... National Clandestine Laboratory Register

### Local Land Records

CT PROPERTY....... Property Transfer Filings
CT LIENS...... Environmental Liens Listing
LIENS 2...... CERCLA Lien Information

### Records of Emergency Release Reports

HMIRS...... Hazardous Materials Information Reporting System CT SPILLS 90....... SPILLS 90 data from FirstSearch

#### Other Ascertainable Records

FUDS. Formerly Used Defense Sites

US FIN ASSUR..... Financial Assurance Information

EPA WATCH LIST..... EPA WATCH LIST

TSCA...... Toxic Substances Control Act

TRIS...... Toxic Chemical Release Inventory System

SSTS....... Section 7 Tracking Systems

RAATS\_\_\_\_\_RCRA Administrative Action Tracking System

PRP..... Potentially Responsible Parties PADS...... PCB Activity Database System

FTTS......FIFRA/ TSCA Tracking System - FIFRA (Federal Insecticide, Fungicide, & Rodenticide

Act)/TSCA (Toxic Substances Control Act)

COAL ASH DOE..... Steam-Electric Plant Operation Data

COAL ASH EPA..... Coal Combustion Residues Surface Impoundments List

PCB TRANSFORMER PCB Transformer Registration Database

RADINFO...... Radiation Information Database

HIST FTTS..... FIFRA/TSCA Tracking System Administrative Case Listing

DOT OPS...... Incident and Accident Data

CONSENT...... Superfund (CERCLA) Consent Decrees

INDIAN RESERV..... Indian Reservations

FUSRAP..... Formerly Utilized Sites Remedial Action Program

UMTRA..... Uranium Mill Tailings Sites LEAD SMELTERS..... Lead Smelter Sites US MINES...... Mines Master Index File ABANDONED MINES..... Abandoned Mines

DOCKET HWC..... Hazardous Waste Compliance Docket Listing

UXO...... Unexploded Ordnance Sites

FUELS PROGRAM..... EPA Fuels Program Registered Listing

PFAS NPL.....Superfund Sites with PFAS Detections Information

PFAS FEDERAL SITES..... Federal Sites PFAS Information

PFAS TSCA...... PFAS Manufacture and Imports Information

PFAS RCRA MANIFEST..... PFAS Transfers Identified In the RCRA Database Listing

PFAS ATSDR..... PFAS Contamination Site Location Listing PFAS WQP..... Ambient Environmental Sampling for PFAS PFAS NPDES...... Clean Water Act Discharge Monitoring Information

PFAS ECHO FIRE TRAINING Facilities in Industries that May Be Handling PFAS Listing PFAS PART 139 AIRPORT ... All Certified Part 139 Airports PFAS Information Listing

AQUEOUS FOAM NRC..... Aqueous Foam Related Incidents Listing

CT PFAS Contamination Site Listing

CT DRYCLEANERS..... Drycleaner Facilities

CT Financial Assurance Information Listing

CT LEAD..... Lead Inspection Database

CT LWDS..... Connecticut Leachate and Wastewater Discharge Sites CT SEH..... List of Significant Environmental Hazards Report to DEEP

MINES MRDS..... Mineral Resources Data System

#### **EDR HIGH RISK HISTORICAL RECORDS**

#### **EDR Exclusive Records**

EDR MGP..... EDR Proprietary Manufactured Gas Plants

#### **EDR RECOVERED GOVERNMENT ARCHIVES**

#### Exclusive Recovered Govt. Archives

CT RGA HWS...... Recovered Government Archive State Hazardous Waste Facilities List CT RGA LUST...... Recovered Government Archive Leaking Underground Storage Tank

#### **SURROUNDING SITES: SEARCH RESULTS**

Surrounding sites were identified in the following databases.

Elevations have been determined from the USGS Digital Elevation Model and should be evaluated on a relative (not an absolute) basis. Relative elevation information between sites of close proximity should be field verified. Sites with an elevation equal to or higher than the target property have been differentiated below from sites with an elevation lower than the target property.

Page numbers and map identification numbers refer to the EDR Radius Map report where detailed data on individual sites can be reviewed.

Sites listed in **bold italics** are in multiple databases.

Unmappable (orphan) sites are not considered in the foregoing analysis.

#### STANDARD ENVIRONMENTAL RECORDS

### Lists of Federal RCRA facilities undergoing Corrective Action

CORRACTS: CORRACTS is a list of handlers with RCRA Corrective Action Activity. This report shows which nationally-defined corrective action core events have occurred for every handler that has had corrective action activity.

A review of the CORRACTS list, as provided by EDR, and dated 11/21/2022 has revealed that there is 1 CORRACTS site within approximately 1 mile of the target property.

Equal/Higher Elevation	Address	Direction / Distance	Map ID	Page
E. J. GAISSER INC	49 LIBERTY PLACE	ENE 1/2 - 1 (0.979 mi.)	87	308
EPA ID:: CTD049595754				

### Lists of Federal RCRA generators

RCRA-SQG: RCRAInfo is EPA's comprehensive information system, providing access to data supporting the Resource Conservation and Recovery Act (RCRA) of 1976 and the Hazardous and Solid Waste Amendments (HSWA) of 1984. The database includes selective information on sites which generate, transport, store, treat and/or dispose of hazardous waste as defined by the Resource Conservation and Recovery Act (RCRA). Small quantity generators (SQGs) generate between 100 kg and 1,000 kg of hazardous waste per month.

A review of the RCRA-SQG list, as provided by EDR, and dated 11/21/2022 has revealed that there are 4 RCRA-SQG sites within approximately 0.25 miles of the target property.

Equal/Higher Elevation	Address	Direction / Distance	Map ID	Page
OLD GREENWICH CLEANE EPA ID:: CTD980916712	280 SOUND BEACH AVE	ENE 0 - 1/8 (0.026 mi.)	B24	38
MOBIL OIL CORP SERV EPA ID:: CTD983878208	205 SOUND BEACH AVE	NNE 0 - 1/8 (0.095 mi.)	E43	115
WONG JAMES LAUNDRY & EPA ID:: CTD983876178	21 ARCADIA RD	NNE 0 - 1/8 (0.111 mi.)	F50	152
BRIGHTON CLEANERS EPA ID:: CTD982749251	146 SOUND BEACH AVE	N 1/8 - 1/4 (0.229 mi.)	167	227

RCRA-VSQG: RCRAInfo is EPA's comprehensive information system, providing access to data supporting the Resource Conservation and Recovery Act (RCRA) of 1976 and the Hazardous and Solid Waste Amendments (HSWA) of 1984. The database includes selective information on sites which generate, transport, store, treat and/or dispose of hazardous waste as defined by the Resource Conservation and Recovery Act (RCRA). Very small quantity generators (VSQGs) generate less than 100 kg of hazardous waste, or less than 1 kg of acutely hazardous waste per month.

A review of the RCRA-VSQG list, as provided by EDR, and dated 11/21/2022 has revealed that there are 4 RCRA-VSQG sites within approximately 0.25 miles of the target property.

Equal/Higher Elevation	Address	Direction / Distance	Map ID	Page
J & S CLEANERS CORP EPA ID:: CTD983884982	256 SOUND BEACH AVE	NE 0 - 1/8 (0.035 mi.)	B38	90
CVS PHARMACY 1898 EPA ID:: CTR000510016	225 SOUND BEACH AVE	NNE 0 - 1/8 (0.047 mi.)	D42	105
KINGS 3635 EPA ID:: CTR000520049	26 ARCADIA ROAD	NNE 1/8 - 1/4 (0.140 mi.)	F56	189
CROWN FUEL EPA ID:: CTP000034420	321 RIVERSIDE AV	W 1/8 - 1/4 (0.144 mi.)	59	199

### Lists of state- and tribal hazardous waste facilities

CT SDADB: Site Discovery and Assessment Database.

A review of the CT SDADB list, as provided by EDR, and dated 04/23/2010 has revealed that there are 3 CT SDADB sites within approximately 0.5 miles of the target property.

<b>Equal/Higher Elevation</b>	Address	Direction / Distance	Map ID	Page
SOUND BEACH AUTO Facility Id: 1870	264 SOUND BEACH AVEN	E 0 - 1/8 (0.009 mi.)	B20	31
OLD GREENWICH CLEANE Facility Id: 3302	280 SOUND BEACH AVE	ENE 0 - 1/8 (0.026 mi.)	B24	38
MOBIL OIL CORP SERV Facility Id: 2072	205 SOUND BEACH AVE	NNE 0 - 1/8 (0.095 mi.)	E43	115

### Lists of state and tribal leaking storage tanks

CT LUST: The Leaking Underground Storage Tank Incident Reports contain an inventory of reported leaking underground storage tank incidents. The data come from the Department of Environmental Protection's Leaking Underground Storage Tank List.

A review of the CT LUST list, as provided by EDR, and dated 09/20/2022 has revealed that there are 29 CT LUST sites within approximately 0.5 miles of the target property.

Equal/Higher Elevation	Address	Direction / Distance	Map ID	Page
BP GAS STATION LUST Id: 31442	264 SOUND BEACH AVE.	ENE 0 - 1/8 (0.030 mi.)	B36	76
Not reported	205 SOUND BEACH AVEN	NNE 0 - 1/8 (0.095 mi.)	E45	121

LUST Id: 48636				
TIM LUFKIN LUST Id: 36057	9 WILLOW RD.	SSE 0 - 1/8 (0.119 mi.)	51	156
APACHE OIL LUST Id: 31409	35 ARCADIA RD	NE 1/8 - 1/4 (0.130 mi.)	F54	175
PORRICELLI PROPERTIE LUST Id: 32395	184 188 SOUND BEACH	NNE 1/8 - 1/4 (0.143 mi.)	G58	195
ESTATE OF WILLIAM HA LUST Id: 33444	24 HENDRIE DR. EXT.	SSW 1/8 - 1/4 (0.151 mi.)	61	202
TOM BURKE LUST Id: 36643	40 ARCADIA RD.	NE 1/8 - 1/4 (0.171 mi.)	62	205
CHARLES CONKLIN LUST Id: 32618	27 LOCKWOOD AVE.	ESE 1/8 - 1/4 (0.202 mi.)	63	209
MRS. LANGER LUST Id: 34863	8 COVE RIDGE LN	SW 1/8 - 1/4 (0.204 mi.)	64	212
L. HICKS LUST Id: 36013	19 BENJAMIN ST.	ESE 1/8 - 1/4 (0.223 mi.)	H65	215
KOHNES RES. LUST ld: 35917	24 INNIS LANE	E 1/8 - 1/4 (0.230 mi.)	68	238
GREG LUTHER LUST Id: 36090	4 RAYMOND ST	SE 1/8 - 1/4 (0.239 mi.)	69	242
GILBERT ESTATE ATTNY LUST Id: 32071	27 BENJAMIN PL.	SE 1/8 - 1/4 (0.239 mi.)	H70	245
MR. DERMOT WALSH LUST Id: 35856	22 BENJAMIN ST.	ESE 1/8 - 1/4 (0.248 mi.)	H71	249
<b>R. TEARE</b> LUST Id: 32322	5 EAGGLESTON LANE	SSW 1/4 - 1/2 (0.265 mi.)	72	253
MICHAEL KARP LUST Id: 37161	9 BEN COURT	ESE 1/4 - 1/2 (0.273 mi.)	73	257
PHILIPS RESIDENCE LUST Id: 30248	2 WESKUM WOOD ROAD	NW 1/4 - 1/2 (0.312 mi.)	74	260
CHRIS CHRISEAE LUST Id: 32691	7 MEADOW RD	W 1/4 - 1/2 (0.330 mi.)	J75	264
BURKE RESIDENCE LUST Id: 31971	92 MEADOW ROAD & RIV	W 1/4 - 1/2 (0.334 mi.)	J76	269
MIKE TUSHMAN LUST ld: 33547	63 LOCKWOOD AVE.	E 1/4 - 1/2 (0.346 mi.)	77	274
AZOFF RESIDENCE LUST Id: 37025	7 SAINT CLAIRE AVENU	SSE 1/4 - 1/2 (0.354 mi.)	78	277
BUDINGTON ESTATE LUST Id: 36468	3 QUINTARD AVE	SSE 1/4 - 1/2 (0.355 mi.)	79	282
		NAUN 4/4 4/0 (0.057 mg; )	00	285
FIS RESIDENCE LUST Id: 29566	11 PELL PLACE	NNW 1/4 - 1/2 (0.357 mi.)	80	200
	11 PELL PLACE 58 WINTHROP DRIVE	NW 1/4 - 1/2 (0.384 mi.)	K81	288

LUST Id: 32779				
FISS LUST Id: 32902	11 PELL PL RIVERSIDE	NNW 1/4 - 1/2 (0.405 mi.)	83	295
ROGERS, RAY LUST Id: 34100	61 WINTHROP DRIVE	NNW 1/4 - 1/2 (0.408 mi.)	K84	298
INNIS ARDEN GOLF LUST Id: 29806	TOMACK AVE.	ESE 1/4 - 1/2 (0.474 mi.)	85	302
STREET RESIDENCE LUST Id: 49386	25 TOWER ROAD	SW 1/4 - 1/2 (0.491 mi.)	86	305

### Lists of state and tribal registered storage tanks

CT UST: The Underground Storage Tank database contains registered USTs. USTs are regulated under Subtitle I of the Resource Conservation and Recovery Act (RCRA). The data come from the Department of Environmental Protection's "Town Inventory" UST Listing.

A review of the CT UST list, as provided by EDR, and dated 10/25/2022 has revealed that there are 7 CT UST sites within approximately 0.25 miles of the target property.

Equal/Higher Elevation	Address	Direction / Distance	Map ID	Page
OLD GREENWICH TAILOR Facility Id: 57-4995 Tank Status: Currently In Use	280 SOUND BEACH AVE	ENE 0 - 1/8 (0.026 mi.)	B28	50
OLD GREENWICH CENTRA Facility Id: 57-10655 Tank Status: Permanently Closed Tank Status: Currently In Use	245 SOUND BEACH AVE	NE 0 - 1/8 (0.029 mi.)	B33	65
EXXON MOBIL Facility Id: 57-9991 Tank Status: Permanently Closed	264 SOUND BEACH AVE	ENE 0 - 1/8 (0.030 mi.)	B35	72
MOBIL OIL SERVICE ST Facility Id: 57-4683 Tank Status: Permanently Closed Tank Status: Currently In Use	205 SOUND BEACH AVE	NNE 0 - 1/8 (0.095 mi.)	E46	122
OLD GREENWICH FIRE S Facility Id: 57-5136 Tank Status: Permanently Closed	SOUND BEACH AVENUE	N 1/8 - 1/4 (0.127 mi.)	E52	160
SOUNDVIEW NORTH SERV Facility Id: 57-4983 Tank Status: Permanently Closed Tank Status: Currently In Use	35 ARCADIA RD	NE 1/8 - 1/4 (0.130 mi.)	F53	162
KINGS SHOPPING CENTE Facility Id: 57-50193 Tank Status: Permanently Closed	178-188 SOUND BEACH	NNE 1/8 - 1/4 (0.143 mi.)	G57	191

#### ADDITIONAL ENVIRONMENTAL RECORDS

#### Other Ascertainable Records

RCRA NonGen / NLR: RCRAInfo is EPA's comprehensive information system, providing access to data supporting the Resource Conservation and Recovery Act (RCRA) of 1976 and the Hazardous and Solid Waste Amendments (HSWA) of 1984. The database includes selective information on sites which generate, transport, store, treat and/or dispose of hazardous waste as defined by the Resource Conservation and Recovery Act (RCRA). Non-Generators do not presently generate hazardous waste.

A review of the RCRA NonGen / NLR list, as provided by EDR, and dated 11/21/2022 has revealed that there is 1 RCRA NonGen / NLR site within approximately 0.25 miles of the target property.

Equal/Higher Elevation	Address	Direction / Distance	Map ID	Page
SNET	245 SOUND BEACH AVE	NE 0 - 1/8 (0.029 mi.)	B32	62
FPA ID:: CTD980522999				

PFAS ECHO: Regulators and the public have expressed interest in knowing which regulated entities may be using PFAS. EPA has developed a dataset from various sources that show which industries may be handling PFAS. Approximately 120,000 facilities subject to federal environmental programs have operated or currently operate in industry sectors with processes that may involve handling and/or release of PFAS.

A review of the PFAS ECHO list, as provided by EDR, and dated 01/03/2022 has revealed that there is 1 PFAS ECHO site within approximately 0.25 miles of the target property.

Equal/Higher Elevation	Address	Direction / Distance	Map ID	Page
CONDEC CORP	41.028746/-73.569995	SW 0 - 1/8 (0.027 mi.)	C31	60

CT CPCS: A list of Contaminated or Potentially Contaminated Sites within Connecticut. This list represents the "Hazardous Waste Facilities," as defined in Section 22a-134f of the Connecticut General Statutes (CGS). The list contains the following types of sites: Sites listed on the Inventory of Hazardous Waste Disposal Sites; Sites subject to the Property Transfer Act; Sites at which underground storage tanks are known to have leaked; Sites at which hazardous waste subject to the RCRA; Sites that are included in EPA's (CERCLIS); Sites that are the subject of an order issued by the Commissioner of DEP that requires investigation and remediation of a potential or known source of pollution; and Sites that have entered into one of the Department's Voluntary Remediation Programs.

A review of the CT CPCS list, as provided by EDR, and dated 09/01/2022 has revealed that there are 28 CT CPCS sites within approximately 0.5 miles of the target property.

Equal/Higher Elevation	Address	Direction / Distance	Map ID	Page
OLD GREENWICH CLEANE	280 SOUND BEACH AVE	ENE 0 - 1/8 (0.026 mi.)	B24	38
BP GAS STATION Lust Status: Cleanup Initiated	264 SOUND BEACH AVE.	ENE 0 - 1/8 (0.030 mi.)	B36	76
TIM LUFKIN Lust Status: LUST Completed (DEF	9 WILLOW RD.  2's significant hazard definition)	SSE 0 - 1/8 (0.119 mi.)	51	156
ABBOTT ATLANTIC SERV Lust Status: LUST Completed (DEF	35 ARCADIA RD. P's significant hazard definition)	NE 1/8 - 1/4 (0.130 mi.)	F55	188
PORRICELLI PROPERTIE	184 188 SOUND BEACH	NNE 1/8 - 1/4 (0.143 mi.)	G58	195

Lust Status: LUST Completed (DEP's sign	ificant hazard definition)			
ESTATE OF WILLIAM HA Lust Status: LUST Completed (DEP's sign	<b>24 HENDRIE DR. EXT.</b> ificant hazard definition)	SSW 1/8 - 1/4 (0.151 mi.)	61	202
TOM BURKE Lust Status: LUST Completed (DEP's sign	40 ARCADIA RD. ificant hazard definition)	NE 1/8 - 1/4 (0.171 mi.)	62	205
CHARLES CONKLIN Lust Status: LUST Completed (DEP's sign	27 LOCKWOOD AVE. ificant hazard definition)	ESE 1/8 - 1/4 (0.202 mi.)	63	209
MRS. LANGER Lust Status: LUST Completed (DEP's sign	8 COVE RIDGE LN ificant hazard definition)	SW 1/8 - 1/4 (0.204 mi.)	64	212
L. HICKS Lust Status: LUST Completed (DEP's sign	19 BENJAMIN ST. ificant hazard definition)	ESE 1/8 - 1/4 (0.223 mi.)	H65	215
KOHNES RES. Lust Status: LUST Completed (DEP's sign	24 INNIS LANE ificant hazard definition)	E 1/8 - 1/4 (0.230 mi.)	68	238
GREG LUTHER Lust Status: LUST Completed (DEP's sign	4 RAYMOND ST ificant hazard definition)	SE 1/8 - 1/4 (0.239 mi.)	69	242
GILBERT ESTATE ATTNY Lust Status: LUST Completed (DEP's sign	27 BENJAMIN PL. ificant hazard definition)	SE 1/8 - 1/4 (0.239 mi.)	H70	245
MR. DERMOT WALSH Lust Status: LUST Completed (DEP's sign	22 BENJAMIN ST. ificant hazard definition)	ESE 1/8 - 1/4 (0.248 mi.)	H71	249
R. TEARE Lust Status: LUST Completed (DEP's sign	5 EAGGLESTON LANE ificant hazard definition)	SSW 1/4 - 1/2 (0.265 mi.)	72	253
MICHAEL KARP	9 BEN COURT	ESE 1/4 - 1/2 (0.273 mi.)	73	257
Lust Status: LUST Completed (DEP's sign	ificant nazard definition)			
PHILIPS RESIDENCE Lust Status: LUST Completed (DEP's sign	2 WESKUM WOOD ROAD	NW 1/4 - 1/2 (0.312 mi.)	74	260
PHILIPS RESIDENCE	2 WESKUM WOOD ROAD ificant hazard definition) 7 MEADOW RD	NW 1/4 - 1/2 (0.312 mi.) W 1/4 - 1/2 (0.330 mi.)	74 J75	260 264
PHILIPS RESIDENCE Lust Status: LUST Completed (DEP's sign CHRIS CHRISEAE	2 WESKUM WOOD ROAD ificant hazard definition) 7 MEADOW RD ificant hazard definition) 92 MEADOW ROAD & RIV	,		
PHILIPS RESIDENCE Lust Status: LUST Completed (DEP's sign CHRIS CHRISEAE Lust Status: LUST Completed (DEP's sign BURKE RESIDENCE	2 WESKUM WOOD ROAD ificant hazard definition) 7 MEADOW RD ificant hazard definition) 92 MEADOW ROAD & RIV ificant hazard definition) 63 LOCKWOOD AVE.	W 1/4 - 1/2 (0.330 mi.)	J75	264
PHILIPS RESIDENCE Lust Status: LUST Completed (DEP's sign CHRIS CHRISEAE Lust Status: LUST Completed (DEP's sign BURKE RESIDENCE Lust Status: LUST Completed (DEP's sign MIKE TUSHMAN	2 WESKUM WOOD ROAD ificant hazard definition) 7 MEADOW RD ificant hazard definition) 92 MEADOW ROAD & RIV ificant hazard definition) 63 LOCKWOOD AVE. ificant hazard definition) 7 SAINT CLAIRE AVENU	W 1/4 - 1/2 (0.330 mi.) W 1/4 - 1/2 (0.334 mi.)	J75 J76	264 269
PHILIPS RESIDENCE Lust Status: LUST Completed (DEP's sign CHRIS CHRISEAE Lust Status: LUST Completed (DEP's sign BURKE RESIDENCE Lust Status: LUST Completed (DEP's sign MIKE TUSHMAN Lust Status: LUST Completed (DEP's sign AZOFF RESIDENCE	2 WESKUM WOOD ROAD ificant hazard definition) 7 MEADOW RD ificant hazard definition) 92 MEADOW ROAD & RIV ificant hazard definition) 63 LOCKWOOD AVE. ificant hazard definition) 7 SAINT CLAIRE AVENU ificant hazard definition) 3 QUINTARD AVE	W 1/4 - 1/2 (0.330 mi.) W 1/4 - 1/2 (0.334 mi.) E 1/4 - 1/2 (0.346 mi.)	J75 J76 77	264 269 274
PHILIPS RESIDENCE Lust Status: LUST Completed (DEP's sign CHRIS CHRISEAE Lust Status: LUST Completed (DEP's sign BURKE RESIDENCE Lust Status: LUST Completed (DEP's sign MIKE TUSHMAN Lust Status: LUST Completed (DEP's sign AZOFF RESIDENCE Lust Status: LUST Completed (DEP's sign BUDINGTON ESTATE	2 WESKUM WOOD ROAD ificant hazard definition) 7 MEADOW RD ificant hazard definition) 92 MEADOW ROAD & RIV ificant hazard definition) 63 LOCKWOOD AVE. ificant hazard definition) 7 SAINT CLAIRE AVENU ificant hazard definition) 3 QUINTARD AVE	W 1/4 - 1/2 (0.330 mi.)  W 1/4 - 1/2 (0.334 mi.)  E 1/4 - 1/2 (0.346 mi.)  SSE 1/4 - 1/2 (0.354 mi.)	J75 J76 77 78	264 269 274 277
PHILIPS RESIDENCE Lust Status: LUST Completed (DEP's sign CHRIS CHRISEAE Lust Status: LUST Completed (DEP's sign BURKE RESIDENCE Lust Status: LUST Completed (DEP's sign MIKE TUSHMAN Lust Status: LUST Completed (DEP's sign AZOFF RESIDENCE Lust Status: LUST Completed (DEP's sign BUDINGTON ESTATE Lust Status: LUST Completed (DEP's sign FIS RESIDENCE	2 WESKUM WOOD ROAD ificant hazard definition) 7 MEADOW RD ificant hazard definition) 92 MEADOW ROAD & RIV ificant hazard definition) 63 LOCKWOOD AVE. ificant hazard definition) 7 SAINT CLAIRE AVENU ificant hazard definition) 3 QUINTARD AVE ificant hazard definition) 11 PELL PLACE 58 WINTHROP DRIVE	W 1/4 - 1/2 (0.330 mi.)  W 1/4 - 1/2 (0.334 mi.)  E 1/4 - 1/2 (0.346 mi.)  SSE 1/4 - 1/2 (0.354 mi.)  SSE 1/4 - 1/2 (0.355 mi.)	J75 J76 77 78 79	264 269 274 277 282
PHILIPS RESIDENCE Lust Status: LUST Completed (DEP's sign CHRIS CHRISEAE Lust Status: LUST Completed (DEP's sign BURKE RESIDENCE Lust Status: LUST Completed (DEP's sign MIKE TUSHMAN Lust Status: LUST Completed (DEP's sign AZOFF RESIDENCE Lust Status: LUST Completed (DEP's sign BUDINGTON ESTATE Lust Status: LUST Completed (DEP's sign FIS RESIDENCE Lust Status: LUST Completed (DEP's sign FIS RESIDENCE Lust Status: Investigation BACON, MARGE	2 WESKUM WOOD ROAD ificant hazard definition) 7 MEADOW RD ificant hazard definition) 92 MEADOW ROAD & RIV ificant hazard definition) 63 LOCKWOOD AVE. ificant hazard definition) 7 SAINT CLAIRE AVENU ificant hazard definition) 3 QUINTARD AVE ificant hazard definition) 11 PELL PLACE 58 WINTHROP DRIVE ificant hazard definition) 2 WESSKUM WOOD RD	W 1/4 - 1/2 (0.330 mi.)  W 1/4 - 1/2 (0.334 mi.)  E 1/4 - 1/2 (0.346 mi.)  SSE 1/4 - 1/2 (0.354 mi.)  SSE 1/4 - 1/2 (0.355 mi.)  NNW 1/4 - 1/2 (0.357 mi.)	J75 J76 77 78 79 80 K81	264 269 274 277 282 285
PHILIPS RESIDENCE Lust Status: LUST Completed (DEP's sign CHRIS CHRISEAE Lust Status: LUST Completed (DEP's sign BURKE RESIDENCE Lust Status: LUST Completed (DEP's sign MIKE TUSHMAN Lust Status: LUST Completed (DEP's sign AZOFF RESIDENCE Lust Status: LUST Completed (DEP's sign BUDINGTON ESTATE Lust Status: LUST Completed (DEP's sign FIS RESIDENCE Lust Status: LUST Completed (DEP's sign FIS RESIDENCE Lust Status: Investigation BACON, MARGE Lust Status: LUST Completed (DEP's sign MR. & MRS. PHILLIPS	2 WESKUM WOOD ROAD ificant hazard definition) 7 MEADOW RD ificant hazard definition) 92 MEADOW ROAD & RIV ificant hazard definition) 63 LOCKWOOD AVE. ificant hazard definition) 7 SAINT CLAIRE AVENU ificant hazard definition) 3 QUINTARD AVE ificant hazard definition) 11 PELL PLACE 58 WINTHROP DRIVE ificant hazard definition) 2 WESSKUM WOOD RD ificant hazard definition) 11 PELL PL RIVERSIDE	W 1/4 - 1/2 (0.330 mi.)  W 1/4 - 1/2 (0.334 mi.)  E 1/4 - 1/2 (0.346 mi.)  SSE 1/4 - 1/2 (0.354 mi.)  SSE 1/4 - 1/2 (0.355 mi.)  NNW 1/4 - 1/2 (0.357 mi.)  NW 1/4 - 1/2 (0.384 mi.)	J75 J76 77 78 79 80 K81 82	264 269 274 277 282 285 288
PHILIPS RESIDENCE Lust Status: LUST Completed (DEP's sign CHRIS CHRISEAE Lust Status: LUST Completed (DEP's sign BURKE RESIDENCE Lust Status: LUST Completed (DEP's sign MIKE TUSHMAN Lust Status: LUST Completed (DEP's sign AZOFF RESIDENCE Lust Status: LUST Completed (DEP's sign BUDINGTON ESTATE Lust Status: LUST Completed (DEP's sign FIS RESIDENCE Lust Status: Investigation BACON, MARGE Lust Status: LUST Completed (DEP's sign MR. & MRS. PHILLIPS Lust Status: LUST Completed (DEP's sign FISS	2 WESKUM WOOD ROAD ificant hazard definition) 7 MEADOW RD ificant hazard definition) 92 MEADOW ROAD & RIV ificant hazard definition) 63 LOCKWOOD AVE. ificant hazard definition) 7 SAINT CLAIRE AVENU ificant hazard definition) 3 QUINTARD AVE ificant hazard definition) 11 PELL PLACE 58 WINTHROP DRIVE ificant hazard definition) 2 WESSKUM WOOD RD ificant hazard definition) 11 PELL PL RIVERSIDE ificant hazard definition) 61 WINTHROP DRIVE	W 1/4 - 1/2 (0.330 mi.)  W 1/4 - 1/2 (0.334 mi.)  E 1/4 - 1/2 (0.346 mi.)  SSE 1/4 - 1/2 (0.354 mi.)  SSE 1/4 - 1/2 (0.355 mi.)  NNW 1/4 - 1/2 (0.357 mi.)  NW 1/4 - 1/2 (0.384 mi.)  WNW 1/4 - 1/2 (0.402 mi.)	J75 J76 77 78 79 80 K81 82 83	264 269 274 277 282 285 288 292

Lust Status: Investigation

CT MANIFEST: Facility and manifest data. Manifest is a document that lists and tracks hazardous waste from the generator through transporters to a tsd facility.

A review of the CT MANIFEST list, as provided by EDR, and dated 11/16/2022 has revealed that there are 13 CT MANIFEST sites within approximately 0.25 miles of the target property.

Equal/Higher Elevation	Address	Direction / Distance	Map ID	Page
OLD GREENWICH CLEANE EPA Id: CTP000023531	270 SOUND BEACH AVE	ENE 0 - 1/8 (0.018 mi.)	B21	32
FEINSOD HARDWARE EPA Id: CTP000025773	268 SOUND BEACH AVE	ENE 0 - 1/8 (0.021 mi.)	B22	36
ALBONIZIO FRANK EST EPA Id: CTP000029246	280 SOUND BEACH AVE	ENE 0 - 1/8 (0.026 mi.)	B25	46
MARIETTA R STONE ADM EPA Id: CTP000026960	280 SOUND BEACH AVE	ENE 0 - 1/8 (0.026 mi.)	B27	48
OLD GREENWICH TAILOR EPA Id: CTD980916712	280 SOUND BEACH AVE	ENE 0 - 1/8 (0.026 mi.)	B29	51
J & S CLEANERS CORP EPA Id: CTD983884982	256 SOUND BEACH AVE	NE 0 - 1/8 (0.035 mi.)	B39	94
CVS01898 EPA Id: CTR000516016	225 SOUND BEACH AVEN	NNE 0 - 1/8 (0.047 mi.)	D40	102
MOBIL OIL CORP EPA Id: CTD983878208	205 SOUND BEACH AVE	NNE 0 - 1/8 (0.095 mi.)	E47	148
JOHN MECKEYS SERVICE EPA Id: CTP000023687	205 SOUNDBEACH AVE	NNE 0 - 1/8 (0.095 mi.)	E48	150
APACHE OIL EPA Id: CTP000026824	35 ARCADIA RD	NE 1/8 - 1/4 (0.130 mi.)	F54	175
FRED DURANTE CONSTRU EPA Id: CTP000029612	PARK & ARCADIA	NE 1/8 - 1/4 (0.148 mi.)	F60	201
BRIGHTON CLEANERS EPA ld: CTD982749251	146 SOUND BEACH AVE	N 1/8 - 1/4 (0.229 mi.)	166	219
Lower Elevation	Address	<b>Direction / Distance</b>	Map ID	Page
JOHN TSI EPA Id: CTP000021232	25 EDGEWATER DR OLD	SW 0 - 1/8 (0.025 mi.)	C23	37

PA MANIFEST: Hazardous waste manifest information.

A review of the PA MANIFEST list, as provided by EDR, and dated 06/30/2018 has revealed that there is 1 PA MANIFEST site within approximately 0.25 miles of the target property.

Equal/Higher Elevation	Address	Direction / Distance	Map ID	Page
CVS # 1898	225 SOUND BEACH AVE	NNE 0 - 1/8 (0.047 mi.)	D41	104

Generator EPA Id: CTR000510016

RI MANIFEST: Hazardous waste manifest information

A review of the RI MANIFEST list, as provided by EDR, and dated 12/31/2020 has revealed that there are 2 RI MANIFEST sites within approximately 0.25 miles of the target property.

Equal/Higher Elevation	Address	Direction / Distance	Map ID	Page
OLD GREENWICH CLEANE EPA Id: CTD980916712	280 SOUND BEACH AVE	ENE 0 - 1/8 (0.026 mi.)	B24	38
Manifest Document Number: 00420	33065FLE			
BRIGHTON CLEANERS	146 SOUND BEACH AVE	N 1/8 - 1/4 (0.229 mi.)	<i>1</i> 67	227
EPA Id: CTD982749251				
Manifest Document Number: 0043	12695FLF			

NY MANIFEST: Manifest is a document that lists and tracks hazardous waste from the generator through transporters to a TSD facility.

A review of the NY MANIFEST list, as provided by EDR, and dated 01/01/2019 has revealed that there are 5 NY MANIFEST sites within approximately 0.25 miles of the target property.

Equal/Higher Elevation	Address	Direction / Distance	Map ID	Page
OLD GREENWICH CLEANE EPA ID: CTD980916712	280 SOUND BEACH AVE	ENE 0 - 1/8 (0.026 mi.)	B24	38
OLD GREEENWICH CLEAN EPA ID: CTP000029246	280 SOUND BEACH AVE	ENE 0 - 1/8 (0.026 mi.)	B26	47
OLD GREENWICH AUTO S EPA ID: CTP036981330	264 SOUND BEACH AVEN	ENE 0 - 1/8 (0.030 mi.)	B37	89
J & S CLEANERS CORP EPA ID: CTD983884982	256 SOUND BEACH AVE	NE 0 - 1/8 (0.035 mi.)	B38	90
BRIGHTON CLEANERS EPA ID: CTD982749251	146 SOUND BEACH AVE	N 1/8 - 1/4 (0.229 mi.)	167	227

#### **EDR HIGH RISK HISTORICAL RECORDS**

### **EDR Exclusive Records**

EDR Hist Auto: EDR has searched selected national collections of business directories and has collected listings of potential gas station/filling station/service station sites that were available to EDR researchers. EDR's review was limited to those categories of sources that might, in EDR's opinion, include gas station/filling station/service station establishments. The categories reviewed included, but were not limited to gas, gas station, gasoline station, filling station, auto, automobile repair, auto service station, service station, etc. This database falls within a category of information EDR classifies as "High Risk Historical Records", or HRHR. EDR's HRHR effort presents unique and sometimes proprietary data about past sites and operations that typically create environmental concerns, but may not show up in current government records searches.

A review of the EDR Hist Auto list, as provided by EDR, has revealed that there are 3 EDR Hist Auto

sites within approximately 0.125 miles of the target property.

Equal/Higher Elevation	Address	Direction / Distance	Map ID	Page
VILLAGE CHEVRON	264 SOUND BEACH AVE	ENE 0 - 1/8 (0.030 mi.)	B34	71
MACKEYS JOHN MOBIL S	205 SOUND BEACH AVE	NNE 0 - 1/8 (0.095 mi.)	E44	120
MACKEYS JOHN MOBILE	201-205 SOUND BEACH	NNE 0 - 1/8 (0.103 mi.)	E49	152

EDR Hist Cleaner: EDR has searched selected national collections of business directories and has collected listings of potential dry cleaner sites that were available to EDR researchers. EDR's review was limited to those categories of sources that might, in EDR's opinion, include dry cleaning establishments. The categories reviewed included, but were not limited to dry cleaners, cleaners, laundry, laundromat, cleaning/laundry, wash & dry etc. This database falls within a category of information EDR classifies as "High Risk Historical Records", or HRHR. EDR's HRHR effort presents unique and sometimes proprietary data about past sites and operations that typically create environmental concerns, but may not show up in current government records searches.

A review of the EDR Hist Cleaner list, as provided by EDR, has revealed that there are 2 EDR Hist Cleaner sites within approximately 0.125 miles of the target property.

Equal/Higher Elevation	Address	Direction / Distance	Map ID	Page
LEARY THOMAS J FUNER	279 SOUND BEACH AVE	ENE 0 - 1/8 (0.004 mi.)	B19	30
OLD GREENWICH TAILOR	280 SOUND BEACH AVE	ENE 0 - 1/8 (0.026 mi.)	B30	60

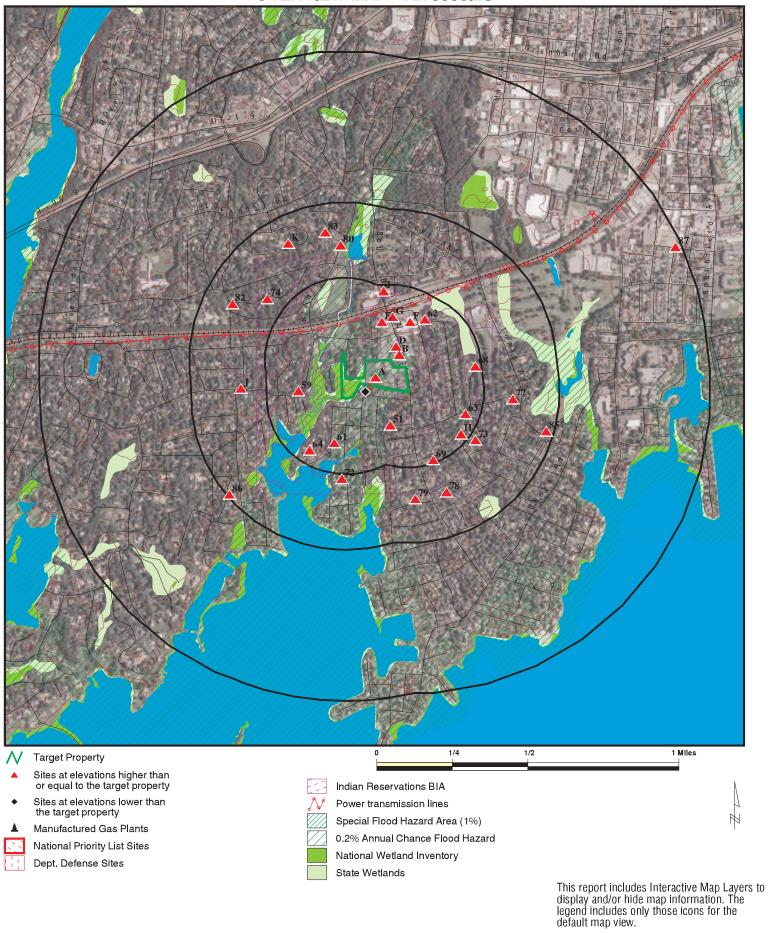
Due to poor or inadequate address information, the following sites were not mapped. Count: 5 records.

 Site Name
 Database(s)

 RICHMOND GROUP
 CT LUST, CT CPCS CT SWF/LF CT SWF/LF

 CITY OF STAMFORD/OPERATIONS/JAY MA
 CT LUST CT LUST OLD GREENWICH FIRE STATION

### **OVERVIEW MAP - 7273933.2S**



CLIENT: CONTACT: Langan Environmental Services

Elyssa Schwendy

INQUIRY#: 7273933.2s DATE: March 09, 2023 9:59 am

Copyright © 2023 EDR, Inc. © 2015 TomTom Rel. 2015.

SITE NAME:

ADDRESS:

LAT/LONG:

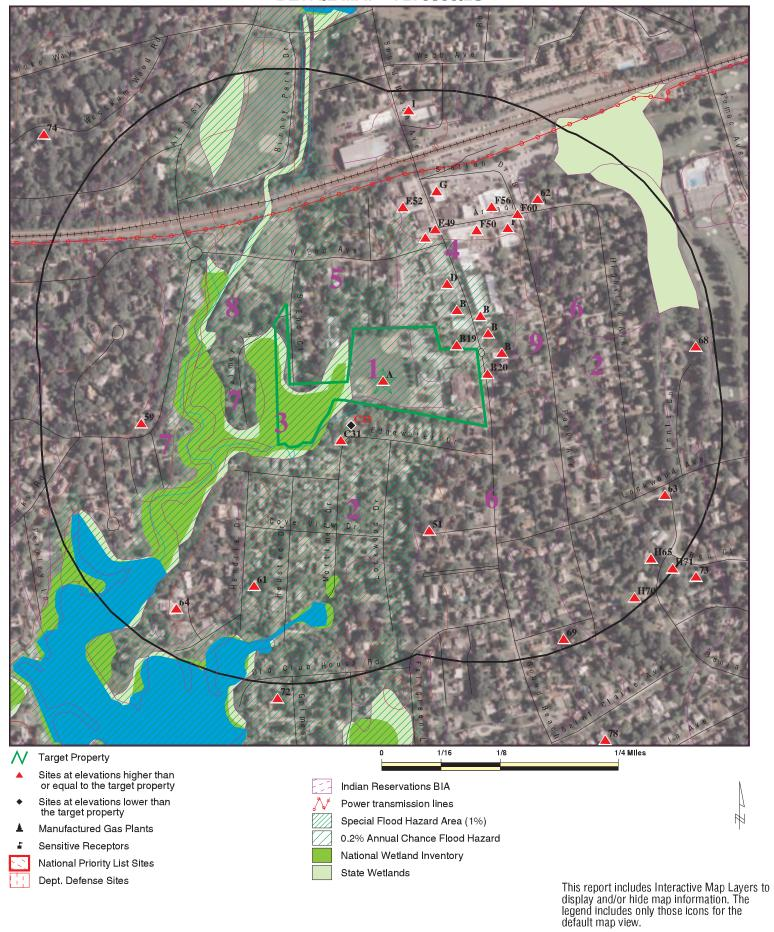
Old Greenwich School

41.029656 / 73.569142

285 Sound Beach Avenue

Old Greenwich CT 06870

### **DETAIL MAP - 7273933.2S**



SITE NAME: Old Greenwich School

ADDRESS: 285 Sound Beach Avenue
Old Greenwich CT 06870

LAT/LONG: 41.029656 / 73.569142

CLIENT: Langan Environmental Services
CONTACT: Elyssa Schwendy
INQUIRY #: 7273933.2s
DATE: March 09, 2023 10:02 am

Database	Search Distance (Miles)	Target Property	< 1/8	1/8 - 1/4	1/4 - 1/2	1/2 - 1	>1	Total Plotted
STANDARD ENVIRONMENT	AL RECORDS							
Lists of Federal NPL (Su	perfund) site:	s						
NPL Proposed NPL NPL LIENS	1.000 1.000 1.000		0 0 0	0 0 0	0 0 0	0 0 0	NR NR NR	0 0 0
Lists of Federal Delisted	NPL sites							
Delisted NPL	1.000		0	0	0	0	NR	0
Lists of Federal sites sul CERCLA removals and C		ers						
FEDERAL FACILITY SEMS	0.500 0.500		0 0	0 0	0 0	NR NR	NR NR	0 0
Lists of Federal CERCLA	sites with N	FRAP						
SEMS-ARCHIVE	0.500		0	0	0	NR	NR	0
Lists of Federal RCRA fa undergoing Corrective A								
CORRACTS	1.000		0	0	0	1	NR	1
Lists of Federal RCRA To	SD facilities							
RCRA-TSDF	0.500		0	0	0	NR	NR	0
Lists of Federal RCRA go	enerators							
RCRA-LQG RCRA-SQG RCRA-VSQG	0.250 0.250 0.250		0 3 2	0 1 2	NR NR NR	NR NR NR	NR NR NR	0 4 4
Federal institutional con engineering controls reg								
LUCIS US ENG CONTROLS US INST CONTROLS	0.500 0.500 0.500		0 0 0	0 0 0	0 0 0	NR NR NR	NR NR NR	0 0 0
Federal ERNS list								
ERNS	0.001	1	0	NR	NR	NR	NR	1
Lists of state- and tribal hazardous waste facilities	es							
CT SHWS CT SDADB	1.000 0.500		0 3	0 0	0 0	0 NR	NR NR	0 3
Lists of state and tribal landfills and solid waste disposal facilities								
CT SWF/LF	0.500		0	0	0	NR	NR	0
Lists of state and tribal le	eaking storag	ge tanks						
CT LUST	0.500	1	3	11	15	NR	NR	30

Database	Search Distance (Miles)	Target Property	< 1/8	1/8 - 1/4	1/4 - 1/2	1/2 - 1	> 1	Total Plotted
INDIAN LUST	0.500		0	0	0	NR	NR	0
Lists of state and tribal i	registered sto	orage tanks						
FEMA UST CT UST CT AST INDIAN UST	0.250 0.250 0.250 0.250	1	0 4 0 0	0 3 0 0	NR NR NR NR	NR NR NR NR	NR NR NR NR	0 8 0 0
State and tribal institutional control / engineering control registries								
CT ENG CONTROLS CT AUL	0.500 0.500		0	0	0 0	NR NR	NR NR	0
Lists of state and tribal	voluntary clea	anup sites						
CT VCP INDIAN VCP	0.500 0.500		0	0 0	0 0	NR NR	NR NR	0 0
Lists of state and tribal l	brownfield si	tes						
CT BROWNFIELDS	0.500		0	0	0	NR	NR	0
ADDITIONAL ENVIRONMEN	ITAL RECORD	<u>s</u>						
Local Brownfield lists								
US BROWNFIELDS	0.500		0	0	0	NR	NR	0
Local Lists of Landfill / Solid Waste Disposal Sites								
CT SWRCY INDIAN ODI DEBRIS REGION 9 ODI IHS OPEN DUMPS	0.500 0.500 0.500 0.500 0.500		0 0 0 0	0 0 0 0	0 0 0 0	NR NR NR NR NR	NR NR NR NR NR	0 0 0 0
Local Lists of Hazardous Contaminated Sites	s waste /							
US HIST CDL CT CDL US CDL	0.001 0.001 0.001		0 0 0	NR NR NR	NR NR NR	NR NR NR	NR NR NR	0 0 0
Local Land Records								
CT PROPERTY CT LIENS LIENS 2	0.001 0.001 0.001		0 0 0	NR NR NR	NR NR NR	NR NR NR	NR NR NR	0 0 0
Records of Emergency I	Records of Emergency Release Reports							
HMIRS CT SPILLS CT SPILLS 90	0.001 0.001 0.001		0 0 0	NR NR NR	NR NR NR	NR NR NR	NR NR NR	0 0 0
Other Ascertainable Records								
RCRA NonGen / NLR	0.250		1	0	NR	NR	NR	1

Database	Search Distance (Miles)	Target Property	< 1/8	1/8 - 1/4	1/4 - 1/2	1/2 - 1	> 1	Total Plotted
FUDS	1.000		0	0	0	0	NR	0
DOD	1.000		0	Ö	ő	0	NR	0
SCRD DRYCLEANERS	0.500		0	Ö	Ö	NR	NR	0
US FIN ASSUR	0.001		0	NR	NR	NR	NR	Ö
EPA WATCH LIST	0.001		Ö	NR	NR	NR	NR	ŏ
2020 COR ACTION	0.250		Õ	0	NR	NR	NR	Ö
TSCA	0.001		0	NR	NR	NR	NR	Ö
TRIS	0.001		Ö	NR	NR	NR	NR	Ö
SSTS	0.001		0	NR	NR	NR	NR	Ö
ROD	1.000		0	0	0	0	NR	0
RMP	0.001		0	NR	NR	NR	NR	0
RAATS	0.001		0	NR	NR	NR	NR	0
PRP	0.001		0	NR	NR	NR	NR	0
PADS	0.001		0	NR	NR	NR	NR	0
ICIS	0.001		0	NR	NR	NR	NR	0
FTTS	0.001		0	NR	NR	NR	NR	0
MLTS	0.001		0	NR	NR	NR	NR	0
COAL ASH DOE	0.001		0	NR	NR	NR	NR	0
COAL ASH EPA	0.500		0	0	0	NR	NR	0
PCB TRANSFORMER	0.001		0	NR	NR	NR	NR	0
RADINFO	0.001		0	NR	NR	NR	NR	0
HIST FTTS	0.001		0	NR	NR	NR	NR	0
DOT OPS	0.001		0	NR	NR	NR	NR	0
CONSENT	1.000		0	0	0	0	NR	0
INDIAN RESERV	1.000		0	0	0	0	NR	0
FUSRAP	1.000		0	0	0	0	NR	0
UMTRA	0.500		0	0	0	NR	NR	0
LEAD SMELTERS	0.001		0	NR	NR	NR	NR	0
US AIRS	0.001	1	0	NR	NR	NR	NR	1
US MINES	0.250		0	0	NR	NR	NR	0
ABANDONED MINES	0.250	4	0	0	NR	NR	NR	0
FINDS	0.001	1	0	NR	NR	NR	NR	1
ECHO	0.001	1	0	NR	NR	NR	NR	1
DOCKET HWC UXO	0.001 1.000		0 0	NR	NR 0	NR 0	NR NR	0 0
FUELS PROGRAM	0.250		0	0 0	NR	NR	NR	0
PFAS NPL	0.250		0	0	NR	NR	NR	0
PFAS FEDERAL SITES	0.250		0	0	NR	NR	NR	0
PFAS TSCA	0.250		0	Ö	NR	NR	NR	0
PFAS RCRA MANIFEST	0.250		0	Ö	NR	NR	NR	0
PFAS ATSDR	0.250		0	Ö	NR	NR	NR	0
PFAS WQP	0.250		Ő	Ö	NR	NR	NR	Ö
PFAS NPDES	0.250		Ö	Ö	NR	NR	NR	Ö
PFAS ECHO	0.250		1	Ö	NR	NR	NR	1
PFAS ECHO FIRE TRAINII			0	0	NR	NR	NR	0
PFAS PART 139 AIRPORT			Ō	Ō	NR	NR	NR	Ō
AQUEOUS FOAM NRC	0.250		0	0	NR	NR	NR	0
CT PFAS	0.250		0	0	NR	NR	NR	0
CT AIRS	0.001	2	0	NR	NR	NR	NR	2
CT ASBESTOS	0.001	12	0	NR	NR	NR	NR	12
CT CPCS	0.500		3	11	14	NR	NR	28

	Search Distance	Target						Total
Database	(Miles)	Target Property	< 1/8	1/8 - 1/4	1/4 - 1/2	1/2 - 1	> 1	Plotted
CT DRYCLEANERS	0.250		0	0	NR	NR	NR	0
CT ENF	0.001		0	NR	NR	NR	NR	0
CT Financial Assurance	0.001		0	NR	NR	NR	NR	0
CT LEAD	0.001		0	NR	NR	NR	NR	0
CT LWDS	0.250		0	0	NR	NR	NR	0
CT MANIFEST	0.250		10	3	NR	NR	NR	13
NJ MANIFEST	0.250		0	0	NR	NR	NR	0
PA MANIFEST	0.250		1	0	NR	NR	NR	1
RI MANIFEST	0.250		1	1	NR	NR	NR	2
NY MANIFEST	0.250		4	1	NR	NR	NR	5
CT NPDES	0.001		0	NR	NR	NR	NR	0
CT SEH	0.500		0	0	0	NR	NR	0
CT UIC	0.001		0	NR	NR	NR	NR	0
MINES MRDS	0.001		0	NR	NR	NR	NR	0
EDR HIGH RISK HISTORICA	L RECORDS							
EDR Exclusive Records								
EDR MGP	1.000		0	0	0	0	NR	0
EDR Hist Auto	0.125		3 2	NR	NR	NR	NR	3 2
EDR Hist Cleaner	0.125		2	NR	NR	NR	NR	2
EDR RECOVERED GOVERN	MENT ARCHIV	<u>/ES</u>						
Exclusive Recovered Go	vt. Archives							
CT RGA HWS	0.001		0	NR	NR	NR	NR	0
CT RGA LUST	0.001		0	NR	NR	NR	NR	0
- Totals		20	41	33	29	1	0	124

### NOTES:

TP = Target Property

NR = Not Requested at this Search Distance

Sites may be listed in more than one database

Direction Distance

**Property** 

Distance Elevation Site EDR ID Number

EDR ID Number

EPA ID Number

A1 GREENWICH BOEUATION CT ASBESTOS S125140860
Target 285 SOUND BEACH AVE N/A

OLD GREENWICH, CT
Site 1 of 18 in cluster A

Actual: ASBESTOS: 9 ft. Name:

Name:GREENWICH BOEUATIONAddress:285 SOUND BEACH AVECity,State,Zip:OLD GREENWICH, CT

 ID:
 4930

 Trans Number:
 658

 Enter Date:
 06/19/2007

 Postmark Date:
 06/18/2007

 Check Amount:
 \$178.00

 Check Number:
 853

 Type of Notification (new):
 Not reported

Type of Notification (new):

Not reported
Not reported
Not reported

Type of Notification (revised): X

Type of Notification (blanket): Not reported Type of Notification (emergency): Not reported

Project Type: OLD GREENWICH ELEMENTARY SCHOO

 Start Date:
 06/25/2007

 End Date:
 07/25/2007

 Licence Number:
 000033

 Contractor:
 Lead Tech, Inc.

Contractor Address: P.O. Box 1270, 149 Colonial Rd

Contractor City: Manchester
Contractor State: CT
Contractor Zip: 06045

Owner: HAKES C&D LANDFILL
Hauler: RTL ENTERPRISES
Location of Demo: Not reported

Inspection Conducted:
Inspector Name:
Inspector License Number:
Disposal Facility:

Not reported
Not reported
Not reported
Not reported

Name:GREENWICH BOEUATIONAddress:285 SOUND BEACH AVECity,State,Zip:OLD GREENWICH, CT

ID: 4930
Trans Number: Not reported
Enter Date: Not reported
Postmark Date: 06/18/2007
Check Amount: \$178.00
Check Number: 853

Type of Notification (new):

Type of Notification (cancel):

Type of Notification (revised):

X

Type of Notification (blanket): Not reported Type of Notification (emergency): Not reported

Project Type: OLD GREENWICH ELEMENTARY SCHOO

Start Date: 06/25/2007
End Date: 07/25/2007
Licence Number: Not reported
Contractor: Lead Tech, Inc.

Contractor Address: P.O. Box 1270, 149 Colonial Rd

Contractor City: Manchester

Direction Distance

Elevation Site Database(s) EPA ID Number

**GREENWICH BOEUATION (Continued)** 

S125140860

**EDR ID Number** 

Contractor State: CT 06045 Contractor Zip: Owner: Not reported Hauler: Not reported Location of Demo: Not reported Inspection Conducted: Not reported Not reported Inspector Name: Not reported Inspector License Number: Disposal Facility: Not reported

A2 GREENWICH PUBLIC SCHOOLS CT ASBESTOS S125138800
Target 285 SOUTH BEACH AVE N/A

Property GREENWICH, CT 06870

Site 2 of 18 in cluster A

Actual: ASBESTOS: 9 ft. Name:

Name: GREENWICH PUBLIC SCHOOLS
Address: 285 SOUTH BEACH AVE
City,State,Zip: GREENWICH, CT 06870

ID: 47233 Trans Number: 33

Enter Date:

Postmark Date:

Check Amount:

Check Number:

Type of Notification (new):

Not reported

07/12/2013

\$150.00

\$352

X

Type of Notification (cancel):

Type of Notification (revised):

Not reported

Project Type: GREENWICH PRE-SCHOOL

 Start Date:
 07/21/2013

 End Date:
 08/24/2013

 Licence Number:
 000552

Contractor: AWAY ENVIRONMENTAL INC.

Contractor Address: 88 RENNERT LANE

**BARDONIA** Contractor City: Contractor State: NY 10954 Contractor Zip: Owner: **HAKES** Hauler: **TRANSWASTE** Location of Demo: Not reported Inspection Conducted: Not reported Not reported Inspector Name: Inspector License Number: Not reported Disposal Facility: Not reported

Direction Distance

Elevation Site Database(s) EPA ID Number

A3 OLD GREENWICH ELEM SCHOOL CT AIRS S129078687
Target 285 SOUND BEACH AVE N/A

Property OLD GREENWICH, CT 06870

#### Site 3 of 18 in cluster A

Actual: AIRS: 9 ft. Nam

Name: OLD GREENWICH ELEM SCHOOL

Address: 285 SOUND BEACH AVE

City, State, Zip: OLD GREENWICH, CT 068701641

Address: Not reported
OBS: Not reported
Client No.: Not reported
Town No.: Not reported
Prem No.: Not reported
Contact: Not reported
Phone# Area Code: Not reported
Mail Street: Not reported

Phone# Area Code: Mail Street: Not reported Mail Town: Not reported Mail State: Not reported Mail Zip: Not reported X Utm Grid: Not reported Y Utm Grid: Not reported Sic: Not reported Permit No: 067-0014 Description: Not reported Date Permit Issued: 12/01/1986 Date Permit Expires: Not reported Carbon Monoxide Emissions (TPY): Not reported Actual Pm10(TPY): Not reported Actual So(TPY): Not reported

Actual Nox(TPY): Not reported Not reported Actual Hc(TPY): PM25-Pri: Not reported NH3: Not reported Contact Title: Not reported Not reported Contact Email: Not reported Affiliation Type: New Source Review Permit El Type:

Status: Active

Assigned Staff: No Staff Assigned Affiliate Add1: Not reported Affiliate Add2: Not reported Affiliate City: Not reported Affiliate State: Not reported Not reported Affiliate Zip: Contact Add1: Not reported Contact City: Not reported Contact State: Not reported Contact Zip: Not reported

Annual Fee: No
AFS ID: Not reported
Company Name: Not reported
NAICS Primary: Not reported
NACIS Desc: Not reported

**EDR ID Number** 

Direction Distance

Distance EDR ID Number Elevation Site EDR ID Number Database(s) EPA ID Number

A4 GREENWICH PUBLIC SCHOOLS CT ASBESTOS S125148889
Target 285 SOUND BEACH N/A

Target 285 SOUND BEACH
Property OLD GREENWICH, CT 06870

Site 4 of 18 in cluster A

Actual: ASBESTOS: 9 ft. Name:

Name: GREENWICH PUBLIC SCHOOLS

Address: 285 SOUND BEACH

City, State, Zip: OLD GREENWICH, CT 06870

 ID:
 8908

 Trans Number:
 669

 Enter Date:
 06/30/2008

 Postmark Date:
 06/16/2008

 Check Amount:
 \$1,214.67

 Check Number:
 8582

 Type of Notification (new):
 X

Type of Notification (cancel): Not reported Type of Notification (revised): Not reported Type of Notification (blanket): Not reported Type of Notification (emergency): Not reported

Project Type: GREENWICH OLD GREENWICH TILEO8

 Start Date:
 06/26/2008

 End Date:
 08/08/2008

 Licence Number:
 000017

Contractor: A.A.I.S CORPORATION
Contractor Address: 16 HAMILTON ST
Contractor City: WEST HAVEN

Contractor State: CT
Contractor Zip: 06516

Owner: MINERVA ENTRP
Hauler: TRANSWASTE
Location of Demo: Not reported
Inspection Conducted: Not reported
Inspector Name: Not reported
Inspector License Number: Not reported
Disposal Facility: Not reported

GREENWICH PUBLIC SCHOOLS CT ASBESTOS S125129167
get 285 SOUND BEACH AVE N/A

Target 285 SOUND BEACH AVE Property GREENWICH, CT 06870

Site 5 of 18 in cluster A

Actual: ASBESTOS: 9 ft. Name:

**A5** 

Name: GREENWICH PUBLIC SCHOOLS
Address: 285 SOUND BEACH AVE
City,State,Zip: GREENWICH, CT 06870

 ID:
 38521

 Trans Number:
 319

 Enter Date:
 Not reported

 Postmark Date:
 11/10/2005

 Check Amount:
 \$300.00

 Check Number:
 8236

 Type of Net/Figotion (new):
 Not reported

Type of Notification (new):

Type of Notification (cancel):

Type of Notification (revised):

Not reported

Not reported

Not reported

Not reported

Not reported

Type of Notification (emergency): X

Project Type: OLD GREENWICH SCHOOL

MAP FINDINGS Map ID

Direction Distance

**EDR ID Number** Elevation Site Database(s) **EPA ID Number** 

### **GREENWICH PUBLIC SCHOOLS (Continued)**

S125129167

Start Date: 11/10/2005 11/13/2005 End Date: Licence Number: 000017

Contractor: A.A.I.S., CORPORATION

Contractor Address: Not reported Not reported Contractor City: Contractor State: CT Contractor Zip: 06460

Owner: MINERVA ENTER./A&L/WASTE

Hauler: TRANSWASTE, INC./WASTE MANAGEMENT LOGANO

Location of Demo: Not reported Not reported Inspection Conducted: Not reported Inspector Name: Inspector License Number: Not reported Disposal Facility: Not reported

Α6 **GREENWICH PUBLIC SCHOOLS Target** 285 SOUND BEACH AVE

CT ASBESTOS S125128862 N/A

**Property** GREENWICH, CT 06870

#### Site 6 of 18 in cluster A

ASBESTOS: Actual: 9 ft.

**GREENWICH PUBLIC SCHOOLS** Name: Address: 285 SOUND BEACH AVE GREENWICH, CT 06870 City, State, Zip:

ID: 38244 Trans Number: 270

Enter Date: Not reported Postmark Date: 10/20/2005 Check Amount: \$350.00 Check Number: 8219 Type of Notification (new): Not reported

Type of Notification (cancel): Not reported Type of Notification (revised): Not reported Type of Notification (blanket): Not reported

Type of Notification (emergency):

Project Type: OLD GREENWICH SCHOOL

Start Date: 10/21/2005 End Date: 10/23/2005 Licence Number: 000017

Contractor: A.A.I.S., CORPORATION

Contractor Address: Not reported Contractor City: Not reported Contractor State: CT Contractor Zip: 06460

MINERVA ENTER./A&L/WASTE Owner:

TRANSWASTE,INC. Hauler: Location of Demo: Not reported

Inspection Conducted: Not reported Inspector Name: Not reported Inspector License Number: Not reported Disposal Facility: Not reported

MAP FINDINGS Map ID

Direction Distance

**EDR ID Number** Elevation Site Database(s) **EPA ID Number** 

Α7 **GREENWICH PUBLIC SCHOOLS** CT ASBESTOS S125129245 N/A

**Target** 285 SOUND BEACH AVE GREENWICH, CT 06870 **Property** 

Site 7 of 18 in cluster A

Actual: ASBESTOS: 9 ft.

**GREENWICH PUBLIC SCHOOLS** Name: 285 SOUND BEACH AVE Address: City,State,Zip: GREENWICH, CT 06870

ID: 38592 Trans Number: 330 Enter Date: Not reported 11/17/2005 Postmark Date: \$300.00 Check Amount: Check Number: 8239 Type of Notification (new): Not reported

Type of Notification (cancel): Not reported Type of Notification (revised): Not reported Type of Notification (blanket): Not reported

Type of Notification (emergency):

OLD GREENWICH SCHOOL Project Type:

Start Date: 11/18/2005 End Date: 11/20/2005 Licence Number: 000017

A.A.I.S., CORPORATION Contractor:

Contractor Address: Not reported Contractor City: Not reported Contractor State: CT Contractor Zip: 06460

Owner: MINERVA ENTER./A&L/WASTE

Hauler: TRANSWASTE, INC./WASTE MANAGEMENT LOGANO

Location of Demo: Not reported Inspection Conducted: Not reported Inspector Name: Not reported Inspector License Number: Not reported Not reported Disposal Facility:

**GREENWICH PUBLIC SCHOOLS** CT ASBESTOS S125142158

285 SOUND BEACH AVE **Target Property** GREENWICH, CT 06870

Site 8 of 18 in cluster A

ASBESTOS: Actual: 9 ft. Name:

**A8** 

**GREENWICH PUBLIC SCHOOLS** 285 SOUND BEACH AVE Address: City, State, Zip: GREENWICH, CT 06870

ID: 54881 Trans Number: 700 Enter Date: Not reported Postmark Date: 06/23/2015 \$220.00 Check Amount: 5463 Check Number: Type of Notification (new): Χ

Type of Notification (cancel): Not reported Type of Notification (revised): Not reported Not reported Type of Notification (blanket): Type of Notification (emergency): Not reported

Project Type: **OLD GREEWICH SCHOOL**  N/A

Direction Distance

**EDR ID Number** Elevation Site Database(s) **EPA ID Number** 

# **GREENWICH PUBLIC SCHOOLS (Continued)**

S125142158

07/01/2015 Start Date: End Date: 08/24/2015 Licence Number: 000552

Contractor: AWAY ENVIRONMENTAL INC.

Contractor Address: 88 RENNERT LANE

Contractor City: **BARDONIA** Contractor State: NY 10954 Contractor Zip: Owner: **HAKES** Hauler: **TRANSWASTE** Location of Demo: Not reported Not reported Inspection Conducted: Not reported Inspector Name: Inspector License Number: Not reported Disposal Facility: Not reported

Α9 ERNS 9171779 N/A

285 SOUND BEACH AVE. **Target Property OLD GREENWICH, CT 06870** 

#### Site 9 of 18 in cluster A

Actual: **Incident Commons:** 9 ft.

NRC Report #:

Description of Incident: WHILE RCVING FUEL AT THE SCHOOL, A GAUGE BROKE CAUSING A DISCHARGEINTO

A CREEK.

Type of Incident: **FIXED** 

Incident Cause: **EQUIPMENT FAILURE** Incident Date Time: 1991-02-26 08:03:00

Incident DTG: **OCCURRED** Incident Location: Not reported

285 SOUND BEACH AVE. Loaction Address:

Location Street 1: Not reported Location Street 2: Not reported

OLD GREENWICH Location Nearest City: CT

Location State:

**FAIRFIELD** Location County: 06870 Location Zip: Distance From City: Not reported Distance Units: Not reported Direction From City: Not reported Lat Deg: Not reported Lat Min: Not reported Not reported Lat Sec: Not reported Lat Quad: Long Deg: Not reported Long Min: Not reported Long Sec: Not reported Long Quad: Not reported Location Section: Not reported Location Township: Not reported Location range: Not reported Potential Range: Not reported

Incidents:

Year: 1991 NRC Report #: 71779 Aircraft Type: UNKNOWN

Direction Distance Elevation

nce EDR ID Number tition Site Database(s) EPA ID Number

(Continued) 9171779

Aircraft Model: Not reported Aircraft ID: Not reported Aircraft Fuel Capacity: Not reported Aircraft Fuel Capacity Units: Not reported Aircraft Fuel on Board: Not reported Aircraft Fuel on Board Units: Not reported Not reported Aircraft Spot Number: Aircraft Hanger: Not reported Aircraft Runway Number: Not reported Road Mile Marker: Not reported Building ID: Not reported UNKNOWN Type of Fixed Object:

Power Generating Facility: U

Generating Capacity: Not reported Type of Fuel: Not reported NPDES: Not reported

NPDES Compliance: U

Pipeline Type: UNKNOWN

DOT Regulated:

Pipeline Above Ground:

Exposed Underwater:

Pipeline Covered:

Railroad Hotline:

Grade Crossing:

U

U

N

Location Subdivision:

Railroad Milepost:

Type Vehicle Involved:

Crossing Device Type:

Not reported

UNKNOWN

Not reported

Device Operational: Y

DOT Crossing Number: Not reported

Brake Failure: N

Description of Tank:

Tank Above Ground:

Transportable Container:

Tank Regulated:

U

Not reported
ABOVE
U

U

Tank Regulated By: Not reported Tank ID: Not reported Capacity of Tank: Not reported Capacity of Tank Units: Not reported Actual Amount: Not reported Not reported **Actual Amount Units:** Not reported Platform Rig Name: Platform Letter: Not reported Not reported Location Area ID: Not reported Location Block ID: OCSG Number: Not reported OCSP Number: Not reported State Lease Number: Not reported Pier Dock Number: Not reported Berth Slip Number: Not reported Continuous Release Type: Not reported Initial Continuous Release No: Not reported Not reported Continuous Release Permit: Allision:

Type of Structure: Not reported

Structure Name: Not reported

Structure Operational: Y

Direction Distance

Elevation Site Database(s) **EPA ID Number** 

(Continued) 9171779

Airbag Deployed: Not reported Date Tiem Normal Service: Not reported Service Disruption Time: Not reported Service Disruption Units: Not reported Transit Bus Flag: Not reported CR Begin Date: Not reported CR End Date: Not reported CR Change Date: Not reported FBI Contact: Not reported FBI Contact Date Time: Not reported

Sub Part C Testing Req: XXX

Conductor Testing: Not reported Not reported **Engineer Testing:** Trainman Testing: Not reported Yard Foreman Testing: Not reported **RCL Operator Testing:** Not reported Not reported Brakeman Testing: Train Dispatcher Testing: Not reported Signalman Testing: Not reported Other Employee Testing: Not reported Unknown Testing: Not reported Passenger Handling: Not reported XXX Passenger Route:

Passenger Delay: XXX

Incident Details:

1991 Year: NRC Report #: 71779 Fire Involved: Ν U Fire Extinguished: Any Evacuations: Ν

Number Evacuated: Not reported Who Evacuated: Not reported Not reported Radius of Evacuation: Any Injuries:

Number Injured: Not reported Number Hospitalized: Not reported Any Fatalities:

Number Fatalities:

Not reported Any Damages: Ν

Damage Amount: Not reported

Air Corridor Closed:

Air Corridor Desc: Not reported Air Closure Time: Not reported

Waterway Closed:

Waterway Desc: Not reported Waterway Closure Time: Not reported

Road Closed: Ν

Road Desc: Not reported Road Closure Time: Not reported Not reported Closure Direction:

Major Artery: Ν Track Closed: Ν

Track Desc: Not reported Track Closure Time: Not reported Media Interest: Not reported Medium Desc: WATER

**EDR ID Number** 

Direction Distance

Elevation Site Database(s) EPA ID Number

(Continued) 9171779

Additional Medium Info: CREEK > GREENWICH COVE - LONG ISLAND SND

Body of Water: Not reported Tributary of: Not reported

Release Secured:

Estimated Duration of Release: Not reported Release rate: Not reported

Desc Remedial Action: RESPONSIBLE PARTY PERFORMED CLEANUPS.

State Agency on Scene:
State Agency Report Number:
Other Agency Notified:
Weather Conditions:
Air Temperature:
Wind Speed:
Wind Direction:
Not reported
Not reported
Not reported
Not reported
Not reported

Water Supply Contaminated: U

Sheen Size: Not reported Sheen Color: Not reported Direction of Sheen Travel: Not reported Sheen Odor Description: Not reported Wave Condition: Not reported Current Speed: Not reported **Current Direction:** Not reported Water Temperature: Not reported Track Close Dir: Not reported Not reported Empl Fatality: Pass Fatality: Not reported

Community Impact: N

Wind Speed Unit: Not reported Employee Injuries: Not reported Passenger Injuries: Not reported Not reported Occupant Fatality: **Current Speed Unit:** Not reported Road Closure Units: Not reported Track CLosure Units: Not reported Sheen Size Units: Not reported

Additional Info: MSIS NO. MP91004517

State Agency Notified: Not reported Federal Agency Notified: Not reported nearest River Mile Marker: Not reported Sheen Size Length: Not reported Sheen Size Length Units: Not reported Sheen Size Width: Not reported Sheen Size Width Units: Not reported

Offshore: N

Duration Unit:

Release Rate Unit:

Release Rate Rate:

Passengers Transferred:

Not reported

Not reported

UNK

Calls:

Year: 1991 NRC Report #: 71779 Site ID: 9171779

Date Time Received: 1991-05-13 16:02:24
Date Time Complete: 1991-05-13 16:10:40

Call Type: INC

Responsible Company: OLD GREENWICH SCHOOL

**EDR ID Number** 

Direction Distance

**EDR ID Number** Elevation Site Database(s) **EPA ID Number** 

(Continued) 9171779

LOCAL GOVERNMENT Responsible Org Type: Responsible City: **OLD GREENWICH** 

Responsible State: CT Responsible Zip: 06870 On Behalf: Not reported **UNAVAILABLE** Source:

Material Involved:

Year: 1991 NRC Report #: 71779 Chris Code: OTW Case Number: Not reported UN Number: Not reported

Amount of Material: 120 GALLON(S) Unit of Measure: OIL, FUEL: NO. 2 Name of Material:

If Reached Water: YES Amount in Water: 120

Unit of Measure Reach Water: GALLON(S)

**OLD GREENWICH ELEMENTARY SCHOOL** A10 285 SOUND BEACH AVE **Target** 

GREENWICH, CT 06830

Site 10 of 18 in cluster A

US AIRS MINOR: Actual:

**Property** 

9 ft.

1006542131 Envid:

Region Code:

Programmatic ID: AIR CT0000000900103438

Facility Registry ID: 110001728872 D and B Number: Not reported Primary SIC Code: 8211 NAICS Code: 611110 Default Air Classification Code: MIN Facility Type of Ownership Code: CTG Air CMS Category Code: Not reported **HPV Status:** Not reported

FINDS:

Registry ID: 110001728872

Click Here for FRS Facility Detail Report:

Environmental Interest/Information System:

AFS (Aerometric Information Retrieval System (AIRS) Facility Subsystem) replaces the former Compliance Data System (CDS), the National Emission Data System (NEDS), and the Storage and Retrieval of Aerometric Data (SAROAD). AIRS is the national repository for information concerning airborne pollution in the United States. AFS is used to track emissions and compliance data from industrial plants. AFS data are utilized by states to prepare State Implementation Plans to comply with regulatory programs and by EPA as an input for the estimation of total national emissions. AFS is undergoing a major redesign to support facility operating permits required under Title V of the Clean Air Act.

**US AIRS** 

**FINDS** 

**ECHO** 

1006542131

N/A

Direction Distance

**EDR ID Number** Elevation Site Database(s) **EPA ID Number** 

#### **OLD GREENWICH ELEMENTARY SCHOOL (Continued)**

1006542131

Connecticut Site Information Management System (SIMS) is part of a suite of web-based applications designed to allow the Connecticut Department of Environmental Protection (DEP) staff to harmonize environmental interest information from disparate systems in a single agency-wide data repository (known as CFI). SIMS provides tools for identifying and resolving duplicate data, querying data (using both tabular and geospatial methods), and viewing/maintaining documents associated to the data.

AIR MINOR

Click this hyperlink while viewing on your computer to access additional FINDS: detail in the EDR Site Report.

ECHO:

Envid: 1006542131 Registry ID: 110001728872

DFR URL: http://echo.epa.gov/detailed-facility-report?fid=110001728872

OLD GREENWICH ELEMENTARY SCHOOL Name:

Address: 285 SOUND BEACH AVE City, State, Zip: GREENWICH, CT 06830

A11 **OLD GREENWICH SCHOOL Target** 285 SOUND BEACH AVENUE GREENWICH, CT 06830 **Property** 

CT UST U002028114

N/A

#### Site 11 of 18 in cluster A

Actual: UST: 9 ft.

OLD GREENWICH SCHOOL Name: Address: 285 SOUND BEACH AVENUE

Address 2: Not reported

City, State, Zip: **GREENWICH 06830** 

Facility ID: 57-4748

Heating Oil(on-site consumption) Substance:

Last Use Date: Not reported

Tank ID: Α1

Closure Status: Not reported

Compartment ID:

Tank Status: Currently In Use Secondary Material: **Double Walled** 

Tank Material: Coated & Cathodically Protected Steel (sti-P3)

Capacity: 5000 Install Date: 08/01/1990 Not reported Overfill Installed: Pipe Material: Bare Steel Pipe Mode Description: Not reported Spill Installed: Not reported Latitude: 41.02987 Longitude: -73.56786 Tank Latitude: 41.02987 Tank Longitude: -73.56786

Contact:

Facility ID: 57-4748

TOWN OF GREENWICH Owner Name:

Owner Address: Not reported Owner Address 2: Not reported Owner Phone: Not reported Owner Phone Ext: Not reported

Direction
Distance

Elevation Site Database(s) EPA ID Number

# **OLD GREENWICH SCHOOL (Continued)**

U002028114

**EDR ID Number** 

Owner City/State/Zip: Not reported
Affiliation Type: Operator
Contact Name: Not reported
Contact Title: Not reported
Contact Email: Not reported

Facility ID: 57-4748

Owner Name: TOWN OF GREENWICH
Owner Address: 290 GREENWICH AVE

Owner Address 2: Not reported
Owner Phone: (203) 625-7400
Owner Phone Ext: Not reported

Owner City/State/Zip: GREENWICH, CT 068306508

Affiliation Type: Owner
Contact Name: Not reported
Contact Title: Not reported
Contact Email: Not reported

Facility ID: 57-4748

Owner Name: TOWN OF GREENWICH
Owner Address: 290 GREENWICH AVE

Owner Address 2: Not reported
Owner Phone: Not reported
Owner Phone Ext: Not reported

Owner City/State/Zip: GREENWICH, CT 068306508

Affiliation Type: Registrant
Contact Name: Not reported
Contact Title: Not reported
Contact Email: Not reported

Name: OLD GREENWICH SCHOOL Address: 285 SOUND BEACH AVENUE

Address 2: Not reported
City,State,Zip: GREENWICH 06830

Facility ID: 57-4748

Substance: Heating Oil(on-site consumption)

Last Use Date: Not reported Tank ID: T1

Closure Status: Not reported

Compartment ID: a

Tank Status: Currently In Use Secondary Material: Not reported

Tank Material: Asphalt Coated or Bare Steel

Capacity: 5000 Install Date: 07/01/1950 Overfill Installed: Not reported Pipe Material: Bare Steel Pipe Mode Description: Not reported Spill Installed: Not reported Latitude: 41.02987 Longitude: -73.56786 Tank Latitude: 41.02987 Tank Longitude: -73.56786

Contact:

Facility ID: 57-4748

Owner Name: TOWN OF GREENWICH

Direction Distance Elevation

evation Site Database(s) EPA ID Number

# **OLD GREENWICH SCHOOL (Continued)**

U002028114

**EDR ID Number** 

Owner Address: Not reported Not reported Owner Address 2: Owner Phone: Not reported Owner Phone Ext: Not reported Owner City/State/Zip: Not reported Affiliation Type: Operator Contact Name: Not reported Contact Title: Not reported Contact Email: Not reported

Facility ID: 57-4748

Owner Name: TOWN OF GREENWICH
Owner Address: 290 GREENWICH AVE

Owner Address 2: Not reported
Owner Phone: (203) 625-7400
Owner Phone Ext: Not reported

Owner City/State/Zip: GREENWICH, CT 068306508

Affiliation Type: Owner
Contact Name: Not reported
Contact Title: Not reported
Contact Email: Not reported

Facility ID: 57-4748

Owner Name: TOWN OF GREENWICH
Owner Address: 290 GREENWICH AVE

Owner Address 2: Not reported
Owner Phone: Not reported
Owner Phone Ext: Not reported

Owner City/State/Zip: GREENWICH, CT 068306508

Affiliation Type: Registrant
Contact Name: Not reported
Contact Title: Not reported
Contact Email: Not reported

Name: OLD GREENWICH SCHOOL Address: 285 SOUND BEACH AVENUE

Address 2: Not reported
City,State,Zip: GREENWICH 06830

Facility ID: 57-4748

Substance: Heating Oil(on-site consumption)

Last Use Date:

Tank ID:

Closure Status:

Compartment ID:

Not reported

Not reported

a

Tank Status: Currently In Use Secondary Material: Double Walled

Tank Material: Coated & Cathodically Protected Steel (sti-P3)

Capacity: 5000 Install Date: 08/01/1990 Not reported Overfill Installed: Pipe Material: Bare Steel Pipe Mode Description: Not reported Spill Installed: Not reported Latitude: 41.02987 Lonaitude: -73.56786 Tank Latitude: 41.02987

Direction Distance

**EDR ID Number** Elevation Site Database(s) **EPA ID Number** 

#### **OLD GREENWICH SCHOOL (Continued)**

U002028114

Tank Longitude: -73.56786

Contact:

Facility ID: 57-4748

Owner Name: TOWN OF GREENWICH

Owner Address: Not reported Owner Address 2: Not reported Owner Phone: Not reported Owner Phone Ext: Not reported Owner City/State/Zip: Not reported Affiliation Type: Operator Contact Name: Not reported Contact Title: Not reported Contact Email: Not reported

Facility ID: 57-4748

Owner Name: TOWN OF GREENWICH Owner Address: 290 GREENWICH AVE

Owner Address 2: Not reported Owner Phone: (203) 625-7400 Owner Phone Ext: Not reported

Owner City/State/Zip: GREENWICH, CT 068306508

Affiliation Type: Owner Contact Name: Not reported Contact Title: Not reported Contact Email: Not reported

Facility ID: 57-4748

Owner Name: TOWN OF GREENWICH Owner Address: 290 GREENWICH AVE

Owner Address 2: Not reported Owner Phone: Not reported Owner Phone Ext: Not reported

GREENWICH, CT 068306508 Owner City/State/Zip:

Affiliation Type: Registrant Contact Name: Not reported Contact Title: Not reported Contact Email: Not reported

A12 **GREENWICH PUBLIC SCHOOLS** CT ASBESTOS S125140680 **Target** 285 SOUND BEACH AVE N/A

GREENWICH, CT 06870 Site 12 of 18 in cluster A

ASBESTOS: Actual:

**Property** 

**GREENWICH PUBLIC SCHOOLS** 9 ft. Name:

285 SOUND BEACH AVE Address: City,State,Zip: GREENWICH, CT 06870

ID: 48930 356 Trans Number: Enter Date: Not reported Postmark Date: 12/18/2013 Check Amount: \$100.00 Check Number: 5382 Type of Notification (new): Not reported Type of Notification (cancel): Not reported

Direction Distance

**EDR ID Number** Elevation Site Database(s) **EPA ID Number** 

# **GREENWICH PUBLIC SCHOOLS (Continued)**

S125140680

**CT ASBESTOS \$125140848** 

N/A

Type of Notification (revised): Not reported Type of Notification (blanket): Not reported

Type of Notification (emergency): Х

Project Type: OLD GREENWICH SCHOOL CLRM 106

Start Date: 12/20/2013 12/22/2013 End Date: Licence Number: 000552

AWAY ENVIRONMENTAL INC. Contractor:

Contractor Address: 88 RENNERT LANE

Contractor City: **BARDONIA** Contractor State: NY Contractor Zip: 10954 Owner: **HAKES** Hauler: **TRANSWASTE** Location of Demo: Not reported Inspection Conducted: Not reported Not reported Inspector Name: Inspector License Number: Not reported Disposal Facility: Not reported

A13 **GREENWICH PUBLIC SCHOOLS** 

**Target** 285 SOUND BEACH AVE

**Property** GREENWICH, CT 06870

Site 13 of 18 in cluster A

Actual: ASBESTOS: 9 ft.

**GREENWICH PUBLIC SCHOOLS** Name: 285 SOUND BEACH AVE Address:

City,State,Zip: GREENWICH, CT 06870

ID: 49272 Trans Number: 425

Enter Date: Not reported 01/28/2014 Postmark Date: \$220.00 Check Amount: Check Number: 5386 Type of Notification (new): Χ

Type of Notification (cancel): Not reported Type of Notification (revised): Not reported Type of Notification (blanket): Not reported Type of Notification (emergency): Not reported

Project Type: OLD GREENWICH SCHOOL RM 106

Start Date: 02/08/2014 End Date: 02/15/2014 Licence Number: 000552

AWAY ENVIRONMENTAL INC. Contractor:

Contractor Address: 88 RENNERT LANE

**BARDONIA** Contractor City: Contractor State: NY Contractor Zip: 10954 Owner: **HAKES TRANSWASTE** Hauler: Location of Demo: Not reported Inspection Conducted: Not reported

Inspector Name: Not reported Inspector License Number: Not reported Disposal Facility: Not reported

Direction Distance

**EDR ID Number** Elevation Site Database(s) **EPA ID Number** 

# **GREENWICH PUBLIC SCHOOLS (Continued)**

S125140848

Name: **GREENWICH PUBLIC SCHOOLS** 285 SOUND BEACH AVE Address: City,State,Zip: OLD GREENWICH, CT 06870

ID: 82734 Trans Number: Not reported Enter Date: Not reported 12/08/2021 Postmark Date: Check Amount: 100 Check Number: 1607 Type of Notification (new): Χ

Type of Notification (cancel): Not reported Type of Notification (revised): Not reported Type of Notification (blanket): Not reported Type of Notification (emergency): Not reported Not reported Project Type: 12/27/2021 Start Date: End Date: 12/31/2021 Licence Number: 000879

AAIS, A DIVISION OF SPECTRUM ENVIRONMENTAL LLC DBA Contractor:

Contractor Address: PO BOX 26066 WEST HAVEN Contractor City:

Contractor State: CT Contractor Zip: 06516 Owner: Not reported TRANSWASTE Hauler: Location of Demo: Not reported Inspection Conducted: Not reported Inspector Name: Not reported Inspector License Number: Not reported Disposal Facility: Not reported

A14 **OLD GREENWICH ELEM SCHOOL** 285 SOUND BEACH AVE **Target** 

CT AIRS S129078693 N/A

**OLD GREENWICH, CT 06870 Property** 

#### Site 14 of 18 in cluster A

AIRS: Actual: 9 ft.

OLD GREENWICH ELEM SCHOOL Name: 285 SOUND BEACH AVE Address:

City, State, Zip: OLD GREENWICH, CT 068701641

Address: Not reported OBS: Not reported Client No.: Not reported Not reported Town No.: Prem No.: Not reported Not reported Contact: Phone# Area Code: Not reported Mail Street: Not reported Mail Town: Not reported Mail State: Not reported Mail Zip: Not reported X Utm Grid: Not reported Y Utm Grid: Not reported Sic: Not reported 067-0019 Permit No: Description: Not reported Date Permit Issued: 12/01/1986

Direction Distance

**EDR ID Number** Elevation Site Database(s) **EPA ID Number** 

# **OLD GREENWICH ELEM SCHOOL (Continued)**

S129078693

Date Permit Expires: Not reported Carbon Monoxide Emissions (TPY): Not reported Actual Pm10(TPY): Not reported Actual So(TPY): Not reported Actual Nox(TPY): Not reported Actual Hc(TPY): Not reported PM25-Pri: Not reported NH3: Not reported Contact Title: Not reported Contact Email: Not reported Affiliation Type: Not reported Permit EI Type: New Source Review

Status: Active

Assigned Staff: No Staff Assigned Affiliate Add1: Not reported Affiliate Add2: Not reported Affiliate City: Not reported Affiliate State: Not reported Affiliate Zip: Not reported Contact Add1: Not reported Contact City: Not reported Contact State: Not reported Contact Zip: Not reported Annual Fee: No AFS ID: Not reported Company Name: Not reported

Not reported

Not reported

A15 **GREENWICH PUBLIC SCHOOLS Target** 285 SOUND BEACH AVE GREENWICH, CT 06870

NAICS Primary:

NACIS Desc:

CT ASBESTOS S125129056 N/A

#### Site 15 of 18 in cluster A

Actual: ASBESTOS:

9 ft.

**Property** 

Name: **GREENWICH PUBLIC SCHOOLS** 

Address: 285 SOUND BEACH AVE GREENWICH, CT 06870 City, State, Zip:

ID: 38420 Trans Number: 305 Enter Date: Not reported Postmark Date: 11/03/2005 Check Amount: \$350.00 Check Number: 8222 Type of Notification (new): Not reported Type of Notification (cancel): Not reported

Type of Notification (revised): Not reported Type of Notification (blanket): Not reported Type of Notification (emergency): Χ

OLD GREENWICH SCHOOL Project Type:

Start Date: 11/04/2005 End Date: 11/06/2005 Licence Number: 000017

Contractor: A.A.I.S., CORPORATION

Contractor Address: Not reported Contractor City: Not reported

Contractor State: CT

Direction Distance

**EDR ID Number** Elevation Site Database(s) **EPA ID Number** 

#### **GREENWICH PUBLIC SCHOOLS (Continued)**

S125129056

Contractor Zip: 06460

MINERVA ENTER./A&L/WASTE Owner:

TRANSWASTE, INC./WASTE MANAGEMENT LOGANO Hauler:

Location of Demo: Not reported Inspection Conducted: Not reported Inspector Name: Not reported Inspector License Number: Not reported Disposal Facility: Not reported

A16 **GREENWICH PUBLIC SCHOOLS** 285 SOUND BEACH AVE **Target** 

**CT ASBESTOS S125128973** 

N/A

**Property** GREENWICH, CT 06870

#### Site 16 of 18 in cluster A

Actual: 9 ft.

ASBESTOS: Name: **GREENWICH PUBLIC SCHOOLS** 

Address: 285 SOUND BEACH AVE GREENWICH, CT 06870 City,State,Zip:

ID: 38344 Trans Number: 288 Enter Date: Not reported 10/28/2005 Postmark Date: \$400.00 Check Amount: Check Number: 8220 Type of Notification (new): Not reported Type of Notification (cancel): Not reported Type of Notification (revised): Not reported Not reported Type of Notification (blanket):

Type of Notification (emergency):

Project Type: **OLD GREENWICH SCHOOL** 

Start Date: 10/28/2005 10/30/2005 End Date: Licence Number: 000017

A.A.I.S., CORPORATION Contractor:

Contractor Address: Not reported Contractor City: Not reported Contractor State: CT Contractor Zip: 06460

MINERVA ENTER./A&L Owner: Hauler: WASTE MANAGEMENT

Location of Demo: Not reported Not reported Inspection Conducted: Inspector Name: Not reported Inspector License Number: Not reported Disposal Facility: Not reported

Direction Distance

Elevation Site Database(s) EPA ID Number

A17 OLD GREENWICH SCHOOL CT LUST S108311479
Target 285 SOUND BEACH AVENUE N/A

Property GREENWICH, CT 06830

#### Site 17 of 18 in cluster A

Actual: 9 ft.

LUST:
Name: OLD GREENWICH SCHOOL

Name 2: Not reported

Address: 285 SOUND BEACH AVENUE

Address 2: Not reported

City, State, Zip: GREENWICH, CT 06830

LUST Case Id: 61460
Release Date: Not reported

Site Case ID:

Substance: Not reported Release Source: Not reported Release Cause: Not reported Release Identified: Not reported Case Number: Not reported Release Quantity: Not reported

Facility City Number: 57

Detail As of 06/2020:

Name: OLD GREENWICH SCHOOL

Name 2: Not reported

Address: 285 SOUND BEACH AVENUE City, State, Zip: GREENWICH, CT 06830

Address 2: Not reported

 LUST Id:
 0

 UST Facility Id:
 4748

 LUST Case Id:
 61460

 Lust Status:
 Lust Completed

Processing Status: Not reported EPA Reportable: False Motor Fuel: False Diesel: False Gasoline: False Other: False Other Release: Not reported No Release: False False Leak: Tank: True Piping: False Overfill: False Removal: True 07/17/2018 Incident Date: Entry Date: 08/14/2018

 Site Case Id:
 0

 UST Site Id:
 0

 Cost Recovery Spill Case #:
 0

 Old SITS Number:
 0

 Case Log Id:
 0

 Monthly Report Id:
 0

 UST Owner Id:
 2723

 LUST Owner Id:
 Not reported

UST Event Id: 0

Contact Info: Not reported Contact EMail: Not reported Site Contact City,St,Zip: UNKNOWN

**EDR ID Number** 

Direction Distance Elevation

ation Site Database(s) EPA ID Number

# **OLD GREENWICH SCHOOL (Continued)**

S108311479

**EDR ID Number** 

2nd Contact: Arthur Morris (Hygenix, Inc.) 2nd Contact EMail: amorris@hygenix.com 2nd Contact Address: 49 Woodside Street 2nd Contact City, St, Zip: 135, CT 06902 2nd Contact Address 2: Not reported 2nd Contact City 2: Stamford 2nd Contact Phone Number: 2033242222 2nd Contact Fax Number: 2033249857 2nd Contact Type: LEP Facility City Num: 57

Site Contact: Not reported Site Contact Address: Not reported Site Contact Add 2: Not reported Site Contact City 2: Not reported Site Contact Phone: Not reported Site Contact Fax: Not reported Site Contact Type: Not reported Department Contact 1: Not reported Department Contact 2: Not reported Referral Source: Not reported Offsite Source: False Date Referred: Not reported False Emergency: Private Heating Fuel: False Commercial Heating Fuel: True Commercial HF < 2100 Gal.: False Commercial HF > 2100 Gal.: True Commercial HF - Size Unk: False No LUST Site: False Cost Recvry Prgm Candidate: False OCSRD Complete: False Follow Up Flag: False Alternate Water Supply: False Relocation: False

Responsible EMail:
Resp Party Name:
TOWN OF GREENWICH
Resp Party Address:
Resp Party City, St, Zip:
Greenwich, CT 068306508

False

Resp Party Town Number: 57

Responsible Party:

Resp Party Phone:
Resp Party Fax:
Resp Party Name 2:
Resp Party Address 2:
Resp Party Phone 2:
Not reported
Not reported
Not reported
Not reported

Investigator Id: 0

Follow Update: Not reported Area Lextent: Not reported Annual Precipitation: Not reported Affected Population: Not reported Population Setting: Not reported **Ground Water Direction:** Not reported Not reported **Ground Water Gradient:** Hydro Basin: Not reported Drastic: Not reported Not reported Geo Settina:

Ground Water Classification: GA

Direction Distance Elevation

vation Site Database(s) EPA ID Number

# **OLD GREENWICH SCHOOL (Continued)**

S108311479

**EDR ID Number** 

Receptor: Not reported
Ground Water Flow Direction: Not reported
Ground Water Depth: Not reported
Areas Of Concern: Not reported

Free Product Inches: 0

Fund Date: Not reported

Fund Planned: No Fund Obligated: No Fund Outlayed: No Fund Judgment: No Fund Recovered: No Cellar Borings: False Install Micro Wells: False Ground Water Sample: False Soil Sample: True Soil Gas: False Site Inspect: False Soil Excavate: False Geo Probe: False Survey: False Potable Well Sample: False Sample MWS: False Ground Water Gauging: False Soil Venting: False Active: True NOV Action: None

NOV Issued: Not reported NOV Due: Not reported NOV Received: Not reported NOV Closed: Not reported NOV Disc Date: Not reported NOV Issued Date: Not reported NOV Compliance Sched: Not reported NOV Admin Order: Not reported Not reported NOV Referred To Ag: Stop All NOV Actions: False Release Invest Rpt: False DEP App Letter 1: False Correct Action Plan: False DEP App Letter 2: False Rem Sys Install: False Rem Sys Install Date: Not reported Closure Date: Not reported Rem Sys Monitoring Rpt: False **Qrtly Gwater Mon Rpts:** False False Closure Req Rpt: **DEP Closure Letter:** False

No Wells: 0 Lph Wells: 0

Referred To:

User Stamp: ForrestA/forrestlaiuppaa

Not reported

Date Stamp: 08/14/2018
Correspondence: Not reported
Environmental Impact: Not reported
FollowUp: Not reported
GW Comments: Not reported
Location Desc: Not reported

Direction Distance

**EDR ID Number** Elevation Site Database(s) **EPA ID Number** 

**OLD GREENWICH SCHOOL (Continued)** 

S108311479

**NOV Comments:** Not reported Not reported Release Desc: **Running Comments:** FileNet Work Performed: Not reported

A18 **GREENWICH PUBLIC SCHOOLS CT ASBESTOS** S125141154 **Target** 285 SOUND BEACH AVE N/A

**Property** GREENWICH, CT 06870

Site 18 of 18 in cluster A

ASBESTOS: Actual: 9 ft.

**GREENWICH PUBLIC SCHOOLS** Name: 285 SOUND BEACH AVE Address:

GREENWICH, CT 06870 City,State,Zip: 50598

Trans Number: 707 Enter Date: Not reported Postmark Date: 06/14/2014 \$220.00 Check Amount: Check Number: 5409 Type of Notification (new):

Type of Notification (cancel): Not reported Type of Notification (revised): Not reported Type of Notification (blanket): Not reported Type of Notification (emergency): Not reported

OLD GREENWICH SCHOOL RM 106 Project Type:

Start Date: 06/24/2014 End Date: 07/24/2014 Licence Number: 000552

AWAY ENVIRONMENTAL INC. Contractor:

Contractor Address: 88 RENNERT LANE **BARDONIA** Contractor City:

Contractor State: NY Contractor Zip: 10954 Owner: **HAKES TRANSWASTE** Hauler: Not reported Location of Demo: Inspection Conducted: Not reported Inspector Name: Not reported Inspector License Number: Not reported

B19 **LEARY THOMAS J FUNERAL HOME EDR Hist Cleaner** 1020025893

Not reported

**ENE** 279 SOUND BEACH AVE < 1/8 **OLD GREENWICH, CT 06870** 

Disposal Facility:

0.004 mi.

23 ft. Site 1 of 19 in cluster B Relative: **EDR Hist Cleaner** 

Higher

Year: Name: Type: Actual:

1979 LEARY THOMAS J FUNERAL HOME Drycleaning Plants, Except Rugs 9 ft.

N/A

Direction Distance

Elevation Site Database(s) **EPA ID Number** 

**B20 SOUND BEACH AUTO** CT SDADB S104253960 **264 SOUND BEACH AVENUE** 

1870

N/A

**EDR ID Number** 

**East GREENWICH, CT** < 1/8

0.009 mi.

46 ft. Site 2 of 19 in cluster B

Relative: Site Discovery and Assessment: Higher Facility ID:

Actual: 15 ft.

Rem Master ID: 2297 PTP Id: Not reported WPC Number: Not reported Postal District: Not reported Not reported Latitude: Not reported Longitude: Lat/Long Determined By: Not reported

Ground Water Quality Classification: Not reported Surface Water Quality Classification: Not reported

Waste Type: CHLR VOC, NCHLR VOC, METALS

Disposal: Not reported Sample Data Available: False Updated By: POST, M. Update Program: CORE 8/5/1994 Updated: Date Created: Not reported Duplicate: False

SDA Federal:

EPA CERCLIS Id: Not reported Number EPA RCRIS Id: Not reported Site on EPA's CERCLIS: Not reported Site Archived from CERCLIS: Not reported Archive Date: Not reported EPA's Removal at Site: Not reported Deferred to another EPA Program: Not reported EPA Env Priority Initiative Site: Not reported Federal Facility: Not reported Site on EPA's National Priority List: Not reported Part of an NPL site: Not reported RCRA Generator Status: Not reported **RCRA Permit Status:** Not reported

SDA Referral:

Referral Id: 1733 Source of referral: REMEDIAL Date Received: 8/5/1994 Staff Assigned: Not reported Remediation Program: Not reported Date dt\_assigned: Not reported Remediation Complete Approved DEP/Verified by LEP: Not reported Outcome: Not reported

SDA Remedial:

Remedial Id: Not reported PTP Id: Not reported Remediation Program: Not reported Remediation Program Entered: Not reported Not reported Staff Assigned: Remediation Program: Not reported Date dt assign: Not reported Project Phase: Not reported Order issued: Not reported

Direction Distance

**EDR ID Number** Elevation Site Database(s) **EPA ID Number** 

**SOUND BEACH AUTO (Continued)** 

S104253960

Order Number: Not reported Not reported Date order issued: Remedial Investigation Start: Not reported Remedial Investigation Completed: Not reported Remedial Design Start: Not reported Remedial Design complet: Not reported Not reported Remedial Action Start: Remedial Action Completed: Not reported Date Oper/ maintenance Started: Not reported GW monitoring: Not reported Remediation complete Approved DEP/Verified by LEP: Not reported

SDA Orders:

Order Id: Not reported Order Number: Not reported Date order issued: Not reported Staff Assigned: Not reported Type of Order: Not reported Order Respondent: Not reported Admin Appeal Date: Not reported Date of Admin Appeal Ruling: Not reported Date of Admin Appeal Ruling: Not reported Date of Final Order: Not reported Date of Court Appeal: Not reported Date of Court Ruling: Not reported Date of Court Ruling: Not reported Date Order Modified: Not reported Date Referred to AG: Not reported Judgement: Not reported Date of AGR judgement: Not reported Penalty assessed: Not reported Order Complete: Not reported In compliance: Not reported Comments: Not reported

SDADB:

SDA Waste:

Waste Id:

Waste Type: CHLR VOC

Description: Chlorinated Volatile Organic Compounds

**ENE** 270 SOUND BEACH AVE OLD

**OLD GREENWICH CLEANERS** 

GREENWICH, CT 06870 < 1/8

0.018 mi.

**B21** 

Site 3 of 19 in cluster B 94 ft.

CT MANIFEST: Relative:

Higher **OLD GREENWICH CLEANERS** Name: Address: 270 SOUND BEACH AVE OLD Actual: GREENWICH, CT 06870 City, State, Zip: 15 ft.

> Phone: Not reported Country: Not reported Manifest ID: CTF0822005 EPA ID: CTP000023531

S128657181

N/A

**CT MANIFEST** 

Direction Distance

Elevation Site Database(s) EPA ID Number

# **OLD GREENWICH CLEANERS (Continued)**

S128657181

**EDR ID Number** 

Hazardous Waste Manifest:

 Year:
 2000

 Manifest:
 CTF0822003

 EPA ID:
 CTP000023531

Generator Mailing Address: 270 SOUND BEACH AVE OLD Generator City, State, Zip: GREENWICH, CT 06870

Discrepancies: Y

 Date Shipped:
 2000-04-26

 Date Received:
 2000-04-27

 Transporter 2 Date:
 Not reported

 TSDF EPA ID:
 CND000000002

 TSDF Name:
 STABLEY CANA

TSDF Name: STABLEX CANADA INC
TSDF Address: 760 INDUSTRIAL BLVD
TSDF City,State,Zip: BLAINVILLE, QC

TSDF Country: CAN

Transporter EPA ID: NJD054126164

Transporter Name: FREEHOLD CARTAGE INC

Transporter Address: Not reported Transporter City,State,Zip: CT Transporter Country: USA

Transporter 2 EPA ID: Not reported
Transporter 2 Name: Not reported
Transporter 2 Address: Not reported

Transporter 2 City,State,Zip: CT
Transporter 2 Country: USA

US DOT Description: ENVIRONMENTALLY HAZ. SUBSTANCES, SOLID

Number of Containers: 001
Container Type: CM
Quantity/Weight/Volume: 34177/P
Batch Number: 3551, 3551

EPA Waste Codes: F001 - THE FOLLOWING SPENT HALOGENATED SOLVENTS USED IN DEGREASING:

TETRACHLOROETHYLENE, TRICHLORETHYLENE, METHYLENE CHLORIDE,

1,1,1-TRICHLOROETHANE, CARBON TETRACHLORIDE AND CHLORINATED

FLUOROCARBONS; ALL SPENT SOLVENT MIXTURES/BLENDS USED IN DEGREASING CONTAINING, BEFORE USE, A TOTAL OF TEN PERCENT OR MORE (BY VOLUME) OF ONE OR MORE OF THE ABOVE HALOGENATED SOLVENTS OR THOSE SOLVENTS LISTED IN F002, F004, AND F005; AND STILL BOTTOMS FROM THE RECOVERY OF THESE

SPENT SOLVENTS AND SPENT SOLVENT MIXTURES.

Copies: 2, 7

Alternate Facility Name:

Alternate Facility Address:

Alternate Facility State:

Alternate Facility State:

Alternate Facility Date:

Not reported

Not reported

Not reported

 Year:
 2000

 Manifest:
 CTF0822004

 EPA ID:
 CTP000023531

Generator Mailing Address: 270 SOUND BEACH AVE OLD Generator City, State, Zip: GREENWICH, CT 06870

Discrepancies: Y

 Date Shipped:
 2000-04-25

 Date Received:
 2000-04-26

 Transporter 2 Date:
 Not reported

 TSDF EPA ID:
 CND000000002

TSDF Name: STABLEX CANADA INC TSDF Address: 760 INDUSTRIAL BLVD TSDF City,State,Zip: BLAINVILLE, QC

Direction Distance

Elevation Site Database(s) EPA ID Number

# **OLD GREENWICH CLEANERS (Continued)**

TSDF Country: CAN

Transporter EPA ID: NJD054126164

Transporter Name: FREEHOLD CARTAGE INC

Transporter Address: Not reported

Transporter City, State, Zip: CT
Transporter Country: USA

Transporter 2 EPA ID: Not reported Transporter 2 Name: Not reported Transporter 2 Address: Not reported

Transporter 2 City,State,Zip: CT
Transporter 2 Country: USA

US DOT Description: ENVIRONMENTALLY HAZ. SUBSTANCES, SOLID

2, 7

Number of Containers: 001
Container Type: CM
Quantity/Weight/Volume: 30892/P
Batch Number: 3551, 3551

EPA Waste Codes: F001 - THE FOLLOWING SPENT HALOGENATED SOLVENTS USED IN DEGREASING:

TETRACHLOROETHYLENE, TRICHLORETHYLENE, METHYLENE CHLORIDE,

1,1,1-TRICHLOROETHANE, CARBON TETRACHLORIDE AND CHLORINATED

FLUOROCARBONS; ALL SPENT SOLVENT MIXTURES/BLENDS USED IN DEGREASING CONTAINING, BEFORE USE, A TOTAL OF TEN PERCENT OR MORE (BY VOLUME) OF ONE OR MORE OF THE ABOVE HALOGENATED SOLVENTS OR THOSE SOLVENTS LISTED

**EDR ID Number** 

S128657181

IN F002, F004, AND F005; AND STILL BOTTOMS FROM THE RECOVERY OF THESE

SPENT SOLVENTS AND SPENT SOLVENT MIXTURES.

Copies:

Alternate Facility Name:

Alternate Facility Address:

Alternate Facility State:

Alternate Facility State:

Alternate Facility Date:

Not reported

Not reported

Year: 2000

Manifest: CTF0822010 EPA ID: CTP000023531

Generator Mailing Address: 270 SOUNDBEACH AVE OLD Generator City, State, Zip: GREENWICH, CT 06870

Discrepancies:

 Date Shipped:
 2000-04-25

 Date Received:
 2000-04-26

 Transporter 2 Date:
 Not reported

 TSDF EPA ID:
 CND000000002

TSDF Name: STABLEX CANADA INC
TSDF Address: 760 INDUSTRIAL BLVD
TSDF City,State,Zip: BLAINVILLE, QC

TSDF Country: CAN

Transporter EPA ID: NJD054126164

Transporter Name: FREEHOLD CARTAGE INC

Transporter Address: Not reported
Transporter City, State, Zip: CT
Transporter Country: USA
Transporter 2 EPA ID: Not reported
Transporter 2 Name: Not reported
Transporter 2 Address: Not reported
Transporter 2 City, State, Zip: CT

Transporter 2 Country: USA

US DOT Description: ENVIRONMENTALLY HAZ. SUBSTANCES, SOLID

Number of Containers: 001
Container Type: CM

Direction Distance

Elevation Site Database(s) EPA ID Number

# **OLD GREENWICH CLEANERS (Continued)**

S128657181

**EDR ID Number** 

Quantity/Weight/Volume: 44298/P Batch Number: 3551, 3551

EPA Waste Codes: F001 - THE FOLLOWING SPENT HALOGENATED SOLVENTS USED IN DEGREASING:

TETRACHLOROETHYLENE, TRICHLORETHYLENE, METHYLENE CHLORIDE, 1,1,1-TRICHLOROETHANE, CARBON TETRACHLORIDE AND CHLORINATED

FLUOROCARBONS; ALL SPENT SOLVENT MIXTURES/BLENDS USED IN DEGREASING CONTAINING, BEFORE USE, A TOTAL OF TEN PERCENT OR MORE (BY VOLUME) OF ONE OR MORE OF THE ABOVE HALOGENATED SOLVENTS OR THOSE SOLVENTS LISTED IN F002, F004, AND F005; AND STILL BOTTOMS FROM THE RECOVERY OF THESE

CDENT COLVENTS AND COENT COLVENT MIXTIDES

SPENT SOLVENTS AND SPENT SOLVENT MIXTURES.

Copies: 2, 7

Alternate Facility Name:

Alternate Facility Address:

Alternate Facility State:

Alternate Facility State:

Not reported

Not reported

Not reported

Not reported

Not reported

Year: 2000

 Manifest:
 CTF0822006

 EPA ID:
 CTP000023531

Generator Mailing Address: 270 SOUND BEACH AVE OLD Generator City, State, Zip: GREENWICH, CT 06870

Discrepancies: Y

 Date Shipped:
 2000-04-26

 Date Received:
 2000-04-26

 Transporter 2 Date:
 Not reported

 TSDF EPA ID:
 CND000000002

TSDF Name: STABLEX CANADA INC
TSDF Address: 760 INDUSTRIAL BLVD
TSDF City,State,Zip: BLAINVILLE, QC

TSDF Country: CAN

Transporter EPA ID: NJD054126164

Transporter Name: FREEHOLD CARTAGE INC

Transporter Address: Not reported

Transporter City, State, Zip: CT
Transporter Country: USA
Transporter 2 EPA ID: Not reported
Transporter 2 Name: Not reported
Transporter 2 Address: Not reported

Transporter 2 City, State, Zip: CT
Transporter 2 Country: USA

US DOT Description: ENVIRONMENTALLY HAZ. SUBSTANCES, SOLID

Number of Containers: 001
Container Type: CM
Quantity/Weight/Volume: 31972/P
Batch Number: 3551, 3551

EPA Waste Codes: F001 - THE FOLLOWING SPENT HALOGENATED SOLVENTS USED IN DEGREASING:

TETRACHLOROETHYLENE, TRICHLORETHYLENE, METHYLENE CHLORIDE, 1,1,1-TRICHLOROETHANE, CARBON TETRACHLORIDE AND CHLORINATED

FLUOROCARBONS; ALL SPENT SOLVENT MIXTURES/BLENDS USED IN DEGREASING CONTAINING, BEFORE USE, A TOTAL OF TEN PERCENT OR MORE (BY VOLUME) OF ONE OR MORE OF THE ABOVE HALOGENATED SOLVENTS OR THOSE SOLVENTS LISTED IN F002, F004, AND F005; AND STILL BOTTOMS FROM THE RECOVERY OF THESE

SPENT SOLVENTS AND SPENT SOLVENT MIXTURES.

Copies: 2

Alternate Facility Name:

Alternate Facility Address:

Alternate Facility State:

Not reported

Not reported

Not reported

Direction Distance

Elevation Site **EPA ID Number** Database(s)

**OLD GREENWICH CLEANERS (Continued)** 

S128657181

**EDR ID Number** 

Alternate Facility Date: Not reported

2000 Year: CTF0822005 Manifest: EPA ID: CTP000023531

Generator Mailing Address: 270 SOUND BEACH AVE OLD Generator City, State, Zip: GREENWICH, CT 06870

Discrepancies:

Date Shipped: 2000-04-26 Date Received: 2000-04-26 Transporter 2 Date: Not reported TSDF EPA ID: CND000000002 TSDF Name: STABLEX CANADA INC TSDF Address: 760 INDUSTRIAL BLVD TSDF City,State,Zip: BLAINVILLE, QC

TSDF Country: CAN

Transporter EPA ID: NJD054126164

Transporter Name: FREEHOLD CARTAGE INC

Transporter Address: Not reported Transporter City, State, Zip: CT Transporter Country: USA

Transporter 2 EPA ID: Not reported Transporter 2 Name: Not reported Transporter 2 Address: Not reported Transporter 2 City, State, Zip: CT Transporter 2 Country: USA

US DOT Description: **ENVIRONMENTALLY HAZ. SUBSTANCES, SOLID** 

Number of Containers: 001 Container Type: CM Quantity/Weight/Volume: 27959/P Batch Number: 3551, 3551

**EPA Waste Codes:** F001 - THE FOLLOWING SPENT HALOGENATED SOLVENTS USED IN DEGREASING:

> TETRACHLOROETHYLENE, TRICHLORETHYLENE, METHYLENE CHLORIDE, 1,1,1-TRICHLOROETHANE, CARBON TETRACHLORIDE AND CHLORINATED

FLUOROCARBONS; ALL SPENT SOLVENT MIXTURES/BLENDS USED IN DEGREASING CONTAINING, BEFORE USE, A TOTAL OF TEN PERCENT OR MORE (BY VOLUME) OF ONE OR MORE OF THE ABOVE HALOGENATED SOLVENTS OR THOSE SOLVENTS LISTED

IN F002, F004, AND F005; AND STILL BOTTOMS FROM THE RECOVERY OF THESE SPENT SOLVENTS AND SPENT SOLVENT MIXTURES.

Copies: 2, 7

Alternate Facility Name: Not reported Alternate Facility Address: Not reported Alternate Facility State: Not reported Alternate Facility Date: Not reported

CT MANIFEST **B22 FEINSOD HARDWARE** S109752075 N/A

**ENE 268 SOUND BEACH AVE** < 1/8

**OLD GREENWICH, CT 06870** 0.021 mi.

110 ft. Site 4 of 19 in cluster B

Relative: CT MANIFEST: Higher FEINSOD HARDWARE Name: Address: 268 SOUND BEACH AVE Actual: 15 ft. City, State, Zip: OLD GREENWICH, CT 06870

> Phone: Not reported Country: Not reported Manifest ID: CTF1006955

Direction Distance

**EDR ID Number** Elevation Site Database(s) **EPA ID Number** 

**FEINSOD HARDWARE (Continued)** 

S109752075

EPA ID: CTP000025773

Hazardous Waste Manifest:

Year: 2001

Manifest: CTF1006955 CTP000025773 EPA ID:

Generator Mailing Address: 268 SOUND BEACH AVE Generator City, State, Zip: OLD GREENWICH, CT 06870

Discrepancies:

Date Shipped: 2001-06-22 Date Received: 2001-06-22 Transporter 2 Date: Not reported TSDF EPA ID: CT5000001495

TSDF Name: NORTHEAST LAMP RECYCLING INC

TSDF Address: 250 MAIN ST

TSDF City,State,Zip: EAST WINDSOR, CT 06088

TSDF Country: USA

Transporter EPA ID: CT5000001495

Transporter Name: NORTHEAST LAMP RECYCLING INC

Transporter Address: Not reported

Transporter City, State, Zip: CT Transporter Country: USA Transporter 2 EPA ID: Not reported Transporter 2 Name: Not reported Transporter 2 Address: Not reported

Transporter 2 City, State, Zip: CT Transporter 2 Country: USA

US DOT Description: **ENVIRONMENTALLY HAZ. SUBSTANCES, SOLID** 

Number of Containers: 003 DF Container Type: Quantity/Weight/Volume: 300/P Batch Number: 4464, 4464 **EPA Waste Codes:** D009 - MERCURY

Copies: 1, 2

Alternate Facility Name: Not reported Alternate Facility Address: Not reported Alternate Facility State: Not reported Alternate Facility Date: Not reported

C23 **JOHN TSI** CT MANIFEST S109748907 N/A

SW 25 EDGEWATER DR OLD GREENWICH, CT 06870 < 1/8

CT MANIFEST:

0.025 mi.

Relative:

Site 1 of 2 in cluster C 132 ft.

Lower Name: JOHN TSI

Address: 25 EDGEWATER DR OLD Actual: GREENWICH, CT 06870 City, State, Zip: 6 ft.

> Phone: Not reported Country: Not reported Manifest ID: MAK044274 EPA ID: CTP000021232

Hazardous Waste Manifest:

1998 Year: Manifest: MAK044274

Direction Distance

**EDR ID Number** Elevation Site **EPA ID Number** Database(s)

**JOHN TSI (Continued)** S109748907

EPA ID: CTP000021232

25 EDGEWATER DR OLD Generator Mailing Address: Generator City, State, Zip: GREENWICH, CT 06870

Discrepancies:

Date Shipped: 1998-05-22 Date Received: 1998-05-29 Transporter 2 Date: 1998-05-26 TSDF EPA ID: MAD019371079

TSDF Name: GENERAL CHEMICAL CORP

TSDF Address: 133 LELAND ST

TSDF City,State,Zip: FRAMINGHAM, MA 01701

TSDF Country: USA

CTD983896341 Transporter EPA ID:

Transporter Name: LOGANO TRANSPORTATION CO INC

Transporter Address: Not reported Transporter City, State, Zip: CT Transporter Country: USA

Transporter 2 EPA ID: MAD019371079

Transporter 2 Name: GENERAL CHEMICAL CORPORATION,

Transporter 2 Address: Not reported Transporter 2 City, State, Zip: CT Transporter 2 Country: USA

US DOT Description: **ENVIRONMENTALLY HAZ. SUBSTANCES. SOLID** 

Number of Containers: 001 CF Container Type: Quantity/Weight/Volume: 300/P Batch Number: 1845

**EPA Waste Codes:** D008 - LEAD

Copies:

Alternate Facility Name: Not reported Alternate Facility Address: Not reported Alternate Facility State: Not reported Alternate Facility Date: Not reported

**OLD GREENWICH CLEANERS** RCRA-SQG 1000116224 **ENE** 280 SOUND BEACH AVE CT SDADB CTD980916712

**OLD GREENWICH, CT 06870** < 1/8 **FINDS** 0.026 mi. **ECHO** 137 ft. Site 5 of 19 in cluster B **CT CPCS NY MANIFEST** 

Relative: Higher

**B24** 

RCRA Listings: Actual: Date Form Received by Agency: 19840910

15 ft. **OLD GREENWICH CLEANERS** Handler Name:

Handler Address:

280 SOUND BEACH AVE Handler City, State, Zip: OLD GREENWICH, CT 06870

CTD980916712 EPA ID: Contact Name: **RONALD RAINONE** Contact Address: 280 SOUND BEACH AVE Contact City, State, Zip: OLD GREENWICH, CT 06870

Contact Telephone: 203-637-0038 Contact Fax: Not reported Contact Email: Not reported Contact Title: Not reported EPA Region: 01 Land Type: Private

Federal Waste Generator Description: **Small Quantity Generator** 

**RI MANIFEST** 

MAP FINDINGS Map ID Direction

Distance Elevation

Site Database(s) **EPA ID Number** 

**OLD GREENWICH CLEANERS (Continued)** 

1000116224

**EDR ID Number** 

Non-Notifier: Not reported Biennial Report Cycle: Not reported Not reported Accessibility: Active Site Indicator: Handler Activities State District Owner: Not reported State District: Not reported

Mailing Address: SOUND BEACH AVE Mailing City, State, Zip: OLD GREENWICH, CT 06870

Owner Name: **RONALD RAINONE** 

Owner Type: Private Operator Name: Not reported

Operator Type: Not reported

Short-Term Generator Activity: No Importer Activity: No Mixed Waste Generator: No Transporter Activity: No Transfer Facility Activity: Nο Recycler Activity with Storage: No Small Quantity On-Site Burner Exemption: No Smelting Melting and Refining Furnace Exemption: No **Underground Injection Control:** No Off-Site Waste Receipt: No Universal Waste Indicator: No Universal Waste Destination Facility: No Federal Universal Waste: No

Active Site Fed-Reg Treatment Storage and Disposal Facility: Not reported Active Site Converter Treatment storage and Disposal Facility: Not reported Active Site State-Reg Treatment Storage and Disposal Facility: Not reported

Active Site State-Reg Handler:

Federal Facility Indicator: Not reported

Hazardous Secondary Material Indicator: NN

Sub-Part K Indicator: Not reported

Commercial TSD Indicator: No

Treatment Storage and Disposal Type: Not reported 2018 GPRA Permit Baseline: Not on the Baseline 2018 GPRA Renewals Baseline: Not on the Baseline Permit Renewals Workload Universe: Not reported Permit Workload Universe: Not reported Permit Progress Universe: Not reported Post-Closure Workload Universe: Not reported Closure Workload Universe: Not reported

202 GPRA Corrective Action Baseline: No Corrective Action Workload Universe: No Subject to Corrective Action Universe: No Non-TSDFs Where RCRA CA has Been Imposed Universe: No TSDFs Potentially Subject to CA Under 3004 (u)/(v) Universe: No TSDFs Only Subject to CA under Discretionary Auth Universe:

Corrective Action Priority Ranking: No NCAPS ranking

Environmental Control Indicator: No Institutional Control Indicator: Nο Human Exposure Controls Indicator: N/A Groundwater Controls Indicator: N/A

Operating TSDF Universe: Not reported Full Enforcement Universe: Not reported

Significant Non-Complier Universe: No Unaddressed Significant Non-Complier Universe: No Addressed Significant Non-Complier Universe: No

Distance
Elevation Site Database(s)

**OLD GREENWICH CLEANERS (Continued)** 

1000116224

**EDR ID Number** 

**EPA ID Number** 

Significant Non-Complier With a Compliance Schedule Universe: No

Financial Assurance Required: Not reported

Handler Date of Last Change:

Recognized Trader-Importer:

No
Recognized Trader-Exporter:

No
Importer of Spent Lead Acid Batteries:

No
Exporter of Spent Lead Acid Batteries:

No

Recycler Activity Without Storage:

Manifest Broker:

Not reported

Not reported

Sub-Part P Indicator: No

Hazardous Waste Summary:

Waste Code: F001

Waste Description: THE FOLLOWING SPENT HALOGENATED SOLVENTS USED IN DEGREASING:

TETRACHLOROETHYLENE, TRICHLORETHYLENE, METHYLENE CHLORIDE, 1,1,1-TRICHLOROETHANE, CARBON TETRACHLORIDE AND CHLORINATED

FLUOROCARBONS; ALL SPENT SOLVENT MIXTURES/BLENDS USED IN DEGREASING CONTAINING, BEFORE USE, A TOTAL OF TEN PERCENT OR MORE (BY VOLUME) OF ONE OR MORE OF THE ABOVE HALOGENATED SOLVENTS OR THOSE SOLVENTS LISTED

IN F002, F004, AND F005; AND STILL BOTTOMS FROM THE RECOVERY OF THESE

SPENT SOLVENTS AND SPENT SOLVENT MIXTURES.

Handler - Owner Operator:

Owner/Operator Indicator: Owner

Owner/Operator Name: RONALD RAINONE

Legal Status: Private

Date Became Current: Not reported

Date Ended Current: Not reported

Owner/Operator Address: 56 BROOK RUN LA

Owner/Operator City,State,Zip: STAMFORD, CT 06905

Owner/Operator Telephone: 203-322-0657
Owner/Operator Telephone Ext: Not reported
Owner/Operator Fax: Not reported
Owner/Operator Email: Not reported

Historic Generators:

Receive Date: 19840910

Handler Name: OLD GREENWICH CLEANERS

Federal Waste Generator Description: Small Quantity Generator

State District Owner: Not reported

Large Quantity Handler of Universal Waste:

Recognized Trader Importer:

No
Recognized Trader Exporter:

No
Spent Lead Acid Battery Importer:

No
Spent Lead Acid Battery Exporter:

No
Current Record:

Yes

Non Storage Recycler Activity:

Not reported Electronic Manifest Broker:

Not reported

List of NAICS Codes and Descriptions:

NAICS Codes: No NAICS Codes Found

Facility Has Received Notices of Violations:

Violations: No Violations Found

Distance Elevation

Site Database(s) EPA ID Number

# **OLD GREENWICH CLEANERS (Continued)**

1000116224

**EDR ID Number** 

**Evaluation Action Summary:** 

Evaluations: No Evaluations Found

Site Discovery and Assessment:

3302 Facility ID: Rem Master ID: 2249 PTP Id: Not reported WPC Number: Not reported Postal District: Not reported Not reported Latitude: Longitude: Not reported Lat/Long Determined By: Not reported Ground Water Quality Classification: Not reported Surface Water Quality Classification: Not reported CHLR VOC Waste Type: SPILL/DUMP Disposal: Sample Data Available: False PEACH, E. Updated By: Update Program: PTP Updated: 3/29/1999 Date Created: Not reported Duplicate: False

SDA Federal:

EPA CERCLIS Id: Not reported Number EPA RCRIS Id: Not reported Site on EPA's CERCLIS: Not reported Site Archived from CERCLIS: Not reported Not reported Archive Date: EPA's Removal at Site: Not reported Deferred to another EPA Program: Not reported EPA Env Priority Initiative Site: Not reported Federal Facility: Not reported Site on EPA's National Priority List: Not reported Part of an NPL site: Not reported **RCRA Generator Status:** Not reported **RCRA Permit Status:** Not reported

SDA Referral:

Referral Id: 3101
Source of referral: PTP
Date Received: 12/18/1998
Staff Assigned: DANYLUK, M.
Remediation Program: D&A

Date dt\_assigned: 2/2/1999
Remediation Complete Approved DEP/Verified by LEP: 2/2/1999
Outcome: PTP

SDA Remedial:

Remedial Id: 584
PTP Id: 3046
Remediation Program: III

Remediation Program Entered:

Staff Assigned:

Remediation Program:

PEACH, E.

PETP

Date dt\_assign:

Not reported

Project Phase: D

Distance EDR ID Number
Elevation Site EDR ID Number
Database(s) EPA ID Number

**OLD GREENWICH CLEANERS (Continued)** 

1000116224

Order issued: False Not reported Order Number: Date order issued: Not reported Remedial Investigation Start: Not reported Remedial Investigation Completed: Not reported Remedial Design Start: Not reported Not reported Remedial Design complet: Remedial Action Start: Not reported Remedial Action Completed: Not reported Date Oper/ maintenance Started: Not reported False GW monitoring: Remediation complete Approved DEP/Verified by LEP: Not reported

SDA Orders:

Order Id: Not reported Order Number: Not reported Date order issued: Not reported Staff Assigned: Not reported Type of Order: Not reported Order Respondent: Not reported Admin Appeal Date: Not reported Date of Admin Appeal Ruling: Not reported Date of Admin Appeal Ruling: Not reported Date of Final Order: Not reported Date of Court Appeal: Not reported Date of Court Ruling: Not reported Date of Court Ruling: Not reported Date Order Modified: Not reported Date Referred to AG: Not reported Judgement: Not reported Date of AGR judgement: Not reported Penalty assessed: Not reported Order Complete: Not reported In compliance: Not reported Comments: Not reported

SDADB:

SDA Waste:

Waste Id:

Waste Type: CHLR VOC

Description: Chlorinated Volatile Organic Compounds

FINDS:

Registry ID: 110002479309

Click Here for FRS Facility Detail Report:

Environmental Interest/Information System:

RCRAInfo is a national information system that supports the Resource Conservation and Recovery Act (RCRA) program through the tracking of events and activities related to facilities that generate, transport, and treat, store, or dispose of hazardous waste. RCRAInfo allows RCRA program staff to track the notification, permit, compliance, and corrective action activities required under RCRA.

<u>Click this hyperlink</u> while viewing on your computer to access additional FINDS: detail in the EDR Site Report.

Direction Distance

**EDR ID Number** Elevation Site Database(s) **EPA ID Number** 

# **OLD GREENWICH CLEANERS (Continued)**

1000116224

ECHO:

1000116224 Envid: 110002479309 Registry ID:

DFR URL: http://echo.epa.gov/detailed-facility-report?fid=110002479309

OLD GREENWICH CLEANERS Name: 280 SOUND BEACH AVE Address: OLD GREENWICH, CT 06870 City, State, Zip:

CPCS:

OLD GREENWICH TAILORS & CLEANERS, INC. Name:

Address: 280 SOUND BEACH AVENUE City,State,Zip: GREENWICH, CT 06830

Site Type: **Projects** Lust Status code: Not reported Lust Status: Not reported

PTP Form:

Program: **Property Transfer Program** 

Comments: **Projects** 

Site Type Definition: Property Transfer Form III

NY MANIFEST:

Name: **OLD GREENWICH CLEANERS** 280 SOUND BEACH AVE Address: OLD GREENWICH, CT 06870 City,State,Zip:

Country: USA

EPA ID: CTD980916712 Facility Status: Not reported

280 SOUND BEACH AVENUE Location Address 1:

ВP Code:

Location Address 2: Not reported Total Tanks: Not reported OLD GREENWICH Location City:

Location State: CT Location Zip: 06870 Location Zip 4: Not reported

NY MANIFEST:

CTD980916712 EPAID:

Mailing Name: **OLD GREENWICH CLEANERS** Mailing Contact: **OLD GREENWICH CLEANERS** Mailing Address 1: 280 SOUND BEACH AVENUE

Mailing Address 2: Not reported Mailing City: OLD GREENWICH

Mailing State: CT Mailing Zip: 06870 Mailing Zip 4: Not reported Mailing Country: USA

2036370038 Mailing Phone:

RI MANIFEST:

**OLD GREENWICH CLEANERS** Name: Address: 280 SOUND BEACH AVE OLD GREENWICH, CT 06870 City,State,Zip:

EPA Id: CTD980916712 GEN Cert Date: 8/19/2011

Direction Distance

**EDR ID Number** Elevation Site Database(s) **EPA ID Number** 

# **OLD GREENWICH CLEANERS (Continued)**

1000116224

Manifest Document Number: 004263065FLE

TOXIC LIQUIDS ORGANIC NOS Waste Description:

TSDF Id: RID084802842 TSDF Name: SAFETY KLEEN

Qty: 120 WT/Vol Units: TSDF Date: 8/26/2011 NJD071629976 Transporter 2 Id:

Item Number:

Transporter 2 Name: 8/26/2011 Transporter Name 2: SAFETY KLEEN Transporter EPAID: TXR000050930 Transporter Receipt Date: 8/19/2011

Number Of Containers: Container Type: DF D007 Waste Code1: Waste Code2: D029 D039 Waste Code3: Waste Code4: Not reported Not reported Waste Code5: Waste Code6: Not reported Fee Exempt Code: Not reported Comment: Not reported

Transporter Name 2: SJ TRANSPORTATION CO INC

Company Permit Number: Not reported Year: Not reported Quarter: Not reported Transporter Contact Name: Not reported Transporter Contact Email: Not reported Filing Date: Not reported Total Fee: Not reported Billing Name: Not reported Paid Date: Not reported Paid Time: Not reported Facility Receipt Date: Not reported Not reported Manifest Created Date: Not reported Manifest Updated Date: Not reported

# RI MANIFEST:

Transporter Receipt Date: 8/19/2011 Number Of Containers: Container Type: DF Waste Code1: D007 Waste Code2: D029 Waste Code3: D039 Waste Code4: Not reported Waste Code5: Not reported Not reported Waste Code6: Not reported Comment: Fee Exempt Code: Not reported TSDF Name: SAFETY KLEEN TSDF Id: RID084802842

Transporter Name 2: SJ TRANSPORTATION CO INC

Company Permit Number: Not reported Not reported Year: EPA ID: CTD980916712 Manifest Docket Number: 004263065FLE

Direction Distance

**EDR ID Number** Elevation Site Database(s) **EPA ID Number** 

Not reported

#### **OLD GREENWICH CLEANERS (Continued)**

Manifest Updated Date:

1000116224

Quarter: Not reported

TOXIC LIQUIDS ORGANIC NOS Waste Description:

Transporter Contact Name: Not reported Quantity: 120

Transporter Contact Email: Not reported

WT/Vol Units:

Filing Date: Not reported Total Fee: Not reported Item Number:

Transporter Name: SAFETY KLEEN Billing Name: Not reported TXR000050930 Transporter EPA ID: Date Paid: Not reported Time Paid: Not reported 8/19/2011 **GEN Cert Date:** Facility Receipt Date: Not reported Not reported Fee: 8/26/2011 Transporter 2 Receipt Date: Manifest Created Date: Not reported TSDF Receipt Date: 8/26/2011 NJD071629976 Transporter 2 ID:

Transporter Receipt Date: 8/19/2011 Number Of Containers: Container Type: DF D007 Waste Code1: Waste Code2: D029 D039 Waste Code3: Waste Code4: Not reported Waste Code5: Not reported Waste Code6: Not reported Comment: Not reported Fee Exempt Code: Not reported TSDF Name: SAFETY KLEEN TSDF Id: RID084802842

Transporter Name 2: SJ TRANSPORTATION CO INC

Company Permit Number: Not reported Year: Not reported CTD980916712 EPA ID: Manifest Docket Number: 004263065FLE Quarter: Not reported

TOXIC LIQUIDS ORGANIC NOS Waste Description:

Transporter Contact Name: Not reported Quantity: 120

Transporter Contact Email: Not reported

WT/Vol Units:

Filing Date: Not reported Total Fee: Not reported

Item Number:

SAFETY KLEEN Transporter Name: Billing Name: Not reported TXR000050930 Transporter EPA ID: Date Paid: Not reported Time Paid: Not reported GEN Cert Date: 8/19/2011 Facility Receipt Date: Not reported

Direction Distance

**EDR ID Number** Elevation Site Database(s) **EPA ID Number** 

#### **OLD GREENWICH CLEANERS (Continued)**

1000116224

Fee: Not reported 8/26/2011 Transporter 2 Receipt Date: Manifest Created Date: Not reported TSDF Receipt Date: 8/26/2011 Transporter 2 ID: NJD071629976 Manifest Updated Date: Not reported

CT MANIFEST S109754758 **B25** ALBONIZIO FRANK EST OF MARIETTA STONE 280 SOUND BEACH AVE **ENE** N/A

**OLD GREENWICH, CT 06870** < 1/8

0.026 mi.

137 ft. Site 6 of 19 in cluster B

Relative: CT MANIFEST: Higher ALBONIZIO FRANK EST OF MARIETTA STONE Name:

Address: 280 SOUND BEACH AVE Actual: City, State, Zip: OLD GREENWICH, CT 06870-15 ft.

Not reported Phone: Not reported Country: nyq5019408 Manifest ID: EPA ID: CTP000029246

Hazardous Waste Manifest:

Year: 2006 Manifest: nyq5019408 CTP000029246 EPA ID: 3 IVYWOOD PL Generator Mailing Address: Generator City, State, Zip: TRUMBULL, CT 06611-

Discrepancies: Not reported Date Shipped: 2006-05-30 Date Received: 2006-06-21 Transporter 2 Date: Not reported TSDF EPA ID: NYD049836679

TSDF Name: CWM CHEMICAL SERVICES LLC

TSDF Address: **BALMER RD** 

TSDF City,State,Zip: MODEL CITY, NY 14107

TSDF Country: USA

Transporter EPA ID: NJD054126164

Transporter Name: FREEHOLD CARTAGE INC

Transporter Address: PO BOX 5010

Transporter City, State, Zip: FREEHOLD, NJ 07728

Transporter Country: USA Transporter 2 EPA ID: Not reported Transporter 2 Name: Not reported Transporter 2 Address: Not reported

Transporter 2 City, State, Zip: CT Transporter 2 Country: USA

**US DOT Description:** HAZARDOUS WASTE, SOLID, N.O.S.

Number of Containers: DM Container Type: Quantity/Weight/Volume: 2400/P Batch Number: 294, 313

**EPA Waste Codes:** F002 - THE FOLLOWING SPENT HALOGENATED SOLVENTS: TETRACHLOROETHYLENE.

METHYLENE CHLORIDE, TRICHLOROETHYLENE, 1,1,1-TRICHLOROETHANE,

CHLOROBENZENE, 1,1,2-TRICHLORO-1,2,2-TRIFLUOROETHANE,

ORTHO-DICHLOROBENZENE, TRICHLOROFLUOROMETHANE, AND 1,1,2,

Direction Distance

Elevation Site Database(s) **EPA ID Number** 

# ALBONIZIO FRANK EST OF MARIETTA STONE (Continued)

S109754758

**EDR ID Number** 

TRICHLOROETHANE; ALL SPENT SOLVENT MIXTURES/BLENDS CONTAINING, BEFORE USE, A TOTAL OF TEN PERCENT OR MORE (BY VOLUME) OF ONE OR MORE OF THE ABOVE HALOGENATED SOLVENTS OR THOSE SOLVENTS LISTED IN F001, F004, AND F005: AND STILL BOTTOMS FROM THE RECOVERY OF THESE SPENT SOLVENTS AND SPENT SOLVENT MIXTURES.

Copies: 2, 7

Alternate Facility Name: Not reported Alternate Facility Address: Not reported Alternate Facility State: Not reported Alternate Facility Date: Not reported

**B26 OLD GREEENWICH CLEANERS** NY MANIFEST \$108059732 280 SOUND BEACH AVE **ENE** N/A < 1/8 **OLD GREENWICH, CT 06807** 

0.026 mi.

Site 7 of 19 in cluster B 137 ft.

Relative: NY MANIFEST: Higher Name:

**OLD GREEENWICH CLEANERS** Address: 280 SOUND BEACH AVE Actual: City, State, Zip: OLD GREENWICH, CT 06807 15 ft.

Country: USA

CTP000029246 EPA ID: Facility Status: Not reported

Location Address 1: 280 SOUND BEACH AVE

Code:

Location Address 2: Not reported Total Tanks: Not reported OLD GREENWICH Location City:

Location State: CT Location Zip: 06807 Location Zip 4: Not reported

NY MANIFEST:

EPAID: CTP000029246

Mailing Name: **OLD GREEENWICH CLEANERS** 

Mailing Contact: N/S

Mailing Address 1: 3 IVYWOOD PL Mailing Address 2: Not reported TRUMBULL Mailing City: Mailing State: CT Mailing Zip: 06611 Mailing Zip 4: Not reported Mailing Country: USA

Mailing Phone: 2033325701

NY MANIFEST:

Document ID: Not reported Manifest Status: Not reported Not reported seq: Year: 2018

Trans1 State ID: NJD054126164 Trans2 State ID: Not reported Generator Ship Date: 05/30/2006 Trans1 Recv Date: 05/30/2006 Trans2 Recv Date: Not reported TSD Site Recv Date: 06/21/2006 Part A Recv Date: Not reported

Direction Distance

**EDR ID Number** Elevation Site Database(s) **EPA ID Number** 

# **OLD GREEENWICH CLEANERS (Continued)**

S108059732

Part B Recv Date: Not reported CTP000029246 Generator EPA ID: Trans1 EPA ID: Not reported Trans2 EPA ID: Not reported TSDF ID 1: NYD049836679 TSDF ID 2: Not reported NYG5019408 Manifest Tracking Number:

Import Indicator: Ν **Export Indicator:** Ν Discr Quantity Indicator: Ν Discr Type Indicator: Ν Discr Residue Indicator: Ν Discr Partial Reject Indicator: Ν Discr Full Reject Indicator: Ν

Manifest Ref Number: Not reported Alt Facility RCRA ID: Not reported Alt Facility Sign Date: Not reported MGMT Method Type Code: Not reported Waste Code: Not reported Quantity: 2400 P - Pounds Units:

Number of Containers:

Container Type: DM - Metal drums, barrels

Handling Method: L Landfill. Specific Gravity: Waste Code: F002 Waste Code 1\_2: Not reported Waste Code 1 3: Not reported Waste Code 1\_4: Not reported Not reported Waste Code 1\_5: Not reported Waste Code 1\_6:

**B27** MARIETTA R STONE ADMIN OF ESTATE

**ENE** 280 SOUND BEACH AVE OLD < 1/8 GREENWICH, CT 06870

0.026 mi.

137 ft. Site 8 of 19 in cluster B

CT MANIFEST: Relative: Higher Name:

MARIETTA R STONE ADMIN OF ESTATE 280 SOUND BEACH AVE OLD Address: Actual:

City,State,Zip: GREENWICH, CT 06870 15 ft.

Phone: Not reported Country: Not reported Manifest ID: CTF0806264 CTP000026960 EPA ID:

Hazardous Waste Manifest:

Year: 2002 Manifest: CTF0806264 EPA ID: CTP000026960 S109730185

N/A

CT MANIFEST

Direction Distance

Elevation Site Database(s) EPA ID Number

#### MARIETTA R STONE ADMIN OF ESTATE (Continued)

S109730185

**EDR ID Number** 

Generator Mailing Address: 280 SOUND BEACH AVE OLD Generator City, State, Zip: GREENWICH, CT 06870

Discrepancies: N

 Date Shipped:
 2002-12-06

 Date Received:
 2002-12-09

 Transporter 2 Date:
 Not reported

 TSDF EPA ID:
 OHD066060609

 TSDF Name:
 CHEMTRON CORP

 TSDF Address:
 35850 SCHNEIDER CT

 TSDF City,State,Zip:
 AVON, OH 44011

TSDF Country: USA

Transporter EPA ID: NJD054126164

Transporter Name: FREEHOLD CARTAGE INC

Transporter Address: Not reported

Transporter City,State,Zip:
CT
Transporter Country:
USA
Transporter 2 EPA ID:
Not reported
Transporter 2 Name:
Not reported
Transporter 2 Address:
Not reported
Transporter 2 City,State,Zip:
CT

Transporter 2 City, State, Zip: CT
Transporter 2 Country: USA

US DOT Description: env. Hazardous substance liquid nos

Number of Containers: 001
Container Type: DM
Quantity/Weight/Volume: 55/G
Batch Number: 5239, 5239

EPA Waste Codes: F002 - THE FOLLOWING SPENT HALOGENATED SOLVENTS: TETRACHLOROETHYLENE,

METHYLENE CHLORIDE, TRICHLOROETHYLENE, 1,1,1-TRICHLOROETHANE,

CHLOROBENZENE, 1,1,2-TRICHLORO-1,2,2-TRIFLUOROETHANE,

ORTHO-DICHLOROBENZENE, TRICHLOROFLUOROMETHANE, AND 1,1,2,

TRICHLOROETHANE; ALL SPENT SOLVENT MIXTURES/BLENDS CONTAINING, BEFORE USE, A TOTAL OF TEN PERCENT OR MORE (BY VOLUME) OF ONE OR MORE OF THE ABOVE HALOGENATED SOLVENTS OR THOSE SOLVENTS LISTED IN F001, F004, AND F005; AND STILL BOTTOMS FROM THE RECOVERY OF THESE SPENT SOLVENTS AND

SPENT SOLVENT MIXTURES.

Copies: 2, 7

Alternate Facility Name:

Alternate Facility Address:

Alternate Facility State:

Alternate Facility State:

Alternate Facility Date:

Not reported

Not reported

Year: 2002

 Manifest:
 CTF0806264

 EPA ID:
 CTP000026960

Generator Mailing Address: 280 SOUND BEACH AVE OLD Generator City, State, Zip: GREENWICH, CT 06870

Discrepancies: N

 Date Shipped:
 2002-12-06

 Date Received:
 2002-12-09

 Transporter 2 Date:
 Not reported

 TSDF EPA ID:
 OHD066060609

 TSDF Name:
 CHEMTRON CORP

 TSDF Address:
 35850 SCHNEIDER CT

 TSDF City,State,Zip:
 AVON, OH 44011

TSDF Country: USA

Transporter EPA ID: NJD054126164

Transporter Name: FREEHOLD CARTAGE INC

Direction Distance

Elevation Site Database(s) **EPA ID Number** 

# MARIETTA R STONE ADMIN OF ESTATE (Continued)

S109730185

**EDR ID Number** 

Transporter Address: Not reported Transporter City, State, Zip: CT Transporter Country: USA Transporter 2 EPA ID: Not reported Transporter 2 Name: Not reported Transporter 2 Address: Not reported

Transporter 2 City, State, Zip: CT Transporter 2 Country: USA

**US DOT Description:** ENVIRONMENTALLY HAZ. SUBSTANCES, SOLID

Number of Containers: Container Type: DM Quantity/Weight/Volume: 1800/P Batch Number: 5239, 5239

**EPA Waste Codes:** F002 - THE FOLLOWING SPENT HALOGENATED SOLVENTS: TETRACHLOROETHYLENE,

METHYLENE CHLORIDE, TRICHLOROETHYLENE, 1,1,1-TRICHLOROETHANE,

CHLOROBENZENE, 1,1,2-TRICHLORO-1,2,2-TRIFLUOROETHANE

ORTHO-DICHLOROBENZENE, TRICHLOROFLUOROMETHANE, AND 1,1,2,

TRICHLOROETHANE: ALL SPENT SOLVENT MIXTURES/BLENDS CONTAINING, BEFORE USE, A TOTAL OF TEN PERCENT OR MORE (BY VOLUME) OF ONE OR MORE OF THE ABOVE HALOGENATED SOLVENTS OR THOSE SOLVENTS LISTED IN F001, F004, AND F005; AND STILL BOTTOMS FROM THE RECOVERY OF THESE SPENT SOLVENTS AND

SPENT SOLVENT MIXTURES.

Copies: 2.7

Alternate Facility Name: Not reported Alternate Facility Address: Not reported Alternate Facility State: Not reported Alternate Facility Date: Not reported

**B28 OLD GREENWICH TAILORS & CLEANERS** CT UST U002174147 **ENE** 280 SOUND BEACH AVE N/A

< 1/8 **OLD GREENWICH, CT 06870** 

0.026 mi.

Site 9 of 19 in cluster B 137 ft.

UST: Relative:

Higher **OLD GREENWICH TAILORS & CLEANERS** Name:

Address: 280 SOUND BEACH AVE Actual: Not reported

Address 2: 15 ft.

**OLD GREENWICH 06870** City,State,Zip:

57-4995 Facility ID:

Substance: Heating Oil(on-site consumption)

Last Use Date: Not reported Tank ID: A-1

Closure Status: Not reported

Compartment ID:

Tank Status: Currently In Use Secondary Material: Not reported

Asphalt Coated or Bare Steel Tank Material:

Capacity: 500 Install Date: 10/01/1958 Overfill Installed: Not reported Other (Specify) Pipe Material: Pipe Mode Description: Not reported Spill Installed: Not reported Latitude: 41.029297 -73.566817 Longitude: Tank Latitude: 41.03012 Tank Longitude: -73.56678

Direction Distance

**EDR ID Number** Elevation Site Database(s) **EPA ID Number** 

**OLD GREENWICH TAILORS & CLEANERS** 

#### **OLD GREENWICH TAILORS & CLEANERS (Continued)**

U002174147

Contact:

Facility ID: 57-4995

Owner Name: NICHOLAS ALBONIZIO Owner Address: 280 SOUND BEACH AVE

Owner Address 2: Not reported Owner Phone: Not reported Owner Phone Ext: Not reported

Owner City/State/Zip: OLD GREENWICH, CT 068701626

Affiliation Type: Registrant Contact Name: Not reported Contact Title: Not reported Contact Email: Not reported

Facility ID: 57-4995

Owner Name: NICHOLAS ALBONIZIO Owner Address: 280 SOUND BEACH AVE

Owner Address 2: Not reported Owner Phone: Not reported Owner Phone Ext: Not reported

OLD GREENWICH, CT 068701626 Owner City/State/Zip:

Affiliation Type: Owner Contact Name: Not reported Contact Title: Not reported Contact Email: Not reported

**B29 OLD GREENWICH TAILORS & CLEANERS** 

**ENE** 280 SOUND BEACH AVE **OLD GREENWICH, CT 06870** < 1/8

0.026 mi.

137 ft. Site 10 of 19 in cluster B

Relative: CT MANIFEST: Higher Name:

Address: 280 SOUND BEACH AVE Actual: City, State, Zip: OLD GREENWICH, CT 06870 15 ft.

> Phone: Not reported Country: Not reported Manifest ID: CTF0529541 EPA ID: CTD980916712

Hazardous Waste Manifest:

Year: 2018

006208194SKS Manifest: EPA ID: CTD980916712 Generator Mailing Address: Not reported Generator City, State, Zip: Not reported Not reported Discrepancies: Date Shipped: 2018-02-25 Date Received: Not reported Transporter 2 Date: Not reported TSDF EPA ID: Not reported TSDF Name: Not reported TSDF Address: Not reported TSDF City,State,Zip: Not reported TSDF Country: Not reported Transporter EPA ID: Not reported

CT MANIFEST

**CT NPDES** 

**CT UIC** 

S120926278

N/A

Direction Distance Elevation

Site Database(s) EPA ID Number

# **OLD GREENWICH TAILORS & CLEANERS (Continued)**

S120926278

**EDR ID Number** 

Transporter Name: Not reported Transporter Address: Not reported Not reported Transporter City, State, Zip: Transporter Country: Not reported Transporter 2 EPA ID: Not reported Transporter 2 Name: Not reported Transporter 2 Address: Not reported Transporter 2 City, State, Zip: Not reported Transporter 2 Country: Not reported US DOT Description: Not reported Not reported Number of Containers: Not reported Container Type: Quantity/Weight/Volume:

Batch Number:

EPA Waste Codes:

Copies:

Alternate Facility Name:

Alternate Facility Address:

Alternate Facility State:

Alternate Facility Date:

Not reported

Not reported

Not reported

Not reported

Not reported

Not reported

Year: 2017

Manifest: 005645333SKS EPA ID: CTD980916712 Generator Mailing Address: Not reported Generator City, State, Zip: Not reported Discrepancies: Not reported Date Shipped: 2017-03-16 Date Received: Not reported Not reported Transporter 2 Date: TSDF EPA ID: Not reported TSDF Name: Not reported TSDF Address: Not reported TSDF City, State, Zip: Not reported TSDF Country: Not reported Not reported Transporter EPA ID: Transporter Name: Not reported Transporter Address: Not reported Transporter City, State, Zip: Not reported Transporter Country: Not reported Not reported Transporter 2 EPA ID: Transporter 2 Name: Not reported Transporter 2 Address: Not reported Transporter 2 City, State, Zip: Not reported Transporter 2 Country: Not reported US DOT Description: Not reported Number of Containers: Not reported Container Type: Not reported Quantity/Weight/Volume:

Batch Number:

EPA Waste Codes:

Copies:

Alternate Facility Name:

Alternate Facility Address:

Alternate Facility State:

Alternate Facility Date:

Not reported

Not reported

Not reported

Not reported

Map ID MAP FINDINGS
Direction

Direction Distance Elevation

Site Database(s) EPA ID Number

#### **OLD GREENWICH TAILORS & CLEANERS (Continued)**

S120926278

**EDR ID Number** 

Year: 2016 Manifest: 005484325SKS EPA ID: CTD980916712 Generator Mailing Address: Not reported Generator City, State, Zip: Not reported Discrepancies: Not reported Date Shipped: 2016-10-05 Date Received: Not reported Not reported Transporter 2 Date: TSDF EPA ID: Not reported TSDF Name: Not reported TSDF Address: Not reported TSDF City, State, Zip: Not reported TSDF Country: Not reported Transporter EPA ID: Not reported Transporter Name: Not reported Not reported Transporter Address: Transporter City, State, Zip: Not reported Transporter Country: Not reported Transporter 2 EPA ID: Not reported

Transporter 2 Name:

Transporter 2 Address:

Not reported

Transporter 2 City, State, Zip:

Not reported

Transporter 2 Country:

Not reported

US DOT Description:

Not reported

Not reported

Not reported

Not reported

Not reported

Not reported

Quantity/Weight/Volume:

Not reported

Batch Number: Not reported
EPA Waste Codes: - Not reported
Copies: Not reported
Alternate Facility Name: Not reported
Alternate Facility Address: Not reported
Alternate Facility State: Not reported
Alternate Facility Date: Not reported

Year: 2015

Manifest: 004491515SKS CTD980916712 EPA ID: Generator Mailing Address: Not reported Generator City, State, Zip: Not reported Not reported Discrepancies: Date Shipped: 2015-10-31 Date Received: Not reported Transporter 2 Date: Not reported TSDF EPA ID: Not reported TSDF Name: Not reported TSDF Address: Not reported TSDF City, State, Zip: Not reported TSDF Country: Not reported Transporter EPA ID: Not reported Transporter Name: Not reported Transporter Address: Not reported Transporter City, State, Zip: Not reported Transporter Country: Not reported Transporter 2 EPA ID: Not reported Transporter 2 Name: Not reported

Direction Distance Elevation

Site Database(s) EPA ID Number

# **OLD GREENWICH TAILORS & CLEANERS (Continued)**

S120926278

**EDR ID Number** 

Transporter 2 Address:

Transporter 2 City,State,Zip:

Not reported
Transporter 2 Country:

US DOT Description:

Number of Containers:

Container Type:

Not reported
Not reported
Not reported
Not reported

Quantity/Weight/Volume:

Batch Number: Not reported
EPA Waste Codes: - Not reported
Copies: Not reported
Alternate Facility Name: Not reported
Alternate Facility Address: Not reported
Alternate Facility State: Not reported
Alternate Facility Date: Not reported

Year: 2014

001502236SKS Manifest: EPA ID: CTD980916712 Generator Mailing Address: Not reported Generator City, State, Zip: Not reported Discrepancies: Not reported Date Shipped: 2014-10-01 Not reported Date Received: Transporter 2 Date: Not reported TSDF EPA ID: Not reported TSDF Name: Not reported TSDF Address: Not reported TSDF City, State, Zip: Not reported TSDF Country: Not reported Transporter EPA ID: Not reported Transporter Name: Not reported Transporter Address: Not reported Transporter City, State, Zip: Not reported Transporter Country: Not reported Transporter 2 EPA ID: Not reported Not reported Transporter 2 Name: Transporter 2 Address: Not reported Transporter 2 City, State, Zip: Not reported Transporter 2 Country: Not reported US DOT Description: Not reported Number of Containers: Not reported Container Type: Not reported

Quantity/Weight/Volume:

Batch Number:

EPA Waste Codes:

Copies:

Alternate Facility Name:

Alternate Facility Address:

Alternate Facility State:

Alternate Facility Date:

Not reported

Not reported

Not reported

Not reported

Not reported

Year: 2013

Manifest: 003857052SKS
EPA ID: CTD980916712
Generator Mailing Address: Not reported
Generator City, State, Zip: Not reported
Discrepancies: Not reported

Direction Distance

**EDR ID Number** Elevation Site Database(s) **EPA ID Number** 

#### **OLD GREENWICH TAILORS & CLEANERS (Continued)**

S120926278

Date Shipped: 2013-07-13 Date Received: Not reported Not reported Transporter 2 Date: TSDF EPA ID: Not reported TSDF Name: Not reported TSDF Address: Not reported TSDF City, State, Zip: Not reported TSDF Country: Not reported Not reported Transporter EPA ID: Transporter Name: Not reported Transporter Address: Not reported Transporter City, State, Zip: Not reported Transporter Country: Not reported Transporter 2 EPA ID: Not reported Transporter 2 Name: Not reported Transporter 2 Address: Not reported Not reported Transporter 2 City, State, Zip: Transporter 2 Country: Not reported US DOT Description: Not reported Number of Containers: Not reported Container Type: Not reported Quantity/Weight/Volume:

Batch Number: Not reported **EPA Waste Codes:** - Not reported Copies: Not reported Alternate Facility Name: Not reported Alternate Facility Address: Not reported Alternate Facility State: Not reported Alternate Facility Date: Not reported

Year: 2012

Manifest: 003058478SKS EPA ID: CTD980916712 Generator Mailing Address: Not reported Generator City, State, Zip: Not reported Not reported Discrepancies: Date Shipped: 2012-08-01 Date Received: Not reported Transporter 2 Date: Not reported TSDF EPA ID: Not reported TSDF Name: Not reported TSDF Address: Not reported TSDF City, State, Zip: Not reported **TSDF Country:** Not reported Transporter EPA ID: Not reported Transporter Name: Not reported Transporter Address: Not reported Transporter City, State, Zip: Not reported Transporter Country: Not reported Transporter 2 EPA ID: Not reported Transporter 2 Name: Not reported Transporter 2 Address: Not reported Transporter 2 City, State, Zip: Not reported Transporter 2 Country: Not reported US DOT Description: Not reported Number of Containers: Not reported Container Type: Not reported

Direction Distance Elevation

Site Database(s) EPA ID Number

#### **OLD GREENWICH TAILORS & CLEANERS (Continued)**

S120926278

**EDR ID Number** 

Quantity/Weight/Volume:

Batch Number:

EPA Waste Codes:

Copies:

Alternate Facility Name:

Alternate Facility Address:

Alternate Facility State:

Alternate Facility Date:

Not reported

Not reported

Not reported

Not reported

Not reported

Year: 2011

Manifest: 003391454FLE EPA ID: CTD980916712 Generator Mailing Address: Not reported Generator City, State, Zip: Not reported Discrepancies: Not reported Date Shipped: 2011-04-09 Date Received: Not reported Transporter 2 Date: Not reported TSDF EPA ID: Not reported TSDF Name: Not reported TSDF Address: Not reported TSDF City,State,Zip: Not reported TSDF Country: Not reported Transporter EPA ID: Not reported Transporter Name: Not reported Transporter Address: Not reported Transporter City, State, Zip: Not reported Transporter Country: Not reported Transporter 2 EPA ID: Not reported Not reported Transporter 2 Name: Transporter 2 Address: Not reported Transporter 2 City, State, Zip: Not reported Transporter 2 Country: Not reported US DOT Description: Not reported Number of Containers: Not reported Container Type: Not reported

Quantity/Weight/Volume: /

Batch Number: Not reported
EPA Waste Codes: - Not reported
Copies: Not reported
Alternate Facility Name: Not reported
Alternate Facility Address: Not reported
Alternate Facility State: Not reported
Alternate Facility Date: Not reported

Year: 2011

Manifest: 004263065FLE EPA ID: CTD980916712 Generator Mailing Address: Not reported Generator City, State, Zip: Not reported Discrepancies: Not reported Date Shipped: 2011-08-20 Date Received: Not reported Transporter 2 Date: Not reported TSDF EPA ID: Not reported Not reported TSDF Name: TSDF Address: Not reported

Direction Distance Elevation

Site Database(s) EPA ID Number

#### **OLD GREENWICH TAILORS & CLEANERS (Continued)**

S120926278

**EDR ID Number** 

TSDF City, State, Zip: Not reported TSDF Country: Not reported Transporter EPA ID: Not reported Transporter Name: Not reported Transporter Address: Not reported Transporter City, State, Zip: Not reported Transporter Country: Not reported Transporter 2 EPA ID: Not reported Transporter 2 Name: Not reported Transporter 2 Address: Not reported Transporter 2 City, State, Zip: Not reported Transporter 2 Country: Not reported US DOT Description: Not reported Number of Containers: Not reported Container Type: Not reported

Quantity/Weight/Volume:

Batch Number:

EPA Waste Codes:

Copies:

Alternate Facility Name:

Alternate Facility Address:

Alternate Facility State:

Alternate Facility Date:

Not reported

Not reported

Not reported

Not reported

Year: 2010

Manifest: 002432414SKS EPA ID: CTD980916712 Generator Mailing Address: Not reported Generator City, State, Zip: Not reported Discrepancies: Not reported 2010-08-26 Date Shipped: Date Received: Not reported Transporter 2 Date: Not reported TSDF EPA ID: Not reported TSDF Name: Not reported TSDF Address: Not reported TSDF City,State,Zip: Not reported TSDF Country: Not reported Transporter EPA ID: Not reported Transporter Name: Not reported Transporter Address: Not reported Transporter City, State, Zip: Not reported Transporter Country: Not reported Transporter 2 EPA ID: Not reported Transporter 2 Name: Not reported Transporter 2 Address: Not reported Transporter 2 City, State, Zip: Not reported Transporter 2 Country: Not reported US DOT Description: Not reported Number of Containers: Not reported Container Type: Not reported

Quantity/Weight/Volume:

Batch Number: Not reported
EPA Waste Codes: - Not reported
Copies: Not reported
Alternate Facility Name: Not reported
Alternate Facility Address: Not reported

Direction Distance

Elevation Site Database(s) EPA ID Number

# **OLD GREENWICH TAILORS & CLEANERS (Continued)**

S120926278

**EDR ID Number** 

Alternate Facility State: Not reported Alternate Facility Date: Not reported

Year: 2010

002050396SKS Manifest: EPA ID: CTD980916712 Generator Mailing Address: Not reported Generator City, State, Zip: Not reported Discrepancies: Not reported Date Shipped: 2010-02-14 Date Received: Not reported Transporter 2 Date: Not reported TSDF EPA ID: Not reported TSDF Name: Not reported TSDF Address: Not reported TSDF City, State, Zip: Not reported TSDF Country: Not reported Transporter EPA ID: Not reported Transporter Name: Not reported Transporter Address: Not reported Transporter City, State, Zip: Not reported Transporter Country: Not reported Transporter 2 EPA ID: Not reported Transporter 2 Name: Not reported Transporter 2 Address: Not reported Transporter 2 City, State, Zip: Not reported Transporter 2 Country: Not reported US DOT Description: Not reported Number of Containers: Not reported Container Type: Not reported

Quantity/Weight/Volume:

Batch Number: Not reported
EPA Waste Codes: - Not reported
Copies: Not reported
Alternate Facility Name: Not reported
Alternate Facility Address: Not reported
Alternate Facility State: Not reported
Alternate Facility Date: Not reported

DEEP Document:

Year: 2017

EPA ID: CTD980916712
Statuory Program: Hazardous Waste
Document Number: 005645333SKS

Document: Hazardous Waste Manifest

File Type: Written Text

Reference ID: Ref ID: 005645333SKS Alt ID: CTD980916712

Click Here to view the image from agency website:

Year: 2016

EPA ID: CTD980916712 Statuory Program: Hazardous Waste Document Number: 005484325SKS

Document: Hazardous Waste Manifest

File Type: Written Text

Reference ID: Ref ID: 005484325SKS Alt ID: CTD980916712

Direction Distance

Elevation Site Database(s) EPA ID Number

# **OLD GREENWICH TAILORS & CLEANERS (Continued)**

S120926278

**EDR ID Number** 

Click Here to view the image from agency website:

Year: 2012

EPA ID: CTD980916712 Statuory Program: Hazardous Waste Document Number: 003058478SKS

Document: Hazardous Waste Manifest

File Type: Written Text

Reference ID: Ref ID: 003058478SKS Alt ID: CTD980916712

Click Here to view the image from agency website:

NPDES:

Name: OLD GREENWICH TAILORS & CLEANERS

Address: 280 SOUND BEACH AVE **OLD GREENWICH** City: Town Id: Not reported Company Name: Not reported Permit Number: TA203 Permit Issued Date: 01/20/2011 Permit Expiration Date: 02/20/2011 Application Received Date: Not reported Affiliation Type: Permittee

Permit El Type: Temporary Authorization

App Id: 200901000
Site Address Description: Not reported
Site Address Line 2: Not reported

Permit Description: PERMIT FOR HYDROGEN RELEASING COMPOUND INJECTION TO CONTINUE DRY

CLEANING SITE REMEDIATION - OLD GREENWICH, CT. - DOUG. ZIMMERMAN

Status: Expired

Affiliate Address Line 1: 3 IVYWOOD PLACE
Affiliate Address Line 2: Not reported
Affiliate City/State/Zip: TRUMBULL, CT

Contact Name: MARIETTA STONE ANASTA

Contact Title: ADMINISTRATRIX
Contact EMail: Not reported

UIC:

Permit ID: TA203

Name: OLD GREENWICH TAILORS & CLEANERS

Address: 280 SOUND BEACH AVE

Address 2: Not reported

City, State, Zip: OLD GREENWICH, CT 06870

Site Address Desc:

Issued Date:

Expire Date:

Program:

Not reported
01/20/2011

02/20/2011

GRND

Client: ESTATE OF DOMINICK J. ALBONIZIO

Affiliation Type: Permittee

Permit El Type: Temporary Authorization

App ID: 200901000

Permit Description: PERMIT FOR HYDROGEN RELEASING COMPOUND INJECTION TO CONTINUE DRY

CLEANING SITE REMEDIATION - OLD GREENWICH, CT. - DOUG. ZIMMERMAN

Status: Expired

Affiliate Add1: 3 IVYWOOD PLACE

Direction Distance

Elevation Site Database(s) EPA ID Number

**OLD GREENWICH TAILORS & CLEANERS (Continued)** 

S120926278

**EDR ID Number** 

Affiliate Add2: Not reported
Affiliate City: TRUMBULL
Affiliate State: CT
Affiliate Zip: 06611
Affiliate Zip4: Not reported

Contact Name: MARIETTA STONE ANASTA

Contact Title: ADMINISTRATRIX
Contact Email: Not reported
Latitude: 41.029297
Longitude: -73.566817

\_\_\_\_\_

B30 OLD GREENWICH TAILOR & CLRS EDR Hist Cleaner 1018495125
ENE 280 SOUND BEACH AVE N/A

ENE 280 SOUND BEACH AVE < 1/8 OLD GREENWICH, CT 06870

0.026 mi.

137 ft. Site 11 of 19 in cluster B

Relative: Higher

15 ft.

**EDR Hist Cleaner** 

Actual: Year: Name: Type:

1990 OLD GREENWICH TAILOR & CLRS Drycleaning Plants, Except Rugs 1991 **OLD GREENWICH TAILOR & CLRS** Drycleaning Plants, Except Rugs 1992 OLD GREENWICH TAILOR & CLRS Drycleaning Plants, Except Rugs OLD GREENWICH TAILOR & CLRS Drycleaning Plants, Except Rugs 1993 1994 **OLD GREENWICH TAILOR & CLRS** Drycleaning Plants, Except Rugs Drycleaning Plants, Except Rugs 1995 **OLD GREENWICH TAILOR & CLRS** 1996 **OLD GREENWICH TAILOR & CLRS** 1997 OLD GREENWICH TAILOR & CLRS

Drycleaning Plants, Except Rugs Drycleaning Plants, Except Rugs Drycleaning Plants, Except Rugs 1998 **OLD GREENWICH TAILOR & CLRS** 1999 **OLD GREENWICH TAILOR & CLRS** Drycleaning Plants, Except Rugs 2000 **OLD GREENWICH TAILOR & CLRS** Drycleaning Plants, Except Rugs 2001 **OLD GREENWICH TAILOR & CLRS** Drycleaning Plants, Except Rugs Drycleaning Plants, Except Rugs 2002 **OLD GREENWICH TAILOR & CLRS** Drycleaning Plants, Except Rugs 2003 **OLD GREENWICH TAILOR & CLRS** Drycleaning Plants, Except Rugs 2004 **OLD GREENWICH TAILOR & CLRS** 2005 **OLD GREENWICH TAILOR & CLRS** Drycleaning Plants, Except Rugs 2006 **OLD GREENWICH TAILOR & CLRS** Drycleaning Plants, Except Rugs Drycleaning Plants, Except Rugs 2007 **OLD GREENWICH TAILOR & CLRS** 2008 Drycleaning Plants, Except Rugs **OLD GREENWICH TAILOR & CLRS OLD GREENWICH TAILOR & CLRS** Drycleaning Plants, Except Rugs 2009

2009 OLD GREENWICH TAILOR & CLRS
2010 OLD GREENWICH TAILOR & CLRS
2011 OLD GREENWICH TAILOR & CLRS
2012 OLD GREENWICH TAILOR & CLRS
2013 OLD GREENWICH TAILOR & CLRS
2014 OLD GREENWICH TAILOR & CLRS
2015 Drycleaning Plants, Except Rugs
2016 Drycleaning Plants, Except Rugs
2017 Drycleaning Plants, Except Rugs
2018 Drycleaning Plants, Except Rugs

2013 OLD GREENWICH TAILOR & CLRS

2014 OLD GREENWICH TAILOR & CLRS

Drycleaning Plants, Except Rugs

Drycleaning Plants, Except Rugs

C31 CONDEC CORP PFAS ECHO 1027344730

SW 41.028746/-73.569995 < 1/8 OLD GREENWICH, CT

0.027 mi.

140 ft. Site 2 of 2 in cluster C

Relative: PFAS ECHO:

 Higher
 Name:
 CONDEC CORP

 Actual:
 Address:
 41.028746/-73.569995

 10 ft.
 City,State,Zip:
 OLD GREENWICH, CT

N/A

Direction Distance

**EDR ID Number** Elevation Site Database(s) **EPA ID Number** 

**CONDEC CORP (Continued)** 

1027344730

Latitude: 41.028746 Longitude: -73.569995

Count: -1

County: **FAIRFIELD** Status: Inactive Region: 01

Industry: **Electronics Industry** 

ECHO Facility Report: https://echo.epa.gov/detailed-facility-report?fid=110003008799

Facility Percent Minority: Not reported Facility Derived Tribes: Not reported Facility Population: Not reported

**EJSCREEN Flag US:** 

**EJSCREEN Report:** https://ejscreen.epa.gov/mapper/mobile/EJSCREEN\_mobile.aspx?geometry=%

> 7B%22x%22:-73.569995,%22y%22:41.028746,%22spatialReference%22:%7B%22wk id%22:4326%7D%7D&unit=9035&areatype=&areaid=&basemap=streets&distance=

**RCRA EPA Programs:** Federal Facility: No

Federal Agency: Not reported Facility FIPS Code: Not reported

Facility Indian Country Flag:

Zip Code Centroid Facility Collection Method: Facility Derived HUC: Not reported Facility Derived WBD: Not reported Facility Derived CD113: Not reported Facility Derived CB2010: Not reported Facility Major Flag: Not reported Facility Active Flag: Not reported

**Facility Inspection Count:** 

Facility Date Last Inspection: Not reported Facility Days Last Inspection: Not reported

Facility Informal Count:

Facility Date Last Informal Action: Not reported

Facility Formal Action Count:

Facility Date Last Formal Action: Not reported

Facility Total Penalties:

Facility Penalty Count: Not reported Facility Date Last Penalty: Not reported Facility Last Penalty AMT: Not reported

Facility QTRS With NC: 0 Facility Programs With SNC: 0

Facility Compliance Status: No Violation Identified

Facility SNC Flag: AIR Flag: Ν NPDES Flag: Ν SDWIS Flag: Ν RCRA Flag: Υ TRI Flag: Ν GHG Flag: Ν

AIR IDS: Not reported CAA Permit Types: Not reported CAA NAICS: Not reported Not reported CAA SICS: NPDES IDS: Not reported CWA Permit Types: Not reported Not reported CWA NAICS: CWA SICS: Not reported

Direction Distance

**EDR ID Number** Elevation Site Database(s) **EPA ID Number** 

**CONDEC CORP (Continued)** 1027344730

RCRA IDS: CTD001163864

RCRA Permit Types: Other

RCRA NAICS: 334519 336211 335312 334413

SDWA IDS: Not reported SDWA System Types: Not reported SDWA Compliance Status: Not reported

SDWA SNC Flag:

TRI IDS: Not reported TRI Releases Transfers: Not reported TRI On Site Releases: Not reported TRI Off Site Transfers: Not reported TRI Reporter: Not reported Facility IMP Water Flag: Not reported

**B32** RCRA NonGen / NLR 1000407861 **SNET** 

**FINDS** CTD980522999 NE 245 SOUND BEACH AVE

< 1/8 **OLD GREENWICH, CT 06870 ECHO** 

0.029 mi.

Relative:

155 ft. Site 12 of 19 in cluster B

**RCRA Listings:** Higher Date Form Received by Agency: 19810730

SOUTHERN NEW ENGLAND TELE CO Handler Name: Actual:

245 SOUND BEACH AVE Handler Address: 11 ft. Handler City, State, Zip: OLD GREENWICH, CT 06870

CTD980522999 EPA ID: Contact Name: **R COUGHLIN** 

Contact Address: 146 TEMPLE ST 3RD FLR NEW HAVEN, CT 06506 Contact City, State, Zip:

Contact Telephone: 203-771-8268 Contact Fax: Not reported Contact Email: Not reported Contact Title: Not reported EPA Region: 01

Land Type: Not reported

Not a generator, verified Federal Waste Generator Description:

Non-Notifier: Not reported Biennial Report Cycle: Not reported Accessibility: Not reported Active Site Indicator: Not reported State District Owner: Not reported State District: Not reported

TEMPLE ST 3RD FLR Mailing Address: Mailing City, State, Zip: NEW HAVEN, CT 06506

SOUTHERN NEW ENGLAND TELEPHONE Owner Name: Owner Type: Private

Operator Name: Not reported

Operator Type: Not reported

Short-Term Generator Activity: No Importer Activity: No Mixed Waste Generator: No Transporter Activity: No Transfer Facility Activity: No Recycler Activity with Storage: No Small Quantity On-Site Burner Exemption: No Smelting Melting and Refining Furnace Exemption: No **Underground Injection Control:** No Off-Site Waste Receipt: No

Distance

Elevation Site Database(s) EPA ID Number

SNET (Continued) 1000407861

Universal Waste Indicator:
Universal Waste Destination Facility:
No
Federal Universal Waste:
No

Active Site Fed-Reg Treatment Storage and Disposal Facility:
Active Site Converter Treatment storage and Disposal Facility:
Active Site State-Reg Treatment Storage and Disposal Facility:
Active Site State-Reg Handler:

Not reported
Not reported
---

Federal Facility Indicator: Not reported

Hazardous Secondary Material Indicator: NN

Sub-Part K Indicator: Not reported

Commercial TSD Indicator: No

Not reported Treatment Storage and Disposal Type: 2018 GPRA Permit Baseline: Not on the Baseline 2018 GPRA Renewals Baseline: Not on the Baseline Permit Renewals Workload Universe: Not reported Permit Workload Universe: Not reported Permit Progress Universe: Not reported Post-Closure Workload Universe: Not reported Closure Workload Universe: Not reported

202 GPRA Corrective Action Baseline:

Corrective Action Workload Universe:

No Subject to Corrective Action Universe:

No Non-TSDFs Where RCRA CA has Been Imposed Universe:

TSDFs Potentially Subject to CA Under 3004 (u)/(v) Universe:

No TSDFs Only Subject to CA under Discretionary Auth Universe:

No

Corrective Action Priority Ranking: No NCAPS ranking

No

Full Enforcement Universe:

Significant Non-Complier Universe:

Unaddressed Significant Non-Complier Universe:

No
Addressed Significant Non-Complier Universe:

No
No

Significant Non-Complier With a Compliance Schedule Universe: Financial Assurance Required: Not reported

Handler Date of Last Change:

Recognized Trader-Importer:

Recognized Trader-Exporter:

No
Importer of Spent Lead Acid Batteries:

No
Exporter of Spent Lead Acid Batteries:

No

Recycler Activity Without Storage:

Manifest Broker:

Not reported

Not reported

Sub-Part P Indicator: No

Hazardous Waste Summary:

Waste Code: D002

Waste Description: CORROSIVE WASTE

Handler - Owner Operator:

Owner/Operator Indicator:

Owner/Operator Name: SOUTHERN NEW ENGLAND TELEPHONE
Legal Status:

Private
Date Became Current:

Not reported

**EDR ID Number** 

Distance EDR ID Number
Elevation Site EDR ID Number
Database(s) EPA ID Number

SNET (Continued) 1000407861

Date Ended Current:

Owner/Operator Address:

Owner/Operator City, State, Zip:

Not reported

OWNERSTREET

OWNERCITY, CT 99999

Owner/Operator Telephone: 203-555-1212
Owner/Operator Telephone Ext: Not reported
Owner/Operator Fax: Not reported
Owner/Operator Email: Not reported

Historic Generators:

Receive Date: 19810730 Handler Name: SOUTHERN NEW ENGLAND TELE CO

Federal Waste Generator Description: Not a generator, verified

State District Owner: Not reported

Large Quantity Handler of Universal Waste:

Recognized Trader Importer:

No
Recognized Trader Exporter:

No
Spent Lead Acid Battery Importer:

No
Spent Lead Acid Battery Exporter:

No
Current Record:

No

Non Storage Recycler Activity: Not reported Electronic Manifest Broker: Not reported

List of NAICS Codes and Descriptions:

NAICS Codes: No NAICS Codes Found

Facility Has Received Notices of Violations:

Violations: No Violations Found

**Evaluation Action Summary:** 

Evaluations: No Evaluations Found

FINDS:

Registry ID: 110003021391

Click Here for FRS Facility Detail Report:

Environmental Interest/Information System:

RCRAInfo is a national information system that supports the Resource Conservation and Recovery Act (RCRA) program through the tracking of events and activities related to facilities that generate, transport, and treat, store, or dispose of hazardous waste. RCRAInfo allows RCRA program staff to track the notification, permit, compliance, and corrective action activities required under RCRA.

Connecticut Site Information Management System (SIMS) is part of a suite of web-based applications designed to allow the Connecticut Department of Environmental Protection (DEP) staff to harmonize environmental interest information from disparate systems in a single agency-wide data repository (known as CFI). SIMS provides tools for identifying and resolving duplicate data, querying data (using both tabular and geospatial methods), and viewing/maintaining documents associated to the data.

<u>Click this hyperlink</u> while viewing on your computer to access additional FINDS: detail in the EDR Site Report.

Direction Distance

**EDR ID Number** Elevation Site Database(s) **EPA ID Number** 

SNET (Continued) 1000407861

ECHO:

1000407861 Envid: Registry ID: 110003021391

DFR URL: http://echo.epa.gov/detailed-facility-report?fid=110003021391

Name:

245 SOUND BEACH AVE Address: OLD GREENWICH, CT 06870 City, State, Zip:

B33 **OLD GREENWICH CENTRAL OFFICE (3551)**  CT UST U004246443

N/A

< 1/8 0.029 mi.

ΝE

**OLD GREENWICH, CT 06870** 

245 SOUND BEACH AVE

155 ft. Site 13 of 19 in cluster B

UST: Relative:

Higher OLD GREENWICH CENTRAL OFFICE (3551) Name:

Address: 245 SOUND BEACH AVE Actual:

Address 2: Not reported 11 ft.

City,State,Zip: OLD GREENWICH 06870

Facility ID: 57-10655

Substance: Kerosene (for resale)

Last Use Date: 07/01/1996

Tank ID: Α1

Closure Status: Tank was Removed From Ground

Compartment ID:

Tank Status: Permanently Closed Secondary Material: Not reported

Tank Material: Coated & Cathodically Protected Steel (sti-P3)

1000 Capacity: Install Date: 05/01/1987 Overfill Installed: Not reported Pipe Material: Other (Specify) Pipe Mode Description: Not reported Spill Installed: Not reported Latitude: 41.030562 Longitude: -73.567495 Tank Latitude: 41.030562 Tank Longitude: -73.567495

Contact:

Facility ID: 57-10655 Owner Name: Deni lacobelli Owner Address: 310 Orange St Owner Address 2: Not reported Owner Phone: (203) 771-2220 Owner Phone Ext: Not reported Owner City/State/Zip: New Haven, CT Affiliation Type: Class A Operator

Contact Name:

Contact Title: Not reported Contact Email: Not reported

Facility ID: 57-10655 Owner Name: Deni lacobelli Owner Address: 310 Orange St Owner Address 2: Not reported Owner Phone: (203) 771-2220 Owner Phone Ext: Not reported

Direction Distance

**EDR ID Number** Elevation Site Database(s) **EPA ID Number** 

#### **OLD GREENWICH CENTRAL OFFICE (3551) (Continued)**

U004246443

Owner City/State/Zip: New Haven, CT Affiliation Type: Class B Operator

Contact Name:

Contact Title: Not reported Contact Email: Not reported

Facility ID: 57-10655

Owner Name: FRONTIER COMMUNICATIONS CORPORATION

Owner Address: 310 Orange St Owner Address 2: Not reported (800) 590-6605 Owner Phone: Owner Phone Ext: Not reported Owner City/State/Zip: New Haven, CT Affiliation Type: **Billing Contact** Henry Reboira Contact Name: Contact Title: Not reported Contact Email: Not reported

Facility ID: 57-10655

FRONTIER COMMUNICATIONS CORPORATION Owner Name:

Owner Address: 310 Orange St Owner Address 2: Not reported Owner Phone: (800) 590-6605 Owner Phone Ext: Not reported New Haven, CT Owner City/State/Zip: Affiliation Type: Operator Contact Name: Henry Reboira Contact Title: Not reported Contact Email: Not reported

Facility ID: 57-10655

Owner Name: FRONTIER COMMUNICATIONS CORPORATION

Owner Address: 310 Orange St Owner Address 2: Not reported (800) 590-6605 Owner Phone: Owner Phone Ext: Not reported Owner City/State/Zip: New Haven, CT Affiliation Type: **Primary Contact** Contact Name: Henry Reboira Contact Title: Not reported Contact Email: Not reported

Facility ID: 57-10655

FRONTIER COMMUNICATIONS CORPORATION Owner Name:

Owner Address: 310 Orange St Owner Address 2: Not reported Owner Phone: (800) 590-6605 Owner Phone Ext: Not reported Owner City/State/Zip: New Haven, CT Affiliation Type: **Property Owner** Contact Name: Henry Reboira Contact Title: Not reported Contact Email: Not reported

Facility ID: 57-10655

Owner Name: FRONTIER COMMUNICATIONS CORPORATION

Owner Address: 310 Orange St

Direction Distance

**EDR ID Number** Elevation Site Database(s) **EPA ID Number** 

# **OLD GREENWICH CENTRAL OFFICE (3551) (Continued)**

U004246443

Owner Address 2: Not reported Owner Phone: (800) 590-6605 Owner Phone Ext: Not reported Owner City/State/Zip: New Haven, CT Affiliation Type: Registrant

Contact Name:

Contact Title: Not reported Contact Email: Not reported

Facility ID: 57-10655

FRONTIER COMMUNICATIONS CORPORATION Owner Name:

Owner Address: 310 Orange St Owner Address 2: Not reported Owner Phone: (800) 590-6605 Not reported Owner Phone Ext: New Haven, CT Owner City/State/Zip:

Affiliation Type: Owner

Contact Name:

Contact Title: Not reported Contact Email: Not reported

Name: OLD GREENWICH CENTRAL OFFICE (3551)

Address: 245 SOUND BEACH AVE

Address 2: Not reported

City,State,Zip: OLD GREENWICH 06870

57-10655 Facility ID:

Substance: Heating Oil(on-site consumption)

08/01/1996 Last Use Date:

Tank ID: B2

Closure Status: Tank was Removed From Ground

Compartment ID:

Tank Status: Permanently Closed Secondary Material: Not reported

Tank Material: Coated & Cathodically Protected Steel (sti-P3)

Capacity: 1000 Install Date: 05/01/1987 Overfill Installed: Not reported Other (Specify) Pipe Material: Not reported Pipe Mode Description: Not reported Spill Installed: Latitude: 41.030562 Longitude: -73.567495 Tank Latitude: 41.030562 Tank Longitude: -73.567495

Contact:

57-10655 Facility ID: Owner Name: Deni lacobelli Owner Address: 310 Orange St Owner Address 2: Not reported Owner Phone: (203) 771-2220 Owner Phone Ext: Not reported Owner City/State/Zip: New Haven, CT Affiliation Type: Class A Operator

Contact Name:

Contact Title: Not reported Contact Email: Not reported

Direction Distance

**EDR ID Number** Elevation Site Database(s) **EPA ID Number** 

# **OLD GREENWICH CENTRAL OFFICE (3551) (Continued)**

U004246443

Facility ID: 57-10655 Owner Name: Deni lacobelli Owner Address: 310 Orange St Owner Address 2: Not reported Owner Phone: (203) 771-2220 Not reported Owner Phone Ext: Owner City/State/Zip: New Haven, CT Affiliation Type: Class B Operator

Contact Name:

Contact Title: Not reported Contact Email: Not reported

Facility ID: 57-10655

Owner Name: FRONTIER COMMUNICATIONS CORPORATION

310 Orange St Owner Address: Not reported Owner Address 2: Owner Phone: (800) 590-6605 Owner Phone Ext: Not reported Owner City/State/Zip: New Haven, CT **Billing Contact** Affiliation Type: Contact Name: Henry Reboira Contact Title: Not reported Contact Email: Not reported

Facility ID: 57-10655

Owner Name: FRONTIER COMMUNICATIONS CORPORATION

Owner Address: 310 Orange St Owner Address 2: Not reported (800) 590-6605 Owner Phone: Owner Phone Ext: Not reported Owner City/State/Zip: New Haven, CT Affiliation Type: Operator Contact Name: Henry Reboira Contact Title: Not reported Contact Email: Not reported

Facility ID: 57-10655

Owner Name: FRONTIER COMMUNICATIONS CORPORATION

Owner Address: 310 Orange St Not reported Owner Address 2: (800) 590-6605 Owner Phone: Owner Phone Ext: Not reported Owner City/State/Zip: New Haven, CT Affiliation Type: **Primary Contact** Contact Name: Henry Reboira Contact Title: Not reported Contact Email: Not reported

Facility ID: 57-10655

Owner Name: FRONTIER COMMUNICATIONS CORPORATION

310 Orange St Owner Address: Owner Address 2: Not reported Owner Phone: (800) 590-6605 Owner Phone Ext: Not reported Owner City/State/Zip: New Haven, CT Affiliation Type: Property Owner Contact Name: Henry Reboira

Direction Distance

**EDR ID Number** Elevation Site Database(s) **EPA ID Number** 

# **OLD GREENWICH CENTRAL OFFICE (3551) (Continued)**

U004246443

Contact Title: Not reported Contact Email: Not reported

Facility ID: 57-10655

Owner Name: FRONTIER COMMUNICATIONS CORPORATION

Owner Address: 310 Orange St Owner Address 2: Not reported Owner Phone: (800) 590-6605 Owner Phone Ext: Not reported Owner City/State/Zip: New Haven, CT Affiliation Type: Registrant

Contact Name:

Contact Title: Not reported Contact Email: Not reported

Facility ID: 57-10655

Owner Name: FRONTIER COMMUNICATIONS CORPORATION

Owner Address: 310 Orange St Owner Address 2: Not reported (800) 590-6605 Owner Phone: Owner Phone Ext: Not reported Owner City/State/Zip: New Haven, CT

Affiliation Type: Owner

Contact Name:

Contact Title: Not reported Contact Email: Not reported

OLD GREENWICH CENTRAL OFFICE (3551) Name:

245 SOUND BEACH AVE Address:

Address 2: Not reported

City, State, Zip: OLD GREENWICH 06870

Facility ID: 57-10655 Substance: Diesel Last Use Date: Not reported Tank ID: C3

Closure Status: Not reported Compartment ID: Not reported Currently In Use Tank Status: Secondary Material: **Double Walled** 

Tank Material: Coated & Cathodically Protected Steel (sti-P3)

Capacity: 3000 07/01/1996 Install Date: Overfill Installed: Audible Alarm Pipe Material: Copper

Pipe Mode Description: Containment Sumps @ Tanks, Double Walled, Metallic fittings isolated

from soil and water, Metallic piping isolated from soil and water

Spill Installed: Spill Bucket 41.030562 Latitude: Longitude: -73.567495 Tank Latitude: 41.030562 Tank Longitude: -73.567495

Contact:

Facility ID: 57-10655 Owner Name: Deni lacobelli Owner Address: 310 Orange St Owner Address 2: Not reported

Direction Distance

**EDR ID Number** Elevation Site Database(s) **EPA ID Number** 

# **OLD GREENWICH CENTRAL OFFICE (3551) (Continued)**

U004246443

Owner Phone: (203) 771-2220 Owner Phone Ext: Not reported Owner City/State/Zip: New Haven, CT Affiliation Type: Class A Operator

Contact Name:

Contact Title: Not reported Contact Email: Not reported

Facility ID: 57-10655 Owner Name: Deni lacobelli 310 Orange St Owner Address: Owner Address 2: Not reported Owner Phone: (203) 771-2220 Owner Phone Ext: Not reported Owner City/State/Zip: New Haven, CT Affiliation Type: Class B Operator

Contact Name:

Contact Title: Not reported Contact Email: Not reported

Facility ID: 57-10655

FRONTIER COMMUNICATIONS CORPORATION Owner Name:

310 Orange St Owner Address: Owner Address 2: Not reported (800) 590-6605 Owner Phone: Owner Phone Ext: Not reported Owner City/State/Zip: New Haven, CT Affiliation Type: Billing Contact Contact Name: Henry Reboira Contact Title: Not reported Not reported Contact Email:

Facility ID: 57-10655

FRONTIER COMMUNICATIONS CORPORATION Owner Name:

310 Orange St Owner Address: Owner Address 2: Not reported Owner Phone: (800) 590-6605 Owner Phone Ext: Not reported Owner City/State/Zip: New Haven, CT Operator Affiliation Type: Contact Name: Henry Reboira Contact Title: Not reported Contact Email: Not reported

Facility ID: 57-10655

Owner Name: FRONTIER COMMUNICATIONS CORPORATION

Owner Address: 310 Orange St Owner Address 2: Not reported Owner Phone: (800) 590-6605 Owner Phone Ext: Not reported Owner City/State/Zip: New Haven, CT Affiliation Type: **Primary Contact** Henry Reboira Contact Name: Contact Title: Not reported Contact Email: Not reported

Facility ID: 57-10655

Direction Distance

Elevation Site Database(s) EPA ID Number

# OLD GREENWICH CENTRAL OFFICE (3551) (Continued)

U004246443

**EDR ID Number** 

Owner Name: FRONTIER COMMUNICATIONS CORPORATION

Owner Address: 310 Orange St Not reported Owner Address 2: Owner Phone: (800) 590-6605 Owner Phone Ext: Not reported New Haven, CT Owner City/State/Zip: Affiliation Type: **Property Owner** Contact Name: Henry Reboira Contact Title: Not reported Contact Email: Not reported

Facility ID: 57-10655

Owner Name: FRONTIER COMMUNICATIONS CORPORATION

Owner Address: 310 Orange St
Owner Address 2: Not reported
Owner Phone: (800) 590-6605
Owner Phone Ext: Not reported
Owner City/State/Zip: New Haven, CT
Affiliation Type: Registrant

Contact Name: .

Contact Title: Not reported Contact Email: Not reported

Facility ID: 57-10655

Owner Name: FRONTIER COMMUNICATIONS CORPORATION

Owner Address: 310 Orange St
Owner Address 2: Not reported
Owner Phone: (800) 590-6605
Owner Phone Ext: Not reported
Owner City/State/Zip: New Haven, CT

Affiliation Type: Owner

Contact Name:

Contact Title: Not reported Contact Email: Not reported

B34 VILLAGE CHEVRON EDR Hist Auto 1020306375 ENE 264 SOUND BEACH AVE EDR Hist Auto N/A

Gasoline Service Stations

< 1/8 0.030 mi.

159 ft. Site 14 of 19 in cluster B

Relative: Higher EDR Hist Auto

1982

**OLD GREENWICH, CT 06870** 

Actual: Year: Name: Type:

OLD GREENWICH CHEVRON

1969 VILLAGE CHEVRON Gasoline Service Stations 15 ft. 1970 VILLAGE CHEVRON **Gasoline Service Stations** VILLAGE CHEVRON 1971 **Gasoline Service Stations** 1972 VILLAGE CHEVRON Gasoline Service Stations VILLAGE CHEVRON 1973 Gasoline Service Stations 1974 VILLAGE CHEVRON Gasoline Service Stations 1975 VILLAGE CHEVRON Gasoline Service Stations VILLAGE CHEVRON Gasoline Service Stations 1976 1977 VILLAGE CHEVRON Gasoline Service Stations 1978 VILLAGE CHEVRON Gasoline Service Stations 1979 VILLAGE CHEVRON **Gasoline Service Stations** 1980 VILLAGE CHEVRON Gasoline Service Stations

Direction Distance

**EDR ID Number** Elevation Site Database(s) **EPA ID Number** 

# **VILLAGE CHEVRON (Continued)**

1020306375

1983	OLD GREENWICH CHEVRON	Gasoline Service Stations
1985	OLD GREENWICH CHEVRON	Gasoline Service Stations
1986	OLD GREENWICH CHEVRON	Gasoline Service Stations
1987	OLD GREENWICH CHEVRON	Gasoline Service Stations
1988	OLD GREENWICH CHEVRON	Gasoline Service Stations
1989	OLD GREENWICH CHEVRON	Gasoline Service Stations
1990	OLD GREENWICH CHEVRON	Gasoline Service Stations
1991	OLD GREENWICH CHEVRON	Gasoline Service Stations
1992	OLD GREENWICH CHEVRON	Gasoline Service Stations
1993	OLD GREENWICH CHEVRON	Gasoline Service Stations
1996	SOUND BEACH AUTO SERVICE INC	General Automotive Repair Shops
1997	SOUND BEACH AUTO SERVICE INC	General Automotive Repair Shops
1998	SOUND BEACH AUTO SERVICE INC	General Automotive Repair Shops
1999	SOUND BEACH AUTO SERVICE INC	General Automotive Repair Shops
2000	SOUND BEACH AUTO SERVICE INC	General Automotive Repair Shops
2001	SOUND BEACH AUTO SERVICE INC	General Automotive Repair Shops
2002	SOUND BEACH AUTO SERVICE INC	General Automotive Repair Shops
2003	SOUND BEACH AUTO SERVICE INC	General Automotive Repair Shops
2007	OLD GREENWICH AUTO SERVICE LLC	General Automotive Repair Shops

**B35 EXXON MOBIL** CT UST U004150439 N/A

**264 SOUND BEACH AVE ENE** OLD GREENWICH, CT 06870 < 1/8

0.030 mi.

159 ft. Site 15 of 19 in cluster B

UST: Relative: Higher Name: **EXXON MOBIL** 

Address: 264 SOUND BEACH AVE Actual: Address 2: Not reported

15 ft.

City,State,Zip: OLD GREENWICH 06870

Facility ID: 57-9991 Substance: Gasoline Last Use Date: 08/01/2008 Tank ID: C1

Closure Status: Tank was Removed From Ground

Compartment ID:

Tank Status: Permanently Closed

Secondary Material: Not reported

Tank Material: Asphalt Coated or Bare Steel

Capacity: 3000 Install Date: 11/01/1991 Not reported Overfill Installed:

Rigid Fiberglass Reinforced Plastic Pipe Material:

Pipe Mode Description: Not reported Spill Installed: Not reported Latitude: 41.02975 Longitude: -73.567 Tank Latitude: 41.02975 Tank Longitude: -73.567

Contact:

Facility ID: 57-9991

GILBARCO VEETER-ROOT Owner Name: Owner Address: 7300 W FRIENDLY AVE

Owner Address 2: MS F-76 Owner Phone: 800-253-8054

Owner Phone Ext: 4

Direction Distance

**EDR ID Number** Elevation Site Database(s) **EPA ID Number** 

**EXXON MOBIL (Continued)** 

Owner City/State/Zip: GREENSBORO, NC 274106232

Affiliation Type: **Billing Contact** 

Contact Name: GILBARCO VEETER-ROOT

Contact Title: Not reported Contact Email: Not reported

Facility ID: 57-9991

Owner Name: **EXXONMOBIL OIL CORPORATION** 

Owner Address: 3225 GALLOWS RD Owner Address 2: Not reported 703-846-3000 Owner Phone: Owner Phone Ext: Not reported

Owner City/State/Zip: FAIRFAX, VA 220370002

Affiliation Type: Owner Contact Name: Not reported Contact Title: Not reported Contact Email: Not reported

Facility ID: 57-9991

**EXXONMOBIL OIL CORPORATION** Owner Name:

Owner Address: 3225 GALLOWS RD Owner Address 2: Not reported

Owner Phone: Not reported Owner Phone Ext: Not reported

FAIRFAX, VA 220370002 Owner City/State/Zip:

Affiliation Type: Registrant Contact Name: Not reported Contact Title: Not reported Contact Email: Not reported

Name: **EXXON MOBIL** 

Address: 264 SOUND BEACH AVE

Address 2: Not reported

OLD GREENWICH 06870 City, State, Zip:

Facility ID: 57-9991 Substance: Gasoline Last Use Date: 08/08/2008 Tank ID: D1

Tank was Removed From Ground Closure Status:

Compartment ID:

Tank Status: Permanently Closed

Secondary Material: Not reported

Asphalt Coated or Bare Steel Tank Material:

Capacity: 3000 Install Date: 11/01/1991 Overfill Installed: Not reported

Rigid Fiberglass Reinforced Plastic Pipe Material:

Pipe Mode Description: Not reported Spill Installed: Not reported Latitude: 41.02975 Longitude: -73.567 Tank Latitude: 41.02975 Tank Longitude: -73.567

Contact:

Facility ID: 57-9991

GILBARCO VEETER-ROOT Owner Name:

U004150439

Direction

Elevation Site Database(s) EPA ID Number

EXXON MOBIL (Continued)

Owner Address: 7300 W FRIENDLY AVE

Owner Address 2: MS F-76
Owner Phone: 800-253-8054

Owner Phone Ext:

Owner City/State/Zip: GREENSBORO, NC 274106232

Affiliation Type: Billing Contact

Contact Name: GILBARCO VEETER-ROOT

Contact Title: Not reported Contact Email: Not reported

Facility ID: 57-9991

Owner Name: EXXONMOBIL OIL CORPORATION

Owner Address: 3225 GALLOWS RD
Owner Address 2: Not reported
Owner Phone: 703-846-3000
Owner Phone Ext: Not reported

Owner City/State/Zip: FAIRFAX, VA 220370002

Affiliation Type: Owner
Contact Name: Not reported
Contact Title: Not reported
Contact Email: Not reported

Facility ID: 57-9991

Owner Name: EXXONMOBIL OIL CORPORATION

Owner Address: 3225 GALLOWS RD
Owner Address 2: Not reported
Owner Phone: Not reported
Owner Phone Ext: Not reported

Owner City/State/Zip: FAIRFAX, VA 220370002

Affiliation Type: Registrant
Contact Name: Not reported
Contact Title: Not reported
Contact Email: Not reported

Name: EXXON MOBIL

Address: 264 SOUND BEACH AVE

Address 2: Not reported

City, State, Zip: OLD GREENWICH 06870

Facility ID: 57-9991
Substance: Gasoline
Last Use Date: 11/13/2009

Tank ID: A1

Closure Status: Tank was Removed From Ground

Compartment ID: a

Tank Status: Permanently Closed

Secondary Material: Not reported

Tank Material: Asphalt Coated or Bare Steel

Capacity: 3000
Install Date: 01/01/1971
Overfill Installed: Not reported
Pipe Material: Other (Specify)
Pipe Mode Description: Not reported
Spill Installed: Not reported
Latitude: 41.02975

Longitude: -73.567 Tank Latitude: 41.03051 **EDR ID Number** 

U004150439

Direction Distance

Elevation Site Database(s) EPA ID Number

EXXON MOBIL (Continued) U004150439

Tank Longitude: -73.56708

Contact:

Facility ID: 57-9991

Owner Name: GILBARCO VEETER-ROOT
Owner Address: 7300 W FRIENDLY AVE

Owner Address 2: MS F-76
Owner Phone: 800-253-8054

Owner Phone Ext: 4

Owner City/State/Zip: GREENSBORO, NC 274106232

Affiliation Type: Billing Contact

Contact Name: GILBARCO VEETER-ROOT

Contact Title: Not reported Contact Email: Not reported

Facility ID: 57-9991

Owner Name: EXXONMOBIL OIL CORPORATION

Owner Address: 3225 GALLOWS RD
Owner Address 2: Not reported
Owner Phone: 703-846-3000
Owner Phone Ext: Not reported

Owner City/State/Zip: FAIRFAX, VA 220370002

Affiliation Type:
Contact Name:
Contact Title:
Contact Email:

Owner
Not reported
Not reported
Not reported

Facility ID: 57-9991

Owner Name: EXXONMOBIL OIL CORPORATION

Owner Address: 3225 GALLOWS RD

Owner Address 2: Not reported
Owner Phone: Not reported
Owner Phone Ext: Not reported

Owner City/State/Zip: FAIRFAX, VA 220370002

Affiliation Type: Registrant
Contact Name: Not reported
Contact Title: Not reported
Contact Email: Not reported

Name: EXXON MOBIL

Address: 264 SOUND BEACH AVE

Address 2: Not reported

City, State, Zip: OLD GREENWICH 06870

Facility ID: 57-9991
Substance: Gasoline
Last Use Date: 11/13/2009

Tank ID: A2

Closure Status: Tank was Removed From Ground

Compartment ID: a

Tank Status: Permanently Closed Secondary Material: Not reported

Tank Material: Asphalt Coated or Bare Steel

Capacity: 3000
Install Date: 01/01/1971
Overfill Installed: Not reported
Pipe Material: Other (Specify)
Pipe Mode Description: Not reported

**EDR ID Number** 

Direction Distance

Elevation Site Database(s) EPA ID Number

EXXON MOBIL (Continued) U004150439

Spill Installed: Not reported Latitude: 41.02975
Longitude: -73.567
Tank Latitude: 41.03051
Tank Longitude: -73.56708

Contact:

Facility ID: 57-9991

Owner Name: GILBARCO VEETER-ROOT
Owner Address: 7300 W FRIENDLY AVE

Owner Address 2: MS F-76
Owner Phone: 800-253-8054

Owner Phone Ext: 4

Owner City/State/Zip: GREENSBORO, NC 274106232

Affiliation Type: Billing Contact

Contact Name: GILBARCO VEETER-ROOT

Contact Title: Not reported Contact Email: Not reported

Facility ID: 57-9991

Owner Name: EXXONMOBIL OIL CORPORATION

Owner Address: 3225 GALLOWS RD
Owner Address 2: Not reported
Owner Phone: 703-846-3000
Owner Phone Ext: Not reported

Owner City/State/Zip: FAIRFAX, VA 220370002

Affiliation Type:

Contact Name:

Contact Title:

Contact Email:

Owner

Not reported

Not reported

Not reported

Facility ID: 57-9991

Owner Name: EXXONMOBIL OIL CORPORATION

Owner Address: 3225 GALLOWS RD
Owner Address 2: Not reported
Owner Phone: Not reported
Owner Phone Ext: Not reported

Owner City/State/Zip: FAIRFAX, VA 220370002

Affiliation Type: Registrant
Contact Name: Not reported
Contact Title: Not reported
Contact Email: Not reported

B36 BP GAS STATION CT LUST S104027668
ENE 264 SOUND BEACH AVE. CT SPILLS N/A

< 1/8 GREENWICH, CT 06830

0.030 mi.

159 ft. Site 16 of 19 in cluster B

Relative: LUST:
Higher Name: Not reported
Actual: Name 2: Not reported

15 ft. Address: 264 SOUND BEACH AVENUE

Address 2: Not reported City, State, Zip: GREENWICH, CT

LUST Case Id: 31442
Release Date: 08/28/2008

**CT CPCS** 

**EDR ID Number** 

Direction Distance

**EDR ID Number** Elevation Site Database(s) **EPA ID Number** 

#### **BP GAS STATION (Continued)**

S104027668

Site Case ID: 57-9991 Substance: Gasoline Release Source: **Delivery Problem** 

Release Cause: Overfill

Release Identified: Removal/Closure 2008-05455 Case Number: Release Quantity: 23.94 tons soils Facility City Number: Not reported

Detail As of 06/2020:

Name: EXXON MOBIL (FORMER SUNOCO STATION AND BP STATION)

Name 2: Not reported

Address: 264 SOUND BEACH AVENUE GREENWICH, CT 068701626 City, State, Zip:

Address 2: Not reported LUST Id: 3416 **UST Facility Id:** 9991 LUST Case Id: 31442

Lust Status: Lust Completed **Processing Status:** Not reported EPA Reportable: True Motor Fuel: False Diesel: False Gasoline: False Other: False Other Release: Not reported No Release: False

Leak: False Tank: False Piping: False Overfill: False Removal: False Incident Date: 10/07/1996 Entry Date: Not reported 9605138 Site Case Id: UST Site Id: 45

Cost Recovery Spill Case #: Not reported Old SITS Number: Not reported Case Log Id: Not reported

Monthly Report Id: 0 UST Owner Id: 6105 LUST Owner Id: Not reported UST Event Id: 3465 Contact Info: Not reported

Contact EMail: Not reported Site Contact City, St, Zip: UNKNOWN

Scott Beals (Sovereign Consulting Inc) 2nd Contact:

2nd Contact EMail: sbeals@sovcon.com 2nd Contact Address: 6 Glen Road 2nd Contact City, St, Zip: 97, CT 06482 2nd Contact Address 2: Not reported 2nd Contact City 2: Sandy Hook 2nd Contact Phone Number: 2032701007 2nd Contact Fax Number: 2032701102

Senior Project manager 2nd Contact Type:

Facility City Num:

Ben Timme (BDL ENVIRONMENTAL) Site Contact:

Site Contact Address: Not reported

MAP FINDINGS Map ID Direction

Distance Elevation

Site Database(s) **EPA ID Number** 

#### **BP GAS STATION (Continued)**

S104027668

**EDR ID Number** 

Site Contact Add 2: Not reported Not reported Site Contact City 2: Site Contact Phone: 8602630232 Site Contact Fax: Not reported Site Contact Type: Not reported Department Contact 1: Not reported Department Contact 2: Not reported Referral Source: Not reported Offsite Source: False Date Referred: Not reported Emergency: False Private Heating Fuel: True Commercial Heating Fuel: False Commercial HF < 2100 Gal.: False Commercial HF > 2100 Gal.: False Commercial HF - Size Unk: False No LUST Site: False Cost Recvry Prgm Candidate: False OCSRD Complete: True Follow Up Flag: False Alternate Water Supply: False Relocation: False Responsible Party: False

Responsible EMail: Not reported

ExxonMobil Oil Corporation Resp Party Name: Resp Party Address: 3225 Gallows Road Resp Party City, St, Zip: Fairfax, VA 220370002

Resp Party Town Number: Not reported Resp Party Phone: 7038463000 Resp Party Fax: Not reported Resp Party Name 2: Not reported Resp Party Address 2: Not reported Resp Party Phone 2: Not reported

Investigator Id: 22

Follow Update: Not reported Area Lextent: Not reported Annual Precipitation: Not reported Affected Population: Not reported Population Setting: Not reported **Ground Water Direction:** Not reported **Ground Water Gradient:** Not reported Hydro Basin: Not reported Drastic: Not reported Geo Setting: Not reported **Ground Water Classification:** GΑ

Receptor: Not reported **Ground Water Flow Direction:** Not reported Ground Water Depth: 6.8 - 7.2 ftbg Areas Of Concern: Not reported Free Product Inches: Not reported Fund Date: Not reported

Fund Planned: No Fund Obligated: No Fund Outlayed: No Fund Judgment: No Fund Recovered: No Cellar Borings: False

Direction Distance Elevation

ration Site Database(s) EPA ID Number

# **BP GAS STATION (Continued)**

S104027668

**EDR ID Number** 

Install Micro Wells: False Ground Water Sample: False Soil Sample: False Soil Gas: False Site Inspect: False Soil Excavate: False Geo Probe: False Survey: False Potable Well Sample: False Sample MWS: False **Ground Water Gauging:** False Soil Venting: False Active: False NOV Action: None NOV Issued: Not reported NOV Due: Not reported NOV Received: Not reported NOV Closed: Not reported NOV Disc Date: Not reported NOV Issued Date: Not reported NOV Compliance Sched: Not reported NOV Admin Order: Not reported NOV Referred To Ag: Not reported Stop All NOV Actions: False Release Invest Rpt: False DEP App Letter 1: False Correct Action Plan: False DEP App Letter 2: False Rem Sys Install: False Rem Sys Install Date: Not reported Closure Date: Not reported Rem Sys Monitoring Rpt: False **Qrtly Gwater Mon Rpts:** False Closure Req Rpt: False DEP Closure Letter: False Referred To: Not reported No Wells: Not reported

User Stamp: Allison Forrest/ForrestA

Date Stamp: 09/05/2012
Correspondence: Not reported
Environmental Impact: Not reported
FollowUp: Not reported

Lph Wells:

GW Comments: Site and surrounding property are serviced by public water.

Not reported

Location Desc: Not reported NOV Comments: Not reported Release Desc: Not reported

Running Comments: Spils Files, Cleanup Fund Files, Remediation Files, and LUST Files

Work Performed: 10/7/96: Removal of heating fuel and waste oil USTs.

Name: Not reported Name 2: Not reported

Address: 264 SOUND BEACH AVENUE

Address 2: Not reported City, State, Zip: GREENWICH, CT

LUST Case Id: 31442

Direction Distance

**EDR ID Number** Elevation Site Database(s) **EPA ID Number** 

#### **BP GAS STATION (Continued)**

S104027668

Release Date: 10/04/2011 57-9991 Site Case ID: Gasoline Substance: Release Source: Unknown Release Cause: Unknown Removal/Closure Release Identified: Case Number: 2011-06186 Release Quantity: 9.11 tons soils Facility City Number: Not reported

Detail As of 06/2020:

Name: EXXON MOBIL (FORMER SUNOCO STATION AND BP STATION)

Not reported Name 2:

264 SOUND BEACH AVENUE Address: GREENWICH, CT 068701626 City,State,Zip:

Address 2: Not reported LUST Id: 3416 **UST Facility Id:** 9991 LUST Case Id: 31442

Lust Status: Lust Completed **Processing Status:** Not reported EPA Reportable: True

Motor Fuel: False Diesel: False Gasoline: False False Other: Other Release: Not reported No Release: False Leak: False Tank: False Piping: False Overfill: False Removal: False Incident Date: 10/07/1996 Entry Date: Not reported Site Case Id: 9605138 UST Site Id: 45

Cost Recovery Spill Case #: Not reported Old SITS Number: Not reported Not reported Case Log Id: Monthly Report Id: 0

UST Owner Id: 6105 LUST Owner Id: Not reported UST Event Id: 3465 Contact Info: Not reported Contact EMail: Not reported UNKNOWN Site Contact City, St, Zip:

Scott Beals (Sovereign Consulting Inc) 2nd Contact:

2nd Contact EMail: sbeals@sovcon.com 6 Glen Road 2nd Contact Address: 2nd Contact City, St, Zip: 97, CT 06482 2nd Contact Address 2: Not reported 2nd Contact City 2: Sandy Hook 2nd Contact Phone Number: 2032701007 2nd Contact Fax Number: 2032701102

2nd Contact Type: Senior Project manager

Facility City Num:

Ben Timme (BDL ENVIRONMENTAL) Site Contact:

Distance Elevation Site

Site Database(s) EPA ID Number

# **BP GAS STATION (Continued)**

S104027668

**EDR ID Number** 

Site Contact Address: Not reported Site Contact Add 2: Not reported Site Contact City 2: Not reported Site Contact Phone: 8602630232 Site Contact Fax: Not reported Site Contact Type: Not reported Department Contact 1: Not reported Department Contact 2: Not reported Referral Source: Not reported Offsite Source: False Not reported Date Referred: Emergency: False Private Heating Fuel: True Commercial Heating Fuel: False Commercial HF < 2100 Gal.: False Commercial HF > 2100 Gal.: False Commercial HF - Size Unk: False No LUST Site: False Cost Recvry Prgm Candidate: False OCSRD Complete: True Follow Up Flag: False Alternate Water Supply: False Relocation: False Responsible Party: False

Responsible EMail: Not reported

Resp Party Name: ExxonMobil Oil Corporation
Resp Party Address: 3225 Gallows Road
Resp Party City, St, Zip: Fairfax, VA 220370002

Resp Party Town Number:
Resp Party Phone:
Resp Party Phone:
Resp Party Fax:
Resp Party Name 2:
Resp Party Address 2:
Resp Party Phone 2:
Not reported
Not reported
Not reported
Not reported

Investigator Id: 22

Follow Update: Not reported Area Lextent: Not reported Annual Precipitation: Not reported Affected Population: Not reported Population Setting: Not reported **Ground Water Direction:** Not reported **Ground Water Gradient:** Not reported Hydro Basin: Not reported Drastic: Not reported Geo Setting: Not reported

Ground Water Classification: GA

Receptor:
Ground Water Flow Direction:
Not reported
Ground Water Depth:
Areas Of Concern:
Free Product Inches:
Fund Date:
Not reported
Not reported
Not reported
Not reported

Fund Planned: No
Fund Obligated: No
Fund Outlayed: No
Fund Judgment: No
Fund Recovered: No

Direction Distance

Elevation Site Database(s) EPA ID Number

#### **BP GAS STATION (Continued)**

S104027668

**EDR ID Number** 

Cellar Borings: False Install Micro Wells: False Ground Water Sample: False Soil Sample: False Soil Gas: False Site Inspect: False Soil Excavate: False Geo Probe: False Survey: False Potable Well Sample: False Sample MWS: False Ground Water Gauging: False Soil Venting: False Active: False NOV Action: None NOV Issued: Not reported NOV Due: Not reported NOV Received: Not reported NOV Closed: Not reported NOV Disc Date: Not reported NOV Issued Date: Not reported NOV Compliance Sched: Not reported NOV Admin Order: Not reported NOV Referred To Ag: Not reported Stop All NOV Actions: False Release Invest Rpt: False DEP App Letter 1: False Correct Action Plan: False DEP App Letter 2: False Rem Sys Install: False Rem Sys Install Date: Not reported Closure Date: Not reported Rem Sys Monitoring Rpt: False **Qrtly Gwater Mon Rpts:** False False Closure Req Rpt: **DEP Closure Letter:** False Referred To: Not reported No Wells: Not reported Lph Wells: Not reported

User Stamp: Allison Forrest/ForrestA

Date Stamp: 09/05/2012
Correspondence: Not reported
Environmental Impact: Not reported
FollowUp: Not reported

GW Comments: Site and surrounding property are serviced by public water.

Location Desc: Not reported NOV Comments: Not reported Release Desc: Not reported

Running Comments: Spils Files, Cleanup Fund Files, Remediation Files, and LUST Files

Work Performed: 10/7/96: Removal of heating fuel and waste oil USTs.

Name: Not reported Name 2: Not reported

Address: 264 SOUND BEACH AVENUE

Address 2: Not reported City,State,Zip: GREENWICH, CT

Direction Distance

Elevation Site Database(s) EPA ID Number

# **BP GAS STATION (Continued)**

S104027668

**EDR ID Number** 

 LUST Case Id:
 31442

 Release Date:
 10/07/1996

 Site Case ID:
 57-9991

Substance: Waste Oil and Heating Fuel

Release Source: Tank

Release Cause: Physical or Mechanical Damage

Release Identified: Removal/Closure
Case Number: 0096-05138
Release Quantity: Unknown
Facility City Number: Not reported

Detail As of 06/2020:

Name: EXXON MOBIL (FORMER SUNOCO STATION AND BP STATION)

Name 2: Not reported

Address: 264 SOUND BEACH AVENUE City, State, Zip: GREENWICH, CT 068701626

Address 2: Not reported
LUST Id: 3416
UST Facility Id: 9991
LUST Case Id: 31442
Lust Status: Lust Completed

Processing Status: Not reported EPA Reportable: True Motor Fuel: False Diesel: False Gasoline: False Other: False Other Release: Not reported No Release: False Leak: False False Tank: Piping: False Overfill: False Removal: False Incident Date: 10/07/1996 Not reported Entry Date: 9605138 Site Case Id:

UST Site Id: 45
Cost Recovery Spill Case #: Not reported
Old SITS Number: Not reported
Case Log Id: Not reported
Monthly Report Id: 0

UST Owner Id: 6105

LUST Owner Id: Not reported

UST Event Id: 3465

Contact Info: Not reported

Contact EMail: Not reported

Site Contact City, St, Zip: UNKNOWN

2nd Contact: Scott Beals (Sovereign Consulting Inc)

2nd Contact EMail:sbeals@sovcon.com2nd Contact Address:6 Glen Road2nd Contact City,St,Zip:97, CT 064822nd Contact Address 2:Not reported2nd Contact City 2:Sandy Hook2nd Contact Phone Number:20327010072nd Contact Fax Number:2032701102

2nd Contact Type: Senior Project manager

Facility City Num: 57

MAP FINDINGS Map ID Direction

Distance Elevation

Site Database(s) **EPA ID Number** 

#### **BP GAS STATION (Continued)**

S104027668

**EDR ID Number** 

Site Contact: Ben Timme (BDL ENVIRONMENTAL)

Site Contact Address: Not reported Site Contact Add 2: Not reported Site Contact City 2: Not reported Site Contact Phone: 8602630232 Site Contact Fax: Not reported Site Contact Type: Not reported Department Contact 1: Not reported Department Contact 2: Not reported Referral Source: Not reported Offsite Source: False Date Referred: Not reported Emergency: False Private Heating Fuel: True Commercial Heating Fuel: False Commercial HF < 2100 Gal.: False Commercial HF > 2100 Gal.: False Commercial HF - Size Unk: False No LUST Site: False Cost Recvry Prgm Candidate: False OCSRD Complete: True Follow Up Flag: False Alternate Water Supply: False Relocation: False

Responsible Party: False Responsible EMail: Not reported

Resp Party Name: ExxonMobil Oil Corporation Resp Party Address: 3225 Gallows Road Resp Party City, St, Zip: Fairfax, VA 220370002

Resp Party Town Number: Not reported Resp Party Phone: 7038463000 Resp Party Fax: Not reported Resp Party Name 2: Not reported Resp Party Address 2: Not reported Resp Party Phone 2: Not reported

Investigator Id: 22

Follow Update: Not reported Area Lextent: Not reported Annual Precipitation: Not reported Affected Population: Not reported Population Setting: Not reported Ground Water Direction: Not reported **Ground Water Gradient:** Not reported Hydro Basin: Not reported Drastic: Not reported Geo Setting: Not reported

Ground Water Classification: GΑ

Receptor: Not reported **Ground Water Flow Direction:** Not reported 6.8 - 7.2 ftbg Ground Water Depth: Areas Of Concern: Not reported Free Product Inches: Not reported Not reported Fund Date:

Fund Planned: No Fund Obligated: No No Fund Outlaved: Fund Judgment: No

Direction Distance

**EDR ID Number** Elevation Site Database(s) **EPA ID Number** 

#### **BP GAS STATION (Continued)**

S104027668

Fund Recovered: No False Cellar Borings: Install Micro Wells: False Ground Water Sample: False Soil Sample: False Soil Gas: False Site Inspect: False Soil Excavate: False Geo Probe: False Survey: False Potable Well Sample: False Sample MWS: False Ground Water Gauging: False Soil Venting: False Active: False NOV Action: None NOV Issued: Not reported NOV Due: Not reported NOV Received: Not reported NOV Closed: Not reported NOV Disc Date: Not reported NOV Issued Date: Not reported NOV Compliance Sched: Not reported NOV Admin Order: Not reported NOV Referred To Ag: Not reported Stop All NOV Actions: False Release Invest Rpt: False DEP App Letter 1: False Correct Action Plan: False DEP App Letter 2: False Rem Sys Install: False Rem Sys Install Date: Not reported Closure Date: Not reported Rem Sys Monitoring Rpt: False **Qrtly Gwater Mon Rpts:** False Closure Req Rpt: False DEP Closure Letter: False Referred To: Not reported No Wells: Not reported Lph Wells: Not reported

User Stamp: Allison Forrest/ForrestA

Date Stamp: 09/05/2012 Correspondence: Not reported **Environmental Impact:** Not reported FollowUp: Not reported

GW Comments: Site and surrounding property are serviced by public water.

Location Desc: Not reported **NOV Comments:** Not reported Release Desc: Not reported

Running Comments: Spils Files, Cleanup Fund Files, Remediation Files, and LUST Files

Work Performed: 10/7/96: Removal of heating fuel and waste oil USTs.

SPILLS:

Name: Not reported

Address: 264 SOUND BEACH AVENUE

GREENWICH, CT City,State,Zip:

Direction Distance

Elevation Site Database(s) EPA ID Number

### **BP GAS STATION (Continued)**

S104027668

**EDR ID Number** 

Year of Database: 2008 Case Number: 200805455 Who Took Spill: 205

Assigned To:
Report Date:
Report Time:
Report Time:
Report Time:
Report Time:
Report Time:
Responded:
Report Time Responded:
Report Time Responded:
Report Time Responded:
Report Time:
Responded:
Report Time:
Repor

Media Info: Ground Water, and Other (subsurface soil)

Release Type: petroleum
Reported By: scott beals
Phone: 203 9470140
Representing: soverign consulting

Terminated: YES
Recovd (Total): 0
Total (Water): 0

Facility Status: CLOSED
Continuous Spill: False
Released Substance: GASOLINE
Qty: 0.00 (Gallons)

Emergency Measure: Two 3k ust's, and sheen on ground water.

2008-09-03 17:06:09

Water Body: Groundwater

Discharger: s2 group Jeffery Stewart

Telephone: Not reported Responsible Party: true RP Address 1: Not reported

RP City,St,Zip: CT Historic: False Waterbody: unknown

Time Stamp:

Sr Inspector: Cox, Michael At Inspctor: \*\*NO RESPONSE User Stamp: cguzman Not reported Comments: Action: Removed Tank Other Action: Not reported **DEP Dispatch** Agency ID: Other Agency: Not reported DEP Bureau: Not reported DEP Agency: Not reported

Cause ID: Inground Tank Failure

Other Cause: Not reported
Media ID: Ground Water
Other Media: Not reported
Media ID: Other

Other Media: subsurface soil
Class ID: Commercial
Other Class: Not reported
Release Type: petroleum
Other Release: Not reported
Waterbody: Groundwater
Other Wtrbody: Not reported

Name: Not reported

Address: 264 SOUND BEACH AVENUE

Direction Distance

**EDR ID Number** Elevation Site Database(s) **EPA ID Number** 

### **BP GAS STATION (Continued)**

S104027668

GREENWICH, CT City, State, Zip:

2008 Year of Database: 200805493 Case Number: Who Took Spill: 205

Assigned To: No Response 08/29/2008 Report Date: Report Time: 00:00 AM Date Release: 08/29/2008 Time Responded: 00:00 AM

Corrective Action Taken:Other (INVESTIGATING), and Investigated

Cause Info: Other (UNKNOWN-HISTORIC)

Media Info: **Ground Surface** Release Type: petroleum Reported By: SCOTT BEALS Phone: 203 9470140

Representing: SOVERIGN CONSULTANT

Terminated: YES Recovd (Total): 0 Total (Water):

CLOSED Facility Status: Continuous Spill: False

HYDRAULIC OIL Released Substance: 0.00 (Gallons) Qtv: **Emergency Measure:** Historic release.

Other (POSSIBLE GROUND WATER IMPACT) Water Body:

CT

Discharger: S2 GROUP Telephone: Not reported Responsible Party: true RP Address 1: Not reported

RP City,St,Zip: False Historic: Waterbody: N/A

Time Stamp: 2008-09-05 11:46:48 Sr Inspector: Cox, Michael \*\*NO RESPONSE At Inspctor: User Stamp: cguzman

Comments: Not reported

Action: Other

INVESTIGATING Other Action: Action: Investigated Other Action: Not reported **DEP** Dispatch Agency ID: Other Agency: Not reported DEP Bureau: Not reported DEP Agency: Not reported

Cause ID: Other

Other Cause: **UNKNOWN-HISTORIC** Media ID: **Ground Surface** Other Media: Not reported Class ID: Commercial Other Class: Not reported Release Type: petroleum Other Release: Not reported

Waterbody: Other

POSSIBLE GROUND WATER IMPACT Other Wtrbody:

Name: Not reported

Direction Distance

**EDR ID Number** Elevation Site Database(s) **EPA ID Number** 

### **BP GAS STATION (Continued)**

S104027668

Address: 264 SOUND BEACH AVE.

GREENWICH, CT City,State,Zip:

Year of Database: 1998 Case Number: 9802078 Who Took Spill: 202 Wofford, Ron Assigned To:

Report Date: 04/08/1998 Report Time: 00:00 AM Date Release: 04/08/1998 Time Responded: 00:00 AM Corrective Action Taken:Not reported Not reported Cause Info: Ground Surface Media Info: Release Type: petroleum Reported By: ben timme 203 2630232 Phone: Representing: bdl environmental

Terminated: YES Recovd (Total): 0 0 Total (Water): Facility Status: Closed Continuous Spill: False

Released Substance: MOTOR VEHICLE FLUIDS

Qty: 0.00 (Gallons)

**Emergency Measure:** 2 ft free oil and 1 inch gas found when testing soil on forclosed

property, case number 96-05138

Water Body: Not reported Discharger: Not reported Not reported Telephone: Responsible Party: Not reported RP Address 1: Not reported

RP City,St,Zip: CT Historic: False Waterbody: Not reported 1998-09-09 09:16:13 Time Stamp: MOSBACK, BOB Sr Inspector: Wofford, Ron At Inspctor: User Stamp: Not reported Comments: Not reported Agency ID: **DEP Dispatch** Other Agency: Not reported DEP Bureau: Not reported **DEP Agency:** Not reported Media ID: **Ground Surface** Other Media: Not reported Class ID: Commercial Other Class: Not reported Release Type: petroleum

# CPCS:

Other Release:

Name: **BP GAS STATION** 264 SOUND BEACH AVE. Address: City,State,Zip: GREENWICH, CT 06830

Not reported

Site Type: LUST Lust Status code:

Lust Status: Cleanup Initiated

Direction Distance

**EDR ID Number** Elevation Site Database(s) **EPA ID Number** 

### **BP GAS STATION (Continued)**

S104027668

PTP Form: Not reported Program: Not reported

Spill Report Id: 96-05138 Spill Report 96-05138 States That 1x550 Gal. Comments:

Fuel Oil And 1x550 Waste Oil And Contaminated Soil Were Removed From

The Subject Property On 10/7/96.

Leaking Underground Storage Tanks Rem. Started Site Type Definition:

**B37 OLD GREENWICH AUTO SERVICE** NY MANIFEST S107737977 **ENE 264 SOUND BEACH AVENUE** N/A

**OLD GREENWICH, CT 06870** < 1/8

0.030 mi.

159 ft. Site 17 of 19 in cluster B

Relative: NY MANIFEST: Higher

OLD GREENWICH AUTO SERVICE Name: Address: 264 SOUND BEACH AVENUE Actual: City,State,Zip: OLD GREENWICH, CT 06870 15 ft.

Country: USA

CTP036981330 EPA ID: Not reported Facility Status:

264 SOUND BEACH AVENUE Location Address 1:

Code: ΒP

Location Address 2: Not reported Not reported Total Tanks: Location City: **OLD GREENWICH** 

Location State: CT Location Zip: 06870 Location Zip 4: Not reported

NY MANIFEST:

EPAID: CTP036981330

Mailing Name: OLD GREENWICH AUTO SERVICE

Mailing Contact: JIM

264 SOUND BEACH AVENUE Mailing Address 1:

Mailing Address 2: Not reported Mailing City: OLD GREENWICH

Mailing State: CT Mailing Zip: 06870 Mailing Zip 4: Not reported Mailing Country: USA

Mailing Phone: 2036981330

NY MANIFEST:

Document ID: Not reported Manifest Status: Not reported seq: Not reported Year: 2018

Trans1 State ID: TXR000050930 Trans2 State ID: Not reported Generator Ship Date: 07/14/2006 Trans1 Recv Date: 07/14/2006 Trans2 Recv Date: Not reported TSD Site Recy Date: 07/18/2006 Part A Recy Date: Not reported Part B Recv Date: Not reported CTP036981330 Generator EPA ID: Trans1 EPA ID: Not reported Trans2 EPA ID: Not reported

Direction Distance

**EDR ID Number** Elevation Site Database(s) **EPA ID Number** 

### **OLD GREENWICH AUTO SERVICE (Continued)**

S107737977

TSDF ID 1: NYD000708198 TSDF ID 2: Not reported Manifest Tracking Number: NYC7822743

Import Indicator: Ν **Export Indicator:** Ν Discr Quantity Indicator: Ν Discr Type Indicator: Ν Discr Residue Indicator: Ν Discr Partial Reject Indicator: Ν Discr Full Reject Indicator: Ν

Manifest Ref Number: Not reported Alt Facility RCRA ID: Not reported Alt Facility Sign Date: Not reported MGMT Method Type Code: Not reported Waste Code: Not reported

Quantity: 8

Units: G - Gallons (liquids only)\* (8.3 pounds)

Number of Containers:

Container Type: DM - Metal drums, barrels

Handling Method: R Material recovery of more than 75 percent of the total material.

Specific Gravity:

Waste Code: D001 Waste Code 1 2: Not reported Waste Code 1\_3: Not reported Waste Code 1\_4: Not reported Waste Code 1\_5: Not reported Waste Code 1\_6: Not reported

**B38** J & S CLEANERS CORP RCRA-VSQG 1004681568 NE 256 SOUND BEACH AVE **FINDS** CTD983884982

0.035 mi.

< 1/8

187 ft. Site 18 of 19 in cluster B

**OLD GREENWICH, CT 06870** 

Relative: RCRA Listings:

Higher Date Form Received by Agency: 19910919

J & S CLEANERS CORP Handler Name: Actual:

Handler Address: 256 SOUND BEACH AVE 14 ft. OLD GREENWICH, CT 06870 Handler City, State, Zip:

EPA ID: CTD983884982 Contact Name: KIM HWANSUK

256 SOUND BEACH AVE Contact Address: Contact City, State, Zip: OLD GREENWICH, CT 06870

Contact Telephone: 203-637-9752 Contact Fax: Not reported Contact Email: Not reported Contact Title: Not reported EPA Region: 01 Land Type: Private

Conditionally Exempt Small Quantity Generator Federal Waste Generator Description:

Non-Notifier: Not reported Biennial Report Cycle: Not reported

**ECHO** NY MANIFEST

Map ID MAP FINDINGS
Direction

Distance Elevation Site

n Site Database(s) EPA ID Number

### J & S CLEANERS CORP (Continued)

1004681568

**EDR ID Number** 

Accessibility: Not reported
Active Site Indicator: Handler Activities
State District Owner: Not reported
State District: Not reported

Mailing Address: SOUND BEACH AVE

Mailing City, State, Zip: OLD GREENWICH, CT 06870

Owner Name: KIM HWANSUK

Owner Type: Private
Operator Name: Not reported

Operator Type: Not reported

Short-Term Generator Activity: No Importer Activity: No Mixed Waste Generator: No Transporter Activity: No Transfer Facility Activity: No Recycler Activity with Storage: No Small Quantity On-Site Burner Exemption: Nο Smelting Melting and Refining Furnace Exemption: No **Underground Injection Control:** No Off-Site Waste Receipt: No Universal Waste Indicator: No Universal Waste Destination Facility: No Federal Universal Waste: No

Active Site Fed-Reg Treatment Storage and Disposal Facility:
Active Site Converter Treatment storage and Disposal Facility:
Active Site State-Reg Treatment Storage and Disposal Facility:
Not reported
Not reported

Active Site State-Reg Handler:

Federal Facility Indicator: Not reported

Hazardous Secondary Material Indicator: NN

Sub-Part K Indicator: Not reported

Commercial TSD Indicator: No

Treatment Storage and Disposal Type: Not reported 2018 GPRA Permit Baseline: Not on the Baseline 2018 GPRA Renewals Baseline: Not on the Baseline Permit Renewals Workload Universe: Not reported Permit Workload Universe: Not reported Permit Progress Universe: Not reported Post-Closure Workload Universe: Not reported Closure Workload Universe: Not reported

202 GPRA Corrective Action Baseline:

Corrective Action Workload Universe:

No Subject to Corrective Action Universe:

No Non-TSDFs Where RCRA CA has Been Imposed Universe:

TSDFs Potentially Subject to CA Under 3004 (u)/(v) Universe:

TSDFs Only Subject to CA under Discretionary Auth Universe:

No

Corrective Action Priority Ranking: No NCAPS ranking

Environmental Control Indicator:

Institutional Control Indicator:

No
Human Exposure Controls Indicator:

N/A
Groundwater Controls Indicator:

N/A

Operating TSDF Universe:

Full Enforcement Universe:

Not reported
Not reported

Significant Non-Complier Universe: No Unaddressed Significant Non-Complier Universe: No Addressed Significant Non-Complier Universe: No Significant Non-Complier With a Compliance Schedule Universe: No

Financial Assurance Required: Not reported

Distance

Elevation Site Database(s) EPA ID Number

J & S CLEANERS CORP (Continued)

1004681568

**EDR ID Number** 

Handler Date of Last Change:

Recognized Trader-Importer:

No
Recognized Trader-Exporter:

No
Importer of Spent Lead Acid Batteries:

No
Exporter of Spent Lead Acid Batteries:

No

Recycler Activity Without Storage: Not reported Manifest Broker: Not reported

Sub-Part P Indicator: No

Hazardous Waste Summary:

Waste Code: F002

Waste Description: THE FOLLOWING SPENT HALOGENATED SOLVENTS: TETRACHLOROETHYLENE,

METHYLENE CHLORIDE, TRICHLOROETHYLENE, 1,1,1-TRICHLOROETHANE,

CHLOROBENZENE, 1,1,2-TRICHLORO-1,2,2-TRIFLUOROETHANE,

ORTHO-DICHLOROBENZENE, TRICHLOROFLUOROMETHANE, AND 1,1,2,

TRICHLOROETHANE; ALL SPENT SOLVENT MIXTURES/BLENDS CONTAINING, BEFORE USE, A TOTAL OF TEN PERCENT OR MORE (BY VOLUME) OF ONE OR MORE OF THE ABOVE HALOGENATED SOLVENTS OR THOSE SOLVENTS LISTED IN F001, F004, AND F005; AND STILL BOTTOMS FROM THE RECOVERY OF THESE SPENT SOLVENTS AND

SPENT SOLVENT MIXTURES.

Handler - Owner Operator:

Owner/Operator Indicator: Owner

Owner/Operator Name: KIM HWANSUK

Legal Status: Private
Date Became Current: Not reported
Date Ended Current: Not reported

Owner/Operator Address: 256 SOUND BEACH AVE
Owner/Operator City, State, Zip: OLD GREENWICH, CT 06870

Owner/Operator Telephone: 203-637-9752
Owner/Operator Telephone Ext: Not reported
Owner/Operator Fax: Not reported
Owner/Operator Email: Not reported

Historic Generators:

Receive Date: 19910919

Handler Name: J & S CLEANERS CORP

Federal Waste Generator Description: Conditionally Exempt Small Quantity Generator

State District Owner: Not reported

Large Quantity Handler of Universal Waste: No Recognized Trader Importer: No Recognized Trader Exporter: No Spent Lead Acid Battery Importer: No Spent Lead Acid Battery Exporter: No Current Record: Yes

Non Storage Recycler Activity:

Electronic Manifest Broker:

Not reported

Not reported

List of NAICS Codes and Descriptions:

NAICS Codes: No NAICS Codes Found

Facility Has Received Notices of Violations:

Violations: No Violations Found

Direction Distance

Elevation Site Database(s) **EPA ID Number** 

### J & S CLEANERS CORP (Continued)

1004681568

**EDR ID Number** 

**Evaluation Action Summary:** 

No Evaluations Found **Evaluations:** 

FINDS:

Registry ID: 110002491483

Click Here for FRS Facility Detail Report:

Environmental Interest/Information System:

RCRAInfo is a national information system that supports the Resource Conservation and Recovery Act (RCRA) program through the tracking of events and activities related to facilities that generate, transport, and treat, store, or dispose of hazardous waste. RCRAInfo allows RCRA program staff to track the notification, permit, compliance, and corrective action activities required under RCRA.

Click this hyperlink while viewing on your computer to access additional FINDS: detail in the EDR Site Report.

ECHO:

Envid: 1004681568 Registry ID: 110002491483

DFR URL: http://echo.epa.gov/detailed-facility-report?fid=110002491483

J & S CLEANERS CORP Name: 256 SOUND BEACH AVE Address: City,State,Zip: OLD GREENWICH, CT 06870

NY MANIFEST:

LOCAL CLEANERS & TAILORS Name: Address: 256 SOUND BEACH AVE City,State,Zip: OLD GREENWICH, CT 06870

Country: USA

EPA ID: CTD983884982 Facility Status: Not reported

256 SOUND BEACH AVENUE Location Address 1:

Code:

Location Address 2: Not reported Total Tanks: Not reported **OLD GREENWICH** Location City:

Location State: CT Location Zip: 06870 Location Zip 4: Not reported

NY MANIFEST:

EPAID: CTD983884982

Mailing Name: **LOCAL CLEANERS & TAILORS** Mailing Contact: **HWAN SUK KIM** Mailing Address 1: 256 SOUND BEACH AVENUE

Mailing Address 2: Not reported

Mailing City: **OLD GREENWICH** 

Mailing State: Mailing Zip: 06870 Mailing Zip 4: Not reported Mailing Country: USA Mailing Phone: 2036379752

Direction Distance

**EDR ID Number** Elevation Site Database(s) **EPA ID Number** 

**B39** J & S CLEANERS CORP **CT MANIFEST** S128656465 NE 256 SOUND BEACH AVE N/A

< 1/8 **OLD GREENWICH, CT 06870** 

0.035 mi.

187 ft. Site 19 of 19 in cluster B

Relative: CT MANIFEST: Higher Name:

J & S CLEANERS CORP Address: 256 SOUND BEACH AVE Actual: City,State,Zip: OLD GREENWICH, CT 06870 14 ft.

Phone: Not reported Country: Not reported Manifest ID: NYC2631701 EPA ID: CTD983884982

Hazardous Waste Manifest:

Year: 2017

Manifest: 005925086SKS CTD983884982 EPA ID: Generator Mailing Address: Not reported Generator City, State, Zip: Not reported Discrepancies: Not reported Date Shipped: 2017-11-05 Date Received: Not reported Transporter 2 Date: Not reported TSDF EPA ID: Not reported TSDF Name: Not reported TSDF Address: Not reported TSDF City,State,Zip: Not reported TSDF Country: Not reported Transporter EPA ID: Not reported Transporter Name: Not reported Transporter Address: Not reported Transporter City, State, Zip: Not reported Transporter Country: Not reported Transporter 2 EPA ID: Not reported Transporter 2 Name: Not reported Transporter 2 Address: Not reported Transporter 2 City, State, Zip: Not reported Transporter 2 Country: Not reported US DOT Description: Not reported Number of Containers: Not reported Not reported Container Type:

Quantity/Weight/Volume:

Batch Number: Not reported **EPA Waste Codes:** - Not reported Not reported Copies: Alternate Facility Name: Not reported Alternate Facility Address: Not reported Alternate Facility State: Not reported Alternate Facility Date: Not reported

Year: 2017

Manifest: 005925183SKS EPA ID: CTD983884982 Generator Mailing Address: Not reported Generator City, State, Zip: Not reported Discrepancies: Not reported Date Shipped: 2017-10-05

Direction Distance Elevation

Site Database(s) EPA ID Number

### J & S CLEANERS CORP (Continued)

S128656465

**EDR ID Number** 

Date Received: Not reported Transporter 2 Date: Not reported TSDF EPA ID: Not reported TSDF Name: Not reported TSDF Address: Not reported TSDF City, State, Zip: Not reported TSDF Country: Not reported Transporter EPA ID: Not reported Transporter Name: Not reported Transporter Address: Not reported Transporter City, State, Zip: Not reported Transporter Country: Not reported Transporter 2 EPA ID: Not reported Transporter 2 Name: Not reported Transporter 2 Address: Not reported Transporter 2 City, State, Zip: Not reported Not reported Transporter 2 Country: US DOT Description: Not reported Number of Containers: Not reported Container Type: Not reported Quantity/Weight/Volume:

Batch Number:

EPA Waste Codes:

Copies:

Alternate Facility Name:

Alternate Facility Address:

Not reported

Year: 2015

006869282FLE Manifest: EPA ID: CTD983884982 Generator Mailing Address: Not reported Generator City, State, Zip: Not reported Discrepancies: Not reported Date Shipped: 2015-07-15 Date Received: Not reported Transporter 2 Date: Not reported TSDF EPA ID: Not reported TSDF Name: Not reported TSDF Address: Not reported TSDF City,State,Zip: Not reported TSDF Country: Not reported Transporter EPA ID: Not reported Transporter Name: Not reported Transporter Address: Not reported Transporter City, State, Zip: Not reported Transporter Country: Not reported Transporter 2 EPA ID: Not reported Transporter 2 Name: Not reported Transporter 2 Address: Not reported Transporter 2 City, State, Zip: Not reported Transporter 2 Country: Not reported US DOT Description: Not reported Number of Containers: Not reported Container Type: Not reported

Quantity/Weight/Volume:

Direction Distance Elevation

ion Site Database(s) EPA ID Number

### J & S CLEANERS CORP (Continued)

S128656465

**EDR ID Number** 

Batch Number:

EPA Waste Codes:

Copies:

Alternate Facility Name:

Alternate Facility Address:

Alternate Facility State:

Alternate Facility Date:

Not reported

Not reported

Not reported

Not reported

Not reported

Year: 2013

Manifest: 003867482SKS EPA ID: CTD983884982 Generator Mailing Address: Not reported Generator City, State, Zip: Not reported Discrepancies: Not reported Date Shipped: 2013-04-30 Date Received: Not reported Transporter 2 Date: Not reported TSDF EPA ID: Not reported TSDF Name: Not reported TSDF Address: Not reported TSDF City,State,Zip: Not reported TSDF Country: Not reported Transporter EPA ID: Not reported Transporter Name: Not reported Transporter Address: Not reported Transporter City, State, Zip: Not reported Transporter Country: Not reported Transporter 2 EPA ID: Not reported Transporter 2 Name: Not reported Not reported Transporter 2 Address: Transporter 2 City, State, Zip: Not reported Transporter 2 Country: Not reported US DOT Description: Not reported Number of Containers: Not reported Container Type: Not reported

Quantity/Weight/Volume: /
Batch Number: Not reported
EPA Waste Codes: - Not reported
Copies: Not reported
Alternate Facility Name: Not reported
Alternate Facility Address: Not reported
Alternate Facility State: Not reported
Alternate Facility Date: Not reported

Year: 2012

003006405SKS Manifest: EPA ID: CTD983884982 Generator Mailing Address: Not reported Generator City, State, Zip: Not reported Discrepancies: Not reported Date Shipped: 2012-01-09 Date Received: Not reported Transporter 2 Date: Not reported TSDF EPA ID: Not reported Not reported TSDF Name: TSDF Address: Not reported TSDF City, State, Zip: Not reported

Direction Distance Elevation

**EDR ID Number** Site Database(s) **EPA ID Number** 

### J & S CLEANERS CORP (Continued)

S128656465

TSDF Country: Not reported Transporter EPA ID: Not reported Transporter Name: Not reported Transporter Address: Not reported Transporter City, State, Zip: Not reported Transporter Country: Not reported Transporter 2 EPA ID: Not reported Transporter 2 Name: Not reported Not reported Transporter 2 Address: Transporter 2 City, State, Zip: Not reported Transporter 2 Country: Not reported US DOT Description: Not reported Number of Containers: Not reported Container Type: Not reported

Quantity/Weight/Volume:

Batch Number: Not reported **EPA Waste Codes:** - Not reported Copies: Not reported Alternate Facility Name: Not reported Alternate Facility Address: Not reported Alternate Facility State: Not reported Alternate Facility Date: Not reported

Year: 2010

Manifest: 002486984SKS EPA ID: CTD983884982 Generator Mailing Address: Not reported Generator City, State, Zip: Not reported Discrepancies: Not reported Date Shipped: 2010-05-19 Date Received: Not reported Transporter 2 Date: Not reported TSDF EPA ID: Not reported TSDF Name: Not reported TSDF Address: Not reported TSDF City,State,Zip: Not reported TSDF Country: Not reported Transporter EPA ID: Not reported Transporter Name: Not reported Transporter Address: Not reported Transporter City, State, Zip: Not reported Transporter Country: Not reported Transporter 2 EPA ID: Not reported Transporter 2 Name: Not reported Transporter 2 Address: Not reported Transporter 2 City, State, Zip: Not reported Transporter 2 Country: Not reported US DOT Description: Not reported Number of Containers: Not reported Not reported Container Type:

Quantity/Weight/Volume: Batch Number: Not reported **EPA Waste Codes:** - Not reported Copies: Not reported Alternate Facility Name: Not reported Alternate Facility Address: Not reported Alternate Facility State: Not reported

Direction Distance

Elevation Site Database(s) EPA ID Number

### J & S CLEANERS CORP (Continued)

S128656465

**EDR ID Number** 

Alternate Facility Date: Not reported

Year: 2008

 Manifest:
 000983652SKS

 EPA ID:
 CTD983884982

Generator Mailing Address: 256 SOUND BEACH AVE Generator City, State, Zip: OLD GREENWICH, CT 06870

Discrepancies: Not reported
Date Shipped: 2008-02-15
Date Received: 2008-02-28
Transporter 2 Date: 2008-02-22
TSDF EPA ID: OHD980587364

TSDF Name: SAFETY KLEEN SYSTEMS INC (HEBRON OH)

TSDF Address: Not reported TSDF City,State,Zip: HEBRON, OH

TSDF Country: USA

Transporter EPA ID: TXR000050930

Transporter Name: SAFETY-KLEEN SYSTEMS C/O JJ KELLER & ASSOC

Transporter Address: 3003 W BREEZEWOOD LA PO BOX 368

Transporter City, State, Zip: NEENAH, WI 54957-Transporter Country: USA

Transporter 2 EPA ID: OKD981588791

Transporter 2 Name: TRIAD TRANSPORT INC

Transporter 2 Address: PO BOX 818

Transporter 2 City, State, Zip: MCALESTER, OK 74502

Transporter 2 Country: USA

US DOT Description: TOXIC LIQUIDS, ORGANIC, N.O.S.

Number of Containers: 2
Container Type: DF
Quantity/Weight/Volume: 300/P
Batch Number: 849

EPA Waste Codes: D007, D039, D040, F002 - Not reported

Copies: 1

Alternate Facility Name:

Alternate Facility Address:

Alternate Facility State:

Alternate Facility State:

Alternate Facility Date:

Not reported

Not reported

Year: 2007

 Manifest:
 000377556SKS

 EPA ID:
 CTD983884982

Generator Mailing Address: HWANSUK KIM 256 SOUND BEAC Generator City, State, Zip: OLD GREENWICH, CT 06870

Discrepancies: Not reported
Date Shipped: 2007-02-15
Date Received: 2007-02-21
Transporter 2 Date: 2007-02-20
TSDF EPA ID: OHD980587364

TSDF Name: SAFETY-KLEEN SYSTEMS INC

TSDF Address: 581 MILLIKEN DR SE TSDF City, State, Zip: HEBRON, OH 43025

TSDF Country: USA

Transporter EPA ID: TXR000050930

Transporter Name: SAFETY-KLEEN SYSTEMS INC

Transporter Address: Not reported

Transporter City,State,Zip: CT
Transporter Country: USA

Direction Distance

Elevation Site Database(s) EPA ID Number

### J & S CLEANERS CORP (Continued)

S128656465

**EDR ID Number** 

Transporter 2 EPA ID: NJD071629976

Transporter 2 Name: S J TRANSPORTATION CO INC

Transporter 2 Address: Not reported

Transporter 2 City,State,Zip: CT
Transporter 2 Country: USA

US DOT Description: TOXIC LIQUID, ORGANIC, N.O.S.

Number of Containers: 002
Container Type: DF
Quantity/Weight/Volume: 120/P
Batch Number: 631

EPA Waste Codes: F002 - THE FOLLOWING SPENT HALOGENATED SOLVENTS: TETRACHLOROETHYLENE,

METHYLENE CHLORIDE, TRICHLOROETHYLENE, 1,1,1-TRICHLOROETHANE,

CHLOROBENZENE, 1,1,2-TRICHLORO-1,2,2-TRIFLUOROETHANE,

ORTHO-DICHLOROBENZENE, TRICHLOROFLUOROMETHANE, AND 1,1,2,

TRICHLOROETHANE; ALL SPENT SOLVENT MIXTURES/BLENDS CONTAINING, BEFORE USE, A TOTAL OF TEN PERCENT OR MORE (BY VOLUME) OF ONE OR MORE OF THE ABOVE HALOGENATED SOLVENTS OR THOSE SOLVENTS LISTED IN F001, F004, AND F005; AND STILL BOTTOMS FROM THE RECOVERY OF THESE SPENT SOLVENTS AND

SPENT SOLVENT MIXTURES.

Copies: 1

Alternate Facility Name:
Alternate Facility Address:
Alternate Facility State:
Alternate Facility Date:
Not reported
Not reported
Not reported

Year: 2007

Manifest: 000817627SKS EPA ID: CTD983884982

Generator Mailing Address: HWANSUK KIM 256 SOUND BEAC Generator City,State,Zip: OLD GREENWICH, CT 06870

Discrepancies: Not reported
Date Shipped: 2007-11-20
Date Received: 2007-12-04
Transporter 2 Date: 2007-12-03
TSDF EPA ID: OHD980587364

TSDF Name: SAFETY-KLEEN SYSTEMS INC

TSDF Address: 581 MILLIKEN DR SE TSDF City,State,Zip: HEBRON, OH 43025

TSDF Country: USA

Transporter EPA ID: TXR000050930

Transporter Name: SAFETY-KLEEN SYSTEMS INC

Transporter Address: Not reported Transporter City,State,Zip: CT Transporter Country: USA

Transporter 2 EPA ID: OKD981588791

Transporter 2 Name: TRIAD TRANSPORT INC.

Transporter 2 Address:

Transporter 2 City, State, Zip:

Transporter 2 Country:

USA

US DOT Description: TOXIC LIQUID, ORGANIC, N.O.S.

Number of Containers: 001
Container Type: DF
Quantity/Weight/Volume: 150/P
Batch Number: 820

EPA Waste Codes: F002 - THE FOLLOWING SPENT HALOGENATED SOLVENTS: TETRACHLOROETHYLENE,

METHYLENE CHLORIDE, TRICHLOROETHYLENE, 1,1,1-TRICHLOROETHANE,

CHLOROBENZENE, 1,1,2-TRICHLORO-1,2,2-TRIFLUOROETHANE,

Direction Distance

**EDR ID Number** Elevation Site **EPA ID Number** Database(s)

### J & S CLEANERS CORP (Continued)

#### S128656465

ORTHO-DICHLOROBENZENE, TRICHLOROFLUOROMETHANE, AND 1,1,2, TRICHLOROETHANE; ALL SPENT SOLVENT MIXTURES/BLENDS CONTAINING, BEFORE USE, A TOTAL OF TEN PERCENT OR MORE (BY VOLUME) OF ONE OR MORE OF THE ABOVE HALOGENATED SOLVENTS OR THOSE SOLVENTS LISTED IN F001, F004, AND F005; AND STILL BOTTOMS FROM THE RECOVERY OF THESE SPENT SOLVENTS AND

SPENT SOLVENT MIXTURES.

Copies:

Alternate Facility Name: Not reported Alternate Facility Address: Not reported Alternate Facility State: Not reported Alternate Facility Date: Not reported

Year: 2007

Manifest: 000817627SKS EPA ID: CTD983884982

Generator Mailing Address: HWANSUK KIM 256 SOUND BEAC Generator City, State, Zip: OLD GREENWICH, CT 06870

Discrepancies: Not reported Date Shipped: 2007-11-20 Date Received: 2007-12-04 Transporter 2 Date: 2007-12-03 TSDF EPA ID: OHD980587364

TSDF Name: SAFETY-KLEEN SYSTEMS INC

TSDF Address: 581 MILLIKEN DR SE TSDF City,State,Zip: HEBRON, OH 43025

**TSDF Country:** USA

Transporter EPA ID: TXR000050930

Transporter Name: SAFETY-KLEEN SYSTEMS INC

Transporter Address: Not reported Transporter City, State, Zip: CT Transporter Country: USA

Transporter 2 EPA ID: OKD981588791

Transporter 2 Name: TRIAD TRANSPORT INC.

Transporter 2 Address: Not reported

Transporter 2 City, State, Zip: CT Transporter 2 Country: USA

US DOT Description: TOXIC LIQUID, ORGANIC, N.O.S.

Number of Containers: 001 Container Type: DF Quantity/Weight/Volume: 60/P Batch Number: 820

**EPA Waste Codes:** F002 - THE FOLLOWING SPENT HALOGENATED SOLVENTS: TETRACHLOROETHYLENE,

METHYLENE CHLORIDE, TRICHLOROETHYLENE, 1,1,1-TRICHLOROETHANE,

CHLOROBENZENE, 1,1,2-TRICHLORO-1,2,2-TRIFLUOROETHANE,

ORTHO-DICHLOROBENZENE, TRICHLOROFLUOROMETHANE, AND 1,1,2,

TRICHLOROETHANE; ALL SPENT SOLVENT MIXTURES/BLENDS CONTAINING, BEFORE USE, A TOTAL OF TEN PERCENT OR MORE (BY VOLUME) OF ONE OR MORE OF THE ABOVE HALOGENATED SOLVENTS OR THOSE SOLVENTS LISTED IN F001, F004, AND F005; AND STILL BOTTOMS FROM THE RECOVERY OF THESE SPENT SOLVENTS AND

SPENT SOLVENT MIXTURES.

Copies:

Alternate Facility Name: Not reported Alternate Facility Address: Not reported Alternate Facility State: Not reported Alternate Facility Date: Not reported

Year: 2007

Direction Distance

**EDR ID Number** Elevation Site Database(s) **EPA ID Number** 

### J & S CLEANERS CORP (Continued)

S128656465

Manifest: 000377556SKS EPA ID: CTD983884982

Generator Mailing Address: HWANSUK KIM 256 SOUND BEAC Generator City, State, Zip: OLD GREENWICH, CT 06870

Discrepancies: Not reported Date Shipped: 2007-02-15 Date Received: 2007-02-21 Transporter 2 Date: 2007-02-20 TSDF EPA ID: OHD980587364

TSDF Name: SAFETY-KLEEN SYSTEMS INC

TSDF Address: 581 MILLIKEN DR SE TSDF City, State, Zip: HEBRON, OH 43025

TSDF Country: USA

Transporter EPA ID: TXR000050930

Transporter Name: SAFETY-KLEEN SYSTEMS INC

Transporter Address: Not reported Transporter City, State, Zip: CT Transporter Country: USA

Transporter 2 EPA ID: NJD071629976

S J TRANSPORTATION CO INC Transporter 2 Name:

Transporter 2 Address: Not reported Transporter 2 City, State, Zip: CT Transporter 2 Country: USA

US DOT Description: TOXIC LIQUID, ORGANIC, N.O.S.

Number of Containers: 002 Container Type: DF Quantity/Weight/Volume: 300/P Batch Number:

F002 - THE FOLLOWING SPENT HALOGENATED SOLVENTS: TETRACHLOROETHYLENE, **EPA Waste Codes:** 

METHYLENE CHLORIDE, TRICHLOROETHYLENE, 1,1,1-TRICHLOROETHANE,

CHLOROBENZENE, 1,1,2-TRICHLORO-1,2,2-TRIFLUOROETHANE,

ORTHO-DICHLOROBENZENE, TRICHLOROFLUOROMETHANE, AND 1,1,2,

TRICHLOROETHANE: ALL SPENT SOLVENT MIXTURES/BLENDS CONTAINING, BEFORE USE, A TOTAL OF TEN PERCENT OR MORE (BY VOLUME) OF ONE OR MORE OF THE ABOVE HALOGENATED SOLVENTS OR THOSE SOLVENTS LISTED IN F001, F004, AND F005: AND STILL BOTTOMS FROM THE RECOVERY OF THESE SPENT SOLVENTS AND

SPENT SOLVENT MIXTURES.

Copies:

Alternate Facility Name: Not reported Not reported Alternate Facility Address: Alternate Facility State: Not reported Alternate Facility Date: Not reported

**DEEP Document:** 

2017 Year:

CTD983884982 EPA ID: Statuory Program: Hazardous Waste **Document Number:** 005925086SKS

Document: Hazardous Waste Manifest

File Type: Written Text

Reference ID: Ref ID: 005925086SKS Alt ID: CTD983884982

Click Here to view the image from agency website:

Year: 2017

EPA ID: CTD983884982 Statuory Program: Hazardous Waste

Direction Distance

**EDR ID Number** Elevation Site Database(s) **EPA ID Number** 

J & S CLEANERS CORP (Continued)

S128656465

S123806860

N/A

CT SPILLS

**CT MANIFEST** 

**Document Number:** 005925183SKS

Document: Hazardous Waste Manifest

File Type: Written Text

Reference ID: Ref ID: 005925183SKS Alt ID: CTD983884982

Click Here to view the image from agency website:

Year: 2012

EPA ID: CTD983884982 Statuory Program: Hazardous Waste 003006405SKS **Document Number:** 

Document: Hazardous Waste Manifest

File Type: Written Text

Reference ID: Ref ID: 003006405SKS Alt ID: CTD983884982

Click Here to view the image from agency website:

D40 CVS01898 225 SOUND BEACH AVENUE NNE

**GREENWICH, CT** < 1/8

0.047 mi.

250 ft. Site 1 of 3 in cluster D

SPILLS: Relative:

Higher Name: Not reported

Address: 225 SOUND BEACH AVE REAR OF CVS Actual:

City, State, Zip: GREENWICH, CT 9 ft.

Year of Database: 2019 201901832 Case Number: Who Took Spill: 205

Assigned To: Liano, Mark Report Date: 04/23/2019 Report Time: 14:00 AM Date Release: 04/23/2019 Time Responded: 14:00 AM Corrective Action Taken:Contained Cause Info: Other (unk) Media Info: Other (parking lot) petroleum Release Type: Reported By: dispatch Phone: 203 6227800

Representing: Self Terminated: Not reported

Recovd (Total): 0 Total (Water): 0 **OPEN** Facility Status: Continuous Spill: False Released Substance: hydraulic oil Qty: < 15.00 (Gallons) **Emergency Measure:** speedi dry / spill pads

Water Body: Not reported

Discharger: Town of Greenwich (Public Works)

Telephone: Not reported Responsible Party: Not reported RP Address 1: 23 Service Parkway Greenwich, CT 06830 RP City,St,Zip:

Historic: False Waterbody: Not reported

Direction Distance

Elevation Site Database(s) EPA ID Number

CVS01898 (Continued) S123806860

Time Stamp: 2019-04-23 11:45:55
Sr Inspector: Cox, Michael
At Inspctor: LIANO, MARK
User Stamp: coxm
Comments: Not reported

Action: Contained
Other Action: Not reported
Agency ID: DEP Dispatch
Other Agency: Not reported
DEP Bureau: Not reported
DEP Agency: Not reported

Agency ID: LOCAL FIRE DEPARTMENT

Other Agency: Not reported DEP Bureau: Not reported **DEP Agency:** Not reported Cause ID: Other Other Cause: unk Media ID: Other Other Media: parking lot Class ID: Private Other Class: Not reported Release Type: petroleum Other Release: Not reported

CT MANIFEST:

Name: CVS01898

Address: 225 SOUND BEACH AVENUE

City,State,Zip: GREENWICH, CT
Phone: Not reported
Country: Not reported
Manifest ID: Not reported
EPA ID: CTR000516016

Hazardous Waste Manifest:

Year: 2016 Manifest: 00938

009358776FLE EPA ID: CTR000516016 Generator Mailing Address: Not reported Generator City, State, Zip: Not reported Discrepancies: Not reported Date Shipped: 2016-09-28 Date Received: Not reported Transporter 2 Date: Not reported TSDF EPA ID: Not reported TSDF Name: Not reported TSDF Address: Not reported TSDF City, State, Zip: Not reported TSDF Country: Not reported Transporter EPA ID: Not reported Transporter Name: Not reported Transporter Address: Not reported Not reported Transporter City, State, Zip: Transporter Country: Not reported Transporter 2 EPA ID: Not reported Transporter 2 Name: Not reported Transporter 2 Address: Not reported

**EDR ID Number** 

Direction Distance

**EDR ID Number** Elevation Site Database(s) **EPA ID Number** 

CVS01898 (Continued) S123806860

Transporter 2 City, State, Zip: Not reported Not reported Transporter 2 Country: US DOT Description: Not reported Number of Containers: Not reported Container Type: Not reported

Quantity/Weight/Volume:

Batch Number: Not reported **EPA Waste Codes:** - Not reported Not reported Copies: Alternate Facility Name: Not reported Alternate Facility Address: Not reported Alternate Facility State: Not reported Alternate Facility Date: Not reported

**DEEP Document:** 

2016 Year:

CTR000516016 EPA ID: Statuory Program: Hazardous Waste **Document Number:** 009358776FLE

Document: Hazardous Waste Manifest

2014

File Type: Written Text

Reference ID: Ref ID: 009358776FLE Alt ID: CTR000516016

Click Here to view the image from agency website:

D41 CVS # 1898 **PA MANIFEST** S118068849 N/A

NNE 225 SOUND BEACH AVE OLD GREENWICH, CT 06870 < 1/8

0.047 mi.

250 ft. Site 2 of 3 in cluster D

Relative: Manifest Details: Higher Year:

Actual: 9 ft.

Manifest Number: 007274309FLE Manifest Type: TSD Copy CTR000510016 Generator EPA Id: Generator Date: 11/19/2014 Mailing Address: Not reported Mailing City, St, Zip: Not reported Contact Name: Not reported Contact Phone: Not reported TSD EPA Id: Not reported TSD Date: Not reported

TSD Facility Name: Republic Environmental Systems (Pennsylvania) LLC

TSD Facility Address: 2869 Sandstone Dr

TSD Facility City: Hatfield TSD Facility State: PA

Facility Telephone: Not reported

Page Number: 1 Line Number: D001 Waste Number: Container Number:

Container Type: Burlap, cloth, paper or plastic bags

Waste Quantity: 13 Unit: Pounds Handling Code: Not reported TSP EPA Id: PAD085690592

Direction Distance

**EDR ID Number** Elevation Site Database(s) **EPA ID Number** 

CVS # 1898 (Continued) S118068849

Date TSP Sig: Not reported

2014 Year:

Manifest Number: 007274309FLE Manifest Type: **TSD Copy** CTR000510016 Generator EPA Id: Generator Date: 11/19/2014 Mailing Address: Not reported Mailing City, St, Zip: Not reported Contact Name: Not reported Contact Phone: Not reported TSD EPA Id: Not reported TSD Date: Not reported

TSD Facility Name: Republic Environmental Systems (Pennsylvania) LLC

2869 Sandstone Dr TSD Facility Address:

TSD Facility City: Hatfield TSD Facility State: PΑ

Facility Telephone: Not reported

Page Number: Line Number: 1 Waste Number: U003 Container Number:

Burlap, cloth, paper or plastic bags Container Type:

Waste Quantity: 13

Unit: **Pounds** Handling Code: Not reported PAD085690592 TSP EPA Id: Date TSP Sig: Not reported

D42 **CVS PHARMACY 1898 RCRA-VSQG** 1014388279 NNE 225 SOUND BEACH AVE CTR000510016

< 1/8 **OLD GREENWICH, CT 06870** 

0.047 mi.

250 ft. Site 3 of 3 in cluster D

Relative: RCRA Listings: Higher

Date Form Received by Agency: 20220610

**CVS PHARMACY 1898** Handler Name: Actual:

225 SOUND BEACH AVE Handler Address: 9 ft. Handler City, State, Zip: OLD GREENWICH, CT 06870

EPA ID: CTR000510016 Contact Name: NICOLE WILKINSON Contact Address: CVS DR MC2340 WOONSOCKET, RI 02895 Contact City, State, Zip:

Contact Telephone: 401-770-7132 Contact Fax: 401-652-1901

NICOLE.WILKINSON@CVSHEALTH.COM Contact Email:

SENIOR DIRECTOR, CORPORATE ENVIRONMENTAL Contact Title: EPA Region: 01 Land Type: Private

Federal Waste Generator Description: Conditionally Exempt Small Quantity Generator

Non-Notifier: Not reported Biennial Report Cycle: Not reported Accessibility: Not reported Active Site Indicator: Handler Activities State District Owner: Not reported State District: Not reported Mailing Address: CVS DR MC2340

MAP FINDINGS Map ID Direction

**EDR ID Number** Distance Elevation Site **EPA ID Number** Database(s)

CVS PHARMACY 1898 (Continued)

1014388279

Mailing City, State, Zip: WOONSOCKET, RI 02895

SAMUEL LOTSTEIN REALTY COMPANY, LLC Owner Name: Owner Type: Private Operator Name: CONNECTICUT CVS PHARMACY, L.L.C. Operator Type: Private Short-Term Generator Activity: No Importer Activity: No Mixed Waste Generator: No Transporter Activity: No

Transfer Facility Activity: No Recycler Activity with Storage: Nο Small Quantity On-Site Burner Exemption: No Smelting Melting and Refining Furnace Exemption: No **Underground Injection Control:** No Off-Site Waste Receipt: No Universal Waste Indicator: No Universal Waste Destination Facility: Nο

Federal Universal Waste: No

Active Site Fed-Reg Treatment Storage and Disposal Facility: Not reported Active Site Converter Treatment storage and Disposal Facility: Not reported Active Site State-Reg Treatment Storage and Disposal Facility: Not reported

Active Site State-Reg Handler: Federal Facility Indicator: Not reported

Hazardous Secondary Material Indicator: Ν Sub-Part K Indicator: Not reported

Commercial TSD Indicator: No

Treatment Storage and Disposal Type: Not reported 2018 GPRA Permit Baseline: Not on the Baseline 2018 GPRA Renewals Baseline: Not on the Baseline Permit Renewals Workload Universe: Not reported Permit Workload Universe: Not reported

Permit Progress Universe: Not reported Post-Closure Workload Universe: Not reported Closure Workload Universe: Not reported 202 GPRA Corrective Action Baseline: No

Corrective Action Workload Universe: No Subject to Corrective Action Universe: No Non-TSDFs Where RCRA CA has Been Imposed Universe: No TSDFs Potentially Subject to CA Under 3004 (u)/(v) Universe: No TSDFs Only Subject to CA under Discretionary Auth Universe: No

Corrective Action Priority Ranking: No NCAPS ranking

**Environmental Control Indicator:** No

Institutional Control Indicator: No Human Exposure Controls Indicator: N/A Groundwater Controls Indicator: N/A

Operating TSDF Universe: Not reported Full Enforcement Universe: Not reported

Significant Non-Complier Universe: No Unaddressed Significant Non-Complier Universe: No Addressed Significant Non-Complier Universe: No Significant Non-Complier With a Compliance Schedule Universe: No Financial Assurance Required: Not reported

20220728 Handler Date of Last Change: Recognized Trader-Importer: No Recognized Trader-Exporter: No

Importer of Spent Lead Acid Batteries: No Exporter of Spent Lead Acid Batteries: No

Direction Distance

**EDR ID Number** Elevation Site Database(s) **EPA ID Number** 

CVS PHARMACY 1898 (Continued)

Recycler Activity Without Storage: No Manifest Broker: No Sub-Part P Indicator: No

Biennial: List of Years

2019 Year:

Click Here for Biennial Reporting System Data:

Click Here for Biennial Reporting System Data: Year: 2015

Click Here for Biennial Reporting System Data: Year: 2013

Click Here for Biennial Reporting System Data:

Hazardous Waste Summary:

Waste Code: D001

Waste Description: **IGNITABLE WASTE** 

Waste Code:

**CORROSIVE WASTE** Waste Description:

Waste Code: D007 Waste Description: **CHROMIUM** 

Waste Code: D009 Waste Description: **MERCURY** 

Waste Code: D010 Waste Description: **SELENIUM** 

Waste Code: D011 Waste Description: SILVER

Waste Code: D024 Waste Description: M-CRESOL

D026 Waste Code: Waste Description: **CRESOL** 

Waste Code: P001

2H-1-BENZOPYRAN-2-ONE, 4-HYDROXY-3-(3-OXO-1-PHENYLBUTYL)-, & SALTS, Waste Description:

WHEN PRESENT AT CONCENTRATIONS GREATER THAN 0.3% (OR) WARFARIN, &

SALTS, WHEN PRESENT AT CONCENTRATIONS GREATER THAN 0.3%

Waste Code:

1,2-BENZENEDIOL, 4-[1-HYDROXY-2-(METHYLAMINO)ETHYL]-, (R)- (OR) Waste Description:

**EPINEPHRINE** 

Waste Code: P075

NICOTINE, & SALTS (OR) PYRIDINE, 3-(1-METHYL-2-PYRROLIDINYL)-,(S)-, & Waste Description:

**SALTS** 

1014388279

Direction Distance

**EDR ID Number** Elevation Site **EPA ID Number** Database(s)

CVS PHARMACY 1898 (Continued)

1014388279

Waste Code: P081

Waste Description: 1,2,3-PROPANETRIOL, TRINITRATE (R) (OR) NITROGLYCERINE (R)

Waste Code:

Waste Description: BENZOIC ACID, 2-HYDROXY-, COMPD. WITH

> (3AS-CIS)-1,2,3,3A,8,8A-HEXAHYDRO-1,3A,8-TRIMETHYLPYRROLO[2,3-B]INDOL-5-YL METHYLCARBAMATE ESTER (1:1) (OR) PHYSOSTIGMINE SALICYLATE

Waste Code:

Waste Description: 2-PROPANONE (I) (OR) ACETONE (I)

Waste Code:

Waste Description: ACETALDEHYDE, TRICHLORO- (OR) CHLORAL

Waste Code:

Waste Description: BENZENEBUTANOIC ACID, 4-[BIS(2-CHLOROETHYL)AMINO]- (OR) CHLORAMBUCIL

Waste Code: U058

Waste Description: 2H-1,3,2-OXAZAPHOSPHORIN-2-AMINE, N,N-BIS(2-CHLOROETHYL)TETRAHYDRO-,

2-OXIDE (OR) CYCLOPHOSPHAMIDE

Waste Code: U122

Waste Description: **FORMALDEHYDE** 

Waste Code:

Waste Description: CYCLOHEXANE, 1,2,3,4,5,6-HEXACHLORO-, (1ALPHA, 2ALPHA, 3BETA, 4ALPHA,

5ALPHA, 6BETA)- (OR) LINDANE

Waste Code: U132

Waste Description: HEXACHLOROPHENE (OR) PHENOL, 2,2'-METHYLENEBIS[3,4,6-TRICHLORO-

Waste Code:

Waste Description: L-PHENYLALANINE, 4-[BIS(2-CHLOROETHYL)AMINO]- (OR) MELPHALAN

Waste Code: U165

NAPHTHALENE Waste Description:

Waste Code: U188 Waste Description: **PHENOL** 

Waste Code: U201

Waste Description: 1,3-BENZENEDIOL (OR) RESORCINOL

Waste Code:

Waste Description: SELENIUM SULFIDE (OR) SELENIUM SULFIDE SES2 (R,T)

Handler - Owner Operator:

Owner/Operator Indicator: Owner Owner/Operator Name: SAMUEL LOTSTEIN REALTY COMPANY, LLC

Legal Status: Private Date Became Current: 19930726 Date Ended Current: Not reported Owner/Operator Address: 159 MAIN ST

Owner/Operator City, State, Zip: STAMFORD, CT 06901

Owner/Operator Telephone: Not reported Owner/Operator Telephone Ext: Not reported Owner/Operator Fax: Not reported

Distance

Elevation Site Database(s) EPA ID Number

### CVS PHARMACY 1898 (Continued)

1014388279

**EDR ID Number** 

Owner/Operator Email: Not reported

Owner/Operator Indicator: Owner

Owner/Operator Name: SAMUEL LOTSTEIN REALTY COMPANY, LLC Legal Status:
Private

19930736

Date Became Current: 19930726
Date Ended Current: Not reported
Owner/Operator Address: 159 MAIN ST

Owner/Operator City,State,Zip: STAMFORD, CT 06901

Owner/Operator Telephone:

Owner/Operator Telephone Ext:

Owner/Operator Fax:

Owner/Operator Fax:

Owner/Operator Email:

Not reported

Not reported

Owner/Operator Indicator: Owner

Owner/Operator Name: SAMUEL LOTSTEIN REALTY COMPANY, LLC

Legal Status:PrivateDate Became Current:19930726Date Ended Current:Not reportedOwner/Operator Address:159 MAIN ST

Owner/Operator City, State, Zip: STAMFORD, CT 06901

Owner/Operator Telephone: Not reported Owner/Operator Telephone Ext: Not reported Owner/Operator Fax: Not reported Owner/Operator Email: Not reported Not reported

Owner/Operator Indicator: Operator
Owner/Operator Name: CONNECTICUT CVS PHARMACY, L.L.C.
Legal Status: Private
Date Became Current: 19930726
Date Ended Current: Not reported

Owner/Operator Address: ONE CVS DR MC2340
Owner/Operator City, State, Zip: WOONSOCKET, RI 02895

Owner/Operator Telephone:

Owner/Operator Telephone Ext:

Owner/Operator Fax:

Owner/Operator Email:

Not reported

Not reported

Not reported

Owner/Operator Indicator: Operator Owner/Operator Name: CONNECTICUT CVS PHARMACY, L.L.C. Legal Status: Private Date Became Current: 19930726 Date Ended Current: Not reported Owner/Operator Address: Not reported Not reported Owner/Operator City, State, Zip: Owner/Operator Telephone: Not reported Owner/Operator Telephone Ext: Not reported Owner/Operator Fax: Not reported Owner/Operator Email: Not reported

Owner/Operator Indicator:
Owner/Operator Name: SAMUEL LOTSTEIN REALTY CO LLC
Legal Status:
Private
Date Became Current:
Date Ended Current:
Owner/Operator Address:
159 MAIN ST

Owner/Operator City, State, Zip: STAMFORD, CT 06901

MAP FINDINGS Map ID Direction

Distance

**EDR ID Number** Elevation Site **EPA ID Number** Database(s)

### CVS PHARMACY 1898 (Continued)

1014388279

Owner/Operator Telephone: 203-324-6194 Owner/Operator Telephone Ext: Not reported Owner/Operator Fax: Not reported Owner/Operator Email: Not reported

Owner/Operator Indicator: Operator

Owner/Operator Name: CVS PHARMACY INC

Legal Status: Private Date Became Current: 20090101 Date Ended Current: Not reported Owner/Operator Address: ONE CVS DR

Owner/Operator City, State, Zip: WOONSOCKET, RI 02895

Owner/Operator Telephone: 401-765-1500 Owner/Operator Telephone Ext: Not reported Owner/Operator Fax: Not reported Owner/Operator Email: Not reported

Owner/Operator Indicator: Owner Owner/Operator Name: SAMUEL LOTSTEIN REALTY CO LLC Legal Status: Private Date Became Current: 19930726 Date Ended Current: Not reported Owner/Operator Address: 159 MAIN ST

Owner/Operator City, State, Zip: STAMFORD, CT 06901

Owner/Operator Telephone: 203-324-6194 Owner/Operator Telephone Ext: Not reported Owner/Operator Fax: Not reported Owner/Operator Email: Not reported

Owner/Operator Indicator: Owner

Owner/Operator Name: SAMUEL LOTSTEIN REALTY COMPANY, LLC

Legal Status: Private Date Became Current: 19930726 **Date Ended Current:** Not reported 159 MAIN ST Owner/Operator Address:

Owner/Operator City, State, Zip: STAMFORD, CT 06901

Owner/Operator Telephone: Not reported Owner/Operator Telephone Ext: Not reported Owner/Operator Fax: Not reported Owner/Operator Email: Not reported

Owner/Operator Indicator: Operator Owner/Operator Name: CONNECTICUT CVS PHARMACY, L.L.C. Legal Status: Private Date Became Current: 19930726 Date Ended Current: Not reported Owner/Operator Address: 1 CVS DR MC2340 Owner/Operator City, State, Zip: WOONSOCKET, RI 02895

Owner/Operator Telephone: Not reported Owner/Operator Telephone Ext: Not reported Owner/Operator Fax: Not reported

Owner/Operator Email: CORPORATEENVIRONMENTALTEAM@CVSHEALTH.COM

Owner/Operator Indicator: Operator

Owner/Operator Name: CT CVS PHARMACY LLC

Legal Status: Private Date Became Current: 19931106

Direction Distance

**EDR ID Number** Elevation Site Database(s) **EPA ID Number** 

### CVS PHARMACY 1898 (Continued)

1014388279

Date Ended Current: Not reported ONE CVS DR Owner/Operator Address:

Owner/Operator City, State, Zip: WOONSOCKET, RI 02895

Owner/Operator Telephone: 401-765-1500 Owner/Operator Telephone Ext: Not reported Owner/Operator Fax: Not reported Owner/Operator Email: Not reported

Owner/Operator Indicator: Owner Owner/Operator Name: SAMUEL LOTSTEIN REALTY CO LLC Legal Status: Private Date Became Current: 19930726 Date Ended Current: Not reported Owner/Operator Address: 159 MAIN ST

Owner/Operator City, State, Zip: STAMFORD, CT 06901

Owner/Operator Telephone: 203-324-6194 Owner/Operator Telephone Ext: Not reported Owner/Operator Fax: Not reported Owner/Operator Email: Not reported

Owner/Operator Indicator: Owner

Owner/Operator Name: SAMUEL LOTSTEIN REALTY COMPANY, LLC

Legal Status: Private Date Became Current: 19930726 Date Ended Current: Not reported Owner/Operator Address: 159 MAIN ST

Owner/Operator City, State, Zip: STAMFORD, CT 06901

Owner/Operator Telephone: Not reported Owner/Operator Telephone Ext: Not reported Owner/Operator Fax: Not reported Owner/Operator Email: Not reported

Owner/Operator Indicator: Operator Owner/Operator Name: CONNECTICUT CVS PHARMACY, L.L.C. Legal Status: Private Date Became Current: 19930726 Date Ended Current: Not reported Owner/Operator Address: 1 CVS DR MC2340 Owner/Operator City, State, Zip: WOONSOCKET, RI 02895

Owner/Operator Telephone: Not reported Owner/Operator Telephone Ext: Not reported Owner/Operator Fax: Not reported

Owner/Operator Email: CORPORATEENVIRONMENTALTEAM@CVSHEALTH.COM

Owner/Operator Indicator: Operator

Owner/Operator Name: CT CVS PHARMACY LLC

Legal Status: Private Date Became Current: 19931108 Date Ended Current: Not reported Owner/Operator Address: Not reported Owner/Operator City, State, Zip: Not reported Owner/Operator Telephone: Not reported Owner/Operator Telephone Ext: Not reported Owner/Operator Fax: Not reported Owner/Operator Email: Not reported

Owner/Operator Indicator: Owner

Distance

Elevation Site Database(s) EPA ID Number

### CVS PHARMACY 1898 (Continued)

1014388279

**EDR ID Number** 

Owner/Operator Name: CVS PHARMACY INC

Legal Status:PrivateDate Became Current:20090101Date Ended Current:Not reportedOwner/Operator Address:ONE CVS DR

Owner/Operator City, State, Zip: WOONSOCKET, RI 02895

Owner/Operator Telephone: 401-765-1500
Owner/Operator Telephone Ext: Not reported
Owner/Operator Fax: Not reported
Owner/Operator Email: Not reported

Owner/Operator Indicator: Operator

Owner/Operator Name: CT CVS PHARMACY LLC

Legal Status:PrivateDate Became Current:19931106Date Ended Current:Not reportedOwner/Operator Address:ONE CVS DR

Owner/Operator City, State, Zip: WOONSOCKET, RI 02895

Owner/Operator Telephone: 401-765-1500
Owner/Operator Telephone Ext: Not reported
Owner/Operator Fax: Not reported
Owner/Operator Email: Not reported

Owner/Operator Indicator:
Owner/Operator Name: CONNECTICUT CVS PHARMACY, L.L.C.
Legal Status:
Private
Date Became Current:
Date Ended Current:
Owner/Operator Address:
Owner/Operator City, State, Zip:
Operator
O

Owner/Operator Telephone: Not reported
Owner/Operator Telephone Ext: Not reported
Owner/Operator Fax: Not reported

Owner/Operator Email: CORPORATEENVIRONMENTALTEAM@CVSHEALTH.COM

Historic Generators:

Receive Date: 20140319

Handler Name: CVS PHARMACY 1898

Federal Waste Generator Description: Large Quantity Generator

State District Owner: Not reported

Large Quantity Handler of Universal Waste: No Recognized Trader Importer: No Recognized Trader Exporter: No Spent Lead Acid Battery Importer: No Spent Lead Acid Battery Exporter: No Current Record: No

Non Storage Recycler Activity: Not reported Electronic Manifest Broker: Not reported

Receive Date: 20160308

Handler Name: CVS PHARMACY 1898

Federal Waste Generator Description: Large Quantity Generator

State District Owner: Not reported

Large Quantity Handler of Universal Waste: No Recognized Trader Importer: No Recognized Trader Exporter: No Spent Lead Acid Battery Importer: No

Distance Elevation Site

Site Database(s) EPA ID Number

CVS PHARMACY 1898 (Continued)

1014388279

**EDR ID Number** 

Spent Lead Acid Battery Exporter: No Current Record: No

Non Storage Recycler Activity: Not reported Electronic Manifest Broker: Not reported

Receive Date: 20180621

Handler Name: CVS PHARMACY 1898

Federal Waste Generator Description: Large Quantity Generator

State District Owner: Not reported

Large Quantity Handler of Universal Waste: No Recognized Trader Importer: No Recognized Trader Exporter: No Spent Lead Acid Battery Importer: No Spent Lead Acid Battery Exporter: No Current Record: No Non Storage Recycler Activity: No Electronic Manifest Broker: No

Receive Date: 20200223

Handler Name: CVS PHARMACY 1898

Federal Waste Generator Description: Large Quantity Generator

State District Owner: Not reported

Large Quantity Handler of Universal Waste: No Recognized Trader Importer: No Recognized Trader Exporter: No Spent Lead Acid Battery Importer: No Spent Lead Acid Battery Exporter: Nο Current Record: No Non Storage Recycler Activity: No Electronic Manifest Broker: No

Receive Date: 20220221

Handler Name: CVS PHARMACY 1898

Federal Waste Generator Description: Large Quantity Generator

State District Owner: Not reported

Large Quantity Handler of Universal Waste: No Recognized Trader Importer: No Recognized Trader Exporter: No Spent Lead Acid Battery Importer: No Spent Lead Acid Battery Exporter: No Current Record: Nο Non Storage Recycler Activity: No Electronic Manifest Broker: No

Receive Date: 20101005

Handler Name: CVS PHARMACY 1898

Federal Waste Generator Description: Small Quantity Generator

State District Owner: Not reported

Large Quantity Handler of Universal Waste:

Recognized Trader Importer:

No
Recognized Trader Exporter:

No
Spent Lead Acid Battery Importer:

No
Spent Lead Acid Battery Exporter:

No
Current Record:

No

Non Storage Recycler Activity: Not reported Electronic Manifest Broker: Not reported

Direction Distance

**EDR ID Number** Elevation Site Database(s) **EPA ID Number** 

CVS PHARMACY 1898 (Continued)

1014388279

Receive Date: 20121023

CVS PHARMACY 1898 Handler Name:

Federal Waste Generator Description: **Small Quantity Generator** 

State District Owner: Not reported

Large Quantity Handler of Universal Waste: No Recognized Trader Importer: No Recognized Trader Exporter: No Spent Lead Acid Battery Importer: No Spent Lead Acid Battery Exporter: No Current Record: No

Non Storage Recycler Activity: Not reported Electronic Manifest Broker: Not reported

Receive Date: 20130129

**CVS PHARMACY 1898** Handler Name:

Federal Waste Generator Description: Large Quantity Generator

State District Owner: Not reported

Large Quantity Handler of Universal Waste: No Recognized Trader Importer: No Recognized Trader Exporter: No Spent Lead Acid Battery Importer: No Spent Lead Acid Battery Exporter: No Current Record: No

Non Storage Recycler Activity: Not reported Electronic Manifest Broker: Not reported

Receive Date: 20220610

Handler Name: **CVS PHARMACY 1898** 

Federal Waste Generator Description: Conditionally Exempt Small Quantity Generator

State District Owner: Not reported

Large Quantity Handler of Universal Waste: No Recognized Trader Importer: No Recognized Trader Exporter: No Spent Lead Acid Battery Importer: No Spent Lead Acid Battery Exporter: No Current Record: Yes Non Storage Recycler Activity: No Electronic Manifest Broker: No

List of NAICS Codes and Descriptions:

NAICS Code:

NAICS Description: PHARMACIES AND DRUG STORES

NAICS Code: 446110

NAICS Description: PHARMACIES AND DRUG STORES

NAICS Code: 812922

NAICS Description: **ONE-HOUR PHOTOFINISHING** 

Facility Has Received Notices of Violations:

Violations: No Violations Found

**Evaluation Action Summary:** 

Evaluations: No Evaluations Found

Direction Distance

Elevation Site Database(s) EPA ID Number

E43 MOBIL OIL CORP SERV STA E22 RCRA-SQG 1000494731

NNE 205 SOUND BEACH AVE CT SDADB CTD983878208

< 1/8 OLD GREENWICH, CT 06870 CT SPILLS

< 1/8 OLD GREENWICH, CT 06870 0.095 mi.

 0.095 mi.
 FINDS

 499 ft.
 Site 1 of 8 in cluster E
 ECHO

Relative: RCRA Listings:

Higher Date Form Received by Agency: 19910401

Actual: Handler Name: MOBIL OIL CORP SERV STA E22

21 ft. Handler Address: 205 SOUND BEACH AVE Handler City, State, Zip: OLD GREENWICH, CT 06870

 EPA ID:
 CTD983878208

 Contact Name:
 ASHLEY FORBES

 Contact Address:
 PO BOX 142667

 Contact City, State, Zip:
 AUSTIN, TX 78714-2667

Contact Telephone: 512-451-6334
Contact Fax: Not reported
Contact Email: Not reported
Contact Title: Not reported
EPA Region: 01

Land Type: Not reported

Federal Waste Generator Description: Small Quantity Generator

Non-Notifier:

Biennial Report Cycle:

Accessibility:

Active Site Indicator:

State District Owner:

State District:

Mot reported

Handler Activities

Not reported

Not reported

Not reported

Not reported

PO BOX 142667

Mailing City, State, Zip: AUSTIN, TX 78714-2667

Owner Name: MOBIL OIL CORP

Owner Type: Private
Operator Name: OPERNAME

Operator Name: OPERNAME
Operator Type: Private
Short-Term Generator Activity: No
Importer Activity: No
Mixed Waste Generator: No
Transporter Activity: No
Transfer Facility Activity: No
Recycler Activity with Storage: No

Recycler Activity with Storage: No Small Quantity On-Site Burner Exemption: No Smelting Melting and Refining Furnace Exemption: No **Underground Injection Control:** No Off-Site Waste Receipt: No Universal Waste Indicator: No Universal Waste Destination Facility: No Federal Universal Waste: No

Active Site Fed-Reg Treatment Storage and Disposal Facility:
Active Site Converter Treatment storage and Disposal Facility:
Active Site State-Reg Treatment Storage and Disposal Facility:
Not reported
Not reported

Active Site State-Reg Handler: --Federal Facility Indicator: Not reported

Hazardous Secondary Material Indicator: NN
Sub-Part K Indicator: Not reported

Commercial TSD Indicator:

Treatment Storage and Disposal Type:

Not reported

Not on the Baseline:

Not on the Baseline

2018 GPRA Renewals Baseline:

Permit Renewals Workload Universe:

Not on the Baseline

Not reported

**EDR ID Number** 

Distance Elevation

on Site Database(s) EPA ID Number

## MOBIL OIL CORP SERV STA E22 (Continued)

1000494731

**EDR ID Number** 

Permit Workload Universe:

Permit Progress Universe:

Post-Closure Workload Universe:

Closure Workload Universe:

Not reported
Not reported
Not reported

202 GPRA Corrective Action Baseline:

Corrective Action Workload Universe:

No Subject to Corrective Action Universe:

No Non-TSDFs Where RCRA CA has Been Imposed Universe:

No TSDFs Potentially Subject to CA Under 3004 (u)/(v) Universe:

No TSDFs Only Subject to CA under Discretionary Auth Universe:

No

Corrective Action Priority Ranking: No NCAPS ranking

Environmental Control Indicator:

Institutional Control Indicator:

Human Exposure Controls Indicator:

N/A

Groundwater Controls Indicator:

N/A

Operating TSDF Universe:

Full Enforcement Universe:

Not reported

Not reported

Significant Non-Complier Universe: No Unaddressed Significant Non-Complier Universe: No Addressed Significant Non-Complier Universe: No Significant Non-Complier With a Compliance Schedule Universe: No

Financial Assurance Required: Not reported

Handler Date of Last Change:

Recognized Trader-Importer:

Recognized Trader-Exporter:

Importer of Spent Lead Acid Batteries:

No

Exporter of Spent Lead Acid Batteries:

No

Recycler Activity Without Storage: Not reported Manifest Broker: Not reported

Sub-Part P Indicator: No

Hazardous Waste Summary:

Waste Code: D000
Waste Description: Not Defined

Waste Code: D001

Waste Description: IGNITABLE WASTE

Waste Code: D008
Waste Description: LEAD

Handler - Owner Operator:

Owner/Operator Indicator: Operator

Owner/Operator Name: OPERNAME

 Legal Status:
 Private

 Date Became Current:
 Not reported

 Date Ended Current:
 Not reported

 Owner/Operator Address:
 OPERSTREET

Owner/Operator City, State, Zip: CT

Owner/Operator City, State, 21p.

Owner/Operator Telephone:

Owner/Operator Telephone Ext:

Owner/Operator Fax:

Owner/Operator Email:

Not reported

Not reported

Not reported

Owner/Operator Indicator: Owner

Distance
Elevation Site Database(s)

MOBIL OIL CORP SERV STA E22 (Continued)

Owner/Operator Name: MOBIL OIL CORP Legal Status: Private Date Became Current: Not reported Date Ended Current: Not reported **OWNERSTREET** Owner/Operator Address: OWNERCITY, CT Owner/Operator City, State, Zip: Owner/Operator Telephone: 203-555-1212 Owner/Operator Telephone Ext: Not reported Owner/Operator Fax: Not reported

Historic Generators:

Owner/Operator Email:

Receive Date: 19910401 Handler Name: MOBIL OIL CORP SERV STA E22

Federal Waste Generator Description: Small Quantity Generator

Not reported

State District Owner: Not reported

Large Quantity Handler of Universal Waste: No Recognized Trader Importer: No Recognized Trader Exporter: No Spent Lead Acid Battery Importer: No Spent Lead Acid Battery Exporter: No Current Record: Yes Non Storage Recycler Activity: Not reported Electronic Manifest Broker: Not reported

List of NAICS Codes and Descriptions:

NAICS Codes:

No NAICS Codes Found

Facility Has Received Notices of Violations:

Violations: No Violations Found

**Evaluation Action Summary:** 

Evaluations: No Evaluations Found

Site Discovery and Assessment:

Facility ID: 2072 Rem Master ID: 2498 PTP Id: Not reported WPC Number: Not reported Postal District: Not reported Not reported Latitude: Longitude: Not reported Lat/Long Determined By: Not reported Ground Water Quality Classification: Not reported Surface Water Quality Classification: Not reported

Waste Type: NCHLR VOC, HYDRO/OIL

Disposal:

Sample Data Available:

Updated By:

Update Program:

Updated:

Danyluk, M.

D&A

Updated:

B/11/1997

Date Created:

Duplicate:

False

**EDR ID Number** 

**EPA ID Number** 

1000494731

Direction Distance Elevation

Site Database(s) EPA ID Number

#### MOBIL OIL CORP SERV STA E22 (Continued)

1000494731

**EDR ID Number** 

SDA Federal:

EPA CERCLIS Id: Not reported Number EPA RCRIS Id: Not reported Site on EPA's CERCLIS: Not reported Site Archived from CERCLIS: Not reported Not reported Archive Date: EPA's Removal at Site: Not reported Deferred to another EPA Program: Not reported EPA Env Priority Initiative Site: Not reported Federal Facility: Not reported Site on EPA's National Priority List: Not reported Part of an NPL site: Not reported **RCRA Generator Status:** Not reported **RCRA Permit Status:** Not reported

SDA Referral:

Referral Id: 1905
Source of referral: PWP
Date Received: 12/15/1994
Staff Assigned: DANYLUK, M.
Remediation Program: D&A
Date dt\_assigned: 8/1/1997

Remediation Complete Approved DEP/Verified by LEP: Not reported Outcome: Not reported

SDA Remedial:

Remedial Id: Not reported PTP Id: Not reported Remediation Program: Not reported Remediation Program Entered: Not reported Not reported Staff Assigned: Remediation Program: Not reported Date dt assign: Not reported Project Phase: Not reported Order issued: Not reported Not reported Order Number: Date order issued: Not reported Remedial Investigation Start: Not reported Remedial Investigation Completed: Not reported Remedial Design Start: Not reported Remedial Design complet: Not reported Remedial Action Start: Not reported Remedial Action Completed: Not reported Date Oper/ maintenance Started: Not reported Not reported GW monitoring: Remediation complete Approved DEP/Verified by LEP: Not reported

# SDA Orders:

Order Id: Not reported Order Number: Not reported Date order issued: Not reported Staff Assigned: Not reported Type of Order: Not reported Order Respondent: Not reported Admin Appeal Date: Not reported Date of Admin Appeal Ruling: Not reported Date of Admin Appeal Ruling: Not reported Date of Final Order: Not reported

Direction Distance

Elevation Site Database(s) **EPA ID Number** 

# MOBIL OIL CORP SERV STA E22 (Continued)

1000494731

**EDR ID Number** 

Date of Court Appeal: Not reported Date of Court Ruling: Not reported Date of Court Ruling: Not reported Date Order Modified: Not reported Date Referred to AG: Not reported Not reported Judgement: Date of AGR judgement: Not reported Not reported Penalty assessed: Order Complete: Not reported In compliance: Not reported Comments: Not reported

SDADB:

SDA Waste:

Waste Id:

NCHLR VOC Waste Type:

Description: Non Chlorinated Volatile Organic Compounds

SPILLS:

Name: Not reported

205 SOUND BEACH AVENUE Address:

No Response

City,State,Zip: GREENWICH, CT

Year of Database: 2005 200505121 Case Number: Who Took Spill: 922

Assigned To: Report Date: 08/04/2005 Report Time: 00:00 AM 08/04/2005 Date Release: Time Responded: 00:00 AM Corrective Action Taken:Not reported Other (HISTORIC) Cause Info: Media Info: **Ground Water** Release Type: petroleum Reported By: KIM CHRISTOPHEL

Phone: 860 6834200

Representing: GEOLOGIC SERVICES, INC.

Terminated: YES Recovd (Total): 0 Total (Water): 0 Facility Status: closed Continuous Spill: False

WEATHERED GASOLINE Released Substance:

1.00 (Gallons) Qty:

REPORTED TRACE LEVELS OF WEATHERED GASOLINE FOUND IN MONITORING WELL -**Emergency Measure:** 

GELOGIC SERVICES TO MONITOR

Water Body: Not reported EXXON - MOBIL Discharger: Telephone: Not reported

Responsible Party: true

**52 BEACHAM STREET** RP Address 1:

RP City,St,Zip: EVERETT, MA

Historic: False Waterbody: NA

2005-08-04 15:59:06 Time Stamp:

Sr Inspector: Aceto, John

Direction Distance

**EDR ID Number** Elevation Site Database(s) **EPA ID Number** 

### MOBIL OIL CORP SERV STA E22 (Continued)

1000494731

At Inspctor: \*\*NO RESPONSE User Stamp: Not reported Comments: Not reported

DEP Agency ID:

Other Agency: Not reported

DEP Bureau: **BUREAU OF WASTE MANAGEMENT** DEP Agency: OIL AND CHEMICAL SPILL RESPONSE

Cause ID: Other Other Cause: HISTORIC Media ID: **Ground Water** Other Media: Not reported Class ID: Commercial Other Class: Not reported Release Type: petroleum Other Release: Not reported

FINDS:

110002490830 Registry ID:

Click Here for FRS Facility Detail Report:

Environmental Interest/Information System:

RCRAInfo is a national information system that supports the Resource Conservation and Recovery Act (RCRA) program through the tracking of events and activities related to facilities that generate, transport, and treat, store, or dispose of hazardous waste. RCRAInfo allows RCRA program staff to track the notification, permit, compliance, and

corrective action activities required under RCRA.

Click this hyperlink while viewing on your computer to access additional FINDS: detail in the EDR Site Report.

ECHO:

Envid: 1000494731 Registry ID: 110002490830

DFR URL: http://echo.epa.gov/detailed-facility-report?fid=110002490830

MOBIL OIL CORP SERV STA E22 Name: Address: 205 SOUND BEACH AVE City, State, Zip: OLD GREENWICH, CT 06870

E44 **MACKEYS JOHN MOBIL SERVICE STN EDR Hist Auto** 1021677945 NNE 205 SOUND BEACH AVE N/A

< 1/8 **OLD GREENWICH, CT 06870** 0.095 mi.

499 ft. Site 2 of 8 in cluster E

Relative:

**EDR Hist Auto** 

Higher

Actual: Year: Name: Type:

MACKEYS JOHN MOBIL SERVICE STN 1977 Gasoline Service Stations 21 ft. 1978 MACKEYS JOHN MOBIL SERVICE STN Gasoline Service Stations 1979 MACKEYS JOHN MOBIL SERVICE STN **Gasoline Service Stations** 

1980 MACKEYS JOHN MOBIL SERVICE STN Gasoline Service Stations 1982 MACKEYS JOHN MOBIL SERVICE STN Gasoline Service Stations MACKEYS JOHN MOBIL SERVICE STN Gasoline Service Stations 1983 1985 MACKEYS JOHN MOBIL SERVICE STN Gasoline Service Stations 1986 MACKEYS JOHN MOBIL SERVICE STN Gasoline Service Stations 1987 MACKEYS JOHN MOBIL SERVICE STN Gasoline Service Stations

Direction Distance

**EDR ID Number** Elevation Site Database(s) **EPA ID Number** 

### MACKEYS JOHN MOBIL SERVICE STN (Continued)

1021677945

1988	MACKEYS JOHN MOBIL SERVICE STN	Gasoline Service Stations
1989	MACKEYS JOHN MOBIL SERVICE STN	Gasoline Service Stations
1990	MACKEYS JOHN MOBIL SERVICE STN	Gasoline Service Stations
1991	MACKEYS JOHN MOBIL SERVICE STN	Gasoline Service Stations
1992	MACKEYS JOHN MOBIL SERVICE STN	Gasoline Service Stations
1993	MACKEYS JOHN MOBILE STATION	Gasoline Service Stations
1994	MACKEYS JOHN MOBILE STATION	Gasoline Service Stations

E45 CT LUST S125625940 NNE **205 SOUND BEACH AVENUE CT SPILLS** N/A

**GREENWICH, CT** < 1/8

0.095 mi.

499 ft. Site 3 of 8 in cluster E

LUST: Relative: Higher Name: Not reported Name 2: Not reported Actual:

205 SOUND BEACH AVENUE Address: 21 ft.

> Address 2: Not reported City,State,Zip: GREENWICH, CT

LUST Case Id: 48636 Release Date: 09/28/2018 Site Case ID: 57-4683

Substance: Waste Oil and Unknown

Release Source: Tank Release Cause: Corrosion Release Identified: Removal/Closure

Case Number: N/A Release Quantity: Unknown Facility City Number: Not reported

Name: Not reported Not reported Name 2:

Address: 205 SOUND BEACH AVENUE

Address 2: Not reported City, State, Zip: GREENWICH, CT

LUST Case Id: 48636 09/04/2018 Release Date: Site Case ID: 57-4683 Substance: Diesel Release Source: Unknown Release Cause: Overfill

Reported to DEEP Release Identified: Case Number: 2018-04619 Release Quantity: 40 gallons product Facility City Number: Not reported

Not reported Name: Not reported Name 2:

Address: 205 SOUND BEACH AVENUE

Address 2: Not reported GREENWICH, CT City,State,Zip:

LUST Case Id: 48636 Release Date: 03/11/1987 Site Case ID: 57-4683

Gasoline and Waste Oil Substance:

Release Source: Other Release Cause: Unknown

Direction Distance

Elevation Site Database(s) EPA ID Number

(Continued) S125625940

Release Identified: GW monitoring
Case Number: 1997-03445
Release Quantity: Unknown
Facility City Number: Not reported

SPILLS:

Name: Not reported

Address: 205 SOUND BEACH AVE

City,State,Zip: GREENWICH, CT

Year of Database: 2020

Case Number: 202005656 Who Took Spill: Not reported No Response Assigned To: Report Date: 12/16/2020 Report Time: 00:00 AM Date Release: 12/16/2020 Time Responded: 00:00 AM Corrective Action Taken:Cleaned Cause Info: **OVERFILL** Media Info: **Ground Surface** petroleum Release Type: Reported By: todd Phone: Not reported

atc eclipse Representing: Terminated: Not reported Recovd (Total): Not reported Total (Water): Not reported Facility Status: Not reported Continuous Spill: Not reported Released Substance: **GASOLINE** < 1.00 (Gallons) Qty:

Emergency Measure: cleaned
Water Body: Not reported
Discharger: Not reported
Telephone: Not reported
Responsible Party: Not reported
RP Address 1: Not reported

RP City,St,Zip: CT Not reported Historic: Not reported Waterbody: Not reported Time Stamp: Sr Inspector: Not reported At Inspctor: Not reported User Stamp: Not reported Comments: Not reported

E46 MOBIL OIL SERVICE STATION #961

NNE 205 SOUND BEACH AVE < 1/8 OLD GREENWICH, CT 06870

0.095 mi.

499 ft. Site 4 of 8 in cluster E

Relative: UST:

Higher Name: MOBIL OIL SERVICE STATION #961

Actual: Address: 205 SOUND BEACH AVE

21 ft. Address 2: Not reported

City,State,Zip: OLD GREENWICH 06870

TC7273933.2s Page 122

CT UST U002028094

N/A

**EDR ID Number** 

Direction Distance

Elevation Site Database(s) EPA ID Number

# MOBIL OIL SERVICE STATION #961 (Continued)

U002028094

**EDR ID Number** 

 Facility ID:
 57-4683

 Substance:
 Used Oil

 Last Use Date:
 10/30/2009

 Tank ID:
 3CR1

Closure Status: Tank was Removed From Ground

Compartment ID: a

Tank Status: Permanently Closed Secondary Material: Not reported

Tank Material: Fiberglass Reinforced Plastic

Capacity: 550
Install Date: 06/01/1986
Overfill Installed: Not reported

Pipe Material: Rigid Fiberglass Reinforced Plastic

Pipe Mode Description:

Spill Installed:

Spill Bucket

Latitude:

Longitude:

Tank Latitude:

Tank Longitude:

Tank Longitude:

Tank Longitude:

Tank Longitude:

Tank Longitude:

Tank Longitude:

Not reported

41.03191

-73.568315

41.03182

-73.56844

Contact:

Facility ID: 57-4683

Owner Name: GLOBAL MONTELLO GROUP CORP.

Owner Address: 800 South St - Suite 500

Owner Address 2: Not reported
Owner Phone: (781) 674-7780
Owner Phone Ext: Not reported

Owner City/State/Zip: Waltham, MA 024531478

Affiliation Type: Operator
Contact Name: David Went
Contact Title: Not reported
Contact Email: Not reported

Facility ID: 57-4683

Owner Name: GLOBAL MONTELLO GROUP CORP.

Owner Address: 800 South St - Suite 500

Owner Address 2: Not reported
Owner Phone: (781) 674-7780
Owner Phone Ext: Not reported

Owner City/State/Zip: Waltham, MA 024531478

Affiliation Type: Registrant
Contact Name: David Went
Contact Title: Not reported
Contact Email: Not reported

Facility ID: 57-4683

Owner Name: GLOBAL MONTELLO GROUP CORP.

Owner Address: 800 South St - Suite 500

Owner Address 2: Not reported
Owner Phone: (781) 674-7780
Owner Phone Ext: Not reported

Owner City/State/Zip: Waltham, MA 024531478

Affiliation Type: Owner
Contact Name: David Went
Contact Title: Not reported
Contact Email: Not reported

Facility ID: 57-4683

Direction Distance

Elevation Site Database(s) EPA ID Number

## MOBIL OIL SERVICE STATION #961 (Continued)

U002028094

**EDR ID Number** 

Owner Name: Stacey Agostini
Owner Address: 86 Nashua St
Owner Address 2: Not reported
Owner Phone: (781) 434-8673
Owner Phone Ext: Not reported
Owner City/State/Zip: Fitchburg, MA
Affiliation Type: Class A Operator

Contact Name:

Contact Title: Not reported Contact Email: Not reported

Facility ID: 57-4683

Owner Name: GLOBAL MONTELLO GROUP CORP.

Owner Address: 800 South St - Suite 500

Owner Address 2: Not reported
Owner Phone: (781) 674-7780
Owner Phone Ext: Not reported

Owner City/State/Zip: Waltham, MA 024531478

Affiliation Type: Primary Contact
Contact Name: David Went
Contact Title: Not reported
Contact Email: Not reported

Facility ID: 57-4683 Owner Name: Stacey Agostini Owner Address: 86 Nashua St Owner Address 2: Not reported Owner Phone: (781) 434-8673 Owner Phone Ext: Not reported Owner City/State/Zip: Fitchburg, MA Affiliation Type: Class B Operator

Contact Name:

Contact Title: Not reported Contact Email: Not reported

Facility ID: 57-4683

Owner Name: GLOBAL MONTELLO GROUP CORP.

Owner Address: 685 Grandview Ave
Owner Address 2: Not reported
Owner Phone: (614) 433-0170
Owner Phone Ext: Not reported
Owner City/State/Zip: Columbus, OH
Affiliation Type: Billing Contact
Contact Name: Megan Kazmierczak

Contact Title: Not reported Contact Email: Not reported

Facility ID: 57-4683

Owner Name: ALLIANCE ENERGY LLC
Owner Address: 800 South St - Suite 500

Owner Address 2: Not reported
Owner Phone: (781) 674-7780
Owner Phone Ext: Not reported

Owner City/State/Zip: Waltham, MA 024531478

Affiliation Type: Property Owner
Contact Name: DAVID J. WENT
Contact Title: Not reported

Direction Distance

Elevation Site Database(s) **EPA ID Number** 

## MOBIL OIL SERVICE STATION #961 (Continued)

U002028094

**EDR ID Number** 

Contact Email: Not reported

Name: MOBIL OIL SERVICE STATION #961

Address: 205 SOUND BEACH AVE

Not reported Address 2:

OLD GREENWICH 06870 City,State,Zip:

57-4683 Facility ID: Substance: Gasoline 06/01/1986 Last Use Date: Tank ID: 4D

Closure Status: Tank was Removed From Ground

Compartment ID:

Tank Status: Permanently Closed Secondary Material: Not reported

Asphalt Coated or Bare Steel Tank Material:

Capacity: 8000 Install Date: 01/01/1961 Overfill Installed: Not reported Pipe Material: Bare Steel Pipe Mode Description: Not reported Spill Installed: Not reported Latitude: 41.03191 Longitude: -73.568315 Tank Latitude: 41.03191 Tank Longitude: -73.56816

Contact:

Facility ID: 57-4683

GLOBAL MONTELLO GROUP CORP. Owner Name:

Owner Address: 800 South St - Suite 500

Owner Address 2: Not reported Owner Phone: (781) 674-7780 Owner Phone Ext: Not reported

Owner City/State/Zip: Waltham, MA 024531478

Affiliation Type: Operator Contact Name: David Went Contact Title: Not reported Contact Email: Not reported

Facility ID: 57-4683

Owner Name: GLOBAL MONTELLO GROUP CORP.

Owner Address: 800 South St - Suite 500

Owner Address 2: Not reported (781) 674-7780 Owner Phone: Owner Phone Ext: Not reported

Owner City/State/Zip: Waltham, MA 024531478

Affiliation Type: Registrant **David Went** Contact Name: Not reported Contact Title: Contact Email: Not reported

Facility ID:

Owner Name: GLOBAL MONTELLO GROUP CORP.

Owner Address: 800 South St - Suite 500

Owner Address 2: Not reported Owner Phone: (781) 674-7780 Owner Phone Ext: Not reported

Direction Distance

Elevation Site Database(s) EPA ID Number

#### MOBIL OIL SERVICE STATION #961 (Continued)

Owner City/State/Zip: Waltham, MA 024531478

Affiliation Type: Owner
Contact Name: David Went
Contact Title: Not reported
Contact Email: Not reported

Facility ID: 57-4683 Owner Name: Stacey Agostini Owner Address: 86 Nashua St Owner Address 2: Not reported (781) 434-8673 Owner Phone: Owner Phone Ext: Not reported Owner City/State/Zip: Fitchburg, MA Affiliation Type: Class A Operator

Contact Name:

Contact Title: Not reported Contact Email: Not reported

Facility ID: 57-4683

Owner Name: GLOBAL MONTELLO GROUP CORP.

Owner Address: 800 South St - Suite 500

Owner Address 2: Not reported
Owner Phone: (781) 674-7780
Owner Phone Ext: Not reported

Owner City/State/Zip: Waltham, MA 024531478

Affiliation Type: Primary Contact
Contact Name: David Went
Contact Title: Not reported
Contact Email: Not reported

Facility ID: 57-4683 Owner Name: Stacey Agostini Owner Address: 86 Nashua St Owner Address 2: Not reported (781) 434-8673 Owner Phone: Owner Phone Ext: Not reported Owner City/State/Zip: Fitchburg, MA Affiliation Type: Class B Operator

Contact Name: .

Contact Title: Not reported Contact Email: Not reported

Facility ID: 57-4683

Owner Name: GLOBAL MONTELLO GROUP CORP.

Owner Address: 685 Grandview Ave Owner Address 2: Not reported Owner Phone: (614) 433-0170 Owner Phone Ext: Not reported Owner City/State/Zip: Columbus, OH Affiliation Type: **Billing Contact** Contact Name: Megan Kazmierczak Contact Title: Not reported Contact Email: Not reported

Facility ID: 57-4683

Owner Name: ALLIANCE ENERGY LLC
Owner Address: 800 South St - Suite 500

**EDR ID Number** 

U002028094

Direction Distance

Elevation Site Database(s) EPA ID Number

## MOBIL OIL SERVICE STATION #961 (Continued)

U002028094

**EDR ID Number** 

Owner Address 2: Not reported
Owner Phone: (781) 674-7780
Owner Phone Ext: Not reported

Owner City/State/Zip: Waltham, MA 024531478

Affiliation Type: Property Owner
Contact Name: DAVID J. WENT
Contact Title: Not reported
Contact Email: Not reported

Name: MOBIL OIL SERVICE STATION #961

Address: 205 SOUND BEACH AVE

Address 2: Not reported

City, State, Zip: OLD GREENWICH 06870

Facility ID: 57-4683
Substance: Gasoline
Last Use Date: 06/01/1986

Tank ID: 1A

Closure Status: Tank was Removed From Ground

Compartment ID: a

Tank Status: Permanently Closed

Secondary Material: Not reported

Tank Material: Asphalt Coated or Bare Steel

Capacity: 5000 Install Date: 01/01/1971 Overfill Installed: Not reported Pipe Material: Bare Steel Pipe Mode Description: Not reported Spill Installed: Not reported 41.03191 Latitude: Longitude: -73.568315 41.03191

Tank Latitude: 41.03191
Tank Longitude: -73.568315

Contact:

Facility ID: 57-4683

Owner Name: GLOBAL MONTELLO GROUP CORP.

Owner Address: 800 South St - Suite 500

Owner Address 2: Not reported
Owner Phone: (781) 674-7780
Owner Phone Ext: Not reported

Owner City/State/Zip: Waltham, MA 024531478

Affiliation Type: Operator
Contact Name: David Went
Contact Title: Not reported
Contact Email: Not reported

Facility ID: 57-4683

Owner Name: GLOBAL MONTELLO GROUP CORP.

Owner Address: 800 South St - Suite 500

Owner Address 2: Not reported
Owner Phone: (781) 674-7780
Owner Phone Ext: Not reported

Owner City/State/Zip: Waltham, MA 024531478

Affiliation Type: Registrant
Contact Name: David Went
Contact Title: Not reported
Contact Email: Not reported

Direction Distance

Elevation Site Database(s) EPA ID Number

## MOBIL OIL SERVICE STATION #961 (Continued)

Facility ID: 57-4683

Owner Name: GLOBAL MONTELLO GROUP CORP.

Owner Address: 800 South St - Suite 500

Owner Address 2: Not reported
Owner Phone: (781) 674-7780
Owner Phone Ext: Not reported

Owner City/State/Zip: Waltham, MA 024531478

Affiliation Type:
Contact Name:
Contact Title:
Contact Email:
Owner
David Went
Not reported
Not reported

Facility ID: 57-4683 Owner Name: Stacey Agostini 86 Nashua St Owner Address: Owner Address 2: Not reported Owner Phone: (781) 434-8673 Owner Phone Ext: Not reported Owner City/State/Zip: Fitchburg, MA Class A Operator Affiliation Type:

Contact Name: .

Contact Title: Not reported Contact Email: Not reported

Facility ID: 57-4683

Owner Name: GLOBAL MONTELLO GROUP CORP.

Owner Address: 800 South St - Suite 500

Owner Address 2: Not reported
Owner Phone: (781) 674-7780
Owner Phone Ext: Not reported

Owner City/State/Zip: Waltham, MA 024531478

Affiliation Type: Primary Contact
Contact Name: David Went
Contact Title: Not reported
Contact Email: Not reported

Facility ID: 57-4683 Owner Name: Stacey Agostini 86 Nashua St Owner Address: Not reported Owner Address 2: (781) 434-8673 Owner Phone: Owner Phone Ext: Not reported Owner City/State/Zip: Fitchburg, MA Affiliation Type: Class B Operator

Contact Name: .

Contact Title: Not reported Contact Email: Not reported

Facility ID: 57-4683

Owner Name: GLOBAL MONTELLO GROUP CORP.

Owner Address: 685 Grandview Ave
Owner Address 2: Not reported
Owner Phone: (614) 433-0170
Owner Phone Ext: Not reported
Owner City/State/Zip: Columbus, OH
Affiliation Type: Billing Contact
Contact Name: Megan Kazmierczak

**EDR ID Number** 

U002028094

Direction Distance

Elevation Site Database(s) EPA ID Number

## MOBIL OIL SERVICE STATION #961 (Continued)

U002028094

**EDR ID Number** 

Contact Title: Not reported Contact Email: Not reported

Facility ID: 57-4683

Owner Name: ALLIANCE ENERGY LLC
Owner Address: 800 South St - Suite 500

Owner Address 2: Not reported
Owner Phone: (781) 674-7780
Owner Phone Ext: Not reported

Owner City/State/Zip: Waltham, MA 024531478

Affiliation Type: Property Owner
Contact Name: DAVID J. WENT
Contact Title: Not reported
Contact Email: Not reported

Name: MOBIL OIL SERVICE STATION #961

Address: 205 SOUND BEACH AVE

Address 2: Not reported

City,State,Zip: OLD GREENWICH 06870

Facility ID: 57-4683 Substance: Gasoline Last Use Date: Not reported Tank ID: 1AR1 Closure Status: Not reported Compartment ID: Not reported Tank Status: Currently In Use Secondary Material: Single Walled

Tank Material: Fiberglass Reinforced Plastic

Capacity: 12000
Install Date: 06/01/1986
Overfill Installed: Audible Alarm

Pipe Material: Rigid Fiberglass Reinforced Plastic

Pipe Mode Description: Containment Sumps @ Dispensers, Containment Sumps @ Tanks, Single Walled

Spill Installed: Spill Bucket
Latitude: 41.03191
Longitude: -73.568315
Tank Latitude: 41.03191
Tank Longitude: -73.568315

Contact:

Facility ID: 57-4683

Owner Name: GLOBAL MONTELLO GROUP CORP.

Owner Address: 800 South St - Suite 500

Owner Address 2: Not reported
Owner Phone: (781) 674-7780
Owner Phone Ext: Not reported

Owner City/State/Zip: Waltham, MA 024531478

Affiliation Type: Operator
Contact Name: David Went
Contact Title: Not reported
Contact Email: Not reported

Facility ID: 57-4683

Owner Name: GLOBAL MONTELLO GROUP CORP.

Owner Address: 800 South St - Suite 500

Owner Address 2: Not reported Owner Phone: (781) 674-7780

Direction
Distance

Elevation Site Database(s) EPA ID Number

#### MOBIL OIL SERVICE STATION #961 (Continued)

Owner Phone Ext: Not reported

Owner City/State/Zip: Waltham, MA 024531478

Affiliation Type: Registrant
Contact Name: David Went
Contact Title: Not reported
Contact Email: Not reported

Facility ID: 57-4683

Owner Name: GLOBAL MONTELLO GROUP CORP.

Owner Address: 800 South St - Suite 500

Owner Address 2: Not reported
Owner Phone: (781) 674-7780
Owner Phone Ext: Not reported

Owner City/State/Zip: Waltham, MA 024531478

Affiliation Type:
Contact Name:
Contact Title:
Contact Email:
Owner
David Went
Not reported
Not reported

Facility ID: 57-4683

Owner Name: Stacey Agostini
Owner Address: 86 Nashua St
Owner Address 2: Not reported
Owner Phone: (781) 434-8673
Owner Phone Ext: Not reported
Owner City/State/Zip: Fitchburg, MA
Affiliation Type: Class A Operator

Contact Name:

Contact Title: Not reported Contact Email: Not reported

Facility ID: 57-4683

Owner Name: GLOBAL MONTELLO GROUP CORP.

Owner Address: 800 South St - Suite 500

Owner Address 2: Not reported
Owner Phone: (781) 674-7780
Owner Phone Ext: Not reported

Owner City/State/Zip: Waltham, MA 024531478

Affiliation Type: Primary Contact
Contact Name: David Went
Contact Title: Not reported
Contact Email: Not reported

57-4683 Facility ID: Owner Name: Stacey Agostini Owner Address: 86 Nashua St Owner Address 2: Not reported Owner Phone: (781) 434-8673 Owner Phone Ext: Not reported Fitchburg, MA Owner City/State/Zip: Affiliation Type: Class B Operator

Contact Name:

Contact Title: Not reported Contact Email: Not reported

Facility ID: 57-4683

Owner Name: GLOBAL MONTELLO GROUP CORP.

**EDR ID Number** 

U002028094

Direction Distance

Elevation Site Database(s) **EPA ID Number** 

## MOBIL OIL SERVICE STATION #961 (Continued)

U002028094

**EDR ID Number** 

Owner Address: 685 Grandview Ave Not reported Owner Address 2: Owner Phone: (614) 433-0170 Owner Phone Ext: Not reported Owner City/State/Zip: Columbus, OH Affiliation Type: **Billing Contact** Contact Name: Megan Kazmierczak Contact Title: Not reported Contact Email: Not reported

Facility ID: 57-4683

Owner Name: ALLIANCE ENERGY LLC 800 South St - Suite 500 Owner Address:

Owner Address 2: Not reported (781) 674-7780 Owner Phone: Owner Phone Ext: Not reported

Owner City/State/Zip: Waltham, MA 024531478

Property Owner Affiliation Type: Contact Name: DAVID J. WENT Contact Title: Not reported Contact Email: Not reported

Name: MOBIL OIL SERVICE STATION #961

Address: 205 SOUND BEACH AVE

Address 2: Not reported

**OLD GREENWICH 06870** City,State,Zip:

Facility ID: 57-4683 Substance: Gasoline 06/01/1986 Last Use Date: Tank ID:

2B

Closure Status: Tank was Removed From Ground

Compartment ID:

Tank Status: Permanently Closed Secondary Material: Not reported

Tank Material: Asphalt Coated or Bare Steel

Capacity: 6000 01/01/1966 Install Date: Overfill Installed: Not reported Pipe Material: Bare Steel Pipe Mode Description: Not reported Spill Installed: Not reported Latitude: 41.03191 Longitude: -73.568315 Tank Latitude: 41.03191 Tank Longitude: -73.568315

Contact:

Facility ID: 57-4683

GLOBAL MONTELLO GROUP CORP. Owner Name:

Owner Address: 800 South St - Suite 500

Owner Address 2: Not reported (781) 674-7780 Owner Phone: Owner Phone Ext: Not reported

Owner City/State/Zip: Waltham, MA 024531478

Affiliation Type: Operator Contact Name: **David Went** Contact Title: Not reported

Direction Distance

Elevation Site Database(s) EPA ID Number

## MOBIL OIL SERVICE STATION #961 (Continued)

U002028094

**EDR ID Number** 

Contact Email: Not reported

Facility ID: 57-4683

Owner Name: GLOBAL MONTELLO GROUP CORP.

Owner Address: 800 South St - Suite 500

Owner Address 2: Not reported
Owner Phone: (781) 674-7780
Owner Phone Ext: Not reported

Owner City/State/Zip: Waltham, MA 024531478

Affiliation Type: Registrant
Contact Name: David Went
Contact Title: Not reported
Contact Email: Not reported

Facility ID: 57-4683

Owner Name: GLOBAL MONTELLO GROUP CORP.

Owner Address: 800 South St - Suite 500

Owner Address 2: Not reported
Owner Phone: (781) 674-7780
Owner Phone Ext: Not reported

Owner City/State/Zip: Waltham, MA 024531478

Affiliation Type: Owner
Contact Name: David Went
Contact Title: Not reported
Contact Email: Not reported

Facility ID: 57-4683 Owner Name: Stacey Agostini 86 Nashua St Owner Address: Owner Address 2: Not reported Owner Phone: (781) 434-8673 Owner Phone Ext: Not reported Owner City/State/Zip: Fitchburg, MA Affiliation Type: Class A Operator

Contact Name: .

Contact Title: Not reported Contact Email: Not reported

Facility ID: 57-4683

Owner Name: GLOBAL MONTELLO GROUP CORP.

Owner Address: 800 South St - Suite 500

Owner Address 2: Not reported
Owner Phone: (781) 674-7780
Owner Phone Ext: Not reported

Owner City/State/Zip: Waltham, MA 024531478

Affiliation Type: Primary Contact
Contact Name: David Went
Contact Title: Not reported
Contact Email: Not reported

Facility ID: 57-4683
Owner Name: Stacey Agostini
Owner Address: 86 Nashua St
Owner Address 2: Not reported
Owner Phone: (781) 434-8673
Owner Phone Ext: Not reported
Owner City/State/Zip: Fitchburg, MA

Direction Distance

Elevation Site Database(s) EPA ID Number

## MOBIL OIL SERVICE STATION #961 (Continued)

U002028094

**EDR ID Number** 

Affiliation Type: Class B Operator

Contact Name:

Contact Title: Not reported Contact Email: Not reported

Facility ID: 57-4683

Owner Name: GLOBAL MONTELLO GROUP CORP.

Owner Address: 685 Grandview Ave
Owner Address 2: Not reported
Owner Phone: (614) 433-0170
Owner Phone Ext: Not reported
Owner City/State/Zip: Columbus, OH
Affiliation Type: Billing Contact
Contact Name: Megan Kazmierczak

Contact Title: Not reported Contact Email: Not reported

Facility ID: 57-4683

Owner Name: ALLIANCE ENERGY LLC
Owner Address: 800 South St - Suite 500

Owner Address 2: Not reported
Owner Phone: (781) 674-7780
Owner Phone Ext: Not reported

Owner City/State/Zip: Waltham, MA 024531478

Affiliation Type: Property Owner
Contact Name: DAVID J. WENT
Contact Title: Not reported
Contact Email: Not reported

Name: MOBIL OIL SERVICE STATION #961

Address: 205 SOUND BEACH AVE

Address 2: Not reported

City, State, Zip: OLD GREENWICH 06870

57-4683 Facility ID: Substance: Gasoline Last Use Date: Not reported Tank ID: 2BR1 Closure Status: Not reported Compartment ID: Not reported Tank Status: Currently In Use Secondary Material: Single Walled

Tank Material: Fiberglass Reinforced Plastic

Capacity: 10000
Install Date: 06/01/1986
Overfill Installed: Audible Alarm

Pipe Material: Rigid Fiberglass Reinforced Plastic

Pipe Mode Description: Containment Sumps @ Dispensers, Containment Sumps @ Tanks, Double Walled

Spill Installed: Spill Bucket
Latitude: 41.03191
Longitude: -73.568315
Tank Latitude: 41.03191
Tank Longitude: -73.568315

Contact:

Facility ID: 57-4683

Owner Name: GLOBAL MONTELLO GROUP CORP.

Owner Address: 800 South St - Suite 500

Direction Distance Elevation

vation Site Database(s) EPA ID Number

## MOBIL OIL SERVICE STATION #961 (Continued)

U002028094

**EDR ID Number** 

Owner Address 2: Not reported
Owner Phone: (781) 674-7780
Owner Phone Ext: Not reported

Owner City/State/Zip: Waltham, MA 024531478

Affiliation Type: Operator
Contact Name: David Went
Contact Title: Not reported
Contact Email: Not reported

Facility ID: 57-4683

Owner Name: GLOBAL MONTELLO GROUP CORP.

Owner Address: 800 South St - Suite 500

Owner Address 2: Not reported
Owner Phone: (781) 674-7780
Owner Phone Ext: Not reported

Owner City/State/Zip: Waltham, MA 024531478

Affiliation Type: Registrant
Contact Name: David Went
Contact Title: Not reported
Contact Email: Not reported

Facility ID: 57-4683

Owner Name: GLOBAL MONTELLO GROUP CORP.

Owner Address: 800 South St - Suite 500

Owner Address 2: Not reported
Owner Phone: (781) 674-7780
Owner Phone Ext: Not reported

Owner City/State/Zip: Waltham, MA 024531478

Affiliation Type: Owner
Contact Name: David Went
Contact Title: Not reported
Contact Email: Not reported

Facility ID: 57-4683 Stacey Agostini Owner Name: Owner Address: 86 Nashua St Owner Address 2: Not reported Owner Phone: (781) 434-8673 Owner Phone Ext: Not reported Owner City/State/Zip: Fitchburg, MA Affiliation Type: Class A Operator

Contact Name: .

Contact Title: Not reported Contact Email: Not reported

Facility ID: 57-4683

Owner Name: GLOBAL MONTELLO GROUP CORP.

Owner Address: 800 South St - Suite 500

Owner Address 2: Not reported
Owner Phone: (781) 674-7780
Owner Phone Ext: Not reported

Owner City/State/Zip: Waltham, MA 024531478

Affiliation Type: Primary Contact
Contact Name: David Went
Contact Title: Not reported
Contact Email: Not reported

Direction Distance

Elevation Site Database(s) EPA ID Number

## MOBIL OIL SERVICE STATION #961 (Continued)

U002028094

**EDR ID Number** 

Facility ID: 57-4683 Owner Name: Stacey Agostini Owner Address: 86 Nashua St Owner Address 2: Not reported (781) 434-8673 Owner Phone: Not reported Owner Phone Ext: Owner City/State/Zip: Fitchburg, MA Affiliation Type: Class B Operator

Contact Name:

Contact Title: Not reported Contact Email: Not reported

Facility ID: 57-4683

Owner Name: GLOBAL MONTELLO GROUP CORP.

Owner Address: 685 Grandview Ave
Owner Address 2: Not reported
Owner Phone: (614) 433-0170
Owner Phone Ext: Not reported
Owner City/State/Zip: Columbus, OH
Affiliation Type: Billing Contact
Contact Name: Megan Kazmierczak

Contact Title: Not reported Contact Email: Not reported

Facility ID: 57-4683

Owner Name: ALLIANCE ENERGY LLC
Owner Address: 800 South St - Suite 500

Owner Address 2: Not reported
Owner Phone: (781) 674-7780
Owner Phone Ext: Not reported

Owner City/State/Zip: Waltham, MA 024531478

Affiliation Type: Property Owner
Contact Name: DAVID J. WENT
Contact Title: Not reported
Contact Email: Not reported

Name: MOBIL OIL SERVICE STATION #961

Address: 205 SOUND BEACH AVE

Address 2: Not reported

City, State, Zip: OLD GREENWICH 06870

Facility ID: 57-4683
Substance: Used Oil
Last Use Date: 06/01/1986

Tank ID: 3C

Closure Status: Tank was Removed From Ground

Compartment ID: a

Tank Status: Permanently Closed Secondary Material: Not reported

Tank Material: Asphalt Coated or Bare Steel

Capacity: 550
Install Date: 01/01/1966
Overfill Installed: Not reported
Pipe Material: Bare Steel
Pipe Mode Description: Not reported
Spill Installed: Not reported
Latitude: 41.03191

Direction Distance

**EDR ID Number** Elevation Site Database(s) **EPA ID Number** 

## MOBIL OIL SERVICE STATION #961 (Continued)

U002028094

Longitude: -73.568315 Tank Latitude: 41.03191 Tank Longitude: -73.568315

Contact:

Facility ID: 57-4683

GLOBAL MONTELLO GROUP CORP. Owner Name:

800 South St - Suite 500 Owner Address: Owner Address 2: Not reported

Owner Phone: (781) 674-7780 Owner Phone Ext: Not reported

Waltham, MA 024531478 Owner City/State/Zip:

Affiliation Type: Operator Contact Name: **David Went** Contact Title: Not reported Contact Email: Not reported

Facility ID: 57-4683

Owner Name: GLOBAL MONTELLO GROUP CORP.

Owner Address: 800 South St - Suite 500

Owner Address 2: Not reported Owner Phone: (781) 674-7780 Owner Phone Ext: Not reported

Owner City/State/Zip: Waltham, MA 024531478

Affiliation Type: Registrant Contact Name: **David Went** Contact Title: Not reported Contact Email: Not reported

Facility ID: 57-4683

GLOBAL MONTELLO GROUP CORP. Owner Name:

Owner Address: 800 South St - Suite 500

Owner Address 2: Not reported (781) 674-7780 Owner Phone: Owner Phone Ext: Not reported

Owner City/State/Zip: Waltham, MA 024531478

Affiliation Type: Owner **David Went** Contact Name: Contact Title: Not reported Contact Email: Not reported

Facility ID: 57-4683 Owner Name: Stacey Agostini Owner Address: 86 Nashua St Owner Address 2: Not reported (781) 434-8673 Owner Phone: Owner Phone Ext: Not reported Owner City/State/Zip: Fitchburg, MA Affiliation Type: Class A Operator

Contact Name:

Contact Title: Not reported Contact Email: Not reported

Facility ID: 57-4683

Owner Name: GLOBAL MONTELLO GROUP CORP.

800 South St - Suite 500 Owner Address:

Owner Address 2: Not reported (781) 674-7780 Owner Phone:

Direction Distance Elevation

nce EDR ID Number ation Site Database(s) EPA ID Number

#### MOBIL OIL SERVICE STATION #961 (Continued)

U002028094

Owner Phone Ext: Not reported

Owner City/State/Zip: Waltham, MA 024531478

Affiliation Type: Primary Contact
Contact Name: David Went
Contact Title: Not reported
Contact Email: Not reported

Facility ID: 57-4683 Owner Name: Stacey Agostini Owner Address: 86 Nashua St Owner Address 2: Not reported Owner Phone: (781) 434-8673 Owner Phone Ext: Not reported Owner City/State/Zip: Fitchburg, MA Affiliation Type: Class B Operator

Contact Name:

Contact Title: Not reported Contact Email: Not reported

Facility ID: 57-4683

Owner Name: GLOBAL MONTELLO GROUP CORP.

Owner Address: 685 Grandview Ave Owner Address 2: Not reported Owner Phone: (614) 433-0170 Not reported Owner Phone Ext: Owner City/State/Zip: Columbus, OH Affiliation Type: Billing Contact Megan Kazmierczak Contact Name: Contact Title: Not reported Contact Email: Not reported

Facility ID: 57-4683

Owner Name: ALLIANCE ENERGY LLC
Owner Address: 800 South St - Suite 500

Owner Address 2: Not reported
Owner Phone: (781) 674-7780
Owner Phone Ext: Not reported

Owner City/State/Zip: Waltham, MA 024531478

Affiliation Type: Property Owner
Contact Name: DAVID J. WENT
Contact Title: Not reported
Contact Email: Not reported

Name: MOBIL OIL SERVICE STATION #961

Address: 205 SOUND BEACH AVE

Address 2: Not reported

City, State, Zip: OLD GREENWICH 06870

 Facility ID:
 57-4683

 Substance:
 Gasoline

 Last Use Date:
 10/30/2009

 Tank ID:
 4DR1

Closure Status: Tank was Removed From Ground

Compartment ID: a

Tank Status: Permanently Closed Secondary Material: Not reported

Tank Material: Fiberglass Reinforced Plastic

Direction Distance

Elevation Site Database(s) EPA ID Number

## MOBIL OIL SERVICE STATION #961 (Continued)

U002028094

**EDR ID Number** 

Capacity: 10000
Install Date: 06/01/1986
Overfill Installed: Not reported

Pipe Material: Rigid Fiberglass Reinforced Plastic

Pipe Mode Description:

Spill Installed:

Spill Bucket

Latitude:

Longitude:

Tank Latitude:

Tank Longitude:

Tank Longitude:

Tank Longitude:

Tank Longitude:

Tank Longitude:

Tank Longitude:

Not reported

41.03191

-73.568315

Contact:

Facility ID: 57-4683

Owner Name: GLOBAL MONTELLO GROUP CORP.

Owner Address: 800 South St - Suite 500

Owner Address 2: Not reported
Owner Phone: (781) 674-7780
Owner Phone Ext: Not reported

Owner City/State/Zip: Waltham, MA 024531478

Affiliation Type: Operator
Contact Name: David Went
Contact Title: Not reported
Contact Email: Not reported

Facility ID: 57-4683

Owner Name: GLOBAL MONTELLO GROUP CORP.

Owner Address: 800 South St - Suite 500

Owner Address 2: Not reported
Owner Phone: (781) 674-7780
Owner Phone Ext: Not reported

Owner City/State/Zip: Waltham, MA 024531478

Affiliation Type: Registrant
Contact Name: David Went
Contact Title: Not reported
Contact Email: Not reported

Facility ID: 57-4683

Owner Name: GLOBAL MONTELLO GROUP CORP.

Owner Address: 800 South St - Suite 500

Owner Address 2: Not reported
Owner Phone: (781) 674-7780
Owner Phone Ext: Not reported

Owner City/State/Zip: Waltham, MA 024531478

Affiliation Type: Owner
Contact Name: David Went
Contact Title: Not reported
Contact Email: Not reported

Facility ID: 57-4683 Stacey Agostini Owner Name: 86 Nashua St Owner Address: Owner Address 2: Not reported (781) 434-8673 Owner Phone: Owner Phone Ext: Not reported Fitchburg, MA Owner City/State/Zip: Affiliation Type: Class A Operator

Contact Name: .

Contact Title: Not reported

Direction Distance

Elevation Site Database(s) EPA ID Number

#### MOBIL OIL SERVICE STATION #961 (Continued)

U002028094

**EDR ID Number** 

Contact Email: Not reported

Facility ID: 57-4683

Owner Name: GLOBAL MONTELLO GROUP CORP.

Owner Address: 800 South St - Suite 500

Owner Address 2: Not reported
Owner Phone: (781) 674-7780
Owner Phone Ext: Not reported

Owner City/State/Zip: Waltham, MA 024531478

Affiliation Type: Primary Contact
Contact Name: David Went
Contact Title: Not reported
Contact Email: Not reported

Facility ID: 57-4683 Owner Name: Stacey Agostini Owner Address: 86 Nashua St Owner Address 2: Not reported Owner Phone: (781) 434-8673 Owner Phone Ext: Not reported Owner City/State/Zip: Fitchburg, MA Class B Operator Affiliation Type:

Contact Name:

Contact Title: Not reported Contact Email: Not reported

Facility ID: 57-4683

Owner Name: GLOBAL MONTELLO GROUP CORP.

Owner Address: 685 Grandview Ave
Owner Address 2: Not reported
Owner Phone: (614) 433-0170
Owner Phone Ext: Not reported
Owner City/State/Zip: Columbus, OH
Affiliation Type: Billing Contact
Contact Name: Megan Kazmierczak

Contact Title: Not reported Contact Email: Not reported

Facility ID: 57-4683

Owner Name: ALLIANCE ENERGY LLC
Owner Address: 800 South St - Suite 500

Owner Address 2: Not reported
Owner Phone: (781) 674-7780
Owner Phone Ext: Not reported

Owner City/State/Zip: Waltham, MA 024531478

Affiliation Type: Property Owner
Contact Name: DAVID J. WENT
Contact Title: Not reported
Contact Email: Not reported

Name: MOBIL OIL SERVICE STATION #961

Address: 205 SOUND BEACH AVE

Address 2: Not reported

City,State,Zip: OLD GREENWICH 06870

Facility ID: 57-4683

Substance: Heating Oil(on-site consumption)

Direction Distance

Elevation Site Database(s) EPA ID Number

## MOBIL OIL SERVICE STATION #961 (Continued)

U002028094

**EDR ID Number** 

Last Use Date: Not reported

Tank ID: 5A

Closure Status: Not reported
Compartment ID: Not reported
Tank Status: Currently In Use
Secondary Material: Single Walled

Tank Material: Fiberglass Reinforced Plastic

Capacity: 1000
Install Date: 06/01/1986
Overfill Installed: Not reported

Pipe Material: Rigid Fiberglass Reinforced Plastic

Pipe Mode Description: Containment Sumps @ Tanks, Single Walled

Spill Installed: Not reported Latitude: 41.03191 Longitude: -73.568315 Tank Latitude: 41.03191 Tank Longitude: -73.568315

Contact:

Facility ID: 57-4683

Owner Name: GLOBAL MONTELLO GROUP CORP.

Owner Address: 800 South St - Suite 500

Owner Address 2: Not reported
Owner Phone: (781) 674-7780
Owner Phone Ext: Not reported

Owner City/State/Zip: Waltham, MA 024531478

Affiliation Type: Operator
Contact Name: David Went
Contact Title: Not reported
Contact Email: Not reported

Facility ID: 57-4683

Owner Name: GLOBAL MONTELLO GROUP CORP.

Owner Address: 800 South St - Suite 500

Owner Address 2: Not reported
Owner Phone: (781) 674-7780
Owner Phone Ext: Not reported

Owner City/State/Zip: Waltham, MA 024531478

Affiliation Type: Registrant
Contact Name: David Went
Contact Title: Not reported
Contact Email: Not reported

Facility ID: 57-4683

Owner Name: GLOBAL MONTELLO GROUP CORP.

Owner Address: 800 South St - Suite 500

Owner Address 2: Not reported
Owner Phone: (781) 674-7780
Owner Phone Ext: Not reported

Owner City/State/Zip: Waltham, MA 024531478

Affiliation Type:

Contact Name:

Contact Title:

Contact Email:

Owner

David Went

Not reported

Not reported

Facility ID: 57-4683
Owner Name: Stacey Agostini
Owner Address: 86 Nashua St

Direction Distance Elevation

tion Site Database(s) EPA ID Number

## MOBIL OIL SERVICE STATION #961 (Continued)

U002028094

**EDR ID Number** 

Owner Address 2: Not reported
Owner Phone: (781) 434-8673
Owner Phone Ext: Not reported
Owner City/State/Zip: Fitchburg, MA
Affiliation Type: Class A Operator

Contact Name:

Contact Title: Not reported Contact Email: Not reported

Facility ID: 57-4683

Owner Name: GLOBAL MONTELLO GROUP CORP.

Owner Address: 800 South St - Suite 500

Owner Address 2: Not reported
Owner Phone: (781) 674-7780
Owner Phone Ext: Not reported

Owner City/State/Zip: Waltham, MA 024531478

Affiliation Type: Primary Contact
Contact Name: David Went
Contact Title: Not reported
Contact Email: Not reported

Facility ID: 57-4683 Owner Name: Stacey Agostini Owner Address: 86 Nashua St Owner Address 2: Not reported Owner Phone: (781) 434-8673 Owner Phone Ext: Not reported Owner City/State/Zip: Fitchburg, MA Class B Operator Affiliation Type:

Contact Name:

Contact Title: Not reported Contact Email: Not reported

Facility ID: 57-4683

Owner Name: GLOBAL MONTELLO GROUP CORP.

Owner Address: 685 Grandview Ave
Owner Address 2: Not reported
Owner Phone: (614) 433-0170
Owner Phone Ext: Not reported
Owner City/State/Zip: Columbus, OH
Affiliation Type: Billing Contact
Contact Name: Megan Kazmierczak

Contact Title: Not reported Contact Email: Not reported

Facility ID: 57-4683

Owner Name: ALLIANCE ENERGY LLC
Owner Address: 800 South St - Suite 500

Owner Address 2: Not reported
Owner Phone: (781) 674-7780
Owner Phone Ext: Not reported

Owner City/State/Zip: Waltham, MA 024531478

Affiliation Type: Property Owner
Contact Name: DAVID J. WENT
Contact Title: Not reported
Contact Email: Not reported

Direction Distance

Elevation Site Database(s) EPA ID Number

## MOBIL OIL SERVICE STATION #961 (Continued)

U002028094

**EDR ID Number** 

Name: MOBIL OIL SERVICE STATION #961

Address: 205 SOUND BEACH AVE

Address 2: Not reported

City, State, Zip: OLD GREENWICH 06870

 Facility ID:
 57-4683

 Substance:
 Used Oil

 Last Use Date:
 09/28/2018

 Tank ID:
 6FR1

Closure Status: Tank was Removed From Ground

Compartment ID: Not reported
Tank Status: Permanently Closed
Secondary Material: Single Walled

Tank Material: Fiberglass Reinforced Plastic

Capacity: 1000
Install Date: 06/01/1986
Overfill Installed: None

Pipe Material: No Piping Associated with Tank or Aboveground Only

Pipe Mode Description: Containment Sumps @ Tanks

Spill Installed: Spill Bucket
Latitude: 41.03191
Longitude: -73.568315
Tank Latitude: 41.03191
Tank Longitude: -73.568315

Contact:

Facility ID: 57-4683

Owner Name: GLOBAL MONTELLO GROUP CORP.

Owner Address: 800 South St - Suite 500

Owner Address 2: Not reported
Owner Phone: (781) 674-7780
Owner Phone Ext: Not reported

Owner City/State/Zip: Waltham, MA 024531478

Affiliation Type: Operator
Contact Name: David Went
Contact Title: Not reported
Contact Email: Not reported

Facility ID: 57-4683

Owner Name: GLOBAL MONTELLO GROUP CORP.

Owner Address: 800 South St - Suite 500

Owner Address 2: Not reported
Owner Phone: (781) 674-7780
Owner Phone Ext: Not reported

Owner City/State/Zip: Waltham, MA 024531478

Affiliation Type: Registrant
Contact Name: David Went
Contact Title: Not reported
Contact Email: Not reported

Facility ID: 57-4683

Owner Name: GLOBAL MONTELLO GROUP CORP.

Owner Address: 800 South St - Suite 500

Owner Address 2: Not reported
Owner Phone: (781) 674-7780
Owner Phone Ext: Not reported

Owner City/State/Zip: Waltham, MA 024531478

Affiliation Type: Owner
Contact Name: David Went

Direction Distance

Elevation Site Database(s) EPA ID Number

## MOBIL OIL SERVICE STATION #961 (Continued)

U002028094

**EDR ID Number** 

Contact Title: Not reported Contact Email: Not reported

Facility ID: 57-4683 Owner Name: Stacey Agostini Owner Address: 86 Nashua St Owner Address 2: Not reported Owner Phone: (781) 434-8673 Owner Phone Ext: Not reported Owner City/State/Zip: Fitchburg, MA Affiliation Type: Class A Operator

Contact Name:

Contact Title: Not reported Contact Email: Not reported

Facility ID: 57-4683

Owner Name: GLOBAL MONTELLO GROUP CORP.

Owner Address: 800 South St - Suite 500

Owner Address 2: Not reported
Owner Phone: (781) 674-7780
Owner Phone Ext: Not reported

Owner City/State/Zip: Waltham, MA 024531478

Affiliation Type: Primary Contact
Contact Name: David Went
Contact Title: Not reported
Contact Email: Not reported

Facility ID: 57-4683 Owner Name: Stacey Agostini 86 Nashua St Owner Address: Owner Address 2: Not reported Owner Phone: (781) 434-8673 Owner Phone Ext: Not reported Owner City/State/Zip: Fitchburg, MA Affiliation Type: Class B Operator

Contact Name: .

Contact Title: Not reported Contact Email: Not reported

Facility ID: 57-4683

Owner Name: GLOBAL MONTELLO GROUP CORP.

Owner Address: 685 Grandview Ave Owner Address 2: Not reported (614) 433-0170 Owner Phone: Owner Phone Ext: Not reported Owner City/State/Zip: Columbus, OH Affiliation Type: **Billing Contact** Contact Name: Megan Kazmierczak Contact Title: Not reported

Contact Email: Not reported

Not reported

Facility ID: 57-4683

Owner Name: ALLIANCE ENERGY LLC
Owner Address: 800 South St - Suite 500

Owner Address 2: Not reported
Owner Phone: (781) 674-7780
Owner Phone Ext: Not reported

Direction Distance

Elevation Site Database(s) EPA ID Number

## MOBIL OIL SERVICE STATION #961 (Continued)

U002028094

**EDR ID Number** 

Owner City/State/Zip: Waltham, MA 024531478
Affiliation Type: Property Owner

Contact Name: DAVID J. WENT
Contact Title: Not reported
Contact Email: Not reported

Name: MOBIL OIL SERVICE STATION #961

Address: 205 SOUND BEACH AVE

Address 2: Not reported

City,State,Zip: OLD GREENWICH 06870

Facility ID: 57-4683
Substance: Not reported
Last Use Date: 09/28/2018

Tank ID: 7

Closure Status: Tank was Removed From Ground

Compartment ID: Not reported
Tank Status: Permanently Closed

Secondary Material: Not reported Tank Material: Not reported

Capacity: 500

Install Date: Not reported Overfill Installed: Not reported Pipe Material: Not reported Pipe Mode Description: Not reported Spill Installed: Not reported Latitude: 41.03191 Longitude: -73.568315 Tank Latitude: 41.03191 Tank Longitude: -73.568315

Contact:

Facility ID: 57-4683

Owner Name: GLOBAL MONTELLO GROUP CORP.

Owner Address: 800 South St - Suite 500

Owner Address 2: Not reported
Owner Phone: (781) 674-7780
Owner Phone Ext: Not reported

Owner City/State/Zip: Waltham, MA 024531478

Affiliation Type: Operator
Contact Name: David Went
Contact Title: Not reported
Contact Email: Not reported

Facility ID: 57-4683

Owner Name: GLOBAL MONTELLO GROUP CORP.

Owner Address: 800 South St - Suite 500

Owner Address 2: Not reported
Owner Phone: (781) 674-7780
Owner Phone Ext: Not reported

Owner City/State/Zip: Waltham, MA 024531478

Affiliation Type: Registrant
Contact Name: David Went
Contact Title: Not reported
Contact Email: Not reported

Facility ID: 57-4683

Owner Name: GLOBAL MONTELLO GROUP CORP.

Direction Distance Elevation

on Site Database(s) EPA ID Number

#### MOBIL OIL SERVICE STATION #961 (Continued)

Owner Address:

800 South St - Suite 500

Owner Address 2: Not reported
Owner Phone: (781) 674-7780
Owner Phone Ext: Not reported

Owner City/State/Zip: Waltham, MA 024531478

Affiliation Type:
Contact Name:
Contact Title:
Contact Email:
Owner
David Went
Not reported
Not reported

Facility ID: 57-4683 Owner Name: Stacey Agostini 86 Nashua St Owner Address: Owner Address 2: Not reported (781) 434-8673 Owner Phone: Owner Phone Ext: Not reported Owner City/State/Zip: Fitchburg, MA Affiliation Type: Class A Operator

Contact Name: .

Contact Title: Not reported Contact Email: Not reported

Facility ID: 57-4683

Owner Name: GLOBAL MONTELLO GROUP CORP.

Owner Address: 800 South St - Suite 500

Owner Address 2: Not reported
Owner Phone: (781) 674-7780
Owner Phone Ext: Not reported

Owner City/State/Zip: Waltham, MA 024531478

Affiliation Type: Primary Contact
Contact Name: David Went
Contact Title: Not reported
Contact Email: Not reported

Facility ID: 57-4683 Owner Name: Stacey Agostini Owner Address: 86 Nashua St Owner Address 2: Not reported (781) 434-8673 Owner Phone: Owner Phone Ext: Not reported Owner City/State/Zip: Fitchburg, MA Affiliation Type: Class B Operator

Contact Name: .

Contact Title: Not reported Contact Email: Not reported

Facility ID: 57-4683

Owner Name: GLOBAL MONTELLO GROUP CORP.

Owner Address: 685 Grandview Ave Owner Address 2: Not reported (614) 433-0170 Owner Phone: Owner Phone Ext: Not reported Owner City/State/Zip: Columbus, OH Affiliation Type: **Billing Contact** Contact Name: Megan Kazmierczak Contact Title: Not reported

Contact Title: Not reported Contact Email: Not reported

**EDR ID Number** 

U002028094

Direction Distance

Elevation Site Database(s) EPA ID Number

#### MOBIL OIL SERVICE STATION #961 (Continued)

U002028094

**EDR ID Number** 

Facility ID: 57-4683

Owner Name: ALLIANCE ENERGY LLC
Owner Address: 800 South St - Suite 500

Owner Address 2: Not reported
Owner Phone: (781) 674-7780
Owner Phone Ext: Not reported

Owner City/State/Zip: Waltham, MA 024531478

Affiliation Type: Property Owner
Contact Name: DAVID J. WENT
Contact Title: Not reported
Contact Email: Not reported

Name: MOBIL OIL SERVICE STATION #961

Address: 205 SOUND BEACH AVE

Address 2: Not reported

City, State, Zip: OLD GREENWICH 06870

Facility ID: 57-4683
Substance: Diesel
Last Use Date: Not reported
Tank ID: 8HR1

Closure Status: Not reported
Compartment ID: Not reported
Tank Status: Currently In Use
Secondary Material: Single Walled

Tank Material: Fiberglass Reinforced Plastic

Capacity: 6000
Install Date: 06/01/1986
Overfill Installed: Audible Alarm

Pipe Material: Rigid Fiberglass Reinforced Plastic

Pipe Mode Description: Containment Sumps @ Dispensers, Containment Sumps @ Tanks, Single Walled

Spill Installed: Spill Bucket
Latitude: 41.03191
Longitude: -73.568315
Tank Latitude: 41.03191
Tank Longitude: -73.568315

Contact:

Facility ID: 57-4683

Owner Name: GLOBAL MONTELLO GROUP CORP.

Owner Address: 800 South St - Suite 500

Owner Address 2: Not reported
Owner Phone: (781) 674-7780
Owner Phone Ext: Not reported

Owner City/State/Zip: Waltham, MA 024531478

Affiliation Type: Operator
Contact Name: David Went
Contact Title: Not reported
Contact Email: Not reported

Facility ID: 57-4683

Owner Name: GLOBAL MONTELLO GROUP CORP.

Owner Address: 800 South St - Suite 500

Owner Address 2: Not reported
Owner Phone: (781) 674-7780
Owner Phone Ext: Not reported

Owner City/State/Zip: Waltham, MA 024531478

Affiliation Type: Registrant

Direction Distance Elevation

ation Site Database(s) EPA ID Number

## MOBIL OIL SERVICE STATION #961 (Continued)

U002028094

**EDR ID Number** 

Contact Name: David Went
Contact Title: Not reported
Contact Email: Not reported

Facility ID: 57-4683

Owner Name: GLOBAL MONTELLO GROUP CORP.

Owner Address: 800 South St - Suite 500

Owner Address 2: Not reported
Owner Phone: (781) 674-7780
Owner Phone Ext: Not reported

Owner City/State/Zip: Waltham, MA 024531478

Affiliation Type:
Contact Name:
Contact Title:
Contact Email:
Owner
David Went
Not reported
Not reported

Facility ID: 57-4683 Owner Name: Stacey Agostini Owner Address: 86 Nashua St Owner Address 2: Not reported Owner Phone: (781) 434-8673 Owner Phone Ext: Not reported Owner City/State/Zip: Fitchburg, MA Affiliation Type: Class A Operator

Contact Name:

Contact Title: Not reported Contact Email: Not reported

Facility ID: 57-4683

Owner Name: GLOBAL MONTELLO GROUP CORP.

Owner Address: 800 South St - Suite 500

Owner Address 2: Not reported
Owner Phone: (781) 674-7780
Owner Phone Ext: Not reported

Owner City/State/Zip: Waltham, MA 024531478

Affiliation Type: Primary Contact
Contact Name: David Went
Contact Title: Not reported
Contact Email: Not reported

Facility ID: 57-4683 Owner Name: Stacey Agostini Owner Address: 86 Nashua St Owner Address 2: Not reported Owner Phone: (781) 434-8673 Owner Phone Ext: Not reported Owner City/State/Zip: Fitchburg, MA Class B Operator Affiliation Type: Contact Name:

Contact Title: Not reported Contact Email: Not reported

Facility ID: 57-4683

Owner Name: GLOBAL MONTELLO GROUP CORP.

Owner Address: 685 Grandview Ave
Owner Address 2: Not reported
Owner Phone: (614) 433-0170

Direction Distance

Elevation Site Database(s) EPA ID Number

## MOBIL OIL SERVICE STATION #961 (Continued)

U002028094

**EDR ID Number** 

Owner Phone Ext:

Owner City/State/Zip:

Affiliation Type:

Contact Name:

Contact Title:

Contact Email:

Not reported

Mogan Kazmierczak

Not reported

Not reported

Facility ID: 57-4683

Owner Name: ALLIANCE ENERGY LLC
Owner Address: 800 South St - Suite 500

Owner Address 2: Not reported
Owner Phone: (781) 674-7780
Owner Phone Ext: Not reported

Owner City/State/Zip: Waltham, MA 024531478

Affiliation Type: Property Owner
Contact Name: DAVID J. WENT
Contact Title: Not reported
Contact Email: Not reported

E47 MOBIL OIL CORP CT MANIFEST S129120468
NNE 205 SOUND BEACH AVE N/A

NNE 205 SOUND BEACH AVE < 1/8 OLD GREENWICH, CT 06870

0.095 mi.

499 ft. Site 5 of 8 in cluster E

Relative: CT MANIFEST:

 Higher
 Name:
 MOBIL OIL CORP

 Actual:
 Address:
 205 SOUND BEACH AVE

 21 ft.
 City,State,Zip:
 OLD GREENWICH, CT 06870

Phone: Not reported
Country: Not reported
Manifest ID: PAC8317175
EPA ID: CTD983878208

Hazardous Waste Manifest:

 Year:
 1993

 Manifest:
 PAC8317175

 EPA ID:
 CTD983878208

Generator Mailing Address: 205 SOUND BEACH AVE Generator City, State, Zip: OLD GREENWICH, CT 06870

Discrepancies: N

 Date Shipped:
 1993-02-09

 Date Received:
 1993-02-15

 Transporter 2 Date:
 1993-02-14

 TSDF EPA ID:
 PAD987266715

TSDF Name: SAFETY KLEEN CORP 2 139 01

TSDF Address: 77 CANAL RD

TSDF City, State, Zip: FAIRLESS HILLS, PA 19030

TSDF Country: USA

Transporter EPA ID: ILD051060408

Transporter Name: SAFETY KLEEN CORP (TRANSP)

Transporter Address: Not reported Transporter City, State, Zip: CT

Transporter Country:
USA
Transporter 2 EPA ID:
Not reported
Transporter 2 Name:
Not reported

Direction Distance

**EDR ID Number** Elevation Site Database(s) **EPA ID Number** 

**MOBIL OIL CORP (Continued)** 

S129120468

Transporter 2 Address: Not reported

Transporter 2 City, State, Zip: CT Transporter 2 Country: USA

US DOT Description: HAZARDOUS WASTE LIQUID

Number of Containers: 001 Container Type: TT Quantity/Weight/Volume: 170/G Batch Number: 999999 **EPA Waste Codes:** D008 - LEAD

Copies:

Alternate Facility Name: Not reported Alternate Facility Address: Not reported Alternate Facility State: Not reported Alternate Facility Date: Not reported

Year: 1993

Manifest: CTF0210565 EPA ID: CTD983878208

Generator Mailing Address: 205 SOUND BEACH AVE OLD GREENWICH, CT 06870 Generator City, State, Zip:

Discrepancies: Ν

Date Shipped: 1993-09-30 Date Received: 1993-10-22 Transporter 2 Date: 1993-09-30 TSDF EPA ID: VAD105838874

TSDF Name: DYNACHEM TECHNOLOGIES INC

TSDF Address: **PO BOX 217 ROUTE 709** TSDF City, State, Zip: NEW CHURCH, VA 23415

TSDF Country: USA

Transporter EPA ID: ILD984908202

Transporter Name: SAFETY KLEEN CORP

Transporter Address: Not reported

Transporter City, State, Zip: CT Transporter Country: USA Transporter 2 EPA ID: Not reported Transporter 2 Name: Not reported Transporter 2 Address: Not reported

Transporter 2 City, State, Zip: CT Transporter 2 Country: USA

HAZARDOUS WASTE LIQUID US DOT Description:

Number of Containers: 001 Container Type: TT Quantity/Weight/Volume: 200/G Batch Number: 999999 **EPA Waste Codes:** D008 - LEAD

Copies: 2

Alternate Facility Name: Not reported Alternate Facility Address: Not reported Alternate Facility State: Not reported Alternate Facility Date: Not reported

Year: 1992 CTF0109467 Manifest: EPA ID: CTD983878208

Generator Mailing Address: 205 SOUND BEACH AVE Generator City, State, Zip: OLD GREENWICH, CT 06870

Discrepancies:

Direction Distance

**EDR ID Number** Elevation Site Database(s) **EPA ID Number** 

MOBIL OIL CORP (Continued)

S129120468

Date Shipped: 1992-05-13 Date Received: 1992-05-14 Transporter 2 Date: Not reported TSDF EPA ID: CTD021816889

UNITED IND SERV DBA ADV LIQ RECY TSDF Name:

TSDF Address: 136 GRACEY AVE TSDF City,State,Zip: MERIDEN, CT 06450

TSDF Country: USA

Transporter EPA ID: NYD006801245

Transporter Name: TYREE BROS ENVIR SVC/TYREE ORG

Transporter Address: Not reported Transporter City, State, Zip: CT Transporter Country: USA Transporter 2 EPA ID: Not reported Transporter 2 Name: Not reported Transporter 2 Address: Not reported

Transporter 2 City, State, Zip: CT Transporter 2 Country: USA

US DOT Description: WASTE FLAMMABLE LIQUID NOS, GASOLINE

Number of Containers: 001 Container Type: TT Quantity/Weight/Volume: 46/G Batch Number: 999999

D001 - IGNITABLE WASTE **EPA Waste Codes:** 

Copies:

Alternate Facility Name: Not reported Alternate Facility Address: Not reported Alternate Facility State: Not reported Alternate Facility Date: Not reported

E48 JOHN MECKEYS SERVICE INC NNE **205 SOUNDBEACH AVE** GREENWICH, CT 06870 < 1/8

CT MANIFEST S129120821

N/A

0.095 mi.

Site 6 of 8 in cluster E 499 ft.

Relative: CT MANIFEST:

Higher JOHN MECKEYS SERVICE INC Name: 205 SOUNDBEACH AVE Address: Actual: GREENWICH, CT 06870 City,State,Zip: 21 ft.

Phone: Not reported Country: Not reported Manifest ID: CTF0928981 EPA ID: CTP000023687

Hazardous Waste Manifest:

Year: 2000 Manifest: CTF0928981 EPA ID: CTP000023687

Generator Mailing Address: 205 SOUNDBEACH AVE Generator City, State, Zip: GREENWICH, CT 06870

Discrepancies:

Date Shipped: 2000-06-29 Date Received: 2000-06-30 Transporter 2 Date: Not reported TSDF EPA ID: CTD021816889

TSDF Name: UNITED OIL RECOVERY DBA ADV LIQ REC

Direction Distance

**EDR ID Number** Elevation Site Database(s) **EPA ID Number** 

## JOHN MECKEYS SERVICE INC (Continued)

S129120821

TSDF Address: 136 GRACEY AVE TSDF City,State,Zip: MERIDEN, CT 06451

TSDF Country: USA

Transporter EPA ID: CTD021816889

UNITED OIL RECOVERY DBA ADV LIQ REC Transporter Name:

Transporter Address: Not reported Transporter City, State, Zip: CT

Transporter Country: USA Transporter 2 EPA ID: Not reported Transporter 2 Name: Not reported Not reported Transporter 2 Address:

Transporter 2 City, State, Zip: CT Transporter 2 Country: USA

US DOT Description: petroleum distillates nos

Number of Containers: 001 DM Container Type: Quantity/Weight/Volume: 18/G Batch Number: 3751, 3751

D001 - IGNITABLE WASTE **EPA Waste Codes:** 

Copies: 1, 2

Alternate Facility Name: Not reported Alternate Facility Address: Not reported Alternate Facility State: Not reported Alternate Facility Date: Not reported

Year: 2000

Manifest: CTF0928923 EPA ID: CTP000023687

Generator Mailing Address: 205 SOUND BEACH AVE Generator City, State, Zip: GREENWICH, CT 06870

Discrepancies: N

Date Shipped: 2000-06-07 Date Received: 2000-06-07 Transporter 2 Date: Not reported TSDF EPA ID: CTD002593887

TSDF Name: BRIDGEPORT UNITED RECYCLE (HITCHCOCK GAS)

TSDF Address: 50 CROSS ST

TSDF City, State, Zip: BRIDGEPORT, CT 06608

TSDF Country: USA

Transporter EPA ID: CTD021816889

UNITED OIL RECOVERY DBA ADV LIQ REC Transporter Name:

Transporter Address: Not reported Transporter City, State, Zip: CT Transporter Country: USA Transporter 2 EPA ID: Not reported Transporter 2 Name: Not reported Not reported

Transporter 2 Address: Transporter 2 City, State, Zip: CT Transporter 2 Country: USA

US DOT Description: env. Hazardous substance liquid nos

Number of Containers: 001 Container Type: TT Quantity/Weight/Volume: 1000/G Batch Number: 3751, 3751

D039 - TETRACHLOROETHYLENE **EPA Waste Codes:** 

Copies: 1.2

Alternate Facility Name: Not reported

Direction Distance

**EDR ID Number** Elevation Site Database(s) **EPA ID Number** 

JOHN MECKEYS SERVICE INC (Continued)

S129120821

Alternate Facility Address: Not reported Alternate Facility State: Not reported Alternate Facility Date: Not reported

E49 **MACKEYS JOHN MOBILE SV STN** 1020161279 **EDR Hist Auto** N/A

NNE 201-205 SOUND BEACH **OLD GREENWICH, CT 06870** < 1/8

0.103 mi.

Site 7 of 8 in cluster E 544 ft. **EDR Hist Auto** 

Relative: Higher

Year: Name: Type: Actual:

MACKEYS JOHN MOBILE SV STN Gasoline Service Stations 28 ft. 1969 1970 MACKEYS JOHN MOBILE SV STN Gasoline Service Stations

Gasoline Service Stations 1971 MACKEYS JOHN MOBILE SV STN MACKEYS JOHN MOBILE SV STN Gasoline Service Stations 1972 1973 MACKEYS JOHN MOBILE SV STN Gasoline Service Stations 1974 MACKEYS JOHN MOBILE SV STN Gasoline Service Stations MACKEYS JOHN MOBILE SV STN 1975 Gasoline Service Stations 1976 MACKEYS JOHN MOBILE SV STN Gasoline Service Stations

F50 **WONG JAMES LAUNDRY & CLEANERS INC** RCRA-SQG 1000456350 NNE 21 ARCADIA RD **FINDS** CTD983876178

< 1/8 **OLD GREENWICH, CT 06870 ECHO** 

0.111 mi.

588 ft. Site 1 of 6 in cluster F Relative: RCRA Listings:

Higher Date Form Received by Agency: 20020220 Handler Name: WONG JAMES LAUNDRY & CLEANERS INC

Actual: 21 ARCADIA RD 28 ft. Handler Address:

OLD GREENWICH, CT 06870 Handler City, State, Zip:

CTD983876178 EPA ID: Contact Name: LINDA NG Contact Address: 21 ARCADIA RD

OLD GREENWICH, CT 06870 Contact City, State, Zip:

Contact Telephone: 203-637-0081 Contact Fax: Not reported Contact Email: Not reported Contact Title: Not reported EPA Region: 01

Land Type: Other Federal Waste Generator Description: Small Quantity Generator

Non-Notifier: Not reported Biennial Report Cycle: Not reported Accessibility: Not reported Active Site Indicator: Handler Activities State District Owner: Not reported State District: Not reported Mailing Address: ARCADIA RD

Mailing City, State, Zip: OLD GREENWICH, CT 06870

Owner Name: LINDA NG

Owner Type: Private

Operator Name: **OPERNAME** 

Private Operator Type:

Map ID MAP FINDINGS Direction

**EDR ID Number** Distance Elevation Site **EPA ID Number** Database(s)

#### WONG JAMES LAUNDRY & CLEANERS INC (Continued)

1000456350

Short-Term Generator Activity: No Importer Activity: No Mixed Waste Generator: Nο Transporter Activity: No Transfer Facility Activity: No Recycler Activity with Storage: No Small Quantity On-Site Burner Exemption: No Smelting Melting and Refining Furnace Exemption: Nο **Underground Injection Control:** No Off-Site Waste Receipt: No Universal Waste Indicator: No Universal Waste Destination Facility: No Federal Universal Waste: No

Active Site Fed-Reg Treatment Storage and Disposal Facility: Not reported Active Site Converter Treatment storage and Disposal Facility: Not reported Active Site State-Reg Treatment Storage and Disposal Facility: Not reported

Active Site State-Reg Handler:

Federal Facility Indicator: Not reported

Hazardous Secondary Material Indicator: NN

Sub-Part K Indicator: Not reported

Commercial TSD Indicator: No

Treatment Storage and Disposal Type: Not reported 2018 GPRA Permit Baseline:

Not on the Baseline 2018 GPRA Renewals Baseline: Not on the Baseline Permit Renewals Workload Universe: Not reported Permit Workload Universe: Not reported Permit Progress Universe: Not reported

Post-Closure Workload Universe: Not reported Closure Workload Universe: Not reported 202 GPRA Corrective Action Baseline:

No Corrective Action Workload Universe: No Subject to Corrective Action Universe: No Non-TSDFs Where RCRA CA has Been Imposed Universe: No TSDFs Potentially Subject to CA Under 3004 (u)/(v) Universe: No TSDFs Only Subject to CA under Discretionary Auth Universe:

Corrective Action Priority Ranking: No NCAPS ranking

No

Environmental Control Indicator: No Institutional Control Indicator: No Human Exposure Controls Indicator: N/A Groundwater Controls Indicator: N/A

Operating TSDF Universe: Not reported Full Enforcement Universe: Not reported

Significant Non-Complier Universe: No Unaddressed Significant Non-Complier Universe: No Addressed Significant Non-Complier Universe: No Significant Non-Complier With a Compliance Schedule Universe: No

Financial Assurance Required: Not reported

Handler Date of Last Change: 20020819 Recognized Trader-Importer: No Recognized Trader-Exporter: Nο Importer of Spent Lead Acid Batteries: No Exporter of Spent Lead Acid Batteries: No

Recycler Activity Without Storage: Not reported Manifest Broker: Not reported

Sub-Part P Indicator: No

Distance Elevation

n Site Database(s) EPA ID Number

#### WONG JAMES LAUNDRY & CLEANERS INC (Continued)

1000456350

**EDR ID Number** 

Hazardous Waste Summary:

Waste Code: F002

Waste Description: THE FOLLOWING SPENT HALOGENATED SOLVENTS: TETRACHLOROETHYLENE,

METHYLENE CHLORIDE, TRICHLOROETHYLENE, 1,1,1-TRICHLOROETHANE,

CHLOROBENZENE, 1,1,2-TRICHLORO-1,2,2-TRIFLUOROETHANE,

ORTHO-DICHLOROBENZENE, TRICHLOROFLUOROMETHANE, AND 1,1,2,

TRICHLOROETHANE; ALL SPENT SOLVENT MIXTURES/BLENDS CONTAINING, BEFORE USE, A TOTAL OF TEN PERCENT OR MORE (BY VOLUME) OF ONE OR MORE OF THE ABOVE HALOGENATED SOLVENTS OR THOSE SOLVENTS LISTED IN F001, F004, AND F005; AND STILL BOTTOMS FROM THE RECOVERY OF THESE SPENT SOLVENTS AND

SPENT SOLVENT MIXTURES.

Handler - Owner Operator:

Owner/Operator Indicator: Owner

Owner/Operator Name: LINDA NG

Legal Status: Private Date Became Current: Not reported Date Ended Current: Not reported **OWNERSTREET** Owner/Operator Address: Owner/Operator City, State, Zip: OWNERCITY, CT Owner/Operator Telephone: 203-555-1212 Owner/Operator Telephone Ext: Not reported Owner/Operator Fax: Not reported Owner/Operator Email: Not reported

Owner/Operator Indicator: Operator

Owner/Operator Name: OPERNAME

Legal Status: Private

Date Became Current: Not reported

Date Ended Current: Not reported

Owner/Operator Address: OPERSTREET

Owner/Operator City, State, Zip: CT

Owner/Operator Telephone: 203-555-1212
Owner/Operator Telephone Ext: Not reported
Owner/Operator Fax: Not reported
Owner/Operator Email: Not reported

Historic Generators:

Receive Date: 19900810
Handler Name: WONG JAMES LAUNDRY & CLEANERS INC

Federal Waste Generator Description: Small Quantity Generator

State District Owner: Not reported

Large Quantity Handler of Universal Waste:

Recognized Trader Importer:

No
Recognized Trader Exporter:

No
Spent Lead Acid Battery Importer:

No
Spent Lead Acid Battery Exporter:

No
Current Record:

No

Non Storage Recycler Activity: Not reported Electronic Manifest Broker: Not reported

Receive Date: 20020220
Handler Name: WONG JAMES LAUNDRY & CLEANERS INC

Federal Waste Generator Description: Small Quantity Generator

State District Owner: Not reported

Large Quantity Handler of Universal Waste: No

Distance Elevation

Site Database(s) EPA ID Number

## WONG JAMES LAUNDRY & CLEANERS INC (Continued)

1000456350

**EDR ID Number** 

Recognized Trader Importer:

Recognized Trader Exporter:

No
Spent Lead Acid Battery Importer:

No
Spent Lead Acid Battery Exporter:

No
Current Record:

Yes

Non Storage Recycler Activity: Not reported Electronic Manifest Broker: Not reported

List of NAICS Codes and Descriptions:

NAICS Codes: No NAICS Codes Found

Facility Has Received Notices of Violation:

Found Violation: No

Agency Which Determined Violation: Not reported Violation Short Description: Not reported Date Violation was Determined: Not reported Actual Return to Compliance Date: Not reported Return to Compliance Qualifier: Not reported Violation Responsible Agency: Not reported Scheduled Compliance Date: Not reported Enforcement Identifier: Not reported Date of Enforcement Action: Not reported Enforcement Responsible Agency: Not reported **Enforcement Docket Number:** Not reported Not reported **Enforcement Attorney:** Corrective Action Component: Not reported Appeal Initiated Date: Not reported Appeal Resolution Date: Not reported Disposition Status Date: Not reported Disposition Status: Not reported Disposition Status Description: Not reported

Consent/Final Order Sequence Number:Not reported

Consent/Final Order Respondent Name: Not reported Consent/Final Order Lead Agency: Not reported

Enforcement Type: Not reported

Enforcement Responsible Person:

Enforcement Responsible Sub-Organization:

Not reported

Not reported

SEP Sequence Number: Not reported

SEP Expenditure Amount: Not reported SEP Scheduled Completion Date: Not reported SEP Actual Date: Not reported SEP Defaulted Date: Not reported SEP Type: Not reported SEP Type Description: Not reported Proposed Amount: Not reported Final Monetary Amount: Not reported Paid Amount: Not reported Final Count: Not reported Final Amount: Not reported

**Evaluation Action Summary:** 

Evaluation Date: 19980501
Evaluation Responsible Agency: State
Found Violation: No

Evaluation Type Description: NON-FINANCIAL RECORD REVIEW

Evaluation Responsible Person Identifier: R1DJC

Direction Distance

**EDR ID Number** Elevation Site Database(s) **EPA ID Number** 

#### WONG JAMES LAUNDRY & CLEANERS INC (Continued)

1000456350

Evaluation Responsible Sub-Organization: Not reported Actual Return to Compliance Date: Not reported Scheduled Compliance Date: Not reported Date of Request: Not reported Date Response Received: Not reported Not reported Request Agency: Former Citation: Not reported

FINDS:

Registry ID: 110002489469

Click Here for FRS Facility Detail Report:

Environmental Interest/Information System:

RCRAInfo is a national information system that supports the Resource Conservation and Recovery Act (RCRA) program through the tracking of events and activities related to facilities that generate, transport, and treat, store, or dispose of hazardous waste. RCRAInfo allows RCRA program staff to track the notification, permit, compliance, and corrective action activities required under RCRA.

Click this hyperlink while viewing on your computer to access additional FINDS: detail in the EDR Site Report.

ECHO:

Envid: 1000456350 Registry ID: 110002489469

DFR URL: http://echo.epa.gov/detailed-facility-report?fid=110002489469

Name: WONG JAMES LAUNDRY & CLEANERS INC

21 ARCADIA RD Address:

OLD GREENWICH, CT 06870 City,State,Zip:

**TIM LUFKIN CT LUST** S105458800 51 SSE **CT CPCS** 9 WILLOW RD. N/A

< 1/8 **OLD GREENWICH, CT 06870** 

0.119 mi. 628 ft.

LUST: Relative: Higher TIM LUFKIN Name: Name 2: Not reported Actual: Address: 9 WILLOW RD. 17 ft. Address 2: Not reported

OLD GREENWICH, CT 06870 City, State, Zip:

LUST Case Id: 36057 Release Date: Not reported Site Case ID: 9902640 Substance: Not reported Release Source: Not reported Release Cause: Not reported Release Identified: Not reported Case Number: Not reported Release Quantity: Not reported

Facility City Number:

Detail As of 06/2020:

TIM LUFKIN Name: Name 2: Not reported

Direction Distance Elevation

on Site Database(s) EPA ID Number

TIM LUFKIN (Continued) S105458800

Address: 9 WILLOW RD.

City, State, Zip: OLD GREENWICH, CT 06870

Address 2: Not reported
LUST Id: 8006
UST Facility Id: Not reported
LUST Case Id: 36057
Lust Status: Lust Completed

**Processing Status:** Not reported EPA Reportable: False Motor Fuel: False False Diesel: Gasoline: False Other: False Other Release: Not reported No Release: False Leak: False Tank: False Piping: False Overfill: False Removal: False Incident Date: 04/26/1999 Entry Date: Not reported Site Case Id: 9902640 UST Site Id: Not reported Cost Recovery Spill Case #: Not reported Old SITS Number: Not reported Case Log Id: Not reported

Monthly Report Id: 0

UST Owner Id:

LUST Owner Id:

Not reported

Not reported

Not reported

S187

Contact Info: Not reported Contact EMail: Not reported Site Contact City, St, Zip: UNKNOWN Not reported 2nd Contact: 2nd Contact EMail: Not reported 2nd Contact Address: Not reported 2nd Contact City, St, Zip: UNKNOWN 2nd Contact Address 2: Not reported 2nd Contact City 2: Not reported 2nd Contact Phone Number: Not reported 2nd Contact Fax Number: Not reported 2nd Contact Type: Not reported

Facility City Num: 57

Site Contact: Not reported Site Contact Address: Not reported Site Contact Add 2: Not reported Site Contact City 2: Not reported Site Contact Phone: Not reported Site Contact Fax: Not reported Not reported Site Contact Type: Department Contact 1: Not reported Not reported Department Contact 2: Referral Source: Not reported Offsite Source: False Date Referred: Not reported Emergency: False

**EDR ID Number** 

MAP FINDINGS Map ID Direction

Distance Elevation

Site Database(s) **EPA ID Number** 

TIM LUFKIN (Continued) S105458800

Private Heating Fuel: True Commercial Heating Fuel: False Commercial HF < 2100 Gal.: False Commercial HF > 2100 Gal.: False Commercial HF - Size Unk: False No LUST Site: False Cost Recvry Prgm Candidate: False OCSRD Complete: True Follow Up Flag: False Alternate Water Supply: False Relocation: False Responsible Party: False Responsible EMail: Not reported Resp Party Name: Not reported Resp Party Address: Not reported Resp Party City, St, Zip: Not reported Resp Party Town Number: UNKNOWN Resp Party Phone: Not reported Resp Party Fax: Not reported Resp Party Name 2: Not reported Resp Party Address 2: Not reported Resp Party Phone 2: Not reported

Investigator Id: 35

Follow Update: Not reported Area Lextent: Not reported Annual Precipitation: Not reported Affected Population: Not reported Population Setting: Not reported **Ground Water Direction:** Not reported **Ground Water Gradient:** Not reported Hydro Basin: Not reported Drastic: Not reported Geo Setting: Not reported **Ground Water Classification:** Not reported Not reported Receptor:

Ground Water Depth: Not reported Areas Of Concern: Not reported Free Product Inches: Not reported Fund Date: Not reported

Not reported

Ground Water Flow Direction:

Fund Planned: No Fund Obligated: No Fund Outlayed: No Fund Judgment: No Fund Recovered: No Cellar Borings: False Install Micro Wells: False Ground Water Sample: False Soil Sample: False Soil Gas: False Site Inspect: False Soil Excavate: False Geo Probe: False Survey: False Potable Well Sample: False Sample MWS: False Ground Water Gauging: False

Direction Distance Elevation

tance EDR ID Number evation Site Database(s) EPA ID Number

TIM LUFKIN (Continued) S105458800

Soil Venting: False False Active: NOV Action: None NOV Issued: Not reported NOV Due: Not reported NOV Received: Not reported NOV Closed: Not reported NOV Disc Date: Not reported NOV Issued Date: Not reported NOV Compliance Sched: Not reported NOV Admin Order: Not reported NOV Referred To Ag: Not reported Stop All NOV Actions: False Release Invest Rpt: False DEP App Letter 1: False Correct Action Plan: False DEP App Letter 2: False Rem Sys Install: False Rem Sys Install Date: Not reported Closure Date: Not reported Rem Sys Monitoring Rpt: False **Qrtly Gwater Mon Rpts:** False Closure Req Rpt: False **DEP Closure Letter:** False Referred To: Not reported No Wells: Not reported Lph Wells: Not reported User Stamp: Not reported

Date Stamp: Not reported Correspondence: Not reported Not reported Environmental Impact: FollowUp: Not reported **GW Comments:** Not reported Location Desc: Not reported Not reported NOV Comments: Not reported Release Desc:

Running Comments: 550, Heating Oil, PRIVATE, 550 UST MAY BE 40 YEARS OLD

Work Performed: Not reported

CPCS:

Name: TIM LUFKIN Address: 9 WILLOW RD.

City, State, Zip: OLD GREENWICH, CT 06870

Site Type: LUST
Lust Status code: 4

Lust Status: Lust Completed (DEP's significant hazard definition)

PTP Form: Not reported Program: Not reported

Comments: 550, Heating Oil, Private, 550 Ust May Be 40 Years Old Site Type Definition: Leaking Underground Storage Tanks Completed

Direction Distance

Elevation Site Database(s) EPA ID Number

E52 OLD GREENWICH FIRE STATION CT UST U002174224
North SOUND BEACH AVENUE N/A

1/8-1/4 GREENWICH, CT

0.127 mi.

672 ft. Site 8 of 8 in cluster E

Relative: UST:
Higher Name: OLD GREENWICH FIRE STATION
Actual: Address: SOUND BEACH AVENUE

Actual: Address: SOUND BEACT
25 ft. Address 2: Not reported
City State Zip: GREENWICH

City,State,Zip: GREENWICH Facility ID: 57-5136

Substance: Heating Oil(on-site consumption)

Last Use Date: Not reported

Tank ID: A1

Closure Status: Tank was Abandoned in Ground

Compartment ID: a

Tank Status: Permanently Closed Secondary Material: Not reported

Tank Material: Asphalt Coated or Bare Steel

Capacity: 1500 01/01/1950 Install Date: Overfill Installed: Not reported Pipe Material: Bare Steel Pipe Mode Description: Not reported Spill Installed: Not reported Latitude: 41.02639 Longitude: -73.62889 Tank Latitude: 41.03134 Tank Longitude: -73.56849

Contact:

Facility ID: 57-5136

Owner Name: ALAN MONELLI
Owner Address: 101 FIELD POINT RD

Owner Address 2: TOWN HALL
Owner Phone: (203) 622-7743
Owner Phone Ext: Not reported

Owner City/State/Zip: GREENWICH, CT 068306463

Affiliation Type: Billing Contact
Contact Name: Not reported
Contact Title: Not reported
Contact Email: Not reported

Facility ID: 57-5136

Owner Name: TOWN OF GREENWICH
Owner Address: 101 FIELD POINT RD

Owner Address 2: Not reported
Owner Phone: (203) 622-3718
Owner Phone Ext: Not reported

Owner City/State/Zip: GREENWICH, CT 068306463

Affiliation Type:

Contact Name:

Contact Title:

Contact Email:

Owner

Not reported

Not reported

Not reported

Facility ID: 57-5136

Owner Name: TOWN OF GREENWICH
Owner Address: 101 FIELD POINT RD

Owner Address 2: Not reported

Direction Distance

Elevation Site Database(s) EPA ID Number

# **OLD GREENWICH FIRE STATION (Continued)**

U002174224

**EDR ID Number** 

Owner Phone: Not reported Owner Phone Ext: Not reported

Owner City/State/Zip: GREENWICH, CT 068306463

Affiliation Type: Registrant
Contact Name: Not reported
Contact Title: Not reported
Contact Email: Not reported

Name: OLD GREENWICH FIRE STATION

Address: SOUND BEACH AVENUE

Address 2: Not reported
City, State, Zip: GREENWICH
Facility ID: 57-5136
Substance: Gasoline
Last Use Date: 07/01/1990

Tank ID: B1

Closure Status: Tank was Removed From Ground

Compartment ID: a

Tank Status: Permanently Closed

Secondary Material: Not reported

Tank Material: Asphalt Coated or Bare Steel

Capacity: 550 Install Date: 01/01/1950 Overfill Installed: Not reported Pipe Material: Bare Steel Pipe Mode Description: Not reported Spill Installed: Not reported 41.02639 Latitude: -73.62889 Longitude: Tank Latitude: 41.03134 Tank Longitude: -73.56849

Contact:

Facility ID: 57-5136

Owner Name: ALAN MONELLI
Owner Address: 101 FIELD POINT RD

Owner Address 2: TOWN HALL
Owner Phone: (203) 622-7743
Owner Phone Ext: Not reported

Owner City/State/Zip: GREENWICH, CT 068306463

Affiliation Type: Billing Contact
Contact Name: Not reported
Contact Title: Not reported
Contact Email: Not reported

Facility ID: 57-5136

Owner Name: TOWN OF GREENWICH
Owner Address: 101 FIELD POINT RD

Owner Address 2: Not reported
Owner Phone: (203) 622-3718
Owner Phone Ext: Not reported

Owner City/State/Zip: GREENWICH, CT 068306463

Affiliation Type:
Contact Name:
Contact Title:
Contact Email:

Owner
Not reported
Not reported
Not reported

Direction Distance

**EDR ID Number** Elevation Site Database(s) **EPA ID Number** 

**OLD GREENWICH FIRE STATION (Continued)** 

U002174224

Facility ID: 57-5136

TOWN OF GREENWICH Owner Name: Owner Address: 101 FIELD POINT RD

Owner Address 2: Not reported Owner Phone: Not reported Owner Phone Ext: Not reported

Owner City/State/Zip: GREENWICH, CT 068306463

Affiliation Type: Registrant Contact Name: Not reported Contact Title: Not reported Contact Email: Not reported

**SOUNDVIEW NORTH SERVICENTER** F53

CT UST U002028208 N/A

ΝE 35 ARCADIA RD

1/8-1/4 **OLD GREENWICH, CT 06870** 

0.130 mi.

Site 2 of 6 in cluster F 686 ft.

UST: Relative: Higher Name:

SOUNDVIEW NORTH SERVICENTER

Address: 35 ARCADIA RD Actual: Address 2: Not reported 22 ft.

OLD GREENWICH 06870 City,State,Zip:

Facility ID: 57-4983 Substance: Gasoline Last Use Date: 03/13/2020 Tank ID: A1R

Tank was Removed From Ground Closure Status:

Compartment ID: Not reported Tank Status: Permanently Closed Secondary Material: Single Walled

Tank Material: Coated & Cathodically Protected Steel (sti-P3)

Capacity: 6000 Install Date: 04/01/1990 Flapper Device Overfill Installed:

Pipe Material: Rigid Fiberglass Reinforced Plastic

Pipe Mode Description: Containment Sumps @ Tanks, Double Walled

Spill Installed: Spill Bucket Latitude: 41.032203 Longitude: -73.566393 Tank Latitude: 41.032203 Tank Longitude: -73.566393

Contact:

Facility ID: 57-4983 Owner Name: 7-ELEVEN, INC. Owner Address: PO Box 711

Owner Address 2: **GASOLINE COMPLIANCE** 

Owner Phone: (937) 863-7071 Owner Phone Ext: Not reported Dallas, TX 752210711 Owner City/State/Zip: **Primary Contact** Affiliation Type:

Contact Name: Brandie Lehman Contact Title: Not reported Contact Email: Not reported

Facility ID: 57-4983

Distance Elevation

ion Site Database(s) EPA ID Number

# SOUNDVIEW NORTH SERVICENTER (Continued)

U002028208

**EDR ID Number** 

Owner Name: Glenn D'Antuono
Owner Address: 105 Fieldcrest Ave
Owner Address 2: Suite 505
Owner Phone: (609) 901-1757
Owner Phone Ext: Not reported
Owner City/State/Zip: Edison, NJ
Affiliation Type: Class B Operator

Contact Name:

Contact Title: Not reported Contact Email: Not reported

Facility ID: 57-4983
Owner Name: 7-ELEVEN, INC.
Owner Address: PO Box 711

Owner Address 2: GASOLINE COMPLIANCE

Owner Phone: (937) 863-7071 Owner Phone Ext: Not reported

Owner City/State/Zip: Dallas, TX 752210711

Affiliation Type: Owner

Contact Name: Brandie Lehman
Contact Title: Not reported
Contact Email: Not reported

Facility ID: 57-4983

Owner Name: 7-ELEVEN, INC.
Owner Address: PO Box 711

Owner Address 2: GASOLINE COMPLIANCE

Owner Phone: (937) 863-7071
Owner Phone Ext: Not reported
Owner City/State/Zip: Dallas, TX 752210711
Affiliation Type: Billing Contact

Contact Name: Brandie Lehman
Contact Title: Not reported
Contact Email: Not reported

Facility ID: 57-4983 Owner Name: Brandie Lehman Owner Address: 500 Speedway Dr Owner Address 2: Not reported (937) 863-7071 Owner Phone: Owner Phone Ext: Not reported Owner City/State/Zip: Enon, OH Affiliation Type: Class A Operator

Contact Name: .

Contact Title: Not reported Contact Email: Not reported

Facility ID: 57-4983

Owner Name: 7-ELEVEN, INC.
Owner Address: PO Box 711

Owner Address 2: GASOLINE COMPLIANCE

Owner Phone: (937) 863-7071 Owner Phone Ext: Not reported

Owner City/State/Zip: Dallas, TX 752210711

Affiliation Type: Registrant
Contact Name: Brandie Lehman
Contact Title: Not reported

Direction Distance

**EDR ID Number** Elevation Site Database(s) **EPA ID Number** 

# **SOUNDVIEW NORTH SERVICENTER (Continued)**

U002028208

Not reported Contact Email:

Facility ID: 57-4983 Owner Name: Peter Parente Owner Address: 35 ARCADIA RD Owner Address 2: Not reported Owner Phone: (203) 637-2033 Owner Phone Ext: Not reported

Owner City/State/Zip: OLD GREENWICH, CT 068701701

Affiliation Type: Operator

Contact Name:

Contact Title: Not reported Not reported Contact Email:

Facility ID: 57-4983

APACHE OIL COMPANY, INC. Owner Name:

Owner Address: 261 LEDYARD ST Owner Address 2: Not reported Owner Phone: (860) 437-6200 Owner Phone Ext: Not reported

Owner City/State/Zip: NEW LONDON, CT 063205337

Affiliation Type: **Property Owner** Contact Name: WILLIAM CASTLE Contact Title: Not reported Contact Email: Not reported

Name: SOUNDVIEW NORTH SERVICENTER

Address: 35 ARCADIA RD Address 2: Not reported

City,State,Zip: OLD GREENWICH 06870

Facility ID: 57-4983 Substance: Gasoline Last Use Date: 03/13/2020 Tank ID: B1R

Closure Status: Tank was Removed From Ground

Compartment ID: Not reported Tank Status: Permanently Closed Secondary Material: Single Walled

Coated & Cathodically Protected Steel (sti-P3) Tank Material:

Capacity: 6000 Install Date: 04/01/1990 Overfill Installed: Flapper Device

Pipe Material: Rigid Fiberglass Reinforced Plastic

Pipe Mode Description: Containment Sumps @ Tanks, Double Walled

Spill Installed: Spill Bucket Latitude: 41.032203 Longitude: -73.566393 Tank Latitude: 41.032203 Tank Longitude: -73.566393

Contact:

Facility ID: 57-4983 Owner Name: 7-ELEVEN, INC. Owner Address: PO Box 711

**GASOLINE COMPLIANCE** Owner Address 2:

Owner Phone: (937) 863-7071 Owner Phone Ext: Not reported

Direction

Elevation Site Database(s) EPA ID Number

# SOUNDVIEW NORTH SERVICENTER (Continued)

U002028208

**EDR ID Number** 

Owner City/State/Zip: Dallas, TX 752210711
Affiliation Type: Primary Contact
Contact Name: Brandie Lehman
Contact Title: Not reported
Contact Email: Not reported

Facility ID: 57-4983

Owner Name: Glenn D'Antuono
Owner Address: 105 Fieldcrest Ave
Owner Address 2: Suite 505
Owner Phone: (609) 901-1757
Owner Phone Ext: Not reported
Owner City/State/Zip: Edison, NJ

Contact Name:

Affiliation Type:

Contact Title: Not reported Contact Email: Not reported

Facility ID: 57-4983

Owner Name: 7-ELEVEN, INC.
Owner Address: PO Box 711

Owner Address 2: GASOLINE COMPLIANCE

Class B Operator

Owner Phone: (937) 863-7071 Owner Phone Ext: Not reported

Owner City/State/Zip: Dallas, TX 752210711

Affiliation Type: Owner

Contact Name: Brandie Lehman
Contact Title: Not reported
Contact Email: Not reported

Facility ID: 57-4983
Owner Name: 7-ELEVEN, INC.
Owner Address: PO Box 711

Owner Address 2: GASOLINE COMPLIANCE

Owner Phone: (937) 863-7071 Owner Phone Ext: Not reported

Owner City/State/Zip: Dallas, TX 752210711
Affiliation Type: Billing Contact
Contact Name: Brandie Lehman
Contact Title: Not reported
Contact Email: Not reported

Facility ID: 57-4983

Owner Name:

Owner Address:

Owner Address 2:

Owner Phone:

Owner Phone Ext:

Owner City/State/Zip:

Affiliation Type:

Brandie Lehman

500 Speedway Dr

Not reported

(937) 863-7071

Not reported

Enon, OH

Class A Operator

Contact Name:

Contact Title: Not reported Contact Email: Not reported

Facility ID: 57-4983

Owner Name: 7-ELEVEN, INC.
Owner Address: PO Box 711

Direction Distance

Elevation Site Database(s) EPA ID Number

### **SOUNDVIEW NORTH SERVICENTER (Continued)**

U002028208

**EDR ID Number** 

Owner Address 2: GASOLINE COMPLIANCE

Owner Phone: (937) 863-7071 Owner Phone Ext: Not reported

Owner City/State/Zip: Dallas, TX 752210711

Affiliation Type: Registrant
Contact Name: Brandie Lehman
Contact Title: Not reported
Contact Email: Not reported

Facility ID: 57-4983
Owner Name: Peter Parente
Owner Address: 35 ARCADIA RD
Owner Address 2: Not reported
Owner Phone: (203) 637-2033
Owner Phone Ext: Not reported

Owner City/State/Zip: OLD GREENWICH, CT 068701701

Affiliation Type: Operator

Contact Name:

Contact Title: Not reported Contact Email: Not reported

Facility ID: 57-4983

Owner Name: APACHE OIL COMPANY, INC.

Owner Address: 261 LEDYARD ST
Owner Address 2: Not reported
Owner Phone: (860) 437-6200
Owner Phone Ext: Not reported

Owner City/State/Zip: NEW LONDON, CT 063205337

Affiliation Type: Property Owner
Contact Name: WILLIAM CASTLE
Contact Title: Not reported
Contact Email: Not reported

Name: SOUNDVIEW NORTH SERVICENTER

Address: 35 ARCADIA RD Address 2: Not reported

City,State,Zip: OLD GREENWICH 06870

 Facility ID:
 57-4983

 Substance:
 Gasoline

 Last Use Date:
 03/13/2020

 Tank ID:
 C1R

Closure Status: Tank was Removed From Ground

Compartment ID: Not reported
Tank Status: Permanently Closed
Secondary Material: Single Walled

Tank Material: Coated & Cathodically Protected Steel (sti-P3)

Capacity: 6000
Install Date: 04/01/1990
Overfill Installed: Flapper Device

Pipe Material: Rigid Fiberglass Reinforced Plastic

Pipe Mode Description: Containment Sumps @ Tanks, Double Walled

 Spill Installed:
 Spill Bucket

 Latitude:
 41.032203

 Longitude:
 -73.566393

 Tank Latitude:
 41.032203

 Tank Longitude:
 -73.566393

Direction Distance Elevation

Site Database(s) EPA ID Number

### **SOUNDVIEW NORTH SERVICENTER (Continued)**

U002028208

**EDR ID Number** 

Contact:

Facility ID: 57-4983
Owner Name: 7-ELEVEN, INC.
Owner Address: PO Box 711

Owner Address 2: GASOLINE COMPLIANCE

Owner Phone: (937) 863-7071 Owner Phone Ext: Not reported

Owner City/State/Zip: Dallas, TX 752210711
Affiliation Type: Primary Contact
Contact Name: Brandie Lehman
Contact Title: Not reported
Contact Email: Not reported

Facility ID: 57-4983

Owner Name: Glenn D'Antuono
Owner Address: 105 Fieldcrest Ave
Owner Address 2: Suite 505
Owner Phone: (609) 901-1757
Owner Phone Ext: Not reported
Owner City/State/Zip: Edison, NJ
Affiliation Type: Class B Operator

Contact Name:

Contact Title: Not reported
Contact Email: Not reported

Facility ID: 57-4983
Owner Name: 7-ELEVEN, INC.
Owner Address: PO Box 711

Owner Address 2: GASOLINE COMPLIANCE

Owner Phone: (937) 863-7071
Owner Phone Ext: Not reported

Owner City/State/Zip: Dallas, TX 752210711

Affiliation Type: Owner

Contact Name: Brandie Lehman
Contact Title: Not reported
Contact Email: Not reported

Facility ID: 57-4983
Owner Name: 7-ELEVEN, INC.
Owner Address: PO Box 711

Owner Address 2: GASOLINE COMPLIANCE

Owner Phone: (937) 863-7071
Owner Phone Ext: Not reported
Owner City/State/Zip: Dallas, TX 752210711
Affiliation Type: Billing Contact
Contact Name: Brandie Lehman
Contact Title: Not reported
Contact Email: Not reported

Facility ID: 57-4983 Owner Name: Brandie Lehman Owner Address: 500 Speedway Dr Owner Address 2: Not reported Owner Phone: (937) 863-7071 Owner Phone Ext: Not reported Owner City/State/Zip: Enon, OH Class A Operator Affiliation Type:

Direction Distance

Elevation Site Database(s) EPA ID Number

# SOUNDVIEW NORTH SERVICENTER (Continued)

U002028208

**EDR ID Number** 

Contact Name:

Contact Title: Not reported Contact Email: Not reported

Facility ID: 57-4983
Owner Name: 7-ELEVEN, INC.
Owner Address: PO Box 711

Owner Address 2: GASOLINE COMPLIANCE

Owner Phone: (937) 863-7071
Owner Phone Ext: Not reported
Owner City/State/Zip: Dallas, TX 752210711

Affiliation Type: Registrant
Contact Name: Brandie Lehman
Contact Title: Not reported
Contact Email: Not reported

Facility ID: 57-4983
Owner Name: Peter Parente
Owner Address: 35 ARCADIA RD
Owner Address 2: Not reported
Owner Phone: (203) 637-2033
Owner Phone Ext: Not reported

Owner City/State/Zip: OLD GREENWICH, CT 068701701

Affiliation Type: Operator

Contact Name:

Contact Title: Not reported Contact Email: Not reported

Facility ID: 57-4983

Owner Name: APACHE OIL COMPANY, INC.

Owner Address: 261 LEDYARD ST
Owner Address 2: Not reported
Owner Phone: (860) 437-6200
Owner Phone Ext: Not reported

Owner City/State/Zip: NEW LONDON, CT 063205337

Affiliation Type: Property Owner
Contact Name: WILLIAM CASTLE
Contact Title: Not reported
Contact Email: Not reported

Name: SOUNDVIEW NORTH SERVICENTER

Address: 35 ARCADIA RD Address 2: Not reported

City, State, Zip: OLD GREENWICH 06870

Facility ID: 57-4983
Substance: Gasoline
Last Use Date: Not reported
Tank ID: D
Closure Status: Not reported

Compartment ID:

Tank Status: Currently In Use Secondary Material: Double Walled

Tank Material: Fiberglass Reinforced Plastic

Capacity: 5000 Install Date: 05/19/2020

Overfill Installed: Audible Alarm,Flapper Device

Direction Distance

**EDR ID Number** Elevation Site Database(s) **EPA ID Number** 

# **SOUNDVIEW NORTH SERVICENTER (Continued)**

U002028208

Pipe Material: Rigid Fiberglass Reinforced Plastic

Containment Sumps @ Dispensers, Containment Sumps @ Tanks, Double Walled Pipe Mode Description:

Spill Installed: Spill Bucket Latitude: 41.032203 Longitude: -73.566393 Tank Latitude: 41.032203 Tank Longitude: -73.566393

Contact:

Facility ID: 57-4983

Owner Name: 7-ELEVEN, INC. Owner Address: PO Box 711

Owner Address 2: **GASOLINE COMPLIANCE** 

Owner Phone: (937) 863-7071 Owner Phone Ext: Not reported

Owner City/State/Zip: Dallas, TX 752210711 Affiliation Type: **Primary Contact** Contact Name: Brandie Lehman Contact Title: Not reported Contact Email: Not reported

Facility ID: 57-4983

Owner Name: Glenn D'Antuono Owner Address: 105 Fieldcrest Ave

Owner Address 2: Suite 505 Owner Phone: (609) 901-1757 Owner Phone Ext: Not reported Owner City/State/Zip: Edison, NJ Affiliation Type: Class B Operator

Contact Name:

Not reported Contact Title: Contact Email: Not reported

Facility ID: 57-4983

Owner Name: 7-ELEVEN, INC. Owner Address: PO Box 711

Owner Address 2: **GASOLINE COMPLIANCE** 

Owner Phone: (937) 863-7071 Owner Phone Ext: Not reported

Owner City/State/Zip: Dallas, TX 752210711

Affiliation Type: Owner Contact Name: Brandie Lehman Contact Title: Not reported Contact Email: Not reported

Facility ID: 57-4983 7-ELEVEN, INC. Owner Name: Owner Address: PO Box 711

GASOLINE COMPLIANCE Owner Address 2:

Owner Phone: (937) 863-7071 Owner Phone Ext: Not reported Owner City/State/Zip: Dallas, TX 752210711

Affiliation Type: **Billing Contact** Contact Name: Brandie Lehman Contact Title: Not reported Contact Email: Not reported

Facility ID: 57-4983

Direction Distance

Elevation Site Database(s) EPA ID Number

# SOUNDVIEW NORTH SERVICENTER (Continued)

U002028208

**EDR ID Number** 

Owner Name: Brandie Lehman
Owner Address: 500 Speedway Dr
Owner Address 2: Not reported
Owner Phone: (937) 863-7071
Owner Phone Ext: Not reported
Owner City/State/Zip: Enon, OH
Affiliation Type: Class A Operator

Contact Name:

Contact Title: Not reported Contact Email: Not reported

Facility ID: 57-4983
Owner Name: 7-ELEVEN, INC.
Owner Address: PO Box 711

Owner Address 2: GASOLINE COMPLIANCE

Owner Phone: (937) 863-7071
Owner Phone Ext: Not reported

Owner City/State/Zip: Dallas, TX 752210711

Affiliation Type: Registrant
Contact Name: Brandie Lehman
Contact Title: Not reported
Contact Email: Not reported

Facility ID: 57-4983
Owner Name: Peter Parente
Owner Address: 35 ARCADIA RD
Owner Address 2: Not reported
Owner Phone: (203) 637-2033
Owner Phone Ext: Not reported

Owner City/State/Zip: OLD GREENWICH, CT 068701701

Affiliation Type: Operator

Contact Name:

Contact Title: Not reported Contact Email: Not reported

Facility ID: 57-4983

Owner Name: APACHE OIL COMPANY, INC.

Owner Address: 261 LEDYARD ST
Owner Address 2: Not reported
Owner Phone: (860) 437-6200
Owner Phone Ext: Not reported

Owner City/State/Zip: NEW LONDON, CT 063205337

Affiliation Type: Property Owner
Contact Name: WILLIAM CASTLE
Contact Title: Not reported
Contact Email: Not reported

Name: SOUNDVIEW NORTH SERVICENTER

Address: 35 ARCADIA RD Address 2: Not reported

City, State, Zip: OLD GREENWICH 06870

Facility ID: 57-4983
Substance: Gasoline
Last Use Date: Not reported

Tank ID:

Closure Status: Not reported

Direction Distance

**EDR ID Number** Elevation Site Database(s) **EPA ID Number** 

# **SOUNDVIEW NORTH SERVICENTER (Continued)**

U002028208

Compartment ID:

Currently In Use Tank Status: Secondary Material: Double Walled

Tank Material: Fiberglass Reinforced Plastic

Capacity: 5000 Install Date: 05/29/2020

Overfill Installed: Audible Alarm, Flapper Device Rigid Fiberglass Reinforced Plastic Pipe Material:

Pipe Mode Description: Containment Sumps @ Dispensers, Double Walled

Spill Installed: Spill Bucket 41.032203 Latitude: Longitude: -73.566393 41.032203 Tank Latitude: Tank Longitude: -73.566393

Contact:

Facility ID: 57-4983 Owner Name: 7-ELEVEN, INC. Owner Address: PO Box 711

Owner Address 2: **GASOLINE COMPLIANCE** 

(937) 863-7071 Owner Phone: Owner Phone Ext: Not reported

Dallas, TX 752210711 Owner City/State/Zip: Affiliation Type: **Primary Contact** Contact Name: Brandie Lehman Contact Title: Not reported Contact Email: Not reported

Facility ID: 57-4983

Owner Name: Glenn D'Antuono Owner Address: 105 Fieldcrest Ave

Owner Address 2: Suite 505 Owner Phone: (609) 901-1757 Owner Phone Ext: Not reported Owner City/State/Zip: Edison, NJ Affiliation Type: Class B Operator

Contact Name:

Not reported Contact Title: Contact Email: Not reported

Facility ID: 57-4983

7-ELEVEN, INC. Owner Name: Owner Address: PO Box 711

Owner Address 2: **GASOLINE COMPLIANCE** 

Owner Phone: (937) 863-7071 Owner Phone Ext: Not reported

Owner City/State/Zip: Dallas, TX 752210711

Affiliation Type: Owner

Brandie Lehman Contact Name: Contact Title: Not reported Contact Email: Not reported

Facility ID: 57-4983 Owner Name: 7-ELEVEN, INC. Owner Address: PO Box 711

**GASOLINE COMPLIANCE** Owner Address 2:

Owner Phone: (937) 863-7071 Owner Phone Ext: Not reported

Direction Distance

Elevation Site Database(s) EPA ID Number

# SOUNDVIEW NORTH SERVICENTER (Continued)

U002028208

**EDR ID Number** 

Owner City/State/Zip:

Affiliation Type:

Contact Name:

Contact Title:

Contact Email:

Dallas, TX 752210711

Billing Contact

Brandie Lehman

Not reported

Not reported

Facility ID: 57-4983 Owner Name: Brandie Lehman Owner Address: 500 Speedway Dr Owner Address 2: Not reported (937) 863-7071 Owner Phone: Owner Phone Ext: Not reported Owner City/State/Zip: Enon, OH Affiliation Type: Class A Operator

Contact Name:

Contact Title: Not reported Contact Email: Not reported

Facility ID: 57-4983

Owner Name: 7-ELEVEN, INC.
Owner Address: PO Box 711

Owner Address 2: GASOLINE COMPLIANCE

Owner Phone: (937) 863-7071 Owner Phone Ext: Not reported

Owner City/State/Zip: Dallas, TX 752210711

Affiliation Type: Registrant
Contact Name: Brandie Lehman
Contact Title: Not reported
Contact Email: Not reported

Facility ID: 57-4983
Owner Name: Peter Parente
Owner Address: 35 ARCADIA RD
Owner Address 2: Not reported
Owner Phone: (203) 637-2033
Owner Phone Ext: Not reported

Owner City/State/Zip: OLD GREENWICH, CT 068701701

Affiliation Type: Operator

Contact Name:

Contact Title: Not reported Contact Email: Not reported

Facility ID: 57-4983

Owner Name: APACHE OIL COMPANY, INC.

Owner Address: 261 LEDYARD ST
Owner Address 2: Not reported
Owner Phone: (860) 437-6200
Owner Phone Ext: Not reported

Owner City/State/Zip: NEW LONDON, CT 063205337

Affiliation Type: Property Owner
Contact Name: WILLIAM CASTLE
Contact Title: Not reported
Contact Email: Not reported

Name: SOUNDVIEW NORTH SERVICENTER

Address: 35 ARCADIA RD

Direction Distance

Elevation Site Database(s) **EPA ID Number** 

### **SOUNDVIEW NORTH SERVICENTER (Continued)**

Not reported

OLD GREENWICH 06870 City,State,Zip:

Facility ID: 57-4983 Substance: Gasoline Last Use Date: Not reported

Tank ID:

Address 2:

Closure Status: Not reported

Compartment ID:

Tank Status: Currently In Use Secondary Material: **Double Walled** 

Tank Material: Fiberglass Reinforced Plastic

Capacity: 5000 Install Date: 05/29/2020

Overfill Installed: Audible Alarm, Flapper Device Rigid Fiberglass Reinforced Plastic Pipe Material:

Pipe Mode Description: Containment Sumps @ Dispensers, Double Walled

Spill Installed: Spill Bucket 41.032203 Latitude: Longitude: -73.566393 Tank Latitude: 41.032203 Tank Longitude: -73.566393

Contact:

Facility ID: 57-4983 7-ELEVEN, INC. Owner Name: Owner Address: PO Box 711

Owner Address 2: **GASOLINE COMPLIANCE** 

Owner Phone: (937) 863-7071 Owner Phone Ext: Not reported

Owner City/State/Zip: Dallas, TX 752210711 Affiliation Type: **Primary Contact** Contact Name: Brandie Lehman Contact Title: Not reported Contact Email: Not reported

Facility ID: 57-4983

Owner Name: Glenn D'Antuono Owner Address: 105 Fieldcrest Ave Owner Address 2: Suite 505

Owner Phone: (609) 901-1757 Owner Phone Ext: Not reported Owner City/State/Zip: Edison, NJ Affiliation Type: Class B Operator

Contact Name:

Contact Title: Not reported Contact Email: Not reported

Facility ID: 57-4983 Owner Name: 7-ELEVEN, INC. Owner Address: PO Box 711

**GASOLINE COMPLIANCE** Owner Address 2:

Owner Phone: (937) 863-7071 Owner Phone Ext: Not reported Owner City/State/Zip: Dallas, TX 752210711

Owner

Affiliation Type: Contact Name:

Brandie Lehman Contact Title: Not reported Contact Email: Not reported

**EDR ID Number** 

U002028208

Direction
Distance

Elevation Site Database(s) EPA ID Number

# SOUNDVIEW NORTH SERVICENTER (Continued)

U002028208

**EDR ID Number** 

Facility ID: 57-4983

Owner Name: 7-ELEVEN, INC.
Owner Address: PO Box 711

Owner Address 2: GASOLINE COMPLIANCE

Owner Phone: (937) 863-7071
Owner Phone Ext: Not reported
Owner City/State/Zip: Dallas, TX 752210711
Affiliation Type: Billing Contact
Contact Name: Brandie Lehman
Contact Title: Not reported
Contact Email: Not reported

57-4983 Facility ID: Owner Name: Brandie Lehman Owner Address: 500 Speedway Dr Owner Address 2: Not reported Owner Phone: (937) 863-7071 Owner Phone Ext: Not reported Owner City/State/Zip: Enon, OH Class A Operator Affiliation Type:

Contact Name: .

Contact Title: Not reported Contact Email: Not reported

Facility ID: 57-4983

Owner Name: 7-ELEVEN, INC.
Owner Address: PO Box 711

Owner Address 2: GASOLINE COMPLIANCE

Owner Phone: (937) 863-7071 Owner Phone Ext: Not reported

Owner City/State/Zip: Dallas, TX 752210711

Affiliation Type: Registrant
Contact Name: Brandie Lehman
Contact Title: Not reported
Contact Email: Not reported

Facility ID: 57-4983
Owner Name: Peter Parente
Owner Address: 35 ARCADIA RD
Owner Address 2: Not reported
Owner Phone: (203) 637-2033
Owner Phone Ext: Not reported

Owner City/State/Zip: OLD GREENWICH, CT 068701701

Affiliation Type: Operator

Contact Name: .

Contact Title: Not reported Contact Email: Not reported

Facility ID: 57-4983

Owner Name: APACHE OIL COMPANY, INC.

Owner Address: 261 LEDYARD ST
Owner Address 2: Not reported
Owner Phone: (860) 437-6200
Owner Phone Ext: Not reported

Owner City/State/Zip: NEW LONDON, CT 063205337

Affiliation Type: Property Owner
Contact Name: WILLIAM CASTLE

Direction Distance

**EDR ID Number** Elevation Site Database(s) **EPA ID Number** 

### **SOUNDVIEW NORTH SERVICENTER (Continued)**

U002028208

Contact Title: Not reported Contact Email: Not reported

F54 **APACHE OIL CT LUST** S109752955

**35 ARCADIA RD CT SPILLS** ΝE N/A

1/8-1/4 GREENWICH, CT 06870 **CT ENF** 

0.130 mi. **CT MANIFEST CT NPDES** 

686 ft. Site 3 of 6 in cluster F

Relative: LUST: Higher Name: Not reported Name 2: Not reported Actual: Address: 35 ARCADIA ROAD 22 ft.

Address 2: Not reported GREENWICH, CT City, State, Zip:

LUST Case Id: 31409 Release Date: 03/28/1990 Site Case ID: 57-4983 Substance: Gasoline Release Source: Other Release Cause: Unknown Removal/Closure Release Identified: Case Number: 0090-00971 Release Quantity: 25 cyd soils Facility City Number: Not reported

Detail As of 06/2020:

ABBOTT ATLANTIC SERVICES Name:

Name 2: Not reported Address: 35 ARCADIA ROAD

City, State, Zip: OLD GREENWICH, CT 06870

Address 2: Not reported LUST Id: 3360 UST Facility Id: 4983 LUST Case Id: 31409

Lust Status: Cleanup Initiated **Processing Status:** Not reported

EPA Reportable: True Motor Fuel: False Diesel: False Gasoline: False Other: False Other Release: Not reported False No Release:

Leak: False Tank: False Piping: False Overfill: False Removal: False Incident Date: 10/30/1998 Not reported Entry Date: Site Case Id: 200205390 UST Site Id: 944

Cost Recovery Spill Case #: Not reported Old SITS Number: 199000971 Case Log Id: Not reported

Monthly Report Id: 0

Direction Distance

Elevation Site Database(s) EPA ID Number

APACHE OIL (Continued) S109752955

UST Owner Id: 8100

LUST Owner Id: Not reported

UST Event Id: 3403

Contact Info: Not reported

Contact EMail: jlantowski@apecco.biz

Site Contact City, St, Zip: 97, CT 06470

2nd Contact: Lenard Engineering, Inc.

2nd Contact EMail: Not reported
2nd Contact Address: 1066 Storrs Road

2nd Contact City,St,Zip:78, CT2nd Contact Address 2:Not reported2nd Contact City 2:Storrs2nd Contact Phone Number:86042954002nd Contact Fax Number:Not reported2nd Contact Type:Not reported

Facility City Num: 57

Site Contact: Jim Lantowski (American Petroleum Equipment & Construction Company)

Site Contact Address: 64 Barnabas Road

Site Contact Add 2: Unit 5 Site Contact City 2: Newtown Site Contact Phone: 8602101427 Site Contact Fax: 2033959447 Project Manager Site Contact Type: Department Contact 1: Not reported Department Contact 2: Not reported Referral Source: Not reported Offsite Source: False Date Referred: Not reported Emergency: False Private Heating Fuel: False Commercial Heating Fuel: False Commercial HF < 2100 Gal.: False Commercial HF > 2100 Gal.: False Commercial HF - Size Unk: False No LUST Site: False

Cost Recvry Prgm Candidate: False
OCSRD Complete: False
Follow Up Flag: False
Alternate Water Supply: False
Relocation: False
Responsible Party: False

Responsible EMail: COMPLIANCE@APACHEOILCO.COM

Resp Party Name: Apache Oil Company
Resp Party Address: 261 Ledyard Street

Resp Party City,St,Zip: New London, CT 063205337

Resp Party Town Number: 95

Resp Party Phone:
Resp Party Fax:
Resp Party Name 2:
Resp Party Address 2:
Resp Party Phone 2:
Not reported
Not reported
Not reported
Resp Party Phone 2:

Investigator Id: 28

Follow Update:
Area Lextent:
Annual Precipitation:
Affected Population:
Population Setting:
Not reported
Not reported
Not reported
Not reported

Direction Distance Elevation

n Site Database(s) EPA ID Number

### **APACHE OIL (Continued)**

S109752955

**EDR ID Number** 

**Ground Water Direction:** Not reported **Ground Water Gradient:** Not reported Hydro Basin: Not reported Drastic: Not reported Geo Setting: Not reported **Ground Water Classification:** Not reported Not reported Receptor: **Ground Water Flow Direction:** Not reported Ground Water Depth: Not reported Areas Of Concern: Not reported Free Product Inches: Not reported Fund Date: Not reported Fund Planned: No

Fund Obligated: No Fund Outlayed: No Fund Judgment: No Fund Recovered: No Cellar Borings: False Install Micro Wells: False Ground Water Sample: False Soil Sample: False Soil Gas: False Site Inspect: False Soil Excavate: False Geo Probe: False Survey: False Potable Well Sample: False Sample MWS: False **Ground Water Gauging:** False Soil Venting: False Active: False NOV Action: None NOV Issued: Not reported NOV Due: Not reported NOV Received: Not reported NOV Closed: Not reported NOV Disc Date: Not reported NOV Issued Date: Not reported NOV Compliance Sched: Not reported NOV Admin Order: Not reported NOV Referred To Ag: Not reported Stop All NOV Actions: False Release Invest Rpt: False DEP App Letter 1: False Correct Action Plan: False DEP App Letter 2: False Rem Sys Install: False Rem Sys Install Date: Not reported Closure Date: Not reported Rem Sys Monitoring Rpt: False **Qrtly Gwater Mon Rpts:** False Closure Req Rpt: False **DEP Closure Letter:** False Referred To: Not reported No Wells: Not reported

User Stamp: ForrestA/ForrestLaiuppaa

Not reported

Lph Wells:

Distance

Elevation Site Database(s) EPA ID Number

APACHE OIL (Continued) S109752955

Date Stamp: 06/29/2020 Correspondence: Not reported Environmental Impact: Not reported FollowUp: Not reported **GW Comments:** Not reported Location Desc: Not reported **NOV Comments:** Not reported Not reported Release Desc:

Running Comments: Spills Files and LUST FilesOpen LUST Cases:2002-053902020-02586

Work Performed: Not reported

Name: Not reported
Name 2: Not reported
Address: 35 ARCADIA ROAD
Address 2: Not reported
City,State,Zip: GREENWICH, CT
LUST Case Id: 31409

 LUST Case Id:
 31409

 Release Date:
 08/07/2002

 Site Case ID:
 57-4983

Substance: Waste Oil and Gasoline

Release Source:

Release Cause:
Unknown
Release Identified:
Case Number:
Release Quantity:
Pacility City Number:

Other
Unknown
Removal/Closure
2002-05390
25 cyd soils
Not reported

Detail As of 06/2020:

Name: ABBOTT ATLANTIC SERVICES

Name 2: Not reported Address: 35 ARCADIA ROAD

City, State, Zip: OLD GREENWICH, CT 06870

Address 2: Not reported LUST Id: 3360 UST Facility Id: 4983 LUST Case Id: 31409

Lust Status: Cleanup Initiated
Processing Status: Not reported
EPA Reportable: True
Motor Fuel: False
Diesel: False

Gasoline: False Other: False Other Release: Not reported No Release: False Leak: False Tank: False Piping: False Overfill: False Removal: False Incident Date: 10/30/1998 Entry Date: Not reported Site Case Id: 200205390 UST Site Id: 944

Cost Recovery Spill Case #: Not reported Old SITS Number: 199000971 Case Log Id: Not reported

Direction Distance

**EDR ID Number** Elevation Site Database(s) **EPA ID Number** 

**APACHE OIL (Continued)** S109752955

Monthly Report Id: 0 8100 UST Owner Id: LUST Owner Id: Not reported UST Event Id: 3403 Contact Info: Not reported

jlantowski@apecco.biz Contact EMail:

97, CT 06470 Site Contact City, St, Zip:

2nd Contact: Lenard Engineering, Inc.

2nd Contact EMail: Not reported 2nd Contact Address: 1066 Storrs Road

2nd Contact City, St, Zip: 78, CT 2nd Contact Address 2: Not reported 2nd Contact City 2: Storrs 2nd Contact Phone Number: 8604295400 2nd Contact Fax Number: Not reported 2nd Contact Type: Not reported

Facility City Num:

Site Contact: Jim Lantowski (American Petroleum Equipment & Construction Company)

Site Contact Address: 64 Barnabas Road

Site Contact Add 2: Unit 5 Site Contact City 2: Newtown Site Contact Phone: 8602101427 Site Contact Fax: 2033959447 Site Contact Type: Project Manager Department Contact 1: Not reported Department Contact 2: Not reported Referral Source: Not reported Offsite Source: False Date Referred: Not reported False Emergency: Private Heating Fuel: False Commercial Heating Fuel: False Commercial HF < 2100 Gal.: False

Commercial HF - Size Unk: False No LUST Site: False Cost Recvry Prgm Candidate: False OCSRD Complete: False Follow Up Flag: False Alternate Water Supply: False Relocation: False Responsible Party:

Commercial HF > 2100 Gal.:

Responsible EMail: COMPLIANCE@APACHEOILCO.COM

False

Resp Party Name: Apache Oil Company Resp Party Address: 261 Ledyard Street

Resp Party City, St, Zip: New London, CT 063205337

Resp Party Town Number: 95

Resp Party Phone: Not reported Resp Party Fax: Not reported Resp Party Name 2: Not reported Resp Party Address 2: Not reported Resp Party Phone 2: Not reported Investigator Id: 28

Follow Update: Not reported Area Lextent: Not reported Annual Precipitation: Not reported Affected Population: Not reported

Distance Elevation Site

Database(s)

No

No

S109752955

**EDR ID Number** 

**EPA ID Number** 

### **APACHE OIL (Continued)**

Fund Planned:

Fund Obligated:

Population Setting: Not reported **Ground Water Direction:** Not reported **Ground Water Gradient:** Not reported Hydro Basin: Not reported Drastic: Not reported Geo Setting: Not reported Ground Water Classification: Not reported Receptor: Not reported Ground Water Flow Direction: Not reported Ground Water Depth: Not reported Areas Of Concern: Not reported Free Product Inches: Not reported Fund Date: Not reported

Fund Outlayed: No Fund Judgment: No Fund Recovered: No Cellar Borings: False Install Micro Wells: False Ground Water Sample: False Soil Sample: False Soil Gas: False Site Inspect: False Soil Excavate: False Geo Probe: False Survey: False Potable Well Sample: False Sample MWS: False Ground Water Gauging: False Soil Venting: False Active: False NOV Action: None NOV Issued: Not reported Not reported NOV Due: NOV Received: Not reported NOV Closed: Not reported NOV Disc Date: Not reported NOV Issued Date: Not reported NOV Compliance Sched: Not reported NOV Admin Order: Not reported NOV Referred To Ag: Not reported Stop All NOV Actions: False Release Invest Rpt: False DEP App Letter 1: False Correct Action Plan: False DEP App Letter 2: False Rem Sys Install: False Rem Sys Install Date: Not reported Not reported Closure Date: Rem Sys Monitoring Rpt: False **Qrtly Gwater Mon Rpts:** False Closure Req Rpt: False **DEP Closure Letter:** False Referred To: Not reported No Wells: Not reported Lph Wells: Not reported

Direction Distance

Elevation Site Database(s) EPA ID Number

APACHE OIL (Continued) S109752955

User Stamp: ForrestA/ForrestLaiuppaa

06/29/2020 Date Stamp: Correspondence: Not reported Environmental Impact: Not reported FollowUp: Not reported **GW Comments:** Not reported Location Desc: Not reported NOV Comments: Not reported Release Desc: Not reported

Running Comments: Spills Files and LUST FilesOpen LUST Cases:2002-053902020-02586

Work Performed: Not reported

Name: Not reported
Name 2: Not reported
Address: 35 ARCADIA ROAD
Address 2: Not reported
City,State,Zip: GREENWICH, CT
LUST Case Id: 31409

Release Date: 08/07/2002 Site Case ID: 57-4983

Substance: Waste Oil and Gasoline

Release Source:
Release Cause:
Unknown
Release Identified:
Case Number:
Release Quantity:
Pacility City Number:
Other
Unknown
Removal/Closure
2002-05390
25 cyd soils
Not reported

Detail As of 06/2020:

Name: ABBOTT ATLANTIC SERVICES

Name 2: Not reported

Address: 35 ARCADIA ROAD

City,State,Zip: OLD GREENWICH, CT 06870

Address 2: Not reported LUST Id: 3360 UST Facility Id: 4983 LUST Case Id: 31409

Lust Status: Cleanup Initiated Processing Status: Not reported

EPA Reportable: True Motor Fuel: False Diesel: False Gasoline: False Other: False Other Release: Not reported No Release: False Leak: False False Tank: Piping: False Overfill: False Removal: False Incident Date: 10/30/1998 Not reported Entry Date: Site Case Id: 200205390 944 UST Site Id:

Cost Recovery Spill Case #: Not reported Old SITS Number: 199000971

Direction Distance

**EDR ID Number** Elevation Site Database(s) **EPA ID Number** 

**APACHE OIL (Continued)** S109752955

Case Log Id: Not reported

Monthly Report Id: UST Owner Id: 8100 LUST Owner Id: Not reported UST Event Id: 3403 Contact Info: Not reported

jlantowski@apecco.biz Contact EMail:

97, CT 06470 Site Contact City, St, Zip:

2nd Contact: Lenard Engineering, Inc.

2nd Contact EMail: Not reported 2nd Contact Address: 1066 Storrs Road

78, CT 2nd Contact City, St, Zip: 2nd Contact Address 2: Not reported 2nd Contact City 2: Storrs 2nd Contact Phone Number: 8604295400 2nd Contact Fax Number: Not reported 2nd Contact Type: Not reported

Facility City Num:

Site Contact: Jim Lantowski (American Petroleum Equipment & Construction Company)

Site Contact Address: 64 Barnabas Road

Site Contact Add 2: Unit 5 Site Contact City 2: Newtown Site Contact Phone: 8602101427 Site Contact Fax: 2033959447 Site Contact Type: Project Manager Department Contact 1: Not reported Department Contact 2: Not reported Referral Source: Not reported Offsite Source: False Date Referred: Not reported Emergency: False Private Heating Fuel: False Commercial Heating Fuel: False Commercial HF < 2100 Gal.: False

Commercial HF - Size Unk: False No LUST Site: False Cost Recvry Prgm Candidate: False OCSRD Complete: False Follow Up Flag: False Alternate Water Supply: False Relocation: False Responsible Party: False

Commercial HF > 2100 Gal.:

COMPLIANCE@APACHEOILCO.COM Responsible EMail:

False

Resp Party Name: Apache Oil Company Resp Party Address: 261 Ledyard Street

Resp Party City, St, Zip: New London, CT 063205337

Resp Party Town Number: 95

Resp Party Phone: Not reported Resp Party Fax: Not reported Resp Party Name 2: Not reported Resp Party Address 2: Not reported Resp Party Phone 2: Not reported

Investigator Id: 28

Follow Update: Not reported Area Lextent: Not reported Annual Precipitation: Not reported

Distance Elevation Site

Database(s)

APACHE OIL (Continued)

S109752955

**EDR ID Number** 

**EPA ID Number** 

Affected Population: Not reported Not reported Population Setting: Ground Water Direction: Not reported **Ground Water Gradient:** Not reported Hydro Basin: Not reported Not reported Drastic: Geo Setting: Not reported Ground Water Classification: Not reported Not reported Receptor: **Ground Water Flow Direction:** Not reported Ground Water Depth: Not reported Areas Of Concern: Not reported Free Product Inches: Not reported Fund Date: Not reported

Fund Planned: No Fund Obligated: No Fund Outlayed: No Fund Judgment: No Fund Recovered: No Cellar Borings: False Install Micro Wells: False Ground Water Sample: False Soil Sample: False Soil Gas: False Site Inspect: False Soil Excavate: False Geo Probe: False Survey: False Potable Well Sample: False Sample MWS: False Ground Water Gauging: False Soil Venting: False Active: False NOV Action: None NOV Issued: Not reported NOV Due: Not reported NOV Received: Not reported NOV Closed: Not reported NOV Disc Date: Not reported NOV Issued Date: Not reported NOV Compliance Sched: Not reported NOV Admin Order: Not reported NOV Referred To Ag: Not reported Stop All NOV Actions: False Release Invest Rpt: False DEP App Letter 1: False Correct Action Plan: False DEP App Letter 2: False Rem Sys Install: False Rem Sys Install Date: Not reported Closure Date: Not reported Rem Sys Monitoring Rpt: False **Qrtly Gwater Mon Rpts:** False

Closure Date: Not reported
Rem Sys Monitoring Rpt: False
Qrtly Gwater Mon Rpts: False
Closure Req Rpt: False
DEP Closure Letter: False
Referred To: Not reported
No Wells: Not reported

Direction Distance

Elevation Site Database(s) EPA ID Number

APACHE OIL (Continued) S109752955

Lph Wells: Not reported

User Stamp: ForrestA/ForrestLaiuppaa

Date Stamp: 06/29/2020 Correspondence: Not reported **Environmental Impact:** Not reported Not reported FollowUp: GW Comments: Not reported Not reported Location Desc: **NOV Comments:** Not reported Release Desc: Not reported

Running Comments: Spills Files and LUST FilesOpen LUST Cases:2002-053902020-02586

Work Performed: Not reported

SPILLS:

Name: Not reported
Address: 35 ARCADIA ROAD
City,State,Zip: GREENWICH, CT

Year of Database: 2020 Case Number: 202002586 Who Took Spill: 215

Assigned To: No Response Report Date: 06/26/2020 00:00 AM Report Time: 06/26/2020 Date Release: Time Responded: 00:00 AM Corrective Action Taken:Referred Cause Info: Not reported Media Info: **Ground Surface** Release Type: petroleum

Reported By: AMERICAN PETROLIUM

Phone: 203 3959447

Representing: Self

Terminated: Not reported

Recovd (Total): 0 Total (Water): 0

Facility Status: CLOSED
Continuous Spill: False
Released Substance: OIL

Qty: 0.00 (Gallons)

Emergency Measure: NO FREE PRODUCT - HIGH ETPH AND VPH COMPOUND, REMEDIATION COMPLETED

Water Body: Not reported Discharger: Not reported Telephone: Not reported Responsible Party: Not reported RP Address 1: Not reported

RP City,St,Zip:
CT
Historic:
False
Waterbody:
Not reported
Time Stamp:
2020-06-26 15:17:28
Sr Inspector:
Summerlin, Steffani
At Inspctor:
User Stamp:
Granillom

Comments: Not reported
Action: Referred
Other Action: Not reported

Agency ID: DEP

Direction Distance

Elevation Site Database(s) EPA ID Number

**APACHE OIL (Continued)** 

S109752955

**EDR ID Number** 

Other Agency: Not reported
DEP Bureau: CAU
DEP Agency: Gary Trombly

Media ID: Ground Surface
Other Media: Not reported
Release Type: petroleum
Other Release: Not reported

**ENFORCEMENT:** 

Name: SOUNDVIEW NORTH SERVICENTER

Address: 35 ARCADIA RD

City,State,Zip: OLD GREENWICH, CT 06870

Enforcement Action ID: NVAR17428--14236 **Enforcement Type Code:** Notice Of Violation Program Id: Not reported Enforcement Action Date: 07/28/2014 Penalty Amount: \$0.00 Sep Amt: Not reported Bureau Name: Air Management Program: Air Enforcement

Status: Active Date of Discovery: 07/02/2014 Resolution Date: Not reported Not reported Resolution Type: Staff: Lumbroso Marco **ENF Action Comment:** Late Stage I testing. Number Violations: Not reported Civil Penalty: Not reported SEP Description: Not reported Associated Els: Not reported Client Affiliation Type: Respondent

Affiliation Name: APACHE OIL COMAPNY, INC.

Affiliation Address Line1: 261 LEDYARD ST
Affiliation Address Line2: Not reported

Affiliation City/State/Zip: NEW LONDON, CT 06320 5337

Contact Title: Not reported

Contact Name: WARREN L. WUNDERLICH

Contact EMail: WWUNDERLICH@APACHEOILCO.COM

Name: APACHE OIL CO INC.
Address: 35 ARCADIA RD
City,State,Zip: GREENWICH, CT
Enforcement Action ID: COAR1725--02110

Enforcement Type Code: CO

Program Id: Not reported Enforcement Action Date: 07/08/2002 Penalty Amount: 900

Sep Amt: Not reported

Bureau Name: BUREAU OF AIR MANAGEMENT

Program:
Status:
Not reported
Date of Discovery:
Resolution Date:
Resolution Type:
Staff:
Not reported

ENF Action Comment: Not reported Number Violations: Not reported

Direction Distance

Elevation Site Database(s) EPA ID Number

APACHE OIL (Continued) S109752955

Civil Penalty: Not reported Not reported SEP Description: Associated Els: Not reported Client Affiliation Type: Not reported Affiliation Name: Not reported Affiliation Address Line1: Not reported Not reported Affiliation Address Line2: Affiliation City/State/Zip: Not reported Contact Title: Not reported Contact Name: Not reported Contact EMail: Not reported

Name: SOUNDVIEW NORTH SERVICENTER

Address: 35 ARCADIA RD

City,State,Zip: OLD GREENWICH, CT 06870
Enforcement Action ID: NOVUST-MC220-0009
Enforcement Type Code: Field Notice of Violation

Program Id:

Enforcement Action Date:

Penalty Amount:

Sep Amt:

Not reported

02/04/2020

\$0.00

Not reported

Bureau Name: Materials Management & Compliance Assurance
Program: Underground Storage Tank Enforcement

Status: Active
Date of Discovery: 02/03/2020
Resolution Date: Not reported
Resolution Type: None
Staff: Wilde Philip

ENF Action Comment: The release detection for this tank indicates a possible release. The

owner shall perform an investigation into the cause of the failure to determine if a release has occurred. If a release of a regulated substance from the system has occurred, the owner shall comply with

all the requirements of Section 105.

Number Violations: 2

Civil Penalty: Not reported SEP Description: Not reported

Associated Els: Underground Storage Tank Notification (57-4983)

Client Affiliation Type: Respondent
Affiliation Name: 7-ELEVEN, INC.
Affiliation Address Line1: PO Box 711

Affiliation Address Line2: GASOLINE COMPLIANCE
Affiliation City/State/Zip: Dallas, TX 75221 0711

Contact Title: Not reported
Contact Name: Not reported
Contact EMail: Not reported

CT MANIFEST:

Name: APACHE OIL
Address: 35 ARCADIA RD
City,State,Zip: GREENWICH, CT 06870

Phone: Not reported
Country: Not reported
Manifest ID: CTF0860735
EPA ID: CTP000026824

Hazardous Waste Manifest:

Direction Distance

**EDR ID Number** Elevation Site Database(s) **EPA ID Number** 

**APACHE OIL (Continued)** S109752955

Year: 2002 CTF0860735 Manifest: EPA ID: CTP000026824 Generator Mailing Address: 35 ARCADIA RD

Generator City, State, Zip: GREENWICH, CT 06870

Discrepancies:

Date Shipped: 2002-10-12 Date Received: 2002-10-12 Transporter 2 Date: Not reported TSDF EPA ID: CTD002593887

BRIDGEPORT UNTD RECY (HITCHCOCK) TSDF Name:

50 CROSS ST TSDF Address:

TSDF City,State,Zip: BRIDGEPORT, CT 06608

TSDF Country: USA

Transporter EPA ID: CTD021816889

Transporter Name: UNITED OIL RECOVERY INC

Transporter Address: Not reported Transporter City, State, Zip: CT Transporter Country: USA Transporter 2 EPA ID: Not reported

Transporter 2 Name: Not reported Transporter 2 Address: Not reported Transporter 2 City, State, Zip: CT Transporter 2 Country: USA

gasahol, gasoline US DOT Description:

Number of Containers: 001 Container Type: TT Quantity/Weight/Volume: 1000/G 5199, 5199 Batch Number:

D001 - IGNITABLE WASTE **EPA Waste Codes:** 

Copies: 1, 2

Alternate Facility Name: Not reported Alternate Facility Address: Not reported Alternate Facility State: Not reported Alternate Facility Date: Not reported

2002 Year: Manifest: CTF1089810 CTP000026824 EPA ID: Generator Mailing Address: 35 ARCADIA RD

Generator City, State, Zip: GREENWICH, CT 06870

Discrepancies: Ν

Date Shipped: 2002-10-12 Date Received: 2002-10-12 Not reported Transporter 2 Date: TSDF EPA ID: CTD002593887

TSDF Name: BRIDGEPORT UNTD RECY (HITCHCOCK)

TSDF Address: 50 CROSS ST

TSDF City, State, Zip: BRIDGEPORT, CT 06608

TSDF Country: USA

Transporter EPA ID: CTD021816889

Transporter Name: UNITED OIL RECOVERY INC

Not reported Transporter Address: Transporter City, State, Zip: CT

Transporter Country: USA Transporter 2 EPA ID: Not reported Transporter 2 Name: Not reported

Direction Distance

**EDR ID Number** Elevation Site Database(s) **EPA ID Number** 

**APACHE OIL (Continued)** S109752955

Transporter 2 Address: Not reported Transporter 2 City, State, Zip: CT

Transporter 2 Country: USA

US DOT Description: gasahol, gasoline

Number of Containers: 001 Container Type: TT Quantity/Weight/Volume: 2500/G Batch Number: 5171, 5171

**EPA Waste Codes:** D001 - IGNITABLE WASTE

Copies: 1, 2

Alternate Facility Name: Not reported Alternate Facility Address: Not reported Alternate Facility State: Not reported Alternate Facility Date: Not reported

NPDES:

ABBOTT'S SERVICE STATION Name:

Address: 35 ARCADIA ROAD City: **GREENWICH** 

Town Id: 57

ABBOTT'S SERVICE, INC Company Name:

Permit Number: GVS000128 Permit Issued Date: Not reported Not reported Permit Expiration Date: Application Received Date: 04/17/1990 Affiliation Type: Not reported Not reported Permit El Type: App Id: Not reported Site Address Description: Not reported Not reported Site Address Line 2: Permit Description: Not reported Status: Not reported Affiliate Address Line 1: Not reported Affiliate Address Line 2: Not reported Affiliate City/State/Zip: Not reported Contact Name: Not reported Contact Title: Not reported Contact EMail: Not reported

F55 **ABBOTT ATLANTIC SERVICES** CT CPCS S110774978 N/A

ΝE 35 ARCADIA RD.

1/8-1/4 **OLD GREENWICH, CT 06870** 

0.130 mi.

686 ft. Site 4 of 6 in cluster F

CPCS: Relative:

ABBOTT ATLANTIC SERVICES Higher Name:

Address: 35 ARCADIA RD. Actual:

City, State, Zip: OLD GREENWICH, CT 06870 22 ft.

> Site Type: Lust Status code:

Lust Status: Lust Completed (DEP's significant hazard definition)

PTP Form: Not reported Not reported Program:

Comments: Spill Report Id: 90-971 According To Spill Report 90-971 3x8k Gasoline

Usts And 25 Yd3 Of Contaminated Soil Were Removed From The Subject

Site On 3/28/90 By Mangions Const. Co.. A Ust Notification Form

Direction Distance

Elevation Site Database(s) EPA ID Number

# **ABBOTT ATLANTIC SERVICES (Continued)**

S110774978

**EDR ID Number** 

Received On 3/5/98 Has 3-6k Gasoline Usts Inst Site Type Definition: Leaking Underground Storage Tanks Completed

\_\_\_\_\_

F56 KINGS 3635 RCRA-VSQG 1027095977
NNE 26 ARCADIA ROAD CTR000520049

1/8-1/4 OLD GREENWICH, CT 06870

0.140 mi.

741 ft. Site 5 of 6 in cluster F

Relative: RCRA Listings:

**Higher** Date Form Received by Agency: 20211101

Actual: Handler Name: KINGS 3635

32 ft. Handler Address: 26 ARCADIA ROAD Handler City, State, Zip: OLD GREENWICH, CT 06870

EPA ID: CTR000520049
Contact Name: ERICA FRANSEN

Contact Address: PO BOX 20, DEPT 9938819

Contact City,State,Zip:

Contact City,State,Zip:

Contact Telephone:

Contact Telephone:

Contact Fax:

Not reported

Contact Email: ERICA.FRANSEN@ALBERTSONS.COM

Contact Title: Not reported EPA Region: 01
Land Type: Private

Federal Waste Generator Description: Conditionally Exempt Small Quantity Generator

Non-Notifier:

Biennial Report Cycle:
Accessibility:
Active Site Indicator:
State District Owner:

Not reported
Handler Activities
Not reported
Not reported
Not reported
Not reported
Not reported

Mailing Address: PO BOX 20, DEPT 9938819

Mailing City, State, Zip: BOISE, ID 83726

Owner Name: UB GREENWICH II-OGCC, LLC

Owner Type: Private

Operator Name: KINGS 3635

Operator Type: Private Short-Term Generator Activity: No Importer Activity: No Mixed Waste Generator: No Transporter Activity: No Transfer Facility Activity: No Recycler Activity with Storage: No Small Quantity On-Site Burner Exemption: Nο Smelting Melting and Refining Furnace Exemption: No **Underground Injection Control:** No Off-Site Waste Receipt: No Universal Waste Indicator: No Universal Waste Destination Facility: No Federal Universal Waste: No

Active Site Fed-Reg Treatment Storage and Disposal Facility:
Active Site Converter Treatment storage and Disposal Facility:
Active Site State-Reg Treatment Storage and Disposal Facility:
Not reported
Not reported

Active Site State-Reg Handler: ---

Federal Facility Indicator: Not reported

Hazardous Secondary Material Indicator: N

Sub-Part K Indicator: Not reported

Commercial TSD Indicator: No

Direction Distance Elevation

on Site Database(s) EPA ID Number

KINGS 3635 (Continued) 1027095977

Treatment Storage and Disposal Type: Not reported 2018 GPRA Permit Baseline: Not on the Baseline 2018 GPRA Renewals Baseline: Not on the Baseline Permit Renewals Workload Universe: Not reported Permit Workload Universe: Not reported Not reported Permit Progress Universe: Post-Closure Workload Universe: Not reported Closure Workload Universe: Not reported

202 GPRA Corrective Action Baseline:

No Corrective Action Workload Universe:

No Subject to Corrective Action Universe:

No Non-TSDFs Where RCRA CA has Been Imposed Universe:

No TSDFs Potentially Subject to CA Under 3004 (u)/(v) Universe:

No TSDFs Only Subject to CA under Discretionary Auth Universe:

No

Corrective Action Priority Ranking: No NCAPS ranking

Environmental Control Indicator: No
Institutional Control Indicator: No
Human Exposure Controls Indicator: N/A
Groundwater Controls Indicator: N/A

Operating TSDF Universe:

Not reported
Full Enforcement Universe:

Not reported

Significant Non-Complier Universe:

Unaddressed Significant Non-Complier Universe:

No Addressed Significant Non-Complier Universe:

No Significant Non-Complier With a Compliance Schedule Universe:

No

Financial Assurance Required: Not reported

Handler Date of Last Change: 20211102 Recognized Trader-Importer: No Recognized Trader-Exporter: No Importer of Spent Lead Acid Batteries: No Exporter of Spent Lead Acid Batteries: Nο Recycler Activity Without Storage: No Manifest Broker: No Sub-Part P Indicator: No

Hazardous Waste Summary:

Waste Code: D001

Waste Description: IGNITABLE WASTE

Waste Code: D002

Waste Description: CORROSIVE WASTE

Waste Code: D007
Waste Description: CHROMIUM

Waste Code: D011
Waste Description: SILVER

Handler - Owner Operator:

Owner/Operator Indicator: Operator

Owner/Operator Name: KINGS 3635

Legal Status:PrivateDate Became Current:20210124Date Ended Current:Not reportedOwner/Operator Address:26 ARCADIA ROAD

Direction Distance

**EDR ID Number** Elevation Site Database(s) **EPA ID Number** 

KINGS 3635 (Continued) 1027095977

Owner/Operator City, State, Zip: OLD GREENWICH, CT 06870

Owner/Operator Telephone: 203-637-1701 Owner/Operator Telephone Ext: Not reported Owner/Operator Fax: Not reported

S3635C90@KINGSSM.COM Owner/Operator Email:

Owner/Operator Indicator: Owner Owner/Operator Name: UB GREENWICH II-OGCC, LLC Legal Status: Private Date Became Current: 20120918 Date Ended Current: Not reported

321 RAILROAD AVENUE Owner/Operator Address: Owner/Operator City, State, Zip: GREENWICH, CT 06830

Owner/Operator Telephone: Not reported Owner/Operator Telephone Ext: Not reported Owner/Operator Fax: Not reported Owner/Operator Email: Not reported

Historic Generators:

Receive Date: 20211101

Handler Name: **KINGS 3635** 

Federal Waste Generator Description: Conditionally Exempt Small Quantity Generator

State District Owner: Not reported

Large Quantity Handler of Universal Waste: No Recognized Trader Importer: No Recognized Trader Exporter: No Spent Lead Acid Battery Importer: No Spent Lead Acid Battery Exporter: No Current Record: Yes Non Storage Recycler Activity: No Electronic Manifest Broker: No

List of NAICS Codes and Descriptions:

NAICS Code: 445110

NAICS Description: SUPERMARKETS AND OTHER GROCERY RETAILERS (EXCEPT CONVENIENCE

RETAILERS)

Facility Has Received Notices of Violations:

No Violations Found Violations:

**Evaluation Action Summary:** 

No Evaluations Found **Evaluations:** 

CT UST U004241626 **G57** KINGS SHOPPING CENTER 178-188 SOUND BEACH AVE N/A

NNE GREENWICH, CT 06870 1/8-1/4

0.143 mi.

Site 1 of 2 in cluster G 757 ft.

Relative: UST:

Higher KINGS SHOPPING CENTER Name: Address: 178-188 SOUND BEACH AVE Actual:

Address 2: Not reported 31 ft.

**GREENWICH 06870** City,State,Zip:

Facility ID: 57-50193

Direction Distance

**EDR ID Number** Elevation Site Database(s) **EPA ID Number** 

### KINGS SHOPPING CENTER (Continued)

U004241626

Substance: Not reported Not reported Last Use Date:

Tank ID: Α1

Closure Status: Tank was Removed From Ground

Compartment ID: Not reported Permanently Closed Tank Status: Secondary Material: Not reported Tank Material: Not reported Capacity: 3000 Install Date: Not reported Overfill Installed: Not reported Pipe Material: Not reported Pipe Mode Description: Not reported Spill Installed: Not reported Latitude: 41.032774 -73.568106 Longitude: Tank Latitude: 41.032774 Tank Longitude: -73.568106

Contact:

Facility ID: 57-50193

Owner Name: URSTADT BIDDLE PROPERTIES INC.

Owner Address: 321 RAILROAD AVE Owner Address 2: Not reported Owner Phone: (203) 863-8203 Owner Phone Ext: Not reported

GREENWICH, CT 068306389 Owner City/State/Zip:

Affiliation Type: Operator Contact Name: MONICA ROTH Contact Title: Not reported Contact Email: Not reported

Facility ID: 57-50193

URSTADT BIDDLE PROPERTIES INC. Owner Name:

Owner Address: 321 RAILRD AVE Owner Address 2: Not reported Owner Phone: (203) 863-8203 Owner Phone Ext: Not reported GREENWICH, CT Owner City/State/Zip: Affiliation Type: **Primary Contact** Contact Name: MONICA ROTH Contact Title: Not reported Contact Email: Not reported

Facility ID: 57-50193

URSTADT BIDDLE PROPERTIES INC. Owner Name:

Owner Address: 321 RAILROAD AVE Owner Address 2: Not reported Owner Phone: (203) 863-8203 Owner Phone Ext: Not reported

GREENWICH, CT 068306389 Owner City/State/Zip:

Affiliation Type: **Property Owner** Contact Name: MONICA ROTH Contact Title: Not reported Contact Email: Not reported

Facility ID: 57-50193

URSTADT BIDDLE PROPERTIES INC. Owner Name:

Direction Distance

Elevation Site Database(s) EPA ID Number

# KINGS SHOPPING CENTER (Continued)

U004241626

**EDR ID Number** 

Owner Address: 321 RAILROAD AVE
Owner Address 2: Not reported
Owner Phone: (203) 863-8203
Owner Phone Ext: Not reported

Owner City/State/Zip: GREENWICH, CT 068306389

Affiliation Type: Billing Contact
Contact Name: MONICA ROTH
Contact Title: Not reported
Contact Email: Not reported

Facility ID: 57-50193

Owner Name: URSTADT BIDDLE PROPERTIES INC.

Owner Address: 321 RAILROAD AVE
Owner Address 2: Not reported
Owner Phone: (203) 863-8203
Owner Phone Ext: Not reported

Owner Phone Ext: Not reported
Owner City/State/Zip: GREENWICH, CT 068306389

Affiliation Type: Owner

Contact Name: MONICA ROTH
Contact Title: Not reported
Contact Email: Not reported

Facility ID: 57-50193

Owner Name: LEGGETTE, BRASHEARS & GRAHAM, INC.

Owner Address: 4 Westchester Park Dr

Owner Address 2: STE 175
Owner Phone: (914) 694-5711
Owner Phone Ext: Not reported

Owner City/State/Zip: White Plains, NY 106043438

Affiliation Type: Other

Contact Name: PAUL WOODELL
Contact Title: Not reported
Contact Email: Not reported

Facility ID: 57-50193

Owner Name: URSTADT BIDDLE PROPERTIES INC.

Owner Address: 321 RAILROAD AVE
Owner Address 2: Not reported
Owner Phone: (203) 863-8203
Owner Phone Ext: Not reported

Owner City/State/Zip: GREENWICH, CT 068306389

Affiliation Type: Registrant
Contact Name: MONICA ROTH
Contact Title: Not reported
Contact Email: Not reported

Name: KINGS SHOPPING CENTER Address: 178-188 SOUND BEACH AVE

Address 2: Not reported
City,State,Zip: GREENWICH 06870

Facility ID: 57-50193
Substance: Not reported
Last Use Date: Not reported

Tank ID: B2

Closure Status: Tank was Removed From Ground

Compartment ID: Not reported

Direction Distance Elevation

vation Site Database(s) EPA ID Number

# KINGS SHOPPING CENTER (Continued)

U004241626

**EDR ID Number** 

Tank Status: Permanently Closed Secondary Material: Not reported Tank Material: Not reported Capacity: 3000 Install Date: Not reported Overfill Installed: Not reported Pipe Material: Not reported Pipe Mode Description: Not reported Spill Installed: Not reported Latitude: 41.032774 Longitude: -73.568106 Tank Latitude: 41.032774 -73.568106 Tank Longitude:

Contact:

Facility ID: 57-50193

Owner Name: URSTADT BIDDLE PROPERTIES INC.

Owner Address: 321 RAILROAD AVE
Owner Address 2: Not reported
Owner Phone: (203) 863-8203
Owner Phone Ext: Not reported

Owner City/State/Zip: GREENWICH, CT 068306389

Affiliation Type: Operator
Contact Name: MONICA ROTH
Contact Title: Not reported
Contact Email: Not reported

Facility ID: 57-50193

Owner Name: URSTADT BIDDLE PROPERTIES INC.

Owner Address: 321 RAILRD AVE Owner Address 2: Not reported Owner Phone: (203) 863-8203 Owner Phone Ext: Not reported GREENWICH, CT Owner City/State/Zip: Affiliation Type: **Primary Contact** Contact Name: MONICA ROTH Contact Title: Not reported Contact Email: Not reported

Facility ID: 57-50193

Owner Name: URSTADT BIDDLE PROPERTIES INC.

Owner Address: 321 RAILROAD AVE
Owner Address 2: Not reported
Owner Phone: (203) 863-8203
Owner Phone Ext: Not reported

Owner City/State/Zip: GREENWICH, CT 068306389

Affiliation Type: Property Owner
Contact Name: MONICA ROTH
Contact Title: Not reported
Contact Email: Not reported

Facility ID: 57-50193

Owner Name: URSTADT BIDDLE PROPERTIES INC.

Owner Address: 321 RAILROAD AVE
Owner Address 2: Not reported
Owner Phone: (203) 863-8203
Owner Phone Ext: Not reported

Owner City/State/Zip: GREENWICH, CT 068306389

Direction Distance

Elevation Site Database(s) EPA ID Number

# KINGS SHOPPING CENTER (Continued)

U004241626

**EDR ID Number** 

Affiliation Type: Billing Contact
Contact Name: MONICA ROTH
Contact Title: Not reported
Contact Email: Not reported

Facility ID: 57-50193

Owner Name: URSTADT BIDDLE PROPERTIES INC.

Owner Address: 321 RAILROAD AVE
Owner Address 2: Not reported
Owner Phone: (203) 863-8203
Owner Phone Ext: Not reported

Owner City/State/Zip: GREENWICH, CT 068306389

Affiliation Type: Owner
Contact Name: MONICA ROTH

Contact Title: Not reported Contact Email: Not reported

Facility ID: 57-50193

Owner Name: LEGGETTE, BRASHEARS & GRAHAM, INC.

Owner Address: 4 Westchester Park Dr

Owner Address 2: STE 175
Owner Phone: (914) 694-5711
Owner Phone Ext: Not reported

Owner City/State/Zip: White Plains, NY 106043438

Affiliation Type: Other

Contact Name: PAUL WOODELL
Contact Title: Not reported
Contact Email: Not reported

Facility ID: 57-50193

Owner Name: URSTADT BIDDLE PROPERTIES INC.

Owner Address: 321 RAILROAD AVE
Owner Address 2: Not reported
Owner Phone: (203) 863-8203
Owner Phone Ext: Not reported

Owner City/State/Zip: GREENWICH, CT 068306389

Affiliation Type: Registrant
Contact Name: MONICA ROTH
Contact Title: Not reported
Contact Email: Not reported

PORRICELLI PROPERTIES GRP REALTY

NNE 184 188 SOUND BEACH AVE REAR, OLD GREENWICH

1/8-1/4 OLD GREENWICH, CT 06870

0.143 mi.

G58

757 ft. Site 2 of 2 in cluster G

Relative: LUST: Higher Nam

Higher Name: KINGS SHOPPING CENTER (FORMER PORRICELLI PROPERTIES GRP REALTY)

Actual: Name 2: Not reported

31 ft. Address: 178-188 SOUND BEACH AVENUE

Address 2: Not reported

City, State, Zip: OLD GREENWICH, CT 06870

 LUST Case Id:
 32395

 Release Date:
 Not reported

 Site Case ID:
 9604015

 Substance:
 Not reported

S106508004

N/A

**CT LUST** 

**CT CPCS** 

MAP FINDINGS Map ID

Direction Distance

Elevation Site Database(s) **EPA ID Number** 

# PORRICELLI PROPERTIES GRP REALTY (Continued)

S106508004

**EDR ID Number** 

Release Source: Not reported Release Cause: Not reported Not reported Release Identified: Not reported Case Number: Release Quantity: Not reported

Facility City Number:

Detail As of 06/2020:

KINGS SHOPPING CENTER (FORMER PORRICELLI PROPERTIES GRP REALTY) Name:

Name 2: Not reported

Address: 178-188 SOUND BEACH AVENUE City, State, Zip: OLD GREENWICH, CT 06870

Address 2: Not reported LUST Id: 4223 UST Facility Id: Not reported LUST Case Id: 32395 Lust Status: Lust Completed

**Processing Status:** Not reported EPA Reportable: False Motor Fuel: False Diesel: False Gasoline: False Other: False Other Release: Not reported No Release: False False Leak: Tank: False False Pipina: Overfill: False Removal: False 08/08/1996 Incident Date: Not reported Entry Date: Site Case Id: 9604015 UST Site Id: Not reported Cost Recovery Spill Case #: Not reported Old SITS Number: Not reported Not reported Case Log Id:

Monthly Report Id:

UST Owner Id: Not reported LUST Owner Id: Not reported UST Event Id: 4323 Contact Info: Not reported

Contact EMail: Not reported Site Contact City, St, Zip: UNKNOWN

2nd Contact: Paul Woodell (Leggette, Brashears & Graham, Inc.)

2nd Contact EMail: Not reported

4 Westchester Park Drive 2nd Contact Address:

2nd Contact City, St, Zip: NY 10604 2nd Contact Address 2: Suite 175 2nd Contact City 2: White Plains 2nd Contact Phone Number: 9146945711 2nd Contact Fax Number: 9146945744 2nd Contact Type: Associate Facility City Num: 57

Site Contact: Not reported Site Contact Address: Not reported Site Contact Add 2: Not reported Site Contact City 2: Not reported

MAP FINDINGS Map ID Direction

Distance Elevation

**EDR ID Number** Site Database(s) **EPA ID Number** 

### PORRICELLI PROPERTIES GRP REALTY (Continued)

S106508004

Site Contact Phone: Not reported Not reported Site Contact Fax: Site Contact Type: Not reported Department Contact 1: Not reported Department Contact 2: Not reported Referral Source: Not reported Offsite Source: False Date Referred: Not reported False Emergency: Private Heating Fuel: False Commercial Heating Fuel: True Commercial HF < 2100 Gal.: False Commercial HF > 2100 Gal.: False Commercial HF - Size Unk: True No LUST Site: False Cost Recvry Prgm Candidate: False OCSRD Complete: True Follow Up Flag: False Alternate Water Supply: False Relocation: False Responsible Party: False

Responsible EMail: mroth@ubproperties.com Resp Party Name: Urstadt Biddle Properties, Inc. Resp Party Address: 321 Railroad Avenue Greenwich, CT 06830

Resp Party City, St, Zip: Resp Party Town Number: 57

Resp Party Phone: 2038638203 Resp Party Fax: Not reported

Resp Party Name 2: Monica Roth (Contact)

Resp Party Address 2: Not reported Resp Party Phone 2: Not reported Investigator Id: 35

Follow Update: Not reported Area Lextent: Not reported Annual Precipitation: Not reported Affected Population: Not reported Population Setting: Not reported **Ground Water Direction:** Not reported **Ground Water Gradient:** Not reported Hydro Basin: Not reported Drastic: Not reported Geo Setting: Not reported

**Ground Water Classification:** GΑ

Not reported Receptor: Not reported **Ground Water Flow Direction:** Ground Water Depth: Not reported Areas Of Concern: Not reported Free Product Inches: Not reported Fund Date: Not reported

Fund Planned: No Fund Obligated: No Fund Outlayed: No Fund Judgment: No Fund Recovered: No Cellar Borings: False Install Micro Wells: False Ground Water Sample: False

Direction Distance Elevation

levation Site Database(s) EPA ID Number

# PORRICELLI PROPERTIES GRP REALTY (Continued)

S106508004

**EDR ID Number** 

Soil Sample: False Soil Gas: False Site Inspect: False Soil Excavate: False Geo Probe: False Survey: False Potable Well Sample: False Sample MWS: False Ground Water Gauging: False Soil Venting: False Active: False NOV Action: None NOV Issued: Not reported NOV Due: Not reported NOV Received: Not reported NOV Closed: Not reported NOV Disc Date: Not reported NOV Issued Date: Not reported NOV Compliance Sched: Not reported NOV Admin Order: Not reported NOV Referred To Ag: Not reported Stop All NOV Actions: False Release Invest Rpt: False DEP App Letter 1: False Correct Action Plan: False DEP App Letter 2: False Rem Sys Install: False Rem Sys Install Date: Not reported Closure Date: Not reported Rem Sys Monitoring Rpt: False **Qrtly Gwater Mon Rpts:** False Closure Req Rpt: False **DEP Closure Letter:** False Referred To: Not reported Not reported No Wells: Not reported Lph Wells: User Stamp: forresta/forresta Date Stamp: 08/04/2015 Correspondence: Not reported **Environmental Impact:** Not reported FollowUp: Not reported **GW Comments:** Not reported Location Desc: Not reported **NOV Comments:** Not reported Release Desc: Not reported

Running Comments: Spills Files, UST Enforcement Files, and LUST Files

Work Performed: Not reported

CPCS:

Name: PORRICELLI PROPERTIES GRP REALTY

Address: 184 188 SOUND BEACH AVE REAR, OLD GREENWICH

City, State, Zip: OLD GREENWICH, CT 06870

Site Type: LUST Lust Status code: 4

Lust Status: Lust Completed (DEP's significant hazard definition)

PTP Form: Not reported

Direction Distance

**EDR ID Number** Elevation Site Database(s) **EPA ID Number** 

## PORRICELLI PROPERTIES GRP REALTY (Continued)

S106508004

Program: Not reported

Comments: #2 Heating Oil 25 Tons, , Soil Removal

Site Type Definition: Leaking Underground Storage Tanks Completed

**CROWN FUEL** RCRA-VSQG 59 1026494707 West 321 RIVERSIDE AV CTP000034420

1/8-1/4 BRISTOL, CT 06878

0.144 mi. 761 ft.

Relative: **RCRA Listings:** 

Higher 20201029 Date Form Received by Agency:

Handler Name: **CROWN FUEL** Actual:

321 RIVERSIDE AV Handler Address: 38 ft. Handler City, State, Zip: BRISTOL, CT 06878

EPA ID: CTP000034420 Contact Name: **GREG GASKI** Contact Address: Not reported Contact City, State, Zip: Not reported Contact Telephone: 860-584-1000 Not reported Contact Fax:

Contact Email: GLEN@COUSINSOIL.COM

Contact Title: **COUSINS OIL** 

EPA Region: 01

Land Type: Not reported

Federal Waste Generator Description: Conditionally Exempt Small Quantity Generator

Non-Notifier: Not reported Biennial Report Cycle: Not reported Accessibility: Not reported Active Site Indicator: Handler Activities State District Owner: Not reported State District: Not reported Mailing Address: Not reported Mailing City, State, Zip: Not reported

Owner Name: Not reported

Owner Type: Not reported

Operator Name: Not reported

Operator Type: Not reported

Short-Term Generator Activity: Yes Importer Activity: No Mixed Waste Generator: No Transporter Activity: No Transfer Facility Activity: No Recycler Activity with Storage: Nο Small Quantity On-Site Burner Exemption: No Smelting Melting and Refining Furnace Exemption: No **Underground Injection Control:** No Off-Site Waste Receipt: No Universal Waste Indicator: No Universal Waste Destination Facility: No Federal Universal Waste: No

Active Site Fed-Reg Treatment Storage and Disposal Facility: Not reported Active Site Converter Treatment storage and Disposal Facility: Not reported Not reported Active Site State-Reg Treatment Storage and Disposal Facility: Active Site State-Reg Handler:

Federal Facility Indicator: Not reported

Hazardous Secondary Material Indicator:

Sub-Part K Indicator: Not reported

Direction Distance Elevation

tance EDR ID Number vation Site Database(s) EPA ID Number

CROWN FUEL (Continued) 1026494707

Commercial TSD Indicator: No

Treatment Storage and Disposal Type: Not reported 2018 GPRA Permit Baseline: Not on the Baseline 2018 GPRA Renewals Baseline: Not on the Baseline Permit Renewals Workload Universe: Not reported Permit Workload Universe: Not reported Permit Progress Universe: Not reported Post-Closure Workload Universe: Not reported Closure Workload Universe: Not reported

202 GPRA Corrective Action Baseline:

Corrective Action Workload Universe:

Subject to Corrective Action Universe:

No
Non-TSDFs Where RCRA CA has Been Imposed Universe:

TSDFs Potentially Subject to CA Under 3004 (u)/(v) Universe:

TSDFs Only Subject to CA under Discretionary Auth Universe:

No

Corrective Action Priority Ranking: No NCAPS ranking

Environmental Control Indicator:

Institutional Control Indicator:

Human Exposure Controls Indicator:

Groundwater Controls Indicator:

N/A

Operating TSDF Universe:

Full Enforcement Universe:

Not reported
Not reported

Significant Non-Complier Universe: No Unaddressed Significant Non-Complier Universe: No Addressed Significant Non-Complier Universe: No Significant Non-Complier With a Compliance Schedule Universe: No

Financial Assurance Required: Not reported

Handler Date of Last Change: 20201029

Recognized Trader-Importer:

Recognized Trader-Exporter:

No
Importer of Spent Lead Acid Batteries:

No
Exporter of Spent Lead Acid Batteries:

No
Recycler Activity Without Storage:

No
Manifest Broker:

No
Sub-Part P Indicator:

No

Hazardous Waste Summary:

Waste Code: D008 Waste Description: LEAD

Historic Generators:

Receive Date: 20201029

Handler Name: CROWN FUEL

Federal Waste Generator Description: Conditionally Exempt Small Quantity Generator

State District Owner: Not reported

Large Quantity Handler of Universal Waste: No Recognized Trader Importer: No Recognized Trader Exporter: Nο Spent Lead Acid Battery Importer: No Spent Lead Acid Battery Exporter: No Current Record: Yes Non Storage Recycler Activity: No Electronic Manifest Broker: No

Direction Distance

**EDR ID Number** Elevation Site Database(s) **EPA ID Number** 

**CROWN FUEL (Continued)** 1026494707

List of NAICS Codes and Descriptions:

No NAICS Codes Found NAICS Codes:

Facility Has Received Notices of Violations:

Violations: No Violations Found

**Evaluation Action Summary:** 

Evaluations: No Evaluations Found

F60 FRED DURANTE CONSTRUCTION CT MANIFEST \$109755010

ΝE **PARK & ARCADIA** 

1/8-1/4 **OLD GREENWICH, CT 06870** 

0.148 mi.

781 ft. Site 6 of 6 in cluster F

CT MANIFEST: Relative: Higher

FRED DURANTE CONSTRUCTION Name: Address: PARK & ARCADIA

Actual:

City, State, Zip: OLD GREENWICH, CT 06870-29 ft. Phone: Not reported

Country: Not reported Manifest ID: 001484812jjk EPA ID: CTP000029612

Hazardous Waste Manifest:

2006 Year:

Manifest: 001484812jjk EPA ID: CTP000029612 Generator Mailing Address: 328 PALMER HILL RD Generator City, State, Zip: RIVERSIDE, CT 06878-

Discrepancies: Not reported Date Shipped: 2006-10-26 Date Received: 2006-10-27 Transporter 2 Date: Not reported TSDF EPA ID: CTD002593887

BRIDGEPORT UNITED RECYCLING TSDF Name:

TSDF Address: 50 Cross St

TSDF City, State, Zip: BRIDGEPORT, CT 06610-

TSDF Country: USA

Transporter EPA ID: MAR000504928

Transporter Name: MORAN ENVIRONMENTAL RECOVERY LLC

Transporter Address: 75D YORK AVE Transporter City, State, Zip: RANDOLPH, MA 02368

Transporter Country: USA Transporter 2 EPA ID: Not reported Transporter 2 Name: Not reported Transporter 2 Address: Not reported

Transporter 2 City, State, Zip: CT Transporter 2 Country: USA

US DOT Description: FLAMMABLE SOLIDS, ORGANIC, N.O.S.

Number of Containers: Container Type: DM Quantity/Weight/Volume: 5000/P Batch Number: 592

**EPA Waste Codes:** D001 - IGNITABLE WASTE N/A

Direction Distance

Distance EDR ID Number Elevation Site EDR ID Number Database(s) EPA ID Number

FRED DURANTE CONSTRUCTION (Continued)

S109755010

Copies:

Alternate Facility Name:

Alternate Facility Address:

Alternate Facility State:

Alternate Facility State:

Not reported

Not reported

Not reported

Not reported

\_\_\_\_\_

61 ESTATE OF WILLIAM HASTINGS/ ATTNY. GRELE

CT LUST S105458424 CT CPCS N/A

SSW 24 HENDRIE DR. EXT. 1/8-1/4 OLD GREENWICH, CT 06870

0.151 mi. 796 ft.

Relative: LUST: Higher Nam

Name: ESTATE OF WILLIAM HASTINGS/ ATTNY. GRELE

Actual: Name 2: Not reported

13 ft. Address: 24 HENDRIE DR. EXT.

Address 2: Not reported

City,State,Zip: OLD GREENWICH, CT 06870

LUST Case Id: 33444 Release Date: Not reported 9705495 Site Case ID: Substance: Not reported Not reported Release Source: Release Cause: Not reported Release Identified: Not reported Not reported Case Number: Release Quantity: Not reported

Facility City Number: 57

Detail As of 06/2020:

Name: ESTATE OF WILLIAM HASTINGS/ ATTNY. GRELE

Name 2: Not reported

Address: 24 HENDRIE DR. EXT.
City,State,Zip: OLD GREENWICH, CT 06870

Address 2:
LUST Id:
UST Facility Id:
LUST Case Id:
Lust Status:

Not reported
Not reported
S3444
Lust Completed

**Processing Status:** Not reported EPA Reportable: False Motor Fuel: False Diesel: False False Gasoline: Other: False Other Release: Not reported No Release: False Leak: False Tank: False Piping: False

Overfill: False Removal: False Incident Date: 09/29/1997 Entry Date: Not reported Site Case Id: 9705495 UST Site Id: Not reported Cost Recovery Spill Case #: Not reported Old SITS Number: Not reported

Distance Elevation

tion Site Database(s) EPA ID Number

### **ESTATE OF WILLIAM HASTINGS/ ATTNY. GRELE (Continued)**

S105458424

**EDR ID Number** 

Case Log Id: Not reported

Monthly Report Id:

UST Owner Id:

LUST Owner Id:

Not reported

Not reported

UST Event Id:

5430

Contact Info: Not reported Not reported Contact EMail: UNKNOWN Site Contact City, St, Zip: 2nd Contact: Not reported 2nd Contact EMail: Not reported 2nd Contact Address: Not reported UNKNOWN 2nd Contact City, St, Zip: 2nd Contact Address 2: Not reported 2nd Contact City 2: Not reported 2nd Contact Phone Number: Not reported 2nd Contact Fax Number: Not reported 2nd Contact Type: Not reported

Facility City Num: 57

Site Contact: Not reported Site Contact Address: Not reported Site Contact Add 2: Not reported Site Contact City 2: Not reported Site Contact Phone: Not reported Site Contact Fax: Not reported Site Contact Type: Not reported Department Contact 1: Not reported Department Contact 2: Not reported Referral Source: Not reported Offsite Source: False

Date Referred: Not reported Emergency: False Private Heating Fuel: True Commercial Heating Fuel: False Commercial HF < 2100 Gal.: False Commercial HF > 2100 Gal.: False Commercial HF - Size Unk: False No LUST Site: False Cost Recvry Prgm Candidate: False OCSRD Complete: True Follow Up Flag: False Alternate Water Supply: False Relocation: False Responsible Party: False Responsible EMail: Not reported Resp Party Name: Not reported Resp Party Address: Not reported Resp Party City, St, Zip: Not reported

Resp Party Town Number:

Resp Party Town Number:

Resp Party Phone:

Resp Party Fax:

Resp Party Name 2:

Resp Party Address 2:

Not reported

Not reported

Not reported

Investigator Id: 25

Resp Party Phone 2:

Follow Update: Not reported Area Lextent: Not reported Annual Precipitation: Not reported

Not reported

Distance Elevation

on Site Database(s) EPA ID Number

### **ESTATE OF WILLIAM HASTINGS/ ATTNY. GRELE (Continued)**

S105458424

**EDR ID Number** 

Affected Population: Not reported Population Setting: Not reported Ground Water Direction: Not reported **Ground Water Gradient:** Not reported Hydro Basin: Not reported Not reported Drastic: Geo Setting: Not reported Ground Water Classification: Not reported Not reported Receptor: **Ground Water Flow Direction:** Not reported Ground Water Depth: Not reported Areas Of Concern: Not reported Free Product Inches: Not reported

Fund Date: Not reported Fund Planned: No Fund Obligated: No Fund Outlayed: No Fund Judgment: No Fund Recovered: No Cellar Borings: False Install Micro Wells: False Ground Water Sample: False Soil Sample: False Soil Gas: False Site Inspect: False Soil Excavate: False Geo Probe: False Survey: False Potable Well Sample: False Sample MWS: False Ground Water Gauging: False Soil Venting: False Active: False NOV Action: None NOV Issued: Not reported NOV Due: Not reported NOV Received: Not reported NOV Closed: Not reported NOV Disc Date: Not reported NOV Issued Date: Not reported NOV Compliance Sched: Not reported NOV Admin Order: Not reported NOV Referred To Ag: Not reported Stop All NOV Actions: False Release Invest Rpt: False DEP App Letter 1: False Correct Action Plan: False DEP App Letter 2: False Rem Sys Install: False Rem Sys Install Date: Not reported Closure Date: Not reported Rem Sys Monitoring Rpt: False **Qrtly Gwater Mon Rpts:** False Closure Req Rpt: False **DEP Closure Letter:** False Referred To: Not reported

Not reported

No Wells:

MAP FINDINGS Map ID

Direction Distance

**EDR ID Number** Elevation Site Database(s) **EPA ID Number** 

# **ESTATE OF WILLIAM HASTINGS/ ATTNY. GRELE (Continued)**

S105458424

Lph Wells: Not reported User Stamp: Not reported Date Stamp: Not reported Correspondence: Not reported **Environmental Impact:** Not reported Not reported FollowUp: GW Comments: Not reported Location Desc: Not reported **NOV Comments:** Not reported Release Desc: Not reported

#2 HEATING OIL, , REMOVED 550 UST, SOIL REMOVAL Running Comments:

Work Performed: Not reported

CPCS:

ESTATE OF WILLIAM HASTINGS/ ATTNY. GRELE Name:

Address: 24 HENDRIE DR. EXT. City, State, Zip: OLD GREENWICH, CT 06870

Site Type: LUST Lust Status code:

Lust Completed (DEP's significant hazard definition) Lust Status:

PTP Form: Not reported Program: Not reported

#2 Heating Oil, , Removed 550 Ust, Soil Removal Comments: Leaking Underground Storage Tanks Completed Site Type Definition:

S105458846 62 **TOM BURKE** CT LUST ΝE CT CPCS 40 ARCADIA RD. N/A

1/8-1/4 **OLD GREENWICH, CT 06870** 

0.171 mi. 905 ft.

LUST: Relative: Higher TOM BURKE Name: Name 2: Not reported Actual: Address: 40 ARCADIA RD. 32 ft. Address 2: Not reported

OLD GREENWICH, CT 06870 City, State, Zip:

LUST Case Id: 36643 Release Date: Not reported Site Case ID: 9904928 Substance: Not reported Not reported Release Source: Release Cause: Not reported Release Identified: Not reported Case Number: Not reported Release Quantity: Not reported

Facility City Number: Detail As of 06/2020:

Name: TOM BURKE Name 2: Not reported 40 ARCADIA RD. Address:

OLD GREENWICH, CT 06870 City,State,Zip:

57

Address 2: Not reported LUST Id: 8617 UST Facility Id: Not reported LUST Case Id: 36643

Direction Distance Elevation

on Site Database(s) EPA ID Number

TOM BURKE (Continued) \$105458846

Not reported

Lust Status: Lust Completed **Processing Status:** Not reported EPA Reportable: False Motor Fuel: False Diesel: False Gasoline: False Other: False Other Release: Not reported No Release: False Leak: False Tank: False Piping: False Overfill: False Removal: False Incident Date: 07/27/1999 Entry Date: Not reported Site Case Id: 9904928 UST Site Id: Not reported Cost Recovery Spill Case #: Not reported Old SITS Number: Not reported

Monthly Report Id: 0

Case Log Id:

UST Owner Id:

LUST Owner Id:

Not reported

Not reported

UST Event Id:

8798

Contact Info: Not reported Contact EMail: Not reported UNKNOWN Site Contact City, St, Zip: 2nd Contact: Not reported 2nd Contact EMail: Not reported 2nd Contact Address: Not reported 2nd Contact City, St, Zip: UNKNOWN 2nd Contact Address 2: Not reported 2nd Contact City 2: Not reported 2nd Contact Phone Number: Not reported 2nd Contact Fax Number: Not reported Not reported 2nd Contact Type:

Facility City Num: 57

Commercial HF - Size Unk:

No LUST Site:

Site Contact: Not reported Site Contact Address: Not reported Site Contact Add 2: Not reported Site Contact City 2: Not reported Site Contact Phone: Not reported Not reported Site Contact Fax: Not reported Site Contact Type: Department Contact 1: Not reported Department Contact 2: Not reported Referral Source: Not reported Offsite Source: False Date Referred: Not reported Emergency: False Private Heating Fuel: True Commercial Heating Fuel: False Commercial HF < 2100 Gal.: False Commercial HF > 2100 Gal.: False

False

False

Distance Elevation Site

Site Database(s) EPA ID Number

TOM BURKE (Continued) \$105458846

Cost Recvry Prgm Candidate: False OCSRD Complete: True Follow Up Flag: False Alternate Water Supply: False Relocation: False Responsible Party: False Responsible EMail: Not reported Resp Party Name: Not reported Resp Party Address: Not reported Resp Party City, St, Zip: Not reported UNKNOWN Resp Party Town Number: Resp Party Phone: Not reported Resp Party Fax: Not reported Resp Party Name 2: Not reported Resp Party Address 2: Not reported Resp Party Phone 2: Not reported

Investigator Id: 35

Follow Update: Not reported Area Lextent: Not reported Annual Precipitation: Not reported Affected Population: Not reported Population Setting: Not reported Ground Water Direction: Not reported **Ground Water Gradient:** Not reported Hydro Basin: Not reported Drastic: Not reported Geo Setting: Not reported **Ground Water Classification:** Not reported Receptor: Not reported Ground Water Flow Direction: Not reported Ground Water Depth: Not reported Areas Of Concern: Not reported Free Product Inches: Not reported Fund Date: Not reported

Fund Planned: No Fund Obligated: No Fund Outlayed: No Fund Judgment: No Fund Recovered: No Cellar Borings: False Install Micro Wells: False Ground Water Sample: False Soil Sample: False Soil Gas: False Site Inspect: False Soil Excavate: False Geo Probe: False Survey: False Potable Well Sample: False Sample MWS: False Ground Water Gauging: False Soil Venting: False Active: False NOV Action: None NOV Issued: Not reported NOV Due: Not reported NOV Received: Not reported

Direction Distance

Elevation Site Database(s) EPA ID Number

TOM BURKE (Continued) \$105458846

NOV Closed: Not reported NOV Disc Date: Not reported NOV Issued Date: Not reported NOV Compliance Sched: Not reported NOV Admin Order: Not reported NOV Referred To Ag: Not reported Stop All NOV Actions: False Release Invest Rpt: False DEP App Letter 1: False Correct Action Plan: False DEP App Letter 2: False Rem Sys Install: False Rem Sys Install Date: Not reported Closure Date: Not reported Rem Sys Monitoring Rpt: False **Qrtly Gwater Mon Rpts:** False Closure Req Rpt: False DEP Closure Letter: False Referred To: Not reported No Wells: Not reported Lph Wells: Not reported User Stamp: Not reported Date Stamp: Not reported Correspondence: Not reported Not reported **Environmental Impact:** FollowUp: Not reported GW Comments: Not reported Location Desc: Not reported

Running Comments: 275, Heating Oil, PRIVATE, removed 275 UST, soil removal, samples

taken.

Not reported Not reported

Work Performed: Not reported

CPCS:

**NOV Comments:** 

Release Desc:

Name: TOM BURKE Address: 40 ARCADIA RD.

City, State, Zip: OLD GREENWICH, CT 06870

Site Type: LUST Lust Status code: 4

Lust Status: Lust Completed (DEP's significant hazard definition)

PTP Form: Not reported Program: Not reported

Comments: 275, Heating Oil, Private, Removed 275 Ust, Soil Removal, Samples

Taken.

Site Type Definition: Leaking Underground Storage Tanks Completed

Direction Distance

Distance Elevation Site EDR ID Number

EDR ID Number

EPA ID Number

63 CHARLES CONKLIN CT LUST \$105458360 ESE 27 LOCKWOOD AVE. CT CPCS N/A

1/8-1/4 OLD GREENWICH, CT 06870

0.202 mi. 1069 ft.

 Relative:
 LUST:

 Higher
 Name:
 CHARLES CONKLIN

 Actual:
 Name 2:
 Not reported

Actual: Name 2: Not reported
31 ft. Address: 27 LOCKWOOD AVE.
Address 2: Not reported

City, State, Zip: OLD GREENWICH, CT 06870

LUST Case Id: 32618 Release Date: Not reported Site Case ID: 9606144 Substance: Not reported Release Source: Not reported Release Cause: Not reported Release Identified: Not reported Not reported Case Number: Release Quantity: Not reported

Facility City Number: 57

Detail As of 06/2020:

Name: CHARLES CONKLIN

Name 2: Not reported

Address: 27 LOCKWOOD AVE.

City,State,Zip: OLD GREENWICH, CT 06870

Address 2: Not reported LUST Id: 4493
UST Facility Id: Not reported LUST Case Id: 32618

Lust Completed Lust Status: Processing Status: Not reported EPA Reportable: False Motor Fuel: False False Diesel: Gasoline: False Other: False Other Release: Not reported

No Release: False Leak: False False Tank: False Piping: Overfill: False Removal: False Incident Date: 11/26/1996 Entry Date: Not reported Site Case Id: 9606144 UST Site Id: Not reported

Cost Recovery Spill Case #: Not reported Old SITS Number: Not reported Case Log Id: Not reported

Monthly Report Id: 0

UST Owner Id:

LUST Owner Id:

Not reported

Not reported

UST Event Id:

Contact Info:

Not reported

Not reported

Contact EMail: Not reported Site Contact City,St,Zip: UNKNOWN

MAP FINDINGS Map ID Direction

Distance Elevation Site

Database(s) **EPA ID Number** 

# **CHARLES CONKLIN (Continued)**

S105458360

**EDR ID Number** 

2nd Contact: Not reported 2nd Contact EMail: Not reported 2nd Contact Address: Not reported 2nd Contact City, St, Zip: UNKNOWN 2nd Contact Address 2: Not reported 2nd Contact City 2: Not reported 2nd Contact Phone Number: Not reported 2nd Contact Fax Number: Not reported 2nd Contact Type: Not reported Facility City Num: 57 Site Contact: Not reported Site Contact Address: Not reported Site Contact Add 2: Not reported Site Contact City 2: Not reported Site Contact Phone: Not reported Site Contact Fax: Not reported Site Contact Type: Not reported Department Contact 1: Not reported Department Contact 2: Not reported

Referral Source: Not reported Offsite Source: False Date Referred: Not reported

False Emergency: Private Heating Fuel: True Commercial Heating Fuel: False Commercial HF < 2100 Gal.: False Commercial HF > 2100 Gal.: False Commercial HF - Size Unk: False No LUST Site: False Cost Recvry Prgm Candidate: False OCSRD Complete: True Follow Up Flag: False Alternate Water Supply: False

Relocation: False Responsible Party: False Responsible EMail: Not reported Resp Party Name: Not reported Resp Party Address: Not reported Resp Party City, St, Zip: Not reported Resp Party Town Number: UNKNOWN Resp Party Phone: Not reported Resp Party Fax: Not reported Resp Party Name 2: Not reported Resp Party Address 2: Not reported Resp Party Phone 2: Not reported

Investigator Id: 35

Follow Update: Not reported Area Lextent: Not reported Annual Precipitation: Not reported Affected Population: Not reported Population Setting: Not reported **Ground Water Direction:** Not reported Not reported **Ground Water Gradient:** Hydro Basin: Not reported Drastic: Not reported Not reported Geo Settina: Ground Water Classification: Not reported

Distance Elevation Site

Fund Planned:

Database(s)

EDR ID Number EPA ID Number

### **CHARLES CONKLIN (Continued)**

S105458360

Receptor: Not reported
Ground Water Flow Direction: Not reported
Ground Water Depth: Not reported
Areas Of Concern: Not reported
Free Product Inches: Not reported
Fund Date: Not reported

No

Fund Obligated: No Fund Outlayed: No Fund Judgment: No Fund Recovered: No Cellar Borings: False Install Micro Wells: False Ground Water Sample: False Soil Sample: False Soil Gas: False Site Inspect: False Soil Excavate: False Geo Probe: False Survey: False Potable Well Sample: False Sample MWS: False Ground Water Gauging: False Soil Venting: False Active: False NOV Action: None

NOV Issued: Not reported NOV Due: Not reported NOV Received: Not reported NOV Closed: Not reported Not reported NOV Disc Date: NOV Issued Date: Not reported NOV Compliance Sched: Not reported NOV Admin Order: Not reported Not reported NOV Referred To Ag: Stop All NOV Actions: False Release Invest Rpt: False DEP App Letter 1: False Correct Action Plan: False DEP App Letter 2: False Rem Sys Install: False Rem Sys Install Date: Not reported Closure Date: Not reported Rem Sys Monitoring Rpt: False **Qrtly Gwater Mon Rpts:** False False Closure Req Rpt: **DEP Closure Letter:** False Referred To: No Wells:

Not reported Not reported Lph Wells: Not reported Not reported User Stamp: Date Stamp: Not reported Not reported Correspondence: **Environmental Impact:** Not reported FollowUp: Not reported **GW Comments:** Not reported Location Desc: Not reported

Direction Distance

Distance Elevation Site EDR ID Number

Database(s) EPA ID Number

**CHARLES CONKLIN (Continued)** 

S105458360

S105458529

N/A

**CT LUST** 

CT CPCS

NOV Comments: Not reported Release Desc: Not reported

Running Comments: #2 HEATING OIL, , SOIL REMOVAL

Work Performed: Not reported

CPCS:

Name: CHARLES CONKLIN Address: 27 LOCKWOOD AVE.

City,State,Zip: OLD GREENWICH, CT 06870

Site Type: LUST Lust Status code: 4

Lust Status: Lust Completed (DEP's significant hazard definition)

PTP Form: Not reported Program: Not reported

Comments: #2 Heating Oil, , Soil Removal

Site Type Definition: Leaking Underground Storage Tanks Completed

\_\_\_\_

64 MRS. LANGER SW 8 COVE RIDGE LN

1/8-1/4 OLD GREENWICH, CT 06870

0.204 mi. 1076 ft.

Relative: LUST: Higher Name:

 Higher
 Name:
 MRS. LANGER

 Actual:
 Name 2:
 Not reported

 23 ft.
 Address:
 8 COVE RIDGE LN

 Address 2:
 Not reported

City, State, Zip: OLD GREENWICH, CT 06870

LUST Case Id: 34863 Release Date: Not reported Site Case ID: 9806943 Not reported Substance: Release Source: Not reported Release Cause: Not reported Release Identified: Not reported Case Number: Not reported Not reported Release Quantity:

Facility City Number: 57

Detail As of 06/2020:

Name: MRS. LANGER
Name 2: Not reported
Address: 8 COVE RIDGE LN

City,State,Zip: OLD GREENWICH, CT 06870

Address 2: Not reported
LUST Id: 6788
UST Facility Id: Not reported
LUST Case Id: 34863
Lust Status: Lust Completed
Processing Status: Not reported
EPA Reportable: False

EPA Reportable:

Motor Fuel:

Diesel:

Gasoline:

Other:

False

Net reported

Net reported

Other Release: Not reported

Distance Elevation

Site Database(s) EPA ID Number

# MRS. LANGER (Continued)

S105458529

**EDR ID Number** 

No Release: False False Leak: False Tank: False Piping: Overfill: False Removal: False 10/09/1998 Incident Date: Entry Date: Not reported Site Case Id: 9806943 UST Site Id: Not reported Cost Recovery Spill Case #: Not reported Old SITS Number: Not reported Case Log Id: Not reported Monthly Report Id: UST Owner Id: Not reported

LUST Owner Id: Not reported UST Event Id: 6903 Contact Info: Not reported Contact EMail: Not reported Site Contact City, St, Zip: UNKNOWN 2nd Contact: Not reported 2nd Contact EMail: Not reported 2nd Contact Address: Not reported 2nd Contact City, St, Zip: UNKNOWN 2nd Contact Address 2: Not reported 2nd Contact City 2: Not reported 2nd Contact Phone Number: Not reported

Not reported

Not reported

Not reported

Facility City Num: 57

2nd Contact Fax Number:

2nd Contact Type:

Resp Party Name:

Site Contact: Not reported Site Contact Address: Not reported Site Contact Add 2: Not reported Site Contact City 2: Not reported Site Contact Phone: Not reported Site Contact Fax: Not reported Not reported Site Contact Type: Department Contact 1: Not reported Department Contact 2: Not reported Referral Source: Not reported Offsite Source: False Date Referred: Not reported Emergency: False Private Heating Fuel: True Commercial Heating Fuel: False Commercial HF < 2100 Gal.: False Commercial HF > 2100 Gal.: False Commercial HF - Size Unk: False No LUST Site: False Cost Recvry Prgm Candidate: False OCSRD Complete: True Follow Up Flag: False Alternate Water Supply: False Relocation: False Responsible Party: False Responsible EMail: Not reported

Distance Elevation Site

Site Database(s) EPA ID Number

### MRS. LANGER (Continued)

S105458529

**EDR ID Number** 

Resp Party Address: Not reported Not reported Resp Party City, St, Zip: Resp Party Town Number: UNKNOWN Resp Party Phone: Not reported Resp Party Fax: Not reported Resp Party Name 2: Not reported Resp Party Address 2: Not reported Resp Party Phone 2: Not reported

Investigator Id: 35 Follow Update: Not reported Area Lextent: Not reported Annual Precipitation: Not reported Affected Population: Not reported Population Setting: Not reported **Ground Water Direction:** Not reported **Ground Water Gradient:** Not reported Hydro Basin: Not reported Drastic: Not reported Geo Setting: Not reported Ground Water Classification: Not reported Receptor: Not reported Ground Water Flow Direction: Not reported

Ground Water Flow Direction:

Ground Water Depth:

Areas Of Concern:

Free Product Inches:

Fund Date:

Not reported

Fund Obligated: No Fund Outlayed: No Fund Judgment: No Fund Recovered: No Cellar Borings: False Install Micro Wells: False Ground Water Sample: False Soil Sample: False Soil Gas: False Site Inspect: False Soil Excavate: False Geo Probe: False Survey: False Potable Well Sample: False Sample MWS: False Ground Water Gauging: False Soil Venting: False Active: False

NOV Action: None NOV Issued: Not reported NOV Due: Not reported NOV Received: Not reported NOV Closed: Not reported NOV Disc Date: Not reported NOV Issued Date: Not reported NOV Compliance Sched: Not reported NOV Admin Order: Not reported NOV Referred To Aq: Not reported Stop All NOV Actions: False Release Invest Rpt: False

MAP FINDINGS Map ID

Direction Distance

**EDR ID Number** Elevation Site Database(s) **EPA ID Number** 

MRS. LANGER (Continued) S105458529

DEP App Letter 1: False Correct Action Plan: False DEP App Letter 2: False Rem Sys Install: False Rem Sys Install Date: Not reported Closure Date: Not reported Rem Sys Monitoring Rpt: False Ortly Gwater Mon Rpts: False Closure Reg Rpt: False **DEP Closure Letter:** False Referred To: Not reported Not reported No Wells: Lph Wells: Not reported User Stamp: Not reported Date Stamp: Not reported Correspondence: Not reported **Environmental Impact:** Not reported FollowUp: Not reported **GW Comments:** Not reported Location Desc: Not reported

#2 fuel oil, , pulled 550 lust, fm notified, no free product, tph **Running Comments:** 

Not reported

Not reported

58360 ppm, contamination to be removed by petro insurance

Work Performed: Not reported

CPCS:

**NOV Comments:** 

Release Desc:

Name: MRS. LANGER Address: 8 COVE RIDGE LN

City,State,Zip: OLD GREENWICH, CT 06870

Site Type: LUST Lust Status code:

Lust Status: Lust Completed (DEP's significant hazard definition)

PTP Form: Not reported Program: Not reported

Comments: #2 Fuel Oil, , Pulled 550 Lust, Fm Notified, No Free Product, Tph 58360 Ppm, Contamination To Be Removed By Petro Insurance

Site Type Definition: Leaking Underground Storage Tanks Completed

H65 L. HICKS **CT LUST** S105458798 19 BENJAMIN ST. **ESE** CT CPCS N/A

1/8-1/4 **OLD GREENWICH, CT 06870** 

0.223 mi.

1180 ft. Site 1 of 3 in cluster H

Relative: LUST: Higher Name: L. HICKS Name 2: Not reported Actual: Address: 19 BENJAMIN ST. 27 ft. Address 2: Not reported

> City, State, Zip: OLD GREENWICH, CT 06870

LUST Case Id: 36013 Release Date: Not reported Site Case ID: 9902480 Substance: Not reported Release Source: Not reported

Direction Distance Elevation

tion Site Database(s) EPA ID Number

L. HICKS (Continued) S105458798

Release Cause:
Release Identified:
Case Number:
Release Quantity:
Not reported
Not reported
Not reported

Facility City Number: 57

Detail As of 06/2020:

Piping:

Name: L. HICKS
Name 2: Not reported
Address: 19 BENJAMIN ST.

City,State,Zip: OLD GREENWICH, CT 06870

False

Not reported

Address 2: Not reported LUST Id: 7962
UST Facility Id: Not reported

UST Facility Id:

LUST Case Id:

Lust Status:

Not reported
36013

Lust Completed

**Processing Status:** Not reported False EPA Reportable: Motor Fuel: False Diesel: False Gasoline: False Other: False Other Release: Not reported No Release: False Leak: False Tank: False

 Overfill:
 False

 Removal:
 False

 Incident Date:
 04/20/1999

 Entry Date:
 Not reported

 Site Case Id:
 9902480

 UST Site Id:
 Not reported

 Cost Recovery Spill Case #:
 Not reported

Old SITS Number:

Case Log Id:

Monthly Report Id:

Not reported

Not reported

0

UST Owner Id:

LUST Owner Id:

Not reported

Not reported

Not reported

UST Event Id:

8143

Contact Info: Not reported Contact EMail: Not reported Site Contact City, St, Zip: UNKNOWN 2nd Contact: Not reported Not reported 2nd Contact EMail: 2nd Contact Address: Not reported 2nd Contact City, St, Zip: UNKNOWN 2nd Contact Address 2: Not reported 2nd Contact City 2: Not reported 2nd Contact Phone Number: Not reported 2nd Contact Fax Number: Not reported

Facility City Num: 57

2nd Contact Type:

Site Contact:

Site Contact:

Site Contact Address:

Site Contact Add 2:

Site Contact Add 2:

Not reported

MAP FINDINGS Map ID Direction

Distance Elevation

Site Database(s) **EPA ID Number** 

L. HICKS (Continued) S105458798

Site Contact Fax: Not reported Not reported Site Contact Type: Department Contact 1: Not reported Department Contact 2: Not reported Referral Source: Not reported Offsite Source: False Date Referred: Not reported Emergency: False Private Heating Fuel: True Commercial Heating Fuel: False Commercial HF < 2100 Gal.: False Commercial HF > 2100 Gal.: False Commercial HF - Size Unk: False No LUST Site: False Cost Recvry Prgm Candidate: False OCSRD Complete: True Follow Up Flag: False Alternate Water Supply: False Relocation: False Responsible Party: False Responsible EMail: Not reported Resp Party Name: Not reported Resp Party Address: Not reported Resp Party City, St, Zip: Not reported UNKNOWN Resp Party Town Number: Resp Party Phone: Not reported Resp Party Fax: Not reported

Resp Party Name 2: Not reported Resp Party Address 2: Not reported Resp Party Phone 2: Not reported Investigator Id: 35

Follow Update: Not reported Area Lextent: Not reported Annual Precipitation: Not reported Affected Population: Not reported Population Setting: Not reported Ground Water Direction: Not reported **Ground Water Gradient:** Not reported Hydro Basin: Not reported Drastic: Not reported Geo Setting: Not reported Ground Water Classification: Not reported Receptor: Not reported Not reported **Ground Water Flow Direction:** Not reported Ground Water Depth: Areas Of Concern: Not reported Free Product Inches: Not reported Fund Date: Not reported

Fund Planned: No Fund Obligated: No Fund Outlayed: No Fund Judgment: No Fund Recovered: No Cellar Borings: False Install Micro Wells: False Ground Water Sample: False Soil Sample: False

MAP FINDINGS Map ID

Direction Distance

**EDR ID Number** Elevation Site Database(s) **EPA ID Number** 

L. HICKS (Continued) S105458798

Soil Gas: False Site Inspect: False False Soil Excavate: Geo Probe: False Survey: False Potable Well Sample: False Sample MWS: False Ground Water Gauging: False Soil Venting: False Active: False NOV Action: None NOV Issued: Not reported NOV Due: Not reported NOV Received: Not reported NOV Closed: Not reported NOV Disc Date: Not reported NOV Issued Date: Not reported NOV Compliance Sched: Not reported NOV Admin Order: Not reported NOV Referred To Ag: Not reported Stop All NOV Actions: False Release Invest Rpt: False DEP App Letter 1: False Correct Action Plan: False DEP App Letter 2: False Rem Sys Install: False Rem Sys Install Date: Not reported Closure Date: Not reported Rem Sys Monitoring Rpt: False

**Qrtly Gwater Mon Rpts:** False Closure Req Rpt: False **DEP Closure Letter:** False Referred To: Not reported No Wells: Not reported Not reported Lph Wells: Not reported User Stamp: Date Stamp: Not reported Correspondence: Not reported **Environmental Impact:** Not reported FollowUp: Not reported **GW Comments:** Not reported Location Desc: Not reported **NOV Comments:** Not reported Release Desc: Not reported

**Running Comments:** 550, Heating Oil, PRIVATE, 550 lust removed

Work Performed: Not reported

CPCS:

L. HICKS Name:

Address: 19 BENJAMIN ST.

City,State,Zip: OLD GREENWICH, CT 06870

Site Type: LUST Lust Status code:

Lust Status: Lust Completed (DEP's significant hazard definition)

PTP Form: Not reported Program: Not reported

Direction Distance

Elevation Site Database(s) EPA ID Number

L. HICKS (Continued) S105458798

Comments: 550, Heating Oil, Private, 550 Lust Removed Site Type Definition: Leaking Underground Storage Tanks Completed

I66BRIGHTON CLEANERSCT MANIFEST\$128656313North146 SOUND BEACH AVEN/A

**BRIGHTON CLEANERS** 

CTD982749251

Not reported

Not reported

Not reported

Not reported

146 SOUND BEACH AVE

1/8-1/4 OLD GREENWICH, CT 06096

EPA ID:

0.229 mi.

45 ft.

1211 ft. Site 1 of 2 in cluster I

Relative: CT MANIFEST: Higher Name: Actual: Address:

City,State,Zip: OLD GREENWICH, CT 06096
Phone: Not reported
Country: Not reported
Manifest ID: CTF0745774

Hazardous Waste Manifest:

Transporter 2 City, State, Zip:

Transporter 2 Country:

Alternate Facility Date:

US DOT Description:

Year: 2018

Manifest: 006208016SKS EPA ID: CTD982749251 Generator Mailing Address: Not reported Generator City, State, Zip: Not reported Discrepancies: Not reported Date Shipped: 2018-03-11 Date Received: Not reported Not reported Transporter 2 Date: TSDF EPA ID: Not reported TSDF Name: Not reported TSDF Address: Not reported TSDF City, State, Zip: Not reported TSDF Country: Not reported Transporter EPA ID: Not reported Transporter Name: Not reported Transporter Address: Not reported Transporter City, State, Zip: Not reported Transporter Country: Not reported Transporter 2 EPA ID: Not reported Transporter 2 Name: Not reported Transporter 2 Address: Not reported

Number of Containers: Not reported Container Type: Not reported Quantity/Weight/Volume: Batch Number: Not reported **EPA Waste Codes:** - Not reported Copies: Not reported Alternate Facility Name: Not reported Alternate Facility Address: Not reported Alternate Facility State: Not reported

Year: 2016

Manifest: 005474841SKS

Map ID MAP FINDINGS
Direction

Distance Elevation

Site Database(s) EPA ID Number

# **BRIGHTON CLEANERS (Continued)**

S128656313

**EDR ID Number** 

EPA ID: CTD982749251 Generator Mailing Address: Not reported Generator City, State, Zip: Not reported Not reported Discrepancies: Date Shipped: 2016-12-04 Date Received: Not reported Transporter 2 Date: Not reported TSDF EPA ID: Not reported TSDF Name: Not reported TSDF Address: Not reported TSDF City,State,Zip: Not reported Not reported TSDF Country: Transporter EPA ID: Not reported Transporter Name: Not reported Transporter Address: Not reported Transporter City, State, Zip: Not reported Not reported Transporter Country: Transporter 2 EPA ID: Not reported Transporter 2 Name: Not reported Transporter 2 Address: Not reported Transporter 2 City, State, Zip: Not reported Transporter 2 Country: Not reported US DOT Description: Not reported Number of Containers: Not reported Container Type: Not reported Quantity/Weight/Volume:

Batch Number:

EPA Waste Codes:

Copies:

Alternate Facility Name:

Alternate Facility Address:

Alternate Facility State:

Alternate Facility Date:

Not reported

Not reported

Not reported

Not reported

Not reported

Year: 2016

005216929SKS Manifest: CTD982749251 EPA ID: Generator Mailing Address: Not reported Generator City, State, Zip: Not reported Discrepancies: Not reported Date Shipped: 2016-03-27 Date Received: Not reported Transporter 2 Date: Not reported TSDF EPA ID: Not reported TSDF Name: Not reported TSDF Address: Not reported TSDF City, State, Zip: Not reported TSDF Country: Not reported Transporter EPA ID: Not reported Transporter Name: Not reported Transporter Address: Not reported Transporter City, State, Zip: Not reported Transporter Country: Not reported Transporter 2 EPA ID: Not reported Not reported Transporter 2 Name: Transporter 2 Address: Not reported Transporter 2 City, State, Zip: Not reported

Map ID MAP FINDINGS
Direction

Elevation Site

Distance

ite Database(s) EPA ID Number

### **BRIGHTON CLEANERS (Continued)**

S128656313

**EDR ID Number** 

Transporter 2 Country:
US DOT Description:
Number of Containers:
Container Type:
Quantity/Weight/Volume:

Not reported
Not reported
Not reported

Batch Number:

EPA Waste Codes:

Copies:

Alternate Facility Name:

Alternate Facility Address:

Alternate Facility State:

Alternate Facility Date:

Not reported

Not reported

Not reported

Not reported

Not reported

Year: 2015

Manifest: 004867848SKS EPA ID: CTD982749251 Generator Mailing Address: Not reported Generator City, State, Zip: Not reported Discrepancies: Not reported Date Shipped: 2015-07-19 Date Received: Not reported Transporter 2 Date: Not reported TSDF EPA ID: Not reported TSDF Name: Not reported TSDF Address: Not reported TSDF City,State,Zip: Not reported TSDF Country: Not reported Transporter EPA ID: Not reported Transporter Name: Not reported Not reported Transporter Address: Transporter City, State, Zip: Not reported Transporter Country: Not reported Transporter 2 EPA ID: Not reported Transporter 2 Name: Not reported Transporter 2 Address: Not reported Not reported Transporter 2 City, State, Zip: Transporter 2 Country: Not reported US DOT Description: Not reported Number of Containers: Not reported Container Type: Not reported

Quantity/Weight/Volume: /

Batch Number: Not reported EPA Waste Codes: - Not reported Copies: Not reported Alternate Facility Name: Not reported Alternate Facility Address: Not reported Alternate Facility State: Not reported Alternate Facility Date: Not reported

Year: 2014

Manifest: 001502160SKS
EPA ID: CTD982749251
Generator Mailing Address: Not reported
Generator City,State,Zip: Not reported
Discrepancies: Not reported
Date Shipped: 2014-09-10
Date Received: Not reported

Map ID MAP FINDINGS Direction

Distance Elevation

Site Database(s) **EPA ID Number** 

# **BRIGHTON CLEANERS (Continued)**

S128656313

**EDR ID Number** 

Transporter 2 Date: Not reported TSDF EPA ID: Not reported Not reported TSDF Name: TSDF Address: Not reported TSDF City, State, Zip: Not reported TSDF Country: Not reported Transporter EPA ID: Not reported Transporter Name: Not reported Not reported Transporter Address: Transporter City, State, Zip: Not reported Transporter Country: Not reported Transporter 2 EPA ID: Not reported Transporter 2 Name: Not reported Transporter 2 Address: Not reported Transporter 2 City, State, Zip: Not reported Transporter 2 Country: Not reported US DOT Description: Not reported Number of Containers: Not reported Container Type: Not reported Quantity/Weight/Volume:

Batch Number: Not reported **EPA Waste Codes:** - Not reported Not reported Copies: Alternate Facility Name: Not reported Not reported Alternate Facility Address: Alternate Facility State: Not reported Alternate Facility Date: Not reported

Year: 2013

Manifest: 003754437SKS EPA ID: CTD982749251 Generator Mailing Address: Not reported Generator City, State, Zip: Not reported Discrepancies: Not reported Date Shipped: 2013-01-23 Not reported Date Received: Transporter 2 Date: Not reported TSDF EPA ID: Not reported TSDF Name: Not reported TSDF Address: Not reported TSDF City,State,Zip: Not reported TSDF Country: Not reported Transporter EPA ID: Not reported Transporter Name: Not reported Transporter Address: Not reported Transporter City, State, Zip: Not reported Transporter Country: Not reported Transporter 2 EPA ID: Not reported Transporter 2 Name: Not reported Not reported Transporter 2 Address: Transporter 2 City, State, Zip: Not reported Transporter 2 Country: Not reported US DOT Description: Not reported Number of Containers: Not reported Container Type: Not reported

Quantity/Weight/Volume:

Batch Number: Not reported Map ID MAP FINDINGS
Direction

Distance Elevation

Site Database(s) EPA ID Number

# **BRIGHTON CLEANERS (Continued)**

S128656313

**EDR ID Number** 

EPA Waste Codes:

Copies:

Alternate Facility Name:

Alternate Facility Address:

Alternate Facility State:

Alternate Facility Date:

Not reported

Not reported

Not reported

Not reported

Year: 2013

Manifest: 003902107SKS EPA ID: CTD982749251 Generator Mailing Address: Not reported Generator City, State, Zip: Not reported Discrepancies: Not reported Date Shipped: 2013-12-03 Date Received: Not reported Transporter 2 Date: Not reported TSDF EPA ID: Not reported TSDF Name: Not reported TSDF Address: Not reported TSDF City,State,Zip: Not reported TSDF Country: Not reported Transporter EPA ID: Not reported Transporter Name: Not reported Transporter Address: Not reported Transporter City, State, Zip: Not reported Transporter Country: Not reported Transporter 2 EPA ID: Not reported Transporter 2 Name: Not reported Transporter 2 Address: Not reported Not reported Transporter 2 City, State, Zip: Transporter 2 Country: Not reported US DOT Description: Not reported Number of Containers: Not reported Container Type: Not reported

Quantity/Weight/Volume: /

Batch Number:

EPA Waste Codes:

Copies:

Alternate Facility Name:

Alternate Facility Address:

Alternate Facility State:

Alternate Facility Date:

Not reported

Not reported

Not reported

Not reported

Not reported

Year: 2012

Manifest: 003124117SKS EPA ID: CTD982749251 Generator Mailing Address: Not reported Generator City, State, Zip: Not reported Discrepancies: Not reported 2012-05-10 Date Shipped: Date Received: Not reported Transporter 2 Date: Not reported TSDF EPA ID: Not reported TSDF Name: Not reported Not reported TSDF Address: TSDF City,State,Zip: Not reported TSDF Country: Not reported

Direction Distance Elevation

Site Database(s) EPA ID Number

# **BRIGHTON CLEANERS (Continued)**

S128656313

**EDR ID Number** 

Transporter EPA ID: Not reported Transporter Name: Not reported Not reported Transporter Address: Transporter City, State, Zip: Not reported Transporter Country: Not reported Transporter 2 EPA ID: Not reported Transporter 2 Name: Not reported Transporter 2 Address: Not reported Transporter 2 City, State, Zip: Not reported Transporter 2 Country: Not reported US DOT Description: Not reported Not reported Number of Containers: Container Type: Not reported

Quantity/Weight/Volume: /

Batch Number:

EPA Waste Codes:

Copies:

Alternate Facility Name:

Alternate Facility Address:

Alternate Facility State:

Alternate Facility Date:

Not reported

Not reported

Not reported

Not reported

Year: 2012

Manifest: 003575824SKS EPA ID: CTD982749251 Generator Mailing Address: Not reported Generator City, State, Zip: Not reported Discrepancies: Not reported Date Shipped: 2012-09-04 Not reported Date Received: Transporter 2 Date: Not reported TSDF EPA ID: Not reported TSDF Name: Not reported TSDF Address: Not reported TSDF City, State, Zip: Not reported Not reported TSDF Country: Transporter EPA ID: Not reported Transporter Name: Not reported Transporter Address: Not reported Transporter City, State, Zip: Not reported Transporter Country: Not reported Transporter 2 EPA ID: Not reported Transporter 2 Name: Not reported Transporter 2 Address: Not reported Transporter 2 City, State, Zip: Not reported Transporter 2 Country: Not reported US DOT Description: Not reported Number of Containers: Not reported

Quantity/Weight/Volume: /
Batch Number: Not reported
EPA Waste Codes: - Not reported
Copies: Not reported
Alternate Facility Name: Not reported
Alternate Facility Address: Not reported
Alternate Facility State: Not reported
Alternate Facility Date: Not reported

Not reported

Container Type:

Direction Distance Elevation

stance EDR ID Number evation Site Database(s) EPA ID Number

# **BRIGHTON CLEANERS (Continued)**

S128656313

Year: 2011

004312695FLE Manifest: EPA ID: CTD982749251 Generator Mailing Address: Not reported Generator City, State, Zip: Not reported Discrepancies: Not reported 2011-08-02 Date Shipped: Date Received: Not reported Not reported Transporter 2 Date: TSDF EPA ID: Not reported TSDF Name: Not reported TSDF Address: Not reported TSDF City, State, Zip: Not reported TSDF Country: Not reported Transporter EPA ID: Not reported Transporter Name: Not reported Transporter Address: Not reported Transporter City, State, Zip: Not reported Transporter Country: Not reported Transporter 2 EPA ID: Not reported Transporter 2 Name: Not reported Transporter 2 Address: Not reported Not reported Transporter 2 City, State, Zip: Transporter 2 Country: Not reported US DOT Description: Not reported Number of Containers: Not reported Container Type: Not reported

Quantity/Weight/Volume: /
Batch Number: Not reported
EPA Waste Codes: - Not reported
Copies: Not reported
Alternate Facility Name: Not reported
Alternate Facility Address: Not reported
Alternate Facility State: Not reported

Year: 2011

Alternate Facility Date:

 Manifest:
 003391120fle

 EPA ID:
 CTD982749251

Generator Mailing Address: 146 SOUND BEACH AVE Generator City, State, Zip: 0LD GREENWICH, CT 06870

Not reported

Discrepancies: Not reported
Date Shipped: 2011-03-15
Date Received: 2011-03-24
Transporter 2 Date: Not reported
TSDF EPA ID: RID084802842

TSDF Name: SAFETY-KLEEN SYSTEMS, INC.

TSDF Address: 167 MILL STREET
TSDF City, State, Zip: CRANSTON, RI 02905

TSDF Country: USA

Transporter EPA ID: TXR000050930

Transporter Name: SAFETY-KLEEN SYSTEMS, INC.

Transporter Address: Not reported
Transporter City,State,Zip: CT
Transporter Country: USA

Transporter 2 EPA ID: Not reported Transporter 2 Name: Not reported

Direction Distance

Elevation Site Database(s) EPA ID Number

# **BRIGHTON CLEANERS (Continued)**

S128656313

**EDR ID Number** 

Transporter 2 Address: Not reported

Transporter 2 City, State, Zip: CT
Transporter 2 Country: USA

US DOT Description: WASTE TOXIC LIQUID, ORGANIC, N.O.S.

Number of Containers: 002
Container Type: DF
Quantity/Weight/Volume: 120/P
Batch Number: Not reported

EPA Waste Codes: F002 - THE FOLLOWING SPENT HALOGENATED SOLVENTS: TETRACHLOROETHYLENE,

METHYLENE CHLORIDE, TRICHLOROETHYLENE, 1,1,1-TRICHLOROETHANE,

CHLOROBENZENE, 1,1,2-TRICHLORO-1,2,2-TRIFLUOROETHANE,

ORTHO-DICHLOROBENZENE, TRICHLOROFLUOROMETHANE, AND 1,1,2,

TRICHLOROETHANE; ALL SPENT SOLVENT MIXTURES/BLENDS CONTAINING, BEFORE USE, A TOTAL OF TEN PERCENT OR MORE (BY VOLUME) OF ONE OR MORE OF THE ABOVE HALOGENATED SOLVENTS OR THOSE SOLVENTS LISTED IN F001, F004, AND F005; AND STILL BOTTOMS FROM THE RECOVERY OF THESE SPENT SOLVENTS AND

SPENT SOLVENT MIXTURES.

Copies: Not reported
Alternate Facility Name: Not reported
Alternate Facility Address: Not reported
Alternate Facility State: Not reported
Alternate Facility Date: Not reported

**DEEP Document:** 

Year: 2016

EPA ID: CTD982749251
Statuory Program: Hazardous Waste
Document Number: 005216929SKS

Document: Hazardous Waste Manifest

File Type: Written Text

Reference ID: Ref ID: 005216929SKS Alt ID: CTD982749251

Click Here to view the image from agency website:

Year: 2016

EPA ID: CTD982749251
Statuory Program: Hazardous Waste
Document Number: 005474841SKS

Document: Hazardous Waste Manifest

File Type: Written Text

Reference ID: Ref ID: 005474841SKS Alt ID: CTD982749251

Click Here to view the image from agency website:

Year: 2012

EPA ID: CTD982749251
Statuory Program: Hazardous Waste
Document Number: 003124117SKS

Document: Hazardous Waste Manifest

File Type: Written Text

Reference ID: Ref ID: 003124117SKS Alt ID: CTD982749251

Click Here to view the image from agency website:

Year: 2012

EPA ID: CTD982749251 Statuory Program: Hazardous Waste

MAP FINDINGS Map ID

Direction Distance

**EDR ID Number** Elevation Site Database(s) **EPA ID Number** 

**BRIGHTON CLEANERS (Continued)** 

S128656313

Document Number: 003575824SKS

Document: Hazardous Waste Manifest

File Type: Written Text

Ref ID: 003575824SKS Alt ID: CTD982749251 Reference ID:

Click Here to view the image from agency website:

167 **BRIGHTON CLEANERS** RCRA-SQG 1000731948 North 146 SOUND BEACH AVE FINDS CTD982749251

**OLD GREENWICH, CT 06870** 1/8-1/4 0.229 mi.

**NY MANIFEST RI MANIFEST** 

**ECHO** 

Site 2 of 2 in cluster I 1211 ft.

Relative: RCRA Listings: Higher Date Form Received by Agency: 19881129

**BRIGHTON CLEANERS** Handler Name: Actual:

Handler Address: 146 SOUND BEACH AVE 45 ft. Handler City, State, Zip: OLD GREENWICH, CT 06870

> EPA ID: CTD982749251 Contact Name: SOO NAM LEE

Contact Address: 146 SOUND BEACH AVE Contact City, State, Zip: OLD GREENWICH, CT 06870

Contact Telephone: 203-698-1135 Contact Fax: Not reported Contact Email: Not reported Contact Title: Not reported EPA Region:

Land Type: Not reported

Federal Waste Generator Description: Small Quantity Generator

Non-Notifier: Not reported Biennial Report Cycle: Not reported Accessibility: Not reported Active Site Indicator: Handler Activities State District Owner: Not reported State District: Not reported

Mailing Address: SOUND BEACH AVE

Mailing City, State, Zip: OLD GREENWICH, CT 06870

No

Owner Name: SOO NAM LEE

Owner Type: Private

Operator Name: Not reported Operator Type: Not reported

Short-Term Generator Activity: No Importer Activity: No Mixed Waste Generator: No Transporter Activity: No Transfer Facility Activity: No Recycler Activity with Storage: No Small Quantity On-Site Burner Exemption: No Smelting Melting and Refining Furnace Exemption: No

**Underground Injection Control:** No Off-Site Waste Receipt: No Universal Waste Indicator: No Universal Waste Destination Facility:

Federal Universal Waste: No

Active Site Fed-Reg Treatment Storage and Disposal Facility: Not reported Active Site Converter Treatment storage and Disposal Facility: Not reported Active Site State-Reg Treatment Storage and Disposal Facility: Not reported

Active Site State-Reg Handler:

MAP FINDINGS Map ID Direction

**EDR ID Number** Distance Elevation Site Database(s) **EPA ID Number** 

**BRIGHTON CLEANERS (Continued)** 

1000731948

Federal Facility Indicator: Not reported

Hazardous Secondary Material Indicator: NN Sub-Part K Indicator:

Not reported

Commercial TSD Indicator: No

Treatment Storage and Disposal Type: Not reported 2018 GPRA Permit Baseline: Not on the Baseline 2018 GPRA Renewals Baseline: Not on the Baseline Permit Renewals Workload Universe: Not reported Permit Workload Universe: Not reported Permit Progress Universe: Not reported Post-Closure Workload Universe: Not reported Not reported Closure Workload Universe:

202 GPRA Corrective Action Baseline: No Corrective Action Workload Universe: No Subject to Corrective Action Universe: No Non-TSDFs Where RCRA CA has Been Imposed Universe: No TSDFs Potentially Subject to CA Under 3004 (u)/(v) Universe: Nο TSDFs Only Subject to CA under Discretionary Auth Universe: No

Corrective Action Priority Ranking: No NCAPS ranking

**Environmental Control Indicator:** No Institutional Control Indicator: No Human Exposure Controls Indicator: N/A Groundwater Controls Indicator: N/A

Operating TSDF Universe: Not reported Full Enforcement Universe: Not reported

Significant Non-Complier Universe: No Unaddressed Significant Non-Complier Universe: No Addressed Significant Non-Complier Universe: No Significant Non-Complier With a Compliance Schedule Universe: No

Financial Assurance Required: Not reported

Handler Date of Last Change: 20000902 Recognized Trader-Importer: No Recognized Trader-Exporter: No Importer of Spent Lead Acid Batteries: No Exporter of Spent Lead Acid Batteries: No

Recycler Activity Without Storage: Not reported Manifest Broker: Not reported

Sub-Part P Indicator: No

Hazardous Waste Summary:

Waste Code:

Waste Description: THE FOLLOWING SPENT HALOGENATED SOLVENTS: TETRACHLOROETHYLENE,

METHYLENE CHLORIDE, TRICHLOROETHYLENE, 1,1,1-TRICHLOROETHANE,

CHLOROBENZENE, 1,1,2-TRICHLORO-1,2,2-TRIFLUOROETHANE,

ORTHO-DICHLOROBENZENE, TRICHLOROFLUOROMETHANE, AND 1,1,2,

TRICHLOROETHANE; ALL SPENT SOLVENT MIXTURES/BLENDS CONTAINING, BEFORE USE, A TOTAL OF TEN PERCENT OR MORE (BY VOLUME) OF ONE OR MORE OF THE ABOVE HALOGENATED SOLVENTS OR THOSE SOLVENTS LISTED IN F001, F004, AND F005: AND STILL BOTTOMS FROM THE RECOVERY OF THESE SPENT SOLVENTS AND

SPENT SOLVENT MIXTURES.

Handler - Owner Operator:

Owner/Operator Indicator: Owner

Owner/Operator Name: SOO NAM LEE

Legal Status: Private

MAP FINDINGS Map ID Direction

Distance

**EDR ID Number** Elevation Site Database(s) **EPA ID Number** 

**BRIGHTON CLEANERS (Continued)** 

1000731948

Date Became Current: Not reported Not reported Date Ended Current: Owner/Operator Address: 90 RITCH AVE W Owner/Operator City, State, Zip: GREENWICH, CT 06830

Owner/Operator Telephone: 203-532-4161 Owner/Operator Telephone Ext: Not reported Owner/Operator Fax: Not reported Owner/Operator Email: Not reported

Historic Generators:

Receive Date: 19881129

Handler Name: **BRIGHTON CLEANERS** 

Federal Waste Generator Description: Small Quantity Generator

State District Owner: Not reported

Large Quantity Handler of Universal Waste: No Recognized Trader Importer: No Recognized Trader Exporter: No Spent Lead Acid Battery Importer: No Spent Lead Acid Battery Exporter: No Current Record: Yes

Non Storage Recycler Activity: Not reported Electronic Manifest Broker: Not reported

List of NAICS Codes and Descriptions:

NAICS Codes: No NAICS Codes Found

Facility Has Received Notices of Violations:

Violations: No Violations Found

**Evaluation Action Summary:** 

Evaluations: No Evaluations Found

FINDS:

Registry ID: 110002485392

Click Here for FRS Facility Detail Report:

Environmental Interest/Information System:

RCRAInfo is a national information system that supports the Resource Conservation and Recovery Act (RCRA) program through the tracking of events and activities related to facilities that generate, transport, and treat, store, or dispose of hazardous waste. RCRAInfo allows RCRA program staff to track the notification, permit, compliance, and corrective action activities required under RCRA.

Click this hyperlink while viewing on your computer to access additional FINDS: detail in the EDR Site Report.

ECHO:

Envid: 1000731948 Registry ID: 110002485392

DFR URL: http://echo.epa.gov/detailed-facility-report?fid=110002485392

Name: **BRIGHTON CLEANERS** Address: 146 SOUND BEACH AVE OLD GREENWICH, CT 06870 City,State,Zip:

Direction Distance

Elevation Site Database(s) EPA ID Number

## **BRIGHTON CLEANERS (Continued)**

1000731948

**EDR ID Number** 

NY MANIFEST:

Name: BRIGHTON CLEANERS
Address: 146 SOUND BEACH AVE
City, State, Zip: OLD GREENWICH, CT 06870

Country: USA

EPA ID: CTD982749251 Facility Status: Not reported

Location Address 1: 146 SOUND BEACH AVENUE

Code: BP

Location Address 2: Not reported
Total Tanks: Not reported
Location City: OLD GREENWICH

Location State: CT
Location Zip: 06870
Location Zip 4: Not reported

NY MANIFEST:

EPAID: CTD982749251

Mailing Name: BRIGHTON CLEANERS
Mailing Contact: BRIGHTON CLEANERS
Mailing Address 1: 146 SOUND BEACH AVENUE

Mailing Address 2: Not reported
Mailing City: OLD GREENWICH

Mailing State: CT
Mailing Zip: 06870
Mailing Zip 4: Not reported
Mailing Country: USA

Mailing Phone: 2036981135

RI MANIFEST:

Name: BRIGHTON CLEANERS
Address: 146 SOUND BEACH AVE
City,State,Zip: OLD GREENWICH, CT 06870

EPA Id: CTD982749251
GEN Cert Date: 8/1/2011
Manifest Decument Number: 00/31369551 5

Manifest Document Number: 004312695FLE
Waste Description: TOXIC LIQUIDS ORGANIC NOS

TSDF Id: RID084802842
TSDF Name: SAFETY KLEEN

 Qty:
 200

 WT/Vol Units:
 P

 TSDF Date:
 8/5/2011

 Transporter 2 Id:
 NJD071629976

Item Number: 1

Transporter 2 Name: 8/5/2011
Transporter Name 2: SAFETY KLEEN
Transporter EPAID: TXR000050930
Transporter Receipt Date: 8/1/2011

Transporter Receipt Date: 8/1/2011 Number Of Containers: 2 Container Type: DF Waste Code1: D007 Waste Code2: D029 Waste Code3: D039 Waste Code4: Not reported Waste Code5: Not reported Waste Code6: Not reported

Distance

Elevation Site Database(s) EPA ID Number

## **BRIGHTON CLEANERS (Continued)**

1000731948

**EDR ID Number** 

Fee Exempt Code: Not reported Comment: Not reported

Transporter Name 2: SJ TRANSPORTATION CO INC

Company Permit Number: Not reported Year: Not reported Not reported Quarter: Transporter Contact Name: Not reported Transporter Contact Email: Not reported Filing Date: Not reported Total Fee: Not reported Billing Name: Not reported Paid Date: Not reported Not reported Paid Time: Facility Receipt Date: Not reported Not reported Manifest Created Date: Not reported Manifest Updated Date: Not reported

RI MANIFEST:

Transporter Receipt Date: 9/4/2012 Number Of Containers: 2 Container Type: DF D007 Waste Code1: Waste Code2: D029 D039 Waste Code3: Waste Code4: Not reported Waste Code5: Not reported Not reported Waste Code6: Comment: Not reported Fee Exempt Code: Not reported TSDF Name: SAFETY KLEEN TSDF Id: RID084802842

Transporter Name 2: SJ TRANSPORTATION CO INC

Company Permit Number:

Year:

PA ID:

Manifest Docket Number:

Quarter:

Not reported

CTD982749251

003575824SKS

Not reported

Waste Description: TOXIC LIQUIDS ORGANIC NOS

Transporter Contact Name:

Quantity:

Transporter Contact Email:

WT/Vol Units:

Not reported

Not reported

P

WI/VOI OIIIIS.

Filing Date: Not reported Total Fee: Not reported Item Number: 1

SAFETY KLEEN Transporter Name: Billing Name: Not reported Transporter EPA ID: TXR000050930 Date Paid: Not reported Time Paid: Not reported **GEN Cert Date:** 9/4/2012 Facility Receipt Date: Not reported Not reported Fee: Transporter 2 Receipt Date: 9/10/2012 Manifest Created Date: Not reported TSDF Receipt Date: 9/10/2012 NJD071629976 Transporter 2 ID:

Direction Distance Elevation

Site Database(s) EPA ID Number

## **BRIGHTON CLEANERS (Continued)**

TSDF Id:

1000731948

**EDR ID Number** 

Manifest Updated Date: Not reported

9/4/2012 Transporter Receipt Date: Number Of Containers: DF Container Type: Waste Code1: D007 Waste Code2: D029 Waste Code3: D039 Waste Code4: Not reported Waste Code5: Not reported Waste Code6: Not reported Comment: Not reported Not reported Fee Exempt Code: TSDF Name: SAFETY KLEEN

Transporter Name 2: SJ TRANSPORTATION CO INC

RID084802842

Company Permit Number:

Year:

PA ID:

Manifest Docket Number:

Quarter:

Not reported

CTD982749251

003575824SKS

Not reported

Waste Description: TOXIC LIQUIDS ORGANIC NOS

Transporter Contact Name:

Quantity:

G0

Transporter Contact Email:

WT/Vol Units:

Not reported

Not reported

Filing Date: Not reported Total Fee: Not reported

Item Number: 2

SAFETY KLEEN Transporter Name: Billing Name: Not reported Transporter EPA ID: TXR000050930 Date Paid: Not reported Time Paid: Not reported 9/4/2012 GEN Cert Date: Facility Receipt Date: Not reported Not reported Fee: Transporter 2 Receipt Date: 9/10/2012 Manifest Created Date: Not reported TSDF Receipt Date: 9/10/2012 Transporter 2 ID: NJD071629976 Manifest Updated Date: Not reported

8/1/2011 Transporter Receipt Date: **Number Of Containers:** 2 DF Container Type: Waste Code1: D007 D029 Waste Code2: Waste Code3: D039 Waste Code4: Not reported Not reported Waste Code5: Waste Code6: Not reported Not reported Comment: Fee Exempt Code: Not reported TSDF Name: SAFETY KLEEN TSDF Id: RID084802842

Transporter Name 2: SJ TRANSPORTATION CO INC

MAP FINDINGS Map ID

Direction Distance

**EDR ID Number** Elevation Site Database(s) **EPA ID Number** 

## **BRIGHTON CLEANERS (Continued)**

1000731948

Company Permit Number: Not reported Year: Not reported CTD982749251 EPA ID: Manifest Docket Number: 004312695FLE Quarter: Not reported

TOXIC LIQUIDS ORGANIC NOS Waste Description:

Transporter Contact Name: Not reported Quantity: 200

Transporter Contact Email: Not reported

WT/Vol Units:

Filing Date: Not reported Total Fee: Not reported Item Number:

Transporter Name: SAFETY KLEEN Billing Name: Not reported Transporter EPA ID: TXR000050930 Date Paid: Not reported Time Paid: Not reported **GEN Cert Date:** 8/1/2011 Facility Receipt Date: Not reported Fee: Not reported Transporter 2 Receipt Date: 8/5/2011

Manifest Created Date: Not reported TSDF Receipt Date: 8/5/2011 NJD071629976 Transporter 2 ID: Manifest Updated Date: Not reported

Transporter Receipt Date: 8/1/2011 Number Of Containers: DF Container Type: Waste Code1: D007 Waste Code2: D029 Waste Code3: D039 Waste Code4: Not reported Not reported Waste Code5: Not reported Waste Code6: Not reported Comment: Fee Exempt Code: Not reported SAFETY KLEEN TSDF Name: TSDF Id: RID084802842

SJ TRANSPORTATION CO INC Transporter Name 2:

Company Permit Number: Not reported Year: Not reported EPA ID: CTD982749251 Manifest Docket Number: 004312695FLE Quarter: Not reported

Waste Description: TOXIC LIQUIDS ORGANIC NOS

Transporter Contact Name: Not reported Quantity: 200 Transporter Contact Email: Not reported

WT/Vol Units: Filing Date: Not reported Total Fee: Not reported Item Number:

SAFETY KLEEN Transporter Name: Not reported Billing Name: Transporter EPA ID: TXR000050930

Distance Elevation Site

Site Database(s) EPA ID Number

## **BRIGHTON CLEANERS (Continued)**

1000731948

**EDR ID Number** 

Date Paid: Not reported Time Paid: Not reported **GEN Cert Date:** 8/1/2011 Facility Receipt Date: Not reported Fee: Not reported 8/5/2011 Transporter 2 Receipt Date: Manifest Created Date: Not reported TSDF Receipt Date: 8/5/2011 Transporter 2 ID: NJD071629976 Manifest Updated Date: Not reported

Transporter Receipt Date: 3/15/2011 Number Of Containers: DF Container Type: D007 Waste Code1: Waste Code2: D029 Waste Code3: D039 Waste Code4: Not reported Waste Code5: Not reported Waste Code6: Not reported Comment: Not reported Fee Exempt Code: Not reported TSDF Name: SAFETY KLEEN TSDF Id: RID084802842

Transporter Name 2: SJ TRANSPORTATION CO INC

Company Permit Number:
Year:
Not reported
PPA ID:
CTD982749251
Manifest Docket Number:
Quarter:
Not reported
Not reported
Not reported

Waste Description: TOXIC LIQUIDS ORGANIC NOS

Transporter Contact Name: Not reported Quantity: 200

Transporter Contact Email: Not reported

WT/Vol Units: F

Filing Date: Not reported Total Fee: Not reported

Item Number: 1

SAFETY KLEEN Transporter Name: Billing Name: Not reported TXR000050930 Transporter EPA ID: Date Paid: Not reported Time Paid: Not reported 3/15/2011 **GEN Cert Date:** Not reported Facility Receipt Date: Not reported Transporter 2 Receipt Date: 3/12/2011 Manifest Created Date: Not reported TSDF Receipt Date: 3/15/2011 Transporter 2 ID: NJD071629976 Manifest Updated Date: Not reported

Transporter Receipt Date: 3/15/2011
Number Of Containers: 2

Container Type: DF
Waste Code1: D007
Waste Code2: D029

MAP FINDINGS Map ID Direction

Distance

**EDR ID Number** Elevation Site Database(s) **EPA ID Number** 

SAFETY KLEEN

## **BRIGHTON CLEANERS (Continued)**

1000731948

Waste Code3: D039 Waste Code4: Not reported Waste Code5: Not reported Waste Code6: Not reported Comment: Not reported Fee Exempt Code: Not reported TSDF Name: SAFETY KLEEN RID084802842 TSDF Id:

Transporter Name 2: SJ TRANSPORTATION CO INC

Company Permit Number: Not reported Year: Not reported EPA ID: CTD982749251 003391120FLE Manifest Docket Number: Quarter: Not reported

TOXIC LIQUIDS ORGANIC NOS Waste Description:

Transporter Contact Name: Not reported

Quantity: 200

Transporter Contact Email: Not reported

WT/Vol Units:

Not reported Filing Date: Total Fee: Not reported Item Number:

Transporter Name: Billing Name: Not reported TXR000050930 Transporter EPA ID: Date Paid: Not reported Time Paid: Not reported **GEN Cert Date:** 3/15/2011 Facility Receipt Date: Not reported Not reported Fee: Transporter 2 Receipt Date: 3/12/2011 Manifest Created Date: Not reported TSDF Receipt Date: 3/15/2011 Transporter 2 ID: NJD071629976 Manifest Updated Date: Not reported

Transporter Receipt Date: 3/15/2011 Number Of Containers: Container Type: DF Waste Code1: D007 Waste Code2: D029 Waste Code3: D039 Waste Code4: Not reported Not reported Waste Code5: Not reported Waste Code6: Comment: Not reported Fee Exempt Code: Not reported TSDF Name: SAFETY KLEEN TSDF Id: RID084802842

Transporter Name 2: SJ TRANSPORTATION CO INC

Company Permit Number: Not reported Year: Not reported EPA ID: CTD982749251 003391120FLE Manifest Docket Number: Quarter: Not reported

Waste Description: TOXIC LIQUIDS ORGANIC NOS

Transporter Contact Name: Not reported

MAP FINDINGS Map ID Direction

Distance Elevation

**EDR ID Number** Site Database(s) **EPA ID Number** 

## **BRIGHTON CLEANERS (Continued)**

1000731948

Quantity: 120

Transporter Contact Email: Not reported

WT/Vol Units:

Filing Date: Not reported Total Fee: Not reported

Item Number: Transporter Name:

SAFETY KLEEN Billing Name: Not reported Transporter EPA ID: TXR000050930 Date Paid: Not reported Time Paid: Not reported GEN Cert Date: 3/15/2011 Facility Receipt Date: Not reported Not reported 3/12/2011 Transporter 2 Receipt Date: Manifest Created Date: Not reported TSDF Receipt Date: 3/15/2011 NJD071629976 Transporter 2 ID: Manifest Updated Date: Not reported

Transporter Receipt Date: 3/15/2011 Number Of Containers: 2 Container Type: DF Waste Code1: D007 D029 Waste Code2: Waste Code3: D039

Waste Code4: Not reported Waste Code5: Not reported Waste Code6: Not reported Not reported Comment: Fee Exempt Code: Not reported TSDF Name: SAFETY KLEEN TSDF Id: RID084802842

Transporter Name 2: SJ TRANSPORTATION CO INC

Company Permit Number: Not reported Not reported Year: EPA ID: CTD982749251 Manifest Docket Number: 003391120FLE Quarter: Not reported

TOXIC LIQUIDS ORGANIC NOS Waste Description:

Transporter Contact Name: Not reported

Quantity: 120

Transporter Contact Email: Not reported

WT/Vol Units:

Filing Date: Not reported Total Fee: Not reported

Item Number:

SAFETY KLEEN Transporter Name: Billing Name: Not reported Transporter EPA ID: TXR000050930 Date Paid: Not reported Time Paid: Not reported GEN Cert Date: 3/15/2011 Facility Receipt Date: Not reported Fee: Not reported Transporter 2 Receipt Date: 3/12/2011 Manifest Created Date: Not reported

Distance Elevation Site

vation Site Database(s) EPA ID Number

# **BRIGHTON CLEANERS (Continued)**

1000731948

**EDR ID Number** 

TSDF Receipt Date: 3/15/2011
Transporter 2 ID: NJD071629976
Manifest Updated Date: Not reported

Transporter Receipt Date: 9/24/2010

Number Of Containers: Container Type: DF Waste Code1: D007 Waste Code2: D029 Waste Code3: D039 Waste Code4: Not reported Not reported Waste Code5: Waste Code6: Not reported Comment: Not reported Not reported Fee Exempt Code: SAFETY KLEEN TSDF Name: TSDF Id: RID084802842

Transporter Name 2: SJ TRANSPORTATION CO INC

Company Permit Number:

Year:

PA ID:

Manifest Docket Number:

Quarter:

Not reported

CTD982749251

003860257FLE

Not reported

Waste Description: TOXIC LIQUIDS ORGANIC NOS

Transporter Contact Name:

Quantity:

Transporter Contact Email:

WT/Vol Units:

Not reported

Not reported

P

Filing Date: Not reported Total Fee: Not reported

Item Number: 1

Transporter Name: SAFETY KLEEN Billing Name: Not reported Transporter EPA ID: TXR000050930 Date Paid: Not reported Time Paid: Not reported **GEN Cert Date:** 9/24/2010 Facility Receipt Date: Not reported Fee: Not reported Transporter 2 Receipt Date: 10/7/2010 Manifest Created Date: Not reported TSDF Receipt Date: 10/7/2010 NJD071629976 Transporter 2 ID: Manifest Updated Date: Not reported

Transporter Receipt Date: 9/24/2010

Number Of Containers: 2

Container Type: DF

Waste Code1: D007

Waste Code2: D029

Waste Code3: D039

Waste Code4: Not report

Waste Code4:
Waste Code5:
Waste Code6:
Waste Code6:
Comment:
Fee Exempt Code:
TSDF Name:
Not reported
Not reported
Not reported
SAFETY KLEEN

MAP FINDINGS Map ID

Direction Distance

**EDR ID Number** Elevation Site Database(s) **EPA ID Number** 

## **BRIGHTON CLEANERS (Continued)**

1000731948

TSDF Id: RID084802842

SJ TRANSPORTATION CO INC Transporter Name 2:

Company Permit Number: Not reported Year: Not reported EPA ID: CTD982749251 Manifest Docket Number: 003860257FLE Quarter: Not reported

TOXIC LIQUIDS ORGANIC NOS Waste Description:

Not reported Transporter Contact Name: Quantity: 300 Not reported Transporter Contact Email:

WT/Vol Units:

Filing Date: Not reported Total Fee: Not reported

Item Number:

Transporter Name: SAFETY KLEEN Billing Name: Not reported TXR000050930 Transporter EPA ID: Date Paid: Not reported Time Paid: Not reported **GEN Cert Date:** 9/24/2010 Facility Receipt Date: Not reported Not reported Transporter 2 Receipt Date: 10/7/2010 Manifest Created Date: Not reported TSDF Receipt Date: 10/7/2010 Transporter 2 ID: NJD071629976 Manifest Updated Date: Not reported

> Click this hyperlink while viewing on your computer to access additional RI\_MANIFEST: detail in the EDR Site Report.

68 KOHNES RES. East **24 INNIS LANE** 

**OLD GREENWICH, CT 06870** 1/8-1/4

0.230 mi. 1216 ft.

Relative: LUST: Higher Name: KOHNES RES. Name 2: Not reported Actual: Address: 24 INNIS LANE Address 2: Not reported

> OLD GREENWICH, CT 06870 City, State, Zip:

LUST Case Id: 35917 Not reported Release Date: Site Case ID: 9902143 Substance: Not reported Release Source: Not reported Release Cause: Not reported Not reported Release Identified: Not reported Case Number: Release Quantity: Not reported

Facility City Number:

Detail As of 06/2020:

KOHNES RES. Name:

**CT LUST** 

**CT CPCS** 

S105458795

N/A

Distance

Elevation Site Database(s) EPA ID Number

### **KOHNES RES. (Continued)**

S105458795

**EDR ID Number** 

Name 2: Not reported Address: 24 INNIS LANE

City, State, Zip: OLD GREENWICH, CT 06870

Address 2: Not reported
LUST Id: 7866
UST Facility Id: Not reported
LUST Case Id: 35917
Lust Status: Lust Completed

Processing Status: Not reported EPA Reportable: False Motor Fuel: False Diesel: False Gasoline: False Other: False Other Release: Not reported No Release: False False Leak: Tank: False Piping: False Overfill: False Removal: False Incident Date: 04/06/1999 Not reported Entry Date: Site Case Id: 9902143 UST Site Id: Not reported Cost Recovery Spill Case #: Not reported Old SITS Number: Not reported Case Log Id: Not reported

Monthly Report Id:

UST Owner Id:

LUST Owner Id:

Not reported

Not reported

UST Event Id:

8047

Contact Info: Not reported Contact EMail: Not reported UNKNOWN Site Contact City, St, Zip: Not reported 2nd Contact: 2nd Contact EMail: Not reported 2nd Contact Address: Not reported UNKNOWN 2nd Contact City, St, Zip: 2nd Contact Address 2: Not reported 2nd Contact City 2: Not reported 2nd Contact Phone Number: Not reported 2nd Contact Fax Number: Not reported Not reported 2nd Contact Type:

Facility City Num: 57

Site Contact: Not reported Site Contact Address: Not reported Site Contact Add 2: Not reported Site Contact City 2: Not reported Site Contact Phone: Not reported Site Contact Fax: Not reported Site Contact Type: Not reported Not reported Department Contact 1: Department Contact 2: Not reported Referral Source: Not reported Offsite Source: False Date Referred: Not reported

Distance Elevation Site

ite Database(s)

KOHNES RES. (Continued)

Site Inspect:

Geo Probe:

Survey:

Soil Excavate:

Sample MWS:

Potable Well Sample:

S105458795

**EDR ID Number** 

**EPA ID Number** 

Emergency: False Private Heating Fuel: True Commercial Heating Fuel: False Commercial HF < 2100 Gal.: False Commercial HF > 2100 Gal.: False Commercial HF - Size Unk: False No LUST Site: False Cost Recvry Prgm Candidate: False OCSRD Complete: True Follow Up Flag: False Alternate Water Supply: False Relocation: False Responsible Party: False Responsible EMail: Not reported Resp Party Name: Not reported Resp Party Address: Not reported Resp Party City, St, Zip: Not reported Resp Party Town Number: UNKNOWN Resp Party Phone: Not reported Resp Party Fax: Not reported Resp Party Name 2: Not reported Resp Party Address 2: Not reported Resp Party Phone 2: Not reported Investigator Id: 35 Follow Update: Not reported Area Lextent: Not reported Annual Precipitation: Not reported Affected Population: Not reported Population Setting: Not reported **Ground Water Direction:** Not reported **Ground Water Gradient:** Not reported Hydro Basin: Not reported Drastic: Not reported Geo Setting: Not reported Ground Water Classification: Not reported Not reported Receptor: Ground Water Flow Direction: Not reported Ground Water Depth: Not reported Areas Of Concern: Not reported Free Product Inches: Not reported Fund Date: Not reported Fund Planned: No Fund Obligated: No Fund Outlayed: No Fund Judgment: No Fund Recovered: No Cellar Borings: False Install Micro Wells: False Ground Water Sample: False Soil Sample: False Soil Gas: False

False

False

False

False

False

False

Direction Distance

Elevation Site Database(s) EPA ID Number

KOHNES RES. (Continued) S105458795

Ground Water Gauging: False False Soil Venting: Active: False NOV Action: None NOV Issued: Not reported NOV Due: Not reported NOV Received: Not reported NOV Closed: Not reported NOV Disc Date: Not reported NOV Issued Date: Not reported NOV Compliance Sched: Not reported NOV Admin Order: Not reported NOV Referred To Ag: Not reported Stop All NOV Actions: False Release Invest Rpt: False DEP App Letter 1: False Correct Action Plan: False DEP App Letter 2: False Rem Sys Install: False Rem Sys Install Date: Not reported Closure Date: Not reported Rem Sys Monitoring Rpt: False **Qrtly Gwater Mon Rpts:** False Closure Req Rpt: False DEP Closure Letter: False Referred To: Not reported No Wells: Not reported Lph Wells: Not reported User Stamp: Not reported Date Stamp: Not reported Not reported Correspondence: **Environmental Impact:** Not reported

User Stamp:
Date Stamp:
Not reported
Correspondence:
Environmental Impact:
FollowUp:
GW Comments:
Location Desc:
Not reported

Running Comments: 550, Heating Oil, PRIVATE, 550 UST REMOVAL/CITYWATER

Work Performed: Not reported

CPCS:

Name: KOHNES RES. Address: 24 INNIS LANE

City,State,Zip: OLD GREENWICH, CT 06870

Site Type: LUST Lust Status code: 4

Lust Status: Lust Completed (DEP's significant hazard definition)

PTP Form: Not reported Program: Not reported

Comments: 550, Heating Oil, Private, 550 Ust Removal/citywater Site Type Definition: Leaking Underground Storage Tanks Completed

Direction Distance

Distance Elevation Site EDR ID Number

EDR ID Number

EPA ID Number

69 GREG LUTHER CT LUST S105458803
SE 4 RAYMOND ST CT CPCS N/A

1/8-1/4 OLD GREENWICH, CT 06870

0.239 mi. 1262 ft.

 Relative:
 LUST:

 Higher
 Name:
 GREG LUTHER

 Actual:
 Name 2:
 Not reported

 26 ft.
 Address:
 4 RAYMOND ST

 Address 2:
 Not reported

City,State,Zip: OLD GREENWICH, CT 06870

LUST Case Id: 36090 Release Date: Not reported Site Case ID: 9902741 Substance: Not reported Release Source: Not reported Not reported Release Cause: Release Identified: Not reported Not reported Case Number: Release Quantity: Not reported

Facility City Number: 57

Detail As of 06/2020:

Old SITS Number:

Name: GREG LUTHER
Name 2: Not reported
Address: 4 RAYMOND ST

City, State, Zip: OLD GREENWICH, CT 06870

Address 2: Not reported
LUST Id: 8039
UST Facility Id: Not reported
LUST Case Id: 36090
Lust Status: Lust Completed

Processing Status: Not reported EPA Reportable: False Motor Fuel: False False Diesel: Gasoline: False Other: False Other Release: Not reported No Release: False Leak: False

False Tank: False Piping: Overfill: False Removal: False 04/29/1999 Incident Date: Entry Date: Not reported Site Case Id: 9902741 UST Site Id: Not reported Cost Recovery Spill Case #: Not reported

Case Log Id: Not reported Monthly Report Id: 0

Not reported

UST Owner Id:

LUST Owner Id:

UST Event Id:

Contact Info:

Contact EMail:

Not reported

8220

Not reported

Not reported

Site Contact City,St,Zip: UNKNOWN

Distance Elevation

Site Database(s) EPA ID Number

### **GREG LUTHER (Continued)**

S105458803

**EDR ID Number** 

2nd Contact: Not reported 2nd Contact EMail: Not reported 2nd Contact Address: Not reported 2nd Contact City, St, Zip: UNKNOWN 2nd Contact Address 2: Not reported 2nd Contact City 2: Not reported 2nd Contact Phone Number: Not reported 2nd Contact Fax Number: Not reported 2nd Contact Type: Not reported Facility City Num: 57

Site Contact: Not reported Site Contact Address: Not reported Site Contact Add 2: Not reported Site Contact City 2: Not reported Site Contact Phone: Not reported Site Contact Fax: Not reported Site Contact Type: Not reported Department Contact 1: Not reported Department Contact 2: Not reported Referral Source: Not reported Offsite Source: False Date Referred:

Not reported False Emergency: Private Heating Fuel: True Commercial Heating Fuel: False Commercial HF < 2100 Gal.: False Commercial HF > 2100 Gal.: False Commercial HF - Size Unk: False No LUST Site: False Cost Recvry Prgm Candidate: False OCSRD Complete: True Follow Up Flag: False Alternate Water Supply: False Relocation: False Responsible Party: False Responsible EMail: Not reported Resp Party Name: Not reported Resp Party Address: Not reported Resp Party City, St, Zip: Not reported Resp Party Town Number: UNKNOWN Resp Party Phone: Not reported Resp Party Fax: Not reported Resp Party Name 2: Not reported

Resp Party Phone 2: Not reported Investigator Id: 35

Resp Party Address 2:

Follow Update: Not reported Area Lextent: Not reported Annual Precipitation: Not reported Affected Population: Not reported Population Setting: Not reported **Ground Water Direction:** Not reported Not reported **Ground Water Gradient:** Hydro Basin: Not reported Drastic: Not reported Not reported Geo Settina: Ground Water Classification: Not reported

Not reported

Distance Elevation Site

ite Database(s)

No

S105458803

**EDR ID Number** 

**EPA ID Number** 

### **GREG LUTHER (Continued)**

Fund Planned:

Date Stamp:

FollowUp:

Correspondence: Environmental Impact:

**GW Comments:** 

Location Desc:

Receptor: Not reported
Ground Water Flow Direction: Not reported
Ground Water Depth: Not reported
Areas Of Concern: Not reported
Free Product Inches: Not reported
Fund Date: Not reported

Fund Obligated: No Fund Outlayed: No Fund Judgment: No Fund Recovered: No Cellar Borings: False Install Micro Wells: False Ground Water Sample: False Soil Sample: False Soil Gas: False Site Inspect: False Soil Excavate: False Geo Probe: False Survey: False Potable Well Sample: False Sample MWS: False Ground Water Gauging: False Soil Venting: False Active: False NOV Action: None

NOV Issued: Not reported NOV Due: Not reported NOV Received: Not reported NOV Closed: Not reported Not reported NOV Disc Date: NOV Issued Date: Not reported NOV Compliance Sched: Not reported NOV Admin Order: Not reported Not reported NOV Referred To Ag: Stop All NOV Actions: False Release Invest Rpt: False DEP App Letter 1: False Correct Action Plan: False DEP App Letter 2: False Rem Sys Install: False Rem Sys Install Date: Not reported Closure Date: Not reported Rem Sys Monitoring Rpt: False **Qrtly Gwater Mon Rpts:** False False Closure Req Rpt: **DEP Closure Letter:** False Referred To: Not reported No Wells: Not reported Lph Wells: Not reported Not reported User Stamp:

> Not reported Not reported

> Not reported

Not reported

Not reported

Not reported

MAP FINDINGS Map ID

Direction Distance

**EDR ID Number** Elevation Site Database(s) **EPA ID Number** 

**GREG LUTHER (Continued)** S105458803

NOV Comments: Not reported Not reported Release Desc:

550, Heating Oil, PRIVATE, removed 550 lust, soil to be removed, **Running Comments:** 

report to follow

Work Performed: Not reported

CPCS:

Name: **GREG LUTHER** Address: 4 RAYMOND ST

City,State,Zip: OLD GREENWICH, CT 06870

Site Type: LUST Lust Status code: 4

Lust Completed (DEP's significant hazard definition) Lust Status:

PTP Form: Not reported Program: Not reported

550, Heating Oil, Private, Removed 550 Lust, Soil To Be Removed, Comments:

Report To Follow

Site Type Definition: Leaking Underground Storage Tanks Completed

H70 **GILBERT ESTATE ATTNY. FOX CT LUST** S104237612 **CT SPILLS** N/A

SE 27 BENJAMIN PL. 1/8-1/4 GREENWICH, CT 06830

0.239 mi.

1263 ft. Site 2 of 3 in cluster H

LUST: Relative: Higher GILBERT ESTATE ATTNY. FOX Name:

Name 2: Not reported Actual: Address: 27 BENJAMIN PL. 27 ft. Address 2: Not reported

> City, State, Zip: GREENWICH, CT 06830

LUST Case Id: 32071 Release Date: Not reported Site Case ID: 9900953 Substance: Not reported Release Source: Not reported Release Cause: Not reported Release Identified: Not reported Not reported Case Number: Release Quantity: Not reported

Facility City Number: 57

Detail As of 06/2020:

GILBERT ESTATE ATTNY. FOX Name:

Name 2: Not reported 27 BENJAMIN PL. Address: City,State,Zip: GREENWICH, CT 06830

Address 2: Not reported LUST Id: 7371 UST Facility Id: Not reported LUST Case Id: 32071

Lust Status: Lust Completed **Processing Status:** Not reported EPA Reportable: False Motor Fuel: False False Diesel: Gasoline: False

**CT CPCS** 

MAP FINDINGS Map ID Direction

Distance Elevation Site

Database(s)

**EDR ID Number EPA ID Number** 

## **GILBERT ESTATE ATTNY. FOX (Continued)**

S104237612

Other: False Other Release: Not reported False No Release: Leak: False Tank: False Piping: False Overfill: False Removal: False Incident Date: 02/09/1999 Entry Date: Not reported 9900953 Site Case Id: UST Site Id: Not reported Cost Recovery Spill Case #: Not reported Old SITS Number: Not reported Case Log Id: Not reported

Monthly Report Id:

Not reported UST Owner Id: LUST Owner Id: Not reported UST Event Id: 7487

Not reported Contact Info: Contact EMail: Not reported UNKNOWN Site Contact City, St, Zip: 2nd Contact: Not reported 2nd Contact EMail: Not reported Not reported 2nd Contact Address: 2nd Contact City, St, Zip: UNKNOWN 2nd Contact Address 2: Not reported 2nd Contact City 2: Not reported 2nd Contact Phone Number: Not reported 2nd Contact Fax Number: Not reported 2nd Contact Type: Not reported

Facility City Num: 57

Site Contact: Not reported Site Contact Address: Not reported Not reported Site Contact Add 2: Site Contact City 2: Not reported Site Contact Phone: Not reported Site Contact Fax: Not reported Site Contact Type: Not reported Department Contact 1: Not reported Department Contact 2: Not reported Referral Source: Not reported Offsite Source: False Date Referred: Not reported Emergency: False Private Heating Fuel: True Commercial Heating Fuel: False Commercial HF < 2100 Gal.: False Commercial HF > 2100 Gal.: False Commercial HF - Size Unk: False No LUST Site: False Cost Recvry Prgm Candidate: False OCSRD Complete: True Follow Up Flag: False Alternate Water Supply: False False Relocation:

False

Responsible Party:

MAP FINDINGS Map ID Direction

Distance Elevation Site

Database(s)

No

No

**EDR ID Number EPA ID Number** 

## **GILBERT ESTATE ATTNY. FOX (Continued)**

S104237612

Responsible EMail: Not reported Not reported Resp Party Name: Resp Party Address: Not reported Resp Party City, St, Zip: Not reported Resp Party Town Number: UNKNOWN Resp Party Phone: Not reported Resp Party Fax: Not reported Resp Party Name 2: Not reported Resp Party Address 2: Not reported Resp Party Phone 2: Not reported Investigator Id: 35

Follow Update: Not reported Area Lextent: Not reported Annual Precipitation: Not reported Affected Population: Not reported Population Setting: Not reported Ground Water Direction: Not reported **Ground Water Gradient:** Not reported Hydro Basin: Not reported Drastic: Not reported Geo Setting: Not reported **Ground Water Classification:** Not reported Not reported Receptor: **Ground Water Flow Direction:** Not reported Ground Water Depth: Not reported Areas Of Concern: Not reported Free Product Inches: Not reported Fund Date: Not reported

Fund Planned:

Fund Obligated: Fund Outlayed: No Fund Judgment: No Fund Recovered: No Cellar Borings: False Install Micro Wells: False Ground Water Sample: False Soil Sample: False Soil Gas: False Site Inspect: False Soil Excavate: False Geo Probe: False Survey: False Potable Well Sample: False Sample MWS: False Ground Water Gauging: False Soil Venting: False Active: False NOV Action: None NOV Issued: Not reported NOV Due: Not reported NOV Received: Not reported NOV Closed: Not reported Not reported NOV Disc Date: NOV Issued Date: Not reported NOV Compliance Sched: Not reported NOV Admin Order: Not reported NOV Referred To Ag: Not reported

MAP FINDINGS Map ID

Direction Distance

**EDR ID Number** Elevation Site Database(s) **EPA ID Number** 

## **GILBERT ESTATE ATTNY. FOX (Continued)**

S104237612

Stop All NOV Actions: False False Release Invest Rpt: DEP App Letter 1: False Correct Action Plan: False DEP App Letter 2: False Rem Sys Install: False Rem Sys Install Date: Not reported Closure Date: Not reported Rem Sys Monitoring Rpt: False **Qrtly Gwater Mon Rpts:** False Closure Req Rpt: False **DEP Closure Letter:** False Referred To: Not reported No Wells: Not reported Lph Wells: Not reported User Stamp: Not reported Not reported Date Stamp: Correspondence: Not reported **Environmental Impact:** Not reported FollowUp: Not reported **GW Comments:** Not reported Location Desc: Not reported **NOV Comments:** Not reported Release Desc: Not reported

**Running Comments:** # 2 heating oil, Private, removed 550 UST, soil samples taken.

Work Performed: Not reported

SPILLS:

Not reported Name: Address: 27 BENJAMIN PL. City, State, Zip: GREENWICH, CT

Year of Database: 1999 Case Number: 9900953 Who Took Spill: 915

Assigned To: No Response Report Date: 02/09/1999 Report Time: 00:00 AM 02/09/1999 Date Release: 00:00 AM Time Responded:

Corrective Action Taken:Removed Tank, and Other (samples taken)

Cause Info: Inground Tank Failure

Media Info: Other (subsurface soil contamination)

Release Type: petroleum Reported By: joe damato 203 8469097 Phone: Representing: d & s tank Terminated: YES Recovd (Total): 0 0 Total (Water): Facility Status: Closed Continuous Spill: False Released Substance: #2 FUEL OIL 0.00 (Gallons) Qty:

**Emergency Measure:** removed 550 ust, soil samples taken.

Water Body: Other (na)

Discharger: gilbert estate attny. Fox

Direction Distance

Distance Elevation Site EDR ID Number

Database(s) EPA ID Number

## GILBERT ESTATE ATTNY. FOX (Continued)

S104237612

Telephone: 203 3240057

Responsible Party: true RP Address 1: Not reported

RP City,St,Zip: GREENWICH, CT 06830

Historic: False Waterbody: na

1999-03-09 16:47:28 Time Stamp: Sr Inspector: Capuano, Mike At Inspctor: \*\*NO RESPONSE User Stamp: Not reported Comments: Not reported Action: Removed Tank Other Action: Not reported Action: Other

Other Action: samples taken
Cause ID: Inground Tank Failure

Other Cause: Not reported Media ID: Other

Other Media: subsurface soil contamination

Class ID: Private
Other Class: Not reported
Release Type: Other Release: Not reported
Waterbody: Other
Other Wtrbody: na

CPCS:

Name: GILBERT ESTATE ATTNY. FOX

Address: 27 BENJAMIN PL.
City,State,Zip: GREENWICH, CT 06830

Site Type: LUST Lust Status code: 4

Lust Status: Lust Completed (DEP's significant hazard definition)

PTP Form: Not reported Program: Not reported

Comments: # 2 Heating Oil, Private, Removed 550 Ust, Soil Samples Taken.

Site Type Definition: Leaking Underground Storage Tanks Completed

 H71
 MR. DERMOT WALSH
 CT LUST
 \$105458792

 ESE
 22 BENJAMIN ST.
 CT CPCS
 N/A

1/8-1/4 OLD GREENWICH, CT 06870

0.248 mi.

1308 ft. Site 3 of 3 in cluster H

Relative: LUST: Higher Name:

Higher Name: MR. DERMOT WALSH
Actual: Name 2: Not reported
25 ft. Address: 22 BENJAMIN ST.
Address 2: Not reported

City, State, Zip: OLD GREENWICH, CT 06870

LUST Case Id: 35856

Release Date: Not reported
Site Case ID: 9901896

Substance: Not reported
Release Source: Not reported
Release Cause: Not reported
Release Identified: Not reported

Distance Elevation Site

ion Site Database(s) EPA ID Number

### MR. DERMOT WALSH (Continued)

S105458792

**EDR ID Number** 

Case Number: Not reported Release Quantity: Not reported

Facility City Number: 57

Detail As of 06/2020:

Name: MR. DERMOT WALSH

Name 2: Not reported Address: 22 BENJAMIN ST.

City, State, Zip: OLD GREENWICH, CT 06870

Address 2: Not reported
LUST Id: 7805
UST Facility Id: Not reported
LUST Case Id: 35856
Lust Status: Lust Completed
Processing Status: Not reported

EPA Reportable: False Motor Fuel: False Diesel: False Gasoline: False Other: False Other Release: Not reported No Release: False Leak: False Tank: False Piping: False Overfill: False Removal: False Incident Date: 03/26/1999

Entry Date:
Site Case Id:
UST Site Id:
Cost Recovery Spill Case #:
Old SITS Number:
Case Log Id:
Not reported
Not reported
Not reported
Not reported
Not reported
Not reported

Monthly Report Id:

UST Owner Id: Not reported LUST Owner Id: Not reported

UST Event Id: 7986

Contact Info: Not reported Not reported Contact EMail: UNKNOWN Site Contact City, St, Zip: 2nd Contact: Not reported 2nd Contact EMail: Not reported 2nd Contact Address: Not reported UNKNOWN 2nd Contact City, St, Zip: 2nd Contact Address 2: Not reported 2nd Contact City 2: Not reported 2nd Contact Phone Number: Not reported 2nd Contact Fax Number: Not reported 2nd Contact Type: Not reported

Facility City Num: 57

Site Contact:

Site Contact Address:

Site Contact Add 2:

Site Contact Add 2:

Site Contact City 2:

Site Contact Phone:

Site Contact Fax:

Not reported

Distance Elevation Site

Site Database(s) EPA ID Number

### MR. DERMOT WALSH (Continued)

S105458792

**EDR ID Number** 

Department Contact 1: Not reported Department Contact 2: Not reported Referral Source: Not reported Offsite Source: False Date Referred: Not reported Emergency: False Private Heating Fuel: True Commercial Heating Fuel: False Commercial HF < 2100 Gal.: False Commercial HF > 2100 Gal.: False Commercial HF - Size Unk: False No LUST Site: False Cost Recvry Prgm Candidate: False OCSRD Complete: True Follow Up Flag: False Alternate Water Supply: False False Relocation: Responsible Party: False Responsible EMail: Not reported Resp Party Name: Not reported Resp Party Address: Not reported Resp Party City, St, Zip: Not reported Resp Party Town Number: UNKNOWN Resp Party Phone: Not reported Resp Party Fax: Not reported Resp Party Name 2: Not reported Resp Party Address 2: Not reported Resp Party Phone 2: Not reported Investigator Id: 35

Follow Update: Not reported Not reported Area Lextent: Annual Precipitation: Not reported Affected Population: Not reported Population Setting: Not reported **Ground Water Direction:** Not reported Ground Water Gradient: Not reported Hydro Basin: Not reported Drastic: Not reported Geo Setting: Not reported Ground Water Classification: Not reported Not reported Receptor: Ground Water Flow Direction: Not reported Ground Water Depth: Not reported Areas Of Concern: Not reported Free Product Inches: Not reported Fund Date: Not reported

Fund Planned: No Fund Obligated: No Fund Outlayed: No Fund Judgment: No Fund Recovered: No Cellar Borings: False Install Micro Wells: False Ground Water Sample: False Soil Sample: False Soil Gas: False Site Inspect: False

Direction Distance Flevation

Elevation Site Database(s) EPA ID Number

## MR. DERMOT WALSH (Continued)

S105458792

**EDR ID Number** 

Soil Excavate: False Geo Probe: False False Survey: Potable Well Sample: False Sample MWS: False Ground Water Gauging: False Soil Venting: False Active: False NOV Action: None NOV Issued: Not reported NOV Due: Not reported NOV Received: Not reported NOV Closed: Not reported NOV Disc Date: Not reported NOV Issued Date: Not reported NOV Compliance Sched: Not reported NOV Admin Order: Not reported NOV Referred To Aq: Not reported Stop All NOV Actions: False Release Invest Rpt: False DEP App Letter 1: False Correct Action Plan: False DEP App Letter 2: False Rem Sys Install: False Rem Sys Install Date: Not reported Closure Date: Not reported Rem Sys Monitoring Rpt: False **Qrtly Gwater Mon Rpts:** False Closure Req Rpt: False **DEP Closure Letter:** False Referred To: Not reported No Wells: Not reported Lph Wells: Not reported User Stamp: Not reported Not reported Date Stamp: Not reported Correspondence: Environmental Impact: Not reported FollowUp: Not reported

Running Comments: 550, Heating Oil, PRIVATE, 550 steel age unknown- soil being

Not reported

Not reported

Not reported

Not reported

evaluated/removed/volume unknown for now

Work Performed: Not reported

CPCS:

**GW Comments:** 

**NOV Comments:** 

Location Desc:

Release Desc:

Name: MR. DERMOT WALSH Address: 22 BENJAMIN ST.

City, State, Zip: OLD GREENWICH, CT 06870

Site Type: LUS' Lust Status code: 4

Lust Status: Lust Completed (DEP's significant hazard definition)

PTP Form: Not reported Program: Not reported

Comments: 550, Heating Oil, Private, 550 Steel Age Unknown- Soil Being

Direction Distance

Distance Elevation Site EDR ID Number

Database(s) EPA ID Number

#### MR. DERMOT WALSH (Continued)

S105458792

**CT CPCS** 

Evaluated/removed/volume Unknown For Now

Site Type Definition: Leaking Underground Storage Tanks Completed

\_\_\_\_\_

72 R. TEARE CT LUST \$103154450 SSW 5 EAGGLESTON LANE CT SPILLS N/A

1/4-1/2 GREENWICH, CT 06830

0.265 mi. 1400 ft.

 Relative:
 LUST:

 Higher
 Name:
 R. TEARE

 Actual:
 Name 2:
 Not reported

13 ft. Address: 5 EAGGLESTON LANE

Address 2: Not reported

City, State, Zip: GREENWICH, CT 06830

LUST Case Id: 32322 Release Date: Not reported Site Case ID: 9603390 Substance: Not reported Release Source: Not reported Release Cause: Not reported Release Identified: Not reported Case Number: Not reported Release Quantity: Not reported

Facility City Number: 57

Detail As of 06/2020:

Name: R. TEARE Name 2: Not reported

Address: 5 EAGGLESTON LANE
City, State, Zip: GREENWICH, CT 06830

Address 2: Not reported
LUST Id: 4150
UST Facility Id: Not reported
LUST Case Id: 32322
Lust Status: Lust Completed

**Processing Status:** Not reported EPA Reportable: False Motor Fuel: False Diesel: False Gasoline: False Other: False Other Release: Not reported No Release: False Leak: False Tank: False Piping: False Overfill: False Removal: False Incident Date: 07/08/1996 Entry Date: Not reported 9603390 Site Case Id: UST Site Id: Not reported Cost Recovery Spill Case #: Not reported Old SITS Number: Not reported Case Log Id: Not reported

Monthly Report Id: 0

UST Owner Id: Not reported

Distance Elevation Site

ite Database(s)

Not reported

Not reported

R. TEARE (Continued) S103154450

LUST Owner Id: Not reported UST Event Id: 4249 Contact Info: Not reported Contact EMail: Not reported Site Contact City, St, Zip: UNKNOWN Not reported 2nd Contact: 2nd Contact EMail: Not reported 2nd Contact Address: Not reported 2nd Contact City,St,Zip: UNKNOWN 2nd Contact Address 2: Not reported 2nd Contact City 2: Not reported 2nd Contact Phone Number: Not reported

Facility City Num: 57

2nd Contact Fax Number:

2nd Contact Type:

Site Contact: Not reported Site Contact Address: Not reported Site Contact Add 2: Not reported Site Contact City 2: Not reported Site Contact Phone: Not reported Site Contact Fax: Not reported Site Contact Type: Not reported Department Contact 1: Not reported Department Contact 2: Not reported Referral Source: Not reported Offsite Source: False

Date Referred: Not reported Emergency: False Private Heating Fuel: True Commercial Heating Fuel: False Commercial HF < 2100 Gal.: False Commercial HF > 2100 Gal.: False Commercial HF - Size Unk: False No LUST Site: False Cost Recvry Prgm Candidate: False OCSRD Complete: True Follow Up Flag: False Alternate Water Supply: False Relocation: False Responsible Party: False Responsible EMail: Not reported

Resp Party Name: Not reported Resp Party Address: Not reported Resp Party City, St, Zip: Not reported Resp Party Town Number: UNKNOWN Resp Party Phone: Not reported Resp Party Fax: Not reported Resp Party Name 2: Not reported Resp Party Address 2: Not reported Resp Party Phone 2: Not reported Investigator Id: 35

Follow Update:

Area Lextent:

Annual Precipitation:

Affected Population:

Population Setting:

Anot reported

Not reported

**EDR ID Number** 

**EPA ID Number** 

Fund Planned:

Distance Elevation Site

te Database(s) EPA ID Number

No

R. TEARE (Continued) S103154450

**Ground Water Gradient:** Not reported Not reported Hydro Basin: Not reported Drastic: Geo Setting: Not reported **Ground Water Classification:** Not reported Not reported Receptor: Not reported **Ground Water Flow Direction:** Ground Water Depth: Not reported Areas Of Concern: Not reported Free Product Inches: Not reported Fund Date: Not reported

Fund Obligated: No Fund Outlayed: No Fund Judgment: No Fund Recovered: No False Cellar Borings: Install Micro Wells: False Ground Water Sample: False Soil Sample: False Soil Gas: False Site Inspect: False Soil Excavate: False Geo Probe: False Survey: False Potable Well Sample: False Sample MWS: False **Ground Water Gauging:** False Soil Venting: False False Active: NOV Action: None NOV Issued: Not reported NOV Due: Not reported NOV Received: Not reported Not reported NOV Closed: NOV Disc Date: Not reported NOV Issued Date: Not reported NOV Compliance Sched: Not reported NOV Admin Order: Not reported NOV Referred To Ag: Not reported Stop All NOV Actions: False Release Invest Rpt: False DEP App Letter 1: False Correct Action Plan: False DEP App Letter 2: False Rem Sys Install: False Rem Sys Install Date: Not reported Closure Date: Not reported

**Qrtly Gwater Mon Rpts:** False Closure Reg Rpt: False **DEP Closure Letter:** False Referred To: Not reported No Wells: Not reported Lph Wells: Not reported User Stamp: Not reported Date Stamp: Not reported

False

Rem Sys Monitoring Rpt:

Direction Distance

Elevation Site Database(s) EPA ID Number

R. TEARE (Continued) S103154450

Correspondence: Not reported Environmental Impact: Not reported FollowUp: Not reported GW Comments: Not reported Location Desc: Not reported NOV Comments: Not reported Release Desc: Not reported Not reported Not reported Release Desc: Not reported

Running Comments: #2 HEATING OIL, , TANK & SOIL REMOVAL

Work Performed: Not reported

SPILLS:

Name: Not reported

Address: 5 EAGGLESTON LANE City,State,Zip: GREENWICH, CT

Year of Database: 1996 Case Number: 9603390 Who Took Spill: 936

 Assigned To:
 No Response

 Report Date:
 07/08/1996

 Report Time:
 00:00 AM

 Date Release:
 07/08/1996

 Time Responded:
 00:00 AM

Corrective Action Taken: None Required, and Removed Tank, and Soil Removed

Cause Info: Inground Tank Failure
Media Info: Ground Surface
Release Type: petroleum
Reported By: ROB KELLERMAN

Phone: 2268265 Representing: **CT TANKS** Terminated: YES Recovd (Total): 0 Total (Water): 0 Facility Status: closed Continuous Spill: False Released Substance: #2 FUEL OIL Qty: 0.00 (Gallons)

Emergency Measure: TANK & SOIL REMOVAL

Water Body: Not reported Discharger: R. TEARE Telephone: 6378265 Responsible Party: Not reported RP Address 1: Not reported

RP City,St,Zip: GREENWICH, CT 06830

Historic: False Waterbody: Not reported Time Stamp: 1997-07-01 09:12:57 Sr Inspector: Wofford, Ron At Inspctor: \*\*NO RESPONSE User Stamp: Not reported Comments: Not reported Action: None Required Other Action: Not reported Removed Tank Action: Other Action: Not reported Action: Soil Removed Other Action: Not reported

Direction Distance

Elevation Site Database(s) EPA ID Number

R. TEARE (Continued) S103154450

Cause ID: Inground Tank Failure
Other Cause: Not reported
Media ID: Ground Surface
Other Media: Not reported
Release Type: petroleum
Other Release: Not reported

CPCS:

Name: R. TEARE

Address: 5 EAGGLESTON LANE City,State,Zip: GREENWICH, CT 06830

Site Type: LUST Lust Status code: 4

Lust Status: Lust Completed (DEP's significant hazard definition)

PTP Form: Not reported Program: Not reported

Comments: #2 Heating Oil, , Tank & Soil Removal

Site Type Definition: Leaking Underground Storage Tanks Completed

73 MICHAEL KARP CT LUST \$105458880 ESE 9 BEN COURT CT CPCS N/A

1/4-1/2 OLD GREENWICH, CT 06870

0.273 mi. 1440 ft.

Relative: LUST: Higher Name

 Higher
 Name:
 MICHAEL KARP

 Actual:
 Name 2:
 Not reported

 26 ft.
 Address:
 9 BEN COURT

 Address 2:
 Not reported

City, State, Zip: OLD GREENWICH, CT 06870

LUST Case Id: 37161 Release Date: Not reported Site Case ID: 9907087 Substance: Not reported Release Source: Not reported Release Cause: Not reported Release Identified: Not reported Case Number: Not reported Release Quantity: Not reported

Facility City Number: Detail As of 06/2020:

Name: MICHAEL KARP
Name 2: Not reported
Address: 9 BEN COURT

City,State,Zip: OLD GREENWICH, CT 06870

57

Address 2: Not reported
LUST Id: 9135
UST Facility Id: Not reported
LUST Case Id: 37161
Lust Status: Lust Completed

Processing Status:

EPA Reportable:

Motor Fuel:

Diesel:

Gasoline:

Other:

Not reported
False
False
False
False
False
False

Distance Elevation Site

Database(s) EPA ID Number

### **MICHAEL KARP (Continued)**

S105458880

**EDR ID Number** 

Other Release: Not reported No Release: False Leak: False False Tank: Piping: False Overfill: False Removal: False Incident Date: 10/18/1999 Entry Date: Not reported Site Case Id: 9907087 UST Site Id: Not reported Cost Recovery Spill Case #: Not reported Old SITS Number: Not reported Case Log Id: Not reported

Monthly Report Id: 0

UST Owner Id:

LUST Owner Id:

Not reported

Not reported

UST Event Id:

9316

Contact Info: Not reported Not reported Contact EMail: Site Contact City, St, Zip: UNKNOWN 2nd Contact: Not reported 2nd Contact EMail: Not reported 2nd Contact Address: Not reported UNKNOWN 2nd Contact City, St, Zip: 2nd Contact Address 2: Not reported 2nd Contact City 2: Not reported 2nd Contact Phone Number: Not reported 2nd Contact Fax Number: Not reported 2nd Contact Type: Not reported

Facility City Num: 57

Site Contact: Not reported Site Contact Address: Not reported Site Contact Add 2: Not reported Not reported Site Contact City 2: Site Contact Phone: Not reported Site Contact Fax: Not reported Site Contact Type: Not reported Department Contact 1: Not reported Department Contact 2: Not reported Referral Source: Not reported Offsite Source: False Date Referred: Not reported Emergency: False Private Heating Fuel: True Commercial Heating Fuel: False Commercial HF < 2100 Gal.: False Commercial HF > 2100 Gal.: False Commercial HF - Size Unk: False No LUST Site: False Cost Recvry Prgm Candidate: False OCSRD Complete: True Follow Up Flag: False Alternate Water Supply: False Relocation: False Responsible Party: False

Not reported

Responsible EMail:

MAP FINDINGS Map ID Direction

Distance Elevation Site

**EDR ID Number** Database(s) **EPA ID Number** 

### **MICHAEL KARP (Continued)**

S105458880

Resp Party Name: Not reported Resp Party Address: Not reported Resp Party City, St, Zip: Not reported Resp Party Town Number: UNKNOWN Resp Party Phone: Not reported Resp Party Fax: Not reported Resp Party Name 2: Not reported Resp Party Address 2: Not reported Resp Party Phone 2: Not reported Investigator Id: 35

Follow Update: Not reported Area Lextent: Not reported Annual Precipitation: Not reported Affected Population: Not reported Population Setting: Not reported **Ground Water Direction:** Not reported **Ground Water Gradient:** Not reported Hydro Basin: Not reported Drastic: Not reported Geo Setting: Not reported **Ground Water Classification:** Not reported Receptor: Not reported Ground Water Flow Direction: Not reported Ground Water Depth: Not reported Areas Of Concern: Not reported Free Product Inches: Not reported Fund Date: Not reported

Fund Planned: No Fund Obligated: No Fund Outlayed: No Fund Judgment: No Fund Recovered: No Cellar Borings: False Install Micro Wells: False Ground Water Sample: False Soil Sample: False Soil Gas: False Site Inspect: False Soil Excavate: False Geo Probe: False Survey: False Potable Well Sample: False Sample MWS: False **Ground Water Gauging:** False Soil Venting: False Active: False NOV Action: None

NOV Issued: Not reported NOV Due: Not reported NOV Received: Not reported NOV Closed: Not reported NOV Disc Date: Not reported NOV Issued Date: Not reported NOV Compliance Sched: Not reported NOV Admin Order: Not reported Not reported NOV Referred To Aa: Stop All NOV Actions: False

MAP FINDINGS Map ID

Direction Distance

Elevation Site Database(s) **EPA ID Number** 

**MICHAEL KARP (Continued)** S105458880

Release Invest Rpt: False DEP App Letter 1: False Correct Action Plan: False DEP App Letter 2: False Rem Sys Install: False Rem Sys Install Date: Not reported Closure Date: Not reported Rem Sys Monitoring Rpt: False **Qrtly Gwater Mon Rpts:** False Closure Req Rpt: False **DEP Closure Letter:** False Referred To: Not reported No Wells: Not reported Lph Wells: Not reported User Stamp: Not reported Date Stamp: Not reported Not reported Correspondence: **Environmental Impact:** Not reported FollowUp: Not reported

GW Comments: Not reported Location Desc: Not reported **NOV Comments:** Not reported Release Desc: Not reported

**Running Comments:** 550, Heating Oil, PRIVATE, 550 LUST REMOVED WITH HOLES, NO FREE

PRODUCT OR GROUNDWATER, SOIL SAMPLES OBTAINED, SOIL REMOVAL TO BE

**PERFORMED** 

Work Performed: Not reported

CPCS:

Name: MICHAEL KARP Address: 9 BEN COURT

OLD GREENWICH, CT 06870 City, State, Zip:

Site Type: LUST

Lust Status code:

Lust Status: Lust Completed (DEP's significant hazard definition)

PTP Form: Not reported Program: Not reported

550, Heating Oil, Private, 550 Lust Removed With Holes, No Free Comments:

Product Or Groundwater, Soil Samples Obtained, Soil Removal To Be

Site Type Definition: Leaking Underground Storage Tanks Completed

74 **PHILIPS RESIDENCE CT LUST** S102571261 NW 2 WESKUM WOOD ROAD **CT CPCS** N/A GREENWICH, CT 06830 1/4-1/2

0.312 mi. 1650 ft.

Relative: LUST:

Higher PHILIPS RESIDENCE Name: Name 2: Not reported Actual:

2 WESKUM WOOD ROAD Address: 72 ft.

> Address 2: Not reported

City,State,Zip: GREENWICH, CT 06830

LUST Case Id: 30248 Release Date: Not reported

MAP FINDINGS Map ID Direction

Distance Elevation

Site Database(s) **EPA ID Number** 

## **PHILIPS RESIDENCE (Continued)**

S102571261

**EDR ID Number** 

Site Case ID: Not reported Not reported Substance: Release Source: Not reported Release Cause: Not reported Release Identified: Not reported Not reported Case Number: Not reported Release Quantity: 57

Facility City Number:

Detail As of 06/2020:

Name: PHILIPS RESIDENCE Name 2: Not reported

Address: 2 WESKUM WOOD ROAD GREENWICH, CT 06830 City,State,Zip:

Address 2: Not reported LUST Id: 2139 UST Facility Id: Not reported LUST Case Id: 30248 Lust Status: Lust Completed

**Processing Status:** Not reported EPA Reportable: False False Motor Fuel: Diesel: False Gasoline: False Other: False Other Release: Not reported No Release: False False Leak: Tank: False Piping: False Overfill: False Removal: False Incident Date: 02/28/1997 Entry Date: Not reported Site Case Id: Not reported UST Site Id: Not reported Cost Recovery Spill Case #: Not reported Old SITS Number: Not reported Case Log Id: Not reported

Monthly Report Id: UST Owner Id: Not reported LUST Owner Id: Not reported UST Event Id: 2138

Contact Info: Not reported Not reported Contact EMail: UNKNOWN Site Contact City, St, Zip: Not reported 2nd Contact: 2nd Contact EMail: Not reported Not reported 2nd Contact Address: 2nd Contact City, St, Zip: UNKNOWN 2nd Contact Address 2: Not reported 2nd Contact City 2: Not reported 2nd Contact Phone Number: Not reported Not reported 2nd Contact Fax Number: 2nd Contact Type: Not reported

Facility City Num: 57

Site Contact: Not reported Site Contact Address: Not reported

Distance
Elevation Site Database(s)

PHILIPS RESIDENCE (Continued)

S102571261

**EDR ID Number** 

**EPA ID Number** 

Site Contact Add 2: Not reported Site Contact City 2: Not reported Site Contact Phone: Not reported Site Contact Fax: Not reported Site Contact Type: Not reported Department Contact 1: Not reported Not reported Department Contact 2: Referral Source: Not reported Offsite Source: False Date Referred: Not reported Emergency: False Private Heating Fuel: True Commercial Heating Fuel: False Commercial HF < 2100 Gal.: False Commercial HF > 2100 Gal.: False Commercial HF - Size Unk: False No LUST Site: False Cost Recvry Prgm Candidate: False OCSRD Complete: False Follow Up Flag: False Alternate Water Supply: False Relocation: False Responsible Party: False Responsible EMail: Not reported Resp Party Name: Not reported Resp Party Address: Not reported Resp Party City, St, Zip: Not reported Resp Party Town Number: UNKNOWN Resp Party Phone: Not reported Resp Party Fax: Not reported Resp Party Name 2: Not reported Resp Party Address 2: Not reported Resp Party Phone 2: Not reported Investigator Id: 28 Follow Update: Not reported Area Lextent: Not reported Annual Precipitation: Not reported Affected Population: Not reported Population Setting: Not reported **Ground Water Direction:** Not reported **Ground Water Gradient:** Not reported Not reported Hydro Basin: Drastic: Not reported Geo Setting: Not reported **Ground Water Classification:** Not reported Receptor: Not reported **Ground Water Flow Direction:** Not reported Ground Water Depth: Not reported Areas Of Concern: Not reported Free Product Inches: Not reported Fund Date: Not reported

No

No

No

No

No

False

Fund Planned:

Fund Obligated:

Fund Outlayed:

Fund Judgment:

Cellar Borings:

Fund Recovered:

TC7273933.2s Page 262

Direction Distance Elevation

on Site Database(s) EPA ID Number

### **PHILIPS RESIDENCE (Continued)**

S102571261

**EDR ID Number** 

Install Micro Wells: False Ground Water Sample: False Soil Sample: False Soil Gas: False Site Inspect: False Soil Excavate: False Geo Probe: False Survey: False Potable Well Sample: False Sample MWS: False Ground Water Gauging: False Soil Venting: False Active: False NOV Action: None NOV Issued: Not reported NOV Due: Not reported NOV Received: Not reported NOV Closed: Not reported NOV Disc Date: Not reported NOV Issued Date: Not reported NOV Compliance Sched: Not reported NOV Admin Order: Not reported NOV Referred To Ag: Not reported Stop All NOV Actions: False Release Invest Rpt: False DEP App Letter 1: False Correct Action Plan: False DEP App Letter 2: False Rem Sys Install: False Rem Sys Install Date: Not reported Closure Date: Not reported Rem Sys Monitoring Rpt: False **Qrtly Gwater Mon Rpts:** False Closure Req Rpt: False DEP Closure Letter: False Referred To: Not reported No Wells: Not reported Lph Wells: Not reported User Stamp: Not reported Date Stamp: Not reported Correspondence: Not reported Environmental Impact: Not reported FollowUp: Not reported Not reported GW Comments: Location Desc: Not reported **NOV Comments:** Not reported Release Desc: Not reported **Running Comments:** Not reported Work Performed: Not reported

## CPCS:

Name: PHILIPS RESIDENCE
Address: 2 WESKUM WOOD ROAD
City,State,Zip: GREENWICH, CT 06830

Site Type: LUST Lust Status code: 4

Direction Distance

Distance Elevation Site EDR ID Number

EDR ID Number

EPA ID Number

## PHILIPS RESIDENCE (Continued)

S102571261

S103157594

N/A

**CT LUST** 

CT CPCS

**CT ENF** 

**CT SPILLS** 

Lust Status: Lust Completed (DEP's significant hazard definition)

PTP Form: Not reported Program: Not reported Comments: Not reported

Site Type Definition: Leaking Underground Storage Tanks Completed

\_\_\_\_\_

J75 CHRIS CHRISEAE West 7 MEADOW RD

1/4-1/2 GREENWICH, CT 06830

0.330 mi.

1741 ft. Site 1 of 2 in cluster J

 Relative:
 LUST:

 Higher
 Name:
 CHRIS CHRISEAE

 Actual:
 Name 2:
 Not reported

 74 ft.
 Address:
 7 MEADOW RD

 Address 2:
 Not reported

City, State, Zip: GREENWICH, CT 06830

LUST Case Id: 32691 Release Date: Not reported 9700047 Site Case ID: Substance: Not reported Not reported Release Source: Release Cause: Not reported Release Identified: Not reported Not reported Case Number: Release Quantity: Not reported

Facility City Number: 57

Detail As of 06/2020:

Site Case Id:

Name: CHRIS CHRISEAE
Name 2: Not reported
Address: 7 MEADOW RD

City,State,Zip: GREENWICH, CT 06830 Address 2: Not reported

LUST Id: 4566
UST Facility Id: Not reported
LUST Case Id: 32691
Lust Status: Lust Completed

**Processing Status:** Not reported EPA Reportable: False Motor Fuel: False Diesel: False Gasoline: False Other: False Other Release: Not reported No Release: False Leak: False Tank: False Piping: False Overfill: False Removal: False Incident Date: 01/03/1997 Entry Date: Not reported

UST Site Id: Not reported Cost Recovery Spill Case #: Not reported Old SITS Number: Not reported

9700047

MAP FINDINGS Map ID Direction

Distance Elevation Site

Database(s)

**EDR ID Number EPA ID Number** 

### CHRIS CHRISEAE (Continued)

S103157594

Case Log Id: Not reported

Monthly Report Id:

UST Owner Id: Not reported LUST Owner Id: Not reported

UST Event Id: 4671

Contact Info: Not reported Not reported Contact EMail: UNKNOWN Site Contact City, St, Zip: 2nd Contact: Not reported 2nd Contact EMail: Not reported 2nd Contact Address: Not reported UNKNOWN 2nd Contact City, St, Zip: 2nd Contact Address 2: Not reported 2nd Contact City 2: Not reported 2nd Contact Phone Number: Not reported 2nd Contact Fax Number: Not reported 2nd Contact Type: Not reported

Facility City Num:

Site Contact: Not reported Site Contact Address: Not reported Site Contact Add 2: Not reported Site Contact City 2: Not reported Site Contact Phone: Not reported Site Contact Fax: Not reported Site Contact Type: Not reported Department Contact 1: Not reported Department Contact 2: Not reported Referral Source: Not reported Offsite Source: False

Date Referred: Not reported Emergency: False Private Heating Fuel: True Commercial Heating Fuel: False Commercial HF < 2100 Gal.: False Commercial HF > 2100 Gal.: False Commercial HF - Size Unk: False No LUST Site: False Cost Recvry Prgm Candidate: False OCSRD Complete: True Follow Up Flag: False Alternate Water Supply: False Relocation: False

Responsible Party: False Responsible EMail: Not reported Resp Party Name: Not reported Resp Party Address: Not reported Resp Party City, St, Zip: Not reported UNKNOWN Resp Party Town Number: Resp Party Phone: Not reported Resp Party Fax: Not reported Resp Party Name 2: Not reported Resp Party Address 2: Not reported Resp Party Phone 2: Not reported

Investigator Id:

Follow Update: Not reported Not reported Area Lextent: Annual Precipitation: Not reported

Distance Elevation Site

Database(s)

No

CHRIS CHRISEAE (Continued)

Fund Planned:

S103157594

**EDR ID Number** 

**EPA ID Number** 

Affected Population: Not reported Not reported Population Setting: **Ground Water Direction:** Not reported **Ground Water Gradient:** Not reported Hydro Basin: Not reported Not reported Drastic: Geo Setting: Not reported Ground Water Classification: Not reported Not reported Receptor: **Ground Water Flow Direction:** Not reported Ground Water Depth: Not reported Areas Of Concern: Not reported Free Product Inches: Not reported Fund Date: Not reported

Fund Obligated: No Fund Outlayed: No Fund Judgment: No Fund Recovered: No Cellar Borings: False Install Micro Wells: False Ground Water Sample: False Soil Sample: False Soil Gas: False Site Inspect: False Soil Excavate: False Geo Probe: False Survey: False Potable Well Sample: False Sample MWS: False Ground Water Gauging: False Soil Venting: False Active: False NOV Action: None NOV Issued: Not reported NOV Due: Not reported NOV Received: Not reported NOV Closed: Not reported NOV Disc Date: Not reported NOV Issued Date: Not reported NOV Compliance Sched: Not reported NOV Admin Order: Not reported NOV Referred To Ag: Not reported Stop All NOV Actions: False Release Invest Rpt: False DEP App Letter 1: False Correct Action Plan: False DEP App Letter 2: False Rem Sys Install: False Rem Sys Install Date: Not reported Closure Date: Rem Sys Monitoring Rpt: False

Closure Date:

Rem Sys Monitoring Rpt:

Qrtly Gwater Mon Rpts:

Closure Req Rpt:

DEP Closure Letter:

Referred To:

No Wells:

Not reported

Not reported

Not reported

Not reported

Direction Distance

Elevation Site Database(s) EPA ID Number

# CHRIS CHRISEAE (Continued)

S103157594

**EDR ID Number** 

Lph Wells: Not reported Not reported User Stamp: Date Stamp: Not reported Correspondence: Not reported **Environmental Impact:** Not reported Not reported FollowUp: GW Comments: Not reported Not reported Location Desc: **NOV Comments:** Not reported Release Desc: Not reported #2 HEATING OIL,, **Running Comments:** Work Performed: Not reported

SPILLS:

Name: Not reported
Address: 7 MEADOW RD
City,State,Zip: GREENWICH, CT

Year of Database: 1997 Case Number: 9700047 Who Took Spill: 917

Assigned To:
Report Date:
O1/03/1997
Report Time:
O0:00 AM
Date Release:
O1/03/1997
Time Responded:
O0:00 AM

Corrective Action Taken:Repaired Tank, and Soil Removed

Cause Info: Inground Tank Failure
Media Info: Ground Surface
Release Type: petroleum
Reported By: rob kellernam
Phone: 203 2268265
Representing: ct tank removal
Terminated: YES

Recovd (Total): 0 Total (Water): 0 Facility Status: closed Continuous Spill: False #2 FUEL OIL Released Substance: 0.00 (Gallons) Qty: Not reported **Emergency Measure:** Water Body: Other (na) Discharger: chris chriseae Telephone: 203 6619496 Responsible Party: true

RP Address 1: Not reported

RP City,St,Zip: GREENWICH, CT 06830

Historic: False Waterbody: na

1997-01-06 16:43:43 Time Stamp: Sr Inspector: Emanuelson, Brian \*\*NO RESPONSE At Inspctor: User Stamp: Not reported Comments: Not reported Action: Repaired Tank Other Action: Not reported Action: Soil Removed

Direction Distance

Elevation Site Database(s) EPA ID Number

# CHRIS CHRISEAE (Continued)

S103157594

**EDR ID Number** 

Other Action: Not reported

Cause ID: Inground Tank Failure
Other Cause: Not reported
Media ID: Ground Surface
Other Media: Not reported
Release Type: petroleum
Other Release: Not reported
Waterbody: Other

na

CPCS:

Other Wtrbody:

Name: CHRIS CHRISEAE Address: 7 MEADOW RD

City,State,Zip: GREENWICH, CT 06830

Site Type: LUST Lust Status code: 4

Lust Status: Lust Completed (DEP's significant hazard definition)

PTP Form: Not reported
Program: Not reported
Comments: #2 Heating Oil, ,

Site Type Definition: Leaking Underground Storage Tanks Completed

**ENFORCEMENT:** 

7 MEADOW PLACE Name: 7 MEADOW PLACE Address: GREENWICH, CT City, State, Zip: Enforcement Action ID: LIS-2013-3498-V Enforcement Type Code: Notice Of Violation Program Id: Not reported Enforcement Action Date: 02/13/2013 Penalty Amount: \$0.00 Sep Amt: Not reported

Bureau Name: Water Protection & Land Reuse

Program: OLISP Enforcement

Status: Active
Date of Discovery: 01/25/2013
Resolution Date: Not reported
Resolution Type: Not reported
Staff: Zawoy Kevin

ENF Action Comment: Unauthorized construction.

Number Violations: Not reported Civil Penalty: Not reported SEP Description: Not reported Associated Els: Not reported Client Affiliation Type: Respondent Affiliation Name: Not reported Affiliation Address Line1: Not reported Affiliation Address Line2: Not reported Affiliation City/State/Zip: Not reported Contact Title: Not reported Contact Name: Not reported Contact EMail: Not reported

Name: 7 MEADOW PLACE
Address: 7 MEADOW PLACE
City,State,Zip: GREENWICH, CT

Direction Distance

**EDR ID Number** Elevation Site Database(s) **EPA ID Number** 

**CHRIS CHRISEAE (Continued)** 

S103157594

**Enforcement Action ID:** LIS-2013-3498-V Enforcement Type Code: Notice Of Violation Not reported Program Id: Enforcement Action Date: 02/13/2013 Penalty Amount: \$0.00 Sep Amt: Not reported

Bureau Name: Water Protection & Land Reuse

**OLISP Enforcement** Program:

Status: Active Date of Discovery: 01/25/2013 Resolution Date: Not reported Not reported Resolution Type: Zawoy Kevin Staff:

**ENF Action Comment:** Unauthorized construction.

**Number Violations:** Not reported Civil Penalty: Not reported SEP Description: Not reported Associated Els: Not reported Client Affiliation Type: Respondent Affiliation Name: Not reported Affiliation Address Line1: Not reported Affiliation Address Line2: Not reported Affiliation City/State/Zip: Not reported Contact Title: Not reported Not reported Contact Name: Contact EMail: Not reported

J76 **CT LUST** S103156420 **BURKE RESIDENCE** West 92 MEADOW ROAD & RIVERSIDE AVE. **CT SPILLS** N/A

1/4-1/2 GREENWICH, CT 06830

0.334 mi.

1765 ft. Site 2 of 2 in cluster J

Relative: LUST: Higher

**BURKE RESIDENCE** Name: Name 2: Not reported Actual:

84 ft. Address:

92 MEADOW ROAD & RIVERSIDE AVE.

Address 2: Not reported

City,State,Zip: GREENWICH, CT 06830

LUST Case Id: 31971 Release Date: Not reported Site Case ID: 9605538 Not reported Substance: Release Source: Not reported Not reported Release Cause: Release Identified: Not reported Case Number: Not reported Release Quantity: Not reported

Facility City Number: 57

Detail As of 06/2020:

**BURKE RESIDENCE** Name:

Name 2: Not reported

92 MEADOW ROAD & RIVERSIDE AVE. Address:

Citv.State.Zip: GREENWICH, CT 06830

Address 2: Not reported 4404 LUST Id: UST Facility Id: Not reported **CT CPCS** 

Direction Distance

**EDR ID Number** Elevation Site Database(s) **EPA ID Number** 

### **BURKE RESIDENCE (Continued)**

S103156420

LUST Case Id: 31971

Lust Completed Lust Status: Processing Status: Not reported EPA Reportable: False Motor Fuel: False False Diesel: False Gasoline: Other: False Other Release: Not reported No Release: False False Leak: Tank: False Piping: False Overfill: False Removal: False Incident Date: 10/25/1996 Not reported Entry Date: Site Case Id: 9605538 UST Site Id: Not reported Cost Recovery Spill Case #: Not reported Old SITS Number: Not reported Case Log Id: Not reported

Monthly Report Id:

UST Owner Id: Not reported LUST Owner Id: Not reported UST Event Id: 4507

Contact Info: Not reported Contact EMail: Not reported

UNKNOWN, UNKNOWN Site Contact City, St, Zip:

2nd Contact: Not reported 2nd Contact EMail: Not reported 2nd Contact Address: Not reported 2nd Contact City, St, Zip: UNKNOWN 2nd Contact Address 2: Not reported 2nd Contact City 2: Not reported 2nd Contact Phone Number: Not reported 2nd Contact Fax Number: Not reported 2nd Contact Type: Not reported

Facility City Num: 57

MRS. ELIZABETH BURKE Site Contact: MRS. ELIZABETH BURKE Site Contact Address:

Site Contact Add 2: Not reported Site Contact City 2: ZipCode Unknown Site Contact Phone: 2036372825 Site Contact Fax: Not reported Not reported Site Contact Type: Department Contact 1: Not reported Department Contact 2: Not reported Referral Source: Not reported Offsite Source: False Date Referred: Not reported

Emergency: False Private Heating Fuel: True Commercial Heating Fuel: False Commercial HF < 2100 Gal.: False Commercial HF > 2100 Gal.: False Commercial HF - Size Unk: False

Distance Elevation Site

Database(s)

EDR ID Number EPA ID Number

# **BURKE RESIDENCE (Continued)**

Areas Of Concern:

Fund Date:

Free Product Inches:

S103156420

No LUST Site: False Cost Recvry Prgm Candidate: False OCSRD Complete: True Follow Up Flag: False Alternate Water Supply: False Relocation: False Responsible Party: False Responsible EMail: Not reported Resp Party Name: Not reported Resp Party Address: Not reported Resp Party City, St, Zip: Not reported Resp Party Town Number: UNKNOWN Resp Party Phone: Not reported Resp Party Fax: Not reported Resp Party Name 2: Not reported Resp Party Address 2: Not reported Resp Party Phone 2: Not reported Investigator Id: 35

Follow Update: Not reported Area Lextent: Not reported Annual Precipitation: Not reported Affected Population: Not reported Population Setting: Not reported **Ground Water Direction:** Not reported **Ground Water Gradient:** Not reported Hydro Basin: Not reported Drastic: Not reported Geo Setting: Not reported Ground Water Classification: Not reported Not reported Receptor: Not reported Ground Water Flow Direction: Ground Water Depth: Not reported

Not reported

Not reported

Not reported

Fund Planned: No Fund Obligated: No Fund Outlayed: No Fund Judgment: No Fund Recovered: No Cellar Borings: False Install Micro Wells: False Ground Water Sample: False Soil Sample: False Soil Gas: False Site Inspect: False Soil Excavate: False Geo Probe: False Survey: False Potable Well Sample: False Sample MWS: False Ground Water Gauging: False Soil Venting: False Active: False NOV Action: None NOV Issued: Not reported NOV Due: Not reported

Direction Distance

**EDR ID Number** Elevation Site Database(s) **EPA ID Number** 

# **BURKE RESIDENCE (Continued)**

S103156420

NOV Received: Not reported Not reported NOV Closed: NOV Disc Date: Not reported NOV Issued Date: Not reported NOV Compliance Sched: Not reported NOV Admin Order: Not reported Not reported NOV Referred To Ag: Stop All NOV Actions: False Release Invest Rpt: False DEP App Letter 1: False Correct Action Plan: False DEP App Letter 2: False Rem Sys Install: False Rem Sys Install Date: Not reported Closure Date: Not reported Rem Sys Monitoring Rpt: False **Qrtly Gwater Mon Rpts:** False Closure Reg Rpt: False **DEP Closure Letter:** False Referred To: Not reported No Wells: Not reported Lph Wells: Not reported User Stamp: Not reported Date Stamp: Not reported Correspondence: Not reported **Environmental Impact:** Not reported FollowUp: Not reported **GW Comments:** Not reported Location Desc: Not reported **NOV Comments:** Not reported

Not reported **Running Comments:** BUREAU OF WASTE MANAGEMENT, OIL AND CHEMICAL SPILL RESPONSE,

Work Performed: Not reported

SPILLS:

Release Desc:

Name: Not reported

Address: 92 MEADOW ROAD & RIVERSIDE AVE.

GREENWICH, CT City,State,Zip:

Year of Database: 1996 Case Number: 9605538 Who Took Spill: 922

Assigned To: No Response 10/25/1996 Report Date: Report Time: 00:00 AM 10/25/1996 Date Release: Time Responded: 00:00 AM

Corrective Action Taken:Pumped Out, and Removed Tank, and Soil Removed

Cause Info: Inground Tank Failure Media Info: **Ground Surface** Release Type: petroleum

MRS. ELIZABETH BURKE Reported By:

Phone: 203 6372825

Representing: Self Terminated: YES Recovd (Total): 0 Total (Water): 0

Direction Distance

Elevation Site Database(s) EPA ID Number

# **BURKE RESIDENCE (Continued)**

S103156420

**EDR ID Number** 

Facility Status: closed
Continuous Spill: False
Released Substance: #2 FUEL OIL
Qty: 0.00 (Gallons)

Emergency Measure: TANK AND CONTAMINATED SOIL REMOVED

Water Body: Not reported
Discharger: BURKE RESIDENCE
Telephone: 203 6372825

RP City,St,Zip: GREENWICH, CT 06830

Historic: False Waterbody: Not reported Time Stamp: 1996-10-25 08:46:18 Sr Inspector: Aceto, John \*\*NO RESPONSE At Inspctor: User Stamp: Not reported Comments: Not reported Action: Pumped Out Other Action: Not reported Removed Tank Action: Other Action: Not reported Soil Removed Action: Other Action: Not reported Local Fire Marshal Agency ID:

Other Agency: Not reported
DEP Bureau: Not reported
DEP Agency: Not reported
Agency ID: DEP

Other Agency: Not reported

DEP Bureau: BUREAU OF WASTE MANAGEMENT
DEP Agency: OIL AND CHEMICAL SPILL RESPONSE

Cause ID: Inground Tank Failure
Other Cause: Not reported
Media ID: Ground Surface
Other Media: Not reported
Release Type: petroleum
Other Release: Not reported

CPCS:

Name: BURKE RESIDENCE

Address: 92 MEADOW ROAD & RIVERSIDE AVE.

City, State, Zip: GREENWICH, CT 06830

Site Type: LUST Lust Status code: 4

Lust Status: Lust Completed (DEP's significant hazard definition)

PTP Form: Not reported Program: Not reported

Comments: Bureau Of Waste Management, Oil And Chemical Spill Response,

Site Type Definition: Leaking Underground Storage Tanks Completed

Direction Distance

Elevation Site Database(s) **EPA ID Number** 

77 **MIKE TUSHMAN CT LUST** S105458431 **East** 63 LOCKWOOD AVE. CT CPCS N/A

1/4-1/2 **OLD GREENWICH, CT 06870** 

0.346 mi. 1829 ft.

Relative: LUST: Higher MIKE TUSHMAN Name: Name 2: Not reported Actual:

63 LOCKWOOD AVE. Address: 35 ft. Address 2: Not reported

> City, State, Zip: OLD GREENWICH, CT 06870

LUST Case Id: 33547 Release Date: Not reported Site Case ID: 9706082 Substance: Not reported Release Source: Not reported Not reported Release Cause: Release Identified: Not reported Not reported Case Number: Release Quantity: Not reported

Facility City Number: 57

Detail As of 06/2020:

MIKE TUSHMAN Name: Name 2: Not reported

63 LOCKWOOD AVE. Address: OLD GREENWICH, CT 06870 City,State,Zip:

Address 2: Not reported LUST Id: 5422 UST Facility Id: Not reported LUST Case Id: 33547 Lust Completed Lust Status:

Processing Status: Not reported EPA Reportable: False Motor Fuel: False False Diesel: Gasoline: False Other: False Other Release: Not reported No Release: False Leak: False

False Tank: False Piping: Overfill: False Removal: False 10/21/1997 Incident Date: Entry Date: Not reported Site Case Id: 9706082

UST Site Id: Not reported Cost Recovery Spill Case #: Not reported Not reported Old SITS Number: Not reported Case Log Id:

Monthly Report Id:

UST Owner Id: Not reported Not reported LUST Owner Id: 5533 UST Event Id:

Contact Info: Not reported Contact EMail: Not reported UNKNOWN Site Contact City, St, Zip:

Direction Distance Elevation

Site Database(s) EPA ID Number

### MIKE TUSHMAN (Continued)

S105458431

**EDR ID Number** 

2nd Contact: Not reported 2nd Contact EMail: Not reported 2nd Contact Address: Not reported 2nd Contact City, St, Zip: UNKNOWN 2nd Contact Address 2: Not reported 2nd Contact City 2: Not reported 2nd Contact Phone Number: Not reported 2nd Contact Fax Number: Not reported 2nd Contact Type: Not reported

Facility City Num: 57
Site Contact: No.

Site Contact: Not reported Site Contact Address: Not reported Site Contact Add 2: Not reported Site Contact City 2: Not reported Site Contact Phone: Not reported Site Contact Fax: Not reported Site Contact Type: Not reported Department Contact 1: Not reported Department Contact 2: Not reported Referral Source: Not reported Offsite Source: False

Date Referred: Not reported False Emergency: Private Heating Fuel: True Commercial Heating Fuel: False Commercial HF < 2100 Gal.: False Commercial HF > 2100 Gal.: False Commercial HF - Size Unk: False No LUST Site: False Cost Recvry Prgm Candidate: False OCSRD Complete: True Follow Up Flag: False Alternate Water Supply: False

Relocation: False Responsible Party: False Responsible EMail: Not reported Resp Party Name: Not reported Resp Party Address: Not reported Resp Party City, St, Zip: Not reported Resp Party Town Number: UNKNOWN Resp Party Phone: Not reported Resp Party Fax: Not reported Resp Party Name 2: Not reported Resp Party Address 2: Not reported Resp Party Phone 2: Not reported

Investigator Id: 25

Follow Update: Not reported Area Lextent: Not reported Annual Precipitation: Not reported Affected Population: Not reported Population Setting: Not reported **Ground Water Direction:** Not reported Not reported **Ground Water Gradient:** Hydro Basin: Not reported Drastic: Not reported Not reported Geo Settina: Ground Water Classification: Not reported

Distance Elevation Site

ite Database(s) EPA ID Number

No

MIKE TUSHMAN (Continued)

Fund Planned:

S105458431

**EDR ID Number** 

Receptor: Not reported
Ground Water Flow Direction: Not reported
Ground Water Depth: Not reported
Areas Of Concern: Not reported
Free Product Inches: Not reported
Fund Date: Not reported

Fund Obligated: No Fund Outlayed: No Fund Judgment: No Fund Recovered: No Cellar Borings: False Install Micro Wells: False Ground Water Sample: False Soil Sample: False Soil Gas: False Site Inspect: False Soil Excavate: False Geo Probe: False Survey: False Potable Well Sample: False Sample MWS: False Ground Water Gauging: False Soil Venting: False Active: False

NOV Action: None NOV Issued: Not reported NOV Due: Not reported NOV Received: Not reported NOV Closed: Not reported Not reported NOV Disc Date: NOV Issued Date: Not reported NOV Compliance Sched: Not reported NOV Admin Order: Not reported Not reported NOV Referred To Ag: Stop All NOV Actions: False Release Invest Rpt: False DEP App Letter 1: False Correct Action Plan: False DEP App Letter 2: False Rem Sys Install: False Rem Sys Install Date: Not reported Closure Date: Not reported Rem Sys Monitoring Rpt: False **Qrtly Gwater Mon Rpts:** False False Closure Req Rpt: **DEP Closure Letter:** False Referred To: Not reported

No Wells: Not reported Lph Wells: Not reported Not reported User Stamp: Date Stamp: Not reported Not reported Correspondence: **Environmental Impact:** Not reported FollowUp: Not reported **GW Comments:** Not reported Location Desc: Not reported

Direction Distance

Elevation Site Database(s) **EPA ID Number** 

MIKE TUSHMAN (Continued) S105458431

**NOV Comments:** Not reported Not reported Release Desc:

**Running Comments:** #2 HEATING OIL, , 550 UST REMOVAL

Work Performed: Not reported

CPCS:

Name: MIKE TUSHMAN Address: 63 LOCKWOOD AVE.

City, State, Zip: OLD GREENWICH, CT 06870

Site Type: LUST

Lust Status code:

Lust Completed (DEP's significant hazard definition) Lust Status:

PTP Form: Not reported Program: Not reported

#2 Heating Oil, , 550 Ust Removal Comments:

Site Type Definition: Leaking Underground Storage Tanks Completed

78 **AZOFF RESIDENCE** SSE **7 SAINT CLAIRE AVENUE** 1/4-1/2 GREENWICH, CT 06830

CT LUST S104311518 **CT SPILLS** N/A

**EDR ID Number** 

**CT CPCS** 

0.354 mi. 1871 ft.

Relative: LUST: Higher Name:

AZOFF RESIDENCE Name 2: Not reported Actual:

Address: 7 SAINT CLAIRE AVENUE 38 ft.

Not reported Address 2:

City,State,Zip: GREENWICH, CT 06830

LUST Case Id: 37025 Release Date: Not reported Site Case ID: 9906571 Not reported Substance: Release Source: Not reported Release Cause: Not reported Release Identified: Not reported Case Number: Not reported Release Quantity: Not reported

Facility City Number: 57

Detail As of 06/2020:

Name: AZOFF RESIDENCE

Name 2: Not reported

7 SAINT CLAIRE AVENUE Address: City, State, Zip: GREENWICH, CT 06830

Address 2: Not reported LUST Id: 8999 UST Facility Id: Not reported LUST Case Id: 37025

Lust Status: Lust Completed **Processing Status:** Not reported EPA Reportable: False Motor Fuel: False Diesel: False Gasoline: False Other: False Other Release: Not reported

Distance Elevation Site

Site Database(s) EPA ID Number

# **AZOFF RESIDENCE (Continued)**

S104311518

**EDR ID Number** 

No Release: False False Leak: False Tank: Piping: False Overfill: False Removal: False 09/27/1999 Incident Date: Entry Date: Not reported Site Case Id: 9906571 UST Site Id: Not reported Cost Recovery Spill Case #: Not reported Old SITS Number: Not reported Case Log Id: Not reported Monthly Report Id:

UST Owner Id:

LUST Owner Id:

Not reported

Not reported

UST Event Id:

9180

Contact Info:

Not reported

Contact EMail: Not reported Site Contact City, St, Zip: UNKNOWN 2nd Contact: Not reported 2nd Contact EMail: Not reported 2nd Contact Address: Not reported 2nd Contact City, St, Zip: UNKNOWN 2nd Contact Address 2: Not reported 2nd Contact City 2: Not reported 2nd Contact Phone Number: Not reported 2nd Contact Fax Number: Not reported 2nd Contact Type: Not reported

Facility City Num: 57

Site Contact: Not reported Site Contact Address: Not reported Site Contact Add 2: Not reported Site Contact City 2: Not reported Site Contact Phone: Not reported Site Contact Fax: Not reported Not reported Site Contact Type: Department Contact 1: Not reported Department Contact 2: Not reported Referral Source: Not reported Offsite Source: False Date Referred: Not reported Emergency: False Private Heating Fuel: True Commercial Heating Fuel: False Commercial HF < 2100 Gal.: False Commercial HF > 2100 Gal.: False Commercial HF - Size Unk: False No LUST Site: False Cost Recvry Prgm Candidate: False OCSRD Complete: True Follow Up Flag: False Alternate Water Supply: False Relocation: False Responsible Party: False Responsible EMail: Not reported

Not reported

Resp Party Name:

Distance Elevation Site

Site Database(s) EPA ID Number

# **AZOFF RESIDENCE (Continued)**

S104311518

**EDR ID Number** 

Resp Party Address: Not reported Not reported Resp Party City, St, Zip: Resp Party Town Number: UNKNOWN Resp Party Phone: Not reported Resp Party Fax: Not reported Resp Party Name 2: Not reported Resp Party Address 2: Not reported Resp Party Phone 2: Not reported Investigator Id: 35

Follow Update: Not reported Area Lextent: Not reported Annual Precipitation: Not reported Affected Population: Not reported Population Setting: Not reported **Ground Water Direction:** Not reported **Ground Water Gradient:** Not reported Hydro Basin: Not reported Drastic: Not reported Geo Setting: Not reported Ground Water Classification: Not reported Receptor: Not reported Ground Water Flow Direction: Not reported Ground Water Depth: Not reported Areas Of Concern: Not reported Free Product Inches: Not reported Fund Date: Not reported Fund Planned: No

Fund Obligated: No Fund Outlayed: No Fund Judgment: No Fund Recovered: No Cellar Borings: False Install Micro Wells: False Ground Water Sample: False Soil Sample: False Soil Gas: False Site Inspect: False Soil Excavate: False Geo Probe: False Survey: False Potable Well Sample: False Sample MWS: False Ground Water Gauging: False Soil Venting: False Active: False NOV Action: None

NOV Issued: Not reported NOV Due: Not reported NOV Received: Not reported NOV Closed: Not reported NOV Disc Date: Not reported NOV Issued Date: Not reported NOV Compliance Sched: Not reported NOV Admin Order: Not reported NOV Referred To Aq: Not reported Stop All NOV Actions: False Release Invest Rpt: False

Direction Distance

**EDR ID Number** Elevation Site Database(s) **EPA ID Number** 

# **AZOFF RESIDENCE (Continued)**

S104311518

DEP App Letter 1: False False Correct Action Plan: DEP App Letter 2: False Rem Sys Install: False Rem Sys Install Date: Not reported Closure Date: Not reported Rem Sys Monitoring Rpt: False Ortly Gwater Mon Rpts: False Closure Reg Rpt: False **DEP Closure Letter:** False Referred To: Not reported Not reported No Wells: Lph Wells: Not reported User Stamp: Not reported Date Stamp: Not reported Correspondence: Not reported **Environmental Impact:** Not reported FollowUp: Not reported **GW Comments:** Not reported Location Desc: Not reported **NOV Comments:** Not reported Release Desc: Not reported

**Running Comments:** 550. Heating Oil, PRIVATE, REMOVAL OF A 550 - GALLON L.U.S.T. / NO

FREE PRODUCT / GB AREA / FIRE MARSHAL NOTIFIED

Work Performed: Not reported

SPILLS:

Name: Not reported

7 SAINT CLAIRE AVENUE Address:

City,State,Zip: GREENWICH, CT

Year of Database: 1999 Case Number: 9906571 Who Took Spill: 922

Assigned To: No Response 09/27/1999 Report Date: Report Time: 00:00 AM Date Release: 09/27/1999 00:00 AM Time Responded:

Corrective Action Taken:Contracted, and Pumped Out, and Removed Tank, and Soil Removed

Cause Info: Inground Tank Failure Media Info: **Ground Surface** Release Type: petroleum JOE D'AMATO Reported By: Phone: 203 8469097

D & S TANK REMOVAL Representing:

Terminated: YES Recovd (Total): 10 0 Total (Water): Facility Status: closed Continuous Spill: False Released Substance: #2 FUEL OIL Qty: 0.00 (Gallons)

REMOVAL OF A 550 - GALLON L.U.S.T. / NO FREE PRODUCT / GB AREA / FIRE **Emergency Measure:** 

MARSHAL NOTIFIED

Water Body: Not reported

AZOFF RESIDENCE Discharger:

Direction Distance

Elevation Site Database(s) **EPA ID Number** 

# **AZOFF RESIDENCE (Continued)**

Action:

S104311518

**EDR ID Number** 

Telephone: 203 6372467

Responsible Party: true

RP Address 1: 7 SAINT CLAIRE AVENUE RP City,St,Zip: GREENWICH, CT 06830

Historic: False Waterbody: NA

1999-09-27 13:45:21 Time Stamp: Sr Inspector: Aceto, John At Inspctor: \*\*NO RESPONSE User Stamp: Not reported Comments: Not reported

Contracted

Other Action: Not reported Action: **Pumped Out** Other Action: Not reported Action: Removed Tank Other Action: Not reported Soil Removed Action: Other Action: Not reported Local Fire Marshal Agency ID: Other Agency: Not reported DEP Bureau: Not reported **DEP Agency:** Not reported Agency ID: DEP

Other Agency: Not reported

DEP Bureau: BUREAU OF WASTE MANAGEMENT DEP Agency: OIL AND CHEMICAL SPILL RESPONSE

Cause ID: Inground Tank Failure

Other Cause: Not reported Media ID: **Ground Surface** Other Media: Not reported Class ID: Private Other Class: Not reported Release Type: petroleum Other Release: Not reported

CPCS:

Name: AZOFF RESIDENCE 7 SAINT CLAIRE AVENUE Address: City,State,Zip: GREENWICH, CT 06830

Site Type: LUST Lust Status code:

Lust Status: Lust Completed (DEP's significant hazard definition)

PTP Form: Not reported Program: Not reported

550, Heating Oil, Private, Removal Of A 550 - Gallon L.u.s.t. / No Comments:

Free Product / Gb Area / Fire Marshal Notified

Site Type Definition: Leaking Underground Storage Tanks Completed

Direction Distance

Elevation Site Database(s) EPA ID Number

79 BUDINGTON ESTATE CT LUST S105458832 SSE 3 QUINTARD AVE CT CPCS N/A

1/4-1/2 OLD GREENWICH, CT 06870

0.355 mi. 1872 ft.

Relative: LUST:
Higher Name: BUDINGTON ESTATE

Actual: Name 2: Not reported

24 ft. Address: 3 QUINTARD AVE
Address 2: Not reported

City,State,Zip: OLD GREENWICH, CT 06870

LUST Case Id: 36468 Release Date: Not reported Site Case ID: 9904202 Substance: Not reported Release Source: Not reported Not reported Release Cause: Release Identified: Not reported Not reported Case Number: Release Quantity: Not reported

Facility City Number: 57

Detail As of 06/2020:

Removal:

Incident Date:

Entry Date:

Name: BUDINGTON ESTATE

Name 2: Not reported Address: 3 QUINTARD AVE

City,State,Zip: OLD GREENWICH, CT 06870

False

06/28/1999

Not reported

Address 2: Not reported
LUST Id: 8442
UST Facility Id: Not reported
LUST Case Id: 36468
Lust Status: Lust Completed

Processing Status: Not reported EPA Reportable: False Motor Fuel: False False Diesel: Gasoline: False Other: False Other Release: Not reported No Release: False Leak: False False Tank: False Piping: Overfill: False

Site Case Id: 9904202
UST Site Id: Not reported
Cost Recovery Spill Case #: Not reported
Old SITS Number: Not reported
Case Log Id: Not reported

Monthly Report Id: 0

UST Owner Id:

LUST Owner Id:

Not reported

Not reported

UST Event Id:

Contact Info:

Contact EMail:

Site Contact City,St,Zip:

Not reported

UNKNOWN

MAP FINDINGS Map ID Direction

**EDR ID Number** Distance Elevation Site Database(s) **EPA ID Number** 

**BUDINGTON ESTATE (Continued)** 

S105458832

2nd Contact: Not reported 2nd Contact EMail: Not reported 2nd Contact Address: Not reported 2nd Contact City, St, Zip: UNKNOWN 2nd Contact Address 2: Not reported 2nd Contact City 2: Not reported 2nd Contact Phone Number: Not reported 2nd Contact Fax Number: Not reported 2nd Contact Type: Not reported Facility City Num: 57

Site Contact: Not reported Site Contact Address: Not reported Site Contact Add 2: Not reported Site Contact City 2: Not reported Site Contact Phone: Not reported Site Contact Fax: Not reported Not reported Site Contact Type: Department Contact 1: Not reported Department Contact 2: Not reported Referral Source: Not reported Offsite Source: False

Date Referred: Not reported False Emergency: Private Heating Fuel: True Commercial Heating Fuel: False Commercial HF < 2100 Gal.: False Commercial HF > 2100 Gal.: False Commercial HF - Size Unk: False No LUST Site: False Cost Recvry Prgm Candidate: False OCSRD Complete: True Follow Up Flag: False Alternate Water Supply: False Relocation: False Responsible Party: False Responsible EMail: Not reported Resp Party Name: Not reported Resp Party Address: Not reported Resp Party City, St, Zip: Not reported

UNKNOWN

Not reported

Not reported

Not reported

Not reported Resp Party Phone 2: Not reported Investigator Id: 35

Resp Party Town Number:

Resp Party Phone:

Resp Party Name 2:

Resp Party Address 2:

Resp Party Fax:

Follow Update: Not reported Area Lextent: Not reported Annual Precipitation: Not reported Affected Population: Not reported Population Setting: Not reported **Ground Water Direction:** Not reported **Ground Water Gradient:** Not reported Hydro Basin: Not reported Drastic: Not reported Geo Settina: Not reported Ground Water Classification: Not reported

Distance
Elevation Site Database(s)

**BUDINGTON ESTATE (Continued)** 

S105458832

**EDR ID Number** 

**EPA ID Number** 

Receptor: Not reported
Ground Water Flow Direction: Not reported
Ground Water Depth: Not reported
Areas Of Concern: Not reported
Free Product Inches: Not reported
Fund Date: Not reported

Fund Planned: No Fund Obligated: No Fund Outlayed: No Fund Judgment: No Fund Recovered: No Cellar Borings: False Install Micro Wells: False Ground Water Sample: False Soil Sample: False Soil Gas: False Site Inspect: False Soil Excavate: False Geo Probe: False Survey: False Potable Well Sample: False Sample MWS: False Ground Water Gauging: False Soil Venting: False Active: False

NOV Action: None NOV Issued: Not reported NOV Due: Not reported NOV Received: Not reported NOV Closed: Not reported Not reported NOV Disc Date: NOV Issued Date: Not reported NOV Compliance Sched: Not reported NOV Admin Order: Not reported Not reported NOV Referred To Ag: Stop All NOV Actions: False Release Invest Rpt: False DEP App Letter 1: False Correct Action Plan: False DEP App Letter 2: False Rem Sys Install: False Rem Sys Install Date: Not reported Closure Date: Not reported Rem Sys Monitoring Rpt: False **Qrtly Gwater Mon Rpts:** False Closure Req Rpt: False **DEP Closure Letter:** False Referred To: No Wells:

Not reported Not reported Lph Wells: Not reported Not reported User Stamp: Date Stamp: Not reported Not reported Correspondence: **Environmental Impact:** Not reported FollowUp: Not reported **GW Comments:** Not reported Location Desc: Not reported

Direction Distance

**EDR ID Number** Elevation Site Database(s) **EPA ID Number** 

#### **BUDINGTON ESTATE (Continued)**

S105458832

**NOV Comments:** Not reported Not reported Release Desc:

1000, Heating Oil, PRIVATE, 1000 LUST: TANK REMOVAL, TO DO SOIL **Running Comments:** 

Work Performed: Not reported

CPCS:

Name: **BUDINGTON ESTATE** Address: 3 QUINTARD AVE

City, State, Zip: OLD GREENWICH, CT 06870

Site Type: LUST Lust Status code:

Lust Completed (DEP's significant hazard definition) Lust Status:

PTP Form: Not reported Program: Not reported

1000, Heating Oil, Private, 1000 Lust: Tank Removal, To Do Soil Comments:

Site Type Definition: Leaking Underground Storage Tanks Completed

80 **FIS RESIDENCE CT LUST** S102571289 CT CPCS NNW 11 PELL PLACE N/A

1/4-1/2 GREENWICH, CT 06830

0.357 mi. 1885 ft.

Relative: LUST: Higher Name:

FIS RESIDENCE Name 2: Not reported Actual: 11 PELL PLACE Address: 35 ft. Address 2: Not reported

> City,State,Zip: GREENWICH, CT 06830

LUST Case Id: 29566 Release Date: Not reported Not reported Site Case ID: Not reported Substance: Release Source: Not reported Release Cause: Not reported Release Identified: Not reported Case Number: Not reported Not reported Release Quantity:

Facility City Number: 57

Detail As of 06/2020:

Name: FIS RESIDENCE Name 2: Not reported 11 PELL PLACE Address: City, State, Zip: GREENWICH, CT 06830

Address 2: Not reported LUST Id: 1457 UST Facility Id: Not reported LUST Case Id: 29566 Lust Status: Investigation **Processing Status:** Not reported EPA Reportable: False Motor Fuel: False Diesel: False Gasoline: False Other: False Other Release: Not reported

MAP FINDINGS Map ID Direction

Distance Elevation Site

**EDR ID Number** Database(s) **EPA ID Number** 

### FIS RESIDENCE (Continued)

S102571289

No Release: False False Leak: False Tank: Piping: False Overfill: False Removal: False 04/22/1997 Incident Date: Entry Date: Not reported Site Case Id: Not reported UST Site Id: Not reported Cost Recovery Spill Case #: Not reported Old SITS Number: Not reported Case Log Id: Not reported Monthly Report Id:

UST Owner Id: Not reported LUST Owner Id: Not reported UST Event Id: 1456 Contact Info: Not reported

Contact EMail: Not reported Site Contact City, St, Zip: UNKNOWN 2nd Contact: Not reported 2nd Contact EMail: Not reported 2nd Contact Address: Not reported 2nd Contact City, St, Zip: UNKNOWN 2nd Contact Address 2: Not reported 2nd Contact City 2: Not reported 2nd Contact Phone Number: Not reported 2nd Contact Fax Number: Not reported 2nd Contact Type: Not reported

Facility City Num: 57

Site Contact: Not reported Site Contact Address: Not reported Site Contact Add 2: Not reported Site Contact City 2: Not reported Site Contact Phone: Not reported Site Contact Fax: Not reported Not reported Site Contact Type: Department Contact 1: Not reported Department Contact 2: Not reported Referral Source: Not reported Offsite Source: False Date Referred: Not reported Emergency: False Private Heating Fuel: True Commercial Heating Fuel: False Commercial HF < 2100 Gal.: False Commercial HF > 2100 Gal.: False Commercial HF - Size Unk: False No LUST Site: False Cost Recvry Prgm Candidate: False OCSRD Complete: False Follow Up Flag: False Alternate Water Supply: False Relocation: False Responsible Party: False Responsible EMail: Not reported

Not reported

Resp Party Name:

Direction Distance Elevation

n Site Database(s) EPA ID Number

### FIS RESIDENCE (Continued)

S102571289

**EDR ID Number** 

Resp Party Address: Not reported Not reported Resp Party City, St, Zip: Resp Party Town Number: UNKNOWN Resp Party Phone: Not reported Resp Party Fax: Not reported Resp Party Name 2: Not reported Resp Party Address 2: Not reported Resp Party Phone 2: Not reported Investigator Id: 28

Follow Update: Not reported Area Lextent: Not reported Annual Precipitation: Not reported Affected Population: Not reported Population Setting: Not reported **Ground Water Direction:** Not reported **Ground Water Gradient:** Not reported Hydro Basin: Not reported Drastic: Not reported Geo Setting: Not reported Ground Water Classification: Not reported Receptor: Not reported

Ground Water Flow Direction:

Ground Water Depth:

Areas Of Concern:

Free Product Inches:

Fund Date:

Fund Planned:

Not reported

Fund Planned: Fund Obligated: No Fund Outlayed: No Fund Judgment: No Fund Recovered: No Cellar Borings: False Install Micro Wells: False Ground Water Sample: False Soil Sample: False Soil Gas: False Site Inspect: False Soil Excavate: False Geo Probe: False Survey: False Potable Well Sample: False Sample MWS: False Ground Water Gauging: False Soil Venting: False Active: False

NOV Action: None NOV Issued: Not reported NOV Due: Not reported NOV Received: Not reported NOV Closed: Not reported NOV Disc Date: Not reported NOV Issued Date: Not reported NOV Compliance Sched: Not reported NOV Admin Order: Not reported NOV Referred To Aq: Not reported Stop All NOV Actions: False Release Invest Rpt: False

Direction Distance

**EDR ID Number** Elevation Site Database(s) **EPA ID Number** 

FIS RESIDENCE (Continued)

S102571289

DEP App Letter 1: False False Correct Action Plan: DEP App Letter 2: False Rem Sys Install: False Rem Sys Install Date: Not reported Closure Date: Not reported Rem Sys Monitoring Rpt: False Qrtly Gwater Mon Rpts: False Closure Reg Rpt: False **DEP Closure Letter:** False Referred To: Not reported Not reported No Wells: Not reported Lph Wells: User Stamp: Not reported Date Stamp: Not reported Correspondence: Not reported **Environmental Impact:** Not reported FollowUp: Not reported **GW Comments:** Not reported Location Desc: Not reported **NOV Comments:** Not reported Release Desc: Not reported **Running Comments:** Not reported Work Performed: Not reported

CPCS:

Name: FIS RESIDENCE Address: 11 PELL PLACE GREENWICH, CT 06830 City,State,Zip:

Site Type: LUST Lust Status code: 2

Lust Status: Investigation PTP Form: Not reported Not reported Program: Comments: Not reported

Site Type Definition: Leaking Underground Storage Tanks Investigation

K81 **BACON, MARGE CT LUST** S105458470 NW **58 WINTHROP DRIVE CT CPCS** N/A

BACON, MARGE

1/4-1/2 RIVERSIDE, CT 06878 0.384 mi.

2029 ft. Site 1 of 2 in cluster K

Relative: LUST: Higher Name:

Name 2: Not reported Actual: Address: **58 WINTHROP DRIVE** 78 ft.

> Address 2: Not reported

City, State, Zip: RIVERSIDE, CT 06878

LUST Case Id: 34099 Release Date: Not reported Site Case ID: 9803235 Substance: Not reported Release Source: Not reported Release Cause: Not reported Release Identified: Not reported

Distance Elevation Site

Site Database(s) EPA ID Number

### **BACON, MARGE (Continued)**

S105458470

**EDR ID Number** 

Case Number: Not reported Release Quantity: Not reported

Facility City Number: 57

Detail As of 06/2020:

Name: BACON, MARGE Name 2: Not reported

Address: 58 WINTHROP DRIVE City, State, Zip: RIVERSIDE, CT 06878

Address 2: Not reported
LUST Id: 5974
UST Facility Id: Not reported
LUST Case Id: 34099
Lust Status: Lust Completed
Processing Status: Not reported

EPA Reportable: False Motor Fuel: False Diesel: False Gasoline: False Other: False Other Release: Not reported No Release: False Leak: False Tank: False Piping: False Overfill: False Removal: False Incident Date: 05/26/1998 Entry Date: Not reported Site Case Id: 9803235

UST Site Id:

Cost Recovery Spill Case #:

Old SITS Number:

Case Log Id:

Not reported

Not reported

Not reported

Not reported

Monthly Report Id: 0

UST Owner Id: Not reported LUST Owner Id: Not reported

UST Event Id: 6089

Contact Info: Not reported Not reported Contact EMail: UNKNOWN Site Contact City, St, Zip: 2nd Contact: Not reported 2nd Contact EMail: Not reported 2nd Contact Address: Not reported UNKNOWN 2nd Contact City, St, Zip: 2nd Contact Address 2: Not reported 2nd Contact City 2: Not reported 2nd Contact Phone Number: Not reported 2nd Contact Fax Number: Not reported 2nd Contact Type: Not reported

Facility City Num: 57

Site Contact:

Not reported
Site Contact Address:
Not reported
Site Contact Add 2:
Not reported
Site Contact City 2:
Not reported
Site Contact Phone:
Not reported
Site Contact Fax:
Not reported
Site Contact Type:
Not reported

Distance Elevation Site

# BACON, MARGE (Continued)

S105458470

**EDR ID Number** 

**EPA ID Number** 

Department Contact 1: Not reported Department Contact 2: Not reported Referral Source: Not reported Offsite Source: False Date Referred: Not reported Emergency: False Private Heating Fuel: True Commercial Heating Fuel: False Commercial HF < 2100 Gal.: False Commercial HF > 2100 Gal.: False Commercial HF - Size Unk: False No LUST Site: False Cost Recvry Prgm Candidate: False OCSRD Complete: True Follow Up Flag: False Alternate Water Supply: False False Relocation: Responsible Party: False Responsible EMail: Not reported Resp Party Name: Not reported Resp Party Address: Not reported Resp Party City, St, Zip: Not reported Resp Party Town Number: UNKNOWN Resp Party Phone: Not reported Resp Party Fax: Not reported Resp Party Name 2: Not reported Resp Party Address 2: Not reported Resp Party Phone 2: Not reported Investigator Id: 35

Follow Update: Not reported Not reported Area Lextent: Annual Precipitation: Not reported Affected Population: Not reported Population Setting: Not reported **Ground Water Direction:** Not reported Ground Water Gradient: Not reported Hydro Basin: Not reported Drastic: Not reported Geo Setting: Not reported Ground Water Classification: Not reported Not reported Receptor:

Ground Water Flow Direction:

Ground Water Depth:

Areas Of Concern:

Free Product Inches:

Not reported

Not reported

Not reported

Not reported

Not reported

Not reported

Fund Planned: No Fund Obligated: No Fund Outlayed: No Fund Judgment: No Fund Recovered: No Cellar Borings: False Install Micro Wells: False Ground Water Sample: False Soil Sample: False Soil Gas: False Site Inspect: False

Direction Distance

Elevation Site Database(s) EPA ID Number

### **BACON, MARGE (Continued)**

S105458470

**EDR ID Number** 

Soil Excavate: False False Geo Probe: Survey: False Potable Well Sample: False Sample MWS: False Ground Water Gauging: False Soil Venting: False Active: False NOV Action: None NOV Issued: Not reported NOV Due: Not reported NOV Received: Not reported NOV Closed: Not reported NOV Disc Date: Not reported NOV Issued Date: Not reported NOV Compliance Sched: Not reported NOV Admin Order: Not reported NOV Referred To Aq: Not reported Stop All NOV Actions: False Release Invest Rpt: False DEP App Letter 1: False Correct Action Plan: False DEP App Letter 2: False Rem Sys Install: False Rem Sys Install Date: Not reported Closure Date: Not reported Rem Sys Monitoring Rpt: False **Qrtly Gwater Mon Rpts:** False Closure Req Rpt: False

**DEP Closure Letter:** False Referred To: Not reported No Wells: Not reported Lph Wells: Not reported User Stamp: Not reported Not reported Date Stamp: Correspondence: Not reported Environmental Impact: Not reported FollowUp: Not reported GW Comments: Not reported Location Desc: Not reported **NOV Comments:** Not reported Not reported Release Desc:

Running Comments: #2 FUEL OIL, , 550 LUST REMOVED, TANK HAD BEEN OUT OF SERVICE FOR

LAST ~15 YEARS, NO FREE OIL OR GROUNDWATER IN GRAVE

Work Performed: Not reported

CPCS:

Name: BACON, MARGE
Address: 58 WINTHROP DRIVE
City,State,Zip: RIVERSIDE, CT 06878

Site Type: LUST Lust Status code: 4

Lust Status: Lust Completed (DEP's significant hazard definition)

PTP Form: Not reported Program: Not reported

Comments: #2 Fuel Oil, , 550 Lust Removed, Tank Had Been Out Of Service For Last

Direction Distance

Distance Elevation Site EDR ID Number

Database(s) EPA ID Number

**BACON, MARGE (Continued)** 

S105458470

~15 Years, No Free Oil Or Groundwater In Grave

Site Type Definition: Leaking Underground Storage Tanks Completed

82 MR. & MRS. PHILLIPS CT LUST S105840246
WNW 2 WESSKUM WOOD RD CT CPCS N/A
1/4-1/2 RIVERSIDE, CT 06878

0.402 mi. 2120 ft.

Relative: LUST:

Higher Name: MR. & MRS. PHILLIPS
Actual: Name 2: Not reported

Actual:Name 2:Not reported84 ft.Address:2 WESSKUM WOOD RD

Address 2: Not reported

City, State, Zip: RIVERSIDE, CT 06878

LUST Case Id: 32779 Release Date: Not reported Site Case ID: 9700961 Substance: Not reported Release Source: Not reported Not reported Release Cause: Release Identified: Not reported Case Number: Not reported Release Quantity: Not reported

Facility City Number: 57

Detail As of 06/2020:

Name: MR. & MRS. PHILLIPS

Name 2: Not reported

Address: 2 WESSKUM WOOD RD City,State,Zip: RIVERSIDE, CT 06878

Address 2: Not reported
LUST Id: 4654
UST Facility Id: Not reported
LUST Case Id: 32779
Lust Status: Lust Completed

**Processing Status:** Not reported EPA Reportable: False Motor Fuel: False Diesel: False Gasoline: False Other: False Other Release: Not reported No Release: False Leak: False Tank: False Piping: False Overfill: False Removal: False Incident Date: 02/24/1997 Entry Date: Not reported 9700961 Site Case Id: UST Site Id: Not reported Not reported

Cost Recovery Spill Case #: Not reported
Old SITS Number: Not reported
Case Log Id: Not reported
Not reported
Not reported
Not reported

Monthly Report Id: 0

UST Owner Id: Not reported

Distance Elevation Site

Database(s)

Not reported

Not reported

Not reported

### MR. & MRS. PHILLIPS (Continued)

S105840246

**EDR ID Number** 

**EPA ID Number** 

LUST Owner Id: Not reported UST Event Id: 4762 Contact Info: Not reported Contact EMail: Not reported Site Contact City, St, Zip: UNKNOWN 2nd Contact: Not reported 2nd Contact EMail: Not reported 2nd Contact Address: Not reported 2nd Contact City,St,Zip: UNKNOWN 2nd Contact Address 2: Not reported 2nd Contact City 2: Not reported 2nd Contact Phone Number: Not reported 2nd Contact Fax Number: Not reported 2nd Contact Type: Not reported Facility City Num: Site Contact: Not reported Site Contact Address: Not reported Site Contact Add 2: Not reported Site Contact City 2: Not reported Site Contact Phone: Not reported Site Contact Fax: Not reported Site Contact Type: Not reported Department Contact 1: Not reported Department Contact 2: Not reported Referral Source: Not reported Offsite Source: False Date Referred: Not reported Emergency: False Private Heating Fuel: True Commercial Heating Fuel: False Commercial HF < 2100 Gal.: False Commercial HF > 2100 Gal.: False Commercial HF - Size Unk: False No LUST Site: False Cost Recvry Prgm Candidate: False OCSRD Complete: True Follow Up Flag: False Alternate Water Supply: False Relocation: False Responsible Party: False Responsible EMail: Not reported Resp Party Name: Not reported Resp Party Address: Not reported Resp Party City, St, Zip: Not reported Resp Party Town Number: UNKNOWN Resp Party Phone: Not reported Resp Party Fax: Not reported Resp Party Name 2: Not reported Resp Party Address 2: Not reported Resp Party Phone 2: Not reported Investigator Id: 28 Follow Update: Not reported Not reported Area Lextent: Annual Precipitation: Not reported

Affected Population:

**Ground Water Direction:** 

Population Setting:

Distance Elevation Site

e Database(s) EPA ID Number

### MR. & MRS. PHILLIPS (Continued)

S105840246

**EDR ID Number** 

Ground Water Gradient: Not reported Not reported Hydro Basin: Drastic: Not reported Geo Setting: Not reported **Ground Water Classification:** Not reported Not reported Receptor: Not reported **Ground Water Flow Direction:** Ground Water Depth: Not reported Areas Of Concern: Not reported Free Product Inches: Not reported Fund Date: Not reported Fund Planned: No Fund Obligated: No Fund Outlayed: No

Fund Judgment: No Fund Recovered: No False Cellar Borings: Install Micro Wells: False Ground Water Sample: False Soil Sample: False Soil Gas: False Site Inspect: False Soil Excavate: False Geo Probe: False Survey: False Potable Well Sample: False Sample MWS: False **Ground Water Gauging:** False Soil Venting: False False Active: NOV Action: None NOV Issued: Not reported NOV Due: Not reported NOV Received: Not reported Not reported NOV Closed: NOV Disc Date: Not reported NOV Issued Date: Not reported NOV Compliance Sched: Not reported

Stop All NOV Actions: False Release Invest Rpt: False DEP App Letter 1: False Correct Action Plan: False DEP App Letter 2: False Rem Sys Install: False Rem Sys Install Date: Not reported Closure Date: Not reported Rem Sys Monitoring Rpt: False **Qrtly Gwater Mon Rpts:** False Closure Reg Rpt: False **DEP Closure Letter:** False Referred To:

Not reported

Not reported

NOV Admin Order:

NOV Referred To Ag:

Referred To: Not reported No Wells: Not reported Lph Wells: Not reported User Stamp: Not reported Date Stamp: Not reported

Direction Distance

**EDR ID Number** Elevation Site Database(s) **EPA ID Number** 

MR. & MRS. PHILLIPS (Continued)

S105840246

**CT LUST** 

CT CPCS

S110775372

N/A

Correspondence: Not reported Not reported **Environmental Impact:** FollowUp: Not reported GW Comments: Not reported Location Desc: Not reported Not reported **NOV Comments:** Not reported Release Desc:

**Running Comments:** #2 HEATING OIL, , pulled 550 lust...contaminated soil to be removed -

homeowner refusing to address contamination

Work Performed: Not reported

CPCS:

Name: MR. & MRS. PHILLIPS Address: 2 WESSKUM WOOD RD City,State,Zip: RIVERSIDE, CT 06878

Site Type: LUST Lust Status code:

Lust Status: Lust Completed (DEP's significant hazard definition)

PTP Form: Not reported Not reported Program:

Comments: #2 Heating Oil, , Pulled 550 Lust...contaminated Soil To Be Removed -

Homeowner Refusing To Address Contamination

Site Type Definition: Leaking Underground Storage Tanks Completed

83 **FISS** NNW

LUST:

1/4-1/2 0.405 mi. 2136 ft.

Relative:

Higher

11 PELL PL RIVERSIDE RIVERSIDE, CT 06878

> **FISS** Name: Name 2: Not reported

Actual: Address: 11 PELL PL RIVERSIDE 64 ft.

Address 2: Not reported

RIVERSIDE, CT 06878 City, State, Zip:

LUST Case Id: 32902 Release Date: Not reported Site Case ID: 9701968 Substance: Not reported Release Source: Not reported Release Cause: Not reported Release Identified: Not reported Case Number: Not reported Release Quantity: Not reported

Facility City Number: 57

Detail As of 06/2020:

Name: **FISS** Name 2: Not reported

11 PELL PL RIVERSIDE Address: City,State,Zip: RIVERSIDE, CT 06878

Address 2: Not reported LUST Id: 4777 UST Facility Id: Not reported LUST Case Id: 32902

Lust Status: Lust Completed

MAP FINDINGS Map ID Direction

Distance Elevation

Site Database(s) **EPA ID Number** 

FISS (Continued) S110775372

**Processing Status:** Not reported EPA Reportable: False Motor Fuel: False Diesel: False Gasoline: False Other: False Other Release: Not reported No Release: False Leak: False Tank: False Piping: False Overfill: False Removal: False Incident Date: 04/22/1997 Entry Date: Not reported 9701968 Site Case Id: Not reported UST Site Id: Cost Recovery Spill Case #: Not reported Old SITS Number: Not reported Not reported Case Log Id:

Monthly Report Id:

UST Owner Id: Not reported LUST Owner Id: Not reported UST Event Id: 4886 Contact Info: Not reported Contact EMail: Not reported UNKNOWN Site Contact City, St, Zip: 2nd Contact: Not reported 2nd Contact EMail: Not reported 2nd Contact Address: Not reported 2nd Contact City, St, Zip: UNKNOWN 2nd Contact Address 2: Not reported 2nd Contact City 2: Not reported 2nd Contact Phone Number: Not reported

Facility City Num: 57

2nd Contact Fax Number:

2nd Contact Type:

Site Contact: Not reported Site Contact Address: Not reported Site Contact Add 2: Not reported Site Contact City 2: Not reported Site Contact Phone: Not reported Site Contact Fax: Not reported Not reported Site Contact Type: Department Contact 1: Not reported Department Contact 2: Not reported Referral Source: Not reported Offsite Source: False

Not reported

Not reported

Date Referred: Not reported

False Emergency: Private Heating Fuel: True Commercial Heating Fuel: False Commercial HF < 2100 Gal.: False Commercial HF > 2100 Gal.: False Commercial HF - Size Unk: False No LUST Site: False Cost Recvry Prgm Candidate: False

Direction Distance Elevation

tion Site Database(s) EPA ID Number

FISS (Continued) S110775372

Not reported

Not reported

Not reported

OCSRD Complete: True Follow Up Flag: False Alternate Water Supply: False Relocation: False Responsible Party: False Not reported Responsible EMail: Resp Party Name: Not reported Resp Party Address: Not reported Resp Party City, St, Zip: Not reported Resp Party Town Number: UNKNOWN Resp Party Phone: Not reported Resp Party Fax: Not reported

Investigator Id: 28

Resp Party Name 2:

Resp Party Phone 2:

Resp Party Address 2:

Follow Update: Not reported Area Lextent: Not reported Annual Precipitation: Not reported Affected Population: Not reported Population Setting: Not reported **Ground Water Direction:** Not reported Ground Water Gradient: Not reported Hydro Basin: Not reported Drastic: Not reported Geo Setting: Not reported **Ground Water Classification:** Not reported Receptor: Not reported **Ground Water Flow Direction:** Not reported Ground Water Depth: Not reported Not reported Areas Of Concern: Free Product Inches: Not reported Fund Date: Not reported

Fund Planned: No Fund Obligated: No Fund Outlayed: No Fund Judgment: No Fund Recovered: No Cellar Borings: False Install Micro Wells: False Ground Water Sample: False Soil Sample: False Soil Gas: False Site Inspect: False Soil Excavate: False Geo Probe: False Survey: False Potable Well Sample: False Sample MWS: False Ground Water Gauging: False Soil Venting: False Active: False NOV Action: None NOV Issued: Not reported

NOV Issued: Not reported NOV Due: Not reported NOV Received: Not reported NOV Closed: Not reported

Direction Distance

Elevation Site Database(s) EPA ID Number

FISS (Continued) S110775372

NOV Disc Date: Not reported NOV Issued Date: Not reported NOV Compliance Sched: Not reported NOV Admin Order: Not reported NOV Referred To Ag: Not reported Stop All NOV Actions: False Release Invest Rpt: False DEP App Letter 1: False Correct Action Plan: False DEP App Letter 2: False Rem Sys Install: False Rem Sys Install Date: Not reported Closure Date: Not reported Rem Sys Monitoring Rpt: False **Qrtly Gwater Mon Rpts:** False Closure Req Rpt: False **DEP Closure Letter:** False Referred To: Not reported No Wells: Not reported Lph Wells: Not reported User Stamp: Not reported Date Stamp: Not reported Not reported Correspondence: **Environmental Impact:** Not reported FollowUp: Not reported GW Comments: Not reported Location Desc: Not reported

NOV Comments: Not reported
Release Desc: Not reported
Running Comments: #2 HEATING OIL, , tank and soil removal 11,500ppm tph

Work Performed: Not reported

CPCS:

Name: FISS

Address: 11 PELL PL RIVERSIDE City,State,Zip: RIVERSIDE, CT 06878

Site Type: LUST

Lust Status code: 4

Lust Status: Lust Completed (DEP's significant hazard definition)

PTP Form: Not reported Program: Not reported

Comments: #2 Heating Oil, , Tank And Soil Removal 11,500ppm Tph Site Type Definition: Leaking Underground Storage Tanks Completed

K84 ROGERS, RAY CT LUST S105458471

NNW 61 WINTHROP DRIVE 1/4-1/2 RIVERSIDE, CT 06878

0.408 mi.

2153 ft. Site 2 of 2 in cluster K

Relative: LUST:

 Higher
 Name:
 ROGERS, RAY

 Actual:
 Name 2:
 Not reported

 81 ft.
 Address:
 61 WINTHROP DRIVE

Address 2: Not reported

City,State,Zip: RIVERSIDE, CT 06878

N/A

CT CPCS

Distance Elevation

on Site Database(s) EPA ID Number

### ROGERS, RAY (Continued)

S105458471

**EDR ID Number** 

LUST Case Id: 34100 Not reported Release Date: 9803236 Site Case ID: Substance: Not reported Release Source: Not reported Release Cause: Not reported Release Identified: Not reported Case Number: Not reported Release Quantity: Not reported

Facility City Number: 57

Detail As of 06/2020:

Name: ROGERS, RAY
Name 2: Not reported

Address: 61 WINTHROP DRIVE City, State, Zip: RIVERSIDE, CT 06878

Address 2: Not reported
LUST Id: 5975
UST Facility Id: Not reported
LUST Case Id: 34100
Lust Status: Lust Completed

**Processing Status:** Not reported EPA Reportable: False Motor Fuel: False Diesel: False Gasoline: False Other: False Other Release: Not reported No Release: False Leak: False False Tank: Piping: False Overfill: False Removal: False Incident Date: 05/26/1998 Not reported Entry Date: 9803236 Site Case Id: UST Site Id: Not reported Cost Recovery Spill Case #: Not reported Old SITS Number: Not reported Not reported Case Log Id:

Monthly Report Id: 0

UST Owner Id:

LUST Owner Id:

Not reported

Not reported

UST Event Id:

6090

Contact Info: Not reported Not reported Contact EMail: UNKNOWN Site Contact City, St, Zip: Not reported 2nd Contact: 2nd Contact EMail: Not reported Not reported 2nd Contact Address: 2nd Contact City, St, Zip: UNKNOWN 2nd Contact Address 2: Not reported 2nd Contact City 2: Not reported 2nd Contact Phone Number: Not reported 2nd Contact Fax Number: Not reported 2nd Contact Type: Not reported

Facility City Num: 57

MAP FINDINGS Map ID Direction

Distance Elevation Site

Database(s) **EPA ID Number** 

#### ROGERS, RAY (Continued)

S105458471

**EDR ID Number** 

Site Contact: Not reported Site Contact Address: Not reported Site Contact Add 2: Not reported Site Contact City 2: Not reported Site Contact Phone: Not reported Site Contact Fax: Not reported Not reported Site Contact Type: Department Contact 1: Not reported Department Contact 2: Not reported Referral Source: Not reported Offsite Source: False Date Referred: Not reported Emergency: False Private Heating Fuel: True Commercial Heating Fuel: False Commercial HF < 2100 Gal.: False Commercial HF > 2100 Gal.: False Commercial HF - Size Unk: False No LUST Site: False Cost Recvry Prgm Candidate: False OCSRD Complete: True Follow Up Flag: False Alternate Water Supply: False Relocation: False Responsible Party: False Responsible EMail: Not reported Resp Party Name: Not reported Resp Party Address: Not reported Resp Party City, St, Zip: Not reported

UNKNOWN Resp Party Town Number: Resp Party Phone: Not reported Resp Party Fax: Not reported Resp Party Name 2: Not reported Resp Party Address 2: Not reported Resp Party Phone 2: Not reported

Investigator Id: 35

Follow Update: Not reported Area Lextent: Not reported Annual Precipitation: Not reported Affected Population: Not reported Population Setting: Not reported Ground Water Direction: Not reported **Ground Water Gradient:** Not reported Hydro Basin: Not reported Drastic: Not reported Geo Setting: Not reported Ground Water Classification: Not reported Receptor: Not reported **Ground Water Flow Direction:** Not reported Not reported Ground Water Depth: Areas Of Concern: Not reported Free Product Inches: Not reported Not reported Fund Date:

Fund Planned: No Fund Obligated: No Fund Outlaved: No Fund Judgment: No

Direction Distance

Elevation Site Database(s) EPA ID Number

ROGERS, RAY (Continued) S105458471

Fund Recovered: No False Cellar Borings: Install Micro Wells: False Ground Water Sample: False Soil Sample: False Soil Gas: False Site Inspect: False Soil Excavate: False Geo Probe: False Survey: False Potable Well Sample: False Sample MWS: False Ground Water Gauging: False Soil Venting: False Active: False NOV Action: None NOV Issued: Not reported NOV Due: Not reported NOV Received: Not reported NOV Closed: Not reported NOV Disc Date: Not reported NOV Issued Date: Not reported NOV Compliance Sched: Not reported NOV Admin Order: Not reported NOV Referred To Ag: Not reported Stop All NOV Actions: False Release Invest Rpt: False DEP App Letter 1: False Correct Action Plan: False DEP App Letter 2: False Rem Sys Install: False Rem Sys Install Date: Not reported Closure Date: Not reported Rem Sys Monitoring Rpt: False **Qrtly Gwater Mon Rpts:** False Closure Req Rpt: False DEP Closure Letter: False Referred To: Not reported No Wells: Not reported Lph Wells: Not reported User Stamp: Not reported Date Stamp: Not reported Correspondence: Not reported Not reported **Environmental Impact:** Not reported FollowUp: GW Comments: Not reported Location Desc: Not reported **NOV Comments:** Not reported

Running Comments: #2 FUEL OIL, , 550 LUST REMOVED, TANK WAS OUT OF SERVICE FOR LAST 25

Not reported

YAERS, NO FREE OIL OR GROUNDWATER

Work Performed: Not reported

CPCS:

Release Desc:

Name: ROGERS, RAY Address: 61 WINTHROP DRIVE

Direction Distance

Distance Elevation Site EDR ID Number

EDR ID Number

EPA ID Number

ROGERS, RAY (Continued) S105458471

City, State, Zip: RIVERSIDE, CT 06878

Site Type: LUST Lust Status code: 4

Lust Status: Lust Completed (DEP's significant hazard definition)

PTP Form: Not reported Program: Not reported

Comments: #2 Fuel Oil, , 550 Lust Removed, Tank Was Out Of Service For Last 25

Yaers, No Free Oil Or Groundwater

Site Type Definition: Leaking Underground Storage Tanks Completed

85 INNIS ARDEN GOLF CT LUST S100827204
ESE TOMACK AVE. CT CPCS N/A

1/4-1/2 STAMFORD, CT 06904

0.474 mi. 2502 ft.

**Relative:** LUST: Higher Name:

Actual: 25 ft. Name: Not reported
Name 2: Not reported
Address: 120 TOMACK AVENUE

Address 2: Not reported

City,State,Zip: STAMFORD, CT
LUST Case Id: 29806
Release Date: 04/24/1990
Site Case ID: N/A
Substance: Gasoline
Release Source: Piping

Release Cause: Corrosion
Release Identified: Removal/Closure
Case Number: Unknown
Release Quantity: Unknown
Facility City Number: Not reported

Detail As of 06/2020:

Entry Date:

Name: INNIS ARDEN GOLF Name 2: Not reported

Address: 120 TOMACK AVENUE
City, State, Zip: STAMFORD, CT 06870

Address 2: Not reported LUST Id: 1697
UST Facility Id: Not reported LUST Case Id: 29806

Lust Status: Lust Completed Processing Status: Not reported EPA Reportable: True

Motor Fuel: True Diesel: False Gasoline: True Other: False Other Release: Not reported No Release: False Leak: False Tank: True Piping: False Overfill: False Removal: True 04/24/1990 Incident Date:

Not reported

MAP FINDINGS Map ID Direction

Distance Elevation

Site Database(s) **EPA ID Number** 

Not reported

False

# **INNIS ARDEN GOLF (Continued)**

2nd Contact City 2:

S100827204

**EDR ID Number** 

Site Case Id: Not reported UST Site Id: Not reported Cost Recovery Spill Case #: Not reported Old SITS Number: Not reported Case Log Id: Not reported Monthly Report Id:

UST Owner Id: Not reported LUST Owner Id: Not reported UST Event Id: 1696 Contact Info: Not reported Contact EMail: Not reported UNKNOWN Site Contact City, St, Zip: 2nd Contact: Not reported 2nd Contact EMail: Not reported 2nd Contact Address: Not reported UNKNOWN 2nd Contact City, St, Zip: 2nd Contact Address 2: Not reported

2nd Contact Phone Number: Not reported 2nd Contact Fax Number: Not reported 2nd Contact Type: Not reported

Facility City Num: 135

Site Contact: Not reported Site Contact Address: Not reported Site Contact Add 2: Not reported Site Contact City 2: Not reported Site Contact Phone: Not reported Site Contact Fax: Not reported Site Contact Type: Not reported Department Contact 1: Not reported Department Contact 2: Not reported Referral Source: Not reported Offsite Source: False Date Referred: Not reported Emergency: False Private Heating Fuel: True Commercial Heating Fuel: False Commercial HF < 2100 Gal.: False

Commercial HF - Size Unk: False No LUST Site: False Cost Recvry Prgm Candidate: False OCSRD Complete: False Follow Up Flag: False Alternate Water Supply: False Relocation: False Responsible Party: False Responsible EMail: Not reported

Commercial HF > 2100 Gal.:

Resp Party Name: Innis Arden Golf Resp Party Address: 120 Tomack Avenue Resp Party City, St, Zip: Stamford, CT 06870

Resp Party Town Number: Resp Party Phone: 2036376950 Resp Party Fax: Not reported Resp Party Name 2: Not reported Resp Party Address 2: Not reported Resp Party Phone 2: Not reported

Distance Elevation Site

Database(s)

EDR ID Number EPA ID Number

#### **INNIS ARDEN GOLF (Continued)**

S100827204

Investigator Id: 28

Not reported Follow Update: Not reported Area Lextent: Annual Precipitation: Not reported Affected Population: Not reported Population Setting: Not reported Ground Water Direction: Not reported **Ground Water Gradient:** Not reported Hydro Basin: Not reported Drastic: Not reported Geo Setting: Not reported

Ground Water Classification: GA

Receptor: Not reported
Ground Water Flow Direction: Not reported
Ground Water Depth: Not reported
Areas Of Concern: Not reported
Free Product Inches: Not reported
Fund Date: Not reported

Fund Planned: No Fund Obligated: No Fund Outlayed: No Fund Judgment: No Fund Recovered: No Cellar Borings: False Install Micro Wells: False Ground Water Sample: False Soil Sample: True Soil Gas: False Site Inspect: False Soil Excavate: True Geo Probe: False Survey: False Potable Well Sample: False Sample MWS: False Ground Water Gauging: False False Soil Venting: Active: False NOV Action: None NOV Issued: Not reported NOV Due: Not reported NOV Received: Not reported NOV Closed: Not reported NOV Disc Date: NOV Issued Date:

Not reported Not reported NOV Compliance Sched: Not reported NOV Admin Order: Not reported NOV Referred To Ag: Not reported Stop All NOV Actions: False Release Invest Rpt: False DEP App Letter 1: False Correct Action Plan: False DEP App Letter 2: False Rem Sys Install: False Rem Sys Install Date: Not reported Closure Date: Not reported Rem Svs Monitoring Rpt: False

False

**Qrtly Gwater Mon Rpts:** 

Direction Distance

**EDR ID Number** Elevation Site Database(s) **EPA ID Number** 

#### **INNIS ARDEN GOLF (Continued)**

S100827204

Closure Req Rpt: False **DEP Closure Letter:** False Referred To: Not reported No Wells: Not reported Lph Wells: Not reported

User Stamp: Allison Forrest/ForrestA

04/20/2012 Date Stamp: Correspondence: Not reported Environmental Impact: Not reported FollowUp: Not reported **GW Comments:** Not reported Location Desc: Not reported Not reported **NOV Comments:** Release Desc: Not reported **Running Comments:** Spills Files Work Performed: Not reported

CPCS:

INNIS ARDEN GOLF Name: Address: TOMACK AVE. City,State,Zip: STAMFORD, CT 06904

Site Type: LUST Lust Status code:

Lust Status: Investigation PTP Form: Not reported Program: Not reported

Comments: Should Be Registered Facility

Site Type Definition: Leaking Underground Storage Tanks Investigation

STREET RESIDENCE

STREET RESIDENCE 86 SW **25 TOWER ROAD** 1/4-1/2 RIVERSIDE, CT

CT LUST \$109377405 N/A

0.491 mi. 2594 ft.

LUST: Relative: Higher Name:

Name 2: Not reported Actual: Address: 25 TOWER ROAD 55 ft. Address 2: Not reported RIVERSIDE, CT City,State,Zip:

LUST Case Id: 49386 Release Date: Not reported Site Case ID: 200805589 Substance: Not reported Release Source: Not reported Release Cause: Not reported Release Identified: Not reported Case Number: Not reported Release Quantity: Not reported

Facility City Number:

Detail As of 06/2020:

Name: STREET RESIDENCE Name 2: Not reported 25 TOWER ROAD Address: City,State,Zip: RIVERSIDE, CT

Distance Elevation Site

ite Database(s) EPA ID Number

# STREET RESIDENCE (Continued)

S109377405

**EDR ID Number** 

Address 2: Not reported LUST Id: UST Facility Id: n LUST Case Id: 49386 Lust Status: Pending **Processing Status:** Not reported EPA Reportable: False Motor Fuel: False Diesel: False Gasoline: False Other: False Not reported Other Release: No Release: False Leak: False Tank: True Piping: False Overfill: False Removal: True Incident Date: 09/04/2008 01/06/2009 Entry Date: Site Case Id: 200805589 0

 UST Site Id:
 0

 Cost Recovery Spill Case #:
 0

 Old SITS Number:
 0

 Case Log Id:
 0

 Monthly Report Id:
 0

 UST Owner Id:
 0

LUST Owner Id: Not reported

UST Event Id:

Contact Info: Not reported Not reported Contact EMail: Site Contact City, St, Zip: 103, CT 06850 2nd Contact: Not reported 2nd Contact EMail: Not reported Not reported 2nd Contact Address: 2nd Contact City, St, Zip: UNKNOWN 2nd Contact Address 2: Not reported 2nd Contact City 2: Not reported 2nd Contact Phone Number: Not reported 2nd Contact Fax Number: Not reported 2nd Contact Type: Not reported

Facility City Num: 57

Site Contact: Mike Zubarev (Brooks Environmental)

Site Contact Address: 9 Isaac Street Not reported Site Contact Add 2: Site Contact City 2: Norwalk Site Contact Phone: 2038539792 2038530273 Site Contact Fax: Site Contact Type: Not reported Department Contact 1: Not reported Department Contact 2: Not reported Referral Source: Not reported Offsite Source: False Date Referred: Not reported Emergency: False Private Heating Fuel: True Commercial Heating Fuel: False

Distance
Elevation Site Database(s)

Riverside, CT

STREET RESIDENCE (Continued)

Resp Party City, St, Zip:

S109377405

**EDR ID Number** 

**EPA ID Number** 

Commercial HF < 2100 Gal.: False Commercial HF > 2100 Gal.: False Commercial HF - Size Unk: False No LUST Site: True Cost Recvry Prgm Candidate: False OCSRD Complete: False Follow Up Flag: False Alternate Water Supply: False False Relocation: Responsible Party: False Responsible EMail: Not reported Resp Party Name: Valerie Street Resp Party Address: 25 Tower Road

Resp Party Town Number: 57

Resp Party Phone:
Resp Party Fax:
Resp Party Name 2:
Resp Party Address 2:
Resp Party Phone 2:
Not reported
Not reported
Not reported
Not reported
Not reported

Investigator Id: 0

Follow Update: Not reported Not reported Area Lextent: Annual Precipitation: Not reported Affected Population: Not reported Population Setting: Not reported **Ground Water Direction:** Not reported **Ground Water Gradient:** Not reported Hydro Basin: Not reported Drastic: Not reported Geo Setting: Not reported

Ground Water Classification: GA

Receptor: Not reported Ground Water Flow Direction: Not reported Ground Water Depth: Not reported Areas Of Concern: Not reported

Free Product Inches: 0

Fund Date: Not reported

Fund Planned: No Fund Obligated: No Fund Outlayed: No Fund Judgment: No Fund Recovered: No Cellar Borings: False Install Micro Wells: False Ground Water Sample: False Soil Sample: False Soil Gas: False Site Inspect: False False Soil Excavate: Geo Probe: False Survey: False Potable Well Sample: False Sample MWS: False Ground Water Gauging: False Soil Venting: False Active: True

Direction Distance

**EDR ID Number** Elevation Site Database(s) **EPA ID Number** 

# STREET RESIDENCE (Continued)

S109377405

NOV Action: None NOV Issued: Not reported NOV Due: Not reported NOV Received: Not reported NOV Closed: Not reported NOV Disc Date: Not reported Not reported NOV Issued Date: NOV Compliance Sched: Not reported NOV Admin Order: Not reported NOV Referred To Ag: Not reported Stop All NOV Actions: False Release Invest Rpt: False DEP App Letter 1: False Correct Action Plan: False DEP App Letter 2: False Rem Sys Install: False Rem Sys Install Date: Not reported Closure Date: Not reported Rem Sys Monitoring Rpt: False **Qrtly Gwater Mon Rpts:** False Closure Req Rpt: False **DEP Closure Letter:** False Referred To: Not reported No Wells: 0

Lph Wells:

User Stamp: Allison Forrest/aforrest

Date Stamp: 01/06/2009 Correspondence: Not reported **Environmental Impact:** Not reported FollowUp: Not reported GW Comments: Not reported Location Desc: Not reported **NOV Comments:** Not reported Release Desc: Not reported

Nonregulated LUST cases (Spills files):2008-05589 (heating fuel, UST **Running Comments:** 

removal)

Work Performed: Not reported

87 E. J. GAISSER INC **ENE 49 LIBERTY PLACE** 1/2-1

0.979 mi. 5167 ft.

Relative: Higher Actual:

CORRACTS STAMFORD, CT 06904 **RCRA-TSDF CT SDADB CT SPILLS RCRA NonGen / NLR** 

2020 COR ACTION ICIS **FINDS** 67 ft. **NJ MANIFEST** 

SEMS Archive:

0102394 Site ID: EPA ID: CTD049595754 Name: E. J. GAISSER INC Address: 49 LIBERTY PLACE

Address 2: Not reported

City,State,Zip: STAMFORD, CT 06904

Cong District: 04 1000386210

CTD049595754

SEMS-ARCHIVE

Direction Distance

**EDR ID Number** Elevation Site Database(s) **EPA ID Number** 

# E. J. GAISSER INC (Continued)

1000386210

FIPS Code: 09001 FF: Ν

NPL: Not on the NPL

Non NPL Status: Deferred to RCRA (Subtitle C)

SEMS Archive Detail:

01 Region: Site ID: 0102394 EPA ID: CTD049595754 Site Name: E. J. GAISSER INC

NPL: Ν FF: Ν OU: 00 Action Code: ٧S **ARCH SITE** Action Name:

SEQ:

Start Date: Not reported 1996-01-25 05:00:00 Finish Date: Qual: Not reported **Current Action Lead:** EPA Perf In-Hse

01 Region: Site ID: 0102394 EPA ID: CTD049595754 E. J. GAISSER INC Site Name:

NPL: Ν FF: Ν OU: 00 Action Code: DS DISCVRY Action Name:

SEQ:

Start Date: 1991-07-26 04:00:00 Finish Date: 1991-07-26 04:00:00 Qual: Not reported **Current Action Lead: EPA Perf** 

Region: 01 Site ID: 0102394 EPA ID: CTD049595754 E. J. GAISSER INC Site Name:

NPL: Ν FF: Ν OU: 00 Action Code: PΑ Action Name: PΑ SEQ:

Start Date: Not reported 1992-08-17 04:00:00 Finish Date:

D Qual: **Current Action Lead: EPA Perf** 

CORRACTS:

GAISSER E J INC Name: 49 LIBERTY PL Address: Address 2: Not reported EPA ID: CTD049595754

Direction Distance

**EDR ID Number** Elevation Site Database(s) **EPA ID Number** 

# E. J. GAISSER INC (Continued)

1000386210

Area Name: **ENTIRE FACILITY** 

RFA COMPLETED-ASSESSMENT WAS A PA-PLUS Corrective Action:

Actual Date: 19920817 Air Release Indicator: Not reported Groundwater Release Indicator: Not reported Soil Release Indicator: Not reported Not reported Surface Water Release Indicator:

Name: GAISSER E J INC Address: 49 LIBERTY PL Address 2: Not reported EPA ID: CTD049595754 **ENTIRE FACILITY** Area Name:

Corrective Action: CA PRIORITIZATION-MEDIUM CA PRIORITY

Actual Date: 19920902 Air Release Indicator: Not reported Groundwater Release Indicator: Not reported Soil Release Indicator: Not reported Surface Water Release Indicator: Not reported

Name: GAISSER E J INC Address: 49 LIBERTY PL Address 2: Not reported EPA ID: CTD049595754 **ENTIRE FACILITY** Area Name: Corrective Action: REMEDY DECISION Actual Date: 20110921 Air Release Indicator: Not reported Groundwater Release Indicator: Not reported Soil Release Indicator: Not reported Surface Water Release Indicator: Not reported

Name: GAISSER E J INC Address: 49 LIBERTY PL Address 2: Not reported EPA ID: CTD049595754 Area Name: **ENTIRE FACILITY** 

Corrective Action: REMEDY CONSTRUCTION-REMEDY CONSTRUCTED

Actual Date: 20110921 Air Release Indicator: Not reported Groundwater Release Indicator: Not reported Soil Release Indicator: Not reported Surface Water Release Indicator: Not reported

GAISSER E J INC Name: Address: 49 LIBERTY PL Address 2: Not reported EPA ID: CTD049595754 Area Name: **ENTIRE FACILITY** 

Corrective Action: HUMAN EXPOSURES CONTROLLED DETERMINATION-YES, APPLICABLE AS OF THIS

DATE

Actual Date: 20120223 Air Release Indicator: Not reported Groundwater Release Indicator: Not reported Soil Release Indicator: Not reported Surface Water Release Indicator: Not reported

Direction Distance

**EDR ID Number** Elevation Site Database(s) **EPA ID Number** 

# E. J. GAISSER INC (Continued)

1000386210

Name: GAISSER E J INC Address: 49 LIBERTY PL Address 2: Not reported EPA ID: CTD049595754 Area Name: **ENTIRE FACILITY** 

RELEASE TO GW CONTROLLED DETERMINATION-YES, APPLICABLE AS OF THIS DATE Corrective Action:

Actual Date: 20120223 Air Release Indicator: Not reported Groundwater Release Indicator: Not reported Soil Release Indicator: Not reported Surface Water Release Indicator: Not reported

Name: GAISSER E J INC Address: 49 LIBERTY PL Address 2: Not reported FPA ID: CTD049595754 Area Name: **ENTIRE FACILITY** 

Corrective Action: READY FOR ANTICIPATED USE DETERMINATION - READY FOR ANTICIPATED USE

Actual Date: 20210930 Air Release Indicator: Not reported Groundwater Release Indicator: Not reported Soil Release Indicator: Not reported Surface Water Release Indicator: Not reported

GAISSER E J INC Name: 49 LIBERTY PL Address: Address 2: Not reported EPA ID: CTD049595754 Area Name: **ENTIRE FACILITY** 

CA PERFORMANCE STANDARDS ATTAINED - NO CONTROLS NECESSARY Corrective Action:

Actual Date: 20220324 Air Release Indicator: Not reported Groundwater Release Indicator: Not reported Soil Release Indicator: Not reported Surface Water Release Indicator: Not reported

RCRA TSDF:

Treatment Storage and Disposal Type: Storage Full Enforcement Universe: Not reported

Corrective Action Workload Universe: Yes

Permit Renewals Workload Universe: Not reported Permit Workload Universe: Not reported Permit Progress Universe: Storage Post-Closure Workload Universe: Not reported Closure Workload Universe: Not reported Operating TSDF Universe: Not reported

Commercial TSD Indicator: No

Active Site Fed-Reg Treatment Storage and Disposal Facility: Not reported Active Site Converter Treatment storage and Disposal Facility: Not reported Active Site State-Reg Treatment Storage and Disposal Facility: Not reported

TSDFs Potentially Subject to CA Under 3004 (u)/(v) Universe: No TSDFs Only Subject to CA under Discretionary Auth Universe: Yes

Site Discovery and Assessment:

Facility ID: 1235

Direction Distance Elevation

n Site Database(s) EPA ID Number

# E. J. GAISSER INC (Continued)

1000386210

**EDR ID Number** 

Rem Master ID: 487 PTP Id: Not reported WPC Number: Not reported Postal District: Not reported Latitude: 41.0342 -73.5506 Longitude: Lat/Long Determined By: UNK Ground Water Quality Classification: GB Surface Water Quality Classification:

Waste Type: CHLR VOC, NCHLR VOC Disposal: SPILL/DUMP, UST

Sample Data Available:

Updated By:

Update Program:

Updated:

Updated:

Updated:

Updated:

Updated:

Updated:

Updated:

Updated:

Not reported

Duplicate:

False

#### SDA Federal:

EPA CERCLIS Id: Not reported Number EPA RCRIS Id: Not reported Site on EPA's CERCLIS: True Site Archived from CERCLIS: False Archive Date: Not reported EPA's Removal at Site: False Deferred to another EPA Program: True EPA Env Priority Initiative Site: True Federal Facility: False Site on EPA's National Priority List: False Part of an NPL site: False **TSDF** RCRA Generator Status: **RCRA Permit Status:** Not reported

#### SDA Referral:

Referral Id: 1168 **CERCLIS** Source of referral: 4/2/1992 Date Received: Staff Assigned: Not reported Remediation Program: Not reported Date dt\_assigned: Not reported Remediation Complete Approved DEP/Verified by LEP: Not reported Outcome: Not reported

# SDA Remedial:

Remedial Id: Not reported PTP Id: Not reported Remediation Program: Not reported Remediation Program Entered: Not reported Staff Assigned: Not reported Remediation Program: Not reported Date dt\_assign: Not reported Project Phase: Not reported Order issued: Not reported Order Number: Not reported Not reported Date order issued: Not reported Remedial Investigation Start: Remedial Investigation Completed: Not reported Remedial Design Start: Not reported Remedial Design complet: Not reported

Direction Distance

**EDR ID Number** Elevation Site Database(s) **EPA ID Number** 

#### E. J. GAISSER INC (Continued)

1000386210

Remedial Action Start: Not reported Not reported Remedial Action Completed: Date Oper/ maintenance Started: Not reported GW monitoring: Not reported Remediation complete Approved DEP/Verified by LEP: Not reported

SDA Orders:

Order Id: Not reported Order Number: Not reported Date order issued: Not reported Staff Assigned: Not reported Type of Order: Not reported Order Respondent: Not reported Admin Appeal Date: Not reported Date of Admin Appeal Ruling: Not reported Date of Admin Appeal Ruling: Not reported Date of Final Order: Not reported Date of Court Appeal: Not reported Date of Court Ruling: Not reported Date of Court Ruling: Not reported Date Order Modified: Not reported Date Referred to AG: Not reported Judgement: Not reported Date of AGR judgement: Not reported Penalty assessed: Not reported Not reported Order Complete: In compliance: Not reported Comments: Not reported

SDADB:

SDA Waste:

Waste Id:

Waste Type: **CHLR VOC** 

Description: Chlorinated Volatile Organic Compounds

SPILLS:

Name: Not reported 49 LIBERTY PLACE Address: STAMFORD, CT City,State,Zip:

Year of Database: 2003 Case Number: 200304342 Who Took Spill: 925

Assigned To: No Response Report Date: 06/11/2003 00:00 AM Report Time: Date Release: 06/11/2003 00:00 AM Time Responded: Corrective Action Taken:Other (NA) Cause Info: Other (NA) Media Info: Inside Building Release Type: chemical

**CPT PAUL NEWMAN** Reported By:

Phone: 203 2237299 Representing: Self YES

Terminated: Recovd (Total): 0

Direction Distance

**EDR ID Number** Elevation Site Database(s) **EPA ID Number** 

# E. J. GAISSER INC (Continued)

1000386210

Total (Water): 0 Facility Status: Closed Continuous Spill: False Released Substance: **TOLUENE** Qty: 0.00 (Gallons)

INCIDENT OCCURRED AT 1300 HRS, TOLUENE IN VAT- WORKER CLEANING WITH **Emergency Measure:** 

MOP, METAL HANDLES SPARKED THE VAT FLASHED, CO2 FLOODED, LEL-3% TOPS,

14PPM

Water Body: Not reported Discharger: **EJ ASSR** Not reported Telephone: Responsible Party: Not reported RP Address 1: Not reported СТ

RP City, St, Zip: Historic: False Waterbody: NA

2003-06-24 12:06:25 Time Stamp: LIANO, MARK Sr Inspector: At Inspctor: \*\*NO RESPONSE User Stamp: Not reported Comments: Not reported

Action: Other Other Action: NA Agency ID: DEP Other Agency: Not reported

BUREAU OF WASTE MANAGEMENT DEP Bureau: DEP Agency: OIL AND CHEMICAL SPILL RESPONSE

Cause ID: Other Other Cause: NA

Media ID: Inside Building Other Media: Not reported Class ID: Private Other Class: Not reported Release Type: chemical Other Release: Not reported

Name: Not reported Address: 49 LIBERTY PLACE City,State,Zip: STAMFORD, CT

Year of Database: 2009 200903816 Case Number: Who Took Spill: 201

Assigned To: No Response Report Date: 07/12/2009 Report Time: 24:00 PM Date Release: 07/12/2009 Time Responded: 24:00 PM

Corrective Action Taken:Other (WPC REPAIRED) Cause Info: Other (LATERAL FAILURE) Media Info: Surface Water, and Ground Surface

Release Type: sewage related

Reported By: Leonard cell - 203-898-3427

Phone: 203 9775769

Representing: stamford water pollution contol

Terminated: YES Recovd (Total): 0 Total (Water): 0

Direction Distance

Elevation Site Database(s) EPA ID Number

# E. J. GAISSER INC (Continued)

1000386210

**EDR ID Number** 

Facility Status: CLOSED

Continuous Spill: False

Released Substance: SEWAGE

Qty: 40.00 (Gallons)

Emergency Measure: Release may be from a lateral property. 20-40 gallons. Sound is 2

blocks away.

Water Body: Catch Basin
Discharger: Not reported
Telephone: Not reported
Responsible Party: Not reported
RP Address 1: Not reported

RP City,St,Zip: CT
Historic: False
Waterbody: Not reported
Time Stamp: 2009-07-21 10:57:35
Sr Inspector: Burkey, Rachael
At Inspector: \*\*NO RESPONSE

User Stamp: mgranill Comments: Not reported

Action: Other

Other Action: WPC REPAIRED
Agency ID: DEP Dispatch
Other Agency: Not reported
DEP Bureau: Not reported
DEP Agency: Not reported
Cause ID: Other

Other Cause: LATERAL FAILURE Media ID: Surface Water Other Media: Not reported Media ID: **Ground Surface** Other Media: Not reported Class ID: Governmental Other Class: Not reported Class ID: Other

Release Type: sewage related
Other Release: Not reported
Waterbody: Catch Basin
Other Wtrbody: Not reported

local

RCRA Listings:

Other Class:

Date Form Received by Agency: 20111108

Handler Name: GAISSER E J INC

Handler Address: 49 LIBERTY PL
Handler City,State,Zip: STAMFORD, CT 06902
EPA ID: CTD049595754
Contact Name: EUGENE GAISSER III
Contact Address: LIBERTY PL

Contact City, State, Zip:

Contact Telephone:

Contact Fax:

Contact Email:

Contact Email:

Contact Title:

STAMFORD, CT 06902

203-324-7315

Not reported

EJGINC@AOL.COM

Not reported

EPA Region: 01
Land Type: Private

Federal Waste Generator Description: Not a generator, verified

Non-Notifier: Not reported

Distance EDR ID Number
Elevation Site EDR ID Number
Database(s) EPA ID Number

E. J. GAISSER INC (Continued)

1000386210

Biennial Report Cycle: Not reported Accessibility: Not reported

Active Site Indicator: Corrective Action Activities

State District Owner:

State District:

Not reported
Mailing Address:

Not reported
LIBERTY PL

Mailing City, State, Zip: STAMFORD, CT 06902

Owner Name: GAISSER E J INC

Owner Type: Private
Operator Name: GAISSER E J INC

Operator Type: Private
Short-Term Generator Activity: No
Importer Activity: No
Mixed Waste Generator: No
Transporter Activity: No

Transporter Activity: Transfer Facility Activity: No Recycler Activity with Storage: Nο Small Quantity On-Site Burner Exemption: No Smelting Melting and Refining Furnace Exemption: No **Underground Injection Control:** No Off-Site Waste Receipt: No Universal Waste Indicator: No Universal Waste Destination Facility: No Federal Universal Waste: No

Active Site Fed-Reg Treatment Storage and Disposal Facility:

Active Site Converter Treatment storage and Disposal Facility:

Active Site State-Reg Treatment Storage and Disposal Facility:

Not reported

Not reported

Active Site State-Reg Handler: -

Federal Facility Indicator:

Hazardous Secondary Material Indicator:

NN

NN

Hazardous Secondary Material Indicator: NN
Sub-Part K Indicator: Not reported

Commercial TSD Indicator: No
Treatment Storage and Disposal Type: Storage

2018 GPRA Permit Baseline:
2018 GPRA Renewals Baseline:
Permit Renewals Workload Universe:
Not on the Baseline
Not on the Baseline
Not reported
Not reported
Not reported

Permit Workload Universe:Not reportedPermit Progress Universe:StoragePost-Closure Workload Universe:Not reportedClosure Workload Universe:Not reported

202 GPRA Corrective Action Baseline: Yes Corrective Action Workload Universe: Yes Subject to Corrective Action Universe: Yes Non-TSDFs Where RCRA CA has Been Imposed Universe: No TSDFs Potentially Subject to CA Under 3004 (u)/(v) Universe: No TSDFs Only Subject to CA under Discretionary Auth Universe: Yes Corrective Action Priority Ranking: Medium **Environmental Control Indicator:** No Institutional Control Indicator: No Human Exposure Controls Indicator: Yes Groundwater Controls Indicator: Yes

Operating TSDF Universe: Not reported Full Enforcement Universe: Not reported

Significant Non-Complier Universe: No
Unaddressed Significant Non-Complier Universe: No
Addressed Significant Non-Complier Universe: No
Significant Non-Complier With a Compliance Schedule Universe: No

Direction Distance

**EDR ID Number** Elevation Site Database(s) **EPA ID Number** 

E. J. GAISSER INC (Continued) 1000386210 Not reported

Financial Assurance Required:

20150414 Handler Date of Last Change: Recognized Trader-Importer: No Recognized Trader-Exporter: No Importer of Spent Lead Acid Batteries: No Exporter of Spent Lead Acid Batteries: No

Recycler Activity Without Storage: Not reported Manifest Broker: Not reported

Sub-Part P Indicator: No

Hazardous Waste Summary:

D000 Waste Code: Waste Description: Not Defined

Waste Code: D001

Waste Description: **IGNITABLE WASTE** 

Waste Code: D035

Waste Description: METHYL ETHYL KETONE

Waste Code:

Waste Description: THE FOLLOWING SPENT NONHALOGENATED SOLVENTS: XYLENE, ACETONE, ETHYL

ACETATE, ETHYL BENZENE, ETHYL ETHER, METHYL ISOBUTYL KETONE, N-BUTYL

ALCOHOL, CYCLOHEXANONE, AND METHANOL; ALL SPENT SOLVENT MIXTURES/BLENDS CONTAINING, BEFORE USE, ONLY THE ABOVE SPENT NONHALOGENATED SOLVENTS: AND ALL SPENT SOLVENT MIXTURES/BLENDS CONTAINING, BEFORE USE, ONE OR MORE OF THE ABOVE NONHALOGENATED SOLVENTS, AND A TOTAL OF TEN PERCENT OR MORE (BY VOLUME) OF ONE OR MORE OF THOSE SOLVENTS LISTED IN F001, F002, F004, AND F005; AND STILL

BOTTOMS FROM THE RECOVERY OF THESE SPENT SOLVENTS AND SPENT SOLVENT

MIXTURES.

Waste Code: F005

THE FOLLOWING SPENT NONHALOGENATED SOLVENTS: TOLUENE, METHYL ETHYL Waste Description:

KETONE, CARBON DISULFIDE, ISOBUTANOL, PYRIDINE, BENZENE,

2-ETHOXYETHANOL, AND 2-NITROPROPANE; ALL SPENT SOLVENT MIXTURES/BLENDS CONTAINING, BEFORE USE, A TOTAL OF TEN PERCENT OR MORE (BY VOLUME) OF ONE OR MORE OF THE ABOVE NONHALOGENATED SOLVENTS OR THOSE SOLVENTS LISTED IN F001, F002, OR F004; AND STILL BOTTOMS FROM THE RECOVERY OF

THESE SPENT SOLVENTS AND SPENT SOLVENT MIXTURES.

Waste Code: U008

Waste Description: 2-PROPENOIC ACID (I) (OR) ACRYLIC ACID (I)

Waste Code:

Waste Description: 2-PROPENOIC ACID, ETHYL ESTER (I) (OR) ETHYL ACRYLATE (I)

U238 Waste Code:

Waste Description: CARBAMIC ACID, ETHYL ESTER (OR) ETHYL CARBAMATE (URETHANE)

Handler - Owner Operator:

Owner/Operator Indicator: Owner

Owner/Operator Name: FINOCCHIO REALTY CORP

Legal Status: Private Date Became Current: 20071105

Direction Distance Elevation

ce EDR ID Number ion Site Database(s) EPA ID Number

Operator

Owner

Owner

E. J. GAISSER INC (Continued)

1000386210

Date Ended Current: Not reported

Owner/Operator Address: 200 GREENWICH AVE Owner/Operator City,State,Zip: STAMFORD, CT 06902

Owner/Operator Telephone:

Owner/Operator Telephone Ext:

Owner/Operator Fax:

Owner/Operator Email:

Not reported

Not reported

Not reported

Owner/Operator Indicator:

Owner/Operator Name: GAISSER E J INC

Legal Status: Private

Date Became Current: 19660601

Date Ended Current: Not reported

Owner/Operator Address: 49 LIBERTY PL

Owner/Operator City, State, Zip: STAMFORD, CT 06902

Owner/Operator Telephone: 203-324-7315
Owner/Operator Telephone Ext: Not reported
Owner/Operator Fax: Not reported
Owner/Operator Email: Not reported

Owner/Operator Indicator:

Owner/Operator Name: GAISSER E J INC

Legal Status: Private
Date Became Current: Not reported
Date Ended Current: Not reported
Owner/Operator Address: 49 LIBERTY PL
Owner/Operator City, State, Zip: STAMFORD, CT 06902
Owner/Operator Telephone: 203-324-7315

Owner/Operator Telephone Ext:

Owner/Operator Fax:

Owner/Operator Fax:

Not reported

Not reported

Not reported

Not reported

Owner/Operator Indicator:

Owner/Operator Name: GAISSER E J INC

Legal Status: Private

Date Became Current: Not reported

Date Ended Current: Not reported

Owner/Operator Address: 49 LIBERTY PL

Owner/Operator City,State,Zip: STAMFORD, CT 06902

Owner/Operator Telephone: 203-324-7315
Owner/Operator Telephone Ext: Not reported
Owner/Operator Fax: Not reported
Owner/Operator Email: Not reported

Owner/Operator Indicator: Owner

Owner/Operator Name: GAISSER E J INC

Legal Status: Private

Date Became Current: Not reported

Date Ended Current: Not reported

Owner/Operator Address: 49 LIBERTY PL

Owner/Operator City, State, Zip: 49 LIBERT FE STAMFORD, CT 06902

Owner/Operator Telephone: 203-324-7315
Owner/Operator Telephone Ext: Not reported
Owner/Operator Fax: Not reported
Owner/Operator Email: Not reported

Owner/Operator Indicator: Owner

Direction Distance Elevation

on Site Database(s) EPA ID Number

E. J. GAISSER INC (Continued)

1000386210

**EDR ID Number** 

Owner/Operator Name: FINOCCHIO REALTY CORP

Legal Status:PrivateDate Became Current:20071105Date Ended Current:Not reported

Owner/Operator Address: 200 GREENWICH AVE Owner/Operator City,State,Zip: STAMFORD, CT 06902

Owner/Operator Telephone:

Owner/Operator Telephone Ext:

Owner/Operator Fax:

Owner/Operator Fax:

Owner/Operator Email:

Not reported

Not reported

Owner/Operator Indicator: Operator

Owner/Operator Name: GAISSER E J INC

Legal Status:PrivateDate Became Current:Not reportedDate Ended Current:Not reportedOwner/Operator Address:P O BOX 44

Owner/Operator City, State, Zip: OPERCITY, CT 99999

Owner/Operator Telephone: 203-324-7315
Owner/Operator Telephone Ext: Not reported
Owner/Operator Fax: Not reported
Owner/Operator Email: Not reported

Owner/Operator Indicator: Operator

Owner/Operator Name: GAISSER E J INC

Legal Status: Private
Date Became Current: 19660601
Date Ended Current: Not reported
Owner/Operator Address: 49 LIBERTY PL
Owner/Operator City,State,Zip: STAMFORD, CT 06902

Owner/Operator Telephone: 203-324-7315
Owner/Operator Telephone Ext: Not reported
Owner/Operator Fax: Not reported
Owner/Operator Email: Not reported

Historic Generators:

Receive Date: 19801215

Handler Name: GAISSER E J INC

Federal Waste Generator Description: Not a generator, verified

State District Owner: Not reported

Large Quantity Handler of Universal Waste:

Recognized Trader Importer:

No
Recognized Trader Exporter:

No
Spent Lead Acid Battery Importer:

No
Spent Lead Acid Battery Exporter:

No
Current Record:

No

Non Storage Recycler Activity: Not reported Electronic Manifest Broker: Not reported

Receive Date: 20111108

Handler Name: GAISSER E J INC

Federal Waste Generator Description: Not a generator, verified

State District Owner: Not reported

Large Quantity Handler of Universal Waste: No Recognized Trader Importer: No Recognized Trader Exporter: No Spent Lead Acid Battery Importer: No

Distance Elevation Site

Site Database(s) EPA ID Number

E. J. GAISSER INC (Continued)

1000386210

**EDR ID Number** 

Spent Lead Acid Battery Exporter: No Current Record: Yes

Non Storage Recycler Activity: Not reported Electronic Manifest Broker: Not reported

Receive Date: 19801215

Handler Name: GAISSER E J INC

Federal Waste Generator Description: Small Quantity Generator

State District Owner: Not reported

Large Quantity Handler of Universal Waste:

Recognized Trader Importer:

No
Recognized Trader Exporter:

No
Spent Lead Acid Battery Importer:

No
Spent Lead Acid Battery Exporter:

No
Current Record:

No

Non Storage Recycler Activity: Not reported Electronic Manifest Broker: Not reported

Receive Date: 20080201

Handler Name: GAISSER E J INC

Federal Waste Generator Description: Small Quantity Generator

State District Owner: Not reported

Large Quantity Handler of Universal Waste:

Recognized Trader Importer:

No
Recognized Trader Exporter:

No
Spent Lead Acid Battery Importer:

No
Spent Lead Acid Battery Exporter:

No
Current Record:

No

Non Storage Recycler Activity: Not reported Electronic Manifest Broker: Not reported

Receive Date: 19900228

Handler Name: GAISSER E J INC

Federal Waste Generator Description: Large Quantity Generator

State District Owner: Not reported

Large Quantity Handler of Universal Waste: No Recognized Trader Importer: No Recognized Trader Exporter: No Spent Lead Acid Battery Importer: No Spent Lead Acid Battery Exporter: No Current Record: No

Non Storage Recycler Activity:

Electronic Manifest Broker:

Not reported
Not reported

Receive Date: 19920228

Handler Name: GAISSER E.J. INC

Federal Waste Generator Description: Large Quantity Generator

State District Owner: Not reported

Large Quantity Handler of Universal Waste:

Recognized Trader Importer:

No
Recognized Trader Exporter:

No
Spent Lead Acid Battery Importer:

No
Spent Lead Acid Battery Exporter:

No
Current Record:

No

Non Storage Recycler Activity:

Not reported
Electronic Manifest Broker:

Not reported

Direction Distance

**EDR ID Number** Elevation Site Database(s) **EPA ID Number** 

# E. J. GAISSER INC (Continued)

1000386210

List of NAICS Codes and Descriptions:

NAICS Code:

NAICS Description: PAPER BAG AND COATED AND TREATED PAPER MANUFACTURING

NAICS Code: 322222

COATED AND LAMINATED PAPER MANUFACTURING NAICS Description:

NAICS Code: 323122

NAICS Description: PREPRESS SERVICES

NAICS Code: 334412

BARE PRINTED CIRCUIT BOARD MANUFACTURING NAICS Description:

Facility Has Received Notices of Violation:

Found Violation: Yes Agency Which Determined Violation: State

TSD - General Violation Short Description: Date Violation was Determined: 19900214 Actual Return to Compliance Date: 19930715 Return to Compliance Qualifier: Observed Violation Responsible Agency: State

Scheduled Compliance Date: Not reported Enforcement Identifier: Not reported Not reported Date of Enforcement Action: Enforcement Responsible Agency: Not reported **Enforcement Docket Number:** Not reported **Enforcement Attorney:** Not reported Corrective Action Component: Not reported Appeal Initiated Date: Not reported Appeal Resolution Date: Not reported Disposition Status Date: Not reported Disposition Status: Not reported Disposition Status Description: Not reported

Consent/Final Order Sequence Number:Not reported

Consent/Final Order Respondent Name: Not reported Consent/Final Order Lead Agency: Not reported

**Enforcement Type:** Not reported

Enforcement Responsible Person: Not reported Enforcement Responsible Sub-Organization: Not reported

SEP Sequence Number: Not reported

SEP Expenditure Amount: Not reported SEP Scheduled Completion Date: Not reported SEP Actual Date: Not reported SEP Defaulted Date: Not reported SEP Type: Not reported SEP Type Description: Not reported Proposed Amount: Not reported Final Monetary Amount: Not reported Paid Amount: Not reported Final Count: Not reported Final Amount: Not reported

Found Violation: Yes Agency Which Determined Violation: **EPA** 

Violation Short Description: Generators - Pre-transport

Date Violation was Determined: 19880712

MAP FINDINGS Map ID Direction

Distance

**EDR ID Number** Elevation Site Database(s) **EPA ID Number** 

E. J. GAISSER INC (Continued)

1000386210

Actual Return to Compliance Date: 19930715 Return to Compliance Qualifier: Observed Violation Responsible Agency: **EPA** Scheduled Compliance Date: Not reported Enforcement Identifier: 000 19931001 Date of Enforcement Action: Enforcement Responsible Agency: State **Enforcement Docket Number:** Not reported **Enforcement Attorney:** R1 Corrective Action Component: No

Appeal Initiated Date: Not reported Appeal Resolution Date: Not reported Disposition Status Date: Not reported **Disposition Status:** Not reported Disposition Status Description: Not reported

Consent/Final Order Sequence Number:Not reported

Consent/Final Order Respondent Name: Not reported Consent/Final Order Lead Agency: Not reported

STIPULATED JUDICIAL ORDER, WITH PENALTY **Enforcement Type:** 

Enforcement Responsible Person: R1RL Enforcement Responsible Sub-Organization: Not reported

SEP Sequence Number: Not reported

SEP Expenditure Amount: Not reported SEP Scheduled Completion Date: Not reported SEP Actual Date: Not reported SEP Defaulted Date: Not reported SEP Type: Not reported SEP Type Description: Not reported Proposed Amount: Not reported Final Monetary Amount: 8500 8500 Paid Amount: Final Count: Final Amount: 8500

Found Violation: Yes Agency Which Determined Violation: State

Violation Short Description: TSD - Financial Requirements

Date Violation was Determined: 19830922 Actual Return to Compliance Date: 19930715 Return to Compliance Qualifier: Observed Violation Responsible Agency: State Scheduled Compliance Date: 19840229 Enforcement Identifier: 800 Date of Enforcement Action: 19831102 Enforcement Responsible Agency: State **Enforcement Docket Number:** Not reported **Enforcement Attorney:** Not reported Corrective Action Component: Appeal Initiated Date: Not reported Appeal Resolution Date: Not reported Disposition Status Date: Not reported

**Disposition Status:** Not reported Not reported Disposition Status Description:

Consent/Final Order Sequence Number:Not reported

Consent/Final Order Respondent Name: Not reported Consent/Final Order Lead Agency: Not reported **Enforcement Type:** FINAL 3008(A) COMPLIANCE ORDER

MAP FINDINGS Map ID Direction

Distance

**EDR ID Number** Elevation Site Database(s) **EPA ID Number** 

E. J. GAISSER INC (Continued)

1000386210

Enforcement Responsible Person: Not reported Not reported Enforcement Responsible Sub-Organization:

SEP Sequence Number: Not reported

SEP Expenditure Amount: Not reported SEP Scheduled Completion Date: Not reported Not reported SEP Actual Date: Not reported SEP Defaulted Date: SEP Type: Not reported SEP Type Description: Not reported Proposed Amount: Not reported Final Monetary Amount: Not reported Paid Amount: Not reported Final Count: Not reported Final Amount: Not reported

Found Violation: Yes Agency Which Determined Violation: **EPA** 

Violation Short Description: Generators - Pre-transport

Date Violation was Determined: 19880712 Actual Return to Compliance Date: 19930715 Return to Compliance Qualifier: Observed Violation Responsible Agency: **EPA** Scheduled Compliance Date: Not reported Enforcement Identifier: 000 19890428 Date of Enforcement Action: Enforcement Responsible Agency: State **Enforcement Docket Number:** Not reported **Enforcement Attorney:** R1

Corrective Action Component: No

Appeal Initiated Date: Not reported Appeal Resolution Date: Not reported Disposition Status Date: Not reported **Disposition Status:** Not reported Disposition Status Description: Not reported

Consent/Final Order Sequence Number:Not reported

Consent/Final Order Respondent Name: Not reported Consent/Final Order Lead Agency: Not reported

INITIAL CIVIL JUDICIAL ACTION FOR COMPLIANCE AND/OR MONETARY PENALTY **Enforcement Type:** 

Enforcement Responsible Person: R1HJW Enforcement Responsible Sub-Organization: Not reported

SEP Sequence Number: Not reported

SEP Expenditure Amount: Not reported SEP Scheduled Completion Date: Not reported SEP Actual Date: Not reported SEP Defaulted Date: Not reported SEP Type: Not reported SEP Type Description: Not reported Proposed Amount: Not reported Final Monetary Amount: Not reported Not reported Paid Amount: Final Count: Not reported Final Amount: Not reported

Found Violation: Yes Agency Which Determined Violation: **EPA** 

Violation Short Description: Generators - Pre-transport

Date Violation was Determined: 19880712

Distance Elevation

Site Database(s) EPA ID Number

E. J. GAISSER INC (Continued)

1000386210

**EDR ID Number** 

Actual Return to Compliance Date: 19930715 Return to Compliance Qualifier: Observed Violation Responsible Agency: **EPA** Scheduled Compliance Date: Not reported Enforcement Identifier: 000 19931001 Date of Enforcement Action: Enforcement Responsible Agency: State **Enforcement Docket Number:** Not reported **Enforcement Attorney:** R1 Corrective Action Component: No

Appeal Initiated Date:
Appeal Resolution Date:
Disposition Status Date:
Disposition Status:
Not reported

Consent/Final Order Sequence Number:Not reported

Consent/Final Order Respondent Name: Not reported Consent/Final Order Lead Agency: Not reported

Enforcement Type: STIPULATED JUDICIAL ORDER, WITH PENALTY

Enforcement Responsible Person: R1RL
Enforcement Responsible Sub-Organization: Not reported

SEP Sequence Number: Not reported

SEP Expenditure Amount: Not reported SEP Scheduled Completion Date: Not reported SEP Actual Date: Not reported SEP Defaulted Date: Not reported SEP Type: Not reported SEP Type Description: Not reported Proposed Amount: Not reported Final Monetary Amount: 8500 8500 Paid Amount: Final Count: Final Amount: 8500

Found Violation: Yes
Agency Which Determined Violation: State

Violation Short Description: Generators - General

Date Violation was Determined: 19930715 Actual Return to Compliance Date: 19931110 Observed Return to Compliance Qualifier: Violation Responsible Agency: State Scheduled Compliance Date: Not reported Enforcement Identifier: Not reported Date of Enforcement Action: Not reported Not reported Enforcement Responsible Agency: **Enforcement Docket Number:** Not reported **Enforcement Attorney:** Not reported Corrective Action Component: Not reported Appeal Initiated Date: Not reported Appeal Resolution Date: Not reported Disposition Status Date: Not reported **Disposition Status:** Not reported Not reported Disposition Status Description:

Consent/Final Order Sequence Number:Not reported

Consent/Final Order Respondent Name: Not reported Consent/Final Order Lead Agency: Not reported

Enforcement Type: Not reported

Distance Elevation Site

te Database(s) EPA ID Number

Not reported

E. J. GAISSER INC (Continued)

Final Count:

1000386210

**EDR ID Number** 

Enforcement Responsible Person: Not reported Enforcement Responsible Sub-Organization: Not reported

SEP Sequence Number: Not reported

SEP Expenditure Amount: Not reported SEP Scheduled Completion Date: Not reported Not reported SEP Actual Date: SEP Defaulted Date: Not reported SEP Type: Not reported SEP Type Description: Not reported Proposed Amount: Not reported Final Monetary Amount: Not reported Paid Amount: Not reported

Final Amount: Not reported

Found Violation: No

Agency Which Determined Violation: Not reported Violation Short Description: Not reported Date Violation was Determined: Not reported Actual Return to Compliance Date: Not reported Return to Compliance Qualifier: Not reported Violation Responsible Agency: Not reported Scheduled Compliance Date: Not reported Enforcement Identifier: Not reported Date of Enforcement Action: Not reported Enforcement Responsible Agency: Not reported **Enforcement Docket Number:** Not reported **Enforcement Attorney:** Not reported Corrective Action Component: Not reported Not reported Appeal Initiated Date: Appeal Resolution Date: Not reported Disposition Status Date: Not reported Disposition Status: Not reported Disposition Status Description: Not reported

Consent/Final Order Sequence Number:Not reported

Consent/Final Order Respondent Name: Not reported Consent/Final Order Lead Agency: Not reported

Enforcement Type: Not reported

Enforcement Responsible Person: Not reported

Enforcement Responsible Sub-Organization: Not reported

SEP Sequence Number: Not reported

SEP Expenditure Amount: Not reported SEP Scheduled Completion Date: Not reported SEP Actual Date: Not reported SEP Defaulted Date: Not reported SEP Type: Not reported SEP Type Description: Not reported Proposed Amount: Not reported Final Monetary Amount: Not reported Not reported Paid Amount: Final Count: Not reported Final Amount: Not reported

Found Violation: Yes Agency Which Determined Violation: EPA

Violation Short Description: Generators - Pre-transport

Date Violation was Determined: 19880712

MAP FINDINGS Map ID Direction

Distance

**EDR ID Number** Elevation Site Database(s) **EPA ID Number** 

E. J. GAISSER INC (Continued)

Final Amount:

1000386210

Actual Return to Compliance Date: 19930715 Return to Compliance Qualifier: Observed Violation Responsible Agency: **EPA** Scheduled Compliance Date: Not reported Enforcement Identifier: 000 19890428 Date of Enforcement Action: Enforcement Responsible Agency: State **Enforcement Docket Number:** Not reported **Enforcement Attorney:** R1 Corrective Action Component: No

Appeal Initiated Date: Not reported Appeal Resolution Date: Not reported Disposition Status Date: Not reported **Disposition Status:** Not reported Disposition Status Description: Not reported

Consent/Final Order Sequence Number:Not reported

Consent/Final Order Respondent Name: Not reported Consent/Final Order Lead Agency: Not reported

INITIAL CIVIL JUDICIAL ACTION FOR COMPLIANCE AND/OR MONETARY PENALTY **Enforcement Type:** 

Not reported

Enforcement Responsible Person: R1HJW Enforcement Responsible Sub-Organization: Not reported

SEP Sequence Number: Not reported

SEP Expenditure Amount: Not reported SEP Scheduled Completion Date: Not reported SEP Actual Date: Not reported SEP Defaulted Date: Not reported SEP Type: Not reported SEP Type Description: Not reported Proposed Amount: Not reported Final Monetary Amount: Not reported Paid Amount: Not reported Final Count: Not reported

Found Violation: No

Agency Which Determined Violation: Not reported Violation Short Description: Not reported Date Violation was Determined: Not reported Actual Return to Compliance Date: Not reported Return to Compliance Qualifier: Not reported Violation Responsible Agency: Not reported Scheduled Compliance Date: Not reported Enforcement Identifier: Not reported Date of Enforcement Action: Not reported Enforcement Responsible Agency: Not reported **Enforcement Docket Number:** Not reported **Enforcement Attorney:** Not reported Corrective Action Component: Not reported Appeal Initiated Date: Not reported Appeal Resolution Date: Not reported Disposition Status Date: Not reported **Disposition Status:** Not reported Not reported Disposition Status Description:

Consent/Final Order Sequence Number:Not reported

Consent/Final Order Respondent Name: Not reported Consent/Final Order Lead Agency: Not reported

**Enforcement Type:** Not reported

Direction Distance Elevation

Site Database(s) EPA ID Number

E. J. GAISSER INC (Continued)

1000386210

**EDR ID Number** 

Enforcement Responsible Person: Not reported Enforcement Responsible Sub-Organization: Not reported

SEP Sequence Number: Not reported

SEP Expenditure Amount: Not reported SEP Scheduled Completion Date: Not reported Not reported SEP Actual Date: SEP Defaulted Date: Not reported SEP Type: Not reported SEP Type Description: Not reported Proposed Amount: Not reported Final Monetary Amount: Not reported Paid Amount: Not reported Final Count: Not reported Final Amount: Not reported

Found Violation: Yes Agency Which Determined Violation: State

Violation Short Description:

Date Violation was Determined:

Actual Return to Compliance Date:

Return to Compliance Qualifier:

Violation Responsible Agency:

TSD - General
19860312
19930715
Observed
Violation Responsible Agency:

State

Scheduled Compliance Date: Not reported Enforcement Identifier: Not reported Date of Enforcement Action: Not reported Enforcement Responsible Agency: Not reported **Enforcement Docket Number:** Not reported **Enforcement Attorney:** Not reported Corrective Action Component: Not reported Appeal Initiated Date: Not reported Appeal Resolution Date: Not reported Disposition Status Date: Not reported Disposition Status: Not reported Disposition Status Description: Not reported

Consent/Final Order Sequence Number:Not reported

Consent/Final Order Respondent Name: Not reported Consent/Final Order Lead Agency: Not reported

Enforcement Type: Not reported

Enforcement Responsible Person: Not reported Enforcement Responsible Sub-Organization: Not reported

SEP Sequence Number: Not reported

SEP Expenditure Amount: Not reported SEP Scheduled Completion Date: Not reported SEP Actual Date: Not reported SEP Defaulted Date: Not reported SEP Type: Not reported SEP Type Description: Not reported Proposed Amount: Not reported Final Monetary Amount: Not reported Not reported Paid Amount: Final Count: Not reported Final Amount: Not reported

Found Violation: Yes Agency Which Determined Violation: EPA

Violation Short Description: Generators - Pre-transport

Date Violation was Determined: 19880712

Distance Elevation

on Site Database(s) EPA ID Number

E. J. GAISSER INC (Continued)

1000386210

**EDR ID Number** 

Actual Return to Compliance Date: 19930715 Return to Compliance Qualifier: Observed Violation Responsible Agency: **EPA** Scheduled Compliance Date: Not reported Enforcement Identifier: 000 19890428 Date of Enforcement Action: Enforcement Responsible Agency: State **Enforcement Docket Number:** Not reported **Enforcement Attorney:** R1 Corrective Action Component: No

Appeal Initiated Date:

Appeal Resolution Date:

Disposition Status Date:

Disposition Status:

Not reported

Consent/Final Order Sequence Number:Not reported

Consent/Final Order Respondent Name: Not reported Consent/Final Order Lead Agency: Not reported

Enforcement Type: INITIAL CIVIL JUDICIAL ACTION FOR COMPLIANCE AND/OR MONETARY PENALTY

Enforcement Responsible Person: R1HJW
Enforcement Responsible Sub-Organization: Not reported

SEP Sequence Number: Not reported

SEP Expenditure Amount: Not reported SEP Scheduled Completion Date: Not reported SEP Actual Date: Not reported SEP Defaulted Date: Not reported SEP Type: Not reported SEP Type Description: Not reported Proposed Amount: Not reported Final Monetary Amount: Not reported Paid Amount: Not reported Final Count: Not reported Final Amount: Not reported

Found Violation: Yes Agency Which Determined Violation: EPA

Violation Short Description: Generators - Pre-transport

Date Violation was Determined: 19880712 Actual Return to Compliance Date: 19930715 Return to Compliance Qualifier: Observed Violation Responsible Agency: **EPA** Scheduled Compliance Date: Not reported Enforcement Identifier: 000 19890125 Date of Enforcement Action: Enforcement Responsible Agency: State **Enforcement Docket Number:** Not reported **Enforcement Attorney:** R1 Corrective Action Component: No

Corrective Action Component:

Appeal Initiated Date:

Appeal Resolution Date:

Disposition Status Date:

Disposition Status:

Disposition Status Description:

Not reported

Not reported

Not reported

Not reported

Consent/Final Order Sequence Number:Not reported

Consent/Final Order Respondent Name: Not reported
Consent/Final Order Lead Agency: Not reported
Enforcement Type: REFERRAL TO ATTORNEY GENERAL

MAP FINDINGS Map ID Direction

Distance

**EDR ID Number** Elevation Site Database(s) **EPA ID Number** 

E. J. GAISSER INC (Continued)

1000386210

Enforcement Responsible Person: R1HJW Enforcement Responsible Sub-Organization: Not reported

SEP Sequence Number: Not reported

SEP Expenditure Amount: Not reported SEP Scheduled Completion Date: Not reported Not reported SEP Actual Date: Not reported SEP Defaulted Date: SEP Type: Not reported SEP Type Description: Not reported Proposed Amount: Not reported Final Monetary Amount: Not reported Paid Amount: Not reported Final Count: Not reported Final Amount: Not reported

Found Violation: Yes Agency Which Determined Violation: **EPA** 

Violation Short Description: Generators - Pre-transport

Date Violation was Determined: 19880712 Actual Return to Compliance Date: 19930715 Return to Compliance Qualifier: Observed Violation Responsible Agency: **EPA** Scheduled Compliance Date: Not reported Enforcement Identifier: 000 19890428 Date of Enforcement Action: Enforcement Responsible Agency: State **Enforcement Docket Number:** Not reported **Enforcement Attorney:** R1

Corrective Action Component: No Appeal Initiated Date: Not reported Appeal Resolution Date: Not reported Disposition Status Date: Not reported **Disposition Status:** Not reported Disposition Status Description: Not reported

Consent/Final Order Sequence Number:Not reported

Consent/Final Order Respondent Name: Not reported Consent/Final Order Lead Agency: Not reported

INITIAL CIVIL JUDICIAL ACTION FOR COMPLIANCE AND/OR MONETARY PENALTY **Enforcement Type:** 

Enforcement Responsible Person: R1HJW Enforcement Responsible Sub-Organization: Not reported

SEP Sequence Number: Not reported

SEP Expenditure Amount: Not reported SEP Scheduled Completion Date: Not reported SEP Actual Date: Not reported SEP Defaulted Date: Not reported SEP Type: Not reported SEP Type Description: Not reported Proposed Amount: Not reported Final Monetary Amount: Not reported Not reported Paid Amount: Final Count: Not reported Final Amount: Not reported

Found Violation: Yes Agency Which Determined Violation: State

Violation Short Description: TSD IS-Financial Requirements

Date Violation was Determined: 20061204

Direction Distance

**EDR ID Number** Elevation Site Database(s) **EPA ID Number** 

E. J. GAISSER INC (Continued)

1000386210

Actual Return to Compliance Date: 20070215 Return to Compliance Qualifier: Documented Violation Responsible Agency: State Scheduled Compliance Date: Not reported Enforcement Identifier: 001 20061204 Date of Enforcement Action: Enforcement Responsible Agency: State **Enforcement Docket Number:** Not reported **Enforcement Attorney:** Not reported

Corrective Action Component:

Appeal Initiated Date: Not reported Appeal Resolution Date: Not reported Disposition Status Date: 20070215 **Disposition Status:** 

ACTION SATISFIED (CASE CLOSED) Disposition Status Description:

Consent/Final Order Sequence Number:Not reported

Consent/Final Order Respondent Name: Not reported Consent/Final Order Lead Agency: Not reported INFORMAL WRITTEN NOTIFICATION **Enforcement Type:** 

Enforcement Responsible Person: **MALCT** Not reported

Enforcement Responsible Sub-Organization:

SEP Sequence Number: Not reported SEP Expenditure Amount: Not reported SEP Scheduled Completion Date: Not reported SEP Actual Date: Not reported SEP Defaulted Date: Not reported SEP Type: Not reported SEP Type Description: Not reported Proposed Amount: Not reported Final Monetary Amount: Not reported Paid Amount: Not reported Final Count: Not reported Final Amount: Not reported

Found Violation: Yes Agency Which Determined Violation: State

Violation Short Description: Formal Enforcement Agreement or Order

Date Violation was Determined: 19860312 Actual Return to Compliance Date: 19930715 Return to Compliance Qualifier: Observed Violation Responsible Agency: State Scheduled Compliance Date: Not reported Enforcement Identifier: Not reported Date of Enforcement Action: Not reported Enforcement Responsible Agency: Not reported **Enforcement Docket Number:** Not reported **Enforcement Attorney:** Not reported Corrective Action Component: Not reported Appeal Initiated Date: Not reported Appeal Resolution Date: Not reported Disposition Status Date: Not reported **Disposition Status:** Not reported Not reported Disposition Status Description:

Consent/Final Order Sequence Number:Not reported

Consent/Final Order Respondent Name: Not reported Consent/Final Order Lead Agency: Not reported

**Enforcement Type:** Not reported

Direction Distance Elevation

e EDR ID Number on Site Database(s) EPA ID Number

Not reported

Not reported

E. J. GAISSER INC (Continued)

Final Count:

Final Amount:

1000386210

Enforcement Responsible Person: Not reported Enforcement Responsible Sub-Organization: Not reported

SEP Sequence Number: Not reported

SEP Expenditure Amount: Not reported SEP Scheduled Completion Date: Not reported Not reported SEP Actual Date: SEP Defaulted Date: Not reported SEP Type: Not reported SEP Type Description: Not reported Proposed Amount: Not reported Final Monetary Amount: Not reported Paid Amount: Not reported

Found Violation: No

Agency Which Determined Violation: Not reported Violation Short Description: Not reported Date Violation was Determined: Not reported Actual Return to Compliance Date: Not reported Return to Compliance Qualifier: Not reported Violation Responsible Agency: Not reported Scheduled Compliance Date: Not reported Enforcement Identifier: Not reported Date of Enforcement Action: Not reported Enforcement Responsible Agency: Not reported **Enforcement Docket Number:** Not reported **Enforcement Attorney:** Not reported Corrective Action Component: Not reported Not reported Appeal Initiated Date: Appeal Resolution Date: Not reported Disposition Status Date: Not reported Disposition Status: Not reported Disposition Status Description: Not reported

Consent/Final Order Sequence Number:Not reported

Consent/Final Order Respondent Name: Not reported Consent/Final Order Lead Agency: Not reported

Enforcement Type: Not reported

Enforcement Responsible Person:

Enforcement Responsible Sub-Organization:

Not reported

Not reported

SEP Sequence Number: Not reported

SEP Expenditure Amount: Not reported SEP Scheduled Completion Date: Not reported SEP Actual Date: Not reported SEP Defaulted Date: Not reported SEP Type: Not reported SEP Type Description: Not reported Proposed Amount: Not reported Final Monetary Amount: Not reported Not reported Paid Amount: Final Count: Not reported Final Amount: Not reported

Found Violation: Yes Agency Which Determined Violation: EPA

Violation Short Description: Generators - Pre-transport

Date Violation was Determined: 19880712

Distance Elevation

Site Database(s) EPA ID Number

E. J. GAISSER INC (Continued)

1000386210

**EDR ID Number** 

Actual Return to Compliance Date: 19930715 Return to Compliance Qualifier: Observed Violation Responsible Agency: **EPA** Scheduled Compliance Date: Not reported Enforcement Identifier: 000 19890125 Date of Enforcement Action: Enforcement Responsible Agency: State **Enforcement Docket Number:** Not reported **Enforcement Attorney:** R1 Corrective Action Component: No

Appeal Initiated Date:

Appeal Resolution Date:

Disposition Status Date:

Disposition Status:

Not reported

Consent/Final Order Sequence Number:Not reported

Consent/Final Order Respondent Name: Not reported Consent/Final Order Lead Agency: Not reported

Enforcement Type: REFERRAL TO ATTORNEY GENERAL

Enforcement Responsible Person: R1HJW
Enforcement Responsible Sub-Organization: Not reported

SEP Sequence Number: Not reported

SEP Expenditure Amount: Not reported SEP Scheduled Completion Date: Not reported SEP Actual Date: Not reported SEP Defaulted Date: Not reported SEP Type: Not reported SEP Type Description: Not reported Proposed Amount: Not reported Final Monetary Amount: Not reported Paid Amount: Not reported Final Count: Not reported Final Amount: Not reported

Found Violation: No

Agency Which Determined Violation: Not reported Violation Short Description: Not reported Date Violation was Determined: Not reported Actual Return to Compliance Date: Not reported Return to Compliance Qualifier: Not reported Violation Responsible Agency: Not reported Scheduled Compliance Date: Not reported Enforcement Identifier: Not reported Date of Enforcement Action: Not reported Enforcement Responsible Agency: Not reported **Enforcement Docket Number:** Not reported **Enforcement Attorney:** Not reported Corrective Action Component: Not reported Appeal Initiated Date: Not reported Appeal Resolution Date: Not reported Disposition Status Date: Not reported **Disposition Status:** Not reported Not reported Disposition Status Description:

Consent/Final Order Sequence Number:Not reported

Consent/Final Order Respondent Name: Not reported Consent/Final Order Lead Agency: Not reported

Enforcement Type: Not reported

Map ID MAP FINDINGS
Direction

Distance Elevation Site

Site Database(s) EPA ID Number

E. J. GAISSER INC (Continued)

1000386210

**EDR ID Number** 

Enforcement Responsible Person: Not reported Enforcement Responsible Sub-Organization: Not reported

SEP Sequence Number: Not reported

SEP Expenditure Amount: Not reported SEP Scheduled Completion Date: Not reported Not reported SEP Actual Date: SEP Defaulted Date: Not reported SEP Type: Not reported SEP Type Description: Not reported Proposed Amount: Not reported Final Monetary Amount: Not reported Paid Amount: Not reported Final Count: Not reported Final Amount: Not reported

Found Violation: Yes Agency Which Determined Violation: EPA

Violation Short Description: Generators - Pre-transport

Date Violation was Determined: 19880712 19930715 Actual Return to Compliance Date: Return to Compliance Qualifier: Observed Violation Responsible Agency: **EPA** Scheduled Compliance Date: Not reported Enforcement Identifier: 000 19931001 Date of Enforcement Action: Enforcement Responsible Agency: State **Enforcement Docket Number:** Not reported

Enforcement Attorney: R1
Corrective Action Component: No

Appeal Initiated Date:

Appeal Resolution Date:

Disposition Status Date:

Disposition Status:

Disposition Status:

Not reported

Consent/Final Order Sequence Number:Not reported

Consent/Final Order Respondent Name: Not reported Consent/Final Order Lead Agency: Not reported

Enforcement Type: STIPULATED JUDICIAL ORDER, WITH PENALTY

Enforcement Responsible Person: R1RL
Enforcement Responsible Sub-Organization: Not reported

SEP Sequence Number: Not reported

SEP Expenditure Amount: Not reported SEP Scheduled Completion Date: Not reported SEP Actual Date: Not reported SEP Defaulted Date: Not reported SEP Type: Not reported SEP Type Description: Not reported Proposed Amount: Not reported Final Monetary Amount: 8500 8500 Paid Amount: Final Count: Final Amount: 8500

Found Violation: Yes
Agency Which Determined Violation: EPA

Violation Short Description: LDR - General Date Violation was Determined: 19880712

Map ID MAP FINDINGS
Direction

Distance Elevation Site

Database(s)

E. J. GAISSER INC (Continued)

1000386210

**EDR ID Number** 

**EPA ID Number** 

Actual Return to Compliance Date: 19911028 Return to Compliance Qualifier: Observed Violation Responsible Agency: **EPA** Scheduled Compliance Date: 19881130 Enforcement Identifier: 015 19881020 Date of Enforcement Action: Enforcement Responsible Agency: **EPA Enforcement Docket Number:** Not reported **Enforcement Attorney:** Not reported Corrective Action Component:

Appeal Initiated Date:

Appeal Resolution Date:

Disposition Status Date:

Disposition Status:

Disposition Status:

Not reported

Not reported

Not reported

Not reported

Not reported

Not reported

Consent/Final Order Sequence Number:Not reported

Consent/Final Order Respondent Name: Not reported Consent/Final Order Lead Agency: Not reported

Enforcement Type: WRITTEN INFORMAL

Enforcement Responsible Person: Not reported Enforcement Responsible Sub-Organization: Not reported

SEP Sequence Number: Not reported

SEP Expenditure Amount: Not reported SEP Scheduled Completion Date: Not reported SEP Actual Date: Not reported SEP Defaulted Date: Not reported SEP Type: Not reported SEP Type Description: Not reported Proposed Amount: Not reported Final Monetary Amount: Not reported Paid Amount: Not reported Final Count: Not reported Final Amount: Not reported

Found Violation: Yes Agency Which Determined Violation: State

Date Violation was Determined:

Violation Short Description: TSD - Financial Requirements

19840420

Actual Return to Compliance Date: 19930715 Return to Compliance Qualifier: Observed Violation Responsible Agency: State Scheduled Compliance Date: Not reported Enforcement Identifier: 001 19840420 Date of Enforcement Action: Enforcement Responsible Agency: State **Enforcement Docket Number:** Not reported **Enforcement Attorney:** Not reported Corrective Action Component: Appeal Initiated Date: Not reported Appeal Resolution Date: Not reported

Appeal Initiated Date:

Appeal Resolution Date:

Disposition Status Date:

Not reported

Consent/Final Order Sequence Number:Not reported

Consent/Final Order Respondent Name: Not reported Consent/Final Order Lead Agency: Not reported

Enforcement Type: WRITTEN INFORMAL

Map ID MAP FINDINGS
Direction

Distance Elevation Site

Site Database(s) EPA ID Number

E. J. GAISSER INC (Continued)

1000386210

**EDR ID Number** 

Enforcement Responsible Person: Not reported Enforcement Responsible Sub-Organization: Not reported

SEP Sequence Number: Not reported

SEP Expenditure Amount: Not reported SEP Scheduled Completion Date: Not reported Not reported SEP Actual Date: SEP Defaulted Date: Not reported SEP Type: Not reported SEP Type Description: Not reported Proposed Amount: Not reported Final Monetary Amount: Not reported Paid Amount: Not reported Final Count: Not reported Final Amount: Not reported

Found Violation: Yes Agency Which Determined Violation: EPA

Violation Short Description: Generators - Pre-transport

Date Violation was Determined: 19880712 Actual Return to Compliance Date: 19930715 Return to Compliance Qualifier: Observed Violation Responsible Agency: **EPA** Scheduled Compliance Date: Not reported Enforcement Identifier: 000 19890125 Date of Enforcement Action: Enforcement Responsible Agency: State **Enforcement Docket Number:** Not reported

Enforcement Attorney: R1
Corrective Action Component: No

Appeal Initiated Date:

Appeal Resolution Date:

Disposition Status Date:

Disposition Status:

Disposition Status:

Not reported

Consent/Final Order Sequence Number:Not reported

Consent/Final Order Respondent Name: Not reported
Consent/Final Order Lead Agency: Not reported
Enforcement Type: REFERRAL TO ATTORNEY GENERAL

Enforcement Responsible Person: R1HJW
Enforcement Responsible Sub-Organization: Not reported

SEP Sequence Number: Not reported

SEP Expenditure Amount: Not reported SEP Scheduled Completion Date: Not reported SEP Actual Date: Not reported SEP Defaulted Date: Not reported SEP Type: Not reported SEP Type Description: Not reported Proposed Amount: Not reported Final Monetary Amount: Not reported Not reported Paid Amount: Final Count: Not reported Final Amount: Not reported

Found Violation: No

Agency Which Determined Violation:

Violation Short Description:

Not reported

Not reported

Not reported

Not reported

MAP FINDINGS Map ID Direction

Distance Elevation

**EDR ID Number** Site Database(s) **EPA ID Number** 

E. J. GAISSER INC (Continued)

1000386210

Actual Return to Compliance Date: Not reported Not reported Return to Compliance Qualifier: Violation Responsible Agency: Not reported Scheduled Compliance Date: Not reported Enforcement Identifier: Not reported Not reported Date of Enforcement Action: Enforcement Responsible Agency: Not reported Not reported **Enforcement Docket Number: Enforcement Attorney:** Not reported Corrective Action Component: Not reported Appeal Initiated Date: Not reported Appeal Resolution Date: Not reported Disposition Status Date: Not reported **Disposition Status:** Not reported Disposition Status Description: Not reported

Consent/Final Order Sequence Number:Not reported

Consent/Final Order Respondent Name: Not reported Consent/Final Order Lead Agency: Not reported

**Enforcement Type:** Not reported

Enforcement Responsible Person: Not reported Enforcement Responsible Sub-Organization: Not reported

SEP Sequence Number: Not reported

SEP Expenditure Amount: Not reported SEP Scheduled Completion Date: Not reported SEP Actual Date: Not reported SEP Defaulted Date: Not reported SEP Type: Not reported SEP Type Description: Not reported Proposed Amount: Not reported Final Monetary Amount: Not reported Paid Amount: Not reported Final Count: Not reported Final Amount: Not reported

Found Violation: Yes Agency Which Determined Violation: FPA

Date Violation was Determined:

Violation Short Description: Generators - Pre-transport

19880712

Not reported

Actual Return to Compliance Date: 19930715 Return to Compliance Qualifier: Observed Violation Responsible Agency: **EPA** Scheduled Compliance Date: Not reported Enforcement Identifier: 000 19890125 Date of Enforcement Action: Enforcement Responsible Agency: State **Enforcement Docket Number:** Not reported

**Enforcement Attorney:** R1 Corrective Action Component: No Appeal Initiated Date: Not reported Appeal Resolution Date: Not reported Disposition Status Date: Not reported **Disposition Status:** Not reported

Disposition Status Description: Consent/Final Order Sequence Number:Not reported

Consent/Final Order Respondent Name: Not reported Consent/Final Order Lead Agency: Not reported

**Enforcement Type:** REFERRAL TO ATTORNEY GENERAL

Direction Distance Elevation

Site Database(s) EPA ID Number

E. J. GAISSER INC (Continued)

1000386210

**EDR ID Number** 

Enforcement Responsible Person: R1HJW
Enforcement Responsible Sub-Organization: Not reported

SEP Sequence Number: Not reported

SEP Expenditure Amount: Not reported SEP Scheduled Completion Date: Not reported Not reported SEP Actual Date: SEP Defaulted Date: Not reported SEP Type: Not reported SEP Type Description: Not reported Proposed Amount: Not reported Final Monetary Amount: Not reported Paid Amount: Not reported Final Count: Not reported Final Amount: Not reported

Found Violation: Yes
Agency Which Determined Violation: State

Violation Short Description: TSD - Financial Requirements

Date Violation was Determined: 19900214
Actual Return to Compliance Date: 19930715
Return to Compliance Qualifier: Observed
Violation Responsible Agency: State

Scheduled Compliance Date: Not reported Enforcement Identifier: Not reported Date of Enforcement Action: Not reported Enforcement Responsible Agency: Not reported **Enforcement Docket Number:** Not reported **Enforcement Attorney:** Not reported Corrective Action Component: Not reported Not reported Appeal Initiated Date: Appeal Resolution Date: Not reported Disposition Status Date: Not reported Disposition Status: Not reported Disposition Status Description: Not reported

Consent/Final Order Sequence Number:Not reported

Consent/Final Order Respondent Name: Not reported Consent/Final Order Lead Agency: Not reported

Enforcement Type: Not reported

Enforcement Responsible Person: Not reported

Enforcement Responsible Sub-Organization: Not reported

SEP Sequence Number: Not reported

SEP Expenditure Amount: Not reported SEP Scheduled Completion Date: Not reported SEP Actual Date: Not reported SEP Defaulted Date: Not reported SEP Type: Not reported SEP Type Description: Not reported Proposed Amount: Not reported Final Monetary Amount: Not reported Not reported Paid Amount: Final Count: Not reported Final Amount: Not reported

Found Violation: No

Agency Which Determined Violation:

Violation Short Description:

Not reported

Not reported

Not reported

Not reported

MAP FINDINGS Map ID Direction

Distance Elevation

Site Database(s) **EPA ID Number** 

E. J. GAISSER INC (Continued)

1000386210

**EDR ID Number** 

Actual Return to Compliance Date: Not reported Not reported Return to Compliance Qualifier: Violation Responsible Agency: Not reported Scheduled Compliance Date: Not reported Enforcement Identifier: Not reported Not reported Date of Enforcement Action: Enforcement Responsible Agency: Not reported Not reported **Enforcement Docket Number: Enforcement Attorney:** Not reported Corrective Action Component: Not reported Appeal Initiated Date: Not reported Appeal Resolution Date: Not reported Disposition Status Date: Not reported **Disposition Status:** Not reported Disposition Status Description: Not reported

Consent/Final Order Sequence Number:Not reported

Consent/Final Order Respondent Name: Not reported Consent/Final Order Lead Agency: Not reported

**Enforcement Type:** Not reported

Enforcement Responsible Person: Not reported Enforcement Responsible Sub-Organization: Not reported

SEP Sequence Number: Not reported

SEP Expenditure Amount: Not reported SEP Scheduled Completion Date: Not reported SEP Actual Date: Not reported SEP Defaulted Date: Not reported SEP Type: Not reported SEP Type Description: Not reported Proposed Amount: Not reported Final Monetary Amount: Not reported Paid Amount: Not reported Final Count: Not reported Final Amount: Not reported

Found Violation: Yes Agency Which Determined Violation: State

Violation Short Description: TSD - Closure/Post-Closure

Date Violation was Determined: 19830922 Actual Return to Compliance Date: 19930715 Return to Compliance Qualifier: Observed Violation Responsible Agency: State Scheduled Compliance Date: 19840229 Enforcement Identifier: 800 Date of Enforcement Action: 19831102 Enforcement Responsible Agency: State **Enforcement Docket Number:** Not reported **Enforcement Attorney:** Not reported Corrective Action Component: Appeal Initiated Date: Not reported Appeal Resolution Date: Not reported Disposition Status Date: Not reported

**Disposition Status:** Not reported Not reported Disposition Status Description:

Consent/Final Order Sequence Number:Not reported

Consent/Final Order Respondent Name: Not reported Consent/Final Order Lead Agency: Not reported **Enforcement Type:** FINAL 3008(A) COMPLIANCE ORDER

Distance Elevation Site

ite Database(s) EPA ID Number

E. J. GAISSER INC (Continued)

1000386210

**EDR ID Number** 

Enforcement Responsible Person: Not reported Enforcement Responsible Sub-Organization: Not reported

SEP Sequence Number: Not reported

SEP Expenditure Amount: Not reported SEP Scheduled Completion Date: Not reported Not reported SEP Actual Date: SEP Defaulted Date: Not reported SEP Type: Not reported SEP Type Description: Not reported Proposed Amount: Not reported Final Monetary Amount: Not reported Paid Amount: Not reported Final Count: Not reported Final Amount: Not reported

Found Violation: Yes
Agency Which Determined Violation: State

Violation Short Description: TSD - Financial Requirements

Date Violation was Determined:19860312Actual Return to Compliance Date:19930715Return to Compliance Qualifier:ObservedViolation Responsible Agency:State

Scheduled Compliance Date: Not reported Enforcement Identifier: Not reported Date of Enforcement Action: Not reported Enforcement Responsible Agency: Not reported **Enforcement Docket Number:** Not reported **Enforcement Attorney:** Not reported Corrective Action Component: Not reported Not reported Appeal Initiated Date: Appeal Resolution Date: Not reported Disposition Status Date: Not reported Disposition Status: Not reported Disposition Status Description: Not reported

Consent/Final Order Sequence Number:Not reported

Consent/Final Order Respondent Name: Not reported Consent/Final Order Lead Agency: Not reported

Enforcement Type: Not reported

Enforcement Responsible Person:

Enforcement Responsible Sub-Organization:

Not reported

Not reported

SEP Sequence Number: Not reported

SEP Expenditure Amount: Not reported SEP Scheduled Completion Date: Not reported SEP Actual Date: Not reported SEP Defaulted Date: Not reported SEP Type: Not reported SEP Type Description: Not reported Proposed Amount: Not reported Final Monetary Amount: Not reported Not reported Paid Amount: Final Count: Not reported Final Amount: Not reported

Found Violation: Yes Agency Which Determined Violation: EPA

Violation Short Description: Generators - Pre-transport

Date Violation was Determined: 19880712

Distance Elevation

on Site Database(s) EPA ID Number

E. J. GAISSER INC (Continued)

1000386210

**EDR ID Number** 

Actual Return to Compliance Date: 19930715 Return to Compliance Qualifier: Observed Violation Responsible Agency: **EPA** Scheduled Compliance Date: Not reported Enforcement Identifier: 000 19931001 Date of Enforcement Action: Enforcement Responsible Agency: State **Enforcement Docket Number:** Not reported **Enforcement Attorney:** R1 Corrective Action Component: No

Appeal Initiated Date:

Appeal Resolution Date:

Disposition Status Date:

Disposition Status:

Not reported

Consent/Final Order Sequence Number:Not reported

Consent/Final Order Respondent Name: Not reported Consent/Final Order Lead Agency: Not reported

Enforcement Type: STIPULATED JUDICIAL ORDER, WITH PENALTY

Enforcement Responsible Person: R1RL
Enforcement Responsible Sub-Organization: Not reported

SEP Sequence Number: Not reported

SEP Expenditure Amount: Not reported SEP Scheduled Completion Date: Not reported SEP Actual Date: Not reported SEP Defaulted Date: Not reported SEP Type: Not reported SEP Type Description: Not reported Proposed Amount: Not reported Final Monetary Amount: 8500 8500 Paid Amount: Final Count: Final Amount: 8500

Found Violation: Yes Agency Which Determined Violation: State

TSD - General Violation Short Description: Date Violation was Determined: 19830922 Actual Return to Compliance Date: 19840517 Return to Compliance Qualifier: Observed Violation Responsible Agency: State Scheduled Compliance Date: 19840331 Enforcement Identifier: 800 Date of Enforcement Action: 19831102 Enforcement Responsible Agency: State **Enforcement Docket Number:** Not reported **Enforcement Attorney:** Not reported Corrective Action Component: Appeal Initiated Date: Not reported Appeal Resolution Date: Not reported Disposition Status Date: Not reported **Disposition Status:** Not reported

Disposition Status Description: Consent/Final Order Sequence Number:Not reported

Consent/Final Order Respondent Name: Not reported
Consent/Final Order Lead Agency: Not reported
Enforcement Type: FINAL 3008(A) COMPLIANCE ORDER

Not reported

Distance Elevation

Site Database(s) EPA ID Number

E. J. GAISSER INC (Continued)

1000386210

**EDR ID Number** 

Enforcement Responsible Person: Not reported Enforcement Responsible Sub-Organization: Not reported

SEP Sequence Number: Not reported

SEP Expenditure Amount: Not reported SEP Scheduled Completion Date: Not reported Not reported SEP Actual Date: SEP Defaulted Date: Not reported SEP Type: Not reported SEP Type Description: Not reported Proposed Amount: Not reported Final Monetary Amount: Not reported Paid Amount: Not reported Final Count: Not reported Final Amount: Not reported

Found Violation: Yes
Agency Which Determined Violation: State

Violation Short Description: Generators - Pre-transport

Date Violation was Determined: 20010718 Actual Return to Compliance Date: 20011015 Return to Compliance Qualifier: Documented Violation Responsible Agency: State Scheduled Compliance Date: Not reported Enforcement Identifier: 001 20010917 Date of Enforcement Action: Enforcement Responsible Agency: State

Enforcement Docket Number: WSWDH-01173
Enforcement Attorney: Not reported

Corrective Action Component: No

Appeal Initiated Date:

Appeal Resolution Date:

Disposition Status Date:

Disposition Status:

Not reported

Consent/Final Order Sequence Number:Not reported

Consent/Final Order Respondent Name: Not reported Consent/Final Order Lead Agency: Not reported

Enforcement Type: WRITTEN INFORMAL
Enforcement Responsible Person: RFGCT
Enforcement Responsible Sub-Organization: Not reported

SEP Sequence Number: Not reported

SEP Expenditure Amount: Not reported SEP Scheduled Completion Date: Not reported SEP Actual Date: Not reported SEP Defaulted Date: Not reported SEP Type: Not reported SEP Type Description: Not reported Proposed Amount: Not reported Final Monetary Amount: Not reported Not reported Paid Amount: Final Count: Not reported Final Amount: Not reported

Found Violation: No

Agency Which Determined Violation:

Violation Short Description:

Date Violation was Determined:

Not reported

Not reported

Distance Elevation Site EDR ID Number

Database(s) EPA ID Number

E. J. GAISSER INC (Continued) 1000386210

Actual Return to Compliance Date: Not reported Not reported Return to Compliance Qualifier: Violation Responsible Agency: Not reported Scheduled Compliance Date: Not reported Enforcement Identifier: Not reported Date of Enforcement Action: Not reported Not reported Enforcement Responsible Agency: **Enforcement Docket Number:** Not reported Not reported **Enforcement Attorney:** Corrective Action Component: Not reported Appeal Initiated Date: Not reported Not reported Appeal Resolution Date: Disposition Status Date: Not reported **Disposition Status:** Not reported Disposition Status Description: Not reported

Consent/Final Order Sequence Number:Not reported

Consent/Final Order Respondent Name: Not reported Consent/Final Order Lead Agency: Not reported

Enforcement Type: Not reported

Enforcement Responsible Person: Not reported Enforcement Responsible Sub-Organization: Not reported

SEP Sequence Number: Not reported

SEP Expenditure Amount: Not reported SEP Scheduled Completion Date: Not reported SEP Actual Date: Not reported Not reported SEP Defaulted Date: SEP Type: Not reported SEP Type Description: Not reported Proposed Amount: Not reported Final Monetary Amount: Not reported Paid Amount: Not reported Final Count: Not reported Final Amount: Not reported

**Evaluation Action Summary:** 

Evaluation Date: 19900214
Evaluation Responsible Agency: State
Found Violation: Yes

Evaluation Type Description: COMPLIANCE EVALUATION INSPECTION ON-SITE

Evaluation Responsible Person Identifier: R1DS Evaluation Responsible Sub-Organization: Not reported Actual Return to Compliance Date: 19930715 Scheduled Compliance Date: Not reported Date of Request: Not reported Date Response Received: Not reported Request Agency: Not reported Former Citation: Not reported

Evaluation Date: 19880712
Evaluation Responsible Agency: EPA
Found Violation: Yes

Evaluation Type Description: COMPLIANCE EVALUATION INSPECTION ON-SITE

Evaluation Responsible Person Identifier: R1

Evaluation Responsible Sub-Organization:

Actual Return to Compliance Date:

Scheduled Compliance Date:

Date of Request:

Not reported

Not reported

Not reported

Distance Elevation Site EDR ID Number

Database(s) EPA ID Number

E. J. GAISSER INC (Continued) 1000386210

Date Response Received:

Request Agency:

Former Citation:

Not reported

Not reported

Not reported

Evaluation Date: 19830922
Evaluation Responsible Agency: State
Found Violation: Yes

Evaluation Type Description: COMPLIANCE EVALUATION INSPECTION ON-SITE

Evaluation Responsible Person Identifier: Not reported Evaluation Responsible Sub-Organization: Not reported 19930715 Actual Return to Compliance Date: 19840229 Scheduled Compliance Date: Date of Request: Not reported Date Response Received: Not reported Request Agency: Not reported Former Citation: Not reported

Evaluation Date: 19880712
Evaluation Responsible Agency: EPA
Found Violation: Yes

Evaluation Type Description: COMPLIANCE EVALUATION INSPECTION ON-SITE

Evaluation Responsible Person Identifier: R1

Evaluation Responsible Sub-Organization:

Actual Return to Compliance Date:

Scheduled Compliance Date:

Date of Request:

Date Response Received:

Request Agency:

Former Citation:

Not reported

Not reported

Not reported

Not reported

Not reported

Evaluation Date: 19880712
Evaluation Responsible Agency: EPA
Found Violation: Yes

Evaluation Type Description: COMPLIANCE EVALUATION INSPECTION ON-SITE

Evaluation Responsible Person Identifier: R1

Evaluation Responsible Sub-Organization:
Actual Return to Compliance Date:
Scheduled Compliance Date:
Not reported
Date of Request:
Not reported
Date Response Received:
Request Agency:
Not reported
Not reported
Not reported
Reverse Agency:
Not reported
Not reported
Not reported

Evaluation Date: 19930715
Evaluation Responsible Agency: State
Found Violation: Yes

Evaluation Type Description: COMPLIANCE EVALUATION INSPECTION ON-SITE

Evaluation Responsible Person Identifier: R1DKS Evaluation Responsible Sub-Organization: Not reported Actual Return to Compliance Date: 19931110 Scheduled Compliance Date: Not reported Date of Request: Not reported Date Response Received: Not reported Request Agency: Not reported Former Citation: Not reported

Evaluation Date: 19840515

Direction Distance Elevation

stance EDR ID Number evation Site Database(s) EPA ID Number

E. J. GAISSER INC (Continued)

1000386210

Evaluation Responsible Agency: State Found Violation: No

Evaluation Type Description: NON-FINANCIAL RECORD REVIEW

Evaluation Responsible Person Identifier: Not reported **Evaluation Responsible Sub-Organization:** Not reported Actual Return to Compliance Date: Not reported Scheduled Compliance Date: Not reported Date of Request: Not reported Date Response Received: Not reported Request Agency: Not reported Former Citation: Not reported

Evaluation Date: 19880712
Evaluation Responsible Agency: EPA
Found Violation: Yes

Evaluation Type Description: COMPLIANCE EVALUATION INSPECTION ON-SITE

Evaluation Responsible Person Identifier: R1

Evaluation Responsible Sub-Organization:

Actual Return to Compliance Date:

Scheduled Compliance Date:

Date of Request:

Date Response Received:

Request Agency:

Former Citation:

Not reported

Not reported

Not reported

Not reported

Evaluation Date: 20050301
Evaluation Responsible Agency: State
Found Violation: No

Evaluation Type Description: FOCUSED COMPLIANCE INSPECTION

Evaluation Responsible Person Identifier: **ICRCT** Evaluation Responsible Sub-Organization: Not reported Actual Return to Compliance Date: Not reported Scheduled Compliance Date: Not reported Date of Request: Not reported Date Response Received: Not reported Request Agency: Not reported Former Citation: Not reported

Evaluation Date: 19860312
Evaluation Responsible Agency: State
Found Violation: Yes

Evaluation Type Description: COMPLIANCE EVALUATION INSPECTION ON-SITE

Evaluation Responsible Person Identifier: Not reported Evaluation Responsible Sub-Organization: Not reported Actual Return to Compliance Date: 19930715 Scheduled Compliance Date: Not reported Date of Request: Not reported Date Response Received: Not reported Request Agency: Not reported Former Citation: Not reported

Evaluation Date: 19880712
Evaluation Responsible Agency: EPA
Found Violation: Yes

Evaluation Type Description: COMPLIANCE EVALUATION INSPECTION ON-SITE

Evaluation Responsible Person Identifier: R1

Evaluation Responsible Sub-Organization: Not reported

Distance
Elevation Site

EDR ID Number
Database(s) EPA ID Number

E. J. GAISSER INC (Continued)

1000386210

Actual Return to Compliance Date: 19930715
Scheduled Compliance Date: Not reported
Date of Request: Not reported
Date Response Received: Not reported
Request Agency: Not reported
Former Citation: Not reported

Evaluation Date: 19880712
Evaluation Responsible Agency: EPA
Found Violation: Yes

Evaluation Type Description: COMPLIANCE EVALUATION INSPECTION ON-SITE

Evaluation Responsible Person Identifier: R1

Evaluation Responsible Sub-Organization:

Actual Return to Compliance Date:

Scheduled Compliance Date:

Date of Request:

Date Response Received:

Request Agency:

Former Citation:

Not reported

Not reported

Not reported

Not reported

Not reported

Not reported

Evaluation Date: 19880712
Evaluation Responsible Agency: EPA
Found Violation: Yes

Evaluation Type Description: COMPLIANCE EVALUATION INSPECTION ON-SITE

Evaluation Responsible Person Identifier: R1

Evaluation Responsible Sub-Organization:

Actual Return to Compliance Date:

Scheduled Compliance Date:

Date of Request:

Date Response Received:

Request Agency:

Former Citation:

Not reported

Not reported

Not reported

Not reported

Not reported

Not reported

Evaluation Date: 20061204
Evaluation Responsible Agency: State
Found Violation: Yes

Evaluation Type Description: FINANCIAL RECORD REVIEW

Evaluation Responsible Person Identifier: **MALCT** Not reported Evaluation Responsible Sub-Organization: Actual Return to Compliance Date: 20070215 Scheduled Compliance Date: Not reported Date of Request: Not reported Date Response Received: Not reported Request Agency: Not reported Former Citation: Not reported

Evaluation Date: 19860312
Evaluation Responsible Agency: State
Found Violation: Yes

Evaluation Type Description: COMPLIANCE SCHEDULE EVALUATION

Evaluation Responsible Person Identifier:

Evaluation Responsible Sub-Organization:

Actual Return to Compliance Date:

Scheduled Compliance Date:

Date of Request:

Date Response Received:

Request Agency:

Not reported

Not reported

Not reported

MAP FINDINGS Map ID

Direction Distance

**EDR ID Number** Elevation Site Database(s) **EPA ID Number** 

E. J. GAISSER INC (Continued)

1000386210

Former Citation: Not reported

20090717 **Evaluation Date:** Evaluation Responsible Agency: State Found Violation:

**Evaluation Type Description:** FINANCIAL RECORD REVIEW

Evaluation Responsible Person Identifier: **MALCT** Evaluation Responsible Sub-Organization: Not reported Actual Return to Compliance Date: Not reported Scheduled Compliance Date: Not reported Date of Request: Not reported Date Response Received: Not reported Request Agency: Not reported Former Citation: Not reported

**Evaluation Date:** 19880712 Evaluation Responsible Agency: **EPA** Found Violation: Yes

COMPLIANCE EVALUATION INSPECTION ON-SITE **Evaluation Type Description:** 

Evaluation Responsible Person Identifier: R1

Evaluation Responsible Sub-Organization: Not reported Actual Return to Compliance Date: 19930715 Scheduled Compliance Date: Not reported Date of Request: Not reported Date Response Received: Not reported Request Agency: Not reported Former Citation: Not reported

**Evaluation Date:** 19840509

Evaluation Responsible Agency: EPA-Initiated Oversight/Observation/Training Actions

Found Violation:

Evaluation Type Description: COMPLIANCE SCHEDULE EVALUATION

Evaluation Responsible Person Identifier: Not reported Evaluation Responsible Sub-Organization: Not reported Actual Return to Compliance Date: Not reported Scheduled Compliance Date: Not reported Date of Request: Not reported Date Response Received: Not reported Request Agency: Not reported Former Citation: Not reported

19880712 **Evaluation Date:** Evaluation Responsible Agency: **EPA** Found Violation: Yes

COMPLIANCE EVALUATION INSPECTION ON-SITE Evaluation Type Description:

Evaluation Responsible Person Identifier:

Evaluation Responsible Sub-Organization: Not reported 19930715 Actual Return to Compliance Date: Scheduled Compliance Date: Not reported Date of Request: Not reported Date Response Received: Not reported Request Agency: Not reported Former Citation: Not reported

**Evaluation Date:** 19880712

Evaluation Responsible Agency: EPA-Initiated Oversight/Observation/Training Actions

Found Violation: Yes

Distance Elevation Site EDR ID Number

Database(s) EPA ID Number

E. J. GAISSER INC (Continued)

1000386210

Evaluation Type Description: COMPLIANCE EVALUATION INSPECTION ON-SITE

Evaluation Responsible Person Identifier: Not reported Evaluation Responsible Sub-Organization: Not reported Actual Return to Compliance Date: 19911028 Scheduled Compliance Date: 19881130 Date of Request: Not reported Not reported Date Response Received: Request Agency: Not reported Former Citation: Not reported

Evaluation Date: 19840420
Evaluation Responsible Agency: State
Found Violation: Yes

Evaluation Type Description: FINANCIAL RECORD REVIEW

Evaluation Responsible Person Identifier: Not reported Not reported Evaluation Responsible Sub-Organization: Actual Return to Compliance Date: 19930715 Scheduled Compliance Date: Not reported Date of Request: Not reported Date Response Received: Not reported Request Agency: Not reported Former Citation: Not reported

Evaluation Date: 19880712
Evaluation Responsible Agency: EPA
Found Violation: Yes

Evaluation Type Description: COMPLIANCE EVALUATION INSPECTION ON-SITE

Evaluation Responsible Person Identifier: R1

Evaluation Responsible Sub-Organization:

Actual Return to Compliance Date:

Scheduled Compliance Date:

Date of Request:

Date Response Received:

Request Agency:

Former Citation:

Not reported

Not reported

Not reported

Not reported

Not reported

Evaluation Date: 19840509

Evaluation Responsible Agency: EPA-Initiated Oversight/Observation/Training Actions

Found Violation: No

Evaluation Type Description: COMPLIANCE EVALUATION INSPECTION ON-SITE

Evaluation Responsible Person Identifier: Not reported Evaluation Responsible Sub-Organization: Not reported Actual Return to Compliance Date: Not reported Not reported Scheduled Compliance Date: Not reported Date of Request: Date Response Received: Not reported Request Agency: Not reported Former Citation: Not reported

Evaluation Date: 19880712
Evaluation Responsible Agency: EPA
Found Violation: Yes

Evaluation Type Description: COMPLIANCE EVALUATION INSPECTION ON-SITE

Evaluation Responsible Person Identifier: R1

Evaluation Responsible Sub-Organization:
Actual Return to Compliance Date:

Scheduled Compliance Date:

Not reported
Not reported

Distance
Elevation Site Database(s)

E. J. GAISSER INC (Continued) 1000386210

Date of Request:

Date Response Received:

Request Agency:

Former Citation:

Not reported

Not reported

Not reported

Not reported

Evaluation Date: 19900214
Evaluation Responsible Agency: State
Found Violation: Yes

Evaluation Type Description: COMPLIANCE EVALUATION INSPECTION ON-SITE

Evaluation Responsible Person Identifier: R1DS Evaluation Responsible Sub-Organization: Not reported Actual Return to Compliance Date: 19930715 Scheduled Compliance Date: Not reported Date of Request: Not reported Date Response Received: Not reported Request Agency: Not reported Former Citation: Not reported

Evaluation Date: 19840509
Evaluation Responsible Agency: State
Found Violation: No

Evaluation Type Description: COMPLIANCE SCHEDULE EVALUATION

Evaluation Responsible Person Identifier: Not reported Evaluation Responsible Sub-Organization: Not reported Not reported Actual Return to Compliance Date: Not reported Scheduled Compliance Date: Date of Request: Not reported Date Response Received: Not reported Request Agency: Not reported Not reported Former Citation:

Evaluation Date: 19830922
Evaluation Responsible Agency: State
Found Violation: Yes

Evaluation Type Description: COMPLIANCE EVALUATION INSPECTION ON-SITE

Evaluation Responsible Person Identifier: Not reported Evaluation Responsible Sub-Organization: Not reported Actual Return to Compliance Date: 19930715 Scheduled Compliance Date: 19840229 Date of Request: Not reported Date Response Received: Not reported Not reported Request Agency: Former Citation: Not reported

Evaluation Date: 19860312
Evaluation Responsible Agency: State
Found Violation: Yes

Evaluation Type Description: COMPLIANCE EVALUATION INSPECTION ON-SITE

Evaluation Responsible Person Identifier: Not reported Evaluation Responsible Sub-Organization: Not reported Actual Return to Compliance Date: 19930715 Scheduled Compliance Date: Not reported Not reported Date of Request: Date Response Received: Not reported Request Agency: Not reported Former Citation: Not reported

**EDR ID Number** 

**EPA ID Number** 

Distance Elevation Site EDR ID Number

Database(s) EPA ID Number

E. J. GAISSER INC (Continued) 1000386210

Evaluation Date: 19880712
Evaluation Responsible Agency: EPA
Found Violation: Yes

Evaluation Type Description: COMPLIANCE EVALUATION INSPECTION ON-SITE

Evaluation Responsible Person Identifier: R1

Evaluation Responsible Sub-Organization:

Actual Return to Compliance Date:

Scheduled Compliance Date:

Date of Request:

Date Response Received:

Request Agency:

Former Citation:

Not reported

Not reported

Not reported

Not reported

Not reported

Evaluation Date: 19830922
Evaluation Responsible Agency: State
Found Violation: Yes

Evaluation Type Description: COMPLIANCE EVALUATION INSPECTION ON-SITE

Evaluation Responsible Person Identifier: Not reported Evaluation Responsible Sub-Organization: Not reported Actual Return to Compliance Date: 19840517 Scheduled Compliance Date: 19840331 Date of Request: Not reported Date Response Received: Not reported Request Agency: Not reported Former Citation: Not reported

Evaluation Date: 20010718
Evaluation Responsible Agency: State
Found Violation: Yes

Evaluation Type Description: COMPLIANCE EVALUATION INSPECTION ON-SITE

Evaluation Responsible Person Identifier: **RFGCT** Evaluation Responsible Sub-Organization: Not reported Actual Return to Compliance Date: 20011015 Scheduled Compliance Date: Not reported Date of Request: Not reported Date Response Received: Not reported Request Agency: Not reported Former Citation: Not reported

Evaluation Date: 20000920
Evaluation Responsible Agency: State
Found Violation: No

Evaluation Type Description: COMPLIANCE EVALUATION INSPECTION ON-SITE

Evaluation Responsible Person Identifier: DKSCT Evaluation Responsible Sub-Organization: Not reported Actual Return to Compliance Date: Not reported Scheduled Compliance Date: Not reported Date of Request: Not reported Date Response Received: Not reported Request Agency: Not reported Former Citation: Not reported

Direction Distance

Elevation Site Database(s) EPA ID Number

### E. J. GAISSER INC (Continued)

1000386210

**EDR ID Number** 

2020 COR ACTION:

EPA ID: CTD049595754

Region: 1

Action: Remedy Construction

ICIS:

Enforcement Action ID: CT000A000090010015000021

FRS ID: 110000317719

Action Name: E J GAISSER, INC 090010015000021

Facility Name: E J GAISSER, INC
Facility Address: 49 LIBERTY PLACE
STAMFORD, CT 06902

Enforcement Action Type: Notice of Violation Facility County: FAIRFIELD

Program System Acronym: AIR

Enforcement Action Forum Desc: Administrative - Informal

EA Type Code: NOV Facility SIC Code: 2796 Federal Facility ID: Not re

Federal Facility ID:

Latitude in Decimal Degrees:

Longitude in Decimal Degrees:

Permit Type Desc:

Not reported

1.03589

-73.54983

Not reported

Program System Acronym: CT0000000900100150

Facility NAICS Code: 323122
Tribal Land Code: Not reported

Enforcement Action ID: CT000A000090010015000019

FRS ID: 110000317719

Action Name: E J GAISSER, INC 090010015000019

Facility Name: E J GAISSER, INC
Facility Address: 49 LIBERTY PLACE
STAMFORD, CT 06902
Enforcement Action Type: Administrative Order

Facility County: FAIRFIELD

Program System Acronym: AIR

Enforcement Action Forum Desc: Administrative - Formal

EA Type Code: SCAAAO
Facility SIC Code: 2796
Federal Facility ID: Not reported
Latitude in Decimal Degrees: 41.03589
Longitude in Decimal Degrees: -73.54983
Permit Type Desc: Not reported

Program System Acronym: CT0000000900100150

Facility NAICS Code: 323122
Tribal Land Code: Not reported

Enforcement Action ID: CT000A000090010015000017

FRS ID: 110000317719

Action Name: E J GAISSER, INC 090010015000017

Facility Name: E J GAISSER, INC
Facility Address: 49 LIBERTY PLACE
STAMFORD, CT 06902
Enforcement Action Type: Notice of Violation

Facility County: FAIRFIELD

Program System Acronym: AIR

Enforcement Action Forum Desc: Administrative - Informal

MAP FINDINGS Map ID

Direction Distance

**EDR ID Number** Elevation Site Database(s) **EPA ID Number** 

### E. J. GAISSER INC (Continued)

1000386210

EA Type Code: NOV Facility SIC Code: 2796 Federal Facility ID: Not reported Latitude in Decimal Degrees: 41.03589 Longitude in Decimal Degrees: -73.54983 Permit Type Desc: Not reported

CT0000000900100150 Program System Acronym:

Facility NAICS Code: 323122 Tribal Land Code: Not reported

CT000A0000090010015000010 Enforcement Action ID:

FRS ID: 110000317719

E J GAISSER, INC 090010015000010 Action Name:

Facility Name: E J GAISSER, INC Facility Address: 49 LIBERTY PLACE STAMFORD, CT 06902 Notice of Violation

Enforcement Action Type: Facility County: **FAIRFIELD** 

Program System Acronym: AIR

Enforcement Action Forum Desc: Administrative - Informal

EA Type Code: NOV Facility SIC Code: 2796 Federal Facility ID: Not reported Latitude in Decimal Degrees: 41.03589 Longitude in Decimal Degrees: -73.54983 Permit Type Desc: Not reported

Program System Acronym: CT0000000900100150

Facility NAICS Code: 323122 Tribal Land Code: Not reported

Enforcement Action ID: CT000A0000090010015000004

FRS ID: 110000317719

Action Name: E J GAISSER, INC 090010015000004

E J GAISSER, INC Facility Name: 49 LIBERTY PLACE Facility Address: STAMFORD, CT 06902 Enforcement Action Type: Notice of Violation

Facility County: **FAIRFIELD** 

Program System Acronym: **AIR** 

Enforcement Action Forum Desc: Administrative - Informal

EA Type Code: NOV Facility SIC Code: 2796 Federal Facility ID: Not reported Latitude in Decimal Degrees: 41.03589 Longitude in Decimal Degrees: -73.54983 Permit Type Desc: Not reported

Program System Acronym: CT0000000900100150

Facility NAICS Code: 323122 Tribal Land Code: Not reported

FINDS:

Registry ID: 110000317719

Click Here for FRS Facility Detail Report:

Environmental Interest/Information System:

Direction Distance Elevation

Site Database(s) EPA ID Number

### E. J. GAISSER INC (Continued)

1000386210

**EDR ID Number** 

AFS (Aerometric Information Retrieval System (AIRS) Facility Subsystem) replaces the former Compliance Data System (CDS), the National Emission Data System (NEDS), and the Storage and Retrieval of Aerometric Data (SAROAD). AIRS is the national repository for information concerning airborne pollution in the United States. AFS is used to track emissions and compliance data from industrial plants. AFS data are utilized by states to prepare State Implementation Plans to comply with regulatory programs and by EPA as an input for the estimation of total national emissions. AFS is undergoing a major redesign to support facility operating permits required under Title V of the Clean Air Act.

### AIR EMISSIONS CLASSIFICATION UNKNOWN

US EPA TRIS (Toxics Release Inventory System) contains information from facilities on the amounts of over 300 listed toxic chemicals that these facilities release directly to air, water, land, or that are transported off-site.

RCRAInfo is a national information system that supports the Resource Conservation and Recovery Act (RCRA) program through the tracking of events and activities related to facilities that generate, transport, and treat, store, or dispose of hazardous waste. RCRAInfo allows RCRA program staff to track the notification, permit, compliance, and corrective action activities required under RCRA.

#### AIR MINOR

Connecticut Site Information Management System (SIMS) is part of a suite of web-based applications designed to allow the Connecticut Department of Environmental Protection (DEP) staff to harmonize environmental interest information from disparate systems in a single agency-wide data repository (known as CFI). SIMS provides tools for identifying and resolving duplicate data, querying data (using both tabular and geospatial methods), and viewing/maintaining documents associated to the data.

<u>Click this hyperlink</u> while viewing on your computer to access additional FINDS: detail in the EDR Site Report.

## NJ MANIFEST:

EPA Id: CTD049595754
Mail Address: LIBERTY PL

Mail City/State/Zip: STAMFORD, CT 06902

Facility Phone: Not reported **Emergency Phone:** Not reported Contact: GENE GAISSER Comments: Not reported SIC Code: Not reported County: CT001 Municipal: Not reported Previous EPA Id: Not reported Gen Flag: Not reported Trans Flag: Not reported TSDF Flag: Not reported Name Change: Not reported Date Change: Not reported

### Manifest:

 Manifest Number:
 000260191VES

 EPA ID:
 CTD049595754

 Date Shipped:
 06/06/2008

 TSDF EPA ID:
 NJD002454544

Direction Distance Elevation

Site Database(s) EPA ID Number

### E. J. GAISSER INC (Continued)

1000386210

**EDR ID Number** 

Transporter EPA ID: NJD080631369 Transporter 2 EPA ID: Not reported Transporter 3 EPA ID: Not reported Transporter 4 EPA ID: Not reported Transporter 5 EPA ID: Not reported Not reported Transporter 6 EPA ID: Not reported Transporter 7 EPA ID: Not reported Transporter 8 EPA ID: Transporter 9 EPA ID: Not reported Transporter 10 EPA ID: Not reported 06/06/2008 Date Trans1 Transported Waste: Date Trans2 Transported Waste: Not reported Date Trans3 Transported Waste: Not reported Date Trans4 Transported Waste: Not reported Date Trans5 Transported Waste: Not reported Date Trans6 Transported Waste: Not reported Date Trans7 Transported Waste: Not reported Date Trans8 Transported Waste: Not reported Date Trans9 Transported Waste: Not reported Not reported Date Trans10 Transported Waste: Date TSDF Received Waste: 06/11/2008 TSDF EPA Facility Name: Not reported Not reported QTY Units: Transporter SEQ ID: Not reported Transporter-1 Date: Not reported Waste SEQ ID: Not reported Waste Type Code 2: Not reported Waste Type Code 3: Not reported Waste Type Code 4: Not reported Waste Type Code 5: Not reported Waste Type Code 6: Not reported Date Accepted: Not reported Manifest Discrepancy Type: Not reported Data Entry Number: Not reported

Was Load Rejected: STAMFORD, CT 06902

Reason Load Was Rejected: Not reported

Waste:

Manifest Year:
Waste Code:
Hand Code:
Quantity:
Not reported
F003
H061
H061
18800 P

Manifest Year:
Waste Code:
Hand Code:
Quantity:
Not reported
D001
H061
H061
R00 P

Manifest Year:
Waste Code:
Hand Code:
Quantity:
Not reported
D001
H061
H061
1600 P

 Manifest Number:
 000260190VES

 EPA ID:
 CTD049595754

 Date Shipped:
 06/06/2008

 TSDF EPA ID:
 NJD980536593

Distance
Elevation Site Database(s)

E. J. GAISSER INC (Continued)

1000386210

**EDR ID Number** 

**EPA ID Number** 

Transporter EPA ID: NJD080631369 NJD054126164 Transporter 2 EPA ID: Transporter 3 EPA ID: Not reported Transporter 4 EPA ID: Not reported Transporter 5 EPA ID: Not reported Transporter 6 EPA ID: Not reported Not reported Transporter 7 EPA ID: Transporter 8 EPA ID: Not reported Transporter 9 EPA ID: Not reported Transporter 10 EPA ID: Not reported 06/06/2008 Date Trans1 Transported Waste: Date Trans2 Transported Waste: 06/13/2008 Date Trans3 Transported Waste: Not reported Date Trans4 Transported Waste: Not reported Date Trans5 Transported Waste: Not reported Not reported Date Trans6 Transported Waste: Date Trans7 Transported Waste: Not reported Date Trans8 Transported Waste: Not reported Date Trans9 Transported Waste: Not reported Date Trans10 Transported Waste: Not reported Date TSDF Received Waste: 06/16/2008 TSDF EPA Facility Name: Not reported QTY Units: Not reported Transporter SEQ ID: Not reported Not reported Transporter-1 Date: Waste SEQ ID: Not reported Waste Type Code 2: Not reported Waste Type Code 3: Not reported Waste Type Code 4: Not reported Waste Type Code 5: Not reported Waste Type Code 6: Not reported Not reported Date Accepted: Manifest Discrepancy Type: Not reported Data Entry Number: Not reported

Was Load Rejected: STAMFORD, CT 06902

Reason Load Was Rejected: Not reported

Waste:

Manifest Year:
Waste Code:
D001
Hand Code:
H141
Quantity:
Not reported
H141
400 P

Count: 5 records. ORPHAN SUMMARY

City	EDR ID	Site Name	Site Address	Zip	Database(s)
GREENWICH	1014878377	OLD GREENWICH FIRE STATION	SOUND BEACH AVENUE	06870	FINDS
STAMFORD	S119088814		COVER PARK (2 AREAS)		CT SWF/LF
STAMFORD	S110762461	CITY OF STAMFORD/OPERATIONS/JAY MA	DOROTHY HEROY PARK/ RIDING STA	06902	CT LUST
STAMFORD	S119088816		DYKE PARK		CT SWF/LF
STAMFORD	S106508045	RICHMOND GROUP	RIPPOWAM PARK, ADJACENT TO 104	06902	CT LUST, CT CPCS

To maintain currency of the following federal and state databases, EDR contacts the appropriate governmental agency on a monthly or quarterly basis, as required.

**Number of Days to Update:** Provides confirmation that EDR is reporting records that have been updated within 90 days from the date the government agency made the information available to the public.

### STANDARD ENVIRONMENTAL RECORDS

### Lists of Federal NPL (Superfund) sites

NPL: National Priority List

National Priorities List (Superfund). The NPL is a subset of CERCLIS and identifies over 1,200 sites for priority cleanup under the Superfund Program. NPL sites may encompass relatively large areas. As such, EDR provides polygon coverage for over 1,000 NPL site boundaries produced by EPA's Environmental Photographic Interpretation Center (EPIC) and regional EPA offices.

Date of Government Version: 01/25/2023 Source: EPA
Date Data Arrived at EDR: 02/03/2023 Telephone: N/A

Number of Days to Update: 25 Next Scheduled EDR Contact: 04/10/2023
Data Release Frequency: Quarterly

**NPL Site Boundaries** 

Sources

EPA's Environmental Photographic Interpretation Center (EPIC)

Telephone: 202-564-7333

EPA Region 1 EPA Region 6

Telephone 617-918-1143 Telephone: 214-655-6659

EPA Region 3 EPA Region 7

Telephone 215-814-5418 Telephone: 913-551-7247

EPA Region 4 EPA Region 8

Telephone 404-562-8033 Telephone: 303-312-6774

EPA Region 5 EPA Region 9

Telephone 312-886-6686 Telephone: 415-947-4246

EPA Region 10

Telephone 206-553-8665

Proposed NPL: Proposed National Priority List Sites

A site that has been proposed for listing on the National Priorities List through the issuance of a proposed rule in the Federal Register. EPA then accepts public comments on the site, responds to the comments, and places on the NPL those sites that continue to meet the requirements for listing.

Date of Government Version: 01/25/2023 Source: EPA
Date Data Arrived at EDR: 02/02/2023 Telephone: N/A

Next Scheduled EDR Contact: 04/10/2023
Data Release Frequency: Quarterly

NPL LIENS: Federal Superfund Liens

Federal Superfund Liens. Under the authority granted the USEPA by CERCLA of 1980, the USEPA has the authority to file liens against real property in order to recover remedial action expenditures or when the property owner received notification of potential liability. USEPA compiles a listing of filed notices of Superfund Liens.

Date of Government Version: 10/15/1991 Date Data Arrived at EDR: 02/02/1994 Date Made Active in Reports: 03/30/1994

Number of Days to Update: 56

Source: EPA

Telephone: 202-564-4267 Last EDR Contact: 08/15/2011

Next Scheduled EDR Contact: 11/28/2011 Data Release Frequency: No Update Planned

### Lists of Federal Delisted NPL sites

Delisted NPL: National Priority List Deletions

The National Oil and Hazardous Substances Pollution Contingency Plan (NCP) establishes the criteria that the EPA uses to delete sites from the NPL. In accordance with 40 CFR 300.425.(e), sites may be deleted from the NPL where no further response is appropriate.

Date of Government Version: 01/25/2023 Date Data Arrived at EDR: 02/02/2023 Date Made Active in Reports: 02/28/2023

Number of Days to Update: 26

Source: EPA Telephone: N/A

Last EDR Contact: 03/01/2023

Next Scheduled EDR Contact: 04/10/2023 Data Release Frequency: Quarterly

### Lists of Federal sites subject to CERCLA removals and CERCLA orders

FEDERAL FACILITY: Federal Facility Site Information listing

A listing of National Priority List (NPL) and Base Realignment and Closure (BRAC) sites found in the Comprehensive Environmental Response, Compensation and Liability Information System (CERCLIS) Database where EPA Federal Facilities Restoration and Reuse Office is involved in cleanup activities.

Date of Government Version: 08/25/2022 Date Data Arrived at EDR: 09/06/2022 Date Made Active in Reports: 12/05/2022

Number of Days to Update: 90

Source: Environmental Protection Agency Telephone: 703-603-8704

Last EDR Contact: 12/21/2022

Next Scheduled EDR Contact: 04/10/2023 Data Release Frequency: Varies

### SEMS: Superfund Enterprise Management System

SEMS (Superfund Enterprise Management System) tracks hazardous waste sites, potentially hazardous waste sites, and remedial activities performed in support of EPA's Superfund Program across the United States. The list was formerly know as CERCLIS, renamed to SEMS by the EPA in 2015. The list contains data on potentially hazardous waste sites that have been reported to the USEPA by states, municipalities, private companies and private persons, pursuant to Section 103 of the Comprehensive Environmental Response, Compensation, and Liability Act (CERCLA). This dataset also contains sites which are either proposed to or on the National Priorities List (NPL) and the sites which are in the screening and assessment phase for possible inclusion on the NPL.

Date of Government Version: 01/25/2023 Date Data Arrived at EDR: 02/02/2023 Date Made Active in Reports: 02/28/2023

Number of Days to Update: 26

Source: EPA

Telephone: 800-424-9346 Last EDR Contact: 03/01/2023

Next Scheduled EDR Contact: 04/24/2023 Data Release Frequency: Quarterly

#### Lists of Federal CERCLA sites with NFRAP

SEMS-ARCHIVE: Superfund Enterprise Management System Archive

SEMS-ARCHIVE (Superfund Enterprise Management System Archive) tracks sites that have no further interest under the Federal Superfund Program based on available information. The list was formerly known as the CERCLIS-NFRAP, renamed to SEMS ARCHIVE by the EPA in 2015. EPA may perform a minimal level of assessment work at a site while it is archived if site conditions change and/or new information becomes available. Archived sites have been removed and archived from the inventory of SEMS sites. Archived status indicates that, to the best of EPA's knowledge, assessment at a site has been completed and that EPA has determined no further steps will be taken to list the site on the National Priorities List (NPL), unless information indicates this decision was not appropriate or other considerations require a recommendation for listing at a later time. The decision does not necessarily mean that there is no hazard associated with a given site; it only means that based upon available information, the location is not judged to be potential NPL site.

Date of Government Version: 01/25/2023 Date Data Arrived at EDR: 02/02/2023 Date Made Active in Reports: 02/28/2023

Number of Days to Update: 26

Source: EPA

Telephone: 800-424-9346 Last EDR Contact: 03/01/2023

Next Scheduled EDR Contact: 04/24/2023 Data Release Frequency: Quarterly

#### Lists of Federal RCRA facilities undergoing Corrective Action

CORRACTS: Corrective Action Report

CORRACTS identifies hazardous waste handlers with RCRA corrective action activity.

Date of Government Version: 11/21/2022 Date Data Arrived at EDR: 11/21/2022 Date Made Active in Reports: 12/05/2022

Number of Days to Update: 14

Source: EPA

Telephone: 800-424-9346 Last EDR Contact: 12/21/2022

Next Scheduled EDR Contact: 04/03/2023 Data Release Frequency: Quarterly

#### Lists of Federal RCRA TSD facilities

RCRA-TSDF: RCRA - Treatment, Storage and Disposal

RCRAInfo is EPA's comprehensive information system, providing access to data supporting the Resource Conservation and Recovery Act (RCRA) of 1976 and the Hazardous and Solid Waste Amendments (HSWA) of 1984. The database includes selective information on sites which generate, transport, store, treat and/or dispose of hazardous waste as defined by the Resource Conservation and Recovery Act (RCRA). Transporters are individuals or entities that move hazardous waste from the generator offsite to a facility that can recycle, treat, store, or dispose of the waste. TSDFs treat, store, or dispose of the waste.

Date of Government Version: 11/21/2022 Date Data Arrived at EDR: 11/21/2022 Date Made Active in Reports: 12/05/2022

Number of Days to Update: 14

Source: Environmental Protection Agency

Telephone: (888) 372-7341 Last EDR Contact: 12/21/2022

Next Scheduled EDR Contact: 04/03/2023 Data Release Frequency: Quarterly

### Lists of Federal RCRA generators

RCRA-LQG: RCRA - Large Quantity Generators

RCRAInfo is EPA's comprehensive information system, providing access to data supporting the Resource Conservation and Recovery Act (RCRA) of 1976 and the Hazardous and Solid Waste Amendments (HSWA) of 1984. The database includes selective information on sites which generate, transport, store, treat and/or dispose of hazardous waste as defined by the Resource Conservation and Recovery Act (RCRA). Large quantity generators (LQGs) generate over 1,000 kilograms (kg) of hazardous waste, or over 1 kg of acutely hazardous waste per month.

Date of Government Version: 11/21/2022 Date Data Arrived at EDR: 11/21/2022 Date Made Active in Reports: 12/05/2022

Number of Days to Update: 14

Source: Environmental Protection Agency

Telephone: (888) 372-7341 Last EDR Contact: 12/21/2022

Next Scheduled EDR Contact: 04/03/2023 Data Release Frequency: Quarterly

#### RCRA-SQG: RCRA - Small Quantity Generators

RCRAInfo is EPA's comprehensive information system, providing access to data supporting the Resource Conservation and Recovery Act (RCRA) of 1976 and the Hazardous and Solid Waste Amendments (HSWA) of 1984. The database includes selective information on sites which generate, transport, store, treat and/or dispose of hazardous waste as defined by the Resource Conservation and Recovery Act (RCRA). Small quantity generators (SQGs) generate between 100 kg and 1,000 kg of hazardous waste per month.

Date of Government Version: 11/21/2022 Date Data Arrived at EDR: 11/21/2022 Date Made Active in Reports: 12/05/2022

Number of Days to Update: 14

Source: Environmental Protection Agency

Telephone: (888) 372-7341 Last EDR Contact: 12/21/2022

Next Scheduled EDR Contact: 04/03/2023 Data Release Frequency: Quarterly

RCRA-VSQG: RCRA - Very Small Quantity Generators (Formerly Conditionally Exempt Small Quantity Generators)
RCRAInfo is EPA's comprehensive information system, providing access to data supporting the Resource Conservation
and Recovery Act (RCRA) of 1976 and the Hazardous and Solid Waste Amendments (HSWA) of 1984. The database
includes selective information on sites which generate, transport, store, treat and/or dispose of hazardous waste
as defined by the Resource Conservation and Recovery Act (RCRA). Very small quantity generators (VSQGs) generate
less than 100 kg of hazardous waste, or less than 1 kg of acutely hazardous waste per month.

Date of Government Version: 11/21/2022 Date Data Arrived at EDR: 11/21/2022 Date Made Active in Reports: 12/05/2022

Number of Days to Update: 14

Source: Environmental Protection Agency

Telephone: (888) 372-7341 Last EDR Contact: 12/21/2022

Next Scheduled EDR Contact: 04/03/2023 Data Release Frequency: Quarterly

### Federal institutional controls / engineering controls registries

#### LUCIS: Land Use Control Information System

LUCIS contains records of land use control information pertaining to the former Navy Base Realignment and Closure properties.

Date of Government Version: 11/02/2022 Date Data Arrived at EDR: 11/08/2022 Date Made Active in Reports: 01/10/2023

Number of Days to Update: 63

Source: Department of the Navy Telephone: 843-820-7326 Last EDR Contact: 02/03/2023

Next Scheduled EDR Contact: 05/22/2023 Data Release Frequency: Varies

#### US ENG CONTROLS: Engineering Controls Sites List

A listing of sites with engineering controls in place. Engineering controls include various forms of caps, building foundations, liners, and treatment methods to create pathway elimination for regulated substances to enter environmental media or effect human health.

Date of Government Version: 10/27/2022 Date Data Arrived at EDR: 11/16/2022 Date Made Active in Reports: 02/09/2023

Number of Days to Update: 85

Source: Environmental Protection Agency

Telephone: 703-603-0695 Last EDR Contact: 02/21/2023

Next Scheduled EDR Contact: 06/05/2023 Data Release Frequency: Varies

### US INST CONTROLS: Institutional Controls Sites List

A listing of sites with institutional controls in place. Institutional controls include administrative measures, such as groundwater use restrictions, construction restrictions, property use restrictions, and post remediation care requirements intended to prevent exposure to contaminants remaining on site. Deed restrictions are generally required as part of the institutional controls.

Date of Government Version: 10/27/2022 Date Data Arrived at EDR: 11/16/2022 Date Made Active in Reports: 02/09/2023

Number of Days to Update: 85

Source: Environmental Protection Agency

Telephone: 703-603-0695 Last EDR Contact: 02/21/2023

Next Scheduled EDR Contact: 06/05/2023

Data Release Frequency: Varies

#### Federal ERNS list

ERNS: Emergency Response Notification System

Emergency Response Notification System. ERNS records and stores information on reported releases of oil and hazardous

substances.

Date of Government Version: 12/12/2022 Date Data Arrived at EDR: 12/14/2022 Date Made Active in Reports: 12/19/2022

Number of Days to Update: 5

Source: National Response Center, United States Coast Guard

Telephone: 202-267-2180 Last EDR Contact: 12/14/2022

Next Scheduled EDR Contact: 04/03/2023 Data Release Frequency: Quarterly

### Lists of state- and tribal hazardous waste facilities

SHWS: Inventory of Hazardous Disposal Sites

State Hazardous Waste Sites. State hazardous waste site records are the states' equivalent to CERCLIS. These sites may or may not already be listed on the federal CERCLIS list. Priority sites planned for cleanup using state funds (state equivalent of Superfund) are identified along with sites where cleanup will be paid for by potentially responsible parties. Available information varies by state.

Date of Government Version: 04/23/2010 Date Data Arrived at EDR: 04/23/2010 Date Made Active in Reports: 05/25/2010

Number of Days to Update: 32

Source: Department of Energy & Environmental Protection

Telephone: 860-424-3705 Last EDR Contact: 12/19/2022

Next Scheduled EDR Contact: 04/10/2023 Data Release Frequency: No Update Planned

SDADB: Site Discovery and Assessment Database

All sites reported to Permitting, Enforcement, and Remediation Division where it is suspected that hazardous waste may have been disposed or sites that are eligible for listing on the State Inventory of Hazardous Waste Disposal Sites.

Date of Government Version: 04/23/2010 Date Data Arrived at EDR: 04/23/2010 Date Made Active in Reports: 05/25/2010

Number of Days to Update: 32

Source: Department of Energy & Environmental Protection

Telephone: 860-424-3705 Last EDR Contact: 12/19/2022

Next Scheduled EDR Contact: 04/10/2023 Data Release Frequency: No Update Planned

### Lists of state and tribal landfills and solid waste disposal facilities

SWF/LF: List of Landfills/Transfer Stations

Solid Waste Facilities/Landfill Sites. SWF/LF type records typically contain an inventory of solid waste disposal facilities or landfills in a particular state. Depending on the state, these may be active or inactive facilities or open dumps that failed to meet RCRA Subtitle D Section 4004 criteria for solid waste landfills or disposal sites.

Date of Government Version: 09/01/2022 Date Data Arrived at EDR: 10/20/2022 Date Made Active in Reports: 01/10/2023

Number of Days to Update: 82

Source: Department of Energy & Environmental Protection

Telephone: 860-424-3366 Last EDR Contact: 01/20/2023

Next Scheduled EDR Contact: 05/01/2023 Data Release Frequency: Annually

### Lists of state and tribal leaking storage tanks

LUST: Leaking Underground Storage Tank List

Leaking Underground Storage Tank Incident Reports. LUST records contain an inventory of reported leaking underground storage tank incidents. Not all states maintain these records, and the information stored varies by state.

Date of Government Version: 09/20/2022 Date Data Arrived at EDR: 09/26/2022 Date Made Active in Reports: 12/09/2022

Number of Days to Update: 74

Source: Department of Energy & Environmental Protection

Telephone: 860-424-3376 Last EDR Contact: 12/21/2022

Next Scheduled EDR Contact: 04/10/2023 Data Release Frequency: Semi-Annually

INDIAN LUST R6: Leaking Underground Storage Tanks on Indian Land LUSTs on Indian land in New Mexico and Oklahoma.

Date of Government Version: 11/23/2022 Date Data Arrived at EDR: 12/06/2022 Date Made Active in Reports: 03/03/2023

Number of Days to Update: 87

Source: EPA Region 6 Telephone: 214-665-6597 Last EDR Contact: 01/17/2023

Next Scheduled EDR Contact: 05/01/2023 Data Release Frequency: Varies

INDIAN LUST R5: Leaking Underground Storage Tanks on Indian Land

Leaking underground storage tanks located on Indian Land in Michigan, Minnesota and Wisconsin.

Date of Government Version: 10/14/2022 Date Data Arrived at EDR: 12/06/2022 Date Made Active in Reports: 03/03/2023

Number of Days to Update: 87

Source: EPA, Region 5 Telephone: 312-886-7439 Last EDR Contact: 01/17/2023

Next Scheduled EDR Contact: 05/01/2023

Data Release Frequency: Varies

INDIAN LUST R10: Leaking Underground Storage Tanks on Indian Land LUSTs on Indian land in Alaska, Idaho, Oregon and Washington.

Date of Government Version: 04/20/2022 Date Data Arrived at EDR: 06/13/2022 Date Made Active in Reports: 08/16/2022

Number of Days to Update: 64

Source: EPA Region 10 Telephone: 206-553-2857 Last EDR Contact: 01/17/2023

Next Scheduled EDR Contact: 05/01/2023 Data Release Frequency: Varies

INDIAN LUST R7: Leaking Underground Storage Tanks on Indian Land LUSTs on Indian land in Iowa, Kansas, and Nebraska

Date of Government Version: 10/14/2022 Date Data Arrived at EDR: 12/06/2022 Date Made Active in Reports: 03/03/2023

Number of Days to Update: 87

Source: EPA Region 7 Telephone: 913-551-7003 Last EDR Contact: 01/17/2023

Next Scheduled EDR Contact: 05/01/2023 Data Release Frequency: Varies

INDIAN LUST R8: Leaking Underground Storage Tanks on Indian Land

LUSTs on Indian land in Colorado, Montana, North Dakota, South Dakota, Utah and Wyoming.

Date of Government Version: 11/23/2022 Date Data Arrived at EDR: 12/06/2022 Date Made Active in Reports: 03/03/2023

Number of Days to Update: 87

Source: EPA Region 8 Telephone: 303-312-6271 Last EDR Contact: 01/17/2023

Next Scheduled EDR Contact: 05/01/2023 Data Release Frequency: Varies

INDIAN LUST R9: Leaking Underground Storage Tanks on Indian Land LUSTs on Indian land in Arizona, California, New Mexico and Nevada

Date of Government Version: 11/23/2022 Date Data Arrived at EDR: 12/06/2022 Date Made Active in Reports: 03/03/2023

Number of Days to Update: 87

Source: Environmental Protection Agency

Telephone: 415-972-3372 Last EDR Contact: 01/17/2023

Next Scheduled EDR Contact: 05/01/2023 Data Release Frequency: Varies

INDIAN LUST R4: Leaking Underground Storage Tanks on Indian Land LUSTs on Indian land in Florida, Mississippi and North Carolina.

Date of Government Version: 11/26/2022 Date Data Arrived at EDR: 12/06/2022 Date Made Active in Reports: 03/03/2023

Number of Days to Update: 87

Source: EPA Region 4 Telephone: 404-562-8677 Last EDR Contact: 01/17/2023

Next Scheduled EDR Contact: 05/01/2023

Data Release Frequency: Varies

INDIAN LUST R1: Leaking Underground Storage Tanks on Indian Land
A listing of leaking underground storage tank locations on Indian Land.

Date of Government Version: 10/19/2022 Date Data Arrived at EDR: 12/06/2022 Date Made Active in Reports: 03/03/2023

Number of Days to Update: 87

Source: EPA Region 1 Telephone: 617-918-1313 Last EDR Contact: 01/17/2023

Next Scheduled EDR Contact: 05/01/2023 Data Release Frequency: Varies

### Lists of state and tribal registered storage tanks

FEMA UST: Underground Storage Tank Listing

A listing of all FEMA owned underground storage tanks.

Date of Government Version: 10/14/2021 Date Data Arrived at EDR: 11/05/2021 Date Made Active in Reports: 02/01/2022

Number of Days to Update: 88

Source: FEMA

Telephone: 202-646-5797 Last EDR Contact: 12/28/2022

Next Scheduled EDR Contact: 04/17/2023 Data Release Frequency: Varies

UST: Underground Storage Tank Data

Registered Underground Storage Tanks. UST's are regulated under Subtitle I of the Resource Conservation and Recovery Act (RCRA) and must be registered with the state department responsible for administering the UST program. Available information varies by state program.

Date of Government Version: 10/25/2022 Date Data Arrived at EDR: 11/16/2022 Date Made Active in Reports: 02/06/2023

Number of Days to Update: 82

Source: Department of Energy & Environmental Protection

Telephone: 860-424-3376 Last EDR Contact: 02/21/2023

Next Scheduled EDR Contact: 06/05/2023 Data Release Frequency: Semi-Annually

AST: Marine Terminals and Tank Information

A listing of bulk petroleum facilities that receive petroleum by a vessel.

Date of Government Version: 07/11/2022 Date Data Arrived at EDR: 08/01/2022 Date Made Active in Reports: 10/18/2022

Number of Days to Update: 78

Source: Department of Energy & Environmental Protection

Telephone: 860-424-3233 Last EDR Contact: 01/27/2023

Next Scheduled EDR Contact: 05/15/2023

Data Release Frequency: Varies

INDIAN UST R4: Underground Storage Tanks on Indian Land

The Indian Underground Storage Tank (UST) database provides information about underground storage tanks on Indian land in EPA Region 4 (Alabama, Florida, Georgia, Kentucky, Mississippi, North Carolina, South Carolina, Tennessee and Tribal Nations)

Date of Government Version: 11/23/2022 Date Data Arrived at EDR: 12/06/2022 Date Made Active in Reports: 03/03/2023

Number of Days to Update: 87

Source: EPA Region 4 Telephone: 404-562-9424 Last EDR Contact: 01/17/2023

Next Scheduled EDR Contact: 05/01/2023 Data Release Frequency: Varies

INDIAN UST R9: Underground Storage Tanks on Indian Land

The Indian Underground Storage Tank (UST) database provides information about underground storage tanks on Indian land in EPA Region 9 (Arizona, California, Hawaii, Nevada, the Pacific Islands, and Tribal Nations).

Date of Government Version: 11/23/2022 Date Data Arrived at EDR: 12/06/2022 Date Made Active in Reports: 03/03/2023

Number of Days to Update: 87

Source: EPA Region 9 Telephone: 415-972-3368 Last EDR Contact: 01/17/2023

Next Scheduled EDR Contact: 05/01/2023 Data Release Frequency: Varies

INDIAN UST R8: Underground Storage Tanks on Indian Land

The Indian Underground Storage Tank (UST) database provides information about underground storage tanks on Indian land in EPA Region 8 (Colorado, Montana, North Dakota, South Dakota, Utah, Wyoming and 27 Tribal Nations).

Date of Government Version: 11/23/2022 Date Data Arrived at EDR: 12/06/2022 Date Made Active in Reports: 03/03/2023

Number of Days to Update: 87

Source: EPA Region 8 Telephone: 303-312-6137 Last EDR Contact: 01/17/2023

Next Scheduled EDR Contact: 05/01/2023 Data Release Frequency: Varies

INDIAN UST R7: Underground Storage Tanks on Indian Land

The Indian Underground Storage Tank (UST) database provides information about underground storage tanks on Indian land in EPA Region 7 (Iowa, Kansas, Missouri, Nebraska, and 9 Tribal Nations).

Date of Government Version: 10/14/2022 Date Data Arrived at EDR: 12/06/2022 Date Made Active in Reports: 03/03/2023

Number of Days to Update: 87

Source: EPA Region 7 Telephone: 913-551-7003 Last EDR Contact: 01/17/2023

Next Scheduled EDR Contact: 05/01/2023 Data Release Frequency: Varies

INDIAN UST R10: Underground Storage Tanks on Indian Land

The Indian Underground Storage Tank (UST) database provides information about underground storage tanks on Indian land in EPA Region 10 (Alaska, Idaho, Oregon, Washington, and Tribal Nations).

Date of Government Version: 04/20/2022 Date Data Arrived at EDR: 06/13/2022 Date Made Active in Reports: 08/16/2022

Number of Days to Update: 64

Source: EPA Region 10 Telephone: 206-553-2857 Last EDR Contact: 01/17/2023

Next Scheduled EDR Contact: 05/01/2023

Data Release Frequency: Varies

INDIAN UST R5: Underground Storage Tanks on Indian Land

The Indian Underground Storage Tank (UST) database provides information about underground storage tanks on Indian land in EPA Region 5 (Michigan, Minnesota and Wisconsin and Tribal Nations).

Date of Government Version: 10/14/2022 Date Data Arrived at EDR: 12/06/2022 Date Made Active in Reports: 03/03/2023

Number of Days to Update: 87

Source: EPA Region 5 Telephone: 312-886-6136 Last EDR Contact: 01/17/2023

Next Scheduled EDR Contact: 05/01/2023

Data Release Frequency: Varies

INDIAN UST R6: Underground Storage Tanks on Indian Land

The Indian Underground Storage Tank (UST) database provides information about underground storage tanks on Indian land in EPA Region 6 (Louisiana, Arkansas, Oklahoma, New Mexico, Texas and 65 Tribes).

Date of Government Version: 11/23/2022 Date Data Arrived at EDR: 12/06/2022 Date Made Active in Reports: 03/03/2023

Number of Days to Update: 87

Source: EPA Region 6 Telephone: 214-665-7591 Last EDR Contact: 01/17/2023

Next Scheduled EDR Contact: 05/01/2023 Data Release Frequency: Varies

INDIAN UST R1: Underground Storage Tanks on Indian Land

The Indian Underground Storage Tank (UST) database provides information about underground storage tanks on Indian land in EPA Region 1 (Connecticut, Maine, Massachusetts, New Hampshire, Rhode Island, Vermont and ten Tribal Nations).

Date of Government Version: 10/19/2022 Date Data Arrived at EDR: 12/06/2022 Date Made Active in Reports: 03/03/2023

Number of Days to Update: 87

Source: EPA, Region 1 Telephone: 617-918-1313 Last EDR Contact: 01/17/2023

Next Scheduled EDR Contact: 05/01/2023 Data Release Frequency: Varies

#### State and tribal institutional control / engineering control registries

ENG CONTROLS: Engineering Controls Listing

An Engineered Control is a permanent physical structure designed to safely isolate pollutants which would otherwise not comply with the self-implementing remedial options allowed in the Connecticut Remediation Standard Regulations (RSRs). The ECGD includes a description of what is eligible to be considered as an Engineered Control under section 22a-133k-2(f)(2) of the RSRs, a description of the information necessary for the preparation of complete and approvable applications, a step-by-step outline of the review and approval process, and supplemental resources provided in the appendices.

Date of Government Version: 09/15/2022 Date Data Arrived at EDR: 09/19/2022 Date Made Active in Reports: 12/07/2022

Number of Days to Update: 79

Source: Department of Energy & Environmental Protection

Telephone: 860-424-3000 Last EDR Contact: 01/27/2023

Next Scheduled EDR Contact: 05/15/2023

Data Release Frequency: Varies

AUL: ELUR Sites

Environmental Land Use Restriction sites.

Date of Government Version: 09/15/2022 Date Data Arrived at EDR: 09/19/2022 Date Made Active in Reports: 12/13/2022

Number of Days to Update: 85

Source: Department of Energy & Environmental Protection

Telephone: 860-424-3912 Last EDR Contact: 01/27/2023

Next Scheduled EDR Contact: 05/15/2023

Data Release Frequency: Varies

### Lists of state and tribal voluntary cleanup sites

INDIAN VCP R1: Voluntary Cleanup Priority Listing

A listing of voluntary cleanup priority sites located on Indian Land located in Region 1.

Date of Government Version: 07/27/2015 Date Data Arrived at EDR: 09/29/2015 Date Made Active in Reports: 02/18/2016

Number of Days to Update: 142

Source: EPA, Region 1 Telephone: 617-918-1102 Last EDR Contact: 12/13/2022

Next Scheduled EDR Contact: 04/03/2023 Data Release Frequency: Varies

INDIAN VCP R7: Voluntary Cleanup Priority Lisitng

A listing of voluntary cleanup priority sites located on Indian Land located in Region 7.

Date of Government Version: 03/20/2008 Date Data Arrived at EDR: 04/22/2008 Date Made Active in Reports: 05/19/2008

Number of Days to Update: 27

Source: EPA, Region 7 Telephone: 913-551-7365 Last EDR Contact: 07/08/2021

Next Scheduled EDR Contact: 07/20/2009

Data Release Frequency: Varies

VCP: Voluntary Remediation Sites

Sites involved in the Voluntary Remediation Program.

Date of Government Version: 09/15/2022 Date Data Arrived at EDR: 09/19/2022 Date Made Active in Reports: 12/07/2022

Number of Days to Update: 79

Source: Department of Energy & Environmental Protection

Telephone: 860-424-3705 Last EDR Contact: 01/27/2023

Next Scheduled EDR Contact: 05/15/2023

Data Release Frequency: Varies

## Lists of state and tribal brownfield sites

**BROWNFIELDS 2: Brownfields Inventory** 

A brownfield site is generally defined as "real property, the expansion, redevelopment, or reuse of which may be complicated by the presence or potential presence of a hazardous substance, pollutant or contaminanta?|"

Date of Government Version: 06/22/2022 Date Data Arrived at EDR: 09/09/2022 Date Made Active in Reports: 11/30/2022

Number of Days to Update: 82

Source: Department of Energy & Environmental Protection

Telephone: 860-424-3705 Last EDR Contact: 12/15/2022

Next Scheduled EDR Contact: 03/27/2023 Data Release Frequency: Varies

**BROWNFIELDS: Brownfields Inventory** 

CBRA has identified over 200 brownfield sites eligible for redevelopment. In most cases these are prime properties for commercial or industrial use. CBRA's grants, assistance and financing lower the financial risks and eliminate the legal, regulatory and environmental risks of redevelopment.

Date of Government Version: 02/24/2022 Date Data Arrived at EDR: 03/15/2022 Date Made Active in Reports: 06/09/2022

Number of Days to Update: 86

Source: Connecticut Brownfields Redevelopment Authority

Telephone: 860-258-7833 Last EDR Contact: 12/15/2022

Next Scheduled EDR Contact: 03/27/2023 Data Release Frequency: No Update Planned

### ADDITIONAL ENVIRONMENTAL RECORDS

### Local Brownfield lists

US BROWNFIELDS: A Listing of Brownfields Sites

Brownfields are real property, the expansion, redevelopment, or reuse of which may be complicated by the presence or potential presence of a hazardous substance, pollutant, or contaminant. Cleaning up and reinvesting in these properties takes development pressures off of undeveloped, open land, and both improves and protects the environment. Assessment, Cleanup and Redevelopment Exchange System (ACRES) stores information reported by EPA Brownfields grant recipients on brownfields properties assessed or cleaned up with grant funding as well as information on Targeted Brownfields Assessments performed by EPA Regions. A listing of ACRES Brownfield sites is obtained from Cleanups in My Community. Cleanups in My Community provides information on Brownfields properties for which information is reported back to EPA, as well as areas served by Brownfields grant programs.

Date of Government Version: 02/23/2022 Date Data Arrived at EDR: 03/10/2022 Date Made Active in Reports: 03/10/2022

Number of Days to Update: 0

Source: Environmental Protection Agency

Telephone: 202-566-2777 Last EDR Contact: 12/07/2022

Next Scheduled EDR Contact: 03/27/2023 Data Release Frequency: Semi-Annually

### Local Lists of Landfill / Solid Waste Disposal Sites

SWRCY: Recycling Facilities
A listing of recycling facilities.

Date of Government Version: 06/06/2022 Date Data Arrived at EDR: 06/09/2022 Date Made Active in Reports: 06/15/2022

Number of Days to Update: 6

Source: Department of Energy & Environmental Protection

Telephone: 860-424-3223 Last EDR Contact: 03/02/2023

Next Scheduled EDR Contact: 06/19/2023 Data Release Frequency: Varies

INDIAN ODI: Report on the Status of Open Dumps on Indian Lands

Location of open dumps on Indian land.

Date of Government Version: 12/31/1998 Date Data Arrived at EDR: 12/03/2007 Date Made Active in Reports: 01/24/2008

Number of Days to Update: 52

Source: Environmental Protection Agency

Telephone: 703-308-8245 Last EDR Contact: 01/20/2023

Next Scheduled EDR Contact: 05/08/2023 Data Release Frequency: Varies

ODI: Open Dump Inventory

An open dump is defined as a disposal facility that does not comply with one or more of the Part 257 or Part 258 Subtitle D Criteria.

Date of Government Version: 06/30/1985 Date Data Arrived at EDR: 08/09/2004 Date Made Active in Reports: 09/17/2004

Number of Days to Update: 39

Source: Environmental Protection Agency

Telephone: 800-424-9346 Last EDR Contact: 06/09/2004 Next Scheduled EDR Contact: N/A

Data Release Frequency: No Update Planned

DEBRIS REGION 9: Torres Martinez Reservation Illegal Dump Site Locations

A listing of illegal dump sites location on the Torres Martinez Indian Reservation located in eastern Riverside County and northern Imperial County, California.

Date of Government Version: 01/12/2009 Date Data Arrived at EDR: 05/07/2009 Date Made Active in Reports: 09/21/2009

Number of Days to Update: 137

Source: EPA, Region 9 Telephone: 415-947-4219 Last EDR Contact: 01/13/2023

Next Scheduled EDR Contact: 05/01/2023
Data Release Frequency: No Update Planned

IHS OPEN DUMPS: Open Dumps on Indian Land

A listing of all open dumps located on Indian Land in the United States.

Date of Government Version: 04/01/2014 Date Data Arrived at EDR: 08/06/2014 Date Made Active in Reports: 01/29/2015

Number of Days to Update: 176

Source: Department of Health & Human Serivces, Indian Health Service

Telephone: 301-443-1452 Last EDR Contact: 01/27/2023

Next Scheduled EDR Contact: 05/08/2023 Data Release Frequency: Varies

### Local Lists of Hazardous waste / Contaminated Sites

US HIST CDL: National Clandestine Laboratory Register

A listing of clandestine drug lab locations that have been removed from the DEAs National Clandestine Laboratory Register.

Date of Government Version: 01/06/2023 Date Data Arrived at EDR: 02/02/2023 Date Made Active in Reports: 02/10/2023

Number of Days to Update: 8

Source: Drug Enforcement Administration

Telephone: 202-307-1000 Last EDR Contact: 02/02/2023

Next Scheduled EDR Contact: 06/05/2023 Data Release Frequency: No Update Planned

CDL: Clandestine Drug Lab Listing

A listing of clandestine drug lab locations included in the Spills database.

Date of Government Version: 09/22/2022 Date Data Arrived at EDR: 09/26/2022 Date Made Active in Reports: 12/09/2022

Number of Days to Update: 74

Source: Department of Energy & Environmental Protection

Telephone: 860-424-3361 Last EDR Contact: 12/21/2022

Next Scheduled EDR Contact: 04/10/2023 Data Release Frequency: Quarterly

US CDL: Clandestine Drug Labs

A listing of clandestine drug lab locations. The U.S. Department of Justice ("the Department") provides this web site as a public service. It contains addresses of some locations where law enforcement agencies reported they found chemicals or other items that indicated the presence of either clandestine drug laboratories or dumpsites. In most cases, the source of the entries is not the Department, and the Department has not verified the entry and does not guarantee its accuracy. Members of the public must verify the accuracy of all entries by, for example, contacting local law enforcement and local health departments.

Date of Government Version: 01/06/2023 Date Data Arrived at EDR: 02/02/2023 Date Made Active in Reports: 02/10/2023

Number of Days to Update: 8

Source: Drug Enforcement Administration

Telephone: 202-307-1000 Last EDR Contact: 02/02/2023

Next Scheduled EDR Contact: 06/05/2023 Data Release Frequency: Quarterly

### Local Land Records

CT PROPERTY: Property Transfer Filings

A listing of sites that meet the definition of a hazardous waste establishment. They can be generators, dry cleaners, furniture strippers, etc. These sites have been sold to another owner.

Date of Government Version: 09/15/2022 Date Data Arrived at EDR: 09/19/2022 Date Made Active in Reports: 12/07/2022

Number of Days to Update: 79

Source: Department of Energy & Environmental Protection

Telephone: 860-424-3705 Last EDR Contact: 01/27/2023

Next Scheduled EDR Contact: 05/15/2023 Data Release Frequency: Semi-Annually

LIENS: Environmental Liens Listing

A listing of environmental liens placed by the Cost Recovery Program.

Date of Government Version: 02/11/2019 Date Data Arrived at EDR: 02/19/2019 Date Made Active in Reports: 03/04/2019

Number of Days to Update: 13

Source: Department of Energy & Environmental Protection

Telephone: 860-424-3120 Last EDR Contact: 02/03/2023

Next Scheduled EDR Contact: 05/22/2023

Data Release Frequency: Varies

LIENS 2: CERCLA Lien Information

A Federal CERCLA ('Superfund') lien can exist by operation of law at any site or property at which EPA has spent Superfund monies. These monies are spent to investigate and address releases and threatened releases of contamination. CERCLIS provides information as to the identity of these sites and properties.

Date of Government Version: 01/25/2023 Date Data Arrived at EDR: 02/02/2023 Date Made Active in Reports: 02/28/2023

Number of Days to Update: 26

Source: Environmental Protection Agency

Telephone: 202-564-6023 Last EDR Contact: 03/01/2023

Next Scheduled EDR Contact: 04/10/2023 Data Release Frequency: Semi-Annually

### Records of Emergency Release Reports

HMIRS: Hazardous Materials Information Reporting System

Hazardous Materials Incident Report System. HMIRS contains hazardous material spill incidents reported to DOT.

Date of Government Version: 09/19/2022 Date Data Arrived at EDR: 09/19/2022 Date Made Active in Reports: 09/30/2022

Number of Days to Update: 11

Source: U.S. Department of Transportation

Telephone: 202-366-4555 Last EDR Contact: 12/14/2022

Next Scheduled EDR Contact: 04/03/2023 Data Release Frequency: Quarterly

SPILLS: Oil & Chemical Spill Database Oil and Chemical Spill Data.

Date of Government Version: 09/22/2022 Date Data Arrived at EDR: 09/26/2022 Date Made Active in Reports: 12/09/2022

Number of Days to Update: 74

Source: Department of Energy & Environmental Protection

Telephone: 860-424-3024 Last EDR Contact: 12/21/2022

Next Scheduled EDR Contact: 04/10/2023 Data Release Frequency: Semi-Annually

SPILLS 90: SPILLS90 data from FirstSearch

Spills 90 includes those spill and release records available exclusively from FirstSearch databases. Typically, they may include chemical, oil and/or hazardous substance spills recorded after 1990. Duplicate records that are already included in EDR incident and release records are not included in Spills 90.

Date of Government Version: 10/15/2012 Date Data Arrived at EDR: 01/03/2013 Date Made Active in Reports: 02/11/2013

Number of Days to Update: 39

Source: FirstSearch Telephone: N/A

Last EDR Contact: 01/03/2013 Next Scheduled EDR Contact: N/A

Data Release Frequency: No Update Planned

#### Other Ascertainable Records

RCRA NonGen / NLR: RCRA - Non Generators / No Longer Regulated

RCRAInfo is EPA's comprehensive information system, providing access to data supporting the Resource Conservation and Recovery Act (RCRA) of 1976 and the Hazardous and Solid Waste Amendments (HSWA) of 1984. The database includes selective information on sites which generate, transport, store, treat and/or dispose of hazardous waste as defined by the Resource Conservation and Recovery Act (RCRA). Non-Generators do not presently generate hazardous waste.

Date of Government Version: 11/21/2022 Date Data Arrived at EDR: 11/21/2022 Date Made Active in Reports: 12/05/2022

Number of Days to Update: 14

Source: Environmental Protection Agency

Telephone: (888) 372-7341 Last EDR Contact: 12/21/2022

Next Scheduled EDR Contact: 04/03/2023 Data Release Frequency: Quarterly

FUDS: Formerly Used Defense Sites

The listing includes locations of Formerly Used Defense Sites properties where the US Army Corps of Engineers is actively working or will take necessary cleanup actions.

Date of Government Version: 11/01/2022 Date Data Arrived at EDR: 11/10/2022 Date Made Active in Reports: 02/09/2023

Number of Days to Update: 91

Source: U.S. Army Corps of Engineers

Telephone: 202-528-4285 Last EDR Contact: 02/14/2023

Next Scheduled EDR Contact: 05/29/2023

Data Release Frequency: Varies

DOD: Department of Defense Sites

This data set consists of federally owned or administered lands, administered by the Department of Defense, that have any area equal to or greater than 640 acres of the United States, Puerto Rico, and the U.S. Virgin Islands.

Date of Government Version: 06/07/2021 Date Data Arrived at EDR: 07/13/2021 Date Made Active in Reports: 03/09/2022

Number of Days to Update: 239

Source: USGS

Telephone: 888-275-8747 Last EDR Contact: 01/13/2023

Next Scheduled EDR Contact: 04/24/2023

Data Release Frequency: Varies

FEDLAND: Federal and Indian Lands

Federally and Indian administrated lands of the United States. Lands included are administrated by: Army Corps of Engineers, Bureau of Reclamation, National Wild and Scenic River, National Wildlife Refuge, Public Domain Land, Wilderness, Wilderness Study Area, Wildlife Management Area, Bureau of Indian Affairs, Bureau of Land Management, Department of Justice, Forest Service, Fish and Wildlife Service, National Park Service.

Date of Government Version: 04/02/2018 Date Data Arrived at EDR: 04/11/2018 Date Made Active in Reports: 11/06/2019

Number of Days to Update: 574

Source: U.S. Geological Survey Telephone: 888-275-8747 Last EDR Contact: 01/03/2023

Next Scheduled EDR Contact: 04/17/2023

Data Release Frequency: N/A

SCRD DRYCLEANERS: State Coalition for Remediation of Drycleaners Listing

The State Coalition for Remediation of Drycleaners was established in 1998, with support from the U.S. EPA Office of Superfund Remediation and Technology Innovation. It is comprised of representatives of states with established drycleaner remediation programs. Currently the member states are Alabama, Connecticut, Florida, Illinois, Kansas, Minnesota, Missouri, North Carolina, Oregon, South Carolina, Tennessee, Texas, and Wisconsin.

Date of Government Version: 07/30/2021 Date Data Arrived at EDR: 02/03/2023 Date Made Active in Reports: 02/10/2023

Number of Days to Update: 7

Source: Environmental Protection Agency

Telephone: 615-532-8599 Last EDR Contact: 02/02/2023

Next Scheduled EDR Contact: 05/22/2023

Data Release Frequency: Varies

#### US FIN ASSUR: Financial Assurance Information

All owners and operators of facilities that treat, store, or dispose of hazardous waste are required to provide proof that they will have sufficient funds to pay for the clean up, closure, and post-closure care of their facilities.

Date of Government Version: 09/19/2022 Date Data Arrived at EDR: 09/20/2022 Date Made Active in Reports: 12/22/2022

Number of Days to Update: 93

Source: Environmental Protection Agency

Telephone: 202-566-1917 Last EDR Contact: 12/14/2022

Next Scheduled EDR Contact: 04/03/2023 Data Release Frequency: Quarterly

#### EPA WATCH LIST: EPA WATCH LIST

EPA maintains a "Watch List" to facilitate dialogue between EPA, state and local environmental agencies on enforcement matters relating to facilities with alleged violations identified as either significant or high priority. Being on the Watch List does not mean that the facility has actually violated the law only that an investigation by EPA or a state or local environmental agency has led those organizations to allege that an unproven violation has in fact occurred. Being on the Watch List does not represent a higher level of concern regarding the alleged violations that were detected, but instead indicates cases requiring additional dialogue between EPA, state and local agencies - primarily because of the length of time the alleged violation has gone unaddressed or unresolved.

Date of Government Version: 08/30/2013 Date Data Arrived at EDR: 03/21/2014 Date Made Active in Reports: 06/17/2014

Number of Days to Update: 88

Source: Environmental Protection Agency

Telephone: 617-520-3000 Last EDR Contact: 01/30/2023

Next Scheduled EDR Contact: 05/15/2023 Data Release Frequency: Quarterly

### 2020 COR ACTION: 2020 Corrective Action Program List

The EPA has set ambitious goals for the RCRA Corrective Action program by creating the 2020 Corrective Action Universe. This RCRA cleanup baseline includes facilities expected to need corrective action. The 2020 universe contains a wide variety of sites. Some properties are heavily contaminated while others were contaminated but have since been cleaned up. Still others have not been fully investigated yet, and may require little or no remediation. Inclusion in the 2020 Universe does not necessarily imply failure on the part of a facility to meet its RCRA obligations.

Date of Government Version: 09/30/2017 Date Data Arrived at EDR: 05/08/2018 Date Made Active in Reports: 07/20/2018

Number of Days to Update: 73

Source: Environmental Protection Agency

Telephone: 703-308-4044 Last EDR Contact: 02/03/2023

Next Scheduled EDR Contact: 05/15/2023

Data Release Frequency: Varies

#### TSCA: Toxic Substances Control Act

Toxic Substances Control Act. TSCA identifies manufacturers and importers of chemical substances included on the TSCA Chemical Substance Inventory list. It includes data on the production volume of these substances by plant site.

Date of Government Version: 12/31/2016 Date Data Arrived at EDR: 06/17/2020 Date Made Active in Reports: 09/10/2020

Number of Days to Update: 85

Source: EPA

Telephone: 202-260-5521 Last EDR Contact: 12/12/2022

Next Scheduled EDR Contact: 03/27/2023 Data Release Frequency: Every 4 Years

### TRIS: Toxic Chemical Release Inventory System

Toxic Release Inventory System. TRIS identifies facilities which release toxic chemicals to the air, water and land in reportable quantities under SARA Title III Section 313.

Date of Government Version: 12/31/2021 Date Data Arrived at EDR: 11/01/2022 Date Made Active in Reports: 02/09/2023

Number of Days to Update: 100

Source: EPA

Telephone: 202-566-0250 Last EDR Contact: 02/16/2023

Next Scheduled EDR Contact: 05/29/2023 Data Release Frequency: Annually

#### SSTS: Section 7 Tracking Systems

Section 7 of the Federal Insecticide, Fungicide and Rodenticide Act, as amended (92 Stat. 829) requires all registered pesticide-producing establishments to submit a report to the Environmental Protection Agency by March 1st each year. Each establishment must report the types and amounts of pesticides, active ingredients and devices being produced, and those having been produced and sold or distributed in the past year.

Date of Government Version: 10/17/2022 Date Data Arrived at EDR: 10/18/2022 Date Made Active in Reports: 01/10/2023

Number of Days to Update: 84

Source: EPA

Telephone: 202-564-4203 Last EDR Contact: 01/18/2023

Next Scheduled EDR Contact: 05/01/2023 Data Release Frequency: Annually

#### ROD: Records Of Decision

Record of Decision. ROD documents mandate a permanent remedy at an NPL (Superfund) site containing technical and health information to aid in the cleanup.

Date of Government Version: 01/25/2023 Date Data Arrived at EDR: 02/02/2023 Date Made Active in Reports: 02/28/2023

Number of Days to Update: 26

Source: EPA

Telephone: 703-416-0223 Last EDR Contact: 03/01/2023

Next Scheduled EDR Contact: 06/12/2023 Data Release Frequency: Annually

#### RMP: Risk Management Plans

When Congress passed the Clean Air Act Amendments of 1990, it required EPA to publish regulations and guidance for chemical accident prevention at facilities using extremely hazardous substances. The Risk Management Program Rule (RMP Rule) was written to implement Section 112(r) of these amendments. The rule, which built upon existing industry codes and standards, requires companies of all sizes that use certain flammable and toxic substances to develop a Risk Management Program, which includes a(n): Hazard assessment that details the potential effects of an accidental release, an accident history of the last five years, and an evaluation of worst-case and alternative accidental releases; Prevention program that includes safety precautions and maintenance, monitoring, and employee training measures; and Emergency response program that spells out emergency health care, employee training measures and procedures for informing the public and response agencies (e.g the fire department) should an accident occur.

Date of Government Version: 04/27/2022 Date Data Arrived at EDR: 05/04/2022 Date Made Active in Reports: 05/10/2022

Number of Days to Update: 6

Source: Environmental Protection Agency

Telephone: 202-564-8600 Last EDR Contact: 01/17/2023

Next Scheduled EDR Contact: 05/01/2023 Data Release Frequency: Varies

### RAATS: RCRA Administrative Action Tracking System

RCRA Administration Action Tracking System. RAATS contains records based on enforcement actions issued under RCRA pertaining to major violators and includes administrative and civil actions brought by the EPA. For administration actions after September 30, 1995, data entry in the RAATS database was discontinued. EPA will retain a copy of the database for historical records. It was necessary to terminate RAATS because a decrease in agency resources made it impossible to continue to update the information contained in the database.

Date of Government Version: 04/17/1995 Date Data Arrived at EDR: 07/03/1995 Date Made Active in Reports: 08/07/1995

Number of Days to Update: 35

Source: EPA

Telephone: 202-564-4104 Last EDR Contact: 06/02/2008

Next Scheduled EDR Contact: 09/01/2008

Data Release Frequency: No Update Planned

### PRP: Potentially Responsible Parties

A listing of verified Potentially Responsible Parties

Date of Government Version: 10/27/2022 Date Data Arrived at EDR: 11/01/2022 Date Made Active in Reports: 11/15/2022

Number of Days to Update: 14

Source: EPA

Telephone: 202-564-6023 Last EDR Contact: 03/01/2023

Next Scheduled EDR Contact: 05/15/2023 Data Release Frequency: Quarterly

PADS: PCB Activity Database System

PCB Activity Database. PADS Identifies generators, transporters, commercial storers and/or brokers and disposers of PCB's who are required to notify the EPA of such activities.

Date of Government Version: 01/20/2022 Date Data Arrived at EDR: 01/20/2022 Date Made Active in Reports: 03/25/2022

Number of Days to Update: 64

Source: EPA

Telephone: 202-566-0500 Last EDR Contact: 01/04/2023

Next Scheduled EDR Contact: 04/17/2023 Data Release Frequency: Annually

ICIS: Integrated Compliance Information System

The Integrated Compliance Information System (ICIS) supports the information needs of the national enforcement and compliance program as well as the unique needs of the National Pollutant Discharge Elimination System (NPDES) program.

Date of Government Version: 11/18/2016 Date Data Arrived at EDR: 11/23/2016 Date Made Active in Reports: 02/10/2017

Number of Days to Update: 79

Source: Environmental Protection Agency

Telephone: 202-564-2501 Last EDR Contact: 12/28/2022

Next Scheduled EDR Contact: 04/17/2023 Data Release Frequency: Quarterly

FTTS: FIFRA/ TSCA Tracking System - FIFRA (Federal Insecticide, Fungicide, & Rodenticide Act)/TSCA (Toxic Substances Control Act)

FTTS tracks administrative cases and pesticide enforcement actions and compliance activities related to FIFRA, TSCA and EPCRA (Emergency Planning and Community Right-to-Know Act). To maintain currency, EDR contacts the Agency on a quarterly basis.

Date of Government Version: 04/09/2009 Date Data Arrived at EDR: 04/16/2009 Date Made Active in Reports: 05/11/2009

Number of Days to Update: 25

Source: EPA/Office of Prevention, Pesticides and Toxic Substances

Telephone: 202-566-1667 Last EDR Contact: 08/18/2017

Next Scheduled EDR Contact: 12/04/2017 Data Release Frequency: No Update Planned

FTTS INSP: FIFRA/ TSCA Tracking System - FIFRA (Federal Insecticide, Fungicide, & Rodenticide Act)/TSCA (Toxic Substances Control Act)

A listing of FIFRA/TSCA Tracking System (FTTS) inspections and enforcements.

Date of Government Version: 04/09/2009 Date Data Arrived at EDR: 04/16/2009 Date Made Active in Reports: 05/11/2009

Number of Days to Update: 25

Source: EPA

Telephone: 202-566-1667 Last EDR Contact: 08/18/2017

Next Scheduled EDR Contact: 12/04/2017 Data Release Frequency: No Update Planned

MLTS: Material Licensing Tracking System

MLTS is maintained by the Nuclear Regulatory Commission and contains a list of approximately 8,100 sites which possess or use radioactive materials and which are subject to NRC licensing requirements. To maintain currency, EDR contacts the Agency on a quarterly basis.

Date of Government Version: 10/26/2022 Date Data Arrived at EDR: 11/22/2022 Date Made Active in Reports: 12/05/2022

Number of Days to Update: 13

Source: Nuclear Regulatory Commission

Telephone: 301-415-7169 Last EDR Contact: 01/17/2023

Next Scheduled EDR Contact: 05/01/2023 Data Release Frequency: Quarterly

COAL ASH DOE: Steam-Electric Plant Operation Data

A listing of power plants that store ash in surface ponds.

Date of Government Version: 12/31/2020 Date Data Arrived at EDR: 11/30/2021 Date Made Active in Reports: 02/22/2022

Number of Days to Update: 84

Source: Department of Energy Telephone: 202-586-8719 Last EDR Contact: 03/03/2023

Next Scheduled EDR Contact: 06/12/2023 Data Release Frequency: Varies

COAL ASH EPA: Coal Combustion Residues Surface Impoundments List

A listing of coal combustion residues surface impoundments with high hazard potential ratings.

Date of Government Version: 01/12/2017 Date Data Arrived at EDR: 03/05/2019 Date Made Active in Reports: 11/11/2019

Number of Days to Update: 251

Source: Environmental Protection Agency

Telephone: N/A

Last EDR Contact: 02/27/2023

Next Scheduled EDR Contact: 06/12/2023 Data Release Frequency: Varies

PCB TRANSFORMER: PCB Transformer Registration Database

The database of PCB transformer registrations that includes all PCB registration submittals.

Date of Government Version: 09/13/2019 Date Data Arrived at EDR: 11/06/2019 Date Made Active in Reports: 02/10/2020

Number of Days to Update: 96

Source: Environmental Protection Agency

Telephone: 202-566-0517 Last EDR Contact: 02/03/2023

Next Scheduled EDR Contact: 05/15/2023

Data Release Frequency: Varies

RADINFO: Radiation Information Database

The Radiation Information Database (RADINFO) contains information about facilities that are regulated by U.S.

Environmental Protection Agency (EPA) regulations for radiation and radioactivity.

Date of Government Version: 07/01/2019 Date Data Arrived at EDR: 07/01/2019 Date Made Active in Reports: 09/23/2019

Number of Days to Update: 84

Source: Environmental Protection Agency

Telephone: 202-343-9775 Last EDR Contact: 12/20/2022

Next Scheduled EDR Contact: 04/10/2023 Data Release Frequency: Quarterly

HIST FTTS: FIFRA/TSCA Tracking System Administrative Case Listing

A complete administrative case listing from the FIFRA/TSCA Tracking System (FTTS) for all ten EPA regions. The information was obtained from the National Compliance Database (NCDB). NCDB supports the implementation of FIFRA (Federal Insecticide, Fungicide, and Rodenticide Act) and TSCA (Toxic Substances Control Act). Some EPA regions are now closing out records. Because of that, and the fact that some EPA regions are not providing EPA Headquarters with updated records, it was decided to create a HIST FTTS database. It included records that may not be included in the newer FTTS database updates. This database is no longer updated.

Date of Government Version: 10/19/2006 Date Data Arrived at EDR: 03/01/2007 Date Made Active in Reports: 04/10/2007

Number of Days to Update: 40

Source: Environmental Protection Agency

Telephone: 202-564-2501 Last EDR Contact: 12/17/2007

Next Scheduled EDR Contact: 03/17/2008 Data Release Frequency: No Update Planned

HIST FTTS INSP: FIFRA/TSCA Tracking System Inspection & Enforcement Case Listing

A complete inspection and enforcement case listing from the FIFRA/TSCA Tracking System (FTTS) for all ten EPA regions. The information was obtained from the National Compliance Database (NCDB). NCDB supports the implementation of FIFRA (Federal Insecticide, Fungicide, and Rodenticide Act) and TSCA (Toxic Substances Control Act). Some EPA regions are now closing out records. Because of that, and the fact that some EPA regions are not providing EPA Headquarters with updated records, it was decided to create a HIST FTTS database. It included records that may not be included in the newer FTTS database updates. This database is no longer updated.

Date of Government Version: 10/19/2006 Date Data Arrived at EDR: 03/01/2007 Date Made Active in Reports: 04/10/2007

Number of Days to Update: 40

Source: Environmental Protection Agency

Telephone: 202-564-2501 Last EDR Contact: 12/17/2008

Next Scheduled EDR Contact: 03/17/2008 Data Release Frequency: No Update Planned

DOT OPS: Incident and Accident Data

Department of Transporation, Office of Pipeline Safety Incident and Accident data.

Date of Government Version: 01/02/2020 Date Data Arrived at EDR: 01/28/2020 Date Made Active in Reports: 04/17/2020

Number of Days to Update: 80

Source: Department of Transporation, Office of Pipeline Safety

Source: Department of Justice, Consent Decree Library

Telephone: 202-366-4595 Last EDR Contact: 01/24/2023

Next Scheduled EDR Contact: 05/08/2023 Data Release Frequency: Quarterly

CONSENT: Superfund (CERCLA) Consent Decrees

Major legal settlements that establish responsibility and standards for cleanup at NPL (Superfund) sites. Released periodically by United States District Courts after settlement by parties to litigation matters.

Telephone: Varies

Date of Government Version: 09/30/2022 Date Data Arrived at EDR: 10/21/2022 Date Made Active in Reports: 01/10/2023

Number of Days to Update: 81

ade Active in Reports: 01/10/2023 Last EDR Contact: 01/03/2023

Next Scheduled EDR Contact: 04/17/2023

Data Release Frequency: Varies

**BRS: Biennial Reporting System** 

The Biennial Reporting System is a national system administered by the EPA that collects data on the generation and management of hazardous waste. BRS captures detailed data from two groups: Large Quantity Generators (LQG) and Treatment, Storage, and Disposal Facilities.

Date of Government Version: 12/31/2019 Date Data Arrived at EDR: 03/02/2022 Date Made Active in Reports: 03/25/2022

Number of Days to Update: 23

Source: EPA/NTIS Telephone: 800-424-9346 Last EDR Contact: 12/21/2022

Next Scheduled EDR Contact: 04/03/2023 Data Release Frequency: Biennially

INDIAN RESERV: Indian Reservations

This map layer portrays Indian administered lands of the United States that have any area equal to or greater than 640 acres.

Date of Government Version: 12/31/2014 Date Data Arrived at EDR: 07/14/2015 Date Made Active in Reports: 01/10/2017

Number of Days to Update: 546

Source: USGS

Telephone: 202-208-3710 Last EDR Contact: 01/06/2023

Next Scheduled EDR Contact: 04/17/2023 Data Release Frequency: Semi-Annually

FUSRAP: Formerly Utilized Sites Remedial Action Program

DOE established the Formerly Utilized Sites Remedial Action Program (FUSRAP) in 1974 to remediate sites where radioactive contamination remained from Manhattan Project and early U.S. Atomic Energy Commission (AEC) operations.

Date of Government Version: 07/26/2021 Date Data Arrived at EDR: 07/27/2021 Date Made Active in Reports: 10/22/2021

Number of Days to Update: 87

Source: Department of Energy Telephone: 202-586-3559 Last EDR Contact: 01/30/2023

Next Scheduled EDR Contact: 05/15/2023

Data Release Frequency: Varies

UMTRA: Uranium Mill Tailings Sites

Uranium ore was mined by private companies for federal government use in national defense programs. When the mills shut down, large piles of the sand-like material (mill tailings) remain after uranium has been extracted from the ore. Levels of human exposure to radioactive materials from the piles are low; however, in some cases tailings were used as construction materials before the potential health hazards of the tailings were recognized.

Date of Government Version: 08/30/2019 Date Data Arrived at EDR: 11/15/2019 Date Made Active in Reports: 01/28/2020

Number of Days to Update: 74

Source: Department of Energy Telephone: 505-845-0011 Last EDR Contact: 02/13/2023

Next Scheduled EDR Contact: 05/29/2023

Data Release Frequency: Varies

LEAD SMELTER 1: Lead Smelter Sites

A listing of former lead smelter site locations.

Date of Government Version: 01/25/2023 Date Data Arrived at EDR: 02/02/2023 Date Made Active in Reports: 02/28/2023

Number of Days to Update: 26

Source: Environmental Protection Agency

Telephone: 703-603-8787 Last EDR Contact: 03/01/2023

Next Scheduled EDR Contact: 04/10/2023 Data Release Frequency: Varies

LEAD SMELTER 2: Lead Smelter Sites

A list of several hundred sites in the U.S. where secondary lead smelting was done from 1931and 1964. These sites may pose a threat to public health through ingestion or inhalation of contaminated soil or dust

Date of Government Version: 04/05/2001 Date Data Arrived at EDR: 10/27/2010 Date Made Active in Reports: 12/02/2010

Number of Days to Update: 36

Source: American Journal of Public Health

Telephone: 703-305-6451 Last EDR Contact: 12/02/2009 Next Scheduled EDR Contact: N/A

Data Release Frequency: No Update Planned

US AIRS (AFS): Aerometric Information Retrieval System Facility Subsystem (AFS)

The database is a sub-system of Aerometric Information Retrieval System (AIRS). AFS contains compliance data on air pollution point sources regulated by the U.S. EPA and/or state and local air regulatory agencies. This information comes from source reports by various stationary sources of air pollution, such as electric power plants, steel mills, factories, and universities, and provides information about the air pollutants they produce. Action, air program, air program pollutant, and general level plant data. It is used to track emissions and compliance data from industrial plants.

Date of Government Version: 10/12/2016 Date Data Arrived at EDR: 10/26/2016 Date Made Active in Reports: 02/03/2017

Number of Days to Update: 100

Source: EPA

Telephone: 202-564-2496 Last EDR Contact: 09/26/2017

Next Scheduled EDR Contact: 01/08/2018 Data Release Frequency: Annually

US AIRS MINOR: Air Facility System Data A listing of minor source facilities.

Date of Government Version: 10/12/2016 Date Data Arrived at EDR: 10/26/2016 Date Made Active in Reports: 02/03/2017

Number of Days to Update: 100

Source: EPA

Telephone: 202-564-2496 Last EDR Contact: 09/26/2017

Next Scheduled EDR Contact: 01/08/2018 Data Release Frequency: Annually

US MINES: Mines Master Index File

Contains all mine identification numbers issued for mines active or opened since 1971. The data also includes violation information.

Date of Government Version: 11/07/2022 Date Data Arrived at EDR: 11/17/2022 Date Made Active in Reports: 02/10/2023

Number of Days to Update: 85

Source: Department of Labor, Mine Safety and Health Administration

Telephone: 303-231-5959 Last EDR Contact: 02/22/2023

Next Scheduled EDR Contact: 06/05/2023 Data Release Frequency: Semi-Annually

MINES VIOLATIONS: MSHA Violation Assessment Data

Mines violation and assessment information. Department of Labor, Mine Safety & Health Administration.

Date of Government Version: 11/29/2022 Date Data Arrived at EDR: 11/30/2022 Date Made Active in Reports: 12/22/2022

Number of Days to Update: 22

Source: DOL, Mine Safety & Health Admi

Telephone: 202-693-9424 Last EDR Contact: 02/23/2023

Next Scheduled EDR Contact: 06/12/2023 Data Release Frequency: Quarterly

#### US MINES 2: Ferrous and Nonferrous Metal Mines Database Listing

This map layer includes ferrous (ferrous metal mines are facilities that extract ferrous metals, such as iron ore or molybdenum) and nonferrous (Nonferrous metal mines are facilities that extract nonferrous metals, such as gold, silver, copper, zinc, and lead) metal mines in the United States.

Date of Government Version: 05/06/2020 Date Data Arrived at EDR: 05/27/2020 Date Made Active in Reports: 08/13/2020

Number of Days to Update: 78

Source: USGS

Telephone: 703-648-7709 Last EDR Contact: 02/24/2023

Next Scheduled EDR Contact: 06/05/2023 Data Release Frequency: Varies

#### US MINES 3: Active Mines & Mineral Plants Database Listing

Active Mines and Mineral Processing Plant operations for commodities monitored by the Minerals Information Team of the USGS.

Date of Government Version: 04/14/2011 Date Data Arrived at EDR: 06/08/2011 Date Made Active in Reports: 09/13/2011

Number of Days to Update: 97

Source: USGS

Telephone: 703-648-7709 Last EDR Contact: 02/24/2023

Next Scheduled EDR Contact: 06/05/2023

Data Release Frequency: Varies

#### ABANDONED MINES: Abandoned Mines

An inventory of land and water impacted by past mining (primarily coal mining) is maintained by OSMRE to provide information needed to implement the Surface Mining Control and Reclamation Act of 1977 (SMCRA). The inventory contains information on the location, type, and extent of AML impacts, as well as, information on the cost associated with the reclamation of those problems. The inventory is based upon field surveys by State, Tribal, and OSMRE program officials. It is dynamic to the extent that it is modified as new problems are identified and existing problems are reclaimed.

Date of Government Version: 09/13/2022 Date Data Arrived at EDR: 09/14/2022 Date Made Active in Reports: 12/05/2022

Number of Days to Update: 82

Source: Department of Interior Telephone: 202-208-2609 Last EDR Contact: 03/01/2023

Next Scheduled EDR Contact: 06/19/2023 Data Release Frequency: Quarterly

### FINDS: Facility Index System/Facility Registry System

Facility Index System. FINDS contains both facility information and 'pointers' to other sources that contain more detail. EDR includes the following FINDS databases in this report: PCS (Permit Compliance System), AIRS (Aerometric Information Retrieval System), DOCKET (Enforcement Docket used to manage and track information on civil judicial enforcement cases for all environmental statutes), FURS (Federal Underground Injection Control), C-DOCKET (Criminal Docket System used to track criminal enforcement actions for all environmental statutes), FFIS (Federal Facilities Information System), STATE (State Environmental Laws and Statutes), and PADS (PCB Activity Data System).

Date of Government Version: 08/03/2022 Date Data Arrived at EDR: 08/25/2022 Date Made Active in Reports: 10/24/2022

Number of Days to Update: 60

Source: EPA

Telephone: (617) 918-1111 Last EDR Contact: 02/28/2023

Next Scheduled EDR Contact: 06/12/2023 Data Release Frequency: Quarterly

#### ECHO: Enforcement & Compliance History Information

ECHO provides integrated compliance and enforcement information for about 800,000 regulated facilities nationwide.

Date of Government Version: 09/25/2022 Date Data Arrived at EDR: 09/30/2022 Date Made Active in Reports: 12/22/2022

Number of Days to Update: 83

Source: Environmental Protection Agency

Telephone: 202-564-2280 Last EDR Contact: 01/04/2023

Next Scheduled EDR Contact: 04/17/2023 Data Release Frequency: Quarterly

DOCKET HWC: Hazardous Waste Compliance Docket Listing

A complete list of the Federal Agency Hazardous Waste Compliance Docket Facilities.

Date of Government Version: 05/06/2021 Date Data Arrived at EDR: 05/21/2021 Date Made Active in Reports: 08/11/2021

Number of Days to Update: 82

Source: Environmental Protection Agency

Telephone: 202-564-0527 Last EDR Contact: 02/24/2023

Next Scheduled EDR Contact: 06/05/2023 Data Release Frequency: Varies

**UXO: Unexploded Ordnance Sites** 

A listing of unexploded ordnance site locations

Date of Government Version: 11/09/2021 Date Data Arrived at EDR: 10/20/2022 Date Made Active in Reports: 01/10/2023

Number of Days to Update: 82

Source: Department of Defense Telephone: 703-704-1564 Last EDR Contact: 01/09/2023

Next Scheduled EDR Contact: 04/24/2023 Data Release Frequency: Varies

FUELS PROGRAM: EPA Fuels Program Registered Listing

This listing includes facilities that are registered under the Part 80 (Code of Federal Regulations) EPA Fuels

Programs. All companies now are required to submit new and updated registrations.

Date of Government Version: 11/10/2022 Date Data Arrived at EDR: 11/10/2022 Date Made Active in Reports: 02/09/2023

Number of Days to Update: 91

Source: EPA Telephone: 800-385-6164

Last EDR Contact: 02/14/2023

Next Scheduled EDR Contact: 05/29/2023 Data Release Frequency: Quarterly

PFAS NPL: Superfund Sites with PFAS Detections Information

EPA's Office of Land and Emergency Management and EPA Regional Offices maintain data describing what is known about site investigations, contamination, and remedial actions under the Comprehensive Environmental Response, Compensation, and Liability Act (CERCLA) where PFAS is present in the environment.

Date of Government Version: 02/23/2022 Date Data Arrived at EDR: 07/08/2022 Date Made Active in Reports: 11/08/2022

Number of Days to Update: 123

Source: Environmental Protection Agency

Telephone: 703-603-8895 Last EDR Contact: 01/10/2023

Next Scheduled EDR Contact: 04/17/2023 Data Release Frequency: Varies

PFAS FEDERAL SITES: Federal Sites PFAS Information

Several federal entities, such as the federal Superfund program, Department of Defense, National Aeronautics and Space Administration, Department of Transportation, and Department of Energy provided information for sites with known or suspected detections at federal facilities.

Date of Government Version: 02/23/2022 Date Data Arrived at EDR: 03/31/2022 Date Made Active in Reports: 11/08/2022

Number of Days to Update: 222

Source: Environmental Protection Agency

Telephone: 202-272-0167 Last EDR Contact: 01/05/2023

Next Scheduled EDR Contact: 04/17/2023 Data Release Frequency: Varies

PFAS TSCA: PFAS Manufacture and Imports Information

EPA issued the Chemical Data Reporting (CDR) Rule under the Toxic Substances Control Act (TSCA) and requires chemical manufacturers and facilities that manufacture or import chemical substances to report data to EPA. EPA publishes non-confidential business information (non-CBI) and includes descriptive information about each site, corporate parent, production volume, other manufacturing information, and processing and use information.

Date of Government Version: 01/03/2022 Date Data Arrived at EDR: 03/31/2022 Date Made Active in Reports: 11/08/2022

Number of Days to Update: 222

Source: Environmental Protection Agency

Telephone: 202-272-0167 Last EDR Contact: 01/05/2023

Next Scheduled EDR Contact: 04/17/2023

Data Release Frequency: Varies

#### PFAS RCRA MANIFEST: PFAS Transfers Identified In the RCRA Database Listing

To work around the lack of PFAS waste codes in the RCRA database, EPA developed the PFAS Transfers dataset by mining e-Manifest records containing at least one of these common PFAS keywords: PFAS, PFOA, PFOS, PERFL, AFFF, GENX, GEN-X (plus the VT waste codes). These keywords were searched for in the following text fields: Manifest handling instructions (MANIFEST HANDLING INSTR), Non-hazardous waste description (NON HAZ WASTE DESCRIPTION), DOT printed information (DOT\_PRINTED\_INFORMATION), Waste line handling instructions (WASTE\_LINE\_HANDLING\_INSTR), Waste residue comments (WASTE\_RESIDUE\_COMMENTS).

Date of Government Version: 01/03/2022 Date Data Arrived at EDR: 03/31/2022 Date Made Active in Reports: 11/08/2022

Number of Days to Update: 222

Source: Environmental Protection Agency

Telephone: 202-272-0167 Last EDR Contact: 01/05/2023

Next Scheduled EDR Contact: 04/17/2023 Data Release Frequency: Varies

#### PFAS ATSDR: PFAS Contamination Site Location Listing

PFAS contamination site locations from the Department of Health & Human Services, Center for Disease Control & Prevention. ATSDR is involved at a number of PFAS-related sites, either directly or through assisting state and federal partners. As of now, most sites are related to drinking water contamination connected with PFAS production facilities or fire training areas where aqueous film-forming firefighting foam (AFFF) was regularly used.

Date of Government Version: 06/24/2020 Date Data Arrived at EDR: 03/17/2021 Date Made Active in Reports: 11/08/2022

Number of Days to Update: 601

Source: Department of Health & Human Services

Telephone: 202-741-5770 Last EDR Contact: 01/23/2023

Next Scheduled EDR Contact: 05/08/2023 Data Release Frequency: Varies

#### PFAS WQP: Ambient Environmental Sampling for PFAS

The Water Quality Portal (WQP) is a part of a modernized repository storing ambient sampling data for all environmental media and tissue samples. A wide range of federal, state, tribal and local governments, academic and non-governmental organizations and individuals submit project details and sampling results to this public repository. The information is commonly used for research and assessments of environmental quality.

Date of Government Version: 01/03/2022 Date Data Arrived at EDR: 03/31/2022 Date Made Active in Reports: 11/08/2022

Number of Days to Update: 222

Source: Environmental Protection Agency

Telephone: 202-272-0167 Last EDR Contact: 01/05/2023

Next Scheduled EDR Contact: 04/17/2023 Data Release Frequency: Varies

#### PFAS NPDES: Clean Water Act Discharge Monitoring Information

Any discharger of pollutants to waters of the United States from a point source must have a National Pollutant Discharge Elimination System (NPDES) permit. The process for obtaining limits involves the regulated entity (permittee) disclosing releases in a NPDES permit application and the permitting authority (typically the state but sometimes EPA) deciding whether to require monitoring or monitoring with limits.

Date of Government Version: 01/03/2022 Date Data Arrived at EDR: 03/31/2022 Date Made Active in Reports: 11/08/2022

Number of Days to Update: 222

Source: Environmental Protection Agency

Telephone: 202-272-0167 Last EDR Contact: 01/05/2023

Next Scheduled EDR Contact: 04/17/2023 Data Release Frequency: Varies

#### PFAS ECHO: Facilities in Industries that May Be Handling PFAS Listing

Regulators and the public have expressed interest in knowing which regulated entities may be using PFAS. EPA has developed a dataset from various sources that show which industries may be handling PFAS. Approximately 120,000 facilities subject to federal environmental programs have operated or currently operate in industry sectors with processes that may involve handling and/or release of PFAS.

Date of Government Version: 01/03/2022 Date Data Arrived at EDR: 03/31/2022 Date Made Active in Reports: 11/08/2022

Number of Days to Update: 222

Source: Environmental Protection Agency

Telephone: 202-272-0167 Last EDR Contact: 01/05/2023

Next Scheduled EDR Contact: 04/17/2023 Data Release Frequency: Varies

#### PFAS ECHO FIRE TRAINING: Facilities in Industries that May Be Handling PFAS Listing

A list of fire training sites was added to the Industry Sectors dataset using a keyword search on the permitted facilitys name to identify sites where fire-fighting foam may have been used in training exercises. Additionally, you may view an example spreadsheet of the subset of fire training facility data, as well as the keywords used in selecting or deselecting a facility for the subset. as well as the keywords used in selecting or deselecting a facility for the subset. These keywords were tested to maximize accuracy in selecting facilities that may use fire-fighting foam in training exercises, however, due to the lack of a required reporting field in the data systems for designating fire training sites, this methodology may not identify all fire training sites or may potentially misidentify them.

Date of Government Version: 08/22/2018
Date Data Arrived at EDR: 03/31/2022
Date Made Active in Reports: 11/08/2022

Number of Days to Update: 222

Source: Environmental Protection Agency Telephone: 202-272-0167 Last EDR Contact: 01/05/2023

Next Scheduled EDR Contact: 04/17/2023 Data Release Frequency: Varies

#### PFAS PART 139 AIRPORT: All Certified Part 139 Airports PFAS Information Listing

Since July 1, 2006, all certified part 139 airports are required to have fire-fighting foam onsite that meet military specifications (MIL-F-24385) (14 CFR 139.317). To date, these military specification fire-fighting foams are fluorinated and have been historically used for training and extinguishing. The 2018 FAA Reauthorization Act has a provision stating that no later than October 2021, FAA shall not require the use of fluorinated AFFF. This provision does not prohibit the use of fluorinated AFFF at Part 139 civilian airports; it only prohibits FAA from mandating its use. The Federal Aviation Administration?s document AC 150/5210-6D - Aircraft Fire Extinguishing Agents provides guidance on Aircraft Fire Extinguishing Agents, which includes Aqueous Film Forming Foam (AFFF).

Date of Government Version: 08/22/2018 Date Data Arrived at EDR: 10/26/2022 Date Made Active in Reports: 11/08/2022

Number of Days to Update: 13

Source: Environmental Protection Agency

Telephone: 202-272-0167 Last EDR Contact: 01/05/2023

Next Scheduled EDR Contact: 04/17/2023 Data Release Frequency: Varies

#### AQUEOUS FOAM NRC: Aqueous Foam Related Incidents Listing

The National Response Center (NRC) serves as an emergency call center that fields initial reports for pollution and railroad incidents and forwards that information to appropriate federal/state agencies for response. The spreadsheets posted to the NRC website contain initial incident data that has not been validated or investigated by a federal/state response agency. Response center calls from 1990 to the most recent complete calendar year where there was indication of Aqueous Film Forming Foam (AFFF) usage are included in this dataset. NRC calls may reference AFFF usage in the ?Material Involved? or ?Incident Description? fields.

Date of Government Version: 02/23/2022 Date Data Arrived at EDR: 03/31/2022 Date Made Active in Reports: 11/08/2022

Number of Days to Update: 222

Source: Environmental Protection Agency Telephone: 202-272-0167

Last EDR Contact: 01/05/2023

Next Scheduled EDR Contact: 04/17/2023 Data Release Frequency: Varies

### PFAS: PFAS Contamination Site Listing

A listing of spills reported to the department between 1996 and the present that have substance released, such as ?foam? or other materials associated with PFAS.

Date of Government Version: 09/22/2022 Date Data Arrived at EDR: 09/26/2022 Date Made Active in Reports: 10/27/2022

Number of Days to Update: 31

Source: Department of Energy and Environmental Protection

Telephone: 860-424-3705 Last EDR Contact: 12/21/2022

Next Scheduled EDR Contact: 04/10/2023 Data Release Frequency: Quarterly

## AIRS: Permitted Air Sources Listing

A listing of permitted air sources in Connecticut.

Date of Government Version: 11/02/2022 Date Data Arrived at EDR: 11/02/2022 Date Made Active in Reports: 01/20/2023

Number of Days to Update: 79

Source: Department of Energy & Environmental Protection

Telephone: 860-424-3026 Last EDR Contact: 01/27/2023

Next Scheduled EDR Contact: 05/15/2023

Data Release Frequency: Varies

ASBESTOS: Asbestos Notification Listing

A listing of asbestos notification site locations.

Date of Government Version: 05/04/2022 Date Data Arrived at EDR: 05/25/2022 Date Made Active in Reports: 08/09/2022

Number of Days to Update: 76

Source: Department of Public Health

Telephone: 860-509-7371 Last EDR Contact: 02/02/2023

Next Scheduled EDR Contact: 05/15/2023 Data Release Frequency: Varies

CPCS: Contaminated or Potentially Contaminated Sites

A list of Contaminated or Potentially Contaminated Sites within Connecticut. This list represents the "Hazardous Waste Facilities," as defined in Section 22a-134f of the Connecticut General Statutes (CGS). The list contains the following types of sites: Sites listed on the Inventory of Hazardous Waste Disposal Sites; Sites subject to the Property Transfer Act; Sites at which underground storage tanks are known to have leaked; Sites at which hazardous waste subject to the RCRA; Sites that are included in EPA's (CERCLIS); Sites that are the subject of an order issued by the Commissioner of DEP that requires investigation and remediation of a potential or known source of pollution; and Sites that have entered into one of the Department's Voluntary Remediation Programs.

Date of Government Version: 09/01/2022 Date Data Arrived at EDR: 09/19/2022 Date Made Active in Reports: 12/07/2022

Number of Days to Update: 79

Source: Department of Energy & Environmental Protection

Telephone: 860-424-3766 Last EDR Contact: 01/27/2023

Next Scheduled EDR Contact: 05/15/2023 Data Release Frequency: Quarterly

DRYCLEANERS: Drycleaner Facilities
A listing of drycleaner facility locations.

Date of Government Version: 07/18/2008 Date Data Arrived at EDR: 08/08/2008 Date Made Active in Reports: 08/27/2008

Number of Days to Update: 19

Source: Department of Energy & Environmental Protection

Telephone: 860-424-3026 Last EDR Contact: 03/02/2023

Next Scheduled EDR Contact: 06/19/2023

Data Release Frequency: Varies

**ENFORCEMENT:** Enforcement Case Listing

The types of enforcement actions included are administrative consent orders, final unilateral orders and final dispositions of civil cases through the Attorney General's Office.

Date of Government Version: 06/30/2022 Date Data Arrived at EDR: 07/08/2022 Date Made Active in Reports: 07/11/2022

Number of Days to Update: 3

Source: Department of Energy & Environmental Protection

Telephone: 860-424-3265 Last EDR Contact: 01/05/2023

Next Scheduled EDR Contact: 04/24/2023

Data Release Frequency: Varies

Financial Assurance 1: Financial Assurance Information Listing

A listing containing RCRA financial assurance information submitted on behalf of the CT DEP's Program Analysis Group of the Waste Engineering and Enforcement Division.

Date of Government Version: 12/06/2022 Date Data Arrived at EDR: 12/07/2022 Date Made Active in Reports: 03/01/2023

Number of Days to Update: 84

Source: Department of Energy & Environmental Protection

Telephone: 860-418-5930 Last EDR Contact: 12/06/2022

Next Scheduled EDR Contact: 03/27/2023

Data Release Frequency: Varies

Financial Assurance 2: Financial Assurance Information Listing

A listing of financial assurance information for solid waste facilities. Financial assurance is intended to ensure that resources are available to pay for the cost of closure, post-closure care, and corrective measures if the owner or operator of a regulated facility is unable or unwilling to pay.

Date of Government Version: 06/13/2022 Date Data Arrived at EDR: 06/14/2022 Date Made Active in Reports: 08/31/2022

Number of Days to Update: 78

Source: Department of Energy & Environmental Protection

Telephone: 860-418-5930 Last EDR Contact: 12/06/2022

Next Scheduled EDR Contact: 03/27/2023 Data Release Frequency: Varies

LEAD: Lead Inspection Database

The Lead Poisoning Prevention and Control Program lead inspection database.

Date of Government Version: 03/26/2014 Date Data Arrived at EDR: 03/27/2014 Date Made Active in Reports: 05/08/2014

Number of Days to Update: 42

Source: Department of Public Health

Telephone: 860-509-7299 Last EDR Contact: 02/23/2023

Next Scheduled EDR Contact: 06/12/2023 Data Release Frequency: Varies

LWDS: Connecticut Leachate and Wastewater Discharge Sites

The Leachate and Waste Water Discharge Inventory Data Layer (LWDS) includes point locations digitized from Leachate and Wastewater Discharge Source maps compiled by the Connecticut DEP. These maps locate surface and groundwater discharges that (1) have received a waste water discharge permit from the state or (2) are historic and now defunct waste sites or (3) are locations of accidental spills, leaks, or discharges of a variety of liquid or solid wastes.

Date of Government Version: 07/17/2009 Date Data Arrived at EDR: 10/21/2009 Date Made Active in Reports: 10/30/2009

Number of Days to Update: 9

Source: Department of Energy & Environmental Protection

Telephone: N/A

Last EDR Contact: 10/15/2014

Next Scheduled EDR Contact: 01/26/2015 Data Release Frequency: Varies

CT MANIFEST: Hazardous Waste Manifest Data

Facility and manifest data. Manifest is a document that lists and tracks hazardous waste from the generator through transporters to a tsd facility.

Date of Government Version: 11/16/2022 Date Data Arrived at EDR: 11/16/2022 Date Made Active in Reports: 02/06/2023

Number of Days to Update: 82

Source: Department of Energy & Environmental Protection

Telephone: 860-424-3375 Last EDR Contact: 02/10/2023

Next Scheduled EDR Contact: 05/22/2023 Data Release Frequency: No Update Planned

NPDES: Wastewater Permit Listing

A listing of permits issued by the DEP.

Date of Government Version: 05/02/2022 Date Data Arrived at EDR: 05/05/2022 Date Made Active in Reports: 07/28/2022

Number of Days to Update: 84

Source: Department of Energy & Environmental Protection

Telephone: 860-424-3832 Last EDR Contact: 12/13/2022

Next Scheduled EDR Contact: 04/03/2023

Data Release Frequency: Varies

SEH: List of Significant Environmental Hazards Report to DEEP

The Significant Environmental Hazard Statute is intended to identify and abate short-term risks associated with specific environmental conditions identified in the statute. After abatement of short-term risks (meaning abatement of the significant environmental hazard condition), there may still be potential long-term risks associated with the release. However, a significant environmental hazard can be considered abated under the statute even though potential long-term risks may not have been addressed.

Date of Government Version: 06/22/2022 Date Data Arrived at EDR: 06/23/2022 Date Made Active in Reports: 09/12/2022

Number of Days to Update: 81

Source: Department of Energy & Environmental Protection

Telephone: 860-424-3766 Last EDR Contact: 01/05/2023

Next Scheduled EDR Contact: 04/24/2023 Data Release Frequency: Varies

UIC: Underground Injection Control Listing

A list of of subsurface disposal permits and their locations.

Date of Government Version: 05/11/2022 Date Data Arrived at EDR: 05/12/2022 Date Made Active in Reports: 05/31/2022

Number of Days to Update: 19

Source: Department of Energy & Environmental Protection

Telephone: 860-424-3058 Last EDR Contact: 01/05/2023

Next Scheduled EDR Contact: 05/01/2023 Data Release Frequency: Varies

PCS: Permit Compliance System

PCS is a computerized management information system that contains data on National Pollutant Discharge Elimination System (NPDES) permit holding facilities. PCS tracks the permit, compliance, and enforcement status of NPDES facilities

Date of Government Version: 07/14/2011 Date Data Arrived at EDR: 08/05/2011 Date Made Active in Reports: 09/29/2011

Number of Days to Update: 55

Source: EPA, Office of Water Telephone: 202-564-2496 Last EDR Contact: 12/28/2022

Next Scheduled EDR Contact: 04/17/2023 Data Release Frequency: Semi-Annually

PCS INACTIVE: Listing of Inactive PCS Permits

An inactive permit is a facility that has shut down or is no longer discharging.

Date of Government Version: 11/05/2014 Date Data Arrived at EDR: 01/06/2015 Date Made Active in Reports: 05/06/2015

Number of Days to Update: 120

Source: EPA Telephone: 202-564-2496

Last EDR Contact: 12/28/2022 Next Scheduled EDR Contact: 04/17/2023 Data Release Frequency: Semi-Annually

MINES MRDS: Mineral Resources Data System

Mineral Resources Data System

Date of Government Version: 08/23/2022 Date Data Arrived at EDR: 11/22/2022 Date Made Active in Reports: 02/28/2023

Number of Days to Update: 98

Source: USGS

Telephone: 703-648-6533 Last EDR Contact: 02/24/2023

Next Scheduled EDR Contact: 06/05/2023

Data Release Frequency: Varies

COI: Completion of Investigation

The COI must be signed and submitted by the Certifying Party to document that the investigation of the parcel has been completed in accordance with CGS Section 22a-134a(g)(1).

Date of Government Version: 04/07/2022 Date Data Arrived at EDR: 04/08/2022 Date Made Active in Reports: 07/01/2022

Number of Days to Update: 84

Source: Department of Energy & Environmental Protection

Telephone: 860-424-3000 Last EDR Contact: 12/13/2022

Next Scheduled EDR Contact: 04/03/2023

Data Release Frequency: Varies

PCS ENF: Enforcement data

No description is available for this data

Date of Government Version: 12/31/2014 Date Data Arrived at EDR: 02/05/2015 Date Made Active in Reports: 03/06/2015

Number of Days to Update: 29

Source: EPA

Telephone: 202-564-2497 Last EDR Contact: 12/28/2022

Next Scheduled EDR Contact: 04/17/2023 Data Release Frequency: Varies

#### **EDR HIGH RISK HISTORICAL RECORDS**

### **EDR Exclusive Records**

EDR MGP: EDR Proprietary Manufactured Gas Plants

The EDR Proprietary Manufactured Gas Plant Database includes records of coal gas plants (manufactured gas plants) compiled by EDR's researchers. Manufactured gas sites were used in the United States from the 1800's to 1950's to produce a gas that could be distributed and used as fuel. These plants used whale oil, rosin, coal, or a mixture of coal, oil, and water that also produced a significant amount of waste. Many of the byproducts of the gas production, such as coal tar (oily waste containing volatile and non-volatile chemicals), sludges, oils and other compounds are potentially hazardous to human health and the environment. The byproduct from this process was frequently disposed of directly at the plant site and can remain or spread slowly, serving as a continuous source of soil and groundwater contamination.

Date of Government Version: N/A
Date Data Arrived at EDR: N/A
Date Made Active in Reports: N/A
Number of Days to Update: N/A

Source: EDR, Inc.
Telephone: N/A
Last EDR Contact: N/A

Next Scheduled EDR Contact: N/A

Data Release Frequency: No Update Planned

#### EDR Hist Auto: EDR Exclusive Historical Auto Stations

EDR has searched selected national collections of business directories and has collected listings of potential gas station/filling station/service station sites that were available to EDR researchers. EDR's review was limited to those categories of sources that might, in EDR's opinion, include gas station/filling station/service station establishments. The categories reviewed included, but were not limited to gas, gas station, gasoline station, filling station, auto, automobile repair, auto service station, service station, etc. This database falls within a category of information EDR classifies as "High Risk Historical Records", or HRHR. EDR's HRHR effort presents unique and sometimes proprietary data about past sites and operations that typically create environmental concerns, but may not show up in current government records searches.

Date of Government Version: N/A Date Data Arrived at EDR: N/A Date Made Active in Reports: N/A Number of Days to Update: N/A Source: EDR, Inc. Telephone: N/A Last EDR Contact: N/A

Next Scheduled EDR Contact: N/A Data Release Frequency: Varies

#### EDR Hist Cleaner: EDR Exclusive Historical Cleaners

EDR has searched selected national collections of business directories and has collected listings of potential dry cleaner sites that were available to EDR researchers. EDR's review was limited to those categories of sources that might, in EDR's opinion, include dry cleaning establishments. The categories reviewed included, but were not limited to dry cleaners, cleaners, laundry, laundromat, cleaning/laundry, wash & dry etc. This database falls within a category of information EDR classifies as "High Risk Historical Records", or HRHR. EDR's HRHR effort presents unique and sometimes proprietary data about past sites and operations that typically create environmental concerns, but may not show up in current government records searches.

Date of Government Version: N/A Date Data Arrived at EDR: N/A Date Made Active in Reports: N/A Number of Days to Update: N/A Source: EDR, Inc. Telephone: N/A Last EDR Contact: N/A

Next Scheduled EDR Contact: N/A Data Release Frequency: Varies

## **EDR RECOVERED GOVERNMENT ARCHIVES**

## Exclusive Recovered Govt. Archives

## RGA HWS: Recovered Government Archive State Hazardous Waste Facilities List

The EDR Recovered Government Archive State Hazardous Waste database provides a list of SHWS incidents derived from historical databases and includes many records that no longer appear in current government lists. Compiled from Records formerly available from the Department of Energy & Environmental Protection formerly know as the DEP which changes in July 2011 in Connecticut.

Date of Government Version: N/A
Date Data Arrived at EDR: 07/01/2013
Date Made Active in Reports: 01/02/2014
Number of Days to Update: 185

Source: Department of Energy & Environmental Protection

Telephone: N/A

Last EDR Contact: 06/01/2012 Next Scheduled EDR Contact: N/A Data Release Frequency: Varies

# RGA LUST: Recovered Government Archive Leaking Underground Storage Tank

The EDR Recovered Government Archive Leaking Underground Storage Tank database provides a list of LUST incidents derived from historical databases and includes many records that no longer appear in current government lists. Compiled from Records formerly available from the Department of Energy & Environmental Protection formerly know as the DEP which changes in July 2011 in Connecticut.

Date of Government Version: N/A
Date Data Arrived at EDR: 07/01/2013
Date Made Active in Reports: 01/02/2014
Number of Days to Update: 185

Telephone: N/A
Last EDR Contact: 06/01/2012
Next Scheduled EDR Contact: N/A
Data Release Frequency: Varies

Source: Department of Energy & Environmental Protection

# OTHER DATABASE(S)

Depending on the geographic area covered by this report, the data provided in these specialty databases may or may not be complete. For example, the existence of wetlands information data in a specific report does not mean that all wetlands in the area covered by the report are included. Moreover, the absence of any reported wetlands information does not necessarily mean that wetlands do not exist in the area covered by the report.

NJ MANIFEST: Manifest Information

Hazardous waste manifest information.

Date of Government Version: 12/31/2018 Date Data Arrived at EDR: 04/10/2019 Date Made Active in Reports: 05/16/2019

Number of Days to Update: 36

Source: Department of Environmental Protection

Telephone: N/A

Last EDR Contact: 12/28/2022

Next Scheduled EDR Contact: 04/17/2023 Data Release Frequency: Annually

NY MANIFEST: Facility and Manifest Data

Manifest is a document that lists and tracks hazardous waste from the generator through transporters to a TSD facility.

facility.

Date of Government Version: 01/01/2019 Date Data Arrived at EDR: 10/29/2021 Date Made Active in Reports: 01/19/2022

Number of Days to Update: 82

Source: Department of Environmental Conservation

Telephone: 518-402-8651 Last EDR Contact: 01/27/2023

Next Scheduled EDR Contact: 05/08/2023 Data Release Frequency: Quarterly

PA MANIFEST: Manifest Information
Hazardous waste manifest information.

Date of Government Version: 06/30/2018 Date Data Arrived at EDR: 07/19/2019 Date Made Active in Reports: 09/10/2019

Number of Days to Update: 53

Source: Department of Environmental Protection

Telephone: 717-783-8990 Last EDR Contact: 01/06/2023

Next Scheduled EDR Contact: 04/24/2023 Data Release Frequency: Annually

RI MANIFEST: Manifest information
Hazardous waste manifest information

Date of Government Version: 12/31/2020 Date Data Arrived at EDR: 11/30/2021 Date Made Active in Reports: 02/18/2022

Number of Days to Update: 80

Source: Department of Environmental Management

Telephone: 401-222-2797 Last EDR Contact: 02/13/2022

Next Scheduled EDR Contact: 05/29/2023 Data Release Frequency: Annually

VT MANIFEST: Hazardous Waste Manifest Data Hazardous waste manifest information.

Date of Government Version: 10/28/2019 Date Data Arrived at EDR: 10/29/2019 Date Made Active in Reports: 01/09/2020

Number of Days to Update: 72

Source: Department of Environmental Conservation

Telephone: 802-241-3443 Last EDR Contact: 01/06/2023

Next Scheduled EDR Contact: 04/24/2023 Data Release Frequency: Annually

WI MANIFEST: Manifest Information

Hazardous waste manifest information.

Date of Government Version: 05/31/2018 Date Data Arrived at EDR: 06/19/2019 Date Made Active in Reports: 09/03/2019

Number of Days to Update: 76

Source: Department of Natural Resources

Telephone: N/A

Last EDR Contact: 03/06/2023

Next Scheduled EDR Contact: 06/19/2023 Data Release Frequency: Annually

#### Oil/Gas Pipelines

Source: Endeavor Business Media

Petroleum Bundle (Crude Oil, Refined Products, Petrochemicals, Gas Liquids (LPG/NGL), and Specialty Gases (Miscellaneous)) N = Natural Gas Bundle (Natural Gas, Gas Liquids (LPG/NGL), and Specialty Gases (Miscellaneous)). This map includes information copyrighted by Endeavor Business Media. This information is provided on a best effort basis and Endeavor Business Media does not guarantee its accuracy nor warrant its fitness for any particular purpose. Such information has been reprinted with the permission of Endeavor Business Media.

#### Electric Power Transmission Line Data

Source: Endeavor Business Media

This map includes information copyrighted by Endeavor Business Media. This information is provided on a best effort basis and Endeavor Business Media does not guarantee its accuracy nor warrant its fitness for any particular purpose. Such information has been reprinted with the permission of Endeavor Business Media.

Sensitive Receptors: There are individuals deemed sensitive receptors due to their fragile immune systems and special sensitivity to environmental discharges. These sensitive receptors typically include the elderly, the sick, and children. While the location of all sensitive receptors cannot be determined, EDR indicates those buildings and facilities - schools, daycares, hospitals, medical centers, and nursing homes - where individuals who are sensitive receptors are likely to be located.

#### AHA Hospitals:

Source: American Hospital Association, Inc.

Telephone: 312-280-5991

The database includes a listing of hospitals based on the American Hospital Association's annual survey of hospitals.

Medical Centers: Provider of Services Listing

Source: Centers for Medicare & Medicaid Services

Telephone: 410-786-3000

A listing of hospitals with Medicare provider number, produced by Centers of Medicare & Medicaid Services,

a federal agency within the U.S. Department of Health and Human Services.

# **Nursing Homes**

Source: National Institutes of Health

Telephone: 301-594-6248

Information on Medicare and Medicaid certified nursing homes in the United States.

#### **Public Schools**

Source: National Center for Education Statistics

Telephone: 202-502-7300

The National Center for Education Statistics' primary database on elementary

and secondary public education in the United States. It is a comprehensive, annual, national statistical database of all public elementary and secondary schools and school districts, which contains data that are comparable across all states.

Private Schools

Source: National Center for Education Statistics

Telephone: 202-502-7300

The National Center for Education Statistics' primary database on private school locations in the United States.

Daycare Centers: Licensed Child Care Facilities

Source: Department of Public Health

Telephone: 860-509-8045

Flood Zone Data: This data was obtained from the Federal Emergency Management Agency (FEMA). It depicts 100-year and 500-year flood zones as defined by FEMA. It includes the National Flood Hazard Layer (NFHL) which incorporates Flood Insurance Rate Map (FIRM) data and Q3 data from FEMA in areas not covered by NFHL.

Source: FEMA

Telephone: 877-336-2627

Date of Government Version: 2003, 2015

NWI: National Wetlands Inventory. This data, available in select counties across the country, was obtained by EDR in 2002, 2005, 2010 and 2015 from the U.S. Fish and Wildlife Service.

State Wetlands Data: Tidal Wetlands

Source: Department of Energy & Environmental Protection

Telephone: 860-424-4054

Current USGS 7.5 Minute Topographic Map Source: U.S. Geological Survey

# STREET AND ADDRESS INFORMATION

© 2015 TomTom North America, Inc. All rights reserved. This material is proprietary and the subject of copyright protection and other intellectual property rights owned by or licensed to Tele Atlas North America, Inc. The use of this material is subject to the terms of a license agreement. You will be held liable for any unauthorized copying or disclosure of this material.

# **GEOCHECK®-PHYSICAL SETTING SOURCE ADDENDUM**

#### **TARGET PROPERTY ADDRESS**

OLD GREENWICH SCHOOL 285 SOUND BEACH AVENUE OLD GREENWICH, CT 06870

## **TARGET PROPERTY COORDINATES**

Latitude (North): 41.029656 - 41<sup>^</sup> 1' 46.76" Longitude (West): 73.569142 - 73<sup>^</sup> 34' 8.91"

Universal Tranverse Mercator: Zone 18 UTM X (Meters): 620288.4 UTM Y (Meters): 4542823.5

Elevation: 9 ft. above sea level

## **USGS TOPOGRAPHIC MAP**

Target Property Map: 11730145 STAMFORD, CT

Version Date: 2018

EDR's GeoCheck Physical Setting Source Addendum is provided to assist the environmental professional in forming an opinion about the impact of potential contaminant migration.

Assessment of the impact of contaminant migration generally has two principle investigative components:

- 1. Groundwater flow direction, and
- 2. Groundwater flow velocity.

Groundwater flow direction may be impacted by surface topography, hydrology, hydrogeology, characteristics of the soil, and nearby wells. Groundwater flow velocity is generally impacted by the nature of the geologic strata.

# **GROUNDWATER FLOW DIRECTION INFORMATION**

Groundwater flow direction for a particular site is best determined by a qualified environmental professional using site-specific well data. If such data is not reasonably ascertainable, it may be necessary to rely on other sources of information, such as surface topographic information, hydrologic information, hydrogeologic data collected on nearby properties, and regional groundwater flow information (from deep aquifers).

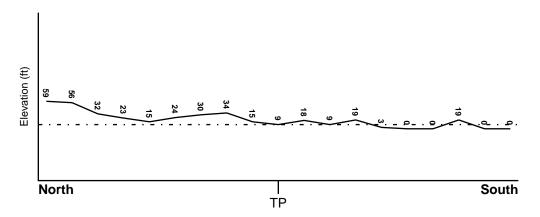
## **TOPOGRAPHIC INFORMATION**

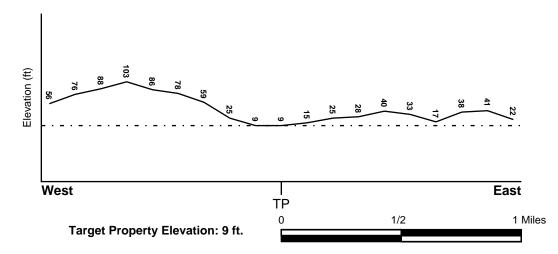
Surface topography may be indicative of the direction of surficial groundwater flow. This information can be used to assist the environmental professional in forming an opinion about the impact of nearby contaminated properties or, should contamination exist on the target property, what downgradient sites might be impacted.

#### TARGET PROPERTY TOPOGRAPHY

General Topographic Gradient: General SSW

#### SURROUNDING TOPOGRAPHY: ELEVATION PROFILES





Source: Topography has been determined from the USGS 7.5' Digital Elevation Model and should be evaluated on a relative (not an absolute) basis. Relative elevation information between sites of close proximity should be field verified.

## HYDROLOGIC INFORMATION

Surface water can act as a hydrologic barrier to groundwater flow. Such hydrologic information can be used to assist the environmental professional in forming an opinion about the impact of nearby contaminated properties or, should contamination exist on the target property, what downgradient sites might be impacted.

Refer to the Physical Setting Source Map following this summary for hydrologic information (major waterways and bodies of water).

#### **FEMA FLOOD ZONE**

Flood Plain Panel at Target Property FEMA Source Type

09001C0514G FEMA FIRM Flood data

Additional Panels in search area: FEMA Source Type

09001C0512G FEMA FIRM Flood data 09001C0516G FEMA FIRM Flood data 09001C0518G FEMA FIRM Flood data

**NATIONAL WETLAND INVENTORY** 

NWI Quad at Target Property Data Coverage

STAMFORD YES - refer to the Overview Map and Detail Map

# HYDROGEOLOGIC INFORMATION

Hydrogeologic information obtained by installation of wells on a specific site can often be an indicator of groundwater flow direction in the immediate area. Such hydrogeologic information can be used to assist the environmental professional in forming an opinion about the impact of nearby contaminated properties or, should contamination exist on the target property, what downgradient sites might be impacted.

# Site-Specific Hydrogeological Data\*:

Search Radius: 1.25 miles Status: Not found

# **AQUIFLOW**®

Search Radius: 1.000 Mile.

EDR has developed the AQUIFLOW Information System to provide data on the general direction of groundwater flow at specific points. EDR has reviewed reports submitted by environmental professionals to regulatory authorities at select sites and has extracted the date of the report, groundwater flow direction as determined hydrogeologically, and the depth to water table.

LOCATION GENERAL DIRECTION

MAP ID FROM TP GROUNDWATER FLOW

Not Reported

# **GROUNDWATER FLOW VELOCITY INFORMATION**

Groundwater flow velocity information for a particular site is best determined by a qualified environmental professional using site specific geologic and soil strata data. If such data are not reasonably ascertainable, it may be necessary to rely on other sources of information, including geologic age identification, rock stratigraphic unit and soil characteristics data collected on nearby properties and regional soil information. In general, contaminant plumes move more quickly through sandy-gravelly types of soils than silty-clayey types of soils.

# GEOLOGIC INFORMATION IN GENERAL AREA OF TARGET PROPERTY

Geologic information can be used by the environmental professional in forming an opinion about the relative speed at which contaminant migration may be occurring.

#### **ROCK STRATIGRAPHIC UNIT**

#### **GEOLOGIC AGE IDENTIFICATION**

Era: Paleozoic Category: Plutonic and Intrusive Rocks

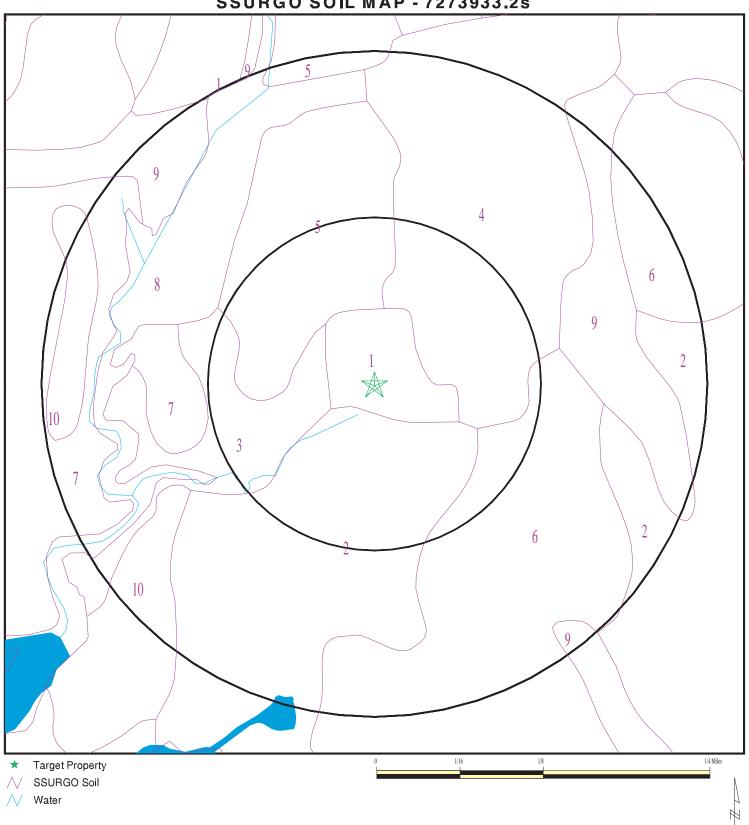
System: Ordovian

Series: Lower Paleozoic granitic rocks

Code: Pzg1 (decoded above as Era, System & Series)

Geologic Age and Rock Stratigraphic Unit Source: P.G. Schruben, R.E. Arndt and W.J. Bawiec, Geology of the Conterminous U.S. at 1:2,500,000 Scale - a digital representation of the 1974 P.B. King and H.M. Beikman Map, USGS Digital Data Series DDS - 11 (1994).

# **SSURGO SOIL MAP - 7273933.2s**



SITE NAME: Old Greenwich School ADDRESS: 285 Sound Beach Aver 285 Sound Beach Avenue

Old Greenwich CT 06870 LAT/LONG: 41.029656 / 73.569142

CLIENT: Langan Environmental Services
CONTACT: Elyssa Schwendy
INQUIRY#: 7273933.2s

DATE: March 09, 2023 10:03 am

# DOMINANT SOIL COMPOSITION IN GENERAL AREA OF TARGET PROPERTY

The U.S. Department of Agriculture's (USDA) Soil Conservation Service (SCS) leads the National Cooperative Soil Survey (NCSS) and is responsible for collecting, storing, maintaining and distributing soil survey information for privately owned lands in the United States. A soil map in a soil survey is a representation of soil patterns in a landscape. The following information is based on Soil Conservation Service SSURGO data.

Soil Map ID: 1

Soil Component Name: Udorthents

Soil Surface Texture: loam

Hydrologic Group: Class C - Slow infiltration rates. Soils with layers impeding downward

movement of water, or soils with moderately fine or fine textures.

Soil Drainage Class: Well drained

Hydric Status: Not hydric

Corrosion Potential - Uncoated Steel: Moderate

Depth to Bedrock Min: > 0 inches

Soil Layer Information									
	Вои	ındary		Classi	fication	Saturated hydraulic			
Layer	Upper	Lower	Soil Texture Class	AASHTO Group	Unified Soil	conductivity micro m/sec	Soil Reaction (pH)		
1	0 inches	5 inches	loam	Silt-Clay Materials (more than 35 pct. passing No. 200), Silty Soils.	COARSE-GRAINED SOILS, Sands, Sands with fines, Silty Sand.	Max: 703 Min: 0.01	Max: 7.8 Min: 4.5		
2	5 inches	21 inches	gravelly loam	Silt-Clay Materials (more than 35 pct. passing No. 200), Silty Soils.	COARSE-GRAINED SOILS, Sands, Sands with fines, Silty Sand.	Max: 703 Min: 0.01	Max: 7.8 Min: 4.5		
3	21 inches	79 inches	very gravelly sandy loam	Silt-Clay Materials (more than 35 pct. passing No. 200), Silty Soils.	COARSE-GRAINED SOILS, Sands, Sands with fines, Silty Sand.	Max: 703 Min: 0.01	Max: 7.8 Min: 4.5		

Soil Map ID: 2

Soil Component Name: Sutton

Soil Surface Texture: fine sandy loam

Class B - Moderate infiltration rates. Deep and moderately deep, moderately well and well drained soils with moderately coarse Hydrologic Group:

textures.

Soil Drainage Class: Moderately well drained

Hydric Status: Unknown

Corrosion Potential - Uncoated Steel: Moderate

Depth to Bedrock Min: > 0 inches

	Soil Layer Information									
	Bou	ındary		Classi	fication	Saturated hydraulic				
Layer	Upper	Lower	Soil Texture Class	AASHTO Group	Unified Soil	conductivity micro m/sec				
1	0 inches	5 inches	fine sandy loam	Silt-Clay Materials (more than 35 pct. passing No. 200), Silty Soils.	COARSE-GRAINED SOILS, Sands, Sands with fines, Silty Sand.	Max: 42 Min: 14	Max: 6 Min: 4.5			
2	5 inches	11 inches	fine sandy loam	Silt-Clay Materials (more than 35 pct. passing No. 200), Silty Soils.	COARSE-GRAINED SOILS, Sands, Sands with fines, Silty Sand.	Max: 42 Min: 14	Max: 6 Min: 4.5			
3	11 inches	23 inches	fine sandy loam	Silt-Clay Materials (more than 35 pct. passing No. 200), Silty Soils.	COARSE-GRAINED SOILS, Sands, Sands with fines, Silty Sand.	Max: 42 Min: 14	Max: 6 Min: 4.5			
4	23 inches	27 inches	fine sandy loam	Silt-Clay Materials (more than 35 pct. passing No. 200), Silty Soils.	COARSE-GRAINED SOILS, Sands, Sands with fines, Silty Sand.	Max: 42 Min: 14	Max: 6 Min: 4.5			
5	27 inches	35 inches	gravelly fine sandy loam	Silt-Clay Materials (more than 35 pct. passing No. 200), Silty Soils.	COARSE-GRAINED SOILS, Sands, Sands with fines, Silty Sand.	Max: 42 Min: 14	Max: 6 Min: 4.5			

	Soil Layer Information								
	Bou	ndary		Classif	fication	Saturated hydraulic			
Layer	Upper	Lower	Soil Texture Class	AASHTO Group	Unified Soil	conductivity micro m/sec (pH)			
6	35 inches	64 inches	gravelly sandy loam	Silt-Clay Materials (more than 35 pct. passing No. 200), Silty Soils.	COARSE-GRAINED SOILS, Sands, Sands with fines, Silty Sand.	Max: 42 Min: 14	Max: 6 Min: 4.5		

Soil Map ID: 3

Soil Component Name: Westbrook

Soil Surface Texture: mucky peat

Hydrologic Group: Class D - Very slow infiltration rates. Soils are clayey, have a high

water table, or are shallow to an impervious layer.

Soil Drainage Class: Very poorly drained

Hydric Status: All hydric

Corrosion Potential - Uncoated Steel: High

Depth to Bedrock Min: > 0 inches

Depth to Watertable Min: > 15 inches

Soil Layer Information									
	Воц	ındary	Soil Texture Class	Classi	fication	Saturated hydraulic conductivity micro m/sec			
Layer	Upper	Lower		AASHTO Group	Unified Soil				
1	0 inches	9 inches	mucky peat	A-8	FINE-GRAINED SOILS, Silts and Clays (liquid limit less than 50%), silt.	Max: 14 Min: 0.01	Max: Min:		
2	9 inches	40 inches	mucky peat	A-8	FINE-GRAINED SOILS, Silts and Clays (liquid limit less than 50%), silt.	Max: 14 Min: 0.01	Max: Min:		

	Soil Layer Information									
	Вои	ındary		Classi	fication	Saturated hydraulic				
Layer	Upper	Lower	Soil Texture Class	AASHTO Group	Unified Soil	conductivity micro m/sec				
3	40 inches	48 inches	mucky peat	A-8	FINE-GRAINED SOILS, Silts and Clays (liquid limit less than 50%), silt.	Max: 14 Min: 0.01	Max: Min:			
4	48 inches	64 inches	silt loam	A-8	FINE-GRAINED SOILS, Silts and Clays (liquid limit less than 50%), silt.	Max: 14 Min: 0.01	Max: Min:			
5	64 inches	98 inches	silt loam	A-8	FINE-GRAINED SOILS, Silts and Clays (liquid limit less than 50%), silt.	Max: 14 Min: 0.01	Max: Min:			

# Soil Map ID: 4

Soil Component Name: Urban land

Soil Surface Texture: material

Hydrologic Group: Class D - Very slow infiltration rates. Soils are clayey, have a high

water table, or are shallow to an impervious layer.

Soil Drainage Class: Hydric Status: Unknown

Corrosion Potential - Uncoated Steel: Not Reported

Depth to Bedrock Min: > 0 inches

Depth to Watertable Min: > 0 inches

Soil Layer Information								
	Boundary			Classification		Saturated hydraulic		
Layer	Upper	Lower	Soil Texture Class	AASHTO Group	Unified Soil		Soil Reaction (pH)	
1	0 inches	5 inches	material	Not reported	Not reported	Max: 141 Min: 0.07	Max: Min:	

Soil Map ID: 5

Soil Component Name: Urban land

Soil Surface Texture: material

Hydrologic Group: Class D - Very slow infiltration rates. Soils are clayey, have a high

water table, or are shallow to an impervious layer.

Soil Drainage Class:

Hydric Status: Partially hydric

Corrosion Potential - Uncoated Steel: Not Reported

Depth to Bedrock Min: > 74 inches

Depth to Watertable Min: > 0 inches

	Soil Layer Information							
Boundary Classification			Saturated hydraulic					
Layer	Upper	Lower	Soil Texture Class	AASHTO Group	Unified Soil		Soil Reaction (pH)	
1	0 inches	5 inches	material	Not reported	Not reported	Max: 141 Min: 0.07	Max: Min:	

Soil Map ID: 6

Soil Component Name: Charlton

Soil Surface Texture: fine sandy loam

Hydrologic Group: Class B - Moderate infiltration rates. Deep and moderately deep,

moderately well and well drained soils with moderately coarse

textures.

Soil Drainage Class: Well drained

Hydric Status: Partially hydric

Corrosion Potential - Uncoated Steel: Moderate

Depth to Bedrock Min: > 0 inches

Soil Layer Information								
	Вои	ındary	Soil Texture Class A	Classi	fication	Saturated hydraulic		
Layer	Upper	Lower		AASHTO Group	Unified Soil	conductivity micro m/sec		
1	0 inches	3 inches	fine sandy loam	Silt-Clay Materials (more than 35 pct. passing No. 200), Silty Soils.	COARSE-GRAINED SOILS, Sands, Sands with fines, Silty Sand.	Max: 42 Min: 4	Max: 6 Min: 4.5	
2	3 inches	7 inches	fine sandy loam	Silt-Clay Materials (more than 35 pct. passing No. 200), Silty Soils.	COARSE-GRAINED SOILS, Sands, Sands with fines, Silty Sand.	Max: 42 Min: 4	Max: 6 Min: 4.5	
3	7 inches	18 inches	fine sandy loam	Silt-Clay Materials (more than 35 pct. passing No. 200), Silty Soils.	COARSE-GRAINED SOILS, Sands, Sands with fines, Silty Sand.	Max: 42 Min: 4	Max: 6 Min: 4.5	
4	18 inches	27 inches	gravelly fine sandy loam	Silt-Clay Materials (more than 35 pct. passing No. 200), Silty Soils.	COARSE-GRAINED SOILS, Sands, Sands with fines, Silty Sand.	Max: 42 Min: 4	Max: 6 Min: 4.5	
5	27 inches	64 inches	gravelly fine sandy loam	Silt-Clay Materials (more than 35 pct. passing No. 200), Silty Soils.	COARSE-GRAINED SOILS, Sands, Sands with fines, Silty Sand.	Max: 42 Min: 4	Max: 6 Min: 4.5	

# Soil Map ID: 7

Soil Component Name: Urban land
Soil Surface Texture: material

Hydrologic Group: Class B - Moderate infiltration rates. Deep and moderately deep,

moderately well and well drained soils with moderately coarse

textures.

Soil Drainage Class: Well drained

Hydric Status: Partially hydric

Corrosion Potential - Uncoated Steel: Not Reported

Depth to Bedrock Min: > 74 inches

Soil Layer Information								
Boundary				Classification		Saturated hydraulic		
Layer	Upper	Lower	Soil Texture Class	AASHTO Group	Unified Soil		Soil Reaction (pH)	
1	0 inches	5 inches	material	Not reported	Not reported	Max: 141 Min: 0.07	Max: Min:	

Soil Map ID: 8

Soil Component Name: Water

Soil Surface Texture: material

Hydrologic Group: Class B - Moderate infiltration rates. Deep and moderately deep,

moderately well and well drained soils with moderately coarse

textures.

Soil Drainage Class: Hydric Status: Unknown

Corrosion Potential - Uncoated Steel: Not Reported

Depth to Bedrock Min: > 0 inches

Depth to Watertable Min: > 0 inches

No Layer Information available.

Soil Map ID: 9

Soil Component Name: Udorthents

Soil Surface Texture: loam

Hydrologic Group: Class C - Slow infiltration rates. Soils with layers impeding downward

movement of water, or soils with moderately fine or fine textures.

Soil Drainage Class: Well drained

Hydric Status: Unknown

Corrosion Potential - Uncoated Steel: Moderate

Depth to Bedrock Min: > 0 inches

Soil Layer Information									
	Bou	ındary	Soil Texture Class	Classi	fication	Saturated hydraulic	Oon Roadion		
Layer	Upper	Lower		AASHTO Group	Unified Soil	conductivity micro m/sec			
1	0 inches	5 inches	loam	Silt-Clay Materials (more than 35 pct. passing No. 200), Silty Soils.	COARSE-GRAINED SOILS, Sands, Sands with fines, Silty Sand.	Max: 703 Min: 0.01	Max: 7.8 Min: 4.5		
2	5 inches	21 inches	gravelly loam	Silt-Clay Materials (more than 35 pct. passing No. 200), Silty Soils.	COARSE-GRAINED SOILS, Sands, Sands with fines, Silty Sand.	Max: 703 Min: 0.01	Max: 7.8 Min: 4.5		
3	21 inches	79 inches	very gravelly sandy loam	Silt-Clay Materials (more than 35 pct. passing No. 200), Silty Soils.	COARSE-GRAINED SOILS, Sands, Sands with fines, Silty Sand.	Max: 703 Min: 0.01	Max: 7.8 Min: 4.5		

Soil Map ID: 10

Soil Component Name: Urban land

Soil Surface Texture: material

Class B - Moderate infiltration rates. Deep and moderately deep, moderately well and well drained soils with moderately coarse Hydrologic Group:

textures.

Soil Drainage Class: Hydric Status: Partially hydric

Corrosion Potential - Uncoated Steel: Not Reported

Depth to Bedrock Min: > 2 inches

	Soil Layer Information							
Boundary Classification			ication	Saturated hydraulic				
Layer	Upper	Lower	Soil Texture Class	AASHTO Group	Unified Soil		Soil Reaction (pH)	
1	0 inches	5 inches	material	Not reported	Not reported	Max: 141 Min: 0.07	Max: Min:	

# **LOCAL / REGIONAL WATER AGENCY RECORDS**

EDR Local/Regional Water Agency records provide water well information to assist the environmental professional in assessing sources that may impact ground water flow direction, and in forming an opinion about the impact of contaminant migration on nearby drinking water wells.

ELL SEARCH DISTANCE INFORMATION								
<u>DATABASE</u>	SEARCH DISTANCE (miles)							
Federal USGS	1.000							

Federal FRDS PWS Nearest PWS within 1 mile

State Database 1.000

### FEDERAL USGS WELL INFORMATION

		LOCATION
MAP ID	WELL ID	FROM TP
No Wells Found		

# FEDERAL FRDS PUBLIC WATER SUPPLY SYSTEM INFORMATION

LOCATION MAP ID WELL ID FROM TP

No PWS System Found

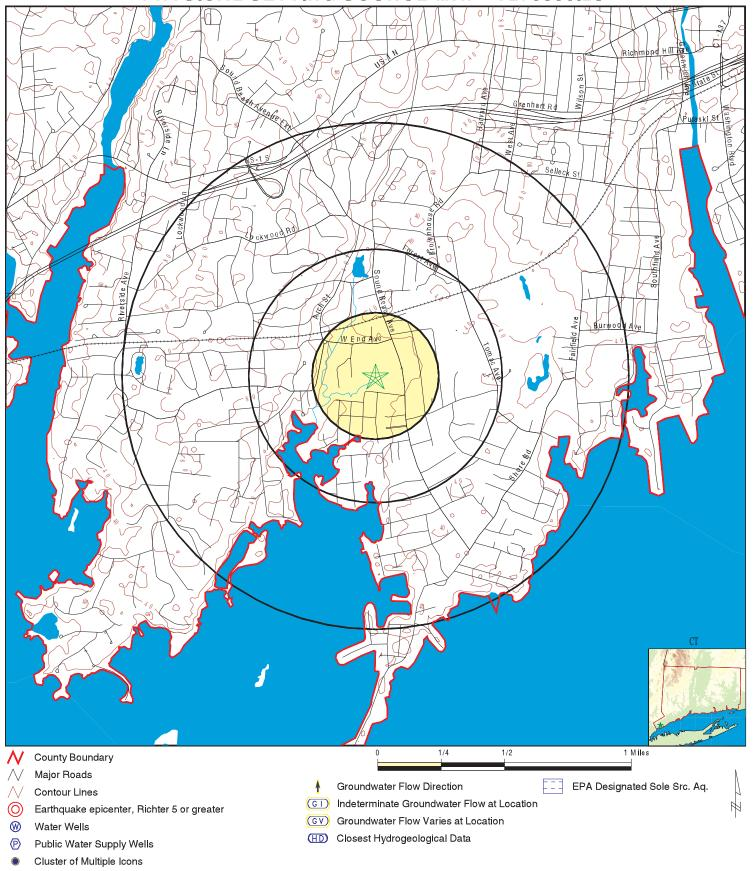
Note: PWS System location is not always the same as well location.

## STATE DATABASE WELL INFORMATION

LOCATION MAP ID WELL ID FROM TP

No Wells Found

# PHYSICAL SETTING SOURCE MAP - 7273933.2s



SITE NAME: Old Greenwich School
ADDRESS: 285 Sound Beach Avenue

CLIENT: Langan Environmental Services
CONTACT: Elyssa Schwendy

Old Greenwich CT 06870 INQUIRY #: 7273933.2s
LAT/LONG: 41.029656 / 73.569142 DATE: March 09, 2023 10:03 am

# GEOCHECK®- PHYSICAL SETTING SOURCE MAP FINDINGS RADON

# AREA RADON INFORMATION

State Database: CT Radon

Radon Test Results

City	# Sites	< 4 Pci/L	4 < 10 Pci/L	10 < 20 Pci/L	20 < 50 Pci/L	50 < 100 Pci/L	> 100 Pci/L
Southport	2	2 (100)	0 (0)	0 (0)	0 (0)	0 (0)	0 (0)
Stamford	112	69 (61.6)	34 (30.4)	6 (5.3)	3 (2.7)	0 (0)	0 (0)
Stratford	129	96 (74.4)	27 (20.9)	3 (2.3)	1 (.7)	0 (0)	2 (2.3)
Trumbull	114	86 (75.4)	20 (17.5)	5 (4.4)	2 (1.8)	0 (0)	1 (.9)
Weston	111	71 (63.9)	31 (27.9)	5 (4.5)	3 (2.7)	1 (.9)	0 (0)
Westport	154	109 (70.8)	29 (18.8)	12 (7.8)	4 (2.6)	0 (0)	0 (0)
Wilton	14	11 (78.6)	3 (21.4)	0 (0)	0 (0)	0 (0)	0 (0)
Bethel	17	14 (82.4)	3 (17.6)	0 (0)	0 (0)	0 (0)	0 (0)
Bridgeport	102	73 (71.6)	24 (23.5)	3 (3)	2 (2)	0 (0)	0 (0)
Brookfield	5	2 (40)	2 (40)	1 (20)	0 (0)	0 (0)	0 (0)
Cos Cob	4	3 (75)	1 (25)	0 (0)	0 (0)	0 (0)	0 (0)
Danbury	15	14 (93.3)	1 (6.7)	0 (0)	0 (0)	0 (0)	0 (0)
Darien	514	457 (88.9)	49 (9.5)	7 (1.4)	1 (2)	0 (0)	0 (0)
Easton	108	80 (74.1)	27 (25)	1 (.9)	0 (0)	0 (0)	0 (0)
Fairfield	39	37 (94.9)	1 (2.55)	1 (2.55)	0 (0)	0 (0)	0 (0)
Greenwich	136	125 (91.9)	7 (5.1)	3(2.2)	1 (.8)	0 (0)	0 (0)
Monroe	135	115 (85.2)	12 (8.9)	5 (3.7)	3 (2.2)	0 (0)	0 (0)
New Canaan	1	1 (100)	0 (0)	0 (0)	0 (0)	0 (0)	0 (0)
New Fairfield	8	6 (75)	2 (25)	0 (0)	0 (0)	0 (0)	0 (0)
Newtown	21	7 (33.3)	0 (0)	4 (19.1)	7 (33.3)	1 (4.8)	2 (9.5)
Norwalk	27	21 (77.8)	4 (14.8)	1 (3.7)	1 (3.7)	0 (0)	0 (0)
Old Greenwich	3	3 (100)	0 (0)	0 (0)	0 (0)	0 (0)	0 (0)
Redding	7	5 (71.4)	2 (28.6)	0 (0)	0 (0)	0 (0)	0 (0)
Ridgefield	110	97 (0)	10 (0)	3 (0)	0 (0)	0 (0)	0 (0)
Riverside	5	3 (60)	1 (20)	1 (20)	0 (0)	0 (0)	0 (0)
Rowayton	1	1 (100)	0 (0)	0 (0)	0 (0)	0 (0)	0 (0)
Sandy Hook	48	25 (52.1)	15 (31.25)	5 (10.42)	4 (8.30)	0 (0)	0 (0)
Shelton	23	17 (73.9)	5 (21.7)	1 (4.4)	0 (0)	0 (0)	0 (0)
Sherman	2	1 (50)	4.3 (50)	0 (0)	0 (0)	0 (0)	0 (0)
South Norwalk	1	0 (0)	1 (100)	0 (0)	0 (0)	0 (0)	0 (0)

Federal EPA Radon Zone for FAIRFIELD County: 1

Note: Zone 1 indoor average level > 4 pCi/L.

: Zone 2 indoor average level >= 2 pCi/L and <= 4 pCi/L.

: Zone 3 indoor average level < 2 pCi/L.

Federal Area Radon Information for Zip Code: 06870

Number of sites tested: 1

Area	Average Activity	% <4 pCi/L	% 4-20 pCi/L	% >20 pCi/L
Living Area - 1st Floor	0.800 pCi/L	100%	0%	0%
Living Area - 2nd Floor	Not Reported	Not Reported	Not Reported	Not Reported
Basement	Not Reported	Not Reported	Not Reported	Not Reported

# PHYSICAL SETTING SOURCE RECORDS SEARCHED

#### **TOPOGRAPHIC INFORMATION**

USGS 7.5' Digital Elevation Model (DEM)

Source: United States Geologic Survey

EDR acquired the USGS 7.5' Digital Elevation Model in 2002 and updated it in 2006. The 7.5 minute DEM corresponds to the USGS 1:24,000- and 1:25,000-scale topographic quadrangle maps. The DEM provides elevation data with consistent elevation units and projection.

Current USGS 7.5 Minute Topographic Map Source: U.S. Geological Survey

#### **HYDROLOGIC INFORMATION**

Flood Zone Data: This data was obtained from the Federal Emergency Management Agency (FEMA). It depicts 100-year and 500-year flood zones as defined by FEMA. It includes the National Flood Hazard Layer (NFHL) which incorporates Flood Insurance Rate Map (FIRM) data and Q3 data from FEMA in areas not covered by NFHL.

Source: FEMA

Telephone: 877-336-2627

Date of Government Version: 2003, 2015

NWI: National Wetlands Inventory. This data, available in select counties across the country, was obtained by EDR in 2002, 2005, 2010 and 2015 from the U.S. Fish and Wildlife Service.

State Wetlands Data: Tidal Wetlands

Source: Department of Energy & Environmental Protection

Telephone: 860-424-4054

## HYDROGEOLOGIC INFORMATION

AQUIFLOW<sup>R</sup> Information System

Source: EDR proprietary database of groundwater flow information

EDR has developed the AQUIFLOW Information System (AIS) to provide data on the general direction of groundwater flow at specific points. EDR has reviewed reports submitted to regulatory authorities at select sites and has extracted the date of the report, hydrogeologically determined groundwater flow direction and depth to water table information.

### **GEOLOGIC INFORMATION**

Geologic Age and Rock Stratigraphic Unit

Source: P.G. Schruben, R.E. Arndt and W.J. Bawiec, Geology of the Conterminous U.S. at 1:2,500,000 Scale - A digital representation of the 1974 P.B. King and H.M. Beikman Map, USGS Digital Data Series DDS - 11 (1994).

STATSGO: State Soil Geographic Database

Source: Department of Agriculture, Natural Resources Conservation Service (NRCS)

The U.S. Department of Agriculture's (USDA) Natural Resources Conservation Service (NRCS) leads the national Conservation Soil Survey (NCSS) and is responsible for collecting, storing, maintaining and distributing soil survey information for privately owned lands in the United States. A soil map in a soil survey is a representation of soil patterns in a landscape. Soil maps for STATSGO are compiled by generalizing more detailed (SSURGO) soil survey maps.

SSURGO: Soil Survey Geographic Database

Source: Department of Agriculture, Natural Resources Conservation Service (NRCS)

Telephone: 800-672-5559

SSURGO is the most detailed level of mapping done by the Natural Resources Conservation Service, mapping scales generally range from 1:12,000 to 1:63,360. Field mapping methods using national standards are used to construct the soil maps in the Soil Survey Geographic (SSURGO) database. SSURGO digitizing duplicates the original soil survey maps. This level of mapping is designed for use by landowners, townships and county natural resource planning and management.

# PHYSICAL SETTING SOURCE RECORDS SEARCHED

#### LOCAL / REGIONAL WATER AGENCY RECORDS

#### FEDERAL WATER WELLS

PWS: Public Water Systems

Source: EPA/Office of Drinking Water

Telephone: 202-564-3750

Public Water System data from the Federal Reporting Data System. A PWS is any water system which provides water to at least 25 people for at least 60 days annually. PWSs provide water from wells, rivers and other sources.

PWS ENF: Public Water Systems Violation and Enforcement Data

Source: EPA/Office of Drinking Water

Telephone: 202-564-3750

Violation and Enforcement data for Public Water Systems from the Safe Drinking Water Information System (SDWIS) after August 1995. Prior to August 1995, the data came from the Federal Reporting Data System (FRDS).

USGS Water Wells: USGS National Water Inventory System (NWIS)

This database contains descriptive information on sites where the USGS collects or has collected data on surface water and/or groundwater. The groundwater data includes information on wells, springs, and other sources of groundwater.

#### STATE RECORDS

Community and Non-Community Water System Wells

Source: Department of Public Health, Water Supplies Section

Telephone: 860-509-7333

Active, emergency and inactive wells used for potable purposes that are owned and operated by active community and non-community water systems in Connecticut.

Wells in Connecticut Listing

**Department of Consumer Protection** 

Telephone: 860-713-6022

Water wells located in the state of Connecticut.

### OTHER STATE DATABASE INFORMATION

Connecticut Leachate and Wastewater Discharge Sites

Source: Department of Environmental Protection

Telephone:

The Leachate and Waste Water Discharge Inventory Data Layer (LWDS) includes point locations digitized from Leachate and Wastewater Discharge Source maps compiled by the Connecticut DEP. These maps locate surface and groundwater discharges that (1) have received a waste water discharge permit from the state or (2) are historic and now defunct waste sites or (3) are locations of accidental spills, leaks, or discharges of a variety of liquid or solid wastes.

EPA-Approved Sole Source Aquifers in Connecticut

Source: EPA Telephone:

Sole source aquifers are defined as an aquifer designated as the sole or principal source of drinking water for a given aquifer service area; that is, an aquifer which is needed to supply 50% or more of the drinking water for the area and for which there are no reasonable alternative sources should the aquifer become contaminated.

#### **RADON**

State Database: CT Radon

Source: Department of Public Health

Telephone: 860-509-7367 Radon Statistical Summary

# PHYSICAL SETTING SOURCE RECORDS SEARCHED

Area Radon Information

Source: USGS

Telephone: 703-356-4020

The National Radon Database has been developed by the U.S. Environmental Protection Agency

(USEPA) and is a compilation of the EPA/State Residential Radon Survey and the National Residential Radon Survey. The study covers the years 1986 - 1992. Where necessary data has been supplemented by information collected at

private sources such as universities and research institutions.

EPA Radon Zones Source: EPA

Telephone: 703-356-4020

Sections 307 & 309 of IRAA directed EPA to list and identify areas of U.S. with the potential for elevated indoor

radon levels.

#### **OTHER**

Airport Landing Facilities: Private and public use landing facilities

Source: Federal Aviation Administration, 800-457-6656

Epicenters: World earthquake epicenters, Richter 5 or greater

Source: Department of Commerce, National Oceanic and Atmospheric Administration

Earthquake Fault Lines: The fault lines displayed on EDR's Topographic map are digitized quaternary faultlines, prepared

in 1975 by the United State Geological Survey

## STREET AND ADDRESS INFORMATION

© 2015 TomTom North America, Inc. All rights reserved. This material is proprietary and the subject of copyright protection and other intellectual property rights owned by or licensed to Tele Atlas North America, Inc. The use of this material is subject to the terms of a license agreement. You will be held liable for any unauthorized copying or disclosure of this material.

Appendix G	Resumes of Environmental Professionals

# DAVID GRANUCCI, LEP

**PROJECT ENGINEER** 

# SITE ASSESSMENT COORDINATOR

Mr. Granucci has a strong background in environmental engineering and over eight years of regulatory and consulting experience. During his employment with Langan, Mr. Granucci has worked on numerous environmental and geotechnical projects for industrial, commercial, residential, and public facilities in several states including Connecticut, New York, New Jersey, Massachusetts, and Pennsylvania. He has experience with permitting, compliance tasks associated with Connecticut and New York regulatory programs, and has worked on numerous Connecticut Transfer Act and New York Brownfield Projects.

Mr. Granucci has conducted Phase I Environmental Site Assessments (ESA), Phase II/III Site Investigations (SI) and remedial actions. He has experience designing remedial actions including capping, excavations, sub slab depressurization systems, and administrative closure options. He has provided oversight for environmental and geotechnical soil boring and test pit excavations. He is familiar with conducting subsurface boring investigations, test pit excavations and possesses field sampling experience including soil, sediment, soil vapor, and groundwater.

#### **SELECTED PROJECTS**

Former Remington Rand Facility, Middletown, CT — Langan was engaged by Unisys Corporation to prepare and implement a final remedial action plan for the property under a consent order for this brownfield site. Remediation consisted of excavation and off-site disposal of contaminated soils, installation of a geosynthetic membrane cap, and extensive coordination with the owner (City of Middletown) and building tenants. Current activities include groundwater monitoring, cap inspections and maintenance, operation and maintenance of a sub-slab depressurization and annual reporting to CTDEEP.

Former Norton Paper Mill, Colchester, CT – Langan was engaged by the Town of Colchester to provide grant funded environmental assessment and engineering services for this brownfield site. Phase II and III ESAs and a Hazardous Building Material Survey were conducted. A Remedial Action Plan was provided. Remedial Plans and Specs were prepared for bidding, which will occur this year.

Former Winchester Repeating Arms, New Haven, CT – Langan was engaged by Twining Properties/L&M Development Partners to provide environmental Engineering and redevelopment support services for this brownfield site. The initial effort has been to prepare sampling plans, conduct a Hazardous Building Material Survey and an assessment of the oils in the buildings and potential remedies.

Fulfillment Center, Johnston, RI – Langan is providing engineering services for the development of a 4 million SF distribution center. Environmental engineering services included Phase I, II and III



#### **EDUCATION**

M.S., Environmental Engineering University of Connecticut

B.S., Civil Engineering University of Connecticut

# PROFESSIONAL REGISTRATION

Licensed Environmental Professional – CT (#643)

## **AFFILIATIONS**

Environmental Professionals Organization of Connecticut (EPOC) Environmental Site Assessments and Investigations (ESA and ESI). Field personnel documented subsurface conditions, collected environmental samples, and coordinated a field investigation program, arranging for local contractors to complete the geophysical survey, boring and well installation, and laboratory analysis. A review of analytical results identified elevated concentrations of methane and hydrogen sulfide in subsurface soil vapor which required the completion of additional investigation activities, identification, and chemical assessment of buried organic materials, geophysical mapping of buried organic materials, preparation of a site specific health and safety plan and site-specific materials management plan, and oversight and community air monitoring for methane and hydrogen sulfide during a portion of the construction activities.

Confidential Client Former Manufacturing Site, CT — Langan was engaged by outside counsel to develop a groundwater sampling program for a comprehensive list of parameters, including PFAS, to assess water quality for a due diligence effort. David prepared a comprehensive PFAS sampling plan with SOPs for minimizing cross contamination of PFAS and QA/QC measures to account for laboratory bias. A receptor survey was also prepared for this project.

Ryder Truck Rental, Inc., Various Sites in CT – Langan has provided environmental consulting services for several vehicle maintenance facilities throughout Connecticut. Site investigation and remediation for the designated "Establishments" was performed in accordance with the Connecticut Property Transfer Act (PTA). Langan identified numerous areas of concern including underground storage tanks, historic fill areas, current site operations, and on-site and off-site groundwater contamination. Langan has successfully coordinated investigation and remediation activities with ongoing site operations and incorporated site easements, including a railroad spur track, into remedial designs.

Dyno Nobel Manufacturing Facility, Simsbury, CT - Langan has been retained to provide Licensed Environmental Professional (L.E.P.) services as the explosive manufacturing and testing property proceeds through remedial investigation and implementation in accordance with the Connecticut Property Transfer Act (PTA) and Resource Conservation and Recovery Act (RCRA) 2020 Corrective Action. Activities have included review of completion of investigation activities for soil, sediment, and groundwater sampling, review of previous investigation findings including evaluation and categorization of over 100 areas of concern, and review of numerous regulatory documents including Field Sampling & Analysis Plan, Screening Level Ecological Risk Assessment, and Remedial Action Plans.

# JAMIE P. BARR, LEP

PRINCIPAL / VP

# GEOLOGICAL ENGINEERING | ENVIRONMENTAL ENGINEERING





Atlas Park, Glendale, NY

The Boathouse at Canal Dock, New Haven, CT

Mr. Barr is a Geological Engineer with over eighteen years of diversified environmental, civil, and geotechnical experience that includes environmental regulatory compliance/negotiation, remedial system design, permitting, public/community outreach, feasibility studies, Phase I/II/III environmental site assessments, construction management, geotechnical investigations, site/civil design, stormwater management, and master planning. Mr. Barr manages Langan's Environmental Engineering has experience coordinating and negotiating with regulatory agencies in Connecticut, New York, New Jersey, Illinois, California, Indiana, and Massachusetts. Mr. Barr has extensive experience with projects in the Connecticut Property Transfer Program, New York State and City Brownfield Cleanup Programs, as well as the USEPA Superfund Program. Mr. Barr served as a co-chair on a committee formed by the CT DEEP for the transformation of the Connecticut regulations, and currently serves on the board of directors for the New Haven Manufacturers Association, and the advisory boards for UCONN Brownfield Initiative, One Village, NanoBank, and Quinnipiac's Engineering Accreditation Board. Mr. Barr's specialties include brownfield redevelopment, transfer act compliance, remediation system design, environmental site assessment, construction management, and real estate due diligence.

## **SELECTED PROJECTS**

- · The Shops at Atlas Park, Glendale, NY
- · Fashion Outlets of Niagara, Niagara, NY
- Project IPEC DECOM, Buchanan, NY
- · Archer Tower Development, Jamaica, NY
- · Enclave on 241st, Bronx, NY
- 510 Main and 12 Church, New Rochelle, NY
- University of Connecticut Hazardous Building Materials On-call, Various Campuses in CT
- Printhouse at 165 Huguenot Street, New Rochelle, NY
- The Hershey Company: Former Peter Paul Facility, Naugatuck, CT
- Torrington Commons, Torrington, CT
- · Unilever Clinton Plant, Clinton, CT
- · UNISYS: Former Remington Rand, Middletown, CT
- Various Hospital Properties, Manchester, CT
- Veterans Affairs Community Resource and Referral Centers, West Haven, CT



## **EDUCATION**

B.S., Geological Engineering University of New Brunswick

# PROFESSIONAL REGISTRATION

Licensed Environmental Professional - CT #511

# **AFFILIATIONS**

New Haven Manufacturers Association (Secretary)

Connecticut Building Congress

Environmental Professionals of CT

National Brownfield Association

Environmental Business Association

Association of Professional Engineers and Geoscientists of New Brunswick

Trailwood Capital Advisors

Paley Advisors

- · New Milford Senior Center, New Milford, CT
- Francis Walsh Intermediate School, Branford, CT
- · Goodwin College Early Childhood Magnet School, East Hartford, CT
- Goodwin College Elementary School, East Hartford, CT
- Greater New Haven WPCA On-call, New Haven, CT
- · Round Hill Club, Greenwich, CT
- Engineering and Science University Magnet School, West Haven, CT
- · Naugatuck School District Renovation, Naugatuck, CT
- · Nonnewaug High School, Woodbury, CT
- · Norden Place, Norwalk, CT
- · Oxford Housing Authority, Crestview Bridge, Oxford, CT
- · Parkside Apartments, Meriden, CT
- · Orange Derby Shopping Center, Derby, CT
- · RBS GBM Building, Stamford, CT
- · Ryder Systems Inc., Various Locations in CT
- · Ronald McDonald House, New Haven, CT
- · The Hershey Company: Former Peter Paul Facility, Naugatuck, CT
- · The Shops at Atlas Park, Glendale, NY
- · Torrington Commons, Torrington, CT
- · Unilever Clinton Plant, Clinton, CT
- · UNISYS: Former Remington Rand, Middletown, CT
- · Various Hospital Properties, Manchester, CT
- · West Vine School, Stonington, CT
- · Deans Mill School, Stonington, CT
- Andover Elementary School, Andover, CT
- Dr. Helen Baldwin Middle School, Canterbury, CT
- · Mansfield Middle School, Mansfield, CT