PHASE I ENVIRONMENTAL SITE ASSESSMENT

Westport Middle School 300 East 39th Street Kansas City, Missouri 64111



Prepared for

Department of City Planning and Development

City of Kansas City Kansas City, Missouri

December 31, 2010



Prepared By:



Family Environmental Compliance Services, Inc. 600 E. 8th Street, Suite B. Kansas City, Missouri 64106

PHASE I ENVIRONMENTAL SITE ASSESSMENT

Westport Middle School 300 East 39th Street Kansas City, Missouri 64111

Prepared for

Department of City Planning and Development City of Kansas City Kansas City, Missouri

December 31, 2010

Prepared By:



Family Environmental Compliance Services, Inc. 600 E. 8th Street, Suite B. Kansas City, Missouri 64106

TABLE OF CONTENTS

		<u>Page</u>
EXECUTIV	E SUMMARY	1
SECTION 1	INTRODUCTION	3
1.1	PURPOSE	3
1.2	SCOPE OF WORK	4
1.3	INVOLVED PARTIES	4
SECTION 2	SITE DESCRIPTION AND PHYSICAL SETTING	5
2.1	SITE DESCRIPTION	5
2.2	PHYSICAL SETTING	5
SECTION 3	RECORDS REVIEW	6
3.1	REGULATORY AGENCY DATABASE REVIEW	6
3.2	HISTORICAL USE INFORMATION	12
SECTION 4	ENVIRONMENTAL LIEN AND TITLE INFORMATION	18
SECTION 5	PROPERTY TAX MAP	19
SECTION 6	SITE RECONNAISSANCE	20
6.1	GENERAL SITE SETTING AND OBSERVATIONS	20
6.2	SPECIFIC RECONNAISSANCE ITEMS	21
6.3	VICINITY RECONNAISSANCE	24
SECTION 7	INTERVIEWS	26
7.1	INTERVIEW WITH OWNER	26
SECTION 8	FINDINGS	27
8.1	ADJACENT PROPERTY RECS	27
SECTION 9	CONCLUSIONS AND RECOMMENDATIONS	28
SECTION 1	0 DEVIATIONS	29
SECTION 1	1 DECLARATIONS OF ENVIRONMENTAL PROFESSIONAL.	30
SECTION 1	2 LIMITATIONS	31
SECTION 1	3 REFERENCES	32

APPENDICES

FIGURE 1 SITE LOCATION MAP

APPENDIX A ASSESSOR'S RESUME

APPENDIX B EDR RADIUS MAP WITH GEOCHECK®

APPENDIX C HISTORICAL AERIAL PHOTOGRAPHS

APPENDIX D HISTORICAL USE INFORMATION (HISTORICAL TOPOGRAPHIC

MAP REPORT, CITY DIRECTORY, SANBORN COVERAGE,)

APPENDIX E ENVIRONMENTAL LIEN SEARCH REPORT

APPENDIX F PROPERTY TAX MAP REPORT

APPENDIX G ASTM TRANSACTION SCREEN QUESTIONNAIRE

APPENDIX H SITE PHOTOGRAPHS

APPENDIX I WEB SOIL SURVEY

EXECUTIVE SUMMARY

This Phase I Environmental Site Assessment (ESA) was conducted by Family Environmental Compliance

Services, Inc. (Family Environmental) and Expert Environmental Consulting, Inc. (Expert), at the

direction of the City of Kansas City, Missouri (City), in accordance with the Standard Practice for

Environmental Site Assessments: Phase I Environmental Site Assessment Process, American Society of

Testing Materials Designation: E 1527-05; and the Environmental Protection Agency's (EPA) All

Appropriate Inquiry (AAI) regulation (40 Code of Federal Regulation (CFR) Part 312) for the property

located at 300 East 39th Street, Kansas City, Missouri (Westport Middle School). The purpose of this

Phase I ESA is to identify whether recognized environmental concerns (REC) are present on the property.

Westport Middle School (subject property) is currently developed with two structures, a skywalk, an

adjoining parking lot structure, and a running track. The building is an unoccupied, four-story brick

middle school that has reportedly been utilized as a school and as a teacher's community college. This

property is currently owned by the Kansas City Missouri School District.

Mr. Pat Engles of Family Environmental and Mr. Keith Slider, of Expert conducted a comprehensive site

reconnaissance of the subject property on September 23, 2010. Additionally, federal, state, regional, and

local records were reviewed to assess whether the property or properties in the vicinity have undergone

significant releases of hazardous substances or other events with potentially adverse environmental

effects.

Family Environmental and Expert reviewed historic records, environmental databases, conducted site

reconnaissance and performed interviews of appropriate individuals associated with the subject property.

The subject property is located in a mostly residential area with single family residences. The history of

ownership for this property throughout database searches indicated the subject property was utilized as a

school from 1935 to present day. On REC in connection with the subject property was discovered upon

completion of this Phase I ESA. The REC is as follows:

ADJACENT PROPERTY RECS

• Westport High School, located at 315 East 39th Street and at 40th Street and McGee Street, Kansas City, Missouri, located one-eighth to one-quarter of a mile south-southeast

of the subject property was listed in the UST, LUST, RCRA-Conditionally Exempt Small

1

Westport Middle School 300 East 39th Street Kansas City, Missouri 64111

Quantity Generator (CESQG), and FINDS databases. The FINDS Registry Identification number is listed as 110015908623. The RCRA-CESQG database lists this facility as a handler that generates 100 kg or less of hazardous waste per calendar month, and accumulates 1000 kg or less of hazardous waste at any time; or generates 1 kg or less of acutely hazardous waste per calendar month, and accumulates at any time; 1 kg or less of acutely hazardous waste; or 100 kg or less of any residue or contaminated soil, waste or other debris resulting from the cleanup of a spill, into or on any land or water, of acutely hazardous waste; or generates 100 kg or less of any residue or contaminated soil, waste or other debris resulting from the cleanup of a spill, into or on and land or water, or acutely hazardous waste during and calendar month, and accumulates at any time; 1 kg or less of acutely hazardous waste; or 100 kg or less of any residue or contaminated soil, waste or other debris resulting from the cleanup of a spill, into or on any land or water, of acutely hazardous waste. The current RCRA-CESQG status is "No Violations Found". The LUST release date was not reported. Media was listed as affected, but the type of media affected was not reported. The cleanup of the site was completed on June 29, 2009. Issuance of a NFA letter has not been reported for the LUST site by the MDNR. This site contained one UST that was removed from the site. The size, contents, date removed, date of NFA letter for this UST was not reported. No additional information concerning the LUST or UST listing was available. Based on the databases searched concerning the subject property, the non closure of the LUST listing, and the lack of information available for the UST, this site is considered a REC to the subject property.

Based on these findings, it is recommended that a Phase II be conducted at the site to verify if there is any contaminated soil associated with the south adjacent property, UST/LUST site, Westport High School.

SECTION 1 INTRODUCTION

Family Environmental Compliance Services, Inc. (Family Environmental) was tasked by the City of

Kansas City, Missouri (City), to conduct a Phase I Environmental Site Assessment (ESA) at Westport

Middle School (subject property), located at 300 East 39th Street, Kansas City, Missouri. Family

Environmental subcontracted portions of the Phase I ESA activities to Expert Environmental Consulting,

Inc. (Expert). Field reconnaissance activities were conducted on September 23, 2010 by Mr. Pat Engles

of Family Environmental and Mr. Keith Slider of Expert.

The Phase I ESA was conducted in accordance with the American Society of Testing Materials Standards

E 1527-05, entitled: Standard Practices for Environmental Site Assessments: Phase I Environmental Site

Assessment Process; and in conformance with, the Environmental Protection Agency's (EPA) All

Appropriate Inquiry (AAI) regulation (40 CFR Part 312).

The subject property is currently developed with two structures, a skywalk, an adjoining parking lot

structure, and a running track. The building on the subject property is currently unoccupied and was

previously utilized as a teacher's community college (Appendix D). This property is currently owned by

the Kansas City School District.

1.1 **PURPOSE**

The purpose of this Phase I ESA is to identify whether recognized environmental concerns (REC) are

present on the property. RECs are the presence or likelihood of environmental concerns being present at

the subject property, and may include any hazardous substances, or petroleum products on a property

under conditions that indicate an existing release, a past release, or a material threat of release of any

hazardous substances or petroleum products into structures on the property or into the ground,

groundwater, or surface water of the subject property. The term (REC) includes: hazardous substances or

petroleum products that are also under conditions that are in compliance with current laws. This term,

REC, is not intended to include de minimis conditions that generally do not present a material risk of

harm to public health or the environment and that generally would not be the subject of an enforcement

Westport Middle School 300 East 39th Street Kansas City, Missouri 64111

action if brought to the attention of appropriate governmental agencies (Section 1.1.1 E-1527-05,

American Society for Testing and Materials [ASTM] 2005).

This Phase I ESA is in conformance with the Comprehensive Environmental Response, Compensation,

and Liability Act (CERCLA), which defines the practices that constitute "all appropriate inquiry into the

previous ownership and uses of the property consistent with good customary practice," as defined in 42

CFR Section 9601 (35)(B).

1.2 SCOPE OF WORK

The scope of work (SOW), as defined by ASTM E 1527-05, entitled: Environmental Site Assessments:

Phase I Environmental Site Assessment Process, is to identify whether RECs are present on the subject

property. Phase I ESAs typically proceed in a four-phase process: (1) records review; (2) site

reconnaissance; (3) interviews with current owners, occupants of the property, and local government

agencies; and; (4) preparation of a report.

Any items listed in the ASTM method not expressly identified as present in the report can be assumed not

present within the proposed subject property or within such distance to the proposed subject property as

to be of potential concern to the proposed subject property. Additionally, any item mentioned but not

identified as an REC can be assumed not an REC for the proposed subject property.

Deviations from ASTM 1527-05 are described in Section10. Report limitations are described in Section

11. Additionally, the resume of the environmental assessors preparing the report is located in Appendix

A.

1.3 INVOLVED PARTIES

This Phase I ESA was conducted by Family Environmental and Expert. The Kansas City Missouri

School District's representative, Teresa Pacheco, accompanied the reconnaissance team on the site

reconnaissance activities.

4

Westport Middle School 300 East 39th Street Kansas City, Missouri 64111

SECTION 2 SITE DESCRIPTION AND PHYSICAL SETTING

2.1 SITE DESCRIPTION

The subject property is currently developed with two structures, a skywalk, an adjoining parking lot structure, and a running track. The building is currently an unoccupied four-story middle school and was

previously utilized as a community college. This property is currently owned by the Kansas City School

District.

2.2 PHYSICAL SETTING

The subject property is depicted on the Kansas City Quadrangle, U.S. Geological Survey (USGS), 7.5-

minute topographic series (1996) (see Appendix D). The subject property is located in the northwest

quadrant of Section 20, Township 49 North, and Range 33 West. The approximate coordinates of the

subject property are: 39° 3' 25.9" north latitude and 94° 34' 57.7" west longitude. Based on the most

recent topographic map reviewed, the subject property is about 911 feet, above mean sea level. The

topographic gradient of the property is generally north-northeast.

2.2.1 **Geologic Setting**

The subject property is located in Jackson County, Missouri. According to a USDA Jackson County,

Missouri Soil Survey excerpt, the soils featured at the subject property represent the Urband land, Sibley,

and Kennebec components. Theses soils have moderate infiltration rates with moderate to low steel

corrosion potential. Surface water drainage is to the north-northeast with moderately well drained soils.

Soil information can be located in Appendix H. Generally, depth to bedrock in this area is approximately

30 feet below ground surface. No readily available depth to water table information for the subject

property was available at the time of this report.

2.2.2 **Hydrology**

The majority of surface water surrounding the subject property drains to the north-northeast into the city

combined municipal storm water/sewer system. The annual mean precipitation is estimated at 33 to 44

inches. No groundwater gradient information was readily available for the subject property at the time of

this report.

5

Westport Middle School 300 East 39th Street Kansas City, Missouri 64111

SECTION 3 RECORDS REVIEW

3.1 REGULATORY AGENCY DATABASE REVIEW

Federal, state, regional, and local records were reviewed to assess whether the property or properties in the vicinity have undergone significant releases of hazardous substances or other events with potentially adverse environmental effects. EDR performed a database search of the property in accordance with current ASTM standards. A copy of this report is included as Appendix B.

The databases searched have been developed and are updated by federal, state, and local agencies and not Family Environmental or Expert and therefore should not be considered a "stand-alone document". While these databases generally are reliable and comprehensive, cases do occur in which data are out of date and no longer reflect actual property conditions. Further, the information reflected in each report is based on data that was immediately, electronically retrievable (or reasonably ascertainable) at the time the subject property was targeted and evaluated by EDR.

Family Environmental conducted a review of the sites listed within the EDR Radius Map with GeoCheck[©] (EDR 2010a) within a quarter mile of the subject property to identify potential RECs. Results of the review are as follows:

- The subject property is located at 300 East 39th Street and is listed in the Federal Index System (FINDS) database. The FINDS Registry Identification number is listed for the subject property is 110036015335. This site is listed because the National Center for Education Statics (NCES) is the primary federal entity for collecting and analyzing data related to education in the United States and other nations and the institute of education sciences. No other listing for the subject property is listed. The FINDS NCES listing does not pose a REC to the subject property.
- An unknown address is listed at 39th and McGee Street, Kansas City, Missouri is located less than one-eighth of a mile south of the subject property and is listed in the Underground Storage Tank (UST) database. The current owner of this UST is listed as the Kansas City Missouri School District. The listed status of the UST is removed. The date the UST was last used was listed on February 4, 1991. A No Further Action (NFA) letter was issued for this UST by the Missouri Department of Natural Resource (MDNR) on March 14, 1991. No other information was available for this UST. Based on the removed status of the UST and the issuance of a NFA letter, this site does not pose a REC to the subject property.

- C.E.C. Realty, located at 3840 Warwick Boulevard, Kansas City, Missouri is located less than one-eighth of a mile west-northwest of the subject property and is listed in the UST and Leaking Underground Storage Tank (LUST) databases. This site reported a release on October 1, 1999. The cleanup completion date of this site was not reported. This site had been issued a MDNR NFA letter dated August 12, 2003. Soil was the media affected at this site. This site contained one 4,000 gallon steel gasoline UST that was removed from the site on July 14, 1999. Fine Environmental was the firm responsible for closing this UST. This UST received a NFA letter dated November 5, 1999. This site also contained three 4,000 gallon gasoline USTs that were permanently closed in place on January 1, 1984 by Fine Environmental. This site also contained one 4,000 gallon fiberglass gasoline UST that was removed from the site on February 1, 2002. Based on the removed USTs, closed in place USTs, and the MDNR NFA letter for the LUST, this site does not pose a REC to the subject property.
- George Barnhouse, located at 3832 Warwick Boulevard, Kansas City, Missouri is located less than one-eighth of a mile west-northwest of the subject property and is listed in the UST database. This site contains two 4,000 gallon steel USTs, one 6,000 gallon steel UST, one 4,000 gallon fiberglass UST, and one 550 gallon steel UST. All of these USTs have been permanently closed in place. The contents of the USTs, date closed, MDNR NFA letter all have not been reported. The topography in the area will not allow for potential contamination of this site to reach the subject property. Based on the closed in place status, distance, and topographic gradient to the subject property, this site does not pose a REC to the subject property.
- Southwestern Bell, located at 107 East 39th Street, Kansas City, Missouri is located less than one-eighth of a mile west-southwest of the subject property and is listed in the UST and Resource Conservation Recovery Act (RCRA)-Non Generator (NonGen) databases. This site contains one 2,175 gallon steel diesel UST that has been permanently closed in place by Unger Construction. This UST was last used on June 9, 1997 and was officially closed on February 15, 1999. This site was issued an MDNR NFA letter dated July 13, 1999. This site is also listed in the RCRA-NonGen database as presently not generating hazardous waste with no violations found. Based on the MDNR NFA letter and that this site does not presently generate hazardous waste, this site does not pose a REC to the subject property.
- Westport High School, located at 315 East 39th Street and at 40th Street and McGee Street, Kansas City, Missouri is located one-eighth to one-quarter of a mile south-southeast of the subject property is listed in the UST, LUST, RCRA-Conditionally Exempt Small Quantity Generator (CESQG), and FINDS databases. The FINDS Registry Identification number is listed as 110015908623. The RCRA-CESQG database lists this facility as a handler that generates 100 kg or less of hazardous waste per calendar month, and accumulates 1000 kg or less of hazardous waste at any time; or generates 1 kg or less of acutely hazardous waste per calendar month, and accumulates at any time; 1 kg or less of acutely hazardous waste; or 100 kg or less of any residue or contaminated soil, waste or other debris resulting from the cleanup of a spill, into or on any land or water, of acutely hazardous waste; or generates 100 kg or less of any residue or contaminated soil, waste or other debris resulting from the cleanup of a spill, into or on

and land or water, or acutely hazardous waste during and calendar month, and accumulates at any time; 1 kg or less of acutely hazardous waste; or 100 kg or less of any residue or contaminated soil, waste or other debris resulting from the cleanup of a spill, into or on any land or water, of acutely hazardous waste. The current RCRA-CESQG status is "No Violations Found". The LUST release date was not reported. Media was listed as affected, but the type of media affected was not reported. The cleanup of the site was completed on June 29, 2009. Issuance of a NFA letter has not been reported for the LUST site by the MDNR. This site contained one UST that was removed from the site. The size, contents, date removed, date of NFA letter for this UST was not reported. No additional information concerning the LUST or UST listing was available. Based on the databases searched concerning the subject property, the non closure of the LUST listing, and the lack of information available for the UST, this site is considered a REC to the subject property.

- C.E.C Realty Corporation, located at 100 East 39th Street, Kansas City, Missouri is located one-eighth to one-quarter of a mile west-southwest of the subject property is listed in the RCRA-NonGen, UST and LUST databases. The site reported a release on September 21, 1999. Cleanup of this site was completed on March 29, 2000. The MDNR issued a NFA letter on March 29, 2000. This site contained three 1,000 gallon steel gasoline USTs. All three USTs have been removed from the site. The firm responsible for closing this UST site was Fine Environmental. All three USTs were removed on September 16, 1999. The MDNR issued a NFA letter for these three USTs on September 16, 1999. This site is also listed in the RCRA-NonGen database as presently not generating hazardous waste. The RCRA-NonGen database lists this site as "no violations found". Based on the removed USTs and associated MDNR NFA letter along with the "no violations found status", this site does not pose a REC to the subject property.
- Westport Mobil, located at 3902 Main Street, Kansas city, Missouri is located one-eighth to one-quarter of a mile west-southwest of the subject property and is listed in the RCRA-NonGen database. This site is listed as presently not generating hazardous waste. The owner of this site is listed as Westport Mobil with a "no violations found status". Based on the "no violations found status" and that this site presently does not generate hazardous waste, this site does not pose a REC to the subject property.
- Main Street Automotive, located at 3902 Main Street, Kansas City, Missouri is located one-eighth to one-quarter of a mile west-southwest of the subject property is listed in the UST database. This site contained two 10,000 gallon steel gasoline USTs and one 5,000 gallon steel gasoline UST. All three tanks were removed from the site on February 26, 1998. The firm responsible for closing this site was Hamilton Service. The MDNR issued a NFA letter for this site on February 26, 1998. Based on the removed status of the tanks and the MDNR issued NFA letter, this site does not pose a REC to the subject property.
- Motor Pool of Kansas City, Missouri, located at 3807 Main Street, Kansas City, Missouri is located one-eighth to one-quarter of a mile west-southwest of the subject property is listed in the RCRA-NonGen database. This site is listed as presently not generating hazardous waste. The owner of this site is listed as Motor Pool of Kansas City, Missouri with a "no violations found status". Based on the "no violations found status" and that

this site presently does not generate hazardous waste, this site does not pose a REC to the subject property.

- Coldsnow Art Supply, located at 25 West 39th Street, Kansas City, Missouri is located one-eighth to one-quarter of a mile west-southwest of the subject property is listed in the Drycleaners, RCRA-NonGen, and UST databases. The Drycleaner database lists the site as DC number 02809. This site is not listed as a dry store, as a dry cleaning plant, supplier, or as a site that uses chlorinated and non-chlorinated solvents. The RCRA-NonGen database lists the site as not presently generating hazardous waste. Historical Generator database lists this site as a small quantity generator (SQG) as producing corrosive hazardous waste and carbon tetrachloride with a "no violations found" status. This site is also listed in the UST database as having six 1,000 gallon steel gasoline USTs removed from this site. The USTs were removed from the site on July 19, 2005. ACT is the firm responsible for closing this site. The listing also makes note that dry cleaning fluids were thought to have been stored in the six USTs. Upon analysis of the on-site soils and tank contents, no detections of dry cleaning fluids were detected. Analytical method 8260 was utilized to detect dry cleaning fluids. Due to no detections, the MDNR issued a NFA letter on January 26, 2006 for this site. Due to the site not presently generating hazardous waste and the issuance of a MDNR NFA letter, this site does not pose a REC to the subject property.
- District 2 Maintenance Facility, located at 3915 Gillham Road, Kansas City, Missouri is located one-eighth to one-quarter of a mile southeast of the subject property and is listed in the UST, LUST and RCRA-NonGen databases. The current owner of this site is the Kansas City, Missouri Parks and Recreation Department. The LUST release date is listed on June 1, 1995. Cleanup of this site was completed on September 22, 1999. The date of the MDNR issued NFA letter is dated September 22, 1999. This site contained a total of one 6,000 gallon steel gasoline UST and one 6,000 gallon steel diesel UST. Both USTs were removed from the site on April 17, 1999. The firm responsible for closing this UST site was PSI. This UST site was issued a NFA letter dated April 17, 1999. The RCRA-Non-Gen database listing indicates that this site currently does not generate hazardous waste. This listing also is reported as "no violations found". Based on the removed status of the UST and the issuance of a NFA for the UST and LUST and the RCRA-NonGen "no violation found" status, this site does not pose a REC to the subject property.
- Shell Food Mart, located at 3742 Main Street, Kansas City, Missouri, is located one-eighth to one-quarter of a mile northwest of the subject property and is listed in the Aboveground Storage Tank (AST) database. This site is listed as an active site with 24 dispensers, four cabinets, and 16 meters. This AST site is associated with the Main Street Shell also located at 3742 Main Street, Kansas City, Missouri. This site is located one-eighth to one-quarter of a mile northwest of the subject property and is listed in the UST database. This site is listed as having one 10,000 gallon steel gasoline UST, one 8,000 gallon steel gasoline UST, and one 4,000 gallon steel gasoline UST. All three of these USTs are currently in use and meet 1998 UST upgrade requirements. Because all the USTs listed meet the 1998 UST upgrade standards and the distance and topographic gradient between this site and the subject property, this site does not pose a REC to the subject property.

- 90 Minute Drycleaners, located at 3951 Main Street, Kansas City, Missouri is located one-eighth to one-quarter of a mile west of the subject property and is listed in the Drycleaners, Air Pollution Control Program Permits (AIRS), RCRA-SQG, and FINDS databases. This site is operating as a dry cleaning plant and the plant number is listed as 095-2136. This plant utilizes chlorinated solvents. The AIRS facility ID is listed as AP0000952136. The FINDS Registry Identification number for this site is listed as 110009414311. This facility is listed in the RCRA-SQG database as generating spent halogenated solvents. This site is also listed as violating state statutes or regulations in 2006, 2007, and 2009. State compliance has not been reported as achieved. Based on distance, and topographic gradient from this site to the subject property, this site does not pose a REC to the subject property.
- Westport Cleaners, located at 20 Westport Road, Kansas City, Missouri is located oneeighth to one-quarter of a mile west-southwest of the subject property and is listed in the
 Drycleaners, AIRS, RCRA-SQG, and FINDS databases. This site is operating as a dry
 cleaning plant and the plant number is listed as 095-2121. This plant utilizes chlorinated
 solvents. The AIRS facility ID is listed as AP0000952121. The FINDS Registry
 Identification number for this site is listed as 110001466075. This facility is listed in the
 RCRA-SQG database as generating spent halogenated solvents. This site is listed as
 having "no violations found" status. Based on "no violations found" status, distance, and
 topographic gradient to the subject property, this site does not pose a REC to the subject
 property.
- Former UST Site (Rudy Langer Property), located at 3626 Main Street, Kansas City, Missouri is located one-quarter to one-half of a mile north-northwest of the subject property and is listed in the UST and LUST databases. A release date was not reported, but soil was the affected media at this site. Cleanup of this site began on July 17, 2000 and was completed on July 17, 2000. A MDNR NFA letter was issued on July 19, 2000. No additional information was available for the UST located at this site. Based on distance, and topographic gradient from this site to the subject property, this site does not pose a REC to the subject property.
- St. Paul's Episcopal Day School, located at 4043 Main Street, Kansas City, Missouri is located one-quarter to one-half of a mile south-southwest of the subject property and is listed in the UST and LUST databases. A release was reported at this site on March 31, 1993. Cleanup of this site was completed on May 26, 1993. The date of the MDNR NFA letter was not reported. No information was available as to the size, construction, contents, removal date, responsible firm closing the site, etc. Based on distance, and topographic gradient from this site to the subject property, this site does not pose a REC to the subject property.
- Shell, located at 3786 Broadway Street, Kansas City, Missouri is located one-quarter to one-half of a mile west of the subject property and is listed in the UST and LUST databases. A release date was not reported at this site. Cleanup of this site began on October 3, 1995. Completion of cleanup activities was not reported. This site was issued a MDNR No Further Remediation (NFR) letter on December 23, 2004. This site was sent to the MDNR archives on September 5, 2007. This site contained one 10,000 gallon

steel gasoline UST, one 8,000 gallon steel gasoline UST, two 7,500 gallon steel gasoline USTs, and one 6,000 gallon steel gasoline UST. All of these USTs were reportedly removed from the site on July 1, 2006 by Rick's Petro Service. No reported NFA letter was issued for these USTs. One 12,000 gallon fiberglass gasoline UST and one 6,000 gallon fiberglass gasoline UST are currently in use on this site and were installed on June 2, 2006. Based on distance and topographic gradient from this site to the subject property, this site does not pose a REC to the subject property.

- 101 Car Wash, located at 3537 Main Street, Kansas City, Missouri is located one-quarter to one-half of a mile north-northwest of the subject property and is listed in the UST LUST databases. A release was reported on this site on January 6, 1992 from a UST. Soil was the media affected by the release. Cleanup of this site began on January 6, 1992 and was reported as completed on June 10, 2008. This site has not reported a NFA from the MDNR and was administratively closed on June 10, 2008. This site reportedly contained two 10,000 gallon steel gasoline USTs and one 10,000 gallon steel diesel UST. In the comments section of this listing reportedly only two 6,000 gallon gasoline USTs and one 2,000 gallon diesel UST were removed. The firm responsible for closing this site is C.S. Ehinger. No additional information was available for this listing. Based on distance and topographic gradient from this site to the subject property, this site does not pose a REC to the subject property.
- Former Merchants Bank-Closed, located at 3756 Broadway Street, Kansas City, Missouri is located one-quarter to one-half of a mile west-northwest of the subject property and is listed in the UST, LUST, and State of Missouri Spills databases. A release was reported on this site on August 1, 1994. Cleanup of this site has not been reported. Historical soil contamination was discovered during UST removal. The tanks have not been used since 1960. MDNR issued closure letter on October 13, 1994. This site contained one 3,330 gallon gasoline UST and one 2,500 gasoline UST. The construction material these USTs consisted of was not reported. Huntingdon Engineering was the firm responsible for closing this site. This site is also listed in the Missouri Spills database. The spill number allocated for this site is listed as 9408181528BJA. The date the spill was reported was on august 18, 1994 at 3:28PM. The cause of the release was determined to be a leaking tank system. The caller reporting the spill discovered soil contamination during a UST removal. The response to the spill included the excavation and disposal of the affected soil. The MDNR LUST Unit oversaw the closure. No additional information was listed in the Spills database. Based on distance, topographic gradient and that the MDNR LUST Unit oversaw UST closure, this site does not pose a REC to the subject property.
- Westport Facility, located at 331 Westport Road, Kansas City, Missouri is located one-quarter to one-half of a mile west-southwest of the subject property and is listed in the UST an LUST databases. The release date was not reported for this site. The cleanup of this site began on December 29, 2004 and was completed on February 24, 2009. No additional information was listed for the UST. Based on distance, and topographic gradient from this site to the subject property, this site does not pose a REC to the subject property.
- Westport BP, located at 4004 Broadway Street, Kansas City, Missouri is located onequarter to one-half of a mile west-southwest of the subject property and is listed in the

UST, LUST, and Spills databases. A release was reported for this site on August 12, 1991. Soil was the media affected by the release. Cleanup of the site began on August 12, 1991 and was completed on October 25, 1991. After numerous groundwater monitoring events on this site, well abandonment was recommended on January 16, 2004. This LUST incident was closed and a MDNR NFA was issued on February 5, 2004. This site contained one 10,000 gallon steel gasoline UST, two 8,000 gallon steel gasoline USTs, and one 500 gallon steel used-oil UST. The 10,000 gallon UST and the two 8,000 gallon USTs were closed by Eneco Tech. These three USTs were removed from the site on August 12, 1991. The 500 gallon used-oil UST was removed from the site on January 1, 1989. The firm closing this tank was not reported. No NFA letter has been reportedly issued for the removed USTs. A total of three 12,000 gallon steel gasoline USTs and one 560 gallon used-oil UST are currently in use in this site. All four of these USTs meet the 1998 UST standards. No additional UST information was listed. This site was also listed in the MO Spills database. The spill was reported on February 8, 2002 at 11:13AM. This spill number issued for this site is listed as 0202081113ADC. The cause of the spill was determined to be from a leaking tank system. This incident was turned over to the MDNR Hazardous Waste Program's Tanks Section. Based on distance, and topographic gradient from this site to the subject property, this site does not pose a REC to the subject property.

- New Plaza Pontiac/BMW Dealership, located at 4200 Main Street, Kansas City, Missouri is located one-quarter to one-half of a mile south-southwest of the subject property and is listed in the UST and LUST databases. A release was reported at this site on April 23, 1991. Cleanup of this site was completed on February 23, 1993. A MDNR NFA letter date was not reported. This site contained one 4,000 gallon steel gasoline UST and one 300 gallon steel used-oil UST. Both USTs were removed on February 26, 1993 and a MDNR NFA letter was issued on February 26, 1993. Based on the MDNR issued NFA letter, distance, and topographic gradient from this site to the subject property, this site does not pose a REC to the subject property.
- Due to poor or inadequate address information, 20 orphan sites are listed in the EDR report, Orphan Summary. Family Environmental and Expert reviewed these address listings and compared them to the area for which the subject property is located. The following assumption can be made concerning the Orphan Summary: either the addresses are located outside the recommended ASTM search distance or the addresses do not exist. These sites were either cross-gradient, down-gradient, or closed sites. After field verification, no RECs were identified based on the orphan summary review.

3.2 HISTORICAL USE INFORMATION

Historical data about the subject property and surrounding area were gathered to determine past uses and potential RECs. The following sections describe aerial photographs, topographic maps, city directories, and previous Phase I reports available for the subject property.

3.2.1 Aerial Photographs

The EDR Aerial Photo Decade Package (EDR 2010b) returned twelve historic aerial photographs of the subject property and surrounding properties. See Appendix C for all historic aerial photographs.

EDR conducted a search of aerial photographs for the subject property. EDR returned aerial photographs for the years 1948, 1952, 1957, 1963, 1969, 1975, 1979, 1983, 1986, 1991, 2002, 2005 and 2006. The current structure appears in all aerials provided by EDR. No RECs were observed in the abovementioned aerial photographs. Appendix C provides a depiction of each aerial photograph. A brief analysis is provided below:

Aerial Photograph Year(s)	Description
1948, 1952, and 1957	The subject property is depicted on these aerial photographs as one large structure. The surrounding properties appear to be residential. The south adjacent property appears to be Westport high School. No RECs were observed based on review of these aerial photographs.
1963 and 1969	The subject property appears to be the same as in the previous photos. An adjoining area directly west of the subject property appears to have been cleared. This area is where a future parking garage structure will appear in 1991. Westport High School still appears to the south. The surrounding properties appear to be mainly residential with commercial developments approximately three blocks west of the subject property. No RECs were identified based on review of these aerial photographs.
1975, 1979, and 1986	The subject property appears to be the same as in the previous photos. Westport High School still appears to the south. The surrounding properties appear to be mainly residential with commercial developments approximately three blocks west of the subject property. No RECs were identified based on review of these aerial photographs.
1991	This aerial photograph depicts the subject property with the current structure and a parking structure attached to the west portion of the property. The surrounding properties appear to be the same as depicted in the 1986 photograph. No RECs were identified based on review of this aerial photograph.
2002, 2005, and 2005	These aerial photographs depict the subject property with the current structure and a parking structure attached to the west portion of the property. The surrounding properties appear to be the same as depicted in the 19991 photograph. No RECs were identified based on review of this aerial photograph.

3.2.2 Sanborn® Map Report

EDR (EDR 2010e) conducted a search for historical fire insurance maps; three maps dated 1895, 1909; 1951; and 1963 were available (see Appendix D). No RECs were observed in connection with the Sanborn[®] Map review. Appendix D provides each Sanborn[®] Map. A brief description of each Sanborn[®] map is provided below:

Sanborn® Map Year(s)	Description
1895	Half of the subject property is depicted with one residential structure. The surrounding properties appear to be residential dwellings. No RECs were observed during this Sanborn® Map review for the subject property or surrounding properties.
1909	The entire subject property is depicted between Warwick Boulevard and Gillham/McGee Streets. The western half of the subject property shows Ward Public School followed by three residential dwellings to the east up to Gillham/McGee Streets. Three additional dwellings are depicted east of Gillham/McGee Streets where Westport Middle School will eventually be constructed. The south adjacent property appears to be Westport High School. The surrounding properties appear to be residential dwellings. No RECs were observed during this Sanborn® Map review for the subject property or surrounding properties.
1951	The western half of the subject property is depicted as John Harris Subdivision of Lot 1 followed by three residential dwelling between Warwick Boulevard and Gillham/McGee Streets. The eastern half of the subject property is depicted as Junior & Teacher College building east of Gillham/McGee Streets. The south adjacent property appears to be Westport High School. The surrounding properties appear to be residential dwellings. No RECs were observed during this Sanborn® Map review for the subject property or surrounding properties.
1963	The western half of the subject property is depicted as John Harris Sub Division of Lot 1 with no dwellings or structures present between Warwick Boulevard and Gillham/McGee Streets. The eastern half of the subject property is depicted as Junior & Teacher College building east of Gillham/McGee Streets. The south adjacent property appears to be Westport High School. The surrounding properties appear to be residential dwellings. No RECs were observed during this Sanborn® Map review for the subject property or surrounding properties.

3.2.3 Historical Topographic Maps

EDR conducted a search for historical topographic maps; seven maps dated: 1894, 1940, 1948, 1957, 1964, 1970, 1975, 1991, and 1996 were available (see Appendix D). No significant changes were observed in the topographic maps mentioned above.

Topographic Map Year(s)	Description
1894	This topographic map shows a general overview of the Kansas and Missouri areas along the stateliness depicting streets and railroads. No RECs were observed after review of this topographic map.
1940 and 1948	These topographic maps depict the subject property building and the south adjacent building labeled as Westport High Schools. Very few other structures are present on this map. No RECs were observed after review of these topographic maps.
1957	This topographic map depicts the subject property building as Kansas City Junior College and the South adjacent property as Westport High school. Very few other structures are depicted in the surrounding area. No RECs were observed after review of this topographic map.
1964, 1970, and 1975	These topographic maps depict the subject property building as Metropolitan Junior College and the south adjacent property as Westport High School. Very few other structures are depicted in the surrounding area. No RECs were observed after review of this topographic map.
1991 and1996	These topographic maps show the subject property in a developed area of Kansas City, Missouri. No structures are depicted on these maps for the subject property or surrounding properties. No RECs were observed after review of these topographic maps.

3.2.4 City Directories

Family Environmental reviewed the City Directory from EDR (EDR 2010d), which covered listings in City Directories for relevant portions of the subject property and surrounding properties in the following years 1920, 1925, 1930, 1935, 1940, 1945, 1951, 1956, 1961, 1966, 1970, 1975, 1980, 1985, 1990, 1995, and 2006.

•	Property City ory Listing	Description
1935 th	nrough 1940	The subject property is listed as Westport Junior High School at 3845 McGee Street, Kansas City, Missouri.
1945 tł	nrough 1956	The subject property is listed as Junior College at 3845 McGee Street, Kansas City, Missouri.

1961	The subject property is listed as Junior College of Kansas City at 3845 McGee Street, Kansas City, Missouri.
1966	The subject property is listed as Metropolitan Junior College at 3845 McGee Street, Kansas City, Missouri.
1970	The subject property is listed as Manuel High School at 3845 McGee Street, Kansas City, Missouri.
1975	The subject property is listed as Manual High School at 3845 McGee Street, Kansas City, Missouri.
1980 through 1985	The subject property is listed as Westport Junior High School at 3845 McGee Street, Kansas City, Missouri.
1990	The subject property is listed as Westport Middle School at 3845 McGee Street, Kansas City, Missouri.
2000 through 2006	The subject property is listed as Westport Middle School at 300 East 39 th Street, Kansas City, Missouri from 2000 to 2006.

Surrounding Property City Directory Listings	Description
East 39 th Street	Numerous residences are listed from 1920 through 2006. Also listed in the area is a music studio from 1951 through 1956, a school supply store from 1930 through 1966, a restaurant from 1930 through 1956, Brewer Printing from 1945 through 1956, and Quick Trip from 1975 through 1990.
Gillham Road	Numerous residences are listed from 1922 through 2006. Pilgrim Lutheran is listed from 1945 through 2006.
Harrison Boulevard	Several residences are listed for the year 1985.
Locust Street	Residences are listed from 1920 through 1990.
McGee Street	Numerous residences (single family and multi-family) are listed from 1935 through 1995. The subject property is listed from 1935 through 1990. Westport rest home was listed from 1956 through 1985.
Oak Street	Numerous residences (single family and multi-family) are listed from 1920 through 1990.
Warwick Boulevard	Numerous residences (single family and multi-family) are listed from 1920 through 2006.

There were numerous residential listings throughout the city directory search. Not all addresses could be listed. The table above offers a brief overview of the main commercial businesses listed in the city directory search. No RECs were identified based on a review of the city directory search in connection with the subject property. Appendix D contains more details of the city directory search.

3.2.5 Previous Environmental Reports

Family Environmental received a KCMSD Triennial Re-inspection report from Mr. Matt Levy, a representative of the school district. This Triennial Re-inspection report is not comprehensive in nature and only describes asbestos containing materials (ACM) that are located in the building. This report also details the approximate quantity and condition of the ACM. No other environmental reports were provided to Family Environmental for review for this Phase I ESA.

SECTION 4 ENVIRONMENTAL LIEN AND TITLE INFORMATION

4.1.1 Environmental Lien Search Report

Family Environmental reviewed the Environmental Liens and Search Report from EDR (EDR 2010f). This report showed that three general warranty deeds exist and the titles are vested in The School District of Kansas City, Missouri Building Corporation. The first warranty deed is dated October 1, 1990 and was recorded on December 5, 1990. This deed is located in book 2080 on page 881. The second warranty deed is dated June 1, 1991 and was recorded on June 17, 1991. This deed is located in Book 2134 on page 1000. The third warranty deed is dated July 5, 1991 and was recorded on August 6, 1991. No environmental liens or other activity and use limitations were listed for the subject property (see Appendix D). No RECs were identified based on the environmental lien and title information.

SECTION 5 PROPERTY TAX MAP

5.1.1 Property Tax Map Report

Family Environmental received tax information from EDR. The Tax Map report depicted the subject property bounded by East 38th Street to the north, East 39th Street to the south, Gillham Road to the east, and Warwick Boulevard to west. The subject property is listed on map number 30-220 of the Assessment of Jackson County, Missouri in the southeastern most lower corner of the map. The Property Tax Map Report is located in Appendix F. No RECs were identified based on a review of the Property Tax Map Report.

SECTION 6
SITE RECONNAISSANCE

Mr. Pat Engles of Family Environmental and Mr. Keith Slider of Expert conducted a comprehensive site

reconnaissance visit of the subject property on September 23, 2010. Ms. Teresa Pacheco, Kansas City

School District Representative, accompanied the reconnaissance team on the site reconnaissance

activities. Observations made during the site reconnaissance are described below and were noted during

the site reconnaissance (see Appendix G). All areas of the subject property were accessible for

reconnaissance. As site access manager, Ms. Pacheco provided additional information described in

Section 7, Interviews. Photographic documentation of the site reconnaissance is in Appendix H.

6.1 GENERAL SITE SETTING AND OBSERVATIONS

The following sections describe the subject property's current use and exterior and interior features.

6.1.1 Site Description

The subject property is located at 300 E. 39th Street, Kansas City, Missouri. The subject property is

bound by East 38th Street to the north, East 39th Street to the south, Gillham Road to the east, and

Warwick Boulevard to west. Surrounding the site includes: Immediately north of the subject property

are single-family residences and multi-family residences. Immediately south and east of the subject

property are a high school and mixed commercial/residential areas consisting of single family and multi-

family residences. Immediately west of the subject property are single family residences.

6.1.2 Current Site Use

The subject property is currently developed with two structures, a skywalk, an adjoining parking lot

structure, and a running track. The building is an unoccupied, four-story middle school and was

previously used as a college. This property is currently owned by the Kansas City School District.

6.1.3 Exterior Observations

The structure is currently a four story unoccupied building. All windows and doors of the subject

property appeared to be in good condition. The overall upkeep of subject property appeared to be in good

condition.

20

Westport Middle School 300 East 39th Street Kansas City, Missouri 64111

600 East 8th Street, Suite B Kansas City, Missouri, 64106

Family Environmental Compliance Services, Inc.

6.1.4 Interior Observations

Access to all of the interior rooms and the roof of the subject property structure were available during the

site visit. The subject property appeared to be secure and intact. Family Environmental and Expert

observed mechanical rooms, a cafeteria/kitchen, class rooms, office spaces, two gymnasiums, a library

and an auditorium.

6.2 SPECIFIC RECONNAISSANCE ITEMS

The following sections are related to observed reconnaissance items.

6.2.1 Hazardous Substances and Petroleum Products

No hazardous substances or petroleum products were observed on the exterior of the property. The

interior of the building contains an elevator that was previously powered by hydraulic oil. Additionally,

quantities of industrial grade cleaning supplies and latex paint were observed throughout. These

chemicals pose an environmental concern, however, de minimus. Additionally, quantities of chemicals

used for chemistry, biology, physics and earth science courses were identified. Though these chemicals

are considered incidental to teaching operations, it is necessary to report them given their class, type, and

quantity. It should however be noted that no evidence of spills, staining, or leakage were observed.

6.2.2 Hazardous Waste

No evidence of storage or discharge of hazardous waste was observed during site reconnaissance of the

subject property.

6.2.3 Landfills, Dumps, Burials, or Solid Waste Disposal

No landfills, dumps, evidence of burial activities, or solid waste disposal (with the exception of limited

domestic littering and domestic trash in drums) were observed on the exterior of the subject property.

Additionally, the property appeared secured and intact (Photograph 3 and 4).

6.2.4 Storage Tanks

Aboveground Storage Tanks

No ASTs were observed on the subject property.

21

Westport Middle School 300 East 39th Street Kansas City, Missouri 64111 **Underground Storage Tanks**

No USTs were observed on the subject property.

Drums or Other Containers

Drums of domestic trash were present on the site.

6.2.5 **Polychlorinated Biphenyl-Containing Equipment**

Assumed PCB containing materials were observed on the subject property. Several light ballasts were

observed in the mechanical room. It is presumed that these and the light ballasts associated with the

functioning lighting systems in the building contain PCBs until further testing demonstrates otherwise.

All transformers observed were marked with "No PCBs" stickers and therefore, are not considered RECs

to the subject property.

6.2.6 Heating, Ventilation, and Air Conditioning System and Fuel Source

The building HVAC system is currently being controlled by electric powered motors supplying air

conditioning to the building.

6.2.7 Drains, Sumps, Pits, Cisterns, and Cesspools

No sumps, pits, cisterns, or cesspools were observed on the subject property. Family Environmental did

observe numerous floor drains in the building.

6.2.8 **Ponds, and Lagoons**

No ponds, lagoons, or open pools likely to contain hazardous substance or petroleum products or waste

were observed on the subject property.

6.2.9 Stains or Corrosion on Soil or Pavement

No staining or corrosion was observed on soil or pavement on the subject property.

6.2.10 Areas of Dead, Distressed, Discolored, or Stained Vegetation

No areas of dead, distressed, discolored, or stained vegetation were observed on the subject property.

22

Westport Middle School 300 East 39th Street Kansas City, Missouri 64111

6.2.11 Possible Fill or Grading

No evidence of possible fill or grading was observed during the site visit.

6.2.12 Storm Water

No ditches or streams were observed on the subject property. The storm water drains naturally onto the

subject property and then heads southwest toward the city combined storm sewer drain system.

6.2.13 Wells and Potable Water Supply

No irrigation, public water supply, private water supply, or injection wells were observed on the subject

property.

6.2.14 Lead-Based Paint

Inspecting for lead-based paint is outside the scope of services in performing this Phase I Environmental

Site Assessment and not required by ASTM E-1527-05. Future work planned for this building includes

completing a "Hazardous Materials Survey" which includes the testing of ACM, lead-based paint, and

quantifying containerized household hazardous waste.

6.2.15 Asbestos-Containing Building Materials

Inspecting for lead-based paint is outside the scope of services in performing this Phase I Environmental

Site Assessment and not required by ASTM E-1527-05. Future work planned for this building includes

completing a "Hazardous Materials Survey" which includes the testing of ACM, lead-based paint, and

quantifying containerized household hazardous waste.

6.2.16 Radon

Testing for radon gas is beyond the scope of this Phase I ESA and not required by ASTM E-1527-05.

6.2.17 Other Site-specific Environmental Conditions

No other site-specific environmental conditions were noted during the site reconnaissance.

23

Westport Middle School 300 East 39th Street Kansas City, Missouri 64111

Family Environmental Compliance Services, Inc. 600 East 8th Street, Suite B Kansas City, Missouri, 64106

6.3 VICINITY RECONNAISSANCE

The subject property is located a historic residential area of Kansas City, Missouri. No RECs were observed in the immediate vicinity.

6.3.1 Adjacent Properties

Direction	Description
North	Single family residential properties were observed. No RECs were observed.
South	Westport High School and single family residential properties were observed. No RECs were observed.
East	Gillham Road and single family residential properties were observed. No RECs were observed.
West	Warwick Boulevard and single family residential properties were observed followed by intermittent commercial businesses. No RECs were observed.

6.3.2 Potential for Contamination from Adjacent Properties

No other areas of potential contamination were observed on adjacent properties during site reconnaissance. During the historical database review, Westport High School, located at 315 East 39th Street and at 40th Street and McGee Street, Kansas City, Missouri, located one-eighth to one-quarter of a mile south-southeast of the subject property was listed in the UST, LUST, RCRA-Conditionally Exempt Small Quantity Generator (CESQG), and FINDS databases. The FINDS Registry Identification number is listed as 110015908623. The RCRA-CESQG database lists this facility as a handler that generates 100 kg or less of hazardous waste per calendar month, and accumulates 1000 kg or less of hazardous waste at any time; or generates 1 kg or less of acutely hazardous waste per calendar month, and accumulates at any time; 1 kg or less of acutely hazardous waste; or 100 kg or less of any residue or contaminated soil, waste or other debris resulting from the cleanup of a spill, into or on any land or water, of acutely hazardous waste; or generates 100 kg or less of any residue or contaminated soil, waste or other debris resulting from the cleanup of a spill, into or on and land or water, or acutely hazardous waste during and calendar month, and accumulates at any time; 1 kg or less of acutely hazardous waste; or 100 kg or less of any residue or contaminated soil, waste or other debris resulting from the cleanup of a spill, into or on any land or water, of acutely hazardous waste. The current RCRA-CESQG status is "No Violations Found". The LUST release date was not reported. Media was listed as affected, but the type of media affected was not reported. The cleanup of the site was completed on June 29, 2009. Issuance of a NFA letter has not been reported for the LUST site by the MDNR. This site contained one UST that was removed from the site. The size, contents, date removed, date of NFA letter for this UST was not reported. No additional information concerning the LUST or UST listing was available. Based on the databases searched concerning the subject property, the non closure of the LUST listing, and the lack of information available for the UST, this site is considered a REC to the subject property.

SECTION 7 INTERVIEWS

The objective of the interviews is to obtain information concerning RECs in connection with the subject

property. This information was either obtained from the TSQ in Appendix G or conveyed verbally, as

indicated below.

7.1 INTERVIEW WITH OWNER

Ms. Teresa Pacheco, Kansas City School District Representative, provided Expert with details regarding

the site and answered all questions relating to the subject property. Specific questions were asked

regarding: her knowledge of environmental concerns (with the exception of ACM); chemical usage;

environmental violations (if any); existing environmental reports (with the exception of ACM);

underground storage tanks at the subject property; among others. It should be noted that with the

exception of ACM surveys, no other environmental reports or concerns were believed to be in existence.

Findings during this interview indicated no significant deviations of the subject property's intended use as

a school building. Further findings regarding this interview are provided in Appendix G of this report.

Additionally, Expert personnel contacted the Kansas City Fire Marshall's Office and MDNR for

additional information on the subject property, if any. No additional information was available. Further

findings regarding these interviews are provided in Appendix G of this report.

26

SECTION 8 FINDINGS

Family Environmental and Expert reviewed historic records, environmental databases, conducted site reconnaissance and performed interviews of appropriate individuals associated with the subject property. The subject property is located in a mostly residential area with single family residences. The history of ownership for this property throughout database searches indicated the subject property was utilized as a school from 1935 to present day. On REC in connection with the subject property was discovered upon completion of this Phase I ESA. The REC is as follows:

8.1 ADJACENT PROPERTY RECS

Westport High School, located at 315 East 39th Street and at 40th Street and McGee Street, Kansas City, Missouri, located one-eighth to one-quarter of a mile south-southeast of the subject property was listed in the UST, LUST, RCRA-Conditionally Exempt Small Quantity Generator (CESQG), and FINDS databases. The FINDS Registry Identification number is listed as 110015908623. The RCRA-CESQG database lists this facility as a handler that generates 100 kg or less of hazardous waste per calendar month, and accumulates 1000 kg or less of hazardous waste at any time; or generates 1 kg or less of acutely hazardous waste per calendar month, and accumulates at any time; 1 kg or less of acutely hazardous waste; or 100 kg or less of any residue or contaminated soil, waste or other debris resulting from the cleanup of a spill, into or on any land or water, of acutely hazardous waste; or generates 100 kg or less of any residue or contaminated soil, waste or other debris resulting from the cleanup of a spill, into or on and land or water, or acutely hazardous waste during and calendar month, and accumulates at any time; 1 kg or less of acutely hazardous waste; or 100 kg or less of any residue or contaminated soil, waste or other debris resulting from the cleanup of a spill, into or on any land or water, of acutely hazardous waste. The current RCRA-CESQG status is "No Violations Found". The LUST release date was not reported. Media was listed as affected, but the type of media affected was not reported. The cleanup of the site was completed on June 29, 2009. Issuance of a NFA letter has not been reported for the LUST site by the MDNR. This site contained one UST that was removed from the site. The size, contents, date removed, date of NFA letter for this UST was not reported. No additional information concerning the LUST or UST listing was available. Based on the databases searched concerning the subject property, the non closure of the LUST listing, and the lack of information available for the UST, this site is considered a REC to the subject property.

SECTION 9 CONCLUSIONS AND RECOMMENDATIONS

Family Environmental has performed a Phase I ESA in compliance with the scope and limitations of ASTM Practice E 1527-05 for the property located at 300 East 39th Street, Kansas City, Missouri. Any exceptions to or deviations from this practice are described in Section 10 of this report. This Phase I ESA has revealed one REC in connection with this property and surrounding properties, based on: review of available data of subject property and adjacent properties; site reconnaissance, and interviews conducted with subject property personnel.

Based on these findings, it is recommended that a Phase II be conducted at the site to verify if there is any contaminated soil associated with the south adjacent property, UST/LUST site, Westport High School.

SECTION 10 DEVIATIONS

No deviations from ASTM E 1527-05 occurred during the preparation of this Phase I ESA.

SECTION 11 DECLARATIONS OF ENVIRONMENTAL PROFESSIONAL

I declare that, to the best of my professional knowledge and belief, I meet the definition of Environmental Professional as defined in 40 CFR §312.10. I have the specific qualifications based on education, training, and experience to assess a property of the nature, history, and setting of the subject property. I have developed and performed the all appropriate inquiries in conformance with the standards and practices set forth in 40 CFR Part 312.

Signature: Zouth & Diedir
Name (printed): Keith Slider
Title: Environmental Professional
Date: December 31, 2010

SECTION 12 LIMITATIONS

This report was compiled based partially on information supplied to Family Environmental and Expert from outside sources and other information in the public domain. The conclusions and opinions herein are based on the information Family Environmental and Expert obtained in compiling this report. This information is on file at Family Environmental's office in Kansas City, Missouri. Family Environmental makes no warranty as to the accuracy of statements made by others which may be contained in the report, nor are any other warranties or guarantees, expressed or implied, included or intended by the report except that it has been prepared in accordance with the current generally accepted practices and standards consistent with the level of care and skill exercised under similar circumstances by other professional consultants or firms performing the same or similar services. Because the facts forming the basis for the report are subject to professional interpretation, differing conclusions could be reached. Family Environmental does not assume responsibility for the discovery and elimination of hazards that could possibly cause accidents, injuries, or damage. Compliance with submitted recommendations or suggestions does not assure elimination of hazards or the fulfillment of client's obligations under local, state, or federal laws or any modifications or changes to such laws. None of the work performed hereunder shall constitute or be represented as a legal opinion of any kind or nature, but shall be a representation of findings of fact from records examined.

We appreciate the opportunity to work with you on this project. If you have any questions concerning the findings and conclusions contained in this report, please contact Mr. Michael Dustman at (816) 527-0101.

Prepared by:

Keith Slider

Environmental Professional Expert Environmental, Inc.

ledir

Reviewed by:

Michael Dustman

Senior Environmental Scientist

Michael E. Bust

Family Environmental Compliance Services, Inc.

SECTION 13 REFERENCES

Standard Practice for Environmental Site Assessments: Phase I Environmental Site Assessment Process; American Society for Testing and Materials E1527-05; 2005.

Radius Map with GeoCheck[©]; Environmental Data Resources, Inc. (EDR), September 16, 2010.

Aerial Photo Decade Package; Environmental Data Resources, Inc. (EDR), September 16, 2010.

Historical Quadrangle, U.S. Geological Survey (USGS), 7.5-minute Topographic Map Report; Environmental Data Resources, Inc. (EDR), September 16, 2010.

City Directory Search; Environmental Data Resources, Inc. (EDR), September 16, 2010.

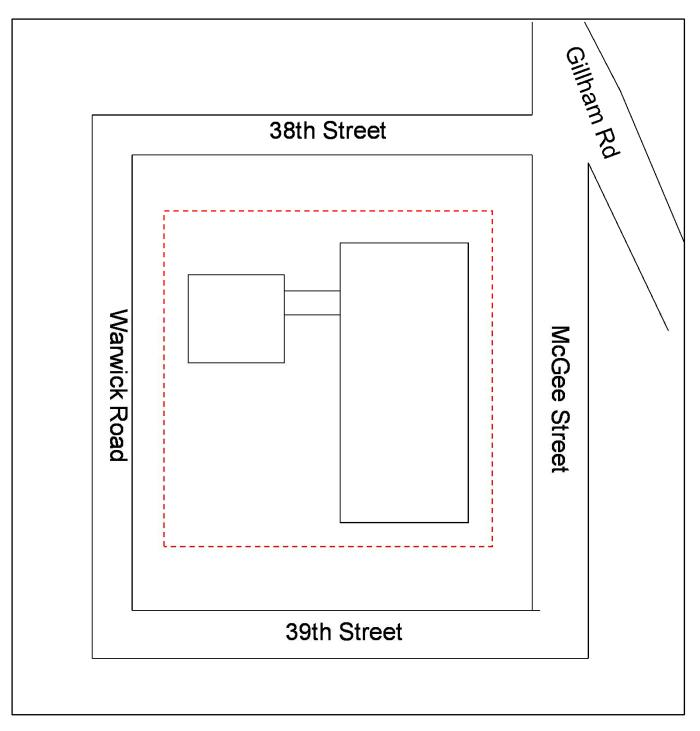
Sanborn Coverage; Environmental Data Resources, Inc. (EDR), September 16, 2010.

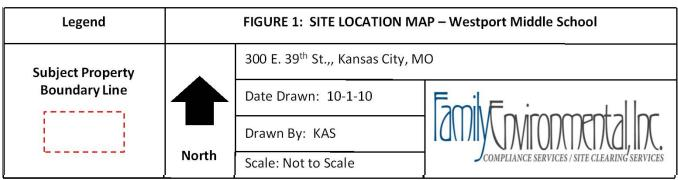
Environmental Lien Search Report; Environmental Data Resources, Inc. (EDR), September 16, 2010.

Web Soil Survey of Jackson County, Missouri; U.S. Department of Agriculture (USDA); 2010.

FIGURE

SITE LOCATION MAP (1 PAGE)





APPENDIX A

ASSESSOR'S RESUME (6 PAGES)

SPECIALTIES

- i Phase I and Phase II ESAs
- i Air Monitoring
- i Asbestos Inspections
- i Asbestos Project Design
- i Asbestos Abatement Oversight
- i Mold Air Sampling
- i Mold Remedial Design
- i Mold Abatement Oversight
- i Lead-Based Paint Inspections
- i Lead-Based Paint Risk Assessments
- i Underground Storage Tank Remedial Design and Oversight
- i Groundwater Sampling
- i Soil Sampling
- i Field Screening Technologies
- i Enforcement Support

RELEVANT EXPERIENCE

Mr. Dustman has over 7 years of experience in project management, building inspection, remedial design activities, environmental site assessments, and field training. possesses an in-depth knowledge of relevant and applicable federal and state environmental laws, and protocols. Dustman has been the project manager for a number of local agencies and private clients. including the U.S. Environmental Protection (EPA) Region Agency 4 Superfund Technical Assessment and Response Team (START) contracts; in response to Hurricane Katrina. Mr. Dustman has managed over 100 Phase Environmental Site 1 Assessments (ESAs) and 30 Phase II ESAs. Upon completion of Phase II activities, Mr. Dustman completed the required oversight for all removal actions. He has prepared sampling and analysis plans; health and safety plans; and reports for emergency

EDUCATION

B.S., 2003, Environmental Geology, Northwest Missouri State University, Maryville, Missouri

WORK HISTORY

- Family Environmental Compliance Services, Inc., April 2005 to Present
- Terracon, August 2003 to November 2004
- Summit Envirosolutions, May 2003 to June 2003
- Northwest Missouri State University, Research Assistant, 2002-2003

PROFESSIONAL CERTIFICATIONS

- EPA Missouri Certified Project Designer
- EPA Missouri Certified Asbestos Inspector
- EPA Missouri Air Sampling Professional
- EPA Missouri Certified Lead-Based Paint Inspector/ Risk Assessor
- EPA Kansas Certified Asbestos Inspector
- EPA Kansas Certified Lead-Based Paint Risk Assessor
- Innov-X Analyzer XRF Certified
- EPA Iowa Certified Asbestos Project Designer
- Iowa Certified Lead Inspector/Risk Assessor
- EPA Nebraska Certified Asbestos Inspector

TRAINING

- 40-Hour HAZWOPER
- 8-Hour Refresher
- SCBA Operation and Maintenance
- Emergency Response Procedures
- Field Documentation
- Field Screening Technologies
- Air Monitoring for Hazardous Materials

responses. Mr. Dustman has completed over 200 asbestos building inspections and prepared 15 asbestos abatement project design specifications. Mr. Dustman has completed at least 32

lead-based paint inspections and performed risk assessments. Mr. Dustman has performed over 100 mold investigations for both residential and commercial facilities.

Mr. Dustman has extensive knowledge and experience with Geoprobe© direct-push technology (DPT), decontamination procedures, and management of investigative derived waste, which he has applied at over 100 private sector projects in Region 7 states to investigate subsurface soil and ground water contamination. Furthermore, Mr. Dustman has conducted training on direct-push technology to clients.

PROJECT EXPERIENCE

Mr. Dustman designed, managed, and executed the asbestos abatement and building demolition of the former Greyhound Bus Terminal building (Block 100) and the Former Fire Brigade Museum building (Block 82) for the City of Kansas City Missouri, Capital Improvements Management Office (CIMO). Mr. Dustman performed the initial Phase I ESA and performed the Update Phase I ESA for which a Phase II ESA was recommended. Mr. Dustman designed and performed the Phase II ESA which consisted of drilling eight soil borings to bedrock around the perimeter of the property, assessing the on-site soils and groundwater for potential contaminants of concern (COCs), and reporting the findings to the City of Kansas City, Brownfields Coordinator. performed an asbestos and lead-based paint inspection which determined that all interior porous building materials would be disposed of as asbestos containing material (ACM) due to a massive asbestos spill located inside the building. All ACM had been intentionally removed and thrown to the floor to salvage copper piping. Mr. Dustman then prepared the remedial design specifications for potential bidders to bid against for the project. The specifications included local regulations, proper work practices, daily reporting, and project oversight. Once the buildings were completely abated they were demolished. Block 82 building materials went to a landfill for disposal. Block 100 was composed of concrete. This building was crumbled to a three inch minus so the structural steel could be removed and recycled. During the building demolition two 10,000 gallon underground storage tanks (USTs) were discovered. Mr. Dustman designed the removal action. collected confirmation soil samples, and submitted the Missouri Risk-Based Corrective Action (MRBCA) Closure Report to the Missouri Department of Natural Resources (MDNR) for review in order to obtain a No Further Action (NFA) letter. The remaining concrete was utilized as engineered fill for the site. A six inch top soil cap was placed on the concrete and seeded for downtown green space. This project was stared in October 2008 and completed in March 2010.

Mr. Dustman managed the Downtown Sprint Center Arena on-site mass excavation of soils in Kansas City, Missouri, where 16 Underground Storage Tanks (USTs) were suspected to have been buried. He conducted sampling of soil, surface water, and groundwater, and coordinated a geotechnical survey

"Mike delivers positive responses to negative situations and remains professional at all times and will make sure his client is protected from potential hazards." - John Popovich, Project Manager, 11500 LLC (former TWA office building)

to locate the buried USTs. In addition, Mr. Dustman oversaw the installation of over 268 piers and screened all soils and water when encountered. Mr. Dustman led a field team that characterized the 4-block arena site for lead-contaminated soil using a Innov-X x-ray fluorescence (XRF) spectrometer and a photo ionization detector (PID) while searching for volatiles in the on-site soils.

Mr. Dustman has managed over 200 on-site asbestos inspections and completed the oversight of multiple story buildings following AHERA protocol. The inspections consisted of identifying homogenous areas and miscellaneous materials for analytical determination. The oversight

consisted of visually inspecting containments, setting daily air samples and setting final air clearance samples.

Mr. Dustman has managed over 100 lead-based paint inspections and completed the oversight of many multi-family residential housing complexes in and around the city of Kansas City, Missouri using HUD protocols. The lead inspections consisted of identifying lead painted components with an XRF analyzer. Mr. Dustman oversaw the implementation of interim controls and developed hazard control plans during risk assessments to better assist clients.

Mr. Dustman has conducted numerous mold investigations of private and commercial properties in and around the city of Kansas City, Missouri. The investigations consisted of visually inspecting commercial buildings or residential houses for mold and running air samples to confirm the presence or absence of mold. Mr. Dustman would then design abatement measures to successfully remove mold from the structure. Final air clearance samples would then be run to determine if abatement measures were complete. A final report would be prepared and delivered to the client in a timely manner.

Mr. Dustman designed a UST removal and led a project team in the removal of a 12,000 gallon heating oil UST, 15,000 gallon JP4-Jet Fuel UST, and a 3,000 gallon heating oil UST at the former TWA World Headquarters building. The USTs were pumped out and their contents disposed of properly. The USTs were then uncovered and removed from their locations exposing soils to be remediated. Soils were tested and remediated to MRBCA standards. Clean fill was brought in to fill the excavations and concreted over. The USTs were cleaned and the metal recycled as scrap.

Mr. Dustman led a project team that assessed more than 10 ammonia anhydrous facilities in northwestern Kansas. The team evaluated historical information to identify the former sites. Once identified, field team members conducted site visits where information was collected to document current site conditions and potential contamination of environmental media. Once assessed, Mr. Dustman instituted interim remedial investigation activities which, included the advancement of 39 probes using a Geoprobe® on a grid system to institute direct-push technology, to assess nitrate and ammonia levels in the on-site soils.

Mr. Dustman conducted numerous Phase I ESAs in Missouri, Kansas, Colorado, and Oklahoma including undeveloped land, residential developments, gasoline refueling stations, and automobile repair facilities. Duties included data analysis, report preparation, and interpreting topographic maps and aerial photography.

Mr. Dustman led a team to Junction City Foundry in Junction City, Kansas, he compiled subsurface sampling data utilizing an XRF and screening for lead in soils in conjunction with Geoprobe© direct-push technology. The data was used to plan for the removal of lead-contaminated soil from the site.

EDUCATION	B.S., Biology, Central Missouri State University, 1993 M.S., Industrial Hygiene, Central Missouri State University, 1996 MBA, Rockhurst University, 2003
AFFLIATIONS/ AWARDS	Air and Waste Management Association Missouri/Kansas Bownfield Consulting Consortium Midwest Environmental Association Missouri Waste Coalition Environmental Assessment Association
REGISTRATIONS	Cerified Missouri Air Sampling Professional Certified NIOSH 582 Air Sampling Professional Certified Solid Waste Technician Certified Asbestos Planner and Designer Certified AHERA Asbestos Inspector Certified Lead Based Paint Inspector
QUALIFICATIONS SUMMARY	Mr. Slider has eighteen years of combined professional experience in Environmental Project Management and Environmental Health and Safety including soil, sediment, water and product sampling, air monitoriring, environmental evaluation, water resource investigation, hazardous waste project management, remedial design, safety management and safety training. He has performed Preliminary Assessment (Pas), Site Inspection (Sis), Expanded Site Inspections (ESIs) and Emergency Response removal activities in support of SARA mandated goals; provided evaluation of sources and targets for surface water, groundwater, soil and air migration pathways; used EPA PAScore, PREscore, Hazard Ranking System (hrs) Superscreen, and LAST software packages to develop HRS data packages in support of site risk assessment and prioritization; prepared Site-specific Health and Safety Plans, Field Sampling Plans (FSP) and Quality Assurance Project Plans (QAPP); and applied computer modeling to support hazardous waste projects. Mr. Slider is familiar with state and federal regulations including the Clean Air Act; CERCLA, and the Toxic Substances Control Act.

PROFESSIONAL EXPERIENCE

Senior Project Manager/Environmental Scientist, Expert Environmental Consulting, Inc., Kansas City, Missouir, 1995- Present

Mr. Slider is a Senior Project Manager and Environmental Scientist in Expert's Kansas City, Missouri office. He provides technical support on a variety of projectys. His primary responsibility is to assist EPA Region VII in evaluating Formally Used Defense Sites (FUDS) where there is a known or threatened release of a hazardous substance. Activities at these sites include performing Pre-CERCLIS Screenings, PAs, Sis, Expanded Sis (ESIs), and HRS scoring. Mr. Slider is responsible for managing all work assignment activities. Including work plan developemnet, budget maintenance, technical support, scheduling and reporting. Mr. Slider has conducted large and small scale projects, involving the collection of air, soil, sediment, water, and product samdples. He also serves as project manager for an ESI at a former army poder storage farm, near St. Louis, Missouri. This project encompassed approximately 2,600 acres and involved the collection of over 2,000 samples.

Mr. Slider also serves as Health and Safety Coordinator. In this position, he tracks pertinent certifications for office-wide field personnel, coordinates training, prepares and reviews Site-Specific Health and Safety Plans, and is responsible for maintaining compliance with OSHA's 29 CFR 1910.1450 regulations.

Environmental Scientist, Missouri Department of Natural Resources, Kansas City, Missouri, 1999- 2000

Assigned to the Solid Waste Management Program. Mr. Slider regulated solid waste concerns for twenty-one counties within Missouri; provide technical assistance to sanitary landfills, waste tire haulers and collection lcenters; provided enforcement support and expert testimony to the Missouri State Attorney General Office; and interacted and coordinated enforcement activities with local, state, and federal government officials.

PROFESSIONAL EXPERIENCE (CONTINUED)	Project Manager/Safety Engineer, BRAL Environmental, Kansas City, Missouri 1995- 1999 Specialized in Environmental Biology as a Project Manager for the EPA Region VII Superfund Technical Assessment and Response Team (START) Contract. Performed Administrative (ARs), Pas, Sis, and Emergency Response removal activities in support of SARA mandated goals; provided evaluation of sources and targets for surface water, groundwater, soil and air migration pathways; used EPA PA Score, PREscore, and LAST software packages to develop HRS data packages in support of site risk assessment and prioritization; prepared Site-Specific Health and Safety Plans; and applied computer modeling to support hazardous waste projects. As Safety Engineer, he was responsible for maintaining compliance with OSHA's 29 CFR 1910.1450 regulations. Performed safety compliance audits and inspections; conducted safety orientation and training for 5,000 employees; maintained employee safety records and Material Safety Data Sheets (MSDSs); and developed procedures for improving the working environment based on OSHA regulations.
ADDITIONAL TRAINING	EPA Model Hazard Ranking Systems Training EPA PA/ SI Analyst Training
	EPA Risk Assessment Training NIOSH 582 Air Monitoring Training

APPENDIX B

EDR RADIUS MAP WITH GEOCHECK® (182 PAGES)

Westport Middle

300 E. 39th Street Kansas City, MO 64111

Inquiry Number: 2870407.26s

September 15, 2010

The EDR Radius Map™ Report with GeoCheck®

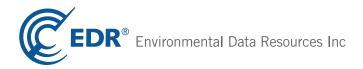


TABLE OF CONTENTS

SECTION	PAGE
Executive Summary	ES1
Overview Map	2
Detail Map.	3
Map Findings Summary.	. 4
Map Findings	7
Orphan Summary	125
Government Records Searched/Data Currency Tracking	GR-1
GEOCHECK ADDENDUM	
Physical Setting Source Addendum	A-1
Physical Setting Source Summary	A-2
Physical Setting SSURGO Soil Map.	A-5
Physical Setting Source Map.	A-9
Physical Setting Source Map Findings.	A-11
Physical Setting Source Records Searched	A-26

Thank you for your business.Please contact EDR at 1-800-352-0050 with any questions or comments.

Disclaimer - Copyright and Trademark Notice

This Report contains certain information obtained from a variety of public and other sources reasonably available to Environmental Data Resources, Inc. It cannot be concluded from this Report that coverage information for the target and surrounding properties does not exist from other sources. NO WARRANTY EXPRESSED OR IMPLIED, IS MADE WHATSOEVER IN CONNECTION WITH THIS REPORT. ENVIRONMENTAL DATA RESOURCES, INC. SPECIFICALLY DISCLAIMS THE MAKING OF ANY SUCH WARRANTIES, INCLUDING WITHOUT LIMITATION, MERCHANTABILITY OR FITNESS FOR A PARTICULAR USE OR PURPOSE. ALL RISK IS ASSUMED BY THE USER. IN NO EVENT SHALL ENVIRONMENTAL DATA RESOURCES, INC. BE LIABLE TO ANYONE, WHETHER ARISING OUT OF ERRORS OR OMISSIONS, NEGLIGENCE, ACCIDENT OR ANY OTHER CAUSE, FOR ANY LOSS OF DAMAGE, INCLUDING, WITHOUT LIMITATION, SPECIAL, INCIDENTAL, CONSEQUENTIAL, OR EXEMPLARY DAMAGES. ANY LIABILITY ON THE PART OF ENVIRONMENTAL DATA RESOURCES, INC. IS STRICTLY LIMITED TO A REFUND OF THE AMOUNT PAID FOR THIS REPORT. Purchaser accepts this Report "AS IS". Any analyses, estimates, ratings, environmental risk levels or risk codes provided in this Report are provided for illustrative purposes only, and are not intended to provide, nor should they be interpreted as providing any facts regarding, or prediction or forecast of, any environmental risk for any property. Only a Phase I Environmental Site Assessment performed by an environmental professional can provide information regarding the environmental risk for any property. Additionally, the information provided in this Report is not to be construed as legal advice.

Copyright 2010 by Environmental Data Resources, Inc. All rights reserved. Reproduction in any media or format, in whole or in part, of any report or map of Environmental Data Resources, Inc., or its affiliates, is prohibited without prior written permission.

EDR and its logos (including Sanborn and Sanborn Map) are trademarks of Environmental Data Resources, Inc. or its affiliates. All other trademarks used herein are the property of their respective owners.

A search of available environmental records was conducted by Environmental Data Resources, Inc (EDR). The report was designed to assist parties seeking to meet the search requirements of EPA's Standards and Practices for All Appropriate Inquiries (40 CFR Part 312), the ASTM Standard Practice for Environmental Site Assessments (E 1527-05) or custom requirements developed for the evaluation of environmental risk associated with a parcel of real estate.

TARGET PROPERTY INFORMATION

ADDRESS

300 E. 39TH STREET KANSAS CITY, MO 64111

COORDINATES

Latitude (North): 39.057200 - 39° 3' 25.9" Longitude (West): 94.582700 - 94° 34' 57.7"

Universal Tranverse Mercator: Zone 15 UTM X (Meters): 363054.5 UTM Y (Meters): 4324108.0

Elevation: 911 ft. above sea level

USGS TOPOGRAPHIC MAP ASSOCIATED WITH TARGET PROPERTY

Target Property Map: 39094-A5 KANSAS CITY, MO

Most Recent Revision: 1996

AERIAL PHOTOGRAPHY IN THIS REPORT

Portions of Photo from: 2005, 2006, 2007, 2008

Source: USDA

TARGET PROPERTY SEARCH RESULTS

The target property was identified in the following records. For more information on this property see page 7 of the attached EDR Radius Map report:

Site	Database(s)	EPA ID
WESTPORT MIDDLE 300 E 39TH ST KANSAS CITY, MO 64111	FINDS	N/A

DATABASES WITH NO MAPPED SITES

No mapped sites were found in EDR's search of available ("reasonably ascertainable ") government records either on the target property or within the search radius around the target property for the following databases:

STANDARD ENVIRONMENTAL RECORDS

Federal NPL site list	
NPL	National Priority List

Proposed NPL..... Proposed National Priority List Sites NPL LIENS..... Federal Superfund Liens Federal Delisted NPL site list Delisted NPL..... National Priority List Deletions Federal CERCLIS list CERCLIS.... FEDERAL FACILITY..... Federal Facility Site Information listing Federal CERCLIS NFRAP site List CERC-NFRAP..... CERCLIS No Further Remedial Action Planned Federal RCRA CORRACTS facilities list CORRACTS..... Corrective Action Report Federal RCRA non-CORRACTS TSD facilities list RCRA-TSDF..... RCRA - Treatment, Storage and Disposal Federal RCRA generators list RCRA-LQG...... RCRA - Large Quantity Generators Federal institutional controls / engineering controls registries US ENG CONTROLS..... Engineering Controls Sites List US INST CONTROL..... Sites with Institutional Controls Federal ERNS list ERNS..... Emergency Response Notification System State- and tribal - equivalent CERCLIS State and tribal landfill and/or solid waste disposal site lists SWF/LF..... Permitted Facility List State and tribal leaking storage tank lists Leaking Aboveground Storage Tanks INDIAN LUST..... Leaking Underground Storage Tanks on Indian Land State and tribal registered storage tank lists INDIAN UST...... Underground Storage Tanks on Indian Land FEMA UST...... Underground Storage Tank Listing State and tribal institutional control / engineering control registries AUL..... Sites with Controls

State and tribal voluntary cleanup sites

INDIAN VCP..... Voluntary Cleanup Priority Listing VCP..... Voluntary Cleanup Program Site Listing

State and tribal Brownfields sites

BROWNFIELDS..... Brownfields Site List

ADDITIONAL ENVIRONMENTAL RECORDS

Local Brownfield lists

US BROWNFIELDS..... A Listing of Brownfields Sites

Local Lists of Landfill / Solid Waste Disposal Sites

DEBRIS REGION 9..... Torres Martinez Reservation Illegal Dump Site Locations

ODI...... Open Dump Inventory

SWRCY...... Solid Waste Recycling Facilities

Local Lists of Hazardous waste / Contaminated Sites

US CDL..... Clandestine Drug Labs

DEL SHWS...... Registry Sites Withdrawn or Deleted

CDL..... Environmental Emergency Response System US HIST CDL...... National Clandestine Laboratory Register

Local Land Records

LIENS 2..... CERCLA Lien Information

LUCIS..... Land Use Control Information System

Records of Emergency Release Reports

HMIRS..... Hazardous Materials Information Reporting System SPILLS..... Environmental Response Tracking Database

Other Ascertainable Records

DOT OPS..... Incident and Accident Data DOD...... Department of Defense Sites Formerly Used Defense Sites

CONSENT..... Superfund (CERCLA) Consent Decrees

ROD...... Records Of Decision UMTRA..... Uranium Mill Tailings Sites MINES..... Mines Master Index File

TRIS...... Toxic Chemical Release Inventory System

TSCA...... Toxic Substances Control Act

Act)/TSCA (Toxic Substances Control Act)

HIST FTTS..... FIFRA/TSCA Tracking System Administrative Case Listing

SSTS..... Section 7 Tracking Systems

ICIS...... Integrated Compliance Information System

RAATS....... RCRA Administrative Action Tracking System

UIC...... Underground Injection Wells Database

MO RRC..... Certified Hazardous Waste Resource Recovery Facilities

SCRD DRYCLEANERS...... State Coalition for Remediation of Drycleaners Listing

PCB TRANSFORMER...... PCB Transformer Registration Database

COAL ASH EPA..... Coal Combustion Residues Surface Impoundments List

COAL ASH..... Coal Ash Disposal Sites

EDR PROPRIETARY RECORDS

EDR Proprietary Records

Manufactured Gas Plants..... EDR Proprietary Manufactured Gas Plants

SURROUNDING SITES: SEARCH RESULTS

Surrounding sites were identified in the following databases.

Elevations have been determined from the USGS Digital Elevation Model and should be evaluated on a relative (not an absolute) basis. Relative elevation information between sites of close proximity should be field verified. Sites with an elevation equal to or higher than the target property have been differentiated below from sites with an elevation lower than the target property.

Page numbers and map identification numbers refer to the EDR Radius Map report where detailed data on individual sites can be reviewed.

Sites listed in **bold italics** are in multiple databases.

Unmappable (orphan) sites are not considered in the foregoing analysis.

STANDARD ENVIRONMENTAL RECORDS

Federal RCRA generators list

RCRA-SQG: RCRAInfo is EPA's comprehensive information system, providing access to data supporting the Resource Conservation and Recovery Act (RCRA) of 1976 and the Hazardous and Solid Waste Amendments (HSWA) of 1984. The database includes selective information on sites which generate, transport, store, treat and/or dispose of hazardous waste as defined by the Resource Conservation and Recovery Act (RCRA). Small quantity generators (SQGs) generate between 100 kg and 1,000 kg of hazardous waste per month.

A review of the RCRA-SQG list, as provided by EDR, and dated 02/17/2010 has revealed that there is 1

RCRA-SQG site within approximately 0.25 miles of the target property.

Equal/Higher Elevation	Address	Direction / Distance	Map ID	Page
90 MINUTE DRY CLEANERS	3951 MAIN STREET	SW 1/8 - 1/4 (0.243 mi.)	F22	71

RCRA-CESQG: RCRAInfo is EPA's comprehensive information system, providing access to data supporting the Resource Conservation and Recovery Act (RCRA) of 1976 and the Hazardous and Solid Waste Amendments (HSWA) of 1984. The database includes selective information on sites which generate, transport, store, treat and/or dispose of hazardous waste as defined by the Resource Conservation and Recovery Act (RCRA). Conditionally exempt small quantity generators (CESQGs) generate less than 100 kg of hazardous waste, or less than 1 kg of acutely hazardous waste per month.

A review of the RCRA-CESQG list, as provided by EDR, and dated 02/17/2010 has revealed that there are 2 RCRA-CESQG sites within approximately 0.25 miles of the target property.

Equal/Higher Elevation	Address	Direction / Distance	Map ID	Page
WESTPORT HIGH SCHOOL	315 E 39TH ST	SSE 1/8 - 1/4 (0.131 mi.)	7	28
WESTPORT CLEANERS	20 WESTPORT ROAD	WSW 1/8 - 1/4 (0.243 mi.)	G24	<i>7</i> 5

State and tribal leaking storage tank lists

LUST: Leaking Underground Storage Tanks.

A review of the LUST list, as provided by EDR, and dated 06/17/2010 has revealed that there are 12 LUST sites within approximately 0.5 miles of the target property.

Equal/Higher Elevation	Address	Direction / Distance	Map ID	Page
C.E.C. REALTY Date Of NFA Letter From DNR: 08/12/200	3840 WARWICK 3	WNW 0 - 1/8 (0.062 mi.)	A3	9
C E C REALTY CORPORATION Date Of NFA Letter From DNR: 03/29/200	100 E 39TH ST 0	WSW 1/8 - 1/4 (0.133 mi.)	B9	32
WESTPORT HIGH SCHOOL	MCGEE & 40TH ST	S 1/8 - 1/4 (0.215 mi.)	16	56
FORMER UST SITE (RUDY LANGER P Date Of NFA Letter From DNR: 07/19/200	3626 MAIN 0	NNW 1/4 - 1/2 (0.339 mi.)	25	77
ST PAUL'S EPISCOPAL DAY SCHOOL	4043 MAIN	SSW 1/4 - 1/2 (0.361 mi.)	26	<i>7</i> 9
SHELL Date Of NFA Letter From DNR: 12/23/200	3786 BROADWAY 4	W 1/4 - 1/2 (0.435 mi.)	27	82
101 CAR WASH	3537 MAIN	NNW 1/4 - 1/2 (0.438 mi.)	28	93
FORMER MERCHANTS BANK - CLOSED	3756 BROADWAY	WNW 1/4 - 1/2 (0.438 mi.)	29	99
WESTPORT FACILITY	331 WESTPORT RD	WSW 1/4 - 1/2 (0.446 mi.)	30	104
WESTPORT BP	4004 BROADWAY	WSW 1/4 - 1/2 (0.484 mi.)	31	107
Date Of NFA Letter From DNR: 02/05/200	4			
NEW PLAZA PONTIAC/BMW DEALERSH	4200 MAIN ST	SSW 1/4 - 1/2 (0.499 mi.)	32	120
Lower Elevation	Address	Direction / Distance	Map ID	Page
DISTRICT 2 MAINTENANCE FACILIT Date Of NFA Letter From DNR: 09/22/199	3915 GILLHAM 9	SE 1/8 - 1/4 (0.230 mi.)	D17	60

State and tribal registered storage tank lists

UST: Underground Storage Tank Information.

A review of the UST list, as provided by EDR, and dated 06/17/2010 has revealed that there are 10 UST sites within approximately 0.25 miles of the target property.

Equal/Higher Elevation	Address	Direction / Distance	Map ID	Page
UNKNOWN	39TH & MCGEE ST	S 0 - 1/8 (0.052 mi.)	2	7
C.E.C. REALTY	3840 WARWICK	WNW 0 - 1/8 (0.062 mi.)	A3	9
GEORGE BARNHOUSE	3832 WARWICK	WNW 0 - 1/8 (0.065 mi.)	A4	17
SOUTHWESTERN BELL	107 E 39TH	WSW 0 - 1/8 (0.124 mi.)	B6	26
C E C REALTY CORPORATION	100 E 39TH ST	WSW 1/8 - 1/4 (0.133 mi.)	B9	32
MAIN ST AUTOMOTIVE	3902 MAIN	WSW 1/8 - 1/4 (0.190 mi.)	C11	38
FORMER COLDSNOW ART SUPPLY	25 WEST 39TH ST	WSW 1/8 - 1/4 (0.205 mi.)	C15	46
WESTPORT HIGH SCHOOL	MCGEE & 40TH ST	S 1/8 - 1/4 (0.215 mi.)	16	56
MAIN STREET SHELL	3742 MAIN ST	NW 1/8 - 1/4 (0.232 mi.)	E19	64
Lower Elevation	Address	Direction / Distance	Map ID	Page
DISTRICT 2 MAINTENANCE FACILIT	3915 GILLHAM	SE 1/8 - 1/4 (0.230 mi.)	D17	60

AST: Aboveground Petroleum Storage.

A review of the AST list, as provided by EDR, and dated 12/31/2009 has revealed that there is 1 AST site within approximately 0.25 miles of the target property.

Equal/Higher Elevation	Address	Direction / Distance	Map ID	Page
SHELL FOOD MART	3742 MAIN	NW 1/8 - 1/4 (0.232 mi.)	E18	64

ADDITIONAL ENVIRONMENTAL RECORDS

Other Ascertainable Records

RCRA-NonGen: RCRAInfo is EPA's comprehensive information system, providing access to data supporting the Resource Conservation and Recovery Act (RCRA) of 1976 and the Hazardous and Solid Waste Amendments (HSWA) of 1984. The database includes selective information on sites which generate, transport, store, treat and/or dispose of hazardous waste as defined by the Resource Conservation and Recovery Act (RCRA). Non-Generators do not presently generate hazardous waste.

A review of the RCRA-NonGen list, as provided by EDR, and dated 02/17/2010 has revealed that there are 6 RCRA-NonGen sites within approximately 0.25 miles of the target property.

Equal/Higher Elevation	Address	Direction / Distance	Map ID	Page
SOUTHWESTERN BELL TELEPHONE	107 E 39TH ST	WSW 0 - 1/8 (0.124 mi.)	B5	25
C E C REALTY CORP	100 E 39TH ST	WSW 1/8 - 1/4 (0.133 mi.)	B8	31
WESTPORT MOBIL	3902 MAIN	WSW 1/8 - 1/4 (0.190 mi.)	C10	37
MOTOR POOL OF KANSAS CITY MO	3807 MAIN ST	WNW 1/8 - 1/4 (0.191 mi.)	12	43
KEITH COLDSNOW TRUST COUNTRY	25 W 39TH ST	WSW 1/8 - 1/4 (0.205 mi.)	C14	45
Lower Elevation	Address	Direction / Distance	Map ID	Page
KANSAS CITY PARKS DIST 2 MAINT	3915 GILLHAM RD	SE 1/8 - 1/4 (0.233 mi.)	D20	69

DRYCLEANERS: A listing of drycleaner facilities that are potentially eligible for reimbursement of department approved cleanup costs under the Drycleaning Environmental Response Trust Fund.

A review of the DRYCLEANERS list, as provided by EDR, and dated 06/24/2010 has revealed that there are 3 DRYCLEANERS sites within approximately 0.25 miles of the target property.

Equal/Higher Elevation	Address	Direction / Distance	Map ID	Page
COLDSNOW ART SUPPLY	25 WEST 39TH STREET	WSW 1/8 - 1/4 (0.205 mi.)	C13	44
90 MINUTE DRYCLEANERS	3951 MAIN	SW 1/8 - 1/4 (0.243 mi.)	F21	70
WESTPORT CLEANERS	20 WESTPORT RD	WSW 1/8 - 1/4 (0.243 mi.)	G23	74

Due to poor or inadequate address information, the following sites were not mapped:

Site Name Database(s)

LONGFELLOW HEIGHTS PHASE II PLAZA FORD IDEAL LAUNDRY & DRY CLE 200TH N OF HARLEM & BALTIMORE RUMBLE SLF NO. 2 PHASE IV EXPANSIO

COURTNEY RIDGE LANDFILL

BAMBOO HUT CAMPER'S CORNER

MHTD

MO HIGHWAY & TRANSPORTATION DEPART

HALE TRAILER PARK ABANDONED SITE

HALLMARK CARDS INC./CROWN CENTER U

JEFFERSON AT THE PLAZA

26TH & WARWICK HALLMARK CARDS 816 LOCUST 312123 MAIN

LEE'S SUMMIT SANITARY LANDFILL SOUTHEAST SANITARY LANDFILL

INDEPENDENCE SOLID WASTE TRANSFER

AUL, VCP DRYCLEANERS CERC-NFRAP

SWF/LF, HIST LF, FINANCIAL

ASSURANCE

SWF/LF, HIST LF, FINANCIAL

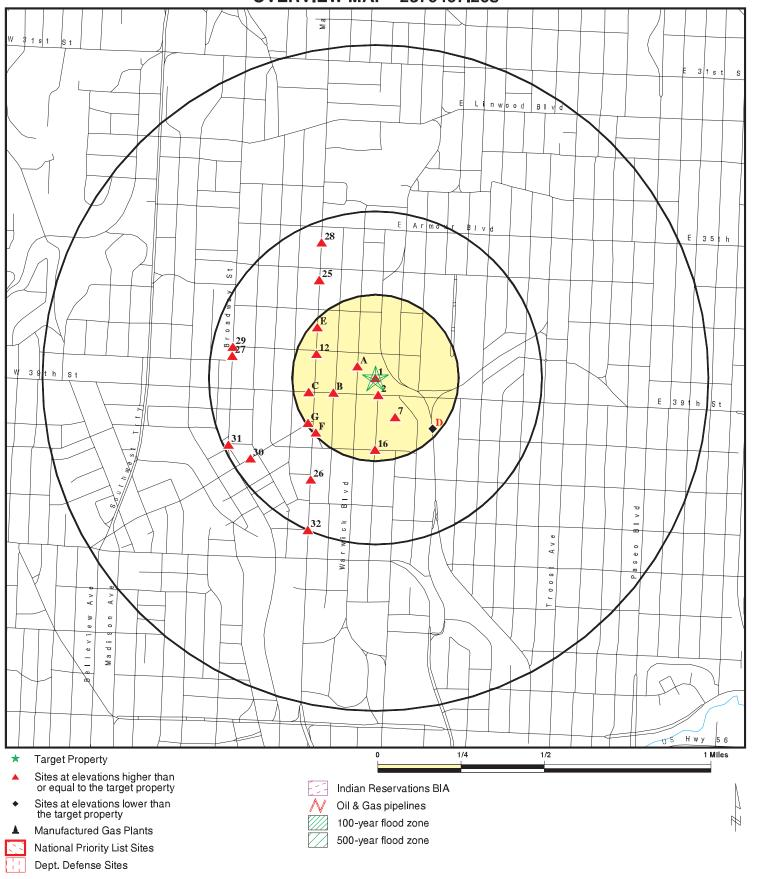
ASSURANCE LUST, UST LUST, UST LUST, UST LUST, UST LUST, UST UST VCP VCP

RCRA-NonGen RCRA-NonGen RCRA-NonGen RCRA-NonGen

HIST LF, FINANCIAL ASSURANCE HIST LF, FINANCIAL ASSURANCE

HIST LF

OVERVIEW MAP - 2870407.26s



This report includes Interactive Map Layers to display and/or hide map information. The legend includes only those icons for the default map view.

SITE NAME: Westport Middle
ADDRESS: 300 E. 39th Street
Kansas City MO 64111

CLIENT: Family ECS, Inc.
CONTACT: Mike Dustman
INQUIRY #: 2870407.26s

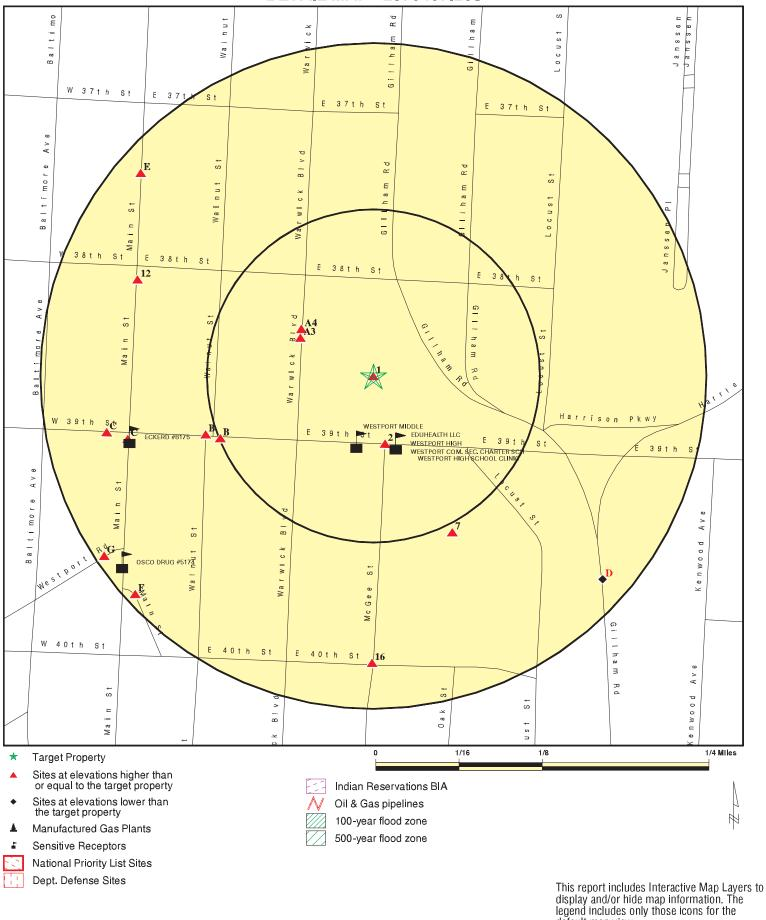
LAT/LONG:

39.0572 / 94.5827

DATE: September 15, 2010 5:27 pm

Copyright © 2010 EDR, Inc. © 2010 Tele Atlas Rel. 07/2009.

DETAIL MAP - 2870407.26s



default map view.

MAP FINDINGS SUMMARY

Database	Target Property	Search Distance (Miles)	< 1/8	1/8 - 1/4	1/4 - 1/2	1/2 - 1	> 1	Total Plotted	
STANDARD ENVIRONMENTAL RECORDS									
Federal NPL site list									
NPL Proposed NPL NPL LIENS		1.000 1.000 TP	0 0 NR	0 0 NR	0 0 NR	0 0 NR	NR NR NR	0 0 0	
Federal Delisted NPL site list									
Delisted NPL		1.000	0	0	0	0	NR	0	
Federal CERCLIS list									
CERCLIS FEDERAL FACILITY		0.500 1.000	0 0	0 0	0 0	NR 0	NR NR	0 0	
Federal CERCLIS NFRAF	site List								
CERC-NFRAP		0.500	0	0	0	NR	NR	0	
Federal RCRA CORRACTS facilities list									
CORRACTS		1.000	0	0	0	0	NR	0	
Federal RCRA non-CORF	RACTS TSD f	acilities list							
RCRA-TSDF		0.500	0	0	0	NR	NR	0	
Federal RCRA generators	s list								
RCRA-LQG RCRA-SQG RCRA-CESQG		0.250 0.250 0.250	0 0 0	0 1 2	NR NR NR	NR NR NR	NR NR NR	0 1 2	
Federal institutional contended in the contended in the control of									
US ENG CONTROLS US INST CONTROL		0.500 0.500	0 0	0 0	0 0	NR NR	NR NR	0 0	
Federal ERNS list									
ERNS		TP	NR	NR	NR	NR	NR	0	
State- and tribal - equival	lent CERCLIS	3							
SHWS		1.000	0	0	0	0	NR	0	
State and tribal landfill a solid waste disposal site									
SWF/LF		0.500	0	0	0	NR	NR	0	
State and tribal leaking storage tank lists									
LUST LAST INDIAN LUST		0.500 0.500 0.500	1 0 0	3 0 0	8 0 0	NR NR NR	NR NR NR	12 0 0	
State and tribal registered storage tank lists									
UST	_	0.250	4	6	NR	NR	NR	10	

MAP FINDINGS SUMMARY

Database	Target Property	Search Distance (Miles)	< 1/8	1/8 - 1/4	1/4 - 1/2	1/2 - 1	> 1	Total Plotted
AST INDIAN UST FEMA UST		0.250 0.250 0.250	0 0 0	1 0 0	NR NR NR	NR NR NR	NR NR NR	1 0 0
State and tribal institutional control / engineering control registries								
AUL		0.500	0	0	0	NR	NR	0
State and tribal voluntary cleanup sites								
INDIAN VCP VCP		0.500 0.500	0 0	0 0	0 0	NR NR	NR NR	0 0
State and tribal Brownfields sites								
BROWNFIELDS		0.500	0	0	0	NR	NR	0
ADDITIONAL ENVIRONMEN	ITAL RECORDS	<u>s</u>						
Local Brownfield lists								
US BROWNFIELDS		0.500	0	0	0	NR	NR	0
Local Lists of Landfill / S Waste Disposal Sites	Solid							
DEBRIS REGION 9		0.500	0	0	0	NR	NR	0
ODI SWRCY		0.500 0.500	0 0	0 0	0 0	NR NR	NR NR	0 0
HIST LF		0.500	0	0	0	NR	NR	0
INDIAN ODI Local Lists of Hazardous	a waata /	0.500	0	0	0	NR	NR	0
Contaminated Sites	s waste/							
US CDL		TP	NR	NR	NR	NR	NR	0
DEL SHWS CDL		1.000 TP	0 NR	0 NR	0 NR	0 NR	NR NR	0 0
US HIST CDL		TP	NR	NR	NR	NR	NR	Ö
Local Land Records								
LIENS 2 LUCIS		TP 0.500	NR 0	NR 0	NR 0	NR NR	NR NR	0 0
Records of Emergency Release Reports								
HMIRS SPILLS		TP TP	NR NR	NR NR	NR NR	NR NR	NR NR	0 0
Other Ascertainable Rec	cords							
RCRA-NonGen		0.250 TP	1 ND	5 ND	NR ND	NR NB	NR	6
DOT OPS DOD		1.000	NR 0	NR 0	NR 0	NR 0	NR NR	0 0
FUDS CONSENT		1.000 1.000	0	0	0	0	NR NR	0
ROD		1.000	0 0	0 0	0 0	0 0	NR	0 0

MAP FINDINGS SUMMARY

Database	Target Property	Search Distance (Miles)	< 1/8	1/8 - 1/4	1/4 - 1/2	1/2 - 1	> 1	Total Plotted
UMTRA		0.500	0	0	0	NR	NR	0
MINES		0.250	0	0	NR	NR	NR	0
TRIS		TP	NR	NR	NR	NR	NR	0
TSCA		TP	NR	NR	NR	NR	NR	0
FTTS		TP	NR	NR	NR	NR	NR	0
HIST FTTS		TP	NR	NR	NR	NR	NR	0
SSTS ICIS		TP TP	NR NR	NR NR	NR NR	NR NR	NR NR	0
PADS		TP	NR	NR NR	NR NR	NR	NR	0 0
MLTS		TP	NR	NR	NR	NR	NR	0
RADINFO		TP	NR	NR	NR	NR	NR	0
FINDS	Х	TP	NR	NR	NR	NR	NR	0
RAATS	^	TP	NR	NR	NR	NR	NR	Ö
UIC		TP	NR	NR	NR	NR	NR	Ö
DRYCLEANERS		0.250	0	3	NR	NR	NR	3
MO RRC		TP	NR	NR	NR	NR	NR	0
NPDES		TP	NR	NR	NR	NR	NR	0
AIRS		TP	NR	NR	NR	NR	NR	0
INDIAN RESERV		1.000	0	0	0	0	NR	0
SCRD DRYCLEANERS		0.500	0	0	0	NR	NR	0
PCB TRANSFORMER		TP	NR	NR	NR	NR	NR	0
COAL ASH EPA		0.500	0	0	0	NR	NR	0
COAL ASH DOE		TP	NR	NR	NR	NR	NR	0
FINANCIAL ASSURANCE		TP	NR	NR	NR	NR	NR	0
COAL ASH		0.500	0	0	0	NR	NR	0
EDR PROPRIETARY RECOR	<u>DS</u>							
EDR Proprietary Records								
Manufactured Gas Plants		1.000	0	0	0	0	NR	0

NOTES:

TP = Target Property

NR = Not Requested at this Search Distance

Sites may be listed in more than one database

MAP FINDINGS Map ID

Direction Distance

EDR ID Number Elevation Site Database(s) **EPA ID Number**

WESTPORT MIDDLE FINDS 1011449672 **Target** 300 E 39TH ST

N/A

KANSAS CITY, MO 64111 **Property**

FINDS:

Registry ID: 110036015335 Actual:

911 ft.

Environmental Interest/Information System

NCES (National Center for Education Statistics) is the primary federal entity for collecting and analyzing data related to education in the United States and other nations and the institute of education

sciences.

UNKNOWN U000285362 2 UST South 39TH & MCGEE ST N/A

KANSAS CITY, MO 64111 < 1/8

0.052 mi. 272 ft.

UST: Relative:

Facility ID: ST0007234 Higher

Region: KC

Actual: Lat/Long: Not reported 917 ft. Lat/Long (dms): Not reported

Easting: Not reported Northina: Not reported Method Data Was Obtained: Not reported Accuracy Of Geospatial Data: Not reported

Owner Of Geospatial Data: Hazardous Waste Program

Amount Of Deviation In Accuracy: Not reported Deviation In Meters; Feet; Pdop; Score: Not reported Geospatial Point Line Area Indicator: Not reported Geospatial Horizontal Reference Datum: Not reported Where Geospatial Data Collected On Site: Not reported Not reported Geospatial Source Data Location: Geospatial Data Collected By: Not reported Geospatial Elevation Method: Not reported Geospatial Elevation Refernce Datum: Not reported Date Gis Data Collected: Not reported

Owner:

Owner ID: OW01237

Owner Name: SCHOOL DISTRICT OF KANSAS CITY, MO

Owner Address: 800 EAST 21ST STREET Owner City, St, Zip: KANSAS CITY, MO 64108 -000

Owner County Code: Owner Phone: 8718054

Mail Was Not Deliverable: No

Is Owner Active?: Yes

Date Registration Received: Not reported

Date Record Added: 6/30/1995 2/20/2003 Date Record Edited:

Name of Person Editing Record: PURVIS, K

Tank ID: Tank Double Wall: 0

Below Ground Tank Type:

Direction Distance Elevation

stance EDR ID Number evation Site Database(s) EPA ID Number

UNKNOWN (Continued) U000285362

Tank Status: Removed
Meet 98 Update Requirements: No
Date Tank Installed: Not reported
Tank Material: Not reported

Other Type Of Tank Material: Not reported Tank Internal Protection: Not reported Other Tank Internal Protection: Not reported Tank Internal Protection Date: Not reported Tank External Protection: Not reported Other Type Tank Extrn Protec: Not reported Tank External Protec Date: Not reported 2/4/1991 Date Tank Last Used: Date Tank Permanently Closed/ Removed: Not reported

Tank Fees Waived: No Expedite Closure On Tank?: No

Responsible Person Expediting Closure:
Temporary Status Verified Date:
Admin Fee 585:
Date Administratively Closed:
Not reported
Not reported
Not reported

Registration Fee 586: 0

Date Record Added: 6/30/1995 Date Record Edited: 7/31/2007 Person Adding/Editing Record: LIGHT. K Amt Assessed By Current Cycle: Amount Curently Due: 0 3/14/1991 Date Of NFA Letter: Is Tank Used For Emergency Generator: No Date Closure Notice Received: 2/4/1991 Date Of Aprroval Letter: Not reported

Firm Closing Tank: KANSAS CITY, MO SCHOOL

Date Closure Report Received: Not reported Registration End Date: Not reported LockOut Flag: No

Site Useage: Not reported Risk Type: Not reported Soil Type: Not reported GW Flow: Not reported Offsite Impact: Not reported Free Product: Not reported Drinking Water: Not reported Closed Under: Not reported

 No Drinking Wells:
 0

 No Buildings:
 0

 Vapor Barrier:
 0

 St Louis Mo:
 0

 Special Well Area:
 0

 No Excavation:
 0

 Comments:
 Not reported

Tank Compartment:

Tank Compartment PK: 18351
Tank PK: 18351
Compartment No: 1
Compartment Status: Removed
Compartment Temp Verified Dt: Not reported
Capacity: Not reported
Pipe Installation Dt: Not reported
Pipe System: Not reported

Direction Distance

Elevation Site Database(s) EPA ID Number

UNKNOWN (Continued) U000285362

Pipe Material:

Pipe Material Other:

Pipe Protection:

Pipe Protection Dt:

Not reported

Not reported

Not reported

Pipe Double Wall: 0

Substance: Not reported Substance Other: Not reported Hazardous Substance: Not reported Case Number: Not reported

Mixture: 0
Date of Last Use: 2/4/1991
Spill Protection: 0
Tanks Use: 0

A3 C.E.C. REALTY LUST U003652816 WNW 3840 WARWICK LUST N/A

< 1/8 KANSAS CITY, MO 64111

0.062 mi.

327 ft. Site 1 of 2 in cluster A

Relative: LUST:
Higher Facility ID: ST0020513

Region: KC - Kansas City Regional Office
Actual: Spill Number: Not reported

915 ft. Release Date: 10/01/1999

Release Type: UNDERGROUND STORAGE TANK

Source: Not reported
Media Affected: SOIL
Date Cleanup Started: 10/01/1999
Date Cleanup Finished: Not reported

Expedite: No
Active: No
Date Of NFA Letter From DNR: 08/12/2003
Date Record Meets Archive Criteria: 09/05/2007
Remediation ID: R006613
Funding Agency: 1
Rank: 40

Emergency Response Date: Not reported Emergency Cleanup Start: Not reported

Referred To DGLS for Investigation: 3
Contractor Performing Clean Up: 156

Remediation Techniques: Excavation, Tank Closure, Monitoring, Other

RBCA NFA: 0 Project Manager: E

Next Correspondence/Update With Fac:
Date Added:
Date Record Edited:
Person Adding Or Editing Record:
Facility Sent To State Archive:
Not reported
11/04/1999
08/12/2003
REPPER, S

Date Remediation Unit Closed The File: Not reported

Site Affectd By Funding Level From PSTIF: No Lust 2a Flag: -1

Lust 2a Flag Date: 09/30/2003

Lust 2b Flag: 0

Lust 2b Flag Date: Not reported Lust 3a Flag: -1

Lust 3a Flag Date: 09/30/2003

EDR ID Number

Direction Distance

Elevation Site Database(s) EPA ID Number

C.E.C. REALTY (Continued) U003652816

Lust 3b Flag: (

Lust 3b Flag Date: Not reported

Lust 4 Flag:

Lust 4 Flag Date:

Lat/Long (dms):

Not reported

Not reported

General Comments: Site being worked under one claim w/ W&C. ST20591/R6640. 1/10/00 jlg

PAH contamination detected in follow-up closure samples that exceeds CALM cleanup levels. Requested plan for further action 11/4/99 JS 01/12/2000 JLG reviewed Phase II - requested additional boring for tanks previously closed in place (high benzene) and approved mw for PAH's with reservations (no previous GW found). 3/24/00 rdh rev'd corr. action report (for R6640) and assessment workplan proposal (for 6613). NOFA issued for R6640. Approval granted for wp for R6613. 10/12/00 kk rev site assessment report (7/19/00). Gw cont in B-2,7, and 8. Soil cont in B-7 and B-8. 1.08 ppb benzopyrene in MW-1. 4/30/01 JLG call from Bob Fine - review of assessment report sent in Feb 01? 5/29/01 TH reviewed off-site sc rpt. Requested workplan as recommended. 7/5/01 JLG call from Bob Fine - is a workplan needed? Yes, keep it simple, indicate planned extent of OE, gw sampling, follow closure report. 8/30/01 TH reviewed workplan. 3/5/02 TH reviewed closure report. 3/18/02 TH gave verbal approval for the installation of the two wells that were destroyed. 6/3/02 TH reviewed GWM report, 11/9/02 kk rev gwmr dated Sept 5, 2002, GW cont below cleanup in all wells. Look forward to next report. 2-28-03; LJB, rvw'd 3rd GWM rpt, all MWs below cleanup levels, look forward to next rpt. 6-12-03; LJB, rvw'd 4th qtrly GWM rpt, all MW's below cleanup levels, Irt to abandon wells sent. 7-11-03; LJB, rcv'd copies of well abandonment records submitted to GSRAD by FINE, wrote NFA ltr.

UST:

Facility ID: ST0020513 Region: KC

Lat/Long: 39.057621589 / -94.583707142

Lat/Long (dms):Not reportedEasting:362971.686111Northing:4324364.39558Method Data Was Obtained:Street Centerline

Accuracy Of Geospatial Data: 8

Owner Of Geospatial Data: Hazardous Waste Program

Amount Of Deviation In Accuracy: 66 Deviation In Meters; Feet; Pdop; Score: Score Geospatial Point Line Area Indicator: 001 Geospatial Horizontal Reference Datum: NAD83 Where Geospatial Data Collected On Site: Not reported Geospatial Source Data Location: **HWP** ROBERTS, J Geospatial Data Collected By: Geospatial Elevation Method: Not reported Geospatial Elevation Refernce Datum: Not reported Date Gis Data Collected: 10/24/2002

Owner:

Owner ID: OW10678
Owner Name: C.E.C. REALTY
Owner Address: 4901 BRISTOL

Owner City, St, Zip: KANSAS CITY, MO 64129

Owner County Code: 95
Owner Phone: 7532166

EDR ID Number

MAP FINDINGS Map ID Direction

Distance

EDR ID Number Elevation Site Database(s) **EPA ID Number**

C.E.C. REALTY (Continued)

No

Mail Was Not Deliverable: Is Owner Active?: No

4/28/1999

Date Registration Received: Date Record Added: 5/20/1999

Date Record Edited:

2/25/2002

Name of Person Editing Record:

NEVINS, H.

Tank ID: Tank Double Wall: 0

Tank Type: Below Ground Tank Status: Removed Meet 98 Update Requirements: No

Date Tank Installed: Not reported

Tank Material: Steel

Other Type Of Tank Material: Not reported

Tank Internal Protection: No

Other Tank Internal Protection: Not reported Tank Internal Protection Date: Not reported Tank External Protection: None Other Type Tank Extrn Protec: Not reported Tank External Protec Date: Not reported Date Tank Last Used: 1/1/1962 Date Tank Permanently Closed/ Removed: 7/14/1999 Tank Fees Waived: Yes

Expedite Closure On Tank?: No

Responsible Person Expediting Closure: Not reported Temporary Status Verified Date: Not reported Admin Fee 585: Not reported Date Administratively Closed: Not reported

Registration Fee 586:

Date Record Added: 5/20/1999 Date Record Edited: 5/24/1999

Person Adding/Editing Record: NREQHW-SESSD

Amt Assessed By Current Cycle: Amount Curently Due: 0

Date Of NFA Letter: 11/5/1999 Is Tank Used For Emergency Generator: No Date Closure Notice Received: 4/19/1999 Date Of Aprroval Letter: 5/30/1999

FINE ENVIRONMENTAL Firm Closing Tank:

No

Date Closure Report Received: 8/12/1999 Registration End Date: Not reported LockOut Flag:

Site Useage: Not reported Risk Type: Not reported Soil Type: Not reported GW Flow: Not reported Offsite Impact: Not reported

Free Product: Not reported Drinking Water: Not reported Closed Under: Not reported

No Drinking Wells: 0 No Buildings: 0 Vapor Barrier: 0 St Louis Mo: 0 Special Well Area: 0

U003652816

MAP FINDINGS Map ID

Direction Distance

EDR ID Number Elevation Site Database(s) **EPA ID Number**

C.E.C. REALTY (Continued)

U003652816

No Excavation:

removal of one 500-gallon waste oil UST update tank info & NFA date Comments:

on 7/16/01 - cgh

Tank Compartment:

Tank Compartment PK: 37365 37368 Tank PK: Compartment No:

Compartment Status: Removed Compartment Temp Verified Dt: Not reported Capacity: 500

Pipe Installation Dt: Not reported

Pipe System: 4 Pipe Material: 1

Pipe Material Other: Not reported Pipe Protection: Not reported Pipe Protection Dt: Not reported

Pipe Double Wall: 0

Substance: Used Oil Substance Other: Not reported Hazardous Substance: Not reported Not reported Case Number:

Mixture: Date of Last Use: 1/1/1962 Spill Protection: 0 Tanks Use: 0

Tank ID: 2 0 Tank Double Wall:

Expedite Closure On Tank?:

Tank Type: Below Ground

Tank Status: Permanently Closed in place

Meet 98 Update Requirements:

Date Tank Installed: Not reported Tank Material: Steel

Other Type Of Tank Material: Not reported Tank Internal Protection: Not reported Other Tank Internal Protection: Not reported Tank Internal Protection Date: Not reported Tank External Protection: Not reported Other Type Tank Extrn Protec: Not reported Tank External Protec Date: Not reported Date Tank Last Used: 1/1/1984 Date Tank Permanently Closed/ Removed: 1/1/1984 Tank Fees Waived: No

Responsible Person Expediting Closure: Not reported Temporary Status Verified Date: Not reported Admin Fee 585: Not reported Date Administratively Closed: Not reported

No

Registration Fee 586:

Date Record Added: 12/17/2001 Date Record Edited: 12/17/2001 Person Adding/Editing Record: ESSNER, K

Amt Assessed By Current Cycle: 0 Amount Curently Due:

Date Of NFA Letter: Not reported

Direction Distance Elevation

ation Site Database(s) EPA ID Number

C.E.C. REALTY (Continued)

U003652816

EDR ID Number

Is Tank Used For Emergency Generator: No
Date Closure Notice Received: 12/17/2001
Date Of Aprroval Letter: 12/17/2001

Firm Closing Tank: FINE ENVIRONMENTAL INC

Date Closure Report Received: 2/22/2002
Registration End Date: Not reported
LockOut Flag: No

Site Useage: Not reported Risk Type: Not reported Soil Type: Not reported GW Flow: Not reported Not reported Offsite Impact: Free Product: Not reported Drinking Water: Not reported Closed Under: Not reported

 No Drinking Wells:
 0

 No Buildings:
 0

 Vapor Barrier:
 0

 St Louis Mo:
 0

 Special Well Area:
 0

 No Excavation:
 0

 Comments:
 Not reported

Tank Compartment:

Tank Compartment PK: 37366
Tank PK: 37369
Compartment No: 1

Compartment Status: Permanently Closed in place

Compartment Temp Verified Dt: Not reported Capacity: 4000
Pipe Installation Dt: Not reported Pipe System: Not reported Pipe Material: 1

Pipe Material Other:

Pipe Protection:

Not reported

Not reported

Not reported

Not reported

Pipe Protection Dt:

Not reported

O

Not reported

Not reported

Substance: Gasoline, Including Blends

Substance Other: Not reported Hazardous Substance: Not reported Case Number: Not reported

 Mixture:
 0

 Date of Last Use:
 1/1/1984

 Spill Protection:
 0

 Tanks Use:
 0

Tank ID: 3
Tank Double Wall: 0

Tank Type: Below Ground

Tank Status: Permanently Closed in place

Meet 98 Update Requirements: N

Date Tank Installed: Not reported Tank Material: Steel

Other Type Of Tank Material: Not reported Tank Internal Protection: Not reported Other Tank Internal Protection: Not reported

MAP FINDINGS Map ID

Direction Distance

EDR ID Number Elevation Site Database(s) **EPA ID Number**

C.E.C. REALTY (Continued)

U003652816

Tank Internal Protection Date: Not reported Not reported Tank External Protection: Other Type Tank Extrn Protec: Not reported Tank External Protec Date: Not reported Date Tank Last Used: 1/1/1984 Date Tank Permanently Closed/ Removed: 1/1/1984 Tank Fees Waived: No Expedite Closure On Tank?: No

Responsible Person Expediting Closure: Not reported Temporary Status Verified Date: Not reported Admin Fee 585: Not reported Date Administratively Closed: Not reported

Registration Fee 586:

Date Record Added: 12/17/2001 12/17/2001 Date Record Edited: Person Adding/Editing Record: ESSNER, K

Amt Assessed By Current Cycle: 0 Amount Curently Due: 0

Date Of NFA Letter: Not reported

Is Tank Used For Emergency Generator: No

Date Closure Notice Received: 12/17/2001 Date Of Aprroval Letter: 12/17/2001

Firm Closing Tank: FINE ENVIRONMENTAL INC

Date Closure Report Received: 2/22/2002 Registration End Date: Not reported LockOut Flag: No Site Useage: Not reported Risk Type: Not reported Soil Type: Not reported GW Flow: Not reported Offsite Impact: Not reported Free Product: Not reported Drinking Water: Not reported Closed Under: Not reported

No Drinking Wells: 0 No Buildings: 0 Vapor Barrier: 0 St Louis Mo: 0 Special Well Area: 0 No Excavation: 0 Comments: Not reported

Tank Compartment:

Tank Compartment PK: 37367 Tank PK: 37370 Compartment No:

Compartment Status: Permanently Closed in place

Compartment Temp Verified Dt: Not reported 4000 Capacity: Pipe Installation Dt: Not reported Not reported Pipe System: Pipe Material:

Pipe Material Other: Not reported Pipe Protection: Not reported Pipe Protection Dt: Not reported

Pipe Double Wall:

Substance: Gasoline, Including Blends

Substance Other: Not reported

Direction Distance Elevation

Site Database(s) EPA ID Number

C.E.C. REALTY (Continued)

U003652816

EDR ID Number

Hazardous Substance:

Case Number:

Mixture:

Date of Last Use:

Spill Protection:

Tanks Use:

Not reported

1/1/1984

1/1/1984

0

0

Tank ID: 4
Tank Double Wall: 0

Tank Type: Below Ground

Tank Status: Permanently Closed in place

Meet 98 Update Requirements: No

Date Tank Installed: Not reported Tank Material: Steel

Other Type Of Tank Material: Not reported Tank Internal Protection: Not reported Other Tank Internal Protection: Not reported Tank Internal Protection Date: Not reported Tank External Protection: Not reported Other Type Tank Extrn Protec: Not reported Tank External Protec Date: Not reported Date Tank Last Used: 1/1/1984 Date Tank Permanently Closed/ Removed: 1/1/1984 Tank Fees Waived: No Expedite Closure On Tank?: No

Responsible Person Expediting Closure:
Temporary Status Verified Date:
Admin Fee 585:
Date Administratively Closed:
Not reported
Not reported
Not reported

Registration Fee 586: 0

Date Record Added: 12/17/2001
Date Record Edited: 2/25/2002
Person Adding/Editing Record: NEVINS, H.

Amt Assessed By Current Cycle: 0
Amount Curently Due: 0

Date Of NFA Letter: Not reported

Is Tank Used For Emergency Generator: No

Date Closure Notice Received: 12/17/2001
Date Of Aprroval Letter: 12/17/2001

Firm Closing Tank: FINE ENVIRONMENTAL INC

Date Closure Report Received: 2/22/2002
Registration End Date: Not reported

LockOut Flag: No

Site Useage: Not reported Risk Type: Not reported Soil Type: Not reported GW Flow: Not reported Offsite Impact: Not reported Free Product: Not reported Drinking Water: Not reported Not reported Closed Under:

No Drinking Wells: 0
No Buildings: 0
Vapor Barrier: 0
St Louis Mo: 0

MAP FINDINGS Map ID

Direction Distance Elevation

EDR ID Number Site Database(s) **EPA ID Number**

C.E.C. REALTY (Continued)

Special Well Area: 0 0 No Excavation: Comments: Not reported

Tank Compartment:

Tank Compartment PK: 37368 Tank PK: 37371 Compartment No:

Permanently Closed in place Compartment Status:

Compartment Temp Verified Dt: Not reported Capacity: 4000

Pipe Installation Dt: Not reported Pipe System: Not reported Pipe Material:

Pipe Material Other: Not reported Pipe Protection: Not reported Pipe Protection Dt: Not reported

Pipe Double Wall:

Substance: Gasoline, Including Blends

Substance Other: Not reported Hazardous Substance: Not reported Not reported Case Number:

Mixture: Date of Last Use: 1/1/1984 Spill Protection: 0

Tanks Use: 0

Tank ID: 5 Tank Double Wall: 0

Tank Type: Below Ground **Tank Status:** Removed Meet 98 Update Requirements: No

Not reported Date Tank Installed: Tank Material: Fiberglass

Other Type Of Tank Material: Not reported Tank Internal Protection: Not reported Other Tank Internal Protection: Not reported Tank Internal Protection Date: Not reported Tank External Protection: Not reported Not reported Other Type Tank Extrn Protec: Tank External Protec Date: Not reported Date Tank Last Used: 2/1/2002 Date Tank Permanently Closed/ Removed: 2/1/2002 Tank Fees Waived: No Expedite Closure On Tank?: No

Responsible Person Expediting Closure: Not reported Temporary Status Verified Date: Not reported Admin Fee 585: Not reported Date Administratively Closed: Not reported Registration Fee 586: 105 Date Record Added: 2/25/2002 Date Record Edited: 2/26/2002 Person Adding/Editing Record: NEVINS, H. Amt Assessed By Current Cycle: 105

Amount Curently Due:

Date Of NFA Letter: Not reported U003652816

MAP FINDINGS Map ID

Direction Distance

EDR ID Number Elevation Site Database(s) **EPA ID Number**

C.E.C. REALTY (Continued) U003652816

Is Tank Used For Emergency Generator: No

Not reported Date Closure Notice Received: Date Of Aprroval Letter: Not reported Firm Closing Tank: Not reported Date Closure Report Received: Not reported Registration End Date: Not reported

LockOut Flag: No

Site Useage: Not reported Risk Type: Not reported Soil Type: Not reported GW Flow: Not reported Not reported Offsite Impact: Free Product: Not reported Drinking Water: Not reported Closed Under: Not reported

No Drinking Wells: No Buildings: 0 Vapor Barrier: 0 St Louis Mo: 0 0 Special Well Area: No Excavation: 0

Comments: Not reported

Tank Compartment:

Tank Compartment PK: 37369 Tank PK: 37372 Compartment No: Compartment Status: Removed Compartment Temp Verified Dt: Not reported Capacity: 4000 Pipe Installation Dt: Not reported Pipe System: Not reported

Pipe Material:

Pipe Material Other: Not reported Pipe Protection: Not reported Pipe Protection Dt: Not reported Pipe Double Wall:

Gasoline, Including Blends Substance:

Substance Other: Not reported Hazardous Substance: Not reported Case Number: Not reported

Mixture: Date of Last Use: 2/1/2002 Spill Protection: 0 Tanks Use: 0

GEORGE BARNHOUSE UST U001159725 Α4 WNW 3832 WARWICK N/A

< 1/8 KANSAS CITY, MO 64108

0.065 mi.

341 ft. Site 2 of 2 in cluster A

UST: Relative:

Facility ID: ST0013227 Higher

Region: KC

Actual: 39.08555 / -94.58385 Lat/Long: 913 ft. Lat/Long (dms): Not reported

MAP FINDINGS Map ID Direction

Distance

EDR ID Number Elevation Site Database(s) **EPA ID Number**

GEORGE BARNHOUSE (Continued)

U001159725

Easting: Not reported Northing: Not reported Method Data Was Obtained: Zip Code Centroid

Accuracy Of Geospatial Data:

Owner Of Geospatial Data: Hazardous Waste Program

Amount Of Deviation In Accuracy: Not reported Deviation In Meters; Feet; Pdop; Score: Not reported Geospatial Point Line Area Indicator: Not reported Geospatial Horizontal Reference Datum: Not reported Where Geospatial Data Collected On Site: Not reported Geospatial Source Data Location: Not reported Geospatial Data Collected By: Not reported Geospatial Elevation Method: Not reported Geospatial Elevation Refernce Datum: Not reported Date Gis Data Collected: Not reported

Owner:

Owner ID: OW10341

Owner Name: GEORGE BARNHOUSE Owner Address: 3832 WARWICK [] Owner City, St, Zip: KANSAS CITY, MO 64108

Owner County Code: 95

Owner Phone: Not reported

Mail Was Not Deliverable: Yes

Is Owner Active?: No

Date Registration Received: Not reported

6/30/1995 Date Record Added: Date Record Edited: Not reported

Name of Person Editing Record: Not reported

Tank ID: Tank Double Wall: 0

Tank Type: Below Ground

Permanently Closed in place **Tank Status:**

Meet 98 Update Requirements:

Date Tank Installed: Not reported Steel

Tank Material:

Other Type Of Tank Material: Not reported

No

Tank Internal Protection: No

Not reported Other Tank Internal Protection: Tank Internal Protection Date: Not reported Tank External Protection: Unknown Other Type Tank Extrn Protec: Not reported Not reported Tank External Protec Date: Date Tank Last Used: Not reported Date Tank Permanently Closed/ Removed: Not reported

Tank Fees Waived: No Expedite Closure On Tank?: No

Responsible Person Expediting Closure: Not reported Temporary Status Verified Date: Not reported Admin Fee 585: Not reported Date Administratively Closed: Not reported

Registration Fee 586: 0

Date Record Added: 6/30/1995 Date Record Edited: Not reported Person Adding/Editing Record: Not reported

Amt Assessed By Current Cycle: 0

Direction Distance Elevation

Site Database(s) EPA ID Number

GEORGE BARNHOUSE (Continued)

U001159725

EDR ID Number

Amount Curently Due: 0

Date Of NFA Letter: Not reported

Is Tank Used For Emergency Generator: No

Date Closure Notice Received:

Date Of Aprroval Letter:

Not reported

LockOut Flag: No

Site Useage: Not reported Risk Type: Not reported Not reported Soil Type: GW Flow: Not reported Offsite Impact: Not reported Free Product: Not reported Drinking Water: Not reported Closed Under: Not reported

No Drinking Wells: 0
No Buildings: 0
Vapor Barrier: 0
St Louis Mo: 0
Special Well Area: 0
No Excavation: 0

Comments: Not reported

Tank Compartment:

Tank Compartment PK: 33502
Tank PK: 33503
Compartment No: 1

Compartment Status: Permanently Closed in place

Compartment Temp Verified Dt: Not reported Capacity: 4000
Pipe Installation Dt: Not reported Pipe System: Not reported

Pipe Material: 0

Pipe Material Other:
Pipe Protection:
Not reported
Pipe Protection Dt:
Not reported
Pipe Double Wall:

Not reported
0

Substance: Other: U.

Hazardous Substance: Not reported Case Number: Not reported

Mixture: 0

Date of Last Use: Not reported

Spill Protection: 0
Tanks Use: 0

Tank ID: 2
Tank Double Wall: 0

Tank Type: Below Ground

Tank Status: Permanently Closed in place

Meet 98 Update Requirements: No

Date Tank Installed: Not reported Tank Material: Steel

Other Type Of Tank Material: Not reported

Distance Elevation

ation Site Database(s) EPA ID Number

GEORGE BARNHOUSE (Continued)

U001159725

EDR ID Number

Tank Internal Protection: No

Other Tank Internal Protection:

Tank Internal Protection Date:

Not reported
Not reported
Unknown
Other Type Tank Extrn Protec:

Tank External Protec Date:

Not reported
Not reported
Not reported
Date Tank Last Used:

Not reported
Not reported
Not reported
Not reported

Tank Fees Waived: No Expedite Closure On Tank?: No

Responsible Person Expediting Closure:
Temporary Status Verified Date:
Admin Fee 585:
Date Administratively Closed:
Not reported
Not reported
Not reported

Registration Fee 586: 0

Date Record Added: 6/30/1995
Date Record Edited: Not reported
Person Adding/Editing Record: Not reported

Amt Assessed By Current Cycle: 0
Amount Curently Due: 0

Date Of NFA Letter: Not reported

Is Tank Used For Emergency Generator: No

Date Closure Notice Received:

Date Of Aprroval Letter:

Firm Closing Tank:

Date Closure Report Received:

Registration End Date:

Not reported

Not reported

Not reported

LockOut Flag: No

Site Useage: Not reported Risk Type: Not reported Soil Type: Not reported GW Flow: Not reported Offsite Impact: Not reported Free Product: Not reported Drinking Water: Not reported Closed Under: Not reported

 No Drinking Wells:
 0

 No Buildings:
 0

 Vapor Barrier:
 0

 St Louis Mo:
 0

 Special Well Area:
 0

 No Excavation:
 0

 Comments:
 Not reported

Tank Compartment:

Tank Compartment PK: 33503
Tank PK: 33504
Compartment No: 1

Compartment Status: Permanently Closed in place

Compartment Temp Verified Dt: Not reported Capacity: 4000
Pipe Installation Dt: Not reported Pipe System: Not reported

Pipe Material: 0

Pipe Material Other:

Pipe Protection:

Not reported

Not reported

Not reported

Not reported

Pipe Double Wall: 0

Distance
Elevation Site Database(s)

GEORGE BARNHOUSE (Continued)

Substance: Other: U.

Hazardous Substance: Not reported Case Number: Not reported

Mixture: 0

Date of Last Use: Not reported

Spill Protection: 0
Tanks Use: 0

Tank ID: 3
Tank Double Wall: 0

Tank Type: Below Ground

Tank Status: Permanently Closed in place

Meet 98 Update Requirements: No

Date Tank Installed: Not reported Tank Material: Steel

Other Type Of Tank Material: Not reported

Tank Internal Protection: No

Other Tank Internal Protection:
Tank Internal Protection Date:
Not reported
Tank External Protection:
Unknown
Other Type Tank Extrn Protec:
Not reported
Tank External Protec Date:
Not reported
Date Tank Last Used:
Not reported
Date Tank Permanently Closed/ Removed: Not reported

Tank Fees Waived: No Expedite Closure On Tank?: No

Responsible Person Expediting Closure:
Temporary Status Verified Date:
Admin Fee 585:
Date Administratively Closed:
Not reported
Not reported
Not reported

Registration Fee 586: 0

Date Record Added: 6/30/1995
Date Record Edited: Not reported
Person Adding/Editing Record: Not reported

Amt Assessed By Current Cycle: 0
Amount Curently Due: 0

Date Of NFA Letter: Not reported

Is Tank Used For Emergency Generator: No

Date Closure Notice Received:

Date Of Aprroval Letter:

Not reported

LockOut Flag: No

Site Useage: Not reported Risk Type: Not reported Soil Type: Not reported GW Flow: Not reported Offsite Impact: Not reported Not reported Free Product: Drinking Water: Not reported Closed Under: Not reported

No Drinking Wells: 0
No Buildings: 0

U001159725

EDR ID Number

EPA ID Number

Direction Distance

EDR ID Number Elevation Site Database(s) **EPA ID Number**

GEORGE BARNHOUSE (Continued)

U001159725

Vapor Barrier: 0 0 St Louis Mo: 0 Special Well Area: No Excavation: 0 Comments: Not reported

Tank Compartment:

Tank Compartment PK: 33504 Tank PK: 33505

Compartment No:

Compartment Status: Permanently Closed in place

Compartment Temp Verified Dt: Not reported Capacity: 550 Pipe Installation Dt: Not reported Pipe System: Not reported

Pipe Material: 0

Pipe Material Other: Not reported Pipe Protection: Not reported Pipe Protection Dt: Not reported

Pipe Double Wall: Substance: Other Substance Other: U.

Hazardous Substance: Not reported Case Number: Not reported

Mixture:

Date of Last Use: Not reported

Spill Protection: 0 Tanks Use: 0

Tank ID: Tank Double Wall:

Tank Type: Below Ground

Permanently Closed in place **Tank Status:**

Meet 98 Update Requirements: Date Tank Installed: Not reported

Tank Material:

Steel Other Type Of Tank Material: Not reported

No

Tank Internal Protection: No

Other Tank Internal Protection: Not reported Tank Internal Protection Date: Not reported Tank External Protection: Unknown Other Type Tank Extrn Protec: Not reported Tank External Protec Date: Not reported Date Tank Last Used: Not reported Date Tank Permanently Closed/ Removed: Not reported

Tank Fees Waived: No Expedite Closure On Tank?: No

Responsible Person Expediting Closure: Not reported Temporary Status Verified Date: Not reported Admin Fee 585: Not reported Date Administratively Closed: Not reported

Registration Fee 586: 0

Date Record Added: 6/30/1995 Date Record Edited: Not reported Person Adding/Editing Record: Not reported

Amt Assessed By Current Cycle: 0

Direction Distance

EDR ID Number Elevation Site Database(s) **EPA ID Number**

GEORGE BARNHOUSE (Continued)

U001159725

Amount Curently Due:

Not reported Date Of NFA Letter:

Is Tank Used For Emergency Generator: No

Date Closure Notice Received: Not reported Date Of Aprroval Letter: Not reported Firm Closing Tank: Not reported Date Closure Report Received: Not reported Not reported Registration End Date:

LockOut Flag: No

Site Useage: Not reported Risk Type: Not reported Not reported Soil Type: GW Flow: Not reported Offsite Impact: Not reported Free Product: Not reported Drinking Water: Not reported Closed Under: Not reported

No Drinking Wells: 0 No Buildings: 0 Vapor Barrier: 0 St Louis Mo: 0 Special Well Area: 0 No Excavation: 0

Comments: Not reported

Tank Compartment:

Tank Compartment PK: 33505 Tank PK: 33506 Compartment No:

Compartment Status: Permanently Closed in place

Compartment Temp Verified Dt: Not reported 6000 Capacity: Pipe Installation Dt: Not reported Pipe System: Not reported

Pipe Material:

Pipe Material Other: Not reported Pipe Protection: Not reported Pipe Protection Dt: Not reported

Pipe Double Wall: Substance: Other Substance Other: U. Hazardous Substance:

Not reported Case Number: Not reported

Mixture:

Date of Last Use: Not reported

Spill Protection: 0 Tanks Use: 0

Tank ID: 5 Tank Double Wall:

Tank Type: Below Ground

Tank Status: Permanently Closed in place

Meet 98 Update Requirements: Nο

Date Tank Installed: Not reported Tank Material: Fiberglass

Other Type Of Tank Material: Not reported

Direction Distance

Elevation Site Database(s) EPA ID Number

GEORGE BARNHOUSE (Continued)

U001159725

EDR ID Number

Tank Internal Protection: No

Other Tank Internal Protection:

Tank Internal Protection Date:

Not reported
Not reported
Unknown
Other Type Tank Extrn Protec:

Tank External Protec Date:

Not reported
Not reported
Not reported
Date Tank Last Used:

Not reported
Not reported
Not reported
Not reported

Tank Fees Waived: No Expedite Closure On Tank?: No

Responsible Person Expediting Closure:
Temporary Status Verified Date:
Admin Fee 585:
Date Administratively Closed:
Not reported
Not reported
Not reported

Registration Fee 586: 0

Date Record Added: 6/30/1995
Date Record Edited: Not reported
Person Adding/Editing Record: Not reported

Amt Assessed By Current Cycle: 0
Amount Curently Due: 0

Date Of NFA Letter: Not reported

Is Tank Used For Emergency Generator: No

Date Closure Notice Received:

Date Of Aprroval Letter:

Firm Closing Tank:

Date Closure Report Received:

Registration End Date:

Not reported

Not reported

Not reported

LockOut Flag: No

Site Useage: Not reported Risk Type: Not reported Soil Type: Not reported GW Flow: Not reported Offsite Impact: Not reported Free Product: Not reported Not reported Drinking Water: Closed Under: Not reported

 No Drinking Wells:
 0

 No Buildings:
 0

 Vapor Barrier:
 0

 St Louis Mo:
 0

 Special Well Area:
 0

 No Excavation:
 0

 Comments:
 Not reported

Tank Compartment:

Tank Compartment PK: 33506
Tank PK: 33507
Compartment No: 1

Compartment Status: Permanently Closed in place

Compartment Temp Verified Dt: Not reported Capacity: 4000
Pipe Installation Dt: Not reported Pipe System: Not reported

Pipe Material: 0

Pipe Material Other: Not reported Pipe Protection: Not reported Pipe Protection Dt: Not reported

Pipe Double Wall: 0

Direction Distance

EDR ID Number Elevation Site Database(s) **EPA ID Number**

GEORGE BARNHOUSE (Continued)

U001159725

Substance: Other Substance Other: U.

Hazardous Substance: Not reported Not reported Case Number:

Mixture:

Date of Last Use: Not reported

Spill Protection: Tanks Use: 0

В5 SOUTHWESTERN BELL TELEPHONE 1007111074 **RCRA-NonGen** MOT300011095

wsw 107 E 39TH ST

< 1/8 KANSAS CITY, MO 64111

0.124 mi.

656 ft. Site 1 of 4 in cluster B

Relative:

RCRA-NonGen:

Higher

Date form received by agency: 07/08/2002

Facility name: SOUTHWESTERN BELL TELEPHONE

Actual: 931 ft.

107 E 39TH ST Facility address:

KANSAS CITY, MO 64111

EPA ID: MOT300011095 Mailing address: S AKARD RM 900

DALLAS, TX 75202

Contact: LARRY HARRELL Contact address: 308 S AKARD RM 900

DALLAS, TX 75202

Contact country: US

(214) 464-1942 Contact telephone: Contact email: Not reported EPA Region: 07 Land type: Private

Classification: Non-Generator

Description: Handler: Non-Generators do not presently generate hazardous waste

Owner/Operator Summary:

Owner/operator country:

SOUTHWESTERN BELL TELEPHONE Owner/operator name:

Owner/operator address: 308 S AKARD RM 900

DALLAS, TX 75202 Not reported

Owner/operator telephone: (214) 464-1942 Legal status: Private Owner/Operator Type: Owner Owner/Op start date: 01/01/0001 Owner/Op end date: Not reported

Handler Activities Summary:

U.S. importer of hazardous waste: No Mixed waste (haz. and radioactive): Unknown Recycler of hazardous waste: No Transporter of hazardous waste: No Treater, storer or disposer of HW: No Underground injection activity: No On-site burner exemption: No Furnace exemption: No Used oil fuel burner: No Used oil processor: No

Direction Distance

EDR ID Number Elevation Site Database(s) **EPA ID Number**

SOUTHWESTERN BELL TELEPHONE (Continued)

1007111074

User oil refiner: No Used oil fuel marketer to burner: No Used oil Specification marketer: No Used oil transfer facility: No Used oil transporter: No

Off-site waste receiver: Verified to be non-commercial

Historical Generators:

Date form received by agency: 02/26/2002

Facility name: SOUTHWESTERN BELL TELEPHONE

Classification: Large Quantity Generator

Date form received by agency: 09/13/1988

SOUTHWESTERN BELL TELEPHONE Facility name:

Classification: Not a generator, verified

Violation Status: No violations found

Evaluation Action Summary:

Evaluation date: 06/19/2003

Evaluation: COMPLIANCE EVALUATION INSPECTION ON-SITE

Area of violation: Not reported Date achieved compliance: Not reported Evaluation lead agency: State

B6 SOUTHWESTERN BELL UST 1000410601 N/A

wsw 107 E 39TH

KANSAS CITY, MO 64111 < 1/8

0.124 mi.

656 ft. Site 2 of 4 in cluster B

UST: Relative:

ST0002602 Facility ID: Higher Region: KC

Actual: 39.0572 / -94.59355 Lat/Long: 931 ft. Lat/Long (dms): Not reported Easting: 362119.179172

Northing: 4324332.49058 Method Data Was Obtained: Zip Code Centroid

Accuracy Of Geospatial Data:

Owner Of Geospatial Data: Hazardous Waste Program

Amount Of Deviation In Accuracy: Not reported Deviation In Meters; Feet; Pdop; Score: Not reported Geospatial Point Line Area Indicator: Not reported Geospatial Horizontal Reference Datum: Not reported Where Geospatial Data Collected On Site: Not reported Geospatial Source Data Location: Not reported Geospatial Data Collected By: Not reported Geospatial Elevation Method: Not reported Geospatial Elevation Refernce Datum: Not reported Date Gis Data Collected: Not reported

Owner:

Owner ID: OW04700

SOUTHWESTERN BELL TELEPHONE DBA ATT SERS INC Owner Name:

Owner Address: 3 BELL PLZA/308 S AKARD/RM 1700

Owner City, St, Zip: DALLAS, TX 75202 5399

Owner County Code: 59

Direction Distance

EDR ID Number Elevation Site Database(s) **EPA ID Number**

SOUTHWESTERN BELL (Continued)

1000410601

Owner Phone: 4926836

Mail Was Not Deliverable: No

Is Owner Active?: Yes

Date Registration Received: Not reported

Date Record Added: 6/30/1995 Date Record Edited: 6/8/2007

Name of Person Editing Record: KIRCHNER, M

Tank ID: Tank Double Wall: 0

Tank Type: Below Ground

Tank Status: **Permanently Closed in place**

Meet 98 Update Requirements:

Date Tank Installed: 1/1/1976 Tank Material: Steel

Other Type Of Tank Material: Not reported

Tank Internal Protection: No

Other Tank Internal Protection: Not reported Tank Internal Protection Date: Not reported Tank External Protection: Present Other Type Tank Extrn Protec: Not reported Tank External Protec Date: Not reported Date Tank Last Used: 6/9/1997 Date Tank Permanently Closed/ Removed: 2/15/1998 Tank Fees Waived: No Expedite Closure On Tank?: No

Responsible Person Expediting Closure: Not reported Temporary Status Verified Date: Not reported Admin Fee 585: Not reported Date Administratively Closed: Not reported

Registration Fee 586: 45 Date Record Added: 6/30/1995 Date Record Edited: 6/4/1998 admin 8/5/98 Person Adding/Editing Record:

Amt Assessed By Current Cycle: 45 Amount Curently Due: 0 Date Of NFA Letter: 7/13/1999 Is Tank Used For Emergency Generator: No Date Closure Notice Received: 6/9/1997 Date Of Aprroval Letter: 7/28/1997

Firm Closing Tank: UNGER CONSTRUCTION CO

Date Closure Report Received: 4/3/1998 Registration End Date: Not reported

LockOut Flag: No

Site Useage: Not reported Risk Type: Not reported Soil Type: Not reported GW Flow: Not reported Offsite Impact: Not reported Free Product: Not reported Drinking Water: Not reported Not reported Closed Under:

No Drinking Wells: 0 No Buildings: 0 Vapor Barrier: 0 St Louis Mo: 0

Direction Distance

EDR ID Number Elevation Site Database(s) **EPA ID Number**

SOUTHWESTERN BELL (Continued)

1000410601

Special Well Area: 0 No Excavation: n

Closed in place 2175 gal diesel Comments:

Tank Compartment:

Tank Compartment PK: 6437 6437 Tank PK: Compartment No:

Compartment Status: Permanently Closed in place

Compartment Temp Verified Dt: Not reported

Capacity: 2175

Pipe Installation Dt: Not reported Pipe System: Not reported

Pipe Material: 22 Pipe Material Other:

Pipe Protection: Not reported Pipe Protection Dt: Not reported

Pipe Double Wall: Substance: Diesel Substance Other: Not reported Hazardous Substance: Not reported Case Number: Not reported

Mixture: Date of Last Use: 6/9/1997 Spill Protection: 0 Tanks Use: 0

WESTPORT HIGH SCHOOL

SSE 315 E 39TH ST

1/8-1/4 KANSAS CITY, MO 64111

0.131 mi. 694 ft.

RCRA-CESQG: Relative:

Date form received by agency: 12/09/2008 Higher

Facility name: WESTPORT HIGH SCHOOL

Actual: Facility address: 315 E 39TH ST 916 ft.

KANSAS CITY, MO 641111530 EPA ID: MOD981714801

Mailing address: E 39TH ST

KANSAS CITY, MO 641111530

DERALD DAVIS Contact: Contact address: E 39TH ST

KANSAS CITY, MO 641111530

Contact country: US

Contact telephone: (816) 418-6100 Contact email: DDAVIS@KCMSD.NET

EPA Region:

Conditionally Exempt Small Quantity Generator Classification:

Description: Handler: generates 100 kg or less of hazardous waste per calendar

month, and accumulates 1000 kg or less of hazardous waste at any time; or generates 1 kg or less of acutely hazardous waste per calendar month, and accumulates at any time: 1 kg or less of acutely hazardous waste: or 100 kg or less of any residue or contaminated soil, waste or other debris resulting from the cleanup of a spill, into or on any land or water, of acutely hazardous waste; or generates 100 kg or less of any residue or contaminated soil, waste or other debris resulting

RCRA-CESQG

1007106255

MOD981714801

Direction Distance Elevation

Site Database(s) EPA ID Number

WESTPORT HIGH SCHOOL (Continued)

1007106255

EDR ID Number

from the cleanup of a spill, into or on any land or water, of acutely hazardous waste during any calendar month, and accumulates at any time: 1 kg or less of acutely hazardous waste; or 100 kg or less of any residue or contaminated soil, waste or other debris resulting from the cleanup of a spill, into or on any land or water, of acutely hazardous waste

Owner/Operator Summary:

Owner/operator name: KANSAS CITY MO SCHOOL DISTRICT

Owner/operator address: MCGEE

KANSAS CITY, MO 64106

Owner/operator country: US

Owner/operator telephone: (816) 418-7438

Legal status: District
Owner/Operator Type: Owner
Owner/Op start date: 12/09/2008
Owner/Op end date: Not reported

Owner/operator name: KANSAS CITY MO SCHOOL DISTRICT

Owner/operator address: MCGEE

KANSAS CITY, MO 64106

Owner/operator country: US

Owner/operator telephone: (816) 418-7438

Legal status: District
Owner/Operator Type: Operator
Owner/Op start date: 12/09/2008
Owner/Op end date: Not reported

Handler Activities Summary:

U.S. importer of hazardous waste: No Mixed waste (haz. and radioactive): No Recycler of hazardous waste: No Transporter of hazardous waste: No Treater, storer or disposer of HW: No Underground injection activity: No On-site burner exemption: No Furnace exemption: No Used oil fuel burner: No Used oil processor: No User oil refiner: No Used oil fuel marketer to burner: No Used oil Specification marketer: No Used oil transfer facility: No Used oil transporter: No

Off-site waste receiver: Verified to be non-commercial

Universal Waste Summary:

Waste type: Batteries Accumulated waste on-site: No

Generated waste on-site: Not reported

Waste type: Lamps Accumulated waste on-site: No

Generated waste on-site: Not reported

Waste type: Pesticides

Map ID MAP FINDINGS
Direction

Distance

Elevation Site Database(s) EPA ID Number

WESTPORT HIGH SCHOOL (Continued)

1007106255

EDR ID Number

Accumulated waste on-site: No

Generated waste on-site: Not reported

Waste type: Thermostats

Accumulated waste on-site: No

Generated waste on-site: Not reported

Historical Generators:

Date form received by agency: 12/06/2001

Facility name: WESTPORT HIGH SCHOOL Classification: Not a generator, verified

Date form received by agency: 12/07/2000

Facility name: WESTPORT HIGH SCHOOL Classification: Small Quantity Generator

Date form received by agency: 06/25/1987

Facility name: WESTPORT HIGH SCHOOL Classification: Small Quantity Generator

Hazardous Waste Summary:

Waste code:

Waste code: D001

Waste name: IGNITABLE HAZARDOUS WASTES ARE THOSE WASTES WHICH HAVE A FLASHPOINT OF

LESS THAN 140 DEGREES FAHRENHEIT AS DETERMINED BY A PENSKY-MARTENS CLOSED CUP FLASH POINT TESTER. ANOTHER METHOD OF DETERMINING THE FLASH POINT OF A WASTE IS TO REVIEW THE MATERIAL SAFETY DATA SHEET, WHICH CAN BE OBTAINED FROM THE MANUFACTURER OR DISTRIBUTOR OF THE MATERIAL. LACQUER THINNER IS AN EXAMPLE OF A COMMONLY USED SOLVENT

WHICH WOULD BE CONSIDERED AS IGNITABLE HAZARDOUS WASTE.

Waste code: D002

Waste name: A WASTE WHICH HAS A PH OF LESS THAN 2 OR GREATER THAN 12.5 IS

CONSIDERED TO BE A CORROSIVE HAZARDOUS WASTE. SODIUM HYDROXIDE, A CAUSTIC SOLUTION WITH A HIGH PH, IS OFTEN USED BY INDUSTRIES TO CLEAN OR DEGREASE PARTS. HYDROCHLORIC ACID, A SOLUTION WITH A LOW PH, IS USED BY MANY INDUSTRIES TO CLEAN METAL PARTS PRIOR TO PAINTING. WHEN THESE CAUSTIC OR ACID SOLUTIONS BECOME CONTAMINATED AND MUST BE DISPOSED, THE WASTE WOULD BE A CORROSIVE HAZARDOUS WASTE.

D003

Waste name: A MATERIAL IS CONSIDERED TO BE A REACTIVE HAZARDOUS WASTE IF IT IS

NORMALLY UNSTABLE, REACTS VIOLENTLY WITH WATER, GENERATES TOXIC GASES WHEN EXPOSED TO WATER OR CORROSIVE MATERIALS, OR IF IT IS CAPABLE OF DETONATION OR EXPLOSION WHEN EXPOSED TO HEAT OR A FLAME. ONE EXAMPLE

OF SUCH WASTE WOULD BY WASTE GUNPOWDER.

Violation Status: No violations found

Direction Distance

EDR ID Number Elevation Site Database(s) **EPA ID Number**

B8 CECREALTY CORP RCRA-NonGen 1007108644 MOP000035246

WSW 100 E 39TH ST

1/8-1/4 KANSAS CITY, MO 64111

0.133 mi.

704 ft. Site 3 of 4 in cluster B

RCRA-NonGen: Relative:

Higher

Date form received by agency: 06/21/2000

C E C REALTY CORP Facility name: Facility address: 100 E 39TH ST

Actual: 932 ft.

KANSAS CITY, MO 64111

EPA ID: MOP000035246

Mailing address: E 39TH ST

KANSAS CITY, MO 64111

WENDALL R HATHHORN Contact: Contact address: 100 E 39TH ST

KANSAS CITY, MO 64111

US

Contact country: Contact telephone: (816) 753-2166

Contact email: Not reported

EPA Region: 07

Classification: Non-Generator

Description: Handler: Non-Generators do not presently generate hazardous waste

Owner/Operator Summary:

CEC REALTY CORP Owner/operator name: Owner/operator address: 100 E 39TH ST

KANSAS CITY, MO 64111

Owner/operator country: Not reported Owner/operator telephone: (816) 753-2166

Legal status: Private Owner/Operator Type: Owner Owner/Op start date: 01/01/0001 Owner/Op end date: Not reported

Handler Activities Summary:

U.S. importer of hazardous waste: No Mixed waste (haz. and radioactive): Unknown Recycler of hazardous waste: No Transporter of hazardous waste: No Treater, storer or disposer of HW: No Underground injection activity: No On-site burner exemption: No Furnace exemption: No

Used oil fuel burner: No Used oil processor: No User oil refiner: No Used oil fuel marketer to burner: No Used oil Specification marketer: No Used oil transfer facility: No No Used oil transporter:

Off-site waste receiver: Verified to be non-commercial

Historical Generators:

Date form received by agency: 12/02/1999

Facility name: C E C REALTY CORP Classification: Not a generator, verified

Direction Distance

EDR ID Number Elevation Site Database(s) **EPA ID Number**

C E C REALTY CORP (Continued)

1007108644

Violation Status: No violations found

CECREALTY CORPORATION LUST U003661936 **B9 WSW** 100 E 39TH ST UST N/A

1/8-1/4 KANSAS CITY, MO 64111

0.133 mi.

704 ft. Site 4 of 4 in cluster B

LUST: Relative: Facility ID: ST0020591 Higher

Region: KC - Kansas City Regional Office Actual: Spill Number: Not reported 932 ft. 09/21/1999 Release Date:

> UNDERGROUND STORAGE TANK Release Type:

Source: Not reported Media Affected: SOIL Date Cleanup Started: 09/21/1999 Date Cleanup Finished: 03/29/2000 Expedite: No Active: No

Date Of NFA Letter From DNR: 03/29/2000 Date Record Meets Archive Criteria: Not reported Remediation ID: R006640 Funding Agency:

Rank: Not reported Emergeny Response Date: Not reported **Emergency Cleanup Start:** Not reported

Referred To DGLS for Investigation: Contractor Performing Clean Up: 156

Remediation Techniques: Excavation, Tank Closure

RBCA NFA: 0 Project Manager: Κ

Next Correspondence/Update With Fac: Not reported 11/22/1999 Date Added: 12/02/2001 Date Record Edited: Person Adding Or Editing Record: KOON, K Facility Sent To State Archive: Yes Date Remediation Unit Closed The File: Not reported

Site Affectd By Funding Level From PSTIF: No Lust 2a Flag:

Lust 2a Flag Date: 09/30/2003

Lust 2b Flag:

Lust 2b Flag Date: Not reported

Lust 3a Flag:

Lust 3a Flag Date: 09/30/2003

Lust 3b Flag:

Lust 3b Flag Date: Not reported

Lust 4 Flag: 0

Lust 4 Flag Date: Not reported Lat/Long (dms): Not reported

General Comments: Closure report submitted with a proposal to do additional excavation

at the site. Contamination remains at the site above the cleanup levels established. Approved plan. 11-22-1999. D.L. work w/

ST20513--same PSTIF claim. 3/24/00 rdh rev'd corr. action report (for R6640) and assessment workplan proposal (for 6613). NOFA issued for

R6640. 12/2/01 kk rev file. NFA issued on 3/29/01. Closed file

UST:

Direction Distance

Elevation Site Database(s) EPA ID Number

C E C REALTY CORPORATION (Continued)

U003661936

EDR ID Number

Facility ID: ST0020591

Region: KC

Lat/Long: 39.056559552 / -94.584958231

Lat/Long (dms):Not reportedEasting:362861.376478Northing:4324248.4163Method Data Was Obtained:Street Centerline

Accuracy Of Geospatial Data: 8

Owner Of Geospatial Data: Hazardous Waste Program

Amount Of Deviation In Accuracy: 100 Deviation In Meters; Feet; Pdop; Score: Score Geospatial Point Line Area Indicator: 001 Geospatial Horizontal Reference Datum: NAD83 Where Geospatial Data Collected On Site: Not reported Geospatial Source Data Location: **HWP** Geospatial Data Collected By: ROBERTS, J Geospatial Elevation Method: Not reported Geospatial Elevation Refernce Datum: Not reported Date Gis Data Collected: 1/15/2004

Owner:

Owner ID: OW10678
Owner Name: C.E.C. REALTY
Owner Address: 4901 BRISTOL

Owner City, St, Zip: KANSAS CITY, MO 64129

Owner County Code: 95 Owner Phone: 7532166

Mail Was Not Deliverable: No

Is Owner Active?: No

Date Registration Received: 4/28/1999

Date Record Added: 5/20/1999
Date Record Edited: 2/25/2002

Name of Person Editing Record: NEVINS, H.

Tank ID: 1
Tank Double Wall: 0

Tank Type: Below Ground
Tank Status: Removed
Meet 98 Update Requirements: No

Date Tank Installed: 1/1/1960 Tank Material: Steel

Other Type Of Tank Material: Not reported

Tank Internal Protection: No
Other Tank Internal Protection: Not reported

Tank Internal Protection Date:

Tank External Protection:

Other Type Tank Extrn Protec:

Tank External Protec Date:

Date Tank Last Used:

Date Tank Permanently Closed/ Removed:

Pank Fees Waived:

Expedite Closure On Tank?:

Not reported

Not reported

Not reported

1/1/1962

1/1/1962

Yes

Expedite Closure On Tank?:

No

Responsible Person Expediting Closure:
Temporary Status Verified Date:
Admin Fee 585:
Date Administratively Closed:
Not reported
Not reported
Not reported

Registration Fee 586: 0

Direction Distance

EDR ID Number Elevation Site Database(s) **EPA ID Number**

C E C REALTY CORPORATION (Continued)

U003661936

Date Record Added: 9/1/1999 9/2/1999 Date Record Edited:

Person Adding/Editing Record: **NREQHW-VEITS**

Amt Assessed By Current Cycle: Amount Curently Due: 0

Date Of NFA Letter: 9/16/1999 Is Tank Used For Emergency Generator: No Date Closure Notice Received: 8/30/1999 Date Of Aprroval Letter: 9/16/1999

Firm Closing Tank: FINE EVIRONMENTAL

Date Closure Report Received: 10/25/1999 Registration End Date: Not reported

LockOut Flag: No

Site Useage: Not reported Risk Type: Not reported Soil Type: Not reported GW Flow: Not reported Not reported Offsite Impact: Free Product: Not reported Drinking Water: Not reported Closed Under: Not reported

No Drinking Wells: 0 No Buildings: 0 Vapor Barrier: 0 St Louis Mo: 0 Special Well Area: 0 No Excavation: 0 Comments: Not reported

Tank Compartment:

Tank Compartment PK: 37524 Tank PK: 37527 Compartment No: 1

Compartment Status: Removed Compartment Temp Verified Dt: Not reported Capacity: 1000

Pipe Installation Dt: Not reported Pipe System: Not reported

Pipe Material: Pipe Material Other: N/A

Pipe Protection: Not reported Pipe Protection Dt: Not reported

Pipe Double Wall:

Substance: Gasoline, Including Blends

Substance Other: Not reported Hazardous Substance: Not reported Case Number: Not reported

Mixture: Date of Last Use: 1/1/1962 Spill Protection: 0 Tanks Use: 0

Tank ID: 2 Tank Double Wall:

Tank Type: Below Ground Tank Status: Removed

Direction Distance Elevation

EDR ID Number Site Database(s) **EPA ID Number**

C E C REALTY CORPORATION (Continued)

U003661936

Meet 98 Update Requirements: No

Date Tank Installed: 1/1/1960 Tank Material: Steel

Other Type Of Tank Material: Not reported

Tank Internal Protection: No

Other Tank Internal Protection: Not reported Tank Internal Protection Date: Not reported Tank External Protection: None Other Type Tank Extrn Protec: Not reported Tank External Protec Date: Not reported Date Tank Last Used: 1/1/1962 Date Tank Permanently Closed/ Removed: 9/16/1999

Tank Fees Waived: Yes Expedite Closure On Tank?: No

Responsible Person Expediting Closure: Not reported Temporary Status Verified Date: Not reported Admin Fee 585: Not reported Date Administratively Closed: Not reported

Registration Fee 586:

9/1/1999 Date Record Added: Date Record Edited: 9/2/1999

NREQHW-VEITS Person Adding/Editing Record:

Amt Assessed By Current Cycle: Amount Curently Due: 9/16/1999 Date Of NFA Letter: Is Tank Used For Emergency Generator: No Date Closure Notice Received: 8/30/1999

Date Of Aprroval Letter: 9/16/1999

FINE EVIRONMENTAL Firm Closing Tank:

Date Closure Report Received: 10/25/1999 Registration End Date: Not reported LockOut Flag: No

Site Useage: Not reported Risk Type: Not reported Soil Type: Not reported GW Flow: Not reported Offsite Impact: Not reported Free Product: Not reported **Drinking Water:** Not reported Closed Under: Not reported

No Drinking Wells: 0 No Buildings: 0 Vapor Barrier: 0 St Louis Mo: 0 Special Well Area: 0 No Excavation: 0

Comments: Not reported

Tank Compartment:

Tank Compartment PK: 37525 Tank PK: 37528 Compartment No: 1 Compartment Status: Removed Compartment Temp Verified Dt: Not reported 1000 Capacity: Pipe Installation Dt: Not reported Pipe System: Not reported

Pipe Material: 4

Direction Distance

EDR ID Number Elevation Site Database(s) **EPA ID Number**

C E C REALTY CORPORATION (Continued)

U003661936

Pipe Material Other: N/A Pipe Protection: Not reported

Pipe Protection Dt: Not reported

Pipe Double Wall:

Substance: Gasoline, Including Blends

Not reported Substance Other: Hazardous Substance: Not reported Case Number: Not reported

Mixture: Date of Last Use: 1/1/1962 Spill Protection: 0 Tanks Use: 0

Tank ID: 3 Tank Double Wall: 0

Tank Type: Below Ground Tank Status: Removed Meet 98 Update Requirements: No

Date Tank Installed: 1/1/1960 Tank Material: Steel

Other Type Of Tank Material: Not reported Tank Internal Protection: No Other Tank Internal Protection: Not reported Tank Internal Protection Date: Not reported Tank External Protection: None Other Type Tank Extrn Protec: Not reported Tank External Protec Date: Not reported Date Tank Last Used: 1/1/1962 Date Tank Permanently Closed/ Removed: 9/16/1999 Tank Fees Waived: Yes Expedite Closure On Tank?: No

Responsible Person Expediting Closure: Not reported Not reported Temporary Status Verified Date: Admin Fee 585: Not reported Date Administratively Closed: Not reported

Registration Fee 586: 9/1/1999 Date Record Added: 9/2/1999 Date Record Edited:

NREQHW-VEITS Person Adding/Editing Record:

Amt Assessed By Current Cycle: 0 Amount Curently Due: 0 Date Of NFA Letter: 9/16/1999 Is Tank Used For Emergency Generator: No Date Closure Notice Received: 8/30/1999 Date Of Aprroval Letter: 9/16/1999

FINE EVIRONMENTAL Firm Closing Tank:

Date Closure Report Received: 10/25/1999 Registration End Date: Not reported LockOut Flag: No Site Useage: Not reported Risk Type: Not reported Soil Type: Not reported GW Flow: Not reported Offsite Impact: Not reported Free Product: Not reported

Direction Distance

Elevation Site Database(s) EPA ID Number

C E C REALTY CORPORATION (Continued)

U003661936

EDR ID Number

Drinking Water: Not reported Closed Under: Not reported

No Drinking Wells: 0
No Buildings: 0
Vapor Barrier: 0
St Louis Mo: 0
Special Well Area: 0
No Excavation: 0
Comments: Not reported

Tank Compartment:

Tank Compartment PK: 37526 Tank PK: 37529 Compartment No: 1 Compartment Status: Removed Compartment Temp Verified Dt: Not reported Capacity: 1000 Pipe Installation Dt: Not reported Pipe System: Not reported

Pipe Material: 4
Pipe Material Other: N/A

Pipe Protection: Not reported Pipe Protection Dt: Not reported

Pipe Double Wall: 0

Substance: Gasoline, Including Blends

Substance Other: Not reported Hazardous Substance: Not reported Case Number: Not reported

 Mixture:
 0

 Date of Last Use:
 1/1/1962

 Spill Protection:
 0

 Tanks Use:
 0

C10 WESTPORT MOBIL RCRA-NonGen 1008373852
WSW 3902 MAIN RCRA-NonGen MOG000003642

1/8-1/4 KANSAS CITY, MO 64111

0.190 mi.

1005 ft. Site 1 of 5 in cluster C

Relative: RCRA-NonGen:

Higher Date form received by agency: 03/24/1986

Facility name: WESTPORT MOBIL

Actual: Facility address: 3902 MAIN 943 ft. KANSAS C

EPA ID:

KANSAS CITY, MO 64111 EPA ID: MOG00003642

Mailing address: MAIN

KANSAS CITY, MO 64111

Contact: UNKNOWN UNKNOWN

Contact address: 3902 MAIN

KANSAS CITY, MO 64111

Contact country: US Contact telephone: NA

Contact email: Not reported

EPA Region: 07

Classification: Non-Generator

Description: Handler: Non-Generators do not presently generate hazardous waste

Direction Distance

EDR ID Number Elevation Site Database(s) **EPA ID Number**

WESTPORT MOBIL (Continued)

1008373852

Owner/Operator Summary:

WESTPORT MOBIL Owner/operator name:

Owner/operator address: 3902 MAIN

KANSAS CITY, MO 64111

Owner/operator country: US NA Owner/operator telephone: Legal status: Private Owner/Operator Type: Owner Owner/Op start date: 03/24/1986 Owner/Op end date: Not reported

WESTPORT MOBIL Owner/operator name:

Owner/operator address: 3902 MAIN

KANSAS CITY, MO 64111

Owner/operator country: US Owner/operator telephone: NA Legal status: Private Owner/Operator Type: Operator Owner/Op start date: 03/24/1986 Owner/Op end date: Not reported

Handler Activities Summary:

U.S. importer of hazardous waste: No Mixed waste (haz. and radioactive): No Recycler of hazardous waste: No Transporter of hazardous waste: No Treater, storer or disposer of HW: No Underground injection activity: No On-site burner exemption: No Furnace exemption: No Used oil fuel burner: No Used oil processor: No User oil refiner: No Used oil fuel marketer to burner: No Used oil Specification marketer: No Used oil transfer facility: No

Used oil transporter: No

Off-site waste receiver: Commercial status unknown

Violation Status: No violations found

MAIN ST AUTOMOTIVE C11

wsw **3902 MAIN**

1/8-1/4 KANSAS CITY, MO 64111

0.190 mi.

1005 ft. Site 2 of 5 in cluster C

UST: Relative:

Facility ID: ST0001929 Higher

Region: KC

Actual: Lat/Long: 39.0572 / -94.59355 943 ft. Lat/Long (dms): Not reported Easting: 362119.179172

Northing: 4324332.49058 Method Data Was Obtained: Zip Code Centroid

Accuracy Of Geospatial Data:

Owner Of Geospatial Data: Hazardous Waste Program

Amount Of Deviation In Accuracy: Not reported UST

U001159779

N/A

Direction Distance

EDR ID Number Elevation Site Database(s) **EPA ID Number**

MAIN ST AUTOMOTIVE (Continued)

U001159779

Deviation In Meters; Feet; Pdop; Score: Not reported Geospatial Point Line Area Indicator: Not reported Geospatial Horizontal Reference Datum: Not reported Where Geospatial Data Collected On Site: Not reported Geospatial Source Data Location: Not reported Not reported Geospatial Data Collected By: Geospatial Elevation Method: Not reported Geospatial Elevation Refernce Datum: Not reported Date Gis Data Collected: Not reported

Owner:

Owner ID: OW01678

Owner Name: JAY DALLEN ENT INC

Owner Address: 3902 MAIN

Owner City, St, Zip: KANSAS CITY, MO 64111

Owner County Code: 95 Owner Phone: 7533903

Mail Was Not Deliverable: No

Is Owner Active?: No

Date Registration Received: Not reported

6/30/1995 Date Record Added: Date Record Edited: Not reported

Name of Person Editing Record: Not reported

Tank ID: 1 Tank Double Wall: 0

Tank Type: **Below Ground Tank Status:** Removed Meet 98 Update Requirements:

Date Tank Installed: 1/1/1972 Tank Material: Steel

Other Type Of Tank Material: Not reported

No

Tank Internal Protection:

Other Tank Internal Protection: Not reported Tank Internal Protection Date: Not reported Tank External Protection: Unknown Other Type Tank Extrn Protec: Not reported Tank External Protec Date: Not reported 2/23/1998 Date Tank Last Used: Date Tank Permanently Closed/ Removed: 2/26/1998 Tank Fees Waived: No Expedite Closure On Tank?: No

Responsible Person Expediting Closure: Not reported Temporary Status Verified Date: Not reported Admin Fee 585: Not reported Date Administratively Closed: Not reported

Registration Fee 586: 45 6/30/1995 Date Record Added: 5/18/1999 Date Record Edited: NREQHW-FASTT Person Adding/Editing Record:

Amt Assessed By Current Cycle: 45 Amount Curently Due: Date Of NFA Letter: 2/26/1998 Is Tank Used For Emergency Generator: No

Date Closure Notice Received: 2/13/1998 Date Of Aprroval Letter: 2/26/1998

HAMILTON SERVICE Firm Closing Tank:

Direction Distance Elevation

evation Site Database(s) EPA ID Number

MAIN ST AUTOMOTIVE (Continued)

U001159779

EDR ID Number

Date Closure Report Received: 5/7/1998
Registration End Date: Not reported

LockOut Flag: No

Site Useage: Not reported Risk Type: Not reported Soil Type: Not reported GW Flow: Not reported Not reported Offsite Impact: Free Product: Not reported **Drinking Water:** Not reported Closed Under: Not reported

 No Drinking Wells:
 0

 No Buildings:
 0

 Vapor Barrier:
 0

 St Louis Mo:
 0

 Special Well Area:
 0

 No Excavation:
 0

Comments: Removed 2-10,000 & 1-5,000 gas tank

Tank Compartment:

Tank Compartment PK: 4790
Tank PK: 4790
Compartment No: 1

Compartment Status: Removed
Compartment Temp Verified Dt: Not reported
Capacity: 10000
Pipe Installation Dt: Not reported
Pipe System: Not reported

Pipe Material: 3

Pipe Material Other: Not reported Pipe Protection: Not reported Pipe Protection Dt: Not reported

Pipe Double Wall: 0

Substance: Gasoline, Including Blends

Substance Other:

Hazardous Substance:

Case Number:

Mixture:

Date of Last Use:

Not reported

Not reported

2/23/1998

Spill Protection: 0
Tanks Use: 0

Tank ID: 2
Tank Double Wall: 0

Tank Type: Below Ground
Tank Status: Removed
Meet 98 Update Requirements:

Date Tank Installed: 1/1/1971 Tank Material: Steel

Other Type Of Tank Material: Not reported

No

Tank Internal Protection: No

Other Tank Internal Protection:

Tank Internal Protection:

Tank Internal Protection Date:

Not reported

Not reported

Unknown

Other Type Tank Extrn Protec:

Tank External Protec Date:

Not reported

Not reported

Direction Distance Elevation

evation Site Database(s) EPA ID Number

MAIN ST AUTOMOTIVE (Continued)

U001159779

EDR ID Number

Date Tank Last Used: 2/23/1998
Date Tank Permanently Closed/ Removed: 2/26/1998
Tank Fees Waived: No
Expedite Closure On Tank?: No

Responsible Person Expediting Closure:
Temporary Status Verified Date:
Admin Fee 585:
Date Administratively Closed:
Not reported
Not reported
Not reported

Registration Fee 586: 45
Date Record Added: 6/30/1995
Date Record Edited: 5/18/1999
Person Adding/Editing Record: NREQHW-FASTT

Amt Assessed By Current Cycle: 45
Amount Curently Due: 0
Date Of NFA Letter: 2/26/1998
Is Tank Used For Emergency Generator: No
Date Closure Notice Received: 2/13/1998
Date Of Aprroval Letter: 2/26/1998

Firm Closing Tank: HAMILTON SERVICE

Date Closure Report Received: 5/7/1998
Registration End Date: Not reported

LockOut Flag: No

Site Useage: Not reported Risk Type: Not reported Soil Type: Not reported GW Flow: Not reported Offsite Impact: Not reported Free Product: Not reported **Drinking Water:** Not reported Closed Under: Not reported

 No Drinking Wells:
 0

 No Buildings:
 0

 Vapor Barrier:
 0

 St Louis Mo:
 0

 Special Well Area:
 0

 No Excavation:
 0

Comments: Removed 2-10,000 & 1-5,000 gas tank

Tank Compartment:

Tank Compartment PK: 4791
Tank PK: 4791
Compartment No: 1
Compartment Status: Removed
Compartment Temp Verified Dt: Not reported
Capacity: 10000
Pipe Installation Dt: Not reported
Pipe System: Not reported

Pipe Material: 3

Pipe Material Other: Not reported Pipe Protection: Not reported Pipe Protection Dt: Not reported

Pipe Double Wall: 0

Substance: Gasoline, Including Blends

Substance Other: Not reported Hazardous Substance: Not reported Case Number: Not reported

Mixture: 0

Date of Last Use: 2/23/1998

Direction Distance

Elevation Site Database(s) EPA ID Number

MAIN ST AUTOMOTIVE (Continued)

U001159779

EDR ID Number

Spill Protection: 0
Tanks Use: 0

Tank ID: 3
Tank Double Wall: 0

Tank Type: Below Ground

Tank Status: Removed

Meet 98 Update Requirements: No

Date Tank Installed: 1/1/1971 Tank Material: Steel

Other Type Of Tank Material: Not reported

Tank Internal Protection: No

Other Tank Internal Protection: Not reported Tank Internal Protection Date: Not reported Tank External Protection: Unknown Other Type Tank Extrn Protec: Not reported Tank External Protec Date: Not reported 2/23/1998 Date Tank Last Used: Date Tank Permanently Closed/ Removed: 2/26/1998 Tank Fees Waived: No Expedite Closure On Tank?: No

Responsible Person Expediting Closure:

Temporary Status Verified Date:

Admin Fee 585:

Date Administratively Closed:

Registration Fee 586:

Date Record Added:

Not reported

Not reported

Not reported

Not reported

Not People 45

Not People 4

Date Record Edited: 5/18/1999
Person Adding/Editing Record: NREQHW-FASTT

Amt Assessed By Current Cycle: 45
Amount Curently Due: 0
Date Of NFA Letter: 2/26/1998
Is Tank Used For Emergency Generator: No
Date Closure Notice Received: 2/13/1998
Date Of Aprroval Letter: 2/26/1998

Firm Closing Tank: HAMILTON SERVICE

Date Closure Report Received: 5/7/1998
Registration End Date: Not reported

LockOut Flag: No

Site Useage: Not reported Risk Type: Not reported Soil Type: Not reported GW Flow: Not reported Offsite Impact: Not reported Free Product: Not reported Drinking Water: Not reported Closed Under: Not reported

No Drinking Wells: 0
No Buildings: 0
Vapor Barrier: 0
St Louis Mo: 0
Special Well Area: 0
No Excavation: 0

Comments: Removed 2-10,000 & 1-5,000 gas tank

Direction Distance

Elevation Site Database(s) **EPA ID Number**

MAIN ST AUTOMOTIVE (Continued)

U001159779

EDR ID Number

Tank Compartment:

Tank Compartment PK: 4792 Tank PK: 4792 Compartment No:

Compartment Status: Removed Compartment Temp Verified Dt: Not reported Capacity: 5000

Pipe Installation Dt: Not reported Pipe System: Not reported Pipe Material: Pipe Material Other: Not reported Pipe Protection: Not reported

Pipe Double Wall:

Pipe Protection Dt:

Substance: Gasoline, Including Blends

Not reported

Substance Other: Not reported Hazardous Substance: Not reported Case Number: Not reported

Mixture:

Date of Last Use: 2/23/1998

Spill Protection: 0 Tanks Use: 0

MOTOR POOL OF KANSAS CITY MO 12

RCRA-NonGen 1008373911

MOG000004567

WNW **3807 MAIN ST**

1/8-1/4 KANSAS CITY, MO 64111

0.191 mi. 1011 ft.

RCRA-NonGen: Relative:

Date form received by agency: 12/12/1985 Higher

MOTOR POOL OF KANSAS CITY MO Facility name:

Actual: 3807 MAIN ST Facility address: 934 ft.

KANSAS CITY, MO 64111

EPA ID: MOG000004567

Mailing address: MAIN ST KANSAS CITY, MO 64111

Contact: UNKNOWN UNKNOWN

3807 MAIN ST Contact address:

KANSAS CITY, MO 64111

Contact country: US

Contact telephone: (816) 931-5190 Contact email: Not reported EPA Region: 07

Classification: Non-Generator

Description: Handler: Non-Generators do not presently generate hazardous waste

Owner/Operator Summary:

Owner/operator name: MOTOR POOL OF KANSAS CITY MO

Owner/operator address: 3807 MAIN ST

KANSAS CITY, MO 64111

Owner/operator country: US

Owner/operator telephone: (816) 931-5190 Legal status: Private Owner/Operator Type: Owner Owner/Op start date: 12/12/1985

Direction Distance

Elevation Site Database(s) **EPA ID Number**

MOTOR POOL OF KANSAS CITY MO (Continued)

1008373911

EDR ID Number

Owner/Op end date: Not reported

MOTOR POOL OF KANSAS CITY MO Owner/operator name:

Owner/operator address: 3807 MAIN ST

KANSAS CITY, MO 64111

Owner/operator country: US

Owner/operator telephone: (816) 931-5190 Legal status: Private Owner/Operator Type: Operator Owner/Op start date: 12/12/1985 Owner/Op end date: Not reported

Handler Activities Summary:

U.S. importer of hazardous waste: Mixed waste (haz. and radioactive): No Recycler of hazardous waste: No Transporter of hazardous waste: No Treater, storer or disposer of HW: No Underground injection activity: No On-site burner exemption: No Furnace exemption: No Used oil fuel burner: No Used oil processor: No User oil refiner: No Used oil fuel marketer to burner: No Used oil Specification marketer: No Used oil transfer facility: No Used oil transporter: No

Off-site waste receiver: Commercial status unknown

095-

02809

Violation Status: No violations found

wsw 1/8-1/4 0.205 mi.

C13

COLDSNOW ART SUPPLY 25 WEST 39TH STREET KANSAS CITY, MO 64111

Site 3 of 5 in cluster C

Relative: Higher

1081 ft.

DRYCLEANERS:

Plant Number: DC Number:

Actual: Facility Phone: Not reported 945 ft. Facility Contact: Not reported False Site NA: Dry Store: False

> Facility Status: Not reported DC Plant: False Supplier: False Chlorinated: False Non Chlorinated: False

DRYCLEANERS \$106976393

N/A

Direction Distance

EDR ID Number Elevation Site Database(s) **EPA ID Number**

C14 KEITH COLDSNOW TRUST COUNTRY CLUB TRUST RCRA-NonGen 1007570721 MOP000511527

WSW 25 W 39TH ST

1/8-1/4 KANSAS CITY, MO 64111

0.205 mi.

1081 ft. Site 4 of 5 in cluster C

RCRA-NonGen: Relative:

Date form received by agency: 08/25/2005 Higher

KEITH COLDSNOW TRUST %COUNTRY CLUB TRUST Facility name: Facility address: 25 W 39TH ST

Actual: 945 ft.

KANSAS CITY, MO 64111

EPA ID: MOP000511527

Mailing address: MISSION RD

PRAIRIE VILLAGE, KS 66206 Contact: KAREN CROWL

Contact address: 9400 MISSION RD

PRAIRIE VILLAGE, KS 66202

Contact country: US

Contact telephone: (816) 751-4285 Contact email: Not reported

EPA Region: 07

Classification: Non-Generator

Description: Handler: Non-Generators do not presently generate hazardous waste

Owner/Operator Summary:

KEITH COLDSNOW TRUST%COUNTRY CLUB TRUST Owner/operator name:

MISSION RD Owner/operator address:

PRAIRIE VILLAGE, KS 66202

Owner/operator country: US

Owner/operator telephone: (816) 751-4285

Legal status: Private Owner/Operator Type: Owner Owner/Op start date: 08/13/2004 Owner/Op end date: Not reported

KEITH COLDSNOW TRUST%COUNTRY CLUB TRUST Owner/operator name:

Owner/operator address: 9400 MISSION RD

PRAIRIE VILLAGE, KS 66202

Owner/operator country: US

Owner/operator telephone: (816) 751-4285 Legal status: Private Operator Owner/Operator Type: Owner/Op start date: 08/13/2004 Owner/Op end date: Not reported

Handler Activities Summary:

U.S. importer of hazardous waste: No Mixed waste (haz. and radioactive): No Recycler of hazardous waste: No Transporter of hazardous waste: No Treater, storer or disposer of HW: No Underground injection activity: No On-site burner exemption: No Furnace exemption: No Used oil fuel burner: No Used oil processor: No User oil refiner: No Used oil fuel marketer to burner: No

Direction Distance

Elevation Site Database(s) **EPA ID Number**

KEITH COLDSNOW TRUST COUNTRY CLUB TRUST (Continued)

1007570721

EDR ID Number

Used oil Specification marketer: No Used oil transfer facility: No Used oil transporter: Nο

Off-site waste receiver: Commercial status unknown

Historical Generators:

Date form received by agency: 08/13/2004

KEITH COLDSNOW TRUST %COUNTRY CLUB TRUST Facility name:

Classification: Small Quantity Generator

Hazardous Waste Summary:

Waste code: D002

Waste name: A WASTE WHICH HAS A PH OF LESS THAN 2 OR GREATER THAN 12.5 IS

> CONSIDERED TO BE A CORROSIVE HAZARDOUS WASTE. SODIUM HYDROXIDE, A CAUSTIC SOLUTION WITH A HIGH PH, IS OFTEN USED BY INDUSTRIES TO CLEAN OR DEGREASE PARTS, HYDROCHLORIC ACID, A SOLUTION WITH A LOW PH. IS USED BY MANY INDUSTRIES TO CLEAN METAL PARTS PRIOR TO PAINTING. WHEN THESE CAUSTIC OR ACID SOLUTIONS BECOME CONTAMINATED AND MUST BE

DISPOSED, THE WASTE WOULD BE A CORROSIVE HAZARDOUS WASTE.

Waste code: D019

CARBON TETRACHLORIDE Waste name:

Violation Status: No violations found

C15 FORMER COLDSNOW ART SUPPLY UST U004019946 N/A

wsw **25 WEST 39TH ST** 1/8-1/4

0.205 mi.

KANSAS CITY, MO 64111

1081 ft. Site 5 of 5 in cluster C

UST: Relative:

Facility ID: ST0021381 Higher Region: KC

Actual: Lat/Long: Not reported 945 ft. Not reported Lat/Long (dms): Easting: Not reported

Northing: Not reported Method Data Was Obtained: Not reported

Accuracy Of Geospatial Data:

Owner Of Geospatial Data: Hazardous Waste Program

Amount Of Deviation In Accuracy: Deviation In Meters; Feet; Pdop; Score: Feet Geospatial Point Line Area Indicator: 001 Geospatial Horizontal Reference Datum: WGS84 Where Geospatial Data Collected On Site: TU Geospatial Source Data Location:

Not reported Geospatial Data Collected By: Not reported Geospatial Elevation Method: Not reported Geospatial Elevation Refernce Datum: Not reported Date Gis Data Collected: Not reported

Owner:

Owner ID: OW20861

KEITH COLDSNOW C/O GREGG THOMAS Owner Name:

Owner Address: 8000 FOSTER

Owner City,St,Zip: OVERLAND PARK, KS 66204

Owner County Code: Not reported

Distance

Elevation Site Database(s) EPA ID Number

FORMER COLDSNOW ART SUPPLY (Continued)

U004019946

EDR ID Number

Owner Phone: 3857213

Mail Was Not Deliverable: No Is Owner Active?: No

Is Owner Active?: No Date Registration Received:

7/14/2005

No

Date Record Added: 7/19/2005

Date Record Edited: 7/19/2005

Name of Person Editing Record: PURVIS, K

Tank ID: 1
Tank Double Wall: 0

Tank Type: Below Ground
Tank Status: Removed
Meet 98 Update Requirements:

Date Tank Installed: 3/18/1953 Tank Material: Steel

Other Type Of Tank Material: Not reported Tank Internal Protection: Not reported Other Tank Internal Protection: Not reported Tank Internal Protection Date: Not reported Tank External Protection: Not reported Other Type Tank Extrn Protec: Not reported Tank External Protec Date: Not reported Date Tank Last Used: 1/1/1974 Date Tank Permanently Closed/ Removed: 7/19/2005 Tank Fees Waived: Yes

Expedite Closure On Tank?: No Responsible Person Expediting Closure: CT

Temporary Status Verified Date: Not reported Admin Fee 585: Not reported Date Administratively Closed: Not reported

Registration Fee 586: 0

Date Record Added: 7/19/2005
Date Record Edited: 6/18/2008
Person Adding/Editing Record: LIGHT, K
Amt Assessed By Current Cycle: 0
Amount Curently Due: 0

Date Of NFA Letter: 1/26/2006 Is Tank Used For Emergency Generator: No

Date Closure Notice Received: 7/13/2005 Date Of Aprroval Letter: 7/27/2005 Firm Closing Tank: ACT Date Closure Report Received: 11/3/2005 9/30/2010 Registration End Date: LockOut Flag: No Site Useage: 2 Risk Type: 6 Soil Type: 38 GW Flow: 13 Offsite Impact: 17

Closed Under: Not reported

0

42

No Drinking Wells: 0
No Buildings: 0
Vapor Barrier: 0
St Louis Mo: 0

Free Product:

Drinking Water:

Direction
Distance
Elevation

ion Site Database(s) EPA ID Number

FORMER COLDSNOW ART SUPPLY (Continued)

U004019946

EDR ID Number

Special Well Area: 0
No Excavation: 0

Comments: 1/9/06 MAS: Completed review of CR and submittals of additional

closure materials. The site was originally thought to have solvents from dry cleaning operations stored in the USTs; however, upon analysis of soils and tank contents, no detections of dry cleaning solvents or their breakdown components were detected in the 8260 analysis performed. Consulted Scott Huckstep, B/VCP, regarding the site and in particular if the analyses run (OA1 OA2, 8260 and Metals) was sufficient to identify analytes of concern for dry cleaning facilities. Scott noted that 8260 is the analysis typically run on

dry cleaning facilities. Issued NFA.

Not reported

Tank Compartment:

Pipe Protection Dt:

Tank Compartment PK: 39091
Tank PK: 39096
Compartment No: 1
Compartment Status: Removed
Compartment Temp Verified Dt: Not reported
Capacity: 1000
Pipe Installation Dt: 3/18/1953
Pipe System: 1

Pipe Material: 1
Pipe Material Other: Not reported
Pipe Protection: Not reported

Pipe Double Wall: 0

Substance: Gasoline, Including Blends
Substance Other: DRY CLEANING FLUID

Hazardous Substance: Not reported Case Number: Not reported

Mixture: 0

Date of Last Use: 1/1/1974 Spill Protection: 0 Tanks Use: 0

Tank ID: 2
Tank Double Wall: 0

Tank Type: Below Ground
Tank Status: Removed
Meet 98 Update Requirements: No

Date Tank Installed: 3/18/1953 Tank Material: Steel

Other Type Of Tank Material: Not reported Tank Internal Protection: Not reported Other Tank Internal Protection: Not reported Tank Internal Protection Date: Not reported Not reported Tank External Protection: Other Type Tank Extrn Protec: Not reported Tank External Protec Date: Not reported Date Tank Last Used: 1/1/1974 Date Tank Permanently Closed/ Removed: 7/19/2005 Tank Fees Waived: Yes Expedite Closure On Tank?: No Responsible Person Expediting Closure: CT

Temporary Status Verified Date: Not reported

Direction Distance Elevation

Site Database(s) EPA ID Number

FORMER COLDSNOW ART SUPPLY (Continued)

U004019946

EDR ID Number

Admin Fee 585: Not reported Date Administratively Closed: Not reported

Registration Fee 586: 0

Date Record Added: 7/19/2005
Date Record Edited: 6/18/2008
Person Adding/Editing Record: LIGHT, K
Amt Assessed By Current Cycle: 0
Amount Curently Due: 0

Date Of NFA Letter: 1/26/2006

Is Tank Used For Emergency Generator: No Date Closure Notice Received: 7/13/2005 Date Of Aprroval Letter: 7/27/2005 Firm Closing Tank: ACT Date Closure Report Received: 11/3/2005 Registration End Date: 9/30/2010 LockOut Flag: No Site Useage: 2

 Site Useage:
 2

 Risk Type:
 6

 Soil Type:
 38

 GW Flow:
 13

 Offsite Impact:
 17

 Free Product:
 0

 Drinking Water:
 42

Closed Under: Not reported

No Drinking Wells: 0
No Buildings: 0
Vapor Barrier: 0
St Louis Mo: 0
Special Well Area: 0
No Excavation: 0

Comments: 1/9/06 MAS: Completed review of CR and submittals of additional

closure materials. The site was originally thought to have solvents from dry cleaning operations stored in the USTs; however, upon analysis of soils and tank contents, no detections of dry cleaning solvents or their breakdown components were detected in the 8260 analysis performed. Consulted Scott Huckstep, B/VCP, regarding the site and in particular if the analyses run (OA1 OA2, 8260 and Metals) was sufficient to identify analytes of concern for dry cleaning facilities. Scott noted that 8260 is the analysis typically run on

dry cleaning facilities. Issued NFA.

Tank Compartment:

Tank Compartment PK: 39092 Tank PK: 39097 Compartment No: Compartment Status: Removed Compartment Temp Verified Dt: Not reported Capacity: 1000 Pipe Installation Dt: 3/18/1953 Pipe System: 1 Pipe Material:

Pipe Material Other:

Pipe Protection:

Not reported

Not reported

Not reported

Not reported

Pipe Double Wall: 0

Substance: Gasoline, Including Blends
Substance Other: DRY CLEANING FLUID

Hazardous Substance: Not reported

Direction Distance Elevation

Site Database(s) EPA ID Number

FORMER COLDSNOW ART SUPPLY (Continued)

Case Number: Not reported Mixture: 0

Date of Last Use: 1/1/1974
Spill Protection: 0
Tanks Use: 0

Tank ID: 3
Tank Double Wall: 0

Tank Type: Below Ground
Tank Status: Removed
Meet 98 Update Requirements:

Date Tank Installed: 3/18/1953 Tank Material: Steel

Other Type Of Tank Material: Not reported Tank Internal Protection: Not reported Other Tank Internal Protection: Not reported Tank Internal Protection Date: Not reported Tank External Protection: Not reported Other Type Tank Extrn Protec: Not reported Tank External Protec Date: Not reported Date Tank Last Used: 1/1/1974 Date Tank Permanently Closed/ Removed: 7/19/2005 Tank Fees Waived: Yes Expedite Closure On Tank?: No Responsible Person Expediting Closure: CT

No

Temporary Status Verified Date: Not reported Admin Fee 585: Not reported Date Administratively Closed: Not reported

Registration Fee 586: 0

Date Record Added: 7/19/2005
Date Record Edited: 6/18/2008
Person Adding/Editing Record: LIGHT, K
Amt Assessed By Current Cycle: 0

Amount Curently Due: 0
Date Of NFA Letter: 1/2

1/26/2006 Is Tank Used For Emergency Generator: No Date Closure Notice Received: 7/13/2005 Date Of Aprroval Letter: 7/27/2005 Firm Closing Tank: ACT Date Closure Report Received: 11/3/2005 Registration End Date: 9/30/2010 LockOut Flag: No Site Useage: 2 Risk Type: 6

Closed Under: Not reported

No Drinking Wells: 0
No Buildings: 0
Vapor Barrier: 0
St Louis Mo: 0
Special Well Area: 0

U004019946

EDR ID Number

Direction Distance Elevation

n Site Database(s) EPA ID Number

FORMER COLDSNOW ART SUPPLY (Continued)

U004019946

EDR ID Number

No Excavation: 0

Comments: 1/9/06 MAS: Completed review of CR and submittals of additional

closure materials. The site was originally thought to have solvents from dry cleaning operations stored in the USTs; however, upon analysis of soils and tank contents, no detections of dry cleaning solvents or their breakdown components were detected in the 8260 analysis performed. Consulted Scott Huckstep, B/VCP, regarding the site and in particular if the analyses run (OA1 OA2, 8260 and Metals) was sufficient to identify analytes of concern for dry cleaning facilities. Scott noted that 8260 is the analysis typically run on

dry cleaning facilities. Issued NFA.

Tank Compartment:

Tank Compartment PK: 39093
Tank PK: 39098
Compartment No: 1
Compartment Status: Removed
Compartment Temp Verified Dt: Not reported

Capacity: 1000
Pipe Installation Dt: 3/18/1953
Pipe System: 1

Pipe System: 1
Pipe Material: 1
Pipe Material Other: N

Pipe Material Other: Not reported
Pipe Protection: Not reported
Pipe Protection Dt: Not reported

Pipe Double Wall: 0

Substance: Gasoline, Including Blends
Substance Other: DRY CLEANING FLUID

Hazardous Substance: Not reported Case Number: Not reported

 Mixture:
 0

 Date of Last Use:
 1/1/1974

 Spill Protection:
 0

 Tanks Use:
 0

Tank ID: 4
Tank Double Wall: 0

Tank Type: Below Ground
Tank Status: Removed
Meet 98 Update Requirements: No

Date Tank Installed: 1/1/1946 Tank Material: Steel

Other Type Of Tank Material: Not reported Tank Internal Protection: Not reported Other Tank Internal Protection: Not reported Tank Internal Protection Date: Not reported Tank External Protection: Not reported Other Type Tank Extrn Protec: Not reported Tank External Protec Date: Not reported 1/1/1974 Date Tank Last Used: Date Tank Permanently Closed/ Removed: 7/19/2005 Tank Fees Waived: Yes Expedite Closure On Tank?: No Responsible Person Expediting Closure: CT

Temporary Status Verified Date: Not reported Admin Fee 585: Not reported

Direction Distance Elevation

Site Database(s) EPA ID Number

FORMER COLDSNOW ART SUPPLY (Continued)

U004019946

EDR ID Number

Date Administratively Closed:
Registration Fee 586:
Date Record Added:
Date Record Edited:
Person Adding/Editing Record:
Amunt Curently Due:
Date Of NFA Letter:

Not reported
8/11/2005
6/18/2008
LIGHT, K
0
0
1/26/2006

Is Tank Used For Emergency Generator: No Date Closure Notice Received: 7/13/2005 Date Of Aprroval Letter: 7/27/2005 Firm Closing Tank: ACT Date Closure Report Received: 11/3/2005 Registration End Date: 9/30/2010 LockOut Flag: No Site Useage: 2 Risk Type: 6 Soil Type: 38 GW Flow: 13 Offsite Impact: 17 Free Product: n

Closed Under: Not reported

No Drinking Wells: 0
No Buildings: 0
Vapor Barrier: 0
St Louis Mo: 0
Special Well Area: 0
No Excavation: 0

Comments: 1/9/06 MAS: Completed review of CR and submittals of additional

42

closure materials. The site was originally thought to have solvents from dry cleaning operations stored in the USTs; however, upon analysis of soils and tank contents, no detections of dry cleaning solvents or their breakdown components were detected in the 8260 analysis performed. Consulted Scott Huckstep, B/VCP, regarding the site and in particular if the analyses run (OA1 OA2, 8260 and Metals) was sufficient to identify analytes of concern for dry cleaning facilities. Scott noted that 8260 is the analysis typically run on

dry cleaning facilities. Issued NFA.

Tank Compartment:

Drinking Water:

Tank Compartment PK: 39094
Tank PK: 39099
Compartment No: 1
Compartment Status: Removed
Compartment Temp Verified Dt: Not reported
Capacity: 1000
Pipe Installation Dt: Not reported

Pipe System: 1
Pipe Material: 1

Pipe Material Other: Not reported Pipe Protection: Not reported Pipe Protection Dt: Not reported

Pipe Double Wall: 0

Substance: Gasoline, Including Blends
Substance Other: DRY CLEANING FLUID

Hazardous Substance: Not reported Case Number: Not reported

Direction Distance Elevation

Site Database(s) EPA ID Number

FORMER COLDSNOW ART SUPPLY (Continued)

U004019946

EDR ID Number

 Mixture:
 0

 Date of Last Use:
 1/1/1974

 Spill Protection:
 0

 Tanks Use:
 0

Tank ID: 5
Tank Double Wall: 0

Tank Type: Below Ground
Tank Status: Removed
Meet 98 Update Requirements: No

Date Tank Installed: 1/1/1946 Tank Material: Steel

Other Type Of Tank Material: Not reported Tank Internal Protection: Not reported Other Tank Internal Protection: Not reported Tank Internal Protection Date: Not reported Tank External Protection: Not reported Other Type Tank Extrn Protec: Not reported Tank External Protec Date: Not reported Date Tank Last Used: 1/1/1974 Date Tank Permanently Closed/ Removed: 7/19/2005 Tank Fees Waived: Yes Expedite Closure On Tank?: No Responsible Person Expediting Closure: CT

Temporary Status Verified Date: Not reported Admin Fee 585: Not reported Date Administratively Closed: Not reported

Registration Fee 586: 0

Date Record Added:8/11/2005Date Record Edited:6/18/2008Person Adding/Editing Record:LIGHT, KAmt Assessed By Current Cycle:0Amount Curently Due:0

Date Of NFA Letter: 1/26/2006 Is Tank Used For Emergency Generator: No Date Closure Notice Received: 7/13/2005 7/27/2005 Date Of Aprroval Letter: Firm Closing Tank: ACT 11/3/2005 Date Closure Report Received: Registration End Date: 9/30/2010 LockOut Flag: No

 Site Useage:
 2

 Risk Type:
 6

 Soil Type:
 38

 GW Flow:
 13

 Offsite Impact:
 17

 Free Product:
 0

 Drinking Water:
 42

Closed Under: Not reported

 No Drinking Wells:
 0

 No Buildings:
 0

 Vapor Barrier:
 0

 St Louis Mo:
 0

 Special Well Area:
 0

 No Excavation:
 0

Direction Distance Elevation

EDR ID Number Site Database(s) **EPA ID Number**

FORMER COLDSNOW ART SUPPLY (Continued)

U004019946

Comments: 1/9/06 MAS: Completed review of CR and submittals of additional

closure materials. The site was originally thought to have solvents from dry cleaning operations stored in the USTs; however, upon analysis of soils and tank contents, no detections of dry cleaning solvents or their breakdown components were detected in the 8260 analysis performed. Consulted Scott Huckstep, B/VCP, regarding the site and in particular if the analyses run (OA1 OA2, 8260 and Metals) was sufficient to identify analytes of concern for dry cleaning

facilities. Scott noted that 8260 is the analysis typically run on dry cleaning facilities. Issued NFA.

No

Tank Compartment:

Tank Compartment PK: 39095 39100 Tank PK: Compartment No: Compartment Status: Removed Compartment Temp Verified Dt: Not reported Capacity: 1000 Pipe Installation Dt: Not reported

Pipe System: Pipe Material:

Pipe Material Other: Not reported Pipe Protection: Not reported Pipe Protection Dt: Not reported

Pipe Double Wall:

Gasoline, Including Blends Substance: Substance Other: DRY CLEANING FLUID

Hazardous Substance: Not reported Case Number: Not reported

Mixture: Date of Last Use: 1/1/1974 Spill Protection: 0 Tanks Use: 0

Tank ID: 6 Tank Double Wall:

Tank Type: Below Ground Tank Status: Removed Meet 98 Update Requirements:

Date Tank Installed: 1/1/1946 Tank Material: Steel

Other Type Of Tank Material: Not reported Tank Internal Protection: Not reported Other Tank Internal Protection: Not reported Tank Internal Protection Date: Not reported Tank External Protection: Not reported Other Type Tank Extrn Protec: Not reported Tank External Protec Date: Not reported Date Tank Last Used: 1/1/1974 Date Tank Permanently Closed/ Removed: 7/19/2005 Tank Fees Waived: Yes Expedite Closure On Tank?: No CT Responsible Person Expediting Closure:

Not reported Temporary Status Verified Date: Admin Fee 585: Not reported Date Administratively Closed: Not reported

Direction Distance Elevation

tance EDR ID Number vation Site Database(s) EPA ID Number

FORMER COLDSNOW ART SUPPLY (Continued)

U004019946

Registration Fee 586:

Date Record Added:

Date Record Edited:

Person Adding/Editing Record:

Amount Curently Due:

Date Of NFA Letter:

STank Used For Emergency Generator:

8/11/2005

8/11/2005

LIGHT, K

0

1/26/2006

Date Closure Notice Received: 7/13/2005 Date Of Aprroval Letter: 7/27/2005 Firm Closing Tank: ACT Date Closure Report Received: 11/3/2005 Registration End Date: 9/30/2010 LockOut Flag: No Site Useage: Risk Type: 6 Soil Type: 38 GW Flow: 13 Offsite Impact: 17 Free Product: 0

Drinking Water: 42
Closed Under: Not reported

No Drinking Wells: 0
No Buildings: 0
Vapor Barrier: 0
St Louis Mo: 0
Special Well Area: 0
No Excavation: 0

Comments: 1/9/06 MAS: Completed review of CR and submittals of additional

closure materials. The site was originally thought to have solvents from dry cleaning operations stored in the USTs; however, upon analysis of soils and tank contents, no detections of dry cleaning solvents or their breakdown components were detected in the 8260 analysis performed. Consulted Scott Huckstep, B/VCP, regarding the site and in particular if the analyses run (OA1 OA2, 8260 and Metals) was sufficient to identify analytes of concern for dry cleaning facilities. Scott noted that 8260 is the analysis typically run on

dry cleaning facilities. Issued NFA.

Tank Compartment:

Tank Compartment PK: 39096
Tank PK: 39101
Compartment No: 1
Compartment Status: Removed
Compartment Temp Verified Dt: Not reported
Capacity: 1000
Pipe Installation Dt: Not reported

Pipe System: 1
Pipe Material: 1

Pipe Material Other: Not reported Pipe Protection: Not reported Pipe Protection Dt: Not reported

Pipe Double Wall: 0

Substance: Gasoline, Including Blends
Substance Other: DRY CLEANING FLUID

Hazardous Substance: Not reported Case Number: Not reported

Mixture: 0

Direction Distance

Distance Elevation Site EDR ID Number

Database(s) EPA ID Number

FORMER COLDSNOW ART SUPPLY (Continued)

1/1/1974

Spill Protection: 0
Tanks Use: 0

Date of Last Use:

KANSAS CITY, MO 64108

 16
 WESTPORT HIGH SCHOOL
 LUST
 U003980661

 South
 MCGEE & 40TH ST
 UST
 N/A

1/8-1/4 0.215 mi.

1137 ft.

Relative: LUST:

Relative: LUST:
Higher Facility ID: ST5700270

Region: KC - Kansas City Regional Office

Actual: Spill Number: Not reported

Actual: Spill Number: Not reported P18 ft. Spill Number: Not reported Release Date: Not reported UNKNOWN Source: Not reported Media Affected: Y, e, s
Date Cleanup Started: 07/27/2001
Date Cleanup Finished: 06/29/2009

Expedite: No Active: No

Date Of NFA Letter From DNR:
Date Record Meets Archive Criteria:
Remediation ID:
Funding Agency:
Rank:

Not reported
R007240
1
22

Emergeny Response Date:

Emergency Cleanup Start:

Referred To DGLS for Investigation:

Contractor Performing Clean Up:

Remediation Techniques:

Not reported

Not reported

Not reported

RBCA NFA: 0
Project Manager: M

Next Correspondence/Update With Fac:
Date Added:
Date Record Edited:
Person Adding Or Editing Record:
Facility Sent To State Archive:
Date Remediation Unit Closed The File:
No
Not reported
07/27/2001
03/28/2010
LUTHER, L
No
06/29/2009

Site Affectd By Funding Level From PSTIF: No Lust 2a Flag: -1

Lust 2a Flag Date: 03/31/2010

Lust 2b Flag: 0

Lust 2b Flag Date: Not reported

Lust 3a Flag: -1

Lust 3a Flag Date: 09/30/2009

Lust 3b Flag: 0

Lust 3b Flag Date: Not reported

Lust 4 Flag: 0

Lust 4 Flag Date:

Lat/Long (dms):

General Comments:

Not reported

Not reported

Not reported

Facility ID: ST5700270

Region: KC - Kansas City Regional Office

Spill Number: Not reported

U004019946

Direction Distance

Elevation Site Database(s) EPA ID Number

WESTPORT HIGH SCHOOL (Continued)

U003980661

EDR ID Number

Release Date: 04/12/1991

Release Type: UNDERGROUND STORAGE TANK

Source: Not reported Media Affected: Not reported Date Cleanup Started: 04/12/1991 Date Cleanup Finished: 10/15/1992 Expedite: No Active: No

Date Of NFA Letter From DNR:Not reportedDate Record Meets Archive Criteria:Not reportedRemediation ID:R002463Funding Agency:1

Rank: Not reported
Emergeny Response Date: Not reported
Emergency Cleanup Start: Not reported
Referred To DGLS for Investigation: Not reported
Contractor Performing Clean Up: Not reported
Remediation Techniques: Excavation

RBCA NFA: 0
Project Manager: L

Next Correspondence/Update With Fac:
Date Added:
Date Record Edited:
Person Adding Or Editing Record:
Facility Sent To State Archive:
Date Remediation Unit Closed The File:
Not reported
Not reported
N\$TAYLK
Yes
Not reported

Site Affectd By Funding Level From PSTIF: No Lust 2a Flag: -1

Lust 2a Flag Date: 09/30/2003

Lust 2b Flag: (

Lust 2b Flag Date: Not reported

Lust 3a Flag: -1

Lust 3a Flag Date: 09/30/2003

Lust 3b Flag: 0

Lust 3b Flag Date: Not reported

Lust 4 Flag: 0

Lust 4 Flag Date: Not reported Lat/Long (dms): Not reported General Comments: Not reported

Facility ID: ST5700270

Region: KC - Kansas City Regional Office

Spill Number: Not reported Release Date: 07/08/1991

Release Type: UNDERGROUND STORAGE TANK

Source: Not reported
Media Affected: Not reported
Date Cleanup Started: 07/08/1991
Date Cleanup Finished: 09/10/1992
Expedite: No
Active: No

Date Of NFA Letter From DNR:Not reportedDate Record Meets Archive Criteria:Not reportedRemediation ID:R002573Funding Agency:1

Rank: Not reported Emergeny Response Date: Not reported

Direction Distance Elevation

ance EDR ID Number vation Site Database(s) EPA ID Number

WESTPORT HIGH SCHOOL (Continued)

U003980661

Emergency Cleanup Start:

Referred To DGLS for Investigation:

Contractor Performing Clean Up:

Remediation Techniques:

RECANICA:

Not reported

Not reported

Excavation

RBCA NFA: 0 Project Manager: L

Next Correspondence/Update With Fac:
Date Added:
Date Record Edited:
Person Adding Or Editing Record:
Not reported
Not reported

Facility Sent To State Archive: Yes

Date Remediation Unit Closed The File: Not reported

Site Affectd By Funding Level From PSTIF: No Lust 2a Flag: -1

Lust 2a Flag Date: 09/30/2003

Lust 2b Flag: 09/30,

Lust 2b Flag Date: Not reported

Lust 3a Flag: -1

Lust 3a Flag Date: 09/30/2003

Lust 3b Flag: 0

Lust 3b Flag Date: Not reported

Lust 4 Flag: 0

Lust 4 Flag Date: Not reported Lat/Long (dms): Not reported General Comments: Not reported

UST:

Facility ID: ST5700270 Region: KC

Lat/Long: 39.055436657 / -94.582500153

 Lat/Long (dms):
 Not reported

 Easting:
 363071.903845

 Northing:
 4324120.09107

Method Data Was Obtained: GPS, Differential Post Processing

Accuracy Of Geospatial Data:

Owner Of Geospatial Data: Hazardous Waste Program

Amount Of Deviation In Accuracy:

Deviation In Meters; Feet; Pdop; Score:

Geospatial Point Line Area Indicator:

Geospatial Horizontal Reference Datum:

Where Geospatial Data Collected On Site:

MG

Geospatial Source Data Location:

Geospatial Data Collected By:

HWP

Geospatial Data Collected By: ROBERTS, J
Geospatial Elevation Method: Not reported
Geospatial Elevation Reference Datum: Not reported
Date Gis Data Collected: 10/28/2004

Owner:

Owner ID: Not reported
Owner Name: Not reported
Owner Address: Not reported
Owner City,St,Zip: Not reported
Owner County Code: Not reported
Owner Phone: Not reported

Mail Was Not Deliverable: Not reported

Is Owner Active?: Not reported

Date Registration Received: Not reported

Map ID Direction Distance Elevation

tion Site Database(s) EPA ID Number

WESTPORT HIGH SCHOOL (Continued)

U003980661

EDR ID Number

Date Record Added: Not reported Date Record Edited: Not reported

Name of Person Editing Record: Not reported

Tank ID: Not reported
Tank Double Wall: Not reported
Tank Type: Not reported
Tank Status: Not reported

Meet 98 Update Requirements: Not reported

Date Tank Installed: Not reported Tank Material: Not reported

Other Type Of Tank Material: Not reported Tank Internal Protection: Not reported Other Tank Internal Protection: Not reported Tank Internal Protection Date: Not reported Not reported Tank External Protection: Other Type Tank Extrn Protec: Not reported Tank External Protec Date: Not reported Date Tank Last Used: Not reported Date Tank Permanently Closed/ Removed: Not reported Tank Fees Waived: Not reported Expedite Closure On Tank?: Not reported Responsible Person Expediting Closure: Not reported Temporary Status Verified Date: Not reported Admin Fee 585: Not reported Date Administratively Closed: Not reported Registration Fee 586: Not reported Date Record Added: Not reported Date Record Edited: Not reported Person Adding/Editing Record: Not reported Amt Assessed By Current Cycle: Not reported Amount Curently Due: Not reported Date Of NFA Letter: Not reported Not reported Is Tank Used For Emergency Generator: Not reported Date Closure Notice Received: Date Of Aprroval Letter: Not reported Firm Closing Tank: Not reported Date Closure Report Received: Not reported Registration End Date: Not reported Not reported LockOut Flag: Site Useage: Not reported Risk Type: Not reported Soil Type: Not reported GW Flow: Not reported Offsite Impact: Not reported Free Product: Not reported Drinking Water: Not reported Closed Under: Not reported Not reported No Drinking Wells: No Buildings: Not reported Vapor Barrier: Not reported

Comments: Not reported

Not reported

Not reported

Not reported

St Louis Mo:

Special Well Area:

No Excavation:

Direction Distance

EDR ID Number Elevation Site Database(s) **EPA ID Number**

D17 **DISTRICT 2 MAINTENANCE FACILITY** LUST U000751554 UST N/A

SE 3915 GILLHAM

1/8-1/4 KANSAS CITY, MO 64110

0.230 mi.

1214 ft. Site 1 of 2 in cluster D

LUST: Relative:

ST0012650 Lower Facility ID:

KC - Kansas City Regional Office Region:

Actual: Spill Number: Not reported 869 ft. Release Date: 06/01/1995

> Release Type: UNDERGROUND STORAGE TANK

Source: Not reported

Media Affected: SOIL, GROUND WATER

06/01/1995 Date Cleanup Started: Date Cleanup Finished: 09/22/1999 Expedite: No Active: No

Date Of NFA Letter From DNR: 09/22/1999 Date Record Meets Archive Criteria: Not reported Remediation ID: R006563 Funding Agency:

Rank: Not reported Emergeny Response Date: Not reported Emergency Cleanup Start: Not reported

Referred To DGLS for Investigation: 3 Contractor Performing Clean Up: 271

Remediation Techniques: Excavation, Tank Closure

RBCA NFA: Project Manager:

Next Correspondence/Update With Fac: Not reported Date Added: 09/22/1999 Date Record Edited: 02/13/2008 Person Adding Or Editing Record: MUKHTAR, H

Facility Sent To State Archive: Yes

Date Remediation Unit Closed The File: Not reported

Site Affectd By Funding Level From PSTIF: No Lust 2a Flag:

Lust 2a Flag Date: 09/30/2003

Lust 2b Flag:

Lust 2b Flag Date: Not reported

Lust 3a Flag:

Lust 3a Flag Date: 09/30/2003

Lust 3b Flag:

Lust 3b Flag Date: Not reported

Lust 4 Flag:

Lust 4 Flag Date: Not reported Lat/Long (dms): Not reported

General Comments: Closure report indicates contamination above detection limits but

> below cleanup levels in the groundwater. Previous site investigations were conducted at the site prior to closure, however these reports were not submitted. These reports have been requested to determine if

further investigation is necessary at the site. 9-22-1999. D.L. previous site investigation showed contamination in areas around the pit that were overexcavated during closure and cleanup levels

achieved. issued NoFA on site

UST:

ST0012650 Facility ID:

Direction Distance

Elevation Site Database(s) EPA ID Number

DISTRICT 2 MAINTENANCE FACILITY (Continued)

U000751554

EDR ID Number

Region: KC

Lat/Long: 39.0345 / -94.5731
Lat/Long (dms): Not reported
Easting: Not reported
Northing: Not reported
Method Data Was Obtained: Zip Code Centroid

Accuracy Of Geospatial Data: 8

Owner Of Geospatial Data: Hazardous Waste Program

Amount Of Deviation In Accuracy: Not reported Deviation In Meters; Feet; Pdop; Score: Not reported Geospatial Point Line Area Indicator: Not reported Geospatial Horizontal Reference Datum: Not reported Where Geospatial Data Collected On Site: Not reported Geospatial Source Data Location: Not reported Geospatial Data Collected By: Not reported Geospatial Elevation Method: Not reported Geospatial Elevation Refernce Datum: Not reported Date Gis Data Collected: Not reported

Owner:

Owner ID: OW04532

Owner Name: KANSAS CITY MO PARKS & REC DEPT

Owner Address: 4600 E 63RD STREET
Owner City, St, Zip: KANSAS CITY, MO 64130

Owner County Code: 95 Owner Phone: 5137622

Mail Was Not Deliverable: No

Is Owner Active?: No

Date Registration Received: Not reported

Date Record Added: 6/30/1995 Date Record Edited: 7/3/2001

Name of Person Editing Record: ESSNER, K

Tank ID: 1
Tank Double Wall: 0

Tank Type: Below Ground
Tank Status: Removed
Meet 98 Update Requirements: No

Date Tank Installed: 1/1/1978 Tank Material: Steel

Other Type Of Tank Material: Not reported

Tank Internal Protection: No

Other Tank Internal Protection:

Tank Internal Protection Date:

Not reported
Not reported
None
None
Other Type Tank Extrn Protec:

Tank External Protec Date:

Not reported
Not reported
Not reported
Not reported
12/21/1999

Date Tank Permanently Closed/ Removed: 4/17/1999
Tank Fees Waived: No
Expedite Closure On Tank?: No

Responsible Person Expediting Closure:
Temporary Status Verified Date:
Admin Fee 585:
Date Administratively Closed:
Not reported
Not reported
Not reported

Registration Fee 586: 0

Date Record Added: 6/30/1995

Direction Distance

Elevation Site Database(s) **EPA ID Number**

DISTRICT 2 MAINTENANCE FACILITY (Continued)

U000751554

EDR ID Number

Date Record Edited: 1/6/1999 Person Adding/Editing Record:

NREQHW-VIETS 0

Amt Assessed By Current Cycle: Amount Curently Due: 0 Date Of NFA Letter: 4/17/1999 Is Tank Used For Emergency Generator: No 4/12/1999 Date Closure Notice Received: Date Of Aprroval Letter: 4/17/1999

Firm Closing Tank: PROFESIONAL SERVICE IND. (PSI)

Date Closure Report Received: 8/27/1999 Registration End Date: Not reported LockOut Flag: No

Site Useage: Not reported Risk Type: Not reported Soil Type: Not reported GW Flow: Not reported Offsite Impact: Not reported Free Product: Not reported Drinking Water: Not reported Not reported Closed Under:

No Drinking Wells: 0 No Buildings: 0 Vapor Barrier: 0 St Louis Mo: 0 Special Well Area: 0 No Excavation: 0

Comments: Not reported

Tank Compartment:

Tank Compartment PK: 31629 Tank PK: 31629 Compartment No: 1

Compartment Status: Removed Compartment Temp Verified Dt: Not reported 6000 Capacity: Pipe Installation Dt: Not reported

Pipe System: 0

Pipe Material:

Pipe Material Other: Not reported Pipe Protection: Not reported Pipe Protection Dt: Not reported

Pipe Double Wall:

Substance: Gasoline, Including Blends

Substance Other: Not reported Hazardous Substance: Not reported Case Number: Not reported

Mixture:

12/21/1999 Date of Last Use:

0 Spill Protection: 0 Tanks Use:

Tank ID: 2 Tank Double Wall:

Tank Type: Below Ground Tank Status: Removed

Meet 98 Update Requirements: No

Direction Distance

EDR ID Number Elevation Site Database(s) **EPA ID Number**

DISTRICT 2 MAINTENANCE FACILITY (Continued)

U000751554

Date Tank Installed: 1/1/1978 Tank Material: Steel

Other Type Of Tank Material: Not reported

Tank Internal Protection: No

Other Tank Internal Protection: Not reported Tank Internal Protection Date: Not reported Tank External Protection: None Other Type Tank Extrn Protec: Not reported Tank External Protec Date: Not reported

12/21/1999 Date Tank Last Used: Date Tank Permanently Closed/ Removed: 4/17/1999 Tank Fees Waived: No Expedite Closure On Tank?: No

Responsible Person Expediting Closure: Not reported Temporary Status Verified Date: Not reported Admin Fee 585: Not reported Date Administratively Closed: Not reported

Registration Fee 586:

Date Record Added: 6/30/1995 1/6/1999 Date Record Edited: Person Adding/Editing Record: **NREQHW-VIETS**

Amt Assessed By Current Cycle: 0 Amount Curently Due: 0 Date Of NFA Letter: 4/17/1999 Is Tank Used For Emergency Generator: No Date Closure Notice Received: 4/12/1999 Date Of Aprroval Letter: 4/17/1999

Firm Closing Tank: PROFESIONAL SERVICE IND. (PSI)

Date Closure Report Received: 8/27/1999 Registration End Date: Not reported LockOut Flag: No

Site Useage: Not reported Risk Type: Not reported Soil Type: Not reported GW Flow: Not reported Offsite Impact: Not reported Free Product: Not reported **Drinking Water:** Not reported Closed Under: Not reported

No Drinking Wells: 0 No Buildings: 0 Vapor Barrier: 0 St Louis Mo: 0 Special Well Area: 0 No Excavation: 0 Comments: Not reported

Tank Compartment:

Tank Compartment PK: 31630 31630 Tank PK: Compartment No: Compartment Status: Removed Compartment Temp Verified Dt: Not reported Capacity: 6000 Pipe Installation Dt: Not reported

Pipe System: 0 Pipe Material:

Pipe Material Other: Not reported

Direction Distance

EDR ID Number Elevation Site Database(s) **EPA ID Number**

DISTRICT 2 MAINTENANCE FACILITY (Continued)

Not reported Not reported

Pipe Double Wall: 0 Substance: Diesel Substance Other: Not reported Hazardous Substance: Not reported Case Number: Not reported

Mixture:

Date of Last Use: 12/21/1999

Spill Protection: 0 Tanks Use: 0

E18 **SHELL FOOD MART** AST A100342714

NW **3742 MAIN**

1/8-1/4 KANSAS CITY, MO 64111

0.232 mi.

1225 ft. Site 1 of 2 in cluster E

AST: Relative:

Facility ID: 5765 Higher

Pipe Protection:

Pipe Protection Dt:

Business Id: 504

Actual: Tax Id: Not reported 926 ft. 816-531-6622 Facility Telephone Number:

Status: Active Total # of dispensers: 24

Total # of cabinets: Total number of meters: 16

Bulk: Not reported Marina: Not reported Airport: Not reported Other: Not reported Off Road Diesel at Location: Not reported Not reported Total # of storage tanks:

E19 **MAIN STREET SHELL** UST U000750717 NW **3742 MAIN ST** N/A

1/8-1/4 KANSAS CITY, MO 64111

0.232 mi.

1225 ft. Site 2 of 2 in cluster E

UST: Relative:

Facility ID: ST0003090 Higher Region: KC

Actual: Lat/Long:

39.05854 / -94.58619 926 ft. Lat/Long (dms): Not reported Easting: 362758.626922 4324470.06752 Northing:

> Method Data Was Obtained: GPS, Carrier Phase, Static Mode (SA Off

Accuracy Of Geospatial Data:

Owner Of Geospatial Data: Hazardous Waste Program

Amount Of Deviation In Accuracy: 20.2 Deviation In Meters; Feet; Pdop; Score: Feet Geospatial Point Line Area Indicator: 001 WGS84 Geospatial Horizontal Reference Datum: Where Geospatial Data Collected On Site: TU

U000751554

N/A

Distance Elevation

Site Database(s) EPA ID Number

MAIN STREET SHELL (Continued)

U000750717

EDR ID Number

Geospatial Source Data Location: HWP
Geospatial Data Collected By: VEIT, C
Geospatial Elevation Method: Not reported
Geospatial Elevation Reference Datum: Not reported
Date Gis Data Collected: Not reported

Owner:

Owner ID: OW21009

Owner Name: SHABBI & LAILA ENT. LLC
Owner Address: 1601 NW US 50 HWY
Owner City,St,Zip: KINGSVILLE, MO 64061

Owner County Code: Not reported Owner Phone: 7868815

Mail Was Not Deliverable: No

Is Owner Active?: Yes
Date Registration Received: 7/10/2006

Date Registration Received:

Date Record Added: 8/8/2006

Date Record Edited: 1/29/2010

Name of Person Editing Record: CORBIN, M

Tank ID: 1
Tank Double Wall: 0

Tank Type: Below Ground

Tank Status: Curently in use

Meet 98 Update Requirements: Yes

Date Tank Installed: 1/1/1966 Tank Material: Steel

Other Type Of Tank Material: Not reported

Tank Internal Protection: No

Other Tank Internal Protection:

Tank Internal Protection Date:

Not reported

Tank External Protection:

Other Type Tank Extrn Protec:

Tank External Protec Date:

Not reported

Tank Fees Waived: No Expedite Closure On Tank?: No

Responsible Person Expediting Closure:
Temporary Status Verified Date:
Admin Fee 585:
Date Administratively Closed:
Not reported
Not reported
Not reported

Registration Fee 586: 75

Date Record Added: 6/30/1995

Date Record Edited: 1/29/2010

Person Adding/Editing Record: CORBIN, M

Amt Assessed By Current Cycle: 75
Amount Curently Due: 0

Date Of NFA Letter: Not reported

Is Tank Used For Emergency Generator: No

Date Closure Notice Received:

Date Of Aprroval Letter:

Firm Closing Tank:

Date Closure Report Received:

Registration End Date:

LockOut Flag:

Not reported

Not repor

Site Useage: Not reported

Direction Distance Elevation

Site Database(s) EPA ID Number

MAIN STREET SHELL (Continued)

U000750717

EDR ID Number

Risk Type: Not reported
Soil Type: Not reported
GW Flow: Not reported
Offsite Impact: Not reported
Free Product: Not reported
Drinking Water: Not reported
Closed Under: Not reported

No Drinking Wells: 0
No Buildings: 0
Vapor Barrier: 0
St Louis Mo: 0
Special Well Area: 0
No Excavation: 0
Comments: Not reported

Tank Compartment:

Tank Compartment PK: 7384
Tank PK: 7384
Compartment No: 1

Compartment Status: Curently in use
Compartment Temp Verified Dt: Not reported
Capacity: 10000
Pipe Installation Dt: 1/1/1966
Pipe System: 1
Pipe Material: 1

Pipe Material Other: Not reported

Pipe Protection: 4
Pipe Protection Dt: 2/9/1999
Pipe Double Wall: 0

Substance: Gasoline, Including Blends

Substance Other: Not reported Hazardous Substance: Not reported Case Number: Not reported

Mixture: 0

Date of Last Use: Not reported

Spill Protection: -1
Tanks Use: 0

Tank ID: 2
Tank Double Wall: 0

Tank Type: Below Ground

Tank Status: Curently in use

Meet 98 Update Requirements: Yes

Date Tank Installed: 1/1/1966 Tank Material: Steel

Other Type Of Tank Material: Not reported

Tank Internal Protection: No

Other Tank Internal Protection:

Tank Internal Protection Date:

Tank External Protection:

Other Type Tank Extrn Protec:

Tank External Protec Date:

Not reported

Tank Fees Waived: No Expedite Closure On Tank?: No

Distance Elevation

Site Database(s) EPA ID Number

CORBIN, M

MAIN STREET SHELL (Continued)

Person Adding/Editing Record:

U000750717

EDR ID Number

Responsible Person Expediting Closure:
Temporary Status Verified Date:
Admin Fee 585:
Date Administratively Closed:
Registration Fee 586:
Date Record Added:
Date Record Edited:
Not reported
Not reported
75
6/30/1995
1/29/2010

Amt Assessed By Current Cycle: 75
Amount Curently Due: 0

Date Of NFA Letter: Not reported

Is Tank Used For Emergency Generator: No

Date Closure Notice Received:

Date Of Aprroval Letter:

Firm Closing Tank:

Date Closure Report Received:

Registration End Date:

LockOut Flag:

Not reported

Not repor

Site Useage: Not reported Risk Type: Not reported Soil Type: Not reported GW Flow: Not reported Offsite Impact: Not reported Free Product: Not reported Not reported Drinking Water: Closed Under: Not reported

 No Drinking Wells:
 0

 No Buildings:
 0

 Vapor Barrier:
 0

 St Louis Mo:
 0

 Special Well Area:
 0

 No Excavation:
 0

 Comments:
 Not reported

Tank Compartment:

Tank Compartment PK: 7385
Tank PK: 7385
Compartment No: 1

Compartment Status: Curently in use
Compartment Temp Verified Dt: Not reported
Capacity: 8000
Pipe Installation Dt: 1/1/1966
Pipe System: 1
Pipe Material: 1

Pipe Material Other: Not reported

Pipe Protection: 4
Pipe Protection Dt: 2/9/1999

Pipe Double Wall: 0

Substance: Gasoline, Including Blends

Substance Other: Not reported Hazardous Substance: Not reported Case Number: Not reported

Mixture: 0

Date of Last Use: Not reported

Spill Protection: -1 Tanks Use: 0

Direction Distance Elevation

stance EDR ID Number evation Site Database(s) EPA ID Number

Yes

MAIN STREET SHELL (Continued)

U000750717

Tank ID: 3
Tank Double Wall: 0

Tank Type: Below Ground
Tank Status: Curently in use
Meet 98 Update Requirements:

Date Tank Installed: 1/1/1966 Tank Material: Steel

Other Type Of Tank Material: Not reported

Tank Internal Protection: No

Other Tank Internal Protection:

Tank Internal Protection:

Tank Internal Protection Date:

Tank External Protection:

Other Type Tank Extrn Protec:

Tank External Protec Date:

Date Tank Last Used:

Not reported

Tank Fees Waived: No Expedite Closure On Tank?: No

Responsible Person Expediting Closure:
Temporary Status Verified Date:
Admin Fee 585:
Date Administratively Closed:
Registration Fee 586:
Not reported
Not reported
75

Person Adding/Editing Record: 75

Registration Fee 586: 75

Date Record Added: 6/30/1995

Date Record Edited: 1/29/2010

Person Adding/Editing Record: CORBIN, M

Amt Assessed By Current Cycle: 75
Amount Curently Due: 0

Date Of NFA Letter: Not reported

Is Tank Used For Emergency Generator: No

Date Closure Notice Received:

Date Of Aprroval Letter:

Firm Closing Tank:

Date Closure Report Received:

Registration End Date:

LockOut Flag:

Not reported

Not repor

Site Useage: Not reported Risk Type: Not reported Soil Type: Not reported GW Flow: Not reported Offsite Impact: Not reported Free Product: Not reported Drinking Water: Not reported Not reported Closed Under:

 No Drinking Wells:
 0

 No Buildings:
 0

 Vapor Barrier:
 0

 St Louis Mo:
 0

 Special Well Area:
 0

 No Excavation:
 0

Comments: Not reported

Tank Compartment:

Tank Compartment PK: 7386
Tank PK: 7386
Compartment No: 1

Compartment Status: Curently in use Compartment Temp Verified Dt: Not reported

Direction Distance

EDR ID Number Elevation Site Database(s) **EPA ID Number**

MAIN STREET SHELL (Continued)

U000750717

Capacity: 4000 1/1/1966 Pipe Installation Dt: Pipe System: 1 Pipe Material:

Pipe Material Other: Not reported

Pipe Protection:

Pipe Protection Dt: 2/9/1999 Pipe Double Wall:

Substance: Gasoline, Including Blends

Substance Other: Not reported Not reported Hazardous Substance: Not reported Case Number:

Mixture:

Date of Last Use: Not reported

Spill Protection: Tanks Use: 0

D20 KANSAS CITY PARKS DIST 2 MAINTEN CITY OF

1010786288 RCRA-NonGen MOR000024695

SE 3915 GILLHAM RD 1/8-1/4 KANSAS CITY, MO 64109

0.233 mi.

1228 ft. Site 2 of 2 in cluster D

RCRA-NonGen: Relative:

Date form received by agency: 07/19/2007 Lower

Facility name: KANSAS CITY PARKS DIST 2 MAINTEN CITY OF

Actual: Facility address: 3915 GILLHAM RD

869 ft.

KANSAS CITY, MO 64110

MOR000024695 EPA ID:

Mailing address: E 63RD ST

KANSAS CITY, MO 64130 RICHARD ENFIELD Contact: Contact address: 4600 E 63RD ST

KANSAS CITY, MO 64130

Contact country: US

Contact telephone: (816) 513-7615 Contact email: Not reported

EPA Region: 07

Classification: Non-Generator

Description: Handler: Non-Generators do not presently generate hazardous waste

Owner/Operator Summary:

CITY OF KANSAS CITY PARKS & REC Owner/operator name:

Owner/operator address: 4140 E 12TH ST

KANSAS CITY, MO 64106

Owner/operator country: US

(816) 513-7615 Owner/operator telephone: Legal status: Municipal Owner/Operator Type: Owner Owner/Op start date: 01/01/0001 Owner/Op end date: Not reported

CITY OF KANSAS CITY PARKS & RECREATION Owner/operator name:

Owner/operator address: 414 E 12TH ST

KANSAS CITY, MO 64106

US Owner/operator country:

Direction Distance

Elevation Site Database(s) **EPA ID Number**

KANSAS CITY PARKS DIST 2 MAINTEN CITY OF (Continued)

1010786288

EDR ID Number

(816) 513-7615 Owner/operator telephone: Legal status: Municipal Owner/Operator Type: Operator Owner/Op start date: 02/21/2003 Owner/Op end date: Not reported

Handler Activities Summary:

U.S. importer of hazardous waste: No Mixed waste (haz. and radioactive): No Recycler of hazardous waste: No Transporter of hazardous waste: No Treater, storer or disposer of HW: Nο Underground injection activity: No On-site burner exemption: No Furnace exemption: No Used oil fuel burner: No Used oil processor: No User oil refiner: No Used oil fuel marketer to burner: No Used oil Specification marketer: No Used oil transfer facility: No Used oil transporter: No

Off-site waste receiver: Commercial status unknown

Historical Generators:

Date form received by agency: 11/21/2005

Facility name: KANSAS CITY PARKS DIST 2 MAINTEN CITY OF

Classification: **Small Quantity Generator**

Date form received by agency: 02/21/2003

Facility name: KANSAS CITY PARKS DIST 2 MAINTEN CITY OF Site name: KC PARKS DIST 2 MAINTENANCE CITY OF

Classification: Not a generator, verified

Date form received by agency: 10/03/2000

KANSAS CITY PARKS DIST 2 MAINTEN CITY OF Facility name: Site name: KC PARKS DIST 2 MAINTENANCE CITY OF

Classification: **Small Quantity Generator**

Date form received by agency: 08/04/1998

KANSAS CITY PARKS DIST 2 MAINTEN CITY OF Facility name: Site name: KC PARKS DIST 2 MAINTENANCE CITY OF

Classification: Not a generator, verified

Violation Status: No violations found

90 MINUTE DRYCLEANERS **DRYCLEANERS** F21 S106875779 SW

3951 MAIN AIRS N/A

1/8-1/4 KANSAS CITY, MO 64111

0.243 mi.

Site 1 of 2 in cluster F 1281 ft.

DRYCLEANERS: Relative:

Plant Number: 095-2136 Higher DC Number: 00003

Actual: 816-753-0497 Facility Phone: 948 ft. Facility Contact: Charles J Jefferson

Site NA: False

Direction Distance

Elevation Site Database(s) **EPA ID Number**

90 MINUTE DRYCLEANERS (Continued)

S106875779

EDR ID Number

Dry Store: False Facility Status: Active DC Plant: True Supplier: False Chlorinated: True Non Chlorinated: False

AIRS:

Facility Id: AP0000952136 Start Review Date: 4/5/2004 Completion Date: 7/6/2005 Permit No: OP

StepName: AP: Amendment Approved

PermName: AOP: Basic Operating Permit Renewal

Program Reference Id: AP200404023 SA Description: Not reported 3951 Main Locatorx: Received Submittal Date: 4/5/2004 Permit Expires Date: 4/4/2009

Kansas City Air Quality Section Cont Name:

Consulting Firm: Charles Jefferson

FIPS Plant: 952136 Description: General OP - Dry Cleaner

AP0000952136 Facility Id: Start Review Date: 5/10/1999 Completion Date: 7/21/1999 Permit No: OP

StepName: AP: Permit Issued PermName: AOP: Local Issued OP

Program Reference Id: EX199905051 SA Description: Not reported Locatorx: 3951 Main Received Submittal Date: 5/10/1999 Permit Expires Date: Not reported

Kansas City Air Quality Section Cont Name:

Consulting Firm: Charles Jefferson

952136 FIPS Plant: General OP-dry cleaner Description:

F22 90 MINUTE DRY CLEANERS SW **3951 MAIN STREET** 1/8-1/4 KANSAS CITY, MO 64111

0.243 mi.

1281 ft. Site 2 of 2 in cluster F

RCRA-SQG: Relative:

Date form received by agency: 10/12/1989 Higher

90 MINUTE DRY CLEANERS Facility name:

Actual: Facility address: **3951 MAIN ST** 948 ft.

KANSAS CITY, MO 64111 EPA ID:

MOD985771047

Mailing address: MAIN ST

KANSAS CITY, MO 64111

Contact: JOANN THOMPSON Contact address: **3951 MAIN ST**

KANSAS CITY, MO 64111

1000300317

MOD985771047

RCRA-SQG

FINDS

Direction Distance

Elevation Site Database(s) EPA ID Number

90 MINUTE DRY CLEANERS (Continued)

1000300317

EDR ID Number

Contact country: US

Contact telephone: (816) 753-0497 Contact email: Not reported

EPA Region: 07

Land type: Facility is not located on Indian land. Additional information is not known.

Classification: Small Small Quantity Generator

Description: Handler: generates more than 100 and less than 1000 kg of hazardous

waste during any calendar month and accumulates less than 6000 kg of hazardous waste at any time; or generates 100 kg or less of hazardous waste during any calendar month, and accumulates more than 1000 kg of

hazardous waste at any time

Owner/Operator Summary:

Owner/operator name: CHARLES J JEFFERSON

Owner/operator address: Not reported

Not reported

Owner/operator country:

Owner/operator telephone:

Legal status:

Owner/Operator Type:

Owner

Owner/Op start date:

Owner/Op end date:

Not reported

Not reported

Not reported

Handler Activities Summary:

U.S. importer of hazardous waste: Nο Unknown Mixed waste (haz. and radioactive): Recycler of hazardous waste: No Transporter of hazardous waste: No Treater, storer or disposer of HW: No Underground injection activity: Nο On-site burner exemption: No Furnace exemption: No Used oil fuel burner: No Used oil processor: No User oil refiner: No Used oil fuel marketer to burner: No Used oil Specification marketer: No Used oil transfer facility: No

Off-site waste receiver: Verified to be non-commercial

No

Hazardous Waste Summary:

Used oil transporter:

Waste code: F002

Waste name: THE FOLLOWING SPENT HALOGENATED SOLVENTS: TETRACHLOROETHYLENE,

METHYLENE CHLORIDE, TRICHLOROETHYLENE, 1,1,1-TRICHLOROETHANE,

CHLOROBENZENE, 1,1,2-TRICHLORO-1,2,2-TRIFLUOROETHANE, ORTHO-DICHLOROBENZENE, TRICHLOROFLUOROMETHANE, AND

1,1,2-TRICHLOROETHANE; ALL SPENT SOLVENT MIXTURES/BLENDS CONTAINING, BEFORE USE, A TOTAL OF TEN PERCENT OR MORE (BY VOLUME) OF ONE OR MORE OF THE ABOVE HALOGENATED SOLVENTS OR THOSE LISTED IN F001, F004, OR F005, AND STILL BOTTOMS FROM THE RECOVERY OF THESE SPENT SOLVENTS AND

SPENT SOLVENT MIXTURES.

Facility Has Received Notices of Violations:

Regulation violated:

Not reported

Direction Distance Elevation

ion Site Database(s) EPA ID Number

90 MINUTE DRY CLEANERS (Continued)

1000300317

EDR ID Number

Area of violation: State Statute or Regulation

Date violation determined: 02/10/2009
Date achieved compliance: Not reported Violation lead agency: State

Enforcement action: NOTICE OF DETERMINATION

Enforcement action date: 02/10/2009
Enf. disposition status: Not reported
Enf. disp. status date: Not reported
Enforcement lead agency: State
Proposed penalty amount: Not reported
Paid penalty amount: Not reported
Not reported

Evaluation Action Summary:

Evaluation date: 02/10/2009

Evaluation: NON-FINANCIAL RECORD REVIEW

Area of violation: State Statute or Regulation

Date achieved compliance: Not reported Evaluation lead agency: State

Evaluation date: 08/27/2007

Evaluation: COMPLIANCE EVALUATION INSPECTION ON-SITE

Area of violation: Not reported Date achieved compliance: Not reported Evaluation lead agency: State

Evaluation date: 06/01/2006

Evaluation: COMPLIANCE ASSISTANCE VISIT

Area of violation: Not reported Date achieved compliance: Not reported Evaluation lead agency: State

FINDS:

Registry ID: 110009414311

Environmental Interest/Information System

AFS (Aerometric Information Retrieval System (AIRS) Facility Subsystem) replaces the former Compliance Data System (CDS), the National Emission Data System (NEDS), and the Storage and Retrieval of Aerometric Data (SAROAD). AIRS is the national repository for information concerning airborne pollution in the United States. AFS is used to track emissions and compliance data from industrial plants. AFS data are utilized by states to prepare State Implementation Plans to comply with regulatory programs and by EPA as an input for the estimation of total national emissions. AFS is undergoing a major redesign to support facility operating permits required under Title V of the Clean Air Act.

The NEI (National Emissions Inventory) database contains information on stationary and mobile sources that emit criteria air pollutants and their precursors, as well as hazardous air pollutants (HAPs).

The MO-DNR (Missouri Department of Natural Resources) program involves a Resource Assessment and Monitoring Program, biological criteria development, monitoring of targeted sites to determine compliance with the designated use of aquatic life protection in the standards,

Direction Distance

Elevation Site Database(s) EPA ID Number

90 MINUTE DRY CLEANERS (Continued)

1000300317

EDR ID Number

monitoring for 303(3) purposes, and the development of a stream classification framework.

RCRAInfo is a national information system that supports the Resource Conservation and Recovery Act (RCRA) program through the tracking of events and activities related to facilities that generate, transport, and treat, store, or dispose of hazardous waste. RCRAInfo allows RCRA program staff to track the notification, permit, compliance, and corrective action activities required under RCRA.

G23 WESTPORT CLEANERS DRYCLEANERS S106876176
WSW 20 WESTPORT RD AIRS N/A

1/8-1/4 0.243 mi.

1284 ft. Site 1 of 2 in cluster G

Relative: Higher

Actual:

951 ft.

DRYCLEANERS:

KANSAS CITY, MO 64110

Plant Number: 095-2121
DC Number: 00514
Facility Phone: 816-561-0311
Facility Contact: Joe M Sansone

Site NA: False
Dry Store: False
Facility Status: Active
DC Plant: True
Supplier: False
Chlorinated: True
Non Chlorinated: False

AIRS:

 Facility Id:
 AP0000952121

 Start Review Date:
 9/9/2004

 Completion Date:
 11/30/2004

 Permit No:
 OP

StepName: AP: Received Basic OP Issued
PermName: AOP: Basic Operating Permit Renewal

Program Reference Id: AP200409043
SA Description: Not reported
Locatorx: 20 WESTPORT RD

Received Submittal Date: 9/9/2004 Permit Expires Date: 9/9/2009

Cont Name: Kansas City Air Quality Section

Consulting Firm: Joe Sansone FIPS Plant: 952121
Description: General OP - Dry Cleaner

 Facility Id:
 AP0000952121

 Start Review Date:
 5/5/1999

 Completion Date:
 7/12/2004

 Permit No:
 OP

StepName: AP: Closed out, per policy
PermName: AOP: Basic Operating Permit

Program Reference Id: EX199908097
SA Description: Not reported
Locatorx: 20 WESTPORT RD

Received Submittal Date: 5/5/1999

Direction Distance

EDR ID Number Elevation Site **EPA ID Number** Database(s)

WESTPORT CLEANERS (Continued)

S106876176

1000136365

MOD173698036

FINDS

Permit Expires Date: 5/4/2004 Cont Name: Stevens, Jeffrey Consulting Firm: Not reported FIPS Plant: 952121 Description: Drycleaner - Basic

G24 **WESTPORT CLEANERS** RCRA-CESQG

WSW 20 WESTPORT ROAD 1/8-1/4 KANSAS CITY, MO 64110

0.243 mi.

1284 ft. Site 2 of 2 in cluster G

Relative:

RCRA-CESQG:

Date form received by agency: 05/04/2006 Higher

WESTPORT CLEANERS Facility name: Actual: Facility address: 20 WESTPORT RD 951 ft. KANSAS CITY, MO 64111

> EPA ID: MOD173698036

Mailing address: WESTPORT RD

KANSAS CITY, MO 64111

JOE SANSONE Contact: Contact address: 20 WESTPORT RD

KANSAS CITY, MO 64111

Contact country:

Contact telephone: (816) 561-0311 Contact email: Not reported

EPA Region:

Classification: Conditionally Exempt Small Quantity Generator

Handler: generates 100 kg or less of hazardous waste per calendar Description:

month, and accumulates 1000 kg or less of hazardous waste at any time; or generates 1 kg or less of acutely hazardous waste per calendar month, and accumulates at any time: 1 kg or less of acutely hazardous waste; or 100 kg or less of any residue or contaminated soil, waste or other debris resulting from the cleanup of a spill, into or on any land or water, of acutely hazardous waste; or generates 100 kg or less of any residue or contaminated soil, waste or other debris resulting from the cleanup of a spill, into or on any land or water, of acutely hazardous waste during any calendar month, and accumulates at any time: 1 kg or less of acutely hazardous waste; or 100 kg or less of any residue or contaminated soil, waste or other debris resulting from the cleanup of a spill, into or on any land or water, of acutely

hazardous waste

Handler Activities Summary:

U.S. importer of hazardous waste: No Mixed waste (haz. and radioactive): No Recycler of hazardous waste: No Transporter of hazardous waste: No Treater, storer or disposer of HW: No Underground injection activity: No On-site burner exemption: No Furnace exemption: No Used oil fuel burner: No Used oil processor: No User oil refiner: No Used oil fuel marketer to burner: No Used oil Specification marketer: Nο Map ID MAP FINDINGS
Direction

Elevation Site

Distance

Site Database(s) EPA ID Number

WESTPORT CLEANERS (Continued)

1000136365

EDR ID Number

Used oil transfer facility: No Used oil transporter: No

Off-site waste receiver: Commercial status unknown

Historical Generators:

Date form received by agency: 02/04/2005

Facility name: WESTPORT CLEANERS
Classification: Small Quantity Generator

Date form received by agency: 07/21/1988

Facility name: WESTPORT CLEANERS
Site name: NEW WESTPORT CLEANERS
Classification: Small Quantity Generator

Hazardous Waste Summary:

Waste code: D039

Waste name: TETRACHLOROETHYLENE

Waste code: F002

Waste name: THE FOLLOWING SPENT HALOGENATED SOLVENTS: TETRACHLOROETHYLENE,

METHYLENE CHLORIDE, TRICHLOROETHYLENE, 1,1,1-TRICHLOROETHANE,

CHLOROBENZENE, 1,1,2-TRICHLORO-1,2,2-TRIFLUOROETHANE, ORTHO-DICHLOROBENZENE, TRICHLOROFLUOROMETHANE, AND

1,1,2-TRICHLOROETHANE; ALL SPENT SOLVENT MIXTURES/BLENDS CONTAINING, BEFORE USE, A TOTAL OF TEN PERCENT OR MORE (BY VOLUME) OF ONE OR MORE OF THE ABOVE HALOGENATED SOLVENTS OR THOSE LISTED IN F001, F004, OR F005, AND STILL BOTTOMS FROM THE RECOVERY OF THESE SPENT SOLVENTS AND

SPENT SOLVENT MIXTURES.

Violation Status: No violations found

FINDS:

Registry ID: 110001466075

Environmental Interest/Information System

AFS (Aerometric Information Retrieval System (AIRS) Facility Subsystem) replaces the former Compliance Data System (CDS), the National Emission Data System (NEDS), and the Storage and Retrieval of Aerometric Data (SAROAD). AIRS is the national repository for information concerning airborne pollution in the United States. AFS is used to track emissions and compliance data from industrial plants. AFS data are utilized by states to prepare State Implementation Plans to comply with regulatory programs and by EPA as an input for the estimation of total national emissions. AFS is undergoing a major redesign to support facility operating permits required under Title V of the Clean Air Act.

The NEI (National Emissions Inventory) database contains information on stationary and mobile sources that emit criteria air pollutants and their precursors, as well as hazardous air pollutants (HAPs).

The MO-DNR (Missouri Department of Natural Resources) program involves a Resource Assessment and Monitoring Program, biological criteria development, monitoring of targeted sites to determine compliance with the designated use of aquatic life protection in the standards, monitoring for 303(3) purposes, and the development of a stream

Direction Distance

Elevation Site Database(s) **EPA ID Number**

WESTPORT CLEANERS (Continued)

1000136365

EDR ID Number

classification framework.

RCRAInfo is a national information system that supports the Resource Conservation and Recovery Act (RCRA) program through the tracking of events and activities related to facilities that generate, transport, and treat, store, or dispose of hazardous waste. RCRAInfo allows RCRA program staff to track the notification, permit, compliance, and corrective action activities required under RCRA.

FORMER UST SITE (RUDY LANGER PROPERTY) 25

LUST U003980828 UST N/A

NNW **3626 MAIN**

1/4-1/2 KANSAS CITY, MO 64111

0.339 mi. 1791 ft.

LUST: Relative: Higher

Facility ID: ST5800292

Region: KC - Kansas City Regional Office

Actual: Spill Number: Not reported 924 ft. Release Date: Not reported

> Release Type: UNDERGROUND STORAGE TANK

Source: Media Affected: SOIL Date Cleanup Started: 07/18/2000 07/18/2000 Date Cleanup Finished: Expedite: No

Active: No Date Of NFA Letter From DNR: 07/19/2000 Date Record Meets Archive Criteria: Not reported

Remediation ID: R006798 Funding Agency:

Rank: Not reported Emergeny Response Date: Not reported **Emergency Cleanup Start:** Not reported Referred To DGLS for Investigation: Not reported Contractor Performing Clean Up: 86 Phase I Remediation Techniques: RBCA NFA: 0

Project Manager: 8 Next Correspondence/Update With Fac: Not reported Date Added: 05/12/2000 04/22/2002 Date Record Edited: Person Adding Or Editing Record: HUTSON, F

Facility Sent To State Archive: Yes Date Remediation Unit Closed The File:

Not reported

Site Affectd By Funding Level From PSTIF: No Lust 2a Flag:

Lust 2a Flag Date: 09/30/2003

Lust 2b Flag:

Lust 2b Flag Date: Not reported

Lust 3a Flag:

Lust 3a Flag Date: 09/30/2003

Lust 3b Flag:

Lust 3b Flag Date: Not reported

Lust 4 Flag:

Lust 4 Flag Date: Not reported Lat/Long (dms): Not reported Map ID MAP FINDINGS
Direction

Distance Elevation Site

Site Database(s) EPA ID Number

FORMER UST SITE (RUDY LANGER PROPERTY) (Continued)

U003980828

EDR ID Number

General Comments: Request additional sampling to verify presence or absence of

contamination. 7-18-2000, DL reviewed site assessment. Issued NFA.

UST:

Facility ID: ST5800292 Region: KC

Lat/Long: 39.061528565 / -94.585870525

Lat/Long (dms):

Easting:
Not reported
362792.056524
Northing:
4324801.25927
Method Data Was Obtained:
Street Centerline

Accuracy Of Geospatial Data: 8

Owner Of Geospatial Data: Hazardous Waste Program

Amount Of Deviation In Accuracy:

Deviation In Meters; Feet; Pdop; Score:

Geospatial Point Line Area Indicator:

Geospatial Horizontal Reference Datum:

Where Geospatial Data Collected On Site:

Geospatial Source Data Location:

Geospatial Data Collected By:

ROBERTS, J

Geospatial Elevation Method:
Geospatial Elevation Reference Datum:
Date Gis Data Collected:

Not reported
Not reported
1/15/2004

Owner:

Owner ID: Not reported
Owner Name: Not reported
Owner Address: Not reported
Owner City,St,Zip: Not reported
Owner County Code: Not reported
Owner Phone: Not reported

Mail Was Not Deliverable: Not reported

Is Owner Active?: Not reported

Date Registration Received: Not reported

Date Record Added: Not reported

Date Record Edited: Not reported

Name of Person Editing Record: Not reported

Tank ID: Not reported
Tank Double Wall: Not reported
Tank Type: Not reported
Tank Status: Not reported

Meet 98 Update Requirements: Not reported

Date Tank Installed: Not reported Tank Material: Not reported

Other Type Of Tank Material: Not reported Tank Internal Protection: Not reported Other Tank Internal Protection: Not reported Tank Internal Protection Date: Not reported Tank External Protection: Not reported Other Type Tank Extrn Protec: Not reported Tank External Protec Date: Not reported Date Tank Last Used: Not reported Date Tank Permanently Closed/ Removed: Not reported Tank Fees Waived: Not reported Expedite Closure On Tank?: Not reported

Direction Distance

Elevation Site Database(s) EPA ID Number

FORMER UST SITE (RUDY LANGER PROPERTY) (Continued)

U003980828

EDR ID Number

Responsible Person Expediting Closure: Not reported Temporary Status Verified Date: Not reported Admin Fee 585: Not reported Date Administratively Closed: Not reported Registration Fee 586: Not reported Date Record Added: Not reported Date Record Edited: Not reported Person Adding/Editing Record: Not reported Amt Assessed By Current Cycle: Not reported Amount Curently Due: Not reported Date Of NFA Letter: Not reported Is Tank Used For Emergency Generator: Not reported Date Closure Notice Received: Not reported Date Of Aprroval Letter: Not reported Firm Closing Tank: Not reported Date Closure Report Received: Not reported Registration End Date: Not reported LockOut Flag: Not reported Site Useage: Not reported Risk Type: Not reported Soil Type: Not reported GW Flow: Not reported Offsite Impact: Not reported Free Product: Not reported **Drinking Water:** Not reported Closed Under: Not reported No Drinking Wells: Not reported No Buildings: Not reported Vapor Barrier: Not reported St Louis Mo: Not reported Special Well Area: Not reported No Excavation: Not reported

Comments: Not reported

ST PAUL'S EPISCOPAL DAY SCHOOL

SSW 4043 MAIN

1/4-1/2 KANSAS CITY, MO 64111

0.361 mi. 1909 ft.

26

Relative: LUST:

Higher Facility ID:

Region: KC - Kansas City Regional Office

Actual: Spill Number: Not reported 929 ft. Release Date: 03/31/1993

Release Type: UNDERGROUND STORAGE TANK

ST5800545

Source: Not reported
Media Affected: Not reported
Date Cleanup Started: 03/31/1993
Date Cleanup Finished: 05/26/1993
Expedite: No
Active: No

Date Of NFA Letter From DNR:Not reportedDate Record Meets Archive Criteria:Not reportedRemediation ID:R003862Funding Agency:1

Rank: Not reported Emergeny Response Date: Not reported LUST

UST

U003981013

N/A

Direction Distance Elevation

Site Database(s) EPA ID Number

ST PAUL'S EPISCOPAL DAY SCHOOL (Continued)

U003981013

EDR ID Number

Emergency Cleanup Start:

Referred To DGLS for Investigation:

Contractor Performing Clean Up:

Remediation Techniques:

RBCA NEA:

Not reported

Not reported

Excavation

RBCA NFA: 0
Project Manager: L

Next Correspondence/Update With Fac:
Date Added:
Date Record Edited:
Person Adding Or Editing Record:
Not reported
Not reported
Not reported

Facility Sent To State Archive: Yes

Date Remediation Unit Closed The File: Not reported

Site Affectd By Funding Level From PSTIF: No Lust 2a Flag: -1

Lust 2a Flag Date: 09/30/2003

Lust 2b Flag: 0

Lust 2b Flag Date: Not reported

Lust 3a Flag: -1

Lust 3a Flag Date: 09/30/2003

Lust 3b Flag: 0

Lust 3b Flag Date: Not reported

Lust 4 Flag: 0

Lust 4 Flag Date: Not reported Lat/Long (dms): Not reported General Comments: Not reported

UST:

Facility ID: ST5800545

Region: KC

Lat/Long: 39.052553651 / -94.586442397

Lat/Long (dms):Not reportedEasting:362725.194178Northing:4323806.07754Method Data Was Obtained:Street Centerline

Accuracy Of Geospatial Data:

Owner Of Geospatial Data: Hazardous Waste Program

Amount Of Deviation In Accuracy: 82 Deviation In Meters; Feet; Pdop; Score: Score Geospatial Point Line Area Indicator: 001 NAD83 Geospatial Horizontal Reference Datum: Where Geospatial Data Collected On Site: Not reported Geospatial Source Data Location: **HWP** Geospatial Data Collected By: ROBERTS, J Geospatial Elevation Method: Not reported Geospatial Elevation Refernce Datum: Not reported Date Gis Data Collected: 1/15/2004

Owner:

Owner ID: Not reported
Owner Name: Not reported
Owner Address: Not reported
Owner City,St,Zip: Not reported
Owner County Code: Not reported
Owner Phone: Not reported

Mail Was Not Deliverable: Not reported

Is Owner Active?: Not reported

Date Registration Received: Not reported

Direction Distance Elevation

Site Database(s) EPA ID Number

Not reported

Not reported

Not reported

Not reported Not reported

Not reported

Not reported

Not reported

Not reported

Not reported

ST PAUL'S EPISCOPAL DAY SCHOOL (Continued)

U003981013

EDR ID Number

Date Record Added: Not reported
Date Record Edited: Not reported

Name of Person Editing Record: Not reported

Tank ID: Not reported
Tank Double Wall: Not reported
Tank Type: Not reported
Tank Status: Not reported

Meet 98 Update Requirements: Not reported

Date Tank Installed: Not reported Tank Material: Not reported

Other Type Of Tank Material:

Tank Internal Protection: Not reported Other Tank Internal Protection: Not reported Tank Internal Protection Date: Not reported Tank External Protection: Not reported Other Type Tank Extrn Protec: Not reported Tank External Protec Date: Not reported Date Tank Last Used: Not reported Date Tank Permanently Closed/ Removed: Not reported Tank Fees Waived: Not reported Not reported Expedite Closure On Tank?: Responsible Person Expediting Closure: Not reported Temporary Status Verified Date: Not reported Admin Fee 585: Not reported Date Administratively Closed: Not reported Registration Fee 586: Not reported Date Record Added: Not reported Date Record Edited: Not reported Person Adding/Editing Record: Not reported Amt Assessed By Current Cycle: Not reported Amount Curently Due: Not reported Date Of NFA Letter: Not reported Not reported Is Tank Used For Emergency Generator: Not reported Date Closure Notice Received: Date Of Aprroval Letter: Not reported Firm Closing Tank: Not reported Date Closure Report Received: Not reported Registration End Date: Not reported Not reported LockOut Flag: Site Useage: Not reported Risk Type: Not reported Soil Type: Not reported GW Flow: Not reported Offsite Impact: Not reported

Comments: Not reported

Free Product:

Drinking Water:

No Drinking Wells: No Buildings:

Special Well Area:

No Excavation:

Closed Under:

Vapor Barrier:

St Louis Mo:

Direction Distance

Elevation Site Database(s) EPA ID Number

27 SHELL LUST U000749656 West 3786 BROADWAY UST N/A

1/4-1/2 KANSAS CITY, MO 64111

0.435 mi. 2296 ft.

Relative: LUST:

Higher Facility ID: ST0002015

Region: KC - Kansas City Regional Office

Actual: Spill Number: Not reported 967 ft. Release Date: Not reported

Release Type: UNDERGROUND STORAGE TANK

Source: 1

Media Affected: SOIL, GROUND WATER

Date Cleanup Started: 10/03/1995
Date Cleanup Finished: Not reported

Expedite: No Active: No

Date Of NFA Letter From DNR:12/23/2004Date Record Meets Archive Criteria:09/05/2007Remediation ID:R006132Funding Agency:1Rank:26

Emergeny Response Date:

Emergency Cleanup Start:

Referred To DGLS for Investigation:

Not reported

Not reported

3

Contractor Performing Clean Up: 317

Remediation Techniques: Monitoring, Natural Attenuation, Site Characterization

RBCA NFA: -1
Project Manager: M

Next Correspondence/Update With Fac: Not reported Date Added: 07/24/1998 Date Record Edited: 12/30/2004 Person Adding Or Editing Record: CHIBNALL, T

Facility Sent To State Archive: Yes

Date Remediation Unit Closed The File: Not reported

Site Affectd By Funding Level From PSTIF: No Lust 2a Flag: -1

Lust 2a Flag Date: 09/30/2003

Lust 2b Flag: 0

Lust 2b Flag Date: Not reported

Lust 3a Flag: -1

Lust 3a Flag Date: 03/31/2005

Lust 3b Flag: 0

Lust 3b Flag Date: Not reported

Lust 4 Flag: 0

Lust 4 Flag Date: Not reported Lat/Long (dms): Not reported

General Comments: 07/24/98 JLG review of 03/30/98 correspondence - GW & slight soil

contamination - requested current data 7/7/99 JLG review 04/19/99 letter - resent July 1998 letter requesting current data. 5/11/01 JLG rev. SC wkplan, approved. 4/22/01 JG approved site assessment plan 10/19/01 kk rev site assessment report dated July 27, 2001. Soil contamination (benzene 6.53 ppm) at MW-2. Req work plan to address. New address Clark Refining 3003 Butterfield Road #300 Oak Brook, IL 60503-9112 1/29/2002 MA app wp for additional investigation and four quarterly monitoring with modification to install a total of six soil

borings and convert them into mws where impacted soils are detected. 3/18/2002 MA app revised wp to install six mws, collect soil and gw

EDR ID Number

Direction Distance

EDR ID Number Elevation Site Database(s) **EPA ID Number**

SHELL (Continued) U000749656

> samples, and conduct quarterly monitoring for one year 8/1/02 MA rev SCR soil results indicate below cleanup levels, gw samples indicate contamination above cleanup levels in MW-2, and -7, req CAP to address soil and gw contamination in MW-2 and gwm program. 10/23/02 MA rev gwmr contaminated gw is present in MW2, and -7 only, will continue quarterly monitoring. 5/7/03 MA rev gwmr cont gw is present in MW(2, 7) will continue monitoring as approved. 7/25/03 MA rev gwmr, benzene is the only contaminant of concern found in MW(2, 7), plume is stable and continuing to decline, issued deferral on gwm until the new gw rule is issued. 7/16/04 MA rev Tier I RBCA report. Soil and gw contamination are limited to the property. The report is incomplete for several reasons. Requested collection of field data necessary to complete risk assessment and other information. 12/6/04 MA rev a Tier 1 RBCA report. The plume is confined to the site. No off-site impact. The area around the building footprint is not impacted. The max concentrations in soil do not exceed the Tier 1 RBTLs for on-site construction worker. Issued a NOFA letter. 12/23/04: NFR issued.

UST:

ST0002015 Facility ID:

Region: KC

Lat/Long: 39.05832 / -94.59088 Lat/Long (dms): Not reported 362352.3867 Easting: Northing: 4324452.74307

Method Data Was Obtained: GPS, Carrier Phase, Static Mode (SA Off

Accuracy Of Geospatial Data:

Owner Of Geospatial Data: Hazardous Waste Program

Amount Of Deviation In Accuracy: 12.9 Deviation In Meters; Feet; Pdop; Score: Feet Geospatial Point Line Area Indicator: 001 Geospatial Horizontal Reference Datum: WGS84 Where Geospatial Data Collected On Site: TU **KCRO** Geospatial Source Data Location: Geospatial Data Collected By:

CRAWSHAW, J Geospatial Elevation Method: Not reported Geospatial Elevation Refernce Datum: Not reported 3/26/2003 Date Gis Data Collected:

Owner:

Owner ID: OW06943

Owner Name: FLEMING PETROLEUM INC Owner Address: 4000 PARKVIEW DRIVE, PO BOX 1

Owner City, St, Zip: PITTSBURG, KS 66762

Owner County Code: 55 Owner Phone: 2313400

Mail Was Not Deliverable: No

Is Owner Active?: Yes

Date Registration Received: 1/29/1996

Date Record Added: 6/30/1995 Date Record Edited: 6/29/2005

PUCKETT, K Name of Person Editing Record:

Tank ID: 1 Tank Double Wall: 0

Direction Distance

Elevation Site Database(s) EPA ID Number

SHELL (Continued) U000749656

Tank Type: Below Ground Tank Status: Removed

Meet 98 Update Requirements: Yes

Date Tank Installed: 1/1/1968 Tank Material: Steel

Other Type Of Tank Material: Not reported

Tank Internal Protection: Yes

Other Tank Internal Protection: Not reported Tank Internal Protection Date: 11/15/1996 Tank External Protection: Present Other Type Tank Extrn Protec: Not reported Tank External Protec Date: Not reported 5/1/2006 Date Tank Last Used: Date Tank Permanently Closed/ Removed: 7/1/2006 Tank Fees Waived: No Expedite Closure On Tank?: No

Responsible Person Expediting Closure:

Temporary Status Verified Date:

Admin Fee 585:

Date Administratively Closed:

Not reported
Not reported
Not reported

Registration Fee 586: 75

Date Record Added: Not reported
Date Record Edited: 1/7/2009
Person Adding/Editing Record: MASCHLER, H.

Amt Assessed By Current Cycle: 75
Amount Curently Due: 0

Date Of NFA Letter: Not reported

Is Tank Used For Emergency Generator:

No
Date Closure Notice Received:

Date Of Aprroval Letter:

Firm Closing Tank:

Date Closure Report Received:

Date Closure Report Received:

Registration End Date:

LockOut Flag:

No

Site Useage: Not reported Not reported Risk Type: Soil Type: Not reported GW Flow: Not reported Offsite Impact: Not reported Free Product: Not reported Drinking Water: Not reported Closed Under: Not reported

 No Drinking Wells:
 0

 No Buildings:
 0

 Vapor Barrier:
 0

 St Louis Mo:
 0

 Special Well Area:
 0

 No Excavation:
 0

Comments: 09/27/06 - Sent letter requesting closure report. - LL Reviewed CR.

Now need: 1) Workplan for further characterization, 2) explanation whether "30 gallons of fluid was removed" was recovered product or

sludge/rinsate for disposal. MW 2/1/07

Tank Compartment:

Tank Compartment PK: 5044
Tank PK: 5044
Compartment No: 1

Compartment Status: Removed

EDR ID Number

Direction Distance

Elevation Site Database(s) **EPA ID Number**

SHELL (Continued) U000749656

Compartment Temp Verified Dt: Not reported 7500 Capacity: Pipe Installation Dt: 1/1/1993 Pipe System: 1 Pipe Material: 2

Pipe Material Other: Not reported Pipe Protection: Not reported Pipe Protection Dt: 1/1/1993

Pipe Double Wall:

Substance: Gasoline, Including Blends

Substance Other: Not reported Not reported Hazardous Substance: Case Number: Not reported

Mixture: Date of Last Use: 5/1/2006 Spill Protection: -1 Tanks Use: 0

Tank ID: 2 Tank Double Wall: 0

Tank Type: Below Ground Tank Status: Removed

Meet 98 Update Requirements: Yes

Date Tank Installed: 1/1/1968 Tank Material: Steel

Other Type Of Tank Material: Not reported Tank Internal Protection: Yes

Other Tank Internal Protection: Not reported Tank Internal Protection Date: 11/15/1996 Tank External Protection: Present Other Type Tank Extrn Protec: Not reported Tank External Protec Date: Not reported 5/1/2006 Date Tank Last Used: Date Tank Permanently Closed/ Removed: 7/1/2006 Tank Fees Waived: No Expedite Closure On Tank?: No

Responsible Person Expediting Closure: Not reported Temporary Status Verified Date: Not reported Admin Fee 585: Not reported Date Administratively Closed: Not reported

Registration Fee 586: 75

Date Record Added: Not reported 2/1/2007 Date Record Edited:

WASHBURN, M Person Adding/Editing Record:

Amt Assessed By Current Cycle: 75 Amount Curently Due:

Date Of NFA Letter: Not reported

Is Tank Used For Emergency Generator: No

Date Closure Notice Received: 2/14/2006 Date Of Aprroval Letter: 2/17/2006 Firm Closing Tank: Rick's Petro Svc. Date Closure Report Received: 1/8/2007 Registration End Date: 9/30/2010

LockOut Flag: No

Site Useage: Not reported **EDR ID Number**

Direction Distance Elevation

stance EDR ID Number evation Site Database(s) EPA ID Number

SHELL (Continued) U000749656

Risk Type: Not reported
Soil Type: Not reported
GW Flow: Not reported
Offsite Impact: Not reported
Free Product: Not reported
Drinking Water: Not reported
Closed Under: Not reported

 No Drinking Wells:
 0

 No Buildings:
 0

 Vapor Barrier:
 0

 St Louis Mo:
 0

 Special Well Area:
 0

 No Excavation:
 0

Comments: Reviewed CR. Now need: 1) Workplan for further characterization, 2)

explanation whether "30 gallons of fluid was removed" was recovered

product or sludge/rinsate for disposal. MW 2/1/07

Tank Compartment:

Tank Compartment PK: 5045
Tank PK: 5045
Compartment No: 1
Compartment Status: Removed
Compartment Temp Verified Dt: Not reported
Capacity: 7500

Capacity: 7500
Pipe Installation Dt: 1/1/1993
Pipe System: 1
Pipe Material: 2

Pipe Material Other:
Pipe Protection:
Not reported
Not reported
Not reported
Not reported
1/1/1993
Pipe Double Wall:
0

Substance: Gasoline, Including Blends

Substance Other: Not reported Hazardous Substance: Not reported Case Number: Not reported Mixture: 0
Date of Last Use: 5/1/2006
Spill Protection: -1

Spill Protection: -1
Tanks Use: 0

Tank ID: 3
Tank Double Wall: 0

Tank Type: Below Ground
Tank Status: Curently in use
Meet 98 Update Requirements: Yes

Date Tank Installed: 6/2/2006 Tank Material: Fiberglass

Other Type Of Tank Material: Not reported

Tank Internal Protection: No

Other Tank Internal Protection:

Tank Internal Protection Date:

Not reported Tank External Protection:

Other Type Tank Extrn Protec:

Tank External Protec Date:

Date Tank Last Used:

Not reported Not Permanently Closed/ Removed:

Not reported Not Removed:

Direction Distance

Elevation Site Database(s) EPA ID Number

MASCHLER, H.

SHELL (Continued) U000749656

Tank Fees Waived: No Expedite Closure On Tank?: No

Responsible Person Expediting Closure:
Temporary Status Verified Date:
Admin Fee 585:
Date Administratively Closed:
Registration Fee 586:
Date Record Added:
Date Record Edited:
Not reported
Not reported
8/25/2006
1/7/2009

Amt Assessed By Current Cycle: 60
Amount Curently Due: 0

Person Adding/Editing Record:

Date Of NFA Letter: Not reported

Is Tank Used For Emergency Generator: No

Date Closure Notice Received:
Date Of Aprroval Letter:
Not reported
Part Closing Tank:
Not reported
Not repor

Site Useage: Not reported Risk Type: Not reported Soil Type: Not reported GW Flow: Not reported Not reported Offsite Impact: Free Product: Not reported Drinking Water: Not reported Closed Under: Not reported

 No Drinking Wells:
 0

 No Buildings:
 0

 Vapor Barrier:
 0

 St Louis Mo:
 0

 Special Well Area:
 0

 No Excavation:
 0

 Comments:
 Not reported

Tank Compartment:

Tank Compartment PK: 5046
Tank PK: 5046
Compartment No: 1

Compartment Status: Curently in use
Compartment Temp Verified Dt: Not reported
Capacity: 12000
Pipe Installation Dt: 6/14/2006
Pipe System: 1
Pipe Material: 2

Pipe Material Other: Not reported Pipe Protection: Not reported Pipe Protection Dt: Not reported

Pipe Double Wall: 0

Substance: Gasoline, Including Blends

Substance Other: Not reported Hazardous Substance: Not reported Case Number: Not reported

Mixture: 0

Date of Last Use: Not reported

Spill Protection: -1
Tanks Use: 0

EDR ID Number

Direction Distance

EDR ID Number Elevation Site Database(s) **EPA ID Number**

SHELL (Continued) U000749656

Tank ID: 4 0 Tank Double Wall:

Tank Type: Below Ground Tank Status: Curently in use Meet 98 Update Requirements: Yes

Date Tank Installed: 6/2/2006 Tank Material: Fiberglass

Other Type Of Tank Material: Not reported

Tank Internal Protection: No

Other Tank Internal Protection: Not reported Tank Internal Protection Date: Not reported Not reported Tank External Protection: Other Type Tank Extrn Protec: Not reported Tank External Protec Date: Not reported Date Tank Last Used: Not reported Date Tank Permanently Closed/ Removed: Not reported

Tank Fees Waived: No Expedite Closure On Tank?: No

Responsible Person Expediting Closure: Not reported Temporary Status Verified Date: Not reported Admin Fee 585: Not reported Date Administratively Closed: Not reported Registration Fee 586: 60 Date Record Added: 8/25/2006 Date Record Edited: 1/7/2009 Person Adding/Editing Record: MASCHLER, H.

Amt Assessed By Current Cycle: 60 Amount Curently Due: 0

Date Of NFA Letter: Not reported

Is Tank Used For Emergency Generator: No

Date Closure Notice Received: Not reported Date Of Aprroval Letter: Not reported Firm Closing Tank: Not reported Date Closure Report Received: Not reported 9/30/2010 Registration End Date: LockOut Flag: No

Site Useage: Not reported Risk Type: Not reported Soil Type: Not reported GW Flow: Not reported Offsite Impact: Not reported Free Product: Not reported Drinking Water: Not reported Not reported Closed Under:

No Drinking Wells: 0 No Buildings: 0 Vapor Barrier: 0 St Louis Mo: 0 Special Well Area: 0 0 No Excavation:

Comments: Not reported

Tank Compartment:

Tank Compartment PK: 5047 Tank PK: 5047 Compartment No:

Compartment Status: Curently in use Compartment Temp Verified Dt: Not reported

MAP FINDINGS Map ID Direction

Distance

Elevation Site Database(s) **EPA ID Number**

SHELL (Continued) U000749656

Capacity: 6000 6/14/2006 Pipe Installation Dt: Pipe System: 1 Pipe Material: 2

Pipe Material Other: Not reported Not reported Pipe Protection: Not reported Pipe Protection Dt:

Pipe Double Wall:

Substance: Gasoline, Including Blends

Substance Other: Not reported Hazardous Substance: Not reported Not reported Case Number:

Mixture:

Date of Last Use: Not reported

Spill Protection: Tanks Use: 0

Tank ID: 5 Tank Double Wall: O

Tank Type: **Below Ground** Tank Status: Removed Meet 98 Update Requirements:

Date Tank Installed: Not reported

Tank Material: Steel

Other Type Of Tank Material: Not reported Tank Internal Protection: Not reported Other Tank Internal Protection: Not reported Not reported Tank Internal Protection Date: Tank External Protection: Not reported Other Type Tank Extrn Protec: Not reported Tank External Protec Date: Not reported Date Tank Last Used: Not reported Date Tank Permanently Closed/ Removed: 7/1/2006 Tank Fees Waived: No Expedite Closure On Tank?: No

No

Responsible Person Expediting Closure: Not reported Temporary Status Verified Date: Not reported Admin Fee 585: Not reported Date Administratively Closed: Not reported Registration Fee 586: Not reported Date Record Added: 1/31/2007 2/1/2007 Date Record Edited:

WASHBURN, M Person Adding/Editing Record:

Amt Assessed By Current Cycle:

Amount Curently Due: Not reported Date Of NFA Letter: Not reported

Is Tank Used For Emergency Generator: No

Date Closure Notice Received: Not reported Date Of Aprroval Letter: Not reported Firm Closing Tank: Rick's Petro Svc. Date Closure Report Received: 1/8/2007 Registration End Date: Not reported

LockOut Flag: No

Site Useage: Not reported Risk Type: Not reported **EDR ID Number**

Direction Distance Elevation

tance EDR ID Number vation Site Database(s) EPA ID Number

SHELL (Continued) U000749656

Soil Type: Not reported GW Flow: Not reported Offsite Impact: Not reported Free Product: Not reported Drinking Water: Not reported Closed Under: Not reported

No Drinking Wells: 0
No Buildings: 0
Vapor Barrier: 0
St Louis Mo: 0
Special Well Area: 0
No Excavation: 0

Comments: Tanks 5, 6, and 7 were discovered during closure activities on Tanks

1 and 2. These three tanks were found during construction of a new canopy. MW 1/31/07 Reviewed CR. Now need: 1) Workplan for further characterization, 2) explanation whether "30 gallons of fluid was removed" was recovered product or sludge/rinsate for disposal. MW

2/1/07

Tank Compartment:

Tank Compartment PK: 5048
Tank PK: 5048
Compartment No: 1
Compartment Status: Removed

Compartment Temp Verified Dt: Not reported Capacity: 6000 Pipe Installation Dt: Not reported Pipe System: Not reported Pipe Material: Not reported Pipe Material Other: Not reported Pipe Protection: Not reported Pipe Protection Dt: Not reported

Pipe Double Wall: 0

Substance: Gasoline, Including Blends

Substance Other:

Hazardous Substance:

Case Number:

Mixture:

Date of Last Use:

Not reported

Not reported

Not reported

Not reported

Not reported

Spill Protection: 0
Tanks Use: 0

Tank ID: 6
Tank Double Wall: 0

Tank Type: Below Ground
Tank Status: Removed
Meet 98 Update Requirements: No

Date Tank Installed: Not reported Tank Material: Steel

Other Type Of Tank Material:

Tank Internal Protection:

Other Tank Internal Protection:

Tank Internal Protection:

Tank Internal Protection Date:

Tank External Protection:

Other Type Tank Extrn Protec:

Tank External Protec Date:

Not reported

Not reported

Not reported

Direction Distance

EDR ID Number Elevation Site Database(s) **EPA ID Number**

SHELL (Continued) U000749656

Date Tank Last Used: Not reported Date Tank Permanently Closed/ Removed: 7/1/2006 Tank Fees Waived: No Expedite Closure On Tank?: No

Responsible Person Expediting Closure: Not reported Temporary Status Verified Date: Not reported Admin Fee 585: Not reported Date Administratively Closed: Not reported Registration Fee 586: Not reported Date Record Added: 1/31/2007 2/1/2007 Date Record Edited: WASHBURN, M Person Adding/Editing Record:

Amt Assessed By Current Cycle:

Amount Curently Due: Not reported Date Of NFA Letter: Not reported

Is Tank Used For Emergency Generator: No

Date Closure Notice Received: Not reported Date Of Aprroval Letter: Not reported Firm Closing Tank: Rick's Petro Svc.

Date Closure Report Received: 1/8/2007 Registration End Date: Not reported

LockOut Flag: No

Site Useage: Not reported Risk Type: Not reported Soil Type: Not reported GW Flow: Not reported Offsite Impact: Not reported Free Product: Not reported **Drinking Water:** Not reported Closed Under: Not reported

No Drinking Wells: n No Buildings: 0 Vapor Barrier: 0 St Louis Mo: 0 Special Well Area: 0 No Excavation:

Tanks 5, 6, and 7 were discovered during closure activities on Tanks Comments:

> 1 and 2. These three tanks were found during construction of a new canopy. MW 1/31/07 Reviewed CR. Now need: 1) Workplan for further characterization, 2) explanation whether "30 gallons of fluid was removed" was recovered product or sludge/rinsate for disposal. MW

2/1/07

Tank Compartment:

Tank Compartment PK: 5049 Tank PK: 5049 Compartment No:

Compartment Status: Removed Compartment Temp Verified Dt: Not reported Capacity: 8000 Pipe Installation Dt: Not reported Pipe System: Not reported Pipe Material: Not reported Pipe Material Other: Not reported Pipe Protection: Not reported Pipe Protection Dt: Not reported

Pipe Double Wall:

Substance: Gasoline, Including Blends

Direction Distance

Elevation Site Database(s) EPA ID Number

SHELL (Continued) U000749656

Substance Other: Not reported Hazardous Substance: Not reported Case Number: Not reported

Mixture:

Date of Last Use: Not reported

Spill Protection: 0
Tanks Use: 0

Tank ID: 7
Tank Double Wall: 0

Tank Type: Below Ground
Tank Status: Removed
Meet 98 Update Requirements: No

Date Tank Installed: Not reported Tank Material: Steel

Other Type Of Tank Material: Not reported Tank Internal Protection: Not reported Other Tank Internal Protection: Not reported Tank Internal Protection Date: Not reported Tank External Protection: Not reported Other Type Tank Extrn Protec: Not reported Tank External Protec Date: Not reported Date Tank Last Used: Not reported Date Tank Permanently Closed/ Removed: 7/1/2006 Tank Fees Waived: No Expedite Closure On Tank?: No

Responsible Person Expediting Closure: Not reported Temporary Status Verified Date: Not reported Not reported Admin Fee 585: Date Administratively Closed: Not reported Registration Fee 586: Not reported Date Record Added: 1/31/2007 Date Record Edited: 2/1/2007 Person Adding/Editing Record: WASHBURN, M

Amt Assessed By Current Cycle: 0

Amount Curently Due: Not reported
Date Of NFA Letter: Not reported

Is Tank Used For Emergency Generator: No

Date Closure Notice Received:

Date Of Aprroval Letter:

Firm Closing Tank:

Not reported

Not reported

Rick's Petro Svc.

Date Closure Report Received: 1/8/2007
Registration End Date: Not reported
LockOut Flag: No

LockOut Flag:

Site Useage:

Risk Type:

Soil Type:

Offsite Impact:

Free Product:

Drinking Water:

Not reported

No Drinking Wells: 0
No Buildings: 0
Vapor Barrier: 0

Closed Under:

Direction Distance

Elevation Site Database(s) EPA ID Number

SHELL (Continued) U000749656

St Louis Mo: 0
Special Well Area: 0
No Excavation: 0

Comments: Tanks 5, 6, and 7 were discovered during closure activities on Tanks

1 and 2. These three tanks were found during construction of a new canopy. MW 1/31/07 Reviewed CR. Now need: 1) Workplan for further characterization, 2) explanation whether "30 gallons of fluid was removed" was recovered product or sludge/rinsate for disposal. MW

2/1/07

Tank Compartment:

Tank Compartment PK: 5050 Tank PK: 5050 Compartment No: Compartment Status: Removed Compartment Temp Verified Dt: Not reported Capacity: 10000 Pipe Installation Dt: Not reported Pipe System: Not reported Pipe Material: Not reported Pipe Material Other: Not reported Pipe Protection: Not reported Pipe Protection Dt: Not reported

Pipe Double Wall: 0

Substance: Gasoline, Including Blends

Substance Other: Not reported Hazardous Substance: Not reported Case Number: Not reported

Mixture: 0

Date of Last Use: Not reported

Spill Protection: 0
Tanks Use: 0

28 101 CAR WASH LUST U000282634 NNW 3537 MAIN UST N/A

1/4-1/2 KANSAS CITY, MO 64111

0.438 mi. 2314 ft.

Relative: LUST:

Higher Facility ID: ST0003196

Region: KC - Kansas City Regional Office
Actual: Spill Number: Not reported

944 ft. Release Date: 01/06/1992

Release Type: UNDERGROUND STORAGE TANK

Source: Not reported
Media Affected: SOIL
Date Cleanup Started: 01/06/1992
Date Cleanup Finished: 06/10/2008
Expedite: No
Active: No

Date Of NFA Letter From DNR:Not reportedDate Record Meets Archive Criteria:05/28/2009Remediation ID:R002872Funding Agency:3Rank:33

Emergeny Response Date: Not reported

Map ID MAP FINDINGS
Direction

Distance

Elevation Site Database(s) EPA ID Number

101 CAR WASH (Continued) U000282634

Emergency Cleanup Start:

Referred To DGLS for Investigation:

Contractor Performing Clean Up:

Remediation Techniques:

Not reported

Not reported

Excavation

RBCA NFA: 0
Project Manager: M

Next Correspondence/Update With Fac:
Date Added:
Date Record Edited:
Person Adding Or Editing Record:
Not reported
06/30/1995
06/12/2008
ANDERSON, T

Facility Sent To State Archive: Yes

Date Remediation Unit Closed The File: 06/10/2008

Site Affectd By Funding Level From PSTIF: No Lust 2a Flag: -1

Lust 2a Flag Date: 09/30/2008

Lust 2b Flag: 0

Lust 2b Flag Date: Not reported

Lust 3a Flag: -1

Lust 3a Flag Date: 09/30/2008

Lust 3b Flag: 0

Lust 3b Flag Date: Not reported

Lust 4 Flag: 0

Lust 4 Flag Date: Not reported Lat/Long (dms): Not reported

General Comments: 8/10/98 JP requested submittal of a closure report by September 30,

1998. 1/6/01 kk rev file. Closure report not submitted. Req closure report or SC work plan. 1/11/2002 MA sent a letter to Mr. Larry London requesting site status update, closure report, and work plan for site characterization. 2/25/2002 returned letter resend to Ms. Judith Paxton Rea 21 West 43rd street, Kansas City, MO 64111 5/28/03 MA rev file sent a LOW for failure to submit closure report, and a work plan for SC. Certified mail returned undelivered. 6/10/08 - TA: BTEX in soil samples collected during UST removal activities below DTLs or type 1, res, RBTLs. Domestic use pathway considered incomplete. No evidence off site impacts resulted from a release at the site. Recommended admin closure. 06/10/08 - Administratively

closed. - LL

UST:

Facility ID: ST0003196 Region: KC

Lat/Long: 39.063143194 / -94.585769539

Lat/Long (dms):

Easting:
Not reported
362803.920317
Northing:
4324980.30015
Method Data Was Obtained:
Street Centerline

Accuracy Of Geospatial Data: 8

Owner Of Geospatial Data: Hazardous Waste Program

Amount Of Deviation In Accuracy: 66 Deviation In Meters; Feet; Pdop; Score: Score Geospatial Point Line Area Indicator: 001 Geospatial Horizontal Reference Datum: NAD83 Where Geospatial Data Collected On Site: Not reported **HWP** Geospatial Source Data Location: Geospatial Data Collected By: ROBERTS, J Geospatial Elevation Method: Not reported Geospatial Elevation Refernce Datum: Not reported

Direction Distance

EDR ID Number Elevation Site Database(s) **EPA ID Number**

101 CAR WASH (Continued) U000282634

Date Gis Data Collected: 10/24/2002

Owner:

Owner ID: OW01924 Owner Name: 101 CAR WASH Owner Address: 3537 MAIN []

KANSAS CITY, MO 64111 Owner City, St, Zip:

Owner County Code: 95 Owner Phone: 7532121

Mail Was Not Deliverable: Yes

Is Owner Active?: No

Date Registration Received: Not reported

6/30/1995 Date Record Added: Date Record Edited: Not reported

Name of Person Editing Record: Not reported

Tank ID: 1 Tank Double Wall:

Tank Type: Below Ground Tank Status: Removed Meet 98 Update Requirements: Nο

Date Tank Installed: 1/1/1976 Tank Material: Steel

Other Type Of Tank Material: Not reported

Tank Internal Protection:

Other Tank Internal Protection: Not reported Not reported Tank Internal Protection Date: Tank External Protection: Present Other Type Tank Extrn Protec: Not reported Not reported Tank External Protec Date: 1/1/1981 Date Tank Last Used: Date Tank Permanently Closed/ Removed: Not reported

Tank Fees Waived: Yes Expedite Closure On Tank?: No

Responsible Person Expediting Closure: Not reported Temporary Status Verified Date: Not reported Admin Fee 585: Not reported Date Administratively Closed: Not reported

Registration Fee 586: Date Record Added: 6/30/1995 Date Record Edited: 5/28/1996 Person Adding/Editing Record: Not reported

Amt Assessed By Current Cycle: Amount Curently Due:

Date Of NFA Letter: Not reported

Is Tank Used For Emergency Generator: No Date Closure Notice Received: 3/28/1994 Not reported Date Of Aprroval Letter: C.S. EHINGER Firm Closing Tank: Date Closure Report Received: Not reported Registration End Date: Not reported

LockOut Flag: No

Site Useage: Not reported Risk Type: Not reported Soil Type: Not reported GW Flow: Not reported Offsite Impact: Not reported

Direction Distance

Elevation Site Database(s) EPA ID Number

101 CAR WASH (Continued) U000282634

Free Product: Not reported Drinking Water: Not reported Closed Under: Not reported

No Drinking Wells: 0
No Buildings: 0
Vapor Barrier: 0
St Louis Mo: 0
Special Well Area: 0
No Excavation: 0

Comments: 2-6000 GAL GAS, 1-2000 GAL DIESEL

Tank Compartment:

Tank Compartment PK: 7679 7679 Tank PK: Compartment No: Compartment Status: Removed Compartment Temp Verified Dt: Not reported Capacity: 10000 Pipe Installation Dt: Not reported Pipe System: Not reported Pipe Material:

Pipe Material Other: Not reported
Pipe Protection: Not reported
Pipe Protection Dt: Not reported

Pipe Double Wall: 0

Substance: Gasoline, Including Blends

Substance Other: Not reported Hazardous Substance: Not reported Case Number: Not reported

 Mixture:
 0

 Date of Last Use:
 1/1/1981

 Spill Protection:
 0

 Tanks Use:
 0

Tank ID: 2
Tank Double Wall: 0

Tank Type: Below Ground

Tank Status: Removed

Meet 98 Update Requirements: No

Date Tank Installed: 1/1/1976 Tank Material: Steel

Other Type Of Tank Material: Not reported

Tank Internal Protection: No

Other Tank Internal Protection:

Tank Internal Protection Date:

Not reported
Tank External Protection:

Other Type Tank Extrn Protec:

Tank External Protec Date:

Not reported
Not reported
Not reported
Date Tank Last Used:

Date Tank Permanently Closed/ Removed: Not reported

Tank Fees Waived: Yes Expedite Closure On Tank?: No

Responsible Person Expediting Closure:
Temporary Status Verified Date:
Admin Fee 585:
Date Administratively Closed:
Not reported
Not reported
Not reported

Direction Distance

Elevation Site Database(s) EPA ID Number

101 CAR WASH (Continued)

Registration Fee 586: 0
Date Record Added: 6/30/1995
Date Record Edited: 5/28/1996
Person Adding/Editing Record: Not reported

Amt Assessed By Current Cycle: 0
Amount Curently Due: 0

Date Of NFA Letter: Not reported

Is Tank Used For Emergency Generator: No
Date Closure Notice Received: 3/28/1994
Date Of Aprroval Letter: Not reported
Firm Closing Tank: C.S. EHINGER
Date Closure Report Received: Not reported
Registration End Date: Not reported

LockOut Flag: No

Site Useage: Not reported Risk Type: Not reported Soil Type: Not reported GW Flow: Not reported Offsite Impact: Not reported Free Product: Not reported Drinking Water: Not reported Closed Under: Not reported

No Drinking Wells: 0
No Buildings: 0
Vapor Barrier: 0
St Louis Mo: 0
Special Well Area: 0
No Excavation: 0

Comments: 2-6000 GAL GAS, 1-2000 GAL DIESEL

Tank Compartment:

Tank Compartment PK: 7680
Tank PK: 7680
Compartment No: 1

Compartment Status: Removed
Compartment Temp Verified Dt: Not reported
Capacity: 10000
Pipe Installation Dt: Not reported
Pipe System: Not reported

Pipe Material: 1
Pipe Material Other: Not reported
Pipe Protection: Not reported

Pipe Protection Dt: Not reported Pipe Double Wall: 0

Substance: Gasoline, Including Blends

Substance Other: Not reported Hazardous Substance: Not reported Case Number: Not reported

 Mixture:
 0

 Date of Last Use:
 1/1/1981

 Spill Protection:
 0

 Tanks Use:
 0

Tank ID: 3
Tank Double Wall: 0

Tank Type: Below Ground

EDR ID Number

U000282634

Direction Distance Elevation

Site Database(s) **EPA ID Number**

No

101 CAR WASH (Continued)

U000282634

EDR ID Number

Tank Status: Removed Meet 98 Update Requirements:

Date Tank Installed: 1/1/1976

Tank Material: Steel

Other Type Of Tank Material: Not reported

Tank Internal Protection:

Other Tank Internal Protection: Not reported Tank Internal Protection Date: Not reported Tank External Protection: Present Other Type Tank Extrn Protec: Not reported Tank External Protec Date: Not reported Date Tank Last Used: 1/1/1981 Date Tank Permanently Closed/ Removed: Not reported

Tank Fees Waived:

Expedite Closure On Tank?:

Responsible Person Expediting Closure: Not reported Temporary Status Verified Date: Not reported Admin Fee 585: Not reported Date Administratively Closed: Not reported

Registration Fee 586: 0

Date Record Added: 6/30/1995 Date Record Edited: 5/28/1996 Person Adding/Editing Record: Not reported

Amt Assessed By Current Cycle: Amount Curently Due: 0

Date Of NFA Letter: Not reported

Is Tank Used For Emergency Generator: No Date Closure Notice Received: 3/28/1994 Date Of Aprroval Letter: Not reported C.S. EHINGER Firm Closing Tank:

Date Closure Report Received: Not reported Registration End Date: Not reported

LockOut Flag: No

Site Useage: Not reported Risk Type: Not reported Soil Type: Not reported GW Flow: Not reported Offsite Impact: Not reported Free Product: Not reported Drinking Water: Not reported Closed Under: Not reported

No Drinking Wells: 0 No Buildings: 0 Vapor Barrier: 0 St Louis Mo: 0 Special Well Area: 0 No Excavation:

2-6000 GAL GAS, 1-2000 GAL DIESEL Comments:

Tank Compartment:

Tank Compartment PK: 7681 Tank PK: 7681 Compartment No: Compartment Status: Removed Compartment Temp Verified Dt: Not reported Capacity: 10000

Pipe Installation Dt: Not reported Pipe System: Not reported

Direction Distance

EDR ID Number Elevation Site Database(s) **EPA ID Number**

101 CAR WASH (Continued) U000282634

Pipe Material:

Pipe Material Other: Not reported Pipe Protection: Not reported Pipe Protection Dt: Not reported

Pipe Double Wall: Substance: Diesel Substance Other: Not reported Hazardous Substance: Not reported Case Number: Not reported

Mixture:

Date of Last Use: 1/1/1981 Spill Protection: 0 Tanks Use: 0

U002012023 29 **FORMER MERCHANTS BANK - CLOSED** LUST WNW **3756 BROADWAY UST** N/A

1/4-1/2 0.438 mi. 2315 ft.

LUST: Relative: ST0008916 Facility ID: Higher

KANSAS CITY, MO 64111

KC - Kansas City Regional Office Region:

Actual: Spill Number: 940818-1528-BJA 968 ft. Release Date: 03/01/1994

> Release Type: UNDERGROUND STORAGE TANK

Source: Not reported Not reported Media Affected: Date Cleanup Started: 08/15/1994 Date Cleanup Finished: Not reported

Expedite: No Active: No

Date Of NFA Letter From DNR: Not reported Date Record Meets Archive Criteria: Not reported Remediation ID: R004894

Funding Agency:

Rank: Not reported Not reported Emergeny Response Date: **Emergency Cleanup Start:** Not reported Referred To DGLS for Investigation: Not reported Contractor Performing Clean Up: Not reported Remediation Techniques: Excavation

RBCA NFA: 0 Project Manager:

Next Correspondence/Update With Fac: Not reported 06/30/1995 Date Added: Date Record Edited: Not reported Person Adding Or Editing Record: Not reported

Facility Sent To State Archive: Yes

Date Remediation Unit Closed The File: Not reported

Site Affectd By Funding Level From PSTIF: No Lust 2a Flag:

Lust 2a Flag Date: 09/30/2003

Lust 2b Flag:

Lust 2b Flag Date: Not reported Lust 3a Flag:

Lust 3a Flag Date: 09/30/2003 **SPILLS**

Direction Distance

EDR ID Number Elevation Site Database(s) **EPA ID Number**

FORMER MERCHANTS BANK - CLOSED (Continued)

U002012023

Lust 3b Flag:

Lust 3b Flag Date: Not reported

Lust 4 Flag: n

Lust 4 Flag Date: Not reported Lat/Long (dms): Not reported

General Comments: 09-06-94 - HISTORICAL SOIL CONTAMINATION DISCOVERED DURING UST

REMOVAL. TANKS HAVE NOT BEEN USED SINCE 1960. 10-13-94 - CLOSURE

LETTER ISSUED.

UST:

ST0008916 Facility ID:

Region: KC

39.059516773 / -94.590767231 Lat/Long:

Lat/Long (dms): Not reported 362364.46856 Easting: Northing: 4324585.3914 Method Data Was Obtained: Street Centerline

Accuracy Of Geospatial Data:

Owner Of Geospatial Data: Hazardous Waste Program

Amount Of Deviation In Accuracy: 100 Deviation In Meters; Feet; Pdop; Score: Score Geospatial Point Line Area Indicator: 001 Geospatial Horizontal Reference Datum: NAD83 Where Geospatial Data Collected On Site: Not reported **HWP** Geospatial Source Data Location: Geospatial Data Collected By: ROBERTS, J Not reported Geospatial Elevation Method: Geospatial Elevation Refernce Datum: Not reported

Date Gis Data Collected: 1/15/2004

Owner:

Owner ID: OW03873

Owner Name: **BOATMAN'S FIRST NATIONAL BANK** Owner Address: 10TH & BALTIMORE PO BOX 419038

KANSAS CITY, MO 64183 Owner City, St, Zip:

Owner County Code: 95 Owner Phone: 6917248

Mail Was Not Deliverable: No

Is Owner Active?: No

Date Registration Received: Not reported

Date Record Added: 6/30/1995 Date Record Edited: Not reported

Name of Person Editing Record: Not reported

Tank ID: Tank Double Wall:

Tank Type: Below Ground Tank Status: Removed Meet 98 Update Requirements: No Date Tank Installed: Not reported

Tank Material: Not reported

Other Type Of Tank Material: Not reported

Tank Internal Protection:

Other Tank Internal Protection: Not reported Tank Internal Protection Date: Not reported Tank External Protection: Unknown

Direction Distance

Elevation Site Database(s) EPA ID Number

FORMER MERCHANTS BANK - CLOSED (Continued)

U002012023

EDR ID Number

Other Type Tank Extrn Protec:

Tank External Protec Date:

Not reported
Not reported
1/1/1960

Date Tank Permanently Closed/ Removed: 10/14/1994

Tank Fees Waived:

Yes

Tank Fees Waived: Yes Expedite Closure On Tank?: No

Responsible Person Expediting Closure:
Temporary Status Verified Date:
Admin Fee 585:
Date Administratively Closed:
Not reported
Not reported
Not reported

Registration Fee 586: 0

Date Record Added: 6/30/1995
Date Record Edited: 6/7/1996
Person Adding/Editing Record: Not reported

Amt Assessed By Current Cycle: 0
Amount Curently Due: 0

Date Of NFA Letter: 10/14/1994
Is Tank Used For Emergency Generator: No
Date Closure Notice Received: 8/11/1994
Date Of Aprroval Letter: 10/14/1994

Firm Closing Tank: HUNTINGDON ENGINEERING

Not reported Date Closure Report Received: Registration End Date: Not reported LockOut Flag: No Site Useage: Not reported Risk Type: Not reported Soil Type: Not reported GW Flow: Not reported Offsite Impact: Not reported Free Product: Not reported Drinking Water: Not reported Closed Under: Not reported

No Drinking Wells: 0
No Buildings: 0
Vapor Barrier: 0
St Louis Mo: 0
Special Well Area: 0
No Excavation: 0

Comments: 2-UNKNOWN GAS **1-3,000 GAL & 1-2,500 GAL GAS

Tank Compartment:

22181 Tank Compartment PK: Tank PK: 22181 Compartment No: Compartment Status: Removed Compartment Temp Verified Dt: Not reported Capacity: 3330 Pipe Installation Dt: Not reported Not reported Pipe System: Pipe Material: n

Pipe Material Other: Not reported
Pipe Protection: Not reported
Pipe Protection Dt: Not reported

Pipe Double Wall: 0

Substance: Gasoline, Including Blends

Substance Other: Not reported Hazardous Substance: Not reported Case Number: Not reported

Direction Distance Elevation

ation Site Database(s) EPA ID Number

FORMER MERCHANTS BANK - CLOSED (Continued)

U002012023

EDR ID Number

 Mixture:
 0

 Date of Last Use:
 1/1/1960

 Spill Protection:
 0

 Tanks Use:
 0

Tank ID: 2
Tank Double Wall: 0

Tank Type: Below Ground
Tank Status: Removed
Meet 98 Update Requirements: No

Date Tank Installed: Not reported Tank Material: Not reported

Other Type Of Tank Material: Not reported

Tank Internal Protection: No

Other Tank Internal Protection: Not reported Tank Internal Protection Date: Not reported Tank External Protection: Unknown Other Type Tank Extrn Protec: Not reported Tank External Protec Date: Not reported Date Tank Last Used: 1/1/1960 Date Tank Permanently Closed/ Removed: 10/14/1994 Tank Fees Waived: Yes Expedite Closure On Tank?: No

Responsible Person Expediting Closure:
Temporary Status Verified Date:
Admin Fee 585:
Date Administratively Closed:
Not reported
Not reported
Not reported

Registration Fee 586: 0

Date Record Added: 6/30/1995
Date Record Edited: 6/7/1996
Person Adding/Editing Record: Not reported

Amt Assessed By Current Cycle: 0
Amount Curently Due: 0

Date Of NFA Letter: 10/14/1994
Is Tank Used For Emergency Generator: No
Date Closure Notice Received: 8/11/1994
Date Of Aprroval Letter: 10/14/1994

Firm Closing Tank: HUNTINGDON ENGINEERING

Date Closure Report Received: Not reported Registration End Date: Not reported

LockOut Flag: No

Site Useage: Not reported Risk Type: Not reported Soil Type: Not reported GW Flow: Not reported Offsite Impact: Not reported Free Product: Not reported Drinking Water: Not reported Closed Under: Not reported

No Drinking Wells: 0
No Buildings: 0
Vapor Barrier: 0
St Louis Mo: 0
Special Well Area: 0
No Excavation: 0

Direction Distance

EDR ID Number Elevation Site Database(s) **EPA ID Number**

FORMER MERCHANTS BANK - CLOSED (Continued)

U002012023

2-UNKNOWN GAS **1-3,000 GAL & 1-2,500 GAL GAS Comments:

Tank Compartment:

Tank Compartment PK: 22182 Tank PK: 22182 Compartment No: Compartment Status: Removed Compartment Temp Verified Dt: Not reported Capacity: 2500

Pipe Installation Dt: Not reported Pipe System: Not reported Pipe Material: 0 Pipe Material Other: Not reported Not reported Pipe Protection: Pipe Protection Dt: Not reported

Pipe Double Wall:

Substance: Gasoline, Including Blends

Substance Other: Not reported Hazardous Substance: Not reported Case Number: Not reported

Mixture: Date of Last Use: 1/1/1960 Spill Protection: 0 Tanks Use: 0

MO SPILLS:

Facility ID: 9408181528BJA

Regional Office: **KCRO**

Spill Number: 9408181528BJA Date Reported: 8/18/1994 Call Date/time: 3:28:00 PM

Lat/Long: 36.889359 -96.406845

UTM Zone For GPS: 15 8/17/1994 Discovery Date: Email: False

Is This A Continuous Release To Be Monitered?: False

Cause: Leaking Tank System Contact Name: Lee Morcvitska 8162212800 Contact Phone #:

{F388385F-FC44-4C3B-B78D-DF705B391A12} Contact Id: Organization Name: Boatmen's Bank

Organization Address1: PO Box 419038 Organization Address2: Not reported Organization City: Kansas City Organization State: MO Organization Zip: 64183-Entity Phone #: 8162212800 8/18/1994 Date Of Incident Search: Property Code Description: Private Residence Property Sub Category: Not reported Cause Description: Leaking Tank System

UST Cause Sub Category: Description: Not reported Job Code: Not reported

Additional Info: Spill Summary: CALLER REPORTS THE DISCOVERY OF SOIL CONTAMINATION

DURING AN UNDERGROUND STORAGE TANK REMOVAL. Response Summary: RP

Direction Distance

Elevation Site Database(s) EPA ID Number

FORMER MERCHANTS BANK - CLOSED (Continued)

U002012023

EDR ID Number

EXCAVATED/DISPOSED OF AFFECTED SOIL. THE LUST UNIT WILL OVERSEE CLOSURE. Additional Information: 08/18/94 - BRIAN ALLEN - CONSULTANT FOR RP HAS BEEN IN CONTACT WITH KCRO-LUST UNIT PERSONNEL. SITE HAD 2 UNDERGROUND STORAGE TANKS, LAST USED PRIOR TO 1960. ONE 3,000-GALLON AND 1 2,500-GALLON (WHICH HAD HOLES IN IT). TANKS HAVE BEEN REMOVED. RP WILL FOLLOW UP WITH LUST UNIT FOR CLOSURE ON THIS SITE. APPARENTLY NO GROUNDWATER ENCOUNTERED & CONSULTANT REPORTED GETTING INTO "CLEAN"

CLAY" AT ABOUT 10 FEET DEPTH (TANKS WERE REPORTED TO BE 8 FEET DEEP).

Spill Num: 9408181528BJA

Agent Code: 566
Immediate Or Delayed: D
User Name: Private -

30 WESTPORT FACILITY LUST U003989157
WSW 331 WESTPORT RD UST N/A

WSW 331 WESTPORT RD 1/4-1/2 KANSAS CITY, MO 64111 0.446 mi.

0.446 IIII 2357 ft.

Relative: LUST:
Higher Facility ID: ST5015656

Region: KC - Kansas City Regional Office

Actual: Spill Number: Not reported 928 ft. Release Date: Not reported

Release Type: UNDERGROUND STORAGE TANK

Source: 6
Media Affected: -, SOIL
Date Cleanup Started: 12/29/2004
Date Cleanup Finished: 02/24/2009
Expedite: No
Active: No

Date Of NFA Letter From DNR:Not reportedDate Record Meets Archive Criteria:05/28/2009Remediation ID:R007902Funding Agency:1

Rank: 41

Emergeny Response Date:

Emergency Cleanup Start:

Referred To DGLS for Investigation:

Contractor Performing Clean University Performance University Perfor

Contractor Performing Clean Up: 108

Remediation Techniques: Not reported

RBCA NFA: 0
Project Manager: M

Next Correspondence/Update With Fac:
Date Added:
Date Record Edited:
O3/29/2005
Date Record Edited:
O3/09/2009
Person Adding Or Editing Record:
ANDERSON, T

Facility Sent To State Archive: No
Date Remediation Unit Closed The File: 02/24/2009

Site Affectd By Funding Level From PSTIF: No Lust 2a Flag: -1

Lust 2a Flag Date: 03/31/2007

Lust 2b Flag: 0

Lust 2b Flag Date: Not reported

Lust 3a Flag: -1

Lust 3a Flag Date: 03/31/2009

Lust 3b Flag: 0

Direction
Distance
Elevation

on Site Database(s) EPA ID Number

WESTPORT FACILITY (Continued)

General Comments:

U003989157

EDR ID Number

Lust 3b Flag Date:

Lust 4 Flag:

Lust 4 Flag Date:

Not reported

Not reported

Not reported

Not reported

04/04/2005 - Requested WP for site investigation based on contamination found during phase II. - LL 2/24/09 - LTA reviewed file. Based on a review of the file and public information obtained from the Internet, the following is inferred: 1) Current and future use of the site is non-residential. The site is currently a banking facility. 2) Based on the location of the site, the groundwater use pathway is likely incomplete. 3) The impacts to soil have been delineated horizontally and vertically. 4) Groundwater is not impacted above the DTLs. Impacts to soil were not identified above the Tier 1 (sandy soil), non-residential, subsurface soil, indoor inhalation of vapor emissions risk-based target levels. Based on the information obtained from the file, the inferences above, and the lack of a responsible party, R0007902 is recommended for administrative closure. At a future date, should the current owner of the site (Downtown Investments L.L.C., 3629 N. Hydraulic Street, Wichita, Kansas 67219) request a No Further Action letter, permanent monitoring wells for confirmation of the source area and groundwater quality might be required.

UST:

Facility ID: ST5015656 Region: KC

 Lat/Long:
 39.0538 / -94.5894

 Lat/Long (dms):
 Not reported

 Easting:
 362400.505

 Northing:
 4323902.166

Method Data Was Obtained: GPS, Differential Post Processing

Accuracy Of Geospatial Data: 5

Owner Of Geospatial Data: Hazardous Waste Program

Amount Of Deviation In Accuracy: 3.2 **PDOP** Deviation In Meters; Feet; Pdop; Score: Geospatial Point Line Area Indicator: 001 Geospatial Horizontal Reference Datum: NAD83 Where Geospatial Data Collected On Site: BL Geospatial Source Data Location: **HWP** Geospatial Data Collected By: LEROY, J Geospatial Elevation Method: Not reported Geospatial Elevation Refernce Datum: Not reported Date Gis Data Collected: 7/15/2008

Owner:

Owner ID: Not reported
Owner Name: Not reported
Owner Address: Not reported
Owner City,St,Zip: Not reported
Owner County Code: Not reported
Owner Phone: Not reported

Mail Was Not Deliverable: Not reported

Is Owner Active?: Not reported

Date Registration Received: Not reported

Date Record Added: Not reported
Date Record Edited: Not reported

Name of Person Editing Record: Not reported

Map ID MAP FINDINGS
Direction

Distance Elevation

Site Database(s) EPA ID Number

WESTPORT FACILITY (Continued)

U003989157

EDR ID Number

Tank ID: Not reported
Tank Double Wall: Not reported
Tank Type: Not reported
Tank Status: Not reported

Meet 98 Update Requirements: Not reported

Date Tank Installed: Not reported Tank Material: Not reported

Other Type Of Tank Material: Not reported Tank Internal Protection: Not reported Other Tank Internal Protection: Not reported Tank Internal Protection Date: Not reported Tank External Protection: Not reported Other Type Tank Extrn Protec: Not reported Tank External Protec Date: Not reported Date Tank Last Used: Not reported Date Tank Permanently Closed/ Removed: Not reported Tank Fees Waived: Not reported Expedite Closure On Tank?: Not reported Responsible Person Expediting Closure: Not reported Temporary Status Verified Date: Not reported Admin Fee 585: Not reported Date Administratively Closed: Not reported Registration Fee 586: Not reported Date Record Added: Not reported Date Record Edited: Not reported Person Adding/Editing Record: Not reported Amt Assessed By Current Cycle: Not reported Amount Curently Due: Not reported Date Of NFA Letter: Not reported Is Tank Used For Emergency Generator: Not reported Date Closure Notice Received: Not reported Date Of Aprroval Letter: Not reported Firm Closing Tank: Not reported Date Closure Report Received: Not reported Not reported Registration End Date: Not reported LockOut Flag: Site Useage: Not reported Risk Type: Not reported Soil Type: Not reported GW Flow: Not reported Offsite Impact: Not reported Free Product: Not reported Drinking Water: Not reported Closed Under: Not reported No Drinking Wells: Not reported No Buildings: Not reported Vapor Barrier: Not reported St Louis Mo: Not reported Special Well Area: Not reported No Excavation: Not reported

Comments: Not reported

Direction Distance

EDR ID Number Elevation Site Database(s) **EPA ID Number**

31 **WESTPORT BP** LUST 1000630698 **WSW 4004 BROADWAY** UST N/A

1/4-1/2 KANSAS CITY, MO 64111

0.484 mi. 2556 ft.

LUST: Relative:

ST0010238 Higher Facility ID:

KC - Kansas City Regional Office Region:

Actual: Spill Number: Not reported 945 ft. Release Date: 08/12/1991

> Release Type: UNDERGROUND STORAGE TANK

Source: Not reported Media Affected: SOIL Date Cleanup Started: 08/12/1991 Date Cleanup Finished: 10/25/1991 Expedite: No Active: No

Date Of NFA Letter From DNR: Not reported Date Record Meets Archive Criteria: Not reported Remediation ID: R002770

Funding Agency:

Rank: Not reported Emergeny Response Date: Not reported Emergency Cleanup Start: Not reported Referred To DGLS for Investigation: Not reported Contractor Performing Clean Up: Not reported Remediation Techniques: Excavation

RBCA NFA: 0 Project Manager:

Next Correspondence/Update With Fac: Not reported Date Added: 06/30/1995 Date Record Edited: 02/14/2001 Person Adding Or Editing Record: KOON, K Facility Sent To State Archive: Yes Date Remediation Unit Closed The File: Not reported

Site Affectd By Funding Level From PSTIF: No Lust 2a Flag:

Lust 2a Flag Date: 09/30/2003

Lust 2b Flag:

Lust 2b Flag Date: Not reported

Lust 3a Flag:

Lust 3a Flag Date: 09/30/2003

Lust 3b Flag:

Lust 3b Flag Date: Not reported

Lust 4 Flag:

Lust 4 Flag Date: Not reported Lat/Long (dms): Not reported **General Comments:** Not reported

Facility ID: ST0010238

Region: KC - Kansas City Regional Office

Spill Number: Not reported Release Date: 01/23/2002

UNDERGROUND STORAGE TANK Release Type:

Source: Not reported Media Affected: -, SOIL Date Cleanup Started: 01/01/1901 Date Cleanup Finished: 02/04/2004

SPILLS

Direction Distance Elevation

ce EDR ID Number ion Site Database(s) EPA ID Number

WESTPORT BP (Continued)

1000630698

Expedite: No Active: No Date Of NFA Letter From DNR: 02/05/2004

Date Record Meets Archive Criteria: 09/05/2007
Remediation ID: R07430

Funding Agency: 1

Rank: Not reported
Emergeny Response Date: Not reported
Emergency Cleanup Start: Not reported
Referred To DGLS for Investigation: Not reported

Contractor Performing Clean Up: 83

Remediation Techniques: Not reported

RBCA NFA: 0
Project Manager: 4

Next Correspondence/Update With Fac:
Date Added:
Date Record Edited:
Person Adding Or Editing Record:
Facility Sent To State Archive:
Not reported
05/22/2002
02/24/2004
REPPER, S
No

Pate Description Unit Classed The Files Not some

Date Remediation Unit Closed The File: Not reported

Site Affectd By Funding Level From PSTIF: No Lust 2a Flag: -1

Lust 2a Flag Date: 03/31/2004 Lust 2b Flag: 0

Lust 2b Flag: 0
Lust 2b Flag Date: Not reported
Lust 3a Flag: -1
Lust 3a Flag Date: 03/31/2004

Lust 3b Flag: 0

Lust 3b Flag Date: Not reported

Lust 4 Flag: 0

Lust 4 Flag Date: Not reported Lat/Long (dms): Not reported

General Comments: 5/22/2002:HM:Revd SA report of April 11, 2002. Soil contam in P-4.

Requetsd SC WP. 7/9/2002.HM:Approvd WP of June 17, 2002 for 4 MWs. 11/14/2002:HM:Approvd 60 extension for submittal of SC report dated October 4, 2002. 1/24//03:HM:revd SA report of Jan 6, 03. No contam in soil or GW. Suggested aband of wells, excav of P-4 or leaving it in place. Reqestd a response within 30 days. 5/17/03:HM:Approvd WP for well repair and sampling adted March 5, 03. 5/20/03:HM:Contacted by Kaley of Delta. Yes sample wells from MW-1 through MW-9. 7/22/03:HM:Recvd site update of July 8, 2003. 9/8/03:HM:Recvd GW report of August 28, 03. Suggested submittal of a CAP to address soil contam at P-4 and MW-8, or evaluate the site according to the new RBCA. 10/8/03:HM:Recvd letter of Oct 3, 03. Recmend well abandont. 1/5/04:HM:Recvd well aband record of Dec 12, 03. Need aband receord for MW 5 and 9. 2/4/04:HM:Recvd letter of Jan 16, 04. Issued incident

closure.

UST:

Facility ID: ST0010238 Region: KC

Lat/Long: 39.05475 / -94.59126
Lat/Long (dms): Not reported
Easting: 362312.571189
Northing: 4324057.11615

Method Data Was Obtained: GPS, Carrier Phase, Static Mode (SA Off

Accuracy Of Geospatial Data: 8

Direction Distance Elevation

vation Site Database(s) EPA ID Number

WESTPORT BP (Continued)

Owner Of Geospatial Data: Hazardous Waste Program

Amount Of Deviation In Accuracy: 29.4 Deviation In Meters; Feet; Pdop; Score: Feet Geospatial Point Line Area Indicator: 001 Geospatial Horizontal Reference Datum: WGS84 Where Geospatial Data Collected On Site: TU **HWP** Geospatial Source Data Location: Geospatial Data Collected By: VEIT, C Geospatial Elevation Method: Not reported Geospatial Elevation Refernce Datum: Not reported 12/14/2004 Date Gis Data Collected:

Owner:

Owner ID: OW10005

Owner Name: AMOCO OIL COMPANY

Owner Address: 400 S WOODS MILL ROAD STE 250 Owner City, St, Zip: CHESTERFIELD, MO 63017 3427

Owner County Code: Not reported Owner Phone: 4344059

Mail Was Not Deliverable: Yes

Is Owner Active?: Yes

Date Registration Received: Not reported

Date Record Added: 6/30/1995 Date Record Edited: 10/22/2004

Name of Person Editing Record: BROWN, R

Tank ID: 1
Tank Double Wall: 0

Tank Type: Below Ground

Tank Status: Removed

Meet 98 Update Requirements: No

Date Tank Installed: 1/1/1947
Tank Material: Steel

Expedite Closure On Tank?:

Other Type Of Tank Material: Not reported Tank Internal Protection: Not reported Other Tank Internal Protection: Not reported Not reported Tank Internal Protection Date: Tank External Protection: None Other Type Tank Extrn Protec: Not reported Tank External Protec Date: Not reported 1/1/1989 Date Tank Last Used: Date Tank Permanently Closed/ Removed: 1/1/1989 Tank Fees Waived: No

Responsible Person Expediting Closure:
Temporary Status Verified Date:
Admin Fee 585:
Date Administratively Closed:
Not reported
Not reported
Not reported

No

Registration Fee 586: 0

Date Record Added: 6/30/1995
Date Record Edited: 2/21/2003
Person Adding/Editing Record: WILDER, B

Amt Assessed By Current Cycle: 0
Amount Curently Due: 0

Date Of NFA Letter: Not reported

Is Tank Used For Emergency Generator: No

Date Closure Notice Received: Not reported

EDR ID Number

1000630698

Direction Distance Elevation

on Site Database(s) EPA ID Number

WESTPORT BP (Continued)

1000630698

EDR ID Number

Date Of Aprroval Letter:

Firm Closing Tank:

Date Closure Report Received:

Registration End Date:

LockOut Flag:

Not reported

Not reported

Not reported

Not reported

Not reported Site Useage: Risk Type: Not reported Not reported Soil Type: GW Flow: Not reported Offsite Impact: Not reported Free Product: Not reported Drinking Water: Not reported Not reported Closed Under:

 No Drinking Wells:
 0

 No Buildings:
 0

 Vapor Barrier:
 0

 St Louis Mo:
 0

 Special Well Area:
 0

 No Excavation:
 0

Comments: Not reported

Tank Compartment:

Tank Compartment PK: 25115
Tank PK: 25115
Compartment No: 1
Compartment Status: Removed
Compartment Temp Verified Dt: Not reported
Capacity: 500

Dapacity: 500
Pipe Installation Dt: Not reported

Pipe Installation Dt: Not re
Pipe System: 4

Pipe Material: 1
Pipe Material Other: Not reported
Pipe Protection: Not reported

Pipe Protection Dt:
Pipe Double Wall:
Substance:
Substance Other:
Hazardous Substance:
Not reported
Not reported
Not reported
Not reported
Not reported
Not reported

Mixture: 0
Date of Last Use: 1/1/1989
Spill Protection: 0
Tanks Use: 0

Tank ID: 2
Tank Double Wall: 0

Tank Type: Below Ground
Tank Status: Removed
Meet 98 Update Requirements:

Date Tank Installed: 1/1/1971 Tank Material: Steel

Other Type Of Tank Material:

Tank Internal Protection:

Other Tank Internal Protection:

Tank Internal Protection:

Tank Internal Protection Date:

Tank External Protection:

None

No

Direction Distance

Elevation Site Database(s) EPA ID Number

WESTPORT BP (Continued)

1000630698

EDR ID Number

Other Type Tank Extrn Protec:

Tank External Protec Date:

Not reported

Responsible Person Expediting Closure:
Temporary Status Verified Date:
Admin Fee 585:
Date Administratively Closed:
Not reported
Not reported
Not reported

Registration Fee 586: 0

Date Record Added: 6/30/1995
Date Record Edited: 2/21/2003
Person Adding/Editing Record: WILDER, B

Amt Assessed By Current Cycle: 0
Amount Curently Due: 0

Date Of NFA Letter: 11/27/1991 Is Tank Used For Emergency Generator: No Date Closure Notice Received: 5/20/1991 Date Of Aprroval Letter: Not reported Firm Closing Tank: **ENECO-TECH** Date Closure Report Received: 10/25/1991 Registration End Date: Not reported LockOut Flag: No Site Useage: Not reported Risk Type: Not reported Soil Type: Not reported GW Flow: Not reported Offsite Impact: Not reported Free Product: Not reported Drinking Water: Not reported

Not reported

Comments:
Tank Compartment:

Tank Compartment PK: 25116
Tank PK: 25116
Compartment No: 1
Compartment Status: Removed
Compartment Temp Verified Dt: Not reported
Capacity: 8000
Pipe Installation Dt: Not reported
Pipe System: Not reported

Pipe Material: 3

Pipe Material Other: Not reported
Pipe Protection: Not reported
Pipe Protection Dt: Not reported

Pipe Double Wall: 0

Substance: Gasoline, Including Blends

Substance Other: Not reported Hazardous Substance: Not reported Case Number: Not reported

MAP FINDINGS Map ID Direction

Distance Elevation

Site Database(s) **EPA ID Number**

WESTPORT BP (Continued)

1000630698

EDR ID Number

Mixture:

Date of Last Use: Not reported

Spill Protection: Tanks Use:

Tank ID: 3 Tank Double Wall:

Tank Type: Below Ground Tank Status: Removed Meet 98 Update Requirements: No

Date Tank Installed: 1/1/1977

Tank Material: Other Type Of Tank Material:

Not reported Tank Internal Protection: Not reported Other Tank Internal Protection: Not reported Tank Internal Protection Date: Not reported Tank External Protection: None Not reported Other Type Tank Extrn Protec: Tank External Protec Date: Not reported Date Tank Last Used: Not reported Date Tank Permanently Closed/ Removed: 8/12/1991 Tank Fees Waived: No Expedite Closure On Tank?: No

Responsible Person Expediting Closure: Not reported Temporary Status Verified Date: Not reported Admin Fee 585: Not reported Date Administratively Closed: Not reported

Registration Fee 586:

Date Record Added: 6/30/1995 Date Record Edited: 2/21/2003 Person Adding/Editing Record: WILDER, B

Amt Assessed By Current Cycle: Amount Curently Due: 0

Date Of NFA Letter: 11/27/1991 Is Tank Used For Emergency Generator: No Date Closure Notice Received: 5/20/1991 Date Of Aprroval Letter: Not reported **ENECO-TECH** Firm Closing Tank: Date Closure Report Received: 10/25/1991 Registration End Date: Not reported

LockOut Flag: No

Site Useage: Not reported Risk Type: Not reported Soil Type: Not reported GW Flow: Not reported Offsite Impact: Not reported Free Product: Not reported Drinking Water: Not reported Closed Under: Not reported

No Drinking Wells: No Buildings: 0 Vapor Barrier: 0 St Louis Mo: 0 Special Well Area: 0 No Excavation: 0

Direction Distance Elevation

tance EDR ID Number vation Site Database(s) EPA ID Number

WESTPORT BP (Continued)

1000630698

Comments: Not reported

Tank Compartment:

Tank Compartment PK: 25117
Tank PK: 25117
Compartment No: 1

Compartment Status: Removed
Compartment Temp Verified Dt: Not reported
Capacity: 8000

Pipe Installation Dt:
Pipe System:
Pipe Material:
Pipe Material Other:
Pipe Protection:
Pipe Protection Dt:
Not reported
Not reported
Not reported
Not reported
Not reported

Pipe Double Wall: 0

Substance: Gasoline, Including Blends

Substance Other: Not reported Hazardous Substance: Not reported Case Number: Not reported

Mixture:

Date of Last Use: Not reported

Spill Protection: 0
Tanks Use: 0

Tank ID: 4
Tank Double Wall: 0

Date Tank Last Used:

Tank Type: Below Ground
Tank Status: Removed
Meet 98 Update Requirements:

Date Tank Installed: 1/1/1976 Tank Material: Steel

Other Type Of Tank Material:

Tank Internal Protection:

Other Tank Internal Protection:

Tank Internal Protection:

Tank Internal Protection Date:

Tank External Protection:

Other Type Tank Extrn Protec:

Tank External Protec Date:

Not reported

Not reported

Not reported

No

Not reported

Date Tank Permanently Closed/ Removed: 8/12/1991
Tank Fees Waived:

No
Expedite Closure On Tank?:

No

Responsible Person Expediting Closure:
Temporary Status Verified Date:
Admin Fee 585:
Date Administratively Closed:
Not reported
Not reported
Not reported

Registration Fee 586: Not re

Date Record Added: 6/30/1995
Date Record Edited: 2/21/2003
Person Adding/Editing Record: WILDER, B

Amt Assessed By Current Cycle: 0
Amount Curently Due: 0

Date Of NFA Letter: 11/27/1991
Is Tank Used For Emergency Generator: No
Date Closure Notice Received: 5/20/1991

Direction Distance

Elevation Site Database(s) **EPA ID Number**

WESTPORT BP (Continued)

1000630698

EDR ID Number

Date Of Aprroval Letter: Not reported ENECO-TECH Firm Closing Tank: Date Closure Report Received: 10/25/1991 Registration End Date: Not reported LockOut Flag: No

Site Useage: Not reported Risk Type: Not reported Soil Type: Not reported GW Flow: Not reported Offsite Impact: Not reported Free Product: Not reported Drinking Water: Not reported Closed Under: Not reported

No Drinking Wells: No Buildings: 0 Vapor Barrier: 0 St Louis Mo: 0 Special Well Area: 0 No Excavation: 0

Not reported Comments:

Tank Compartment:

Tank Compartment PK: 25118 Tank PK: 25118 Compartment No: Compartment Status: Removed Compartment Temp Verified Dt: Not reported 10000 Capacity: Pipe Installation Dt: Not reported Pipe System: Not reported

Pipe Material: 3

Pipe Material Other: Not reported Pipe Protection: Not reported Pipe Protection Dt: Not reported

Pipe Double Wall:

Gasoline, Including Blends Substance:

Not reported Substance Other: Hazardous Substance: Not reported Case Number: Not reported Mixture: Date of Last Use: Not reported

Spill Protection: 0

Tanks Use: 0

Tank ID: 6 Tank Double Wall:

Below Ground Tank Type: Tank Status: Curently in use Meet 98 Update Requirements: Yes

Date Tank Installed: 1/1/1991 Tank Material: Steel

Other Type Of Tank Material: Not reported Tank Internal Protection: Not reported Not reported Other Tank Internal Protection: Tank Internal Protection Date: Not reported Sacrificial Tank External Protection:

Map ID MAP FINDINGS
Direction

Distance Elevation

ation Site Database(s) EPA ID Number

WESTPORT BP (Continued)

1000630698

EDR ID Number

Other Type Tank Extrn Protec: Not reported Tank External Protec Date: 12/1/2001
Date Tank Last Used: Not reported Date Tank Permanently Closed/ Removed: Not reported

Tank Fees Waived: No Expedite Closure On Tank?: No

Responsible Person Expediting Closure:
Temporary Status Verified Date:
Admin Fee 585:
Date Administratively Closed:
Not reported
Not reported
Not reported

Registration Fee 586: 75

Date Record Added: 12/10/1998
Date Record Edited: 1/6/2005
Person Adding/Editing Record: PURVIS, K

Amt Assessed By Current Cycle: 75
Amount Curently Due: 0

Date Of NFA Letter: Not reported

Is Tank Used For Emergency Generator: No

Date Closure Notice Received: Not reported Date Of Aprroval Letter: Not reported Firm Closing Tank: Not reported Date Closure Report Received: Not reported Registration End Date: 9/30/2010 LockOut Flag: No Site Useage: Not reported Risk Type: Not reported Soil Type: Not reported GW Flow: Not reported Offsite Impact: Not reported Free Product: Not reported Drinking Water: Not reported Closed Under: Not reported

 No Drinking Wells:
 0

 No Buildings:
 0

 Vapor Barrier:
 0

 St Louis Mo:
 0

 Special Well Area:
 0

 No Excavation:
 0

Comments: Not reported

Tank Compartment:

Tank Compartment PK: 25119
Tank PK: 25119
Compartment No: 1

Compartment Status: Curently in use
Compartment Temp Verified Dt: Not reported
Capacity: 12000
Pipe Installation Dt: 1/1/1991
Pipe System: 1
Pipe Material: 2

Pipe Material Other: Not reported Pipe Protection: Not reported Pipe Protection Dt: Not reported

Pipe Double Wall: 0

Substance: Gasoline, Including Blends

Substance Other: Not reported Hazardous Substance: Not reported Case Number: Not reported

Direction Distance Elevation

Site Database(s) **EPA ID Number**

WESTPORT BP (Continued)

1000630698

EDR ID Number

Mixture:

Date of Last Use: Not reported

Spill Protection: Tanks Use:

Tank ID: 7 Tank Double Wall:

Tank Type: Below Ground Tank Status: Curently in use Meet 98 Update Requirements: Yes

Date Tank Installed: 1/1/1991 Tank Material: Steel

Other Type Of Tank Material: Not reported Tank Internal Protection: Not reported Other Tank Internal Protection: Not reported Tank Internal Protection Date: Not reported Tank External Protection: Sacrificial Not reported Other Type Tank Extrn Protec: Tank External Protec Date: 12/1/2001 Date Tank Last Used: Not reported Date Tank Permanently Closed/ Removed: Not reported Tank Fees Waived:

Expedite Closure On Tank?: No

Responsible Person Expediting Closure: Not reported Temporary Status Verified Date: Not reported Admin Fee 585: Not reported Date Administratively Closed: Not reported

Registration Fee 586: 75

Date Record Added: 12/10/1998 Date Record Edited: 1/6/2005 Person Adding/Editing Record: PURVIS, K Amt Assessed By Current Cycle: 75

Amount Curently Due: 0

Date Of NFA Letter: Not reported

Is Tank Used For Emergency Generator: No

Date Closure Notice Received: Not reported Date Of Aprroval Letter: Not reported Firm Closing Tank: Not reported Date Closure Report Received: Not reported Registration End Date: 9/30/2010

LockOut Flag: No

Site Useage: Not reported Risk Type: Not reported Soil Type: Not reported GW Flow: Not reported Offsite Impact: Not reported Free Product: Not reported Drinking Water: Not reported Closed Under: Not reported

No Drinking Wells: No Buildings: 0 Vapor Barrier: 0 St Louis Mo: 0 Special Well Area: 0 No Excavation: 0

Direction Distance Elevation

on Site Database(s) EPA ID Number

WESTPORT BP (Continued)

1000630698

EDR ID Number

Comments: Not reported

Tank Compartment:

Tank Compartment PK: 25120
Tank PK: 25120
Compartment No: 1

Compartment Status: Curently in use
Compartment Temp Verified Dt: Not reported
Capacity: 12000
Pipe Installation Dt: 1/1/1991
Pipe System: 1
Pipe Material: 2

Pipe Material Other: Not reported
Pipe Protection: Not reported
Pipe Protection Dt: Not reported

Pipe Double Wall: 0

Substance: Gasoline, Including Blends

Substance Other: Not reported Hazardous Substance: Not reported Case Number: Not reported

Mixture:

Date of Last Use: Not reported

Spill Protection: -1 Tanks Use: 0

Tank ID: 8
Tank Double Wall: 0

Tank Type: Below Ground

Tank Status: Curently in use

Meet 98 Update Requirements: Yes

Date Tank Installed: 1/1/1991 Tank Material: Steel

Other Type Of Tank Material: Not reported Tank Internal Protection: Not reported Other Tank Internal Protection: Not reported Tank Internal Protection Date: Not reported Tank External Protection: Sacrificial Other Type Tank Extrn Protec: Not reported Tank External Protec Date: 12/1/2001 Date Tank Last Used: Not reported Date Tank Permanently Closed/ Removed: Not reported

Tank Fees Waived: No Expedite Closure On Tank?: No

Responsible Person Expediting Closure:
Temporary Status Verified Date:
Admin Fee 585:
Date Administratively Closed:
Not reported
Not reported
Not reported

Registration Fee 586: 75

Date Record Added: 12/10/1998
Date Record Edited: 1/6/2005
Person Adding/Editing Record: PURVIS, K

Amt Assessed By Current Cycle: 75
Amount Curently Due: 0

Date Of NFA Letter: Not reported

Is Tank Used For Emergency Generator: No

Date Closure Notice Received: Not reported

Direction Distance Elevation

tion Site Database(s) EPA ID Number

WESTPORT BP (Continued)

1000630698

EDR ID Number

Date Of Aprroval Letter:

Firm Closing Tank:

Date Closure Report Received:

Registration End Date:

LockOut Flag:

Not reported

Not reported

9/30/2010

No

Site Useage: Not reported Risk Type: Not reported Soil Type: Not reported GW Flow: Not reported Offsite Impact: Not reported Free Product: Not reported Drinking Water: Not reported Closed Under: Not reported

 No Drinking Wells:
 0

 No Buildings:
 0

 Vapor Barrier:
 0

 St Louis Mo:
 0

 Special Well Area:
 0

 No Excavation:
 0

Comments: Not reported

Tank Compartment:

Tank Compartment PK: 25121
Tank PK: 25121
Compartment No: 1

Compartment Status: Curently in use
Compartment Temp Verified Dt: Not reported
Capacity: 12000
Pipe Installation Dt: 1/1/1991
Pipe System: 1
Pipe Material: 2

Pipe Material Other:Not reportedPipe Protection:Not reportedPipe Protection Dt:Not reported

Pipe Double Wall: 0

Substance: Gasoline, Including Blends

Substance Other: Not reported Hazardous Substance: Not reported Case Number: Not reported Mixture: 0
Date of Last Use: Not reported

Spill Protection: -1
Tanks Use: 0

Tank ID: 9
Tank Double Wall: 0

Tank Type: Below Ground

Tank Status: Curently in use

Meet 98 Update Requirements: Yes

Date Tank Installed: 1/1/1989 Tank Material: Steel

Other Type Of Tank Material:

Tank Internal Protection:

Other Tank Internal Protection:

Tank Internal Protection:

Tank Internal Protection Date:

Tank External Protection:

Sacrificial

Direction Distance Elevation

Site Database(s) EPA ID Number

WESTPORT BP (Continued)

1000630698

EDR ID Number

Other Type Tank Extrn Protec:

Tank External Protec Date:

Not reported

Date Tank Last Used:

Not reported

Not reported

Not reported

Not reported

Not reported

Tank Fees Waived: No Expedite Closure On Tank?: No

Responsible Person Expediting Closure:
Temporary Status Verified Date:
Admin Fee 585:
Date Administratively Closed:
Not reported
Not reported
Not reported

Registration Fee 586: 75

Date Record Added: 12/10/1998
Date Record Edited: 2/23/2006
Person Adding/Editing Record: PURVIS, K

Amt Assessed By Current Cycle: 75
Amount Curently Due: 0

Date Of NFA Letter: Not reported

Is Tank Used For Emergency Generator: No

Date Closure Notice Received: Not reported Date Of Aprroval Letter: Not reported Firm Closing Tank: Not reported Date Closure Report Received: Not reported Registration End Date: 9/30/2010 LockOut Flag: No Site Useage: Not reported Risk Type: Not reported Soil Type: Not reported GW Flow: Not reported Offsite Impact: Not reported Free Product: Not reported Drinking Water: Not reported

Not reported

 No Drinking Wells:
 0

 No Buildings:
 0

 Vapor Barrier:
 0

 St Louis Mo:
 0

 Special Well Area:
 0

 No Excavation:
 0

 Comments:
 Not reported

Tank Compartment:

Closed Under:

Tank Compartment PK: 25122
Tank PK: 25122
Compartment No: 1

Compartment Status: Curently in use
Compartment Temp Verified Dt: Not reported
Capacity: 560
Pipe Installation Dt: 1/1/1989
Pipe System: 4
Pipe Material: 2

Pipe Material Other:
Pipe Protection:
Pipe Protection Dt:
Pipe Protection Dt:
Pipe Double Wall:
O
Substance:
Not reported
O
Not reported

Substance: Used Oil
Substance Other: Not reported
Hazardous Substance: Not reported
Case Number: Not reported

Direction Distance

Distance Elevation Site EDR ID Number

Database(s) EPA ID Number

WESTPORT BP (Continued) 1000630698

Mixture: 0

Date of Last Use: Not reported

Spill Protection: 0
Tanks Use: 0

MO SPILLS:

Facility ID: 0202081113ADC

Regional Office: KCRO

 Spill Number:
 0202081113ADC

 Date Reported:
 2/8/2002

 Call Date/time:
 11:13:00 AM

Lat/Long: 39.054302 -94.59108

UTM Zone For GPS: 15 Discovery Date: 2/8/2002 Email: False

Is This A Continuous Release To Be Monitered?: False

Cause: Leaking Tank System
Contact Name: Tom Tunnicliff
Contact Phone #: 3144344059

Contact Id: {78EC35C6-0401-44C3-9E00-498D9D3CB8D2}

Organization Name: BP Products North America

Organization Address1: 400 South Woodsmill Road, Suite 250

Organization Address2: Not reported
Organization City: Chesterfield
Organization State: MO
Organization Zip: 63017
Entity Phone #: 0000000000
Date Of Incident Search: 2/8/2002

Property Code Description: Conv. Store/Gas Station

Property Sub Category: Not reported

Cause Description: Leaking Tank System

Cause Sub Category: UST

Description: Address Matching - Other Address Matching

Job Code: Not reported

Additional Info: Spill Summary: THE CALLER REPORTS THAT CONTAMINATION WAS ENCOUNTERED

AT A PETROLEUM STORAGE TANK SITE. Response Summary: THE EER REFERRED

THIS INCIDENT TO THE HAZARDOUS WASTE PROGRAM'S TANKS SECTION.

32 NEW PLAZA PONTIAC/BMW DEALERSHIP LUST 1000127977 SSW 4200 MAIN ST UST N/A

1/4-1/2 KANSAS CITY, MO 64111

0.499 mi. 2637 ft.

Relative: LUST:
Higher Facility ID: ST0007267

Region: KC - Kansas City Regional Office

 Actual:
 Spill Number:
 Not reported

 914 ft.
 Release Date:
 04/23/1991

Release Type: UNDERGROUND STORAGE TANK

Source: Not reported Media Affected: Not reported Date Cleanup Started: 04/23/1991 Date Cleanup Finished: 02/23/1993 Expedite: No

Expedite: No Active: No

Direction Distance Elevation

Site Database(s) **EPA ID Number**

NEW PLAZA PONTIAC/BMW DEALERSHIP (Continued)

1000127977

EDR ID Number

Date Of NFA Letter From DNR: Not reported Not reported Date Record Meets Archive Criteria: R003277 Remediation ID: Funding Agency:

Rank: Not reported Not reported Emergeny Response Date: Not reported **Emergency Cleanup Start:**

Referred To DGLS for Investigation: Not reported Contractor Performing Clean Up: Not reported Remediation Techniques: Excavation

RBCA NFA: 0 Project Manager: L

Next Correspondence/Update With Fac: Not reported Date Added: 06/30/1995 Date Record Edited: 10/30/1998 N\$PEARJ Person Adding Or Editing Record: Facility Sent To State Archive: Yes

Not reported Date Remediation Unit Closed The File:

Site Affectd By Funding Level From PSTIF: No Lust 2a Flag:

Lust 2a Flag Date: 09/30/2003

Lust 2b Flag:

Lust 2b Flag Date: Not reported Lust 3a Flag: Lust 3a Flag Date: 09/30/2003 Lust 3b Flag: Λ

Lust 3b Flag Date:

Not reported Lust 4 Flag: Lust 4 Flag Date:

Not reported Lat/Long (dms): Not reported General Comments: Not reported

UST:

ST0007267 Facility ID: Region: KC

39.05058851 / -94.5865772 Lat/Long:

Lat/Long (dms): Not reported Easting: 362709.723252 Northing: 4323588.18793 Method Data Was Obtained: Street Centerline

Accuracy Of Geospatial Data:

Owner Of Geospatial Data: Hazardous Waste Program

Amount Of Deviation In Accuracy: Deviation In Meters; Feet; Pdop; Score: Score Geospatial Point Line Area Indicator: 001 Geospatial Horizontal Reference Datum: NAD83 Where Geospatial Data Collected On Site: Not reported Geospatial Source Data Location: **HWP** Geospatial Data Collected By: ROBERTS, J Geospatial Elevation Method: Not reported Geospatial Elevation Refernce Datum: Not reported Date Gis Data Collected: 1/15/2004

Owner:

Owner ID: OW02942

GENERAL MOTORS ACCEPTANCE CORP Owner Name:

Owner Address: 1310 E 104TH STREET

Direction Distance Elevation

ion Site Database(s) EPA ID Number

NEW PLAZA PONTIAC/BMW DEALERSHIP (Continued)

1000127977

EDR ID Number

Owner City, St, Zip: KANSAS CITY, MO 64131

Owner County Code: 95 Owner Phone: 9411644

Mail Was Not Deliverable: No

Is Owner Active?: No

Date Registration Received: Not reported

Date Record Added: 6/30/1995
Date Record Edited: Not reported

Name of Person Editing Record: Not reported

Tank ID: 1
Tank Double Wall: 0

Tank Type: Below Ground
Tank Status: Removed
Meet 98 Update Requirements: No

Date Tank Installed: Not reported Tank Material: Steel

Other Type Of Tank Material: Not reported

Tank Internal Protection: No

Other Tank Internal Protection: Not reported Tank Internal Protection Date: Not reported Tank External Protection: Unknown Other Type Tank Extrn Protec: Not reported Tank External Protec Date: Not reported Date Tank Last Used: 2/26/1993 Date Tank Permanently Closed/ Removed: 2/26/1993 Tank Fees Waived: Yes Expedite Closure On Tank?: No

Responsible Person Expediting Closure:
Temporary Status Verified Date:
Admin Fee 585:
Date Administratively Closed:
Not reported
Not reported
Not reported

Registration Fee 586: 0

Date Record Added: 6/30/1995
Date Record Edited: Not reported
Person Adding/Editing Record: Not reported

Amt Assessed By Current Cycle:

Amount Curently Due:

Date Of NFA Letter:

Is Tank Used For Emergency Generator:

Date Closure Notice Received:

Date Of Aprroval Letter:

0

2/26/1993

Firm Closing Tank: GENERAL MOTORS ACCEPT

Date Closure Report Received: Not reported Registration End Date: Not reported

LockOut Flag: No

Site Useage: Not reported Risk Type: Not reported Soil Type: Not reported GW Flow: Not reported Offsite Impact: Not reported Not reported Free Product: Drinking Water: Not reported Closed Under: Not reported

No Drinking Wells: 0
No Buildings: 0

Direction Distance Elevation

EDR ID Number Site Database(s) **EPA ID Number**

NEW PLAZA PONTIAC/BMW DEALERSHIP (Continued)

1000127977

Vapor Barrier: 0 0 St Louis Mo: Special Well Area: 0 No Excavation: 0 Comments: Not reported

Tank Compartment:

Tank Compartment PK: 18413 Tank PK: 18413 Compartment No: Compartment Status: Removed Compartment Temp Verified Dt: Not reported 4000 Capacity: Pipe Installation Dt:

Not reported Pipe System: Not reported Pipe Material:

Pipe Material Other: Not reported Pipe Protection: Not reported Pipe Protection Dt: Not reported

Pipe Double Wall:

Substance: Gasoline, Including Blends

Not reported Substance Other: Hazardous Substance: Not reported Case Number: Not reported

Mixture:

Date of Last Use: 2/26/1993 Spill Protection: 0 Tanks Use: 0

Tank ID: 2 Tank Double Wall: 0

Tank Type: Below Ground **Tank Status:** Removed Meet 98 Update Requirements: No Date Tank Installed:

Tank Material:

Not reported

Steel Other Type Of Tank Material:

Not reported

Tank Internal Protection: No

Other Tank Internal Protection: Not reported Tank Internal Protection Date: Not reported Tank External Protection: Unknown Other Type Tank Extrn Protec: Not reported Tank External Protec Date: Not reported Date Tank Last Used: 2/26/1993 Date Tank Permanently Closed/ Removed: 2/26/1993 Tank Fees Waived: Yes Expedite Closure On Tank?: No

Responsible Person Expediting Closure: Not reported Temporary Status Verified Date: Not reported Admin Fee 585: Not reported Date Administratively Closed: Not reported

Registration Fee 586: 0

Date Record Added: 6/30/1995 Date Record Edited: Not reported Person Adding/Editing Record: Not reported

Amt Assessed By Current Cycle: 0

Direction Distance

EDR ID Number Elevation Site Database(s) **EPA ID Number**

NEW PLAZA PONTIAC/BMW DEALERSHIP (Continued)

1000127977

Amount Curently Due: 0

2/26/1993 Date Of NFA Letter: Is Tank Used For Emergency Generator: No Date Closure Notice Received: 3/1/1991 Date Of Aprroval Letter: 2/26/1993

GENERAL MOTORS ACCEPT Firm Closing Tank:

Date Closure Report Received: Not reported Registration End Date: Not reported LockOut Flag: No

Site Useage: Not reported Risk Type: Not reported Soil Type: Not reported GW Flow: Not reported Offsite Impact: Not reported Free Product: Not reported Drinking Water: Not reported Closed Under: Not reported

No Drinking Wells: 0 No Buildings: 0 Vapor Barrier: 0 St Louis Mo: 0 Special Well Area: 0 No Excavation: 0

Comments: Not reported

Tank Compartment:

Tank Compartment PK: 18414 Tank PK: 18414 Compartment No: Compartment Status: Removed Compartment Temp Verified Dt: Not reported Capacity: 300

Pipe Installation Dt: Not reported

Pipe System: Pipe Material: 0

Pipe Material Other: Not reported Pipe Protection: Not reported Pipe Protection Dt: Not reported

Pipe Double Wall:

Used Oil Substance: Not reported Substance Other: Hazardous Substance: Not reported Case Number: Not reported

Mixture:

2/26/1993 Date of Last Use:

Spill Protection: 0 Tanks Use: 0

ORPHAN SUMMARY

City	EDR ID	Site Name	Site Address	Zip	Database(s)
JACKSON COUNTY	S106614813	LEE'S SUMMIT SANITARY LANDFILL	HWY 50 TO HAMBLEN RD, S. 2 MIL		HIST LF, FINANCIAL ASSURANCE
JACKSON COUNTY	S106614782	SOUTHEAST SANITARY LANDFILL	BRUCE R. WATKINS FREEWAY / H		HIST LF, FINANCIAL ASSURANCE
JACKSON COUNTY	S106614841	INDEPENDENCE SOLID WASTE TRANSFER	FIVE-TENTHS MILES E OF HWY 291		HIST LF
JACKSON COUNTY	S106614811	RUMBLE SLF NO. 2 PHASE IV EXPANSIO	TWO MILES NE OF SUGAR CREEK OF		SWF/LF, HIST LF, FINANCIAL
					ASSURANCE
JACKSON COUNTY	S106614830	COURTNEY RIDGE LANDFILL	TWO MILES NE OF SUGAR CREEK, E		SWF/LF, HIST LF, FINANCIAL
					ASSURANCE
KANSAS CITY	1003877060		200TH N OF HARLEM & BALTIMORE		CERC-NFRAP
KANSAS CITY	1007109511		26TH & WARWICK	64108	RCRA-NonGen
KANSAS CITY	S107152473	LONGFELLOW HEIGHTS PHASE II	26TH AND HARRISON ST	64108	AUL, VCP
KANSAS CITY	S107136182	HALLMARK CARDS INC./CROWN CENTER U	26TH ST AND WARWICK TRFY	64108	VCP
KANSAS CITY	1011489820	HALLMARK CARDS	27TH & MAIN		RCRA-NonGen
KANSAS CITY	U003981089	BAMBOO HUT	10111 E 40 HWY		LUST, UST
KANSAS CITY	U003981090	CAMPER'S CORNER	10005 E 40 HWY		LUST, UST
KANSAS CITY	S107136158	JEFFERSON AT THE PLAZA	48TH AND OAK ST	64112	VCP
KANSAS CITY	U001163302	MHTD	RT 76		LUST, UST
KANSAS CITY	U003980889	MO HIGHWAY & TRANSPORTATION DEPART	RT AA & I 29		LUST, UST
KANSAS CITY	U003980414	ABANDONED SITE	E CORNER & MCGEE TRFY	64108	UST
KANSAS CITY	U003981088	HALE TRAILER PARK	10009 E HWY 40		LUST, UST
KANSAS CITY	1008404107		816 LOCUST	64108	RCRA-NonGen
KANSAS CITY	1007107422		312123 MAIN	64108	RCRA-NonGen
KANSAS CITY	S107420679	PLAZA FORD IDEAL LAUNDRY & DRY CLE	WESTPORT PLZ	64111	DRYCLEANERS

To maintain currency of the following federal and state databases, EDR contacts the appropriate governmental agency on a monthly or quarterly basis, as required.

Number of Days to Update: Provides confirmation that EDR is reporting records that have been updated within 90 days from the date the government agency made the information available to the public.

STANDARD ENVIRONMENTAL RECORDS

Federal NPL site list

NPL: National Priority List

National Priorities List (Superfund). The NPL is a subset of CERCLIS and identifies over 1,200 sites for priority cleanup under the Superfund Program. NPL sites may encompass relatively large areas. As such, EDR provides polygon coverage for over 1,000 NPL site boundaries produced by EPA's Environmental Photographic Interpretation Center (EPIC) and regional EPA offices.

Date of Government Version: 03/31/2010 Source: EPA
Date Data Arrived at EDR: 04/02/2010 Telephone: N/A

Date Made Active in Reports: 04/12/2010 Last EDR Contact: 07/14/2010

Number of Days to Update: 10 Next Scheduled EDR Contact: 10/25/2010
Data Release Frequency: Quarterly

NPL Site Boundaries

Sources

EPA's Environmental Photographic Interpretation Center (EPIC)

Telephone: 202-564-7333

EPA Region 1 EPA Region 6

Telephone 617-918-1143 Telephone: 214-655-6659

EPA Region 3 EPA Region 7

Telephone 215-814-5418 Telephone: 913-551-7247

EPA Region 4 EPA Region 8

Telephone 404-562-8033 Telephone: 303-312-6774

EPA Region 5 EPA Region 9

Telephone 312-886-6686 Telephone: 415-947-4246

EPA Region 10

Telephone 206-553-8665

Proposed NPL: Proposed National Priority List Sites

A site that has been proposed for listing on the National Priorities List through the issuance of a proposed rule in the Federal Register. EPA then accepts public comments on the site, responds to the comments, and places on the NPL those sites that continue to meet the requirements for listing.

Date of Government Version: 03/31/2010 Source: EPA
Date Data Arrived at EDR: 04/02/2010 Telephone: N/A

Date Made Active in Reports: 04/12/2010 Last EDR Contact: 07/14/2010

Number of Days to Update: 10 Next Scheduled EDR Contact: 10/25/2010
Data Release Frequency: Quarterly

NPL LIENS: Federal Superfund Liens

Federal Superfund Liens. Under the authority granted the USEPA by CERCLA of 1980, the USEPA has the authority to file liens against real property in order to recover remedial action expenditures or when the property owner received notification of potential liability. USEPA compiles a listing of filed notices of Superfund Liens.

Date of Government Version: 10/15/1991 Date Data Arrived at EDR: 02/02/1994 Date Made Active in Reports: 03/30/1994

Number of Days to Update: 56

Source: EPA Telephone: 202-564-4267 Last EDR Contact: 08/16/2010

Next Scheduled EDR Contact: 11/29/2010 Data Release Frequency: No Update Planned

Federal Delisted NPL site list

DELISTED NPL: National Priority List Deletions

The National Oil and Hazardous Substances Pollution Contingency Plan (NCP) establishes the criteria that the EPA uses to delete sites from the NPL. In accordance with 40 CFR 300.425.(e), sites may be deleted from the NPL where no further response is appropriate.

Date of Government Version: 03/31/2010 Date Data Arrived at EDR: 04/02/2010 Date Made Active in Reports: 04/12/2010

Number of Days to Update: 10

Source: EPA Telephone: N/A

Last EDR Contact: 07/14/2010

Next Scheduled EDR Contact: 10/25/2010 Data Release Frequency: Quarterly

Federal CERCLIS list

CERCLIS: Comprehensive Environmental Response, Compensation, and Liability Information System

CERCLIS contains data on potentially hazardous waste sites that have been reported to the USEPA by states, municipalities, private companies and private persons, pursuant to Section 103 of the Comprehensive Environmental Response, Compensation, and Liability Act (CERCLA). CERCLIS contains sites which are either proposed to or on the National Priorities List (NPL) and sites which are in the screening and assessment phase for possible inclusion on the NPL.

Date of Government Version: 01/29/2010
Date Data Arrived at EDR: 02/09/2010
Date Made Active in Reports: 04/12/2010

Number of Days to Update: 62

Source: EPA Telephone: 703-412-9810 Last EDR Contact: 09/02/2010

Next Scheduled EDR Contact: 10/11/2010 Data Release Frequency: Quarterly

FEDERAL FACILITY: Federal Facility Site Information listing

A listing of National Priority List (NPL) and Base Realignment and Closure (BRAC) sites found in the Comprehensive Environmental Response, Compensation and Liability Information System (CERCLIS) Database where EPAa??s Federal Facilities Restoration and Reuse Office is involved in cleanup activities.

Date of Government Version: 06/23/2009 Date Data Arrived at EDR: 01/15/2010 Date Made Active in Reports: 02/10/2010

Number of Days to Update: 26

Source: Environmental Protection Agency

Telephone: 703-603-8704 Last EDR Contact: 07/21/2010

Next Scheduled EDR Contact: 10/25/2010 Data Release Frequency: Varies

Federal CERCLIS NFRAP site List

CERCLIS-NFRAP: CERCLIS No Further Remedial Action Planned

Archived sites are sites that have been removed and archived from the inventory of CERCLIS sites. Archived status indicates that, to the best of EPA's knowledge, assessment at a site has been completed and that EPA has determined no further steps will be taken to list this site on the National Priorities List (NPL), unless information indicates this decision was not appropriate or other considerations require a recommendation for listing at a later time. This decision does not necessarily mean that there is no hazard associated with a given site; it only means that, based upon available information, the location is not judged to be a potential NPL site.

Date of Government Version: 06/23/2009 Date Data Arrived at EDR: 09/02/2009 Date Made Active in Reports: 09/21/2009

Number of Days to Update: 19

Source: EPA Telephone: 703-412-9810 Last EDR Contact: 09/02/2010

Next Scheduled EDR Contact: 12/13/2010 Data Release Frequency: Quarterly

Federal RCRA CORRACTS facilities list

CORRACTS: Corrective Action Report

CORRACTS identifies hazardous waste handlers with RCRA corrective action activity.

Date of Government Version: 03/25/2010 Date Data Arrived at EDR: 03/31/2010 Date Made Active in Reports: 05/27/2010

Number of Days to Update: 57

Source: EPA

Telephone: 800-424-9346 Last EDR Contact: 08/16/2010

Next Scheduled EDR Contact: 11/29/2010 Data Release Frequency: Quarterly

Federal RCRA non-CORRACTS TSD facilities list

RCRA-TSDF: RCRA - Treatment, Storage and Disposal

RCRAInfo is EPA's comprehensive information system, providing access to data supporting the Resource Conservation and Recovery Act (RCRA) of 1976 and the Hazardous and Solid Waste Amendments (HSWA) of 1984. The database includes selective information on sites which generate, transport, store, treat and/or dispose of hazardous waste as defined by the Resource Conservation and Recovery Act (RCRA). Transporters are individuals or entities that move hazardous waste from the generator offsite to a facility that can recycle, treat, store, or dispose of the waste. TSDFs treat, store, or dispose of the waste.

Date of Government Version: 02/17/2010
Date Data Arrived at EDR: 02/19/2010
Date Made Active in Reports: 05/17/2010

Number of Days to Update: 87

Source: Environmental Protection Agency

Telephone: 913-551-7003 Last EDR Contact: 08/19/2010

Next Scheduled EDR Contact: 10/18/2010 Data Release Frequency: Quarterly

Federal RCRA generators list

RCRA-LQG: RCRA - Large Quantity Generators

RCRAInfo is EPA's comprehensive information system, providing access to data supporting the Resource Conservation and Recovery Act (RCRA) of 1976 and the Hazardous and Solid Waste Amendments (HSWA) of 1984. The database includes selective information on sites which generate, transport, store, treat and/or dispose of hazardous waste as defined by the Resource Conservation and Recovery Act (RCRA). Large quantity generators (LQGs) generate over 1,000 kilograms (kg) of hazardous waste, or over 1 kg of acutely hazardous waste per month.

Date of Government Version: 02/17/2010
Date Data Arrived at EDR: 02/19/2010
Date Made Active in Reports: 05/17/2010

Number of Days to Update: 87

Source: Environmental Protection Agency

Telephone: 913-551-7003 Last EDR Contact: 08/19/2010

Next Scheduled EDR Contact: 10/18/2010 Data Release Frequency: Quarterly

RCRA-SQG: RCRA - Small Quantity Generators

RCRAInfo is EPA's comprehensive information system, providing access to data supporting the Resource Conservation and Recovery Act (RCRA) of 1976 and the Hazardous and Solid Waste Amendments (HSWA) of 1984. The database includes selective information on sites which generate, transport, store, treat and/or dispose of hazardous waste as defined by the Resource Conservation and Recovery Act (RCRA). Small quantity generators (SQGs) generate between 100 kg and 1,000 kg of hazardous waste per month.

Date of Government Version: 02/17/2010 Date Data Arrived at EDR: 02/19/2010 Date Made Active in Reports: 05/17/2010

Number of Days to Update: 87

Source: Environmental Protection Agency

Telephone: 913-551-7003 Last EDR Contact: 08/19/2010

Next Scheduled EDR Contact: 10/18/2010 Data Release Frequency: Quarterly

RCRA-CESQG: RCRA - Conditionally Exempt Small Quantity Generators

RCRAInfo is EPA's comprehensive information system, providing access to data supporting the Resource Conservation and Recovery Act (RCRA) of 1976 and the Hazardous and Solid Waste Amendments (HSWA) of 1984. The database includes selective information on sites which generate, transport, store, treat and/or dispose of hazardous waste as defined by the Resource Conservation and Recovery Act (RCRA). Conditionally exempt small quantity generators (CESQGs) generate less than 100 kg of hazardous waste, or less than 1 kg of acutely hazardous waste per month.

Date of Government Version: 02/17/2010 Date Data Arrived at EDR: 02/19/2010 Date Made Active in Reports: 05/17/2010

Number of Days to Update: 87

Source: Environmental Protection Agency

Telephone: 913-551-7003 Last EDR Contact: 08/19/2010

Next Scheduled EDR Contact: 10/18/2010 Data Release Frequency: Varies

Federal institutional controls / engineering controls registries

US ENG CONTROLS: Engineering Controls Sites List

A listing of sites with engineering controls in place. Engineering controls include various forms of caps, building foundations, liners, and treatment methods to create pathway elimination for regulated substances to enter environmental media or effect human health.

Date of Government Version: 12/20/2009 Date Data Arrived at EDR: 01/20/2010 Date Made Active in Reports: 04/12/2010

Number of Days to Update: 82

Source: Environmental Protection Agency

Telephone: 703-603-0695 Last EDR Contact: 09/13/2010

Next Scheduled EDR Contact: 12/27/2010 Data Release Frequency: Varies

US INST CONTROL: Sites with Institutional Controls

A listing of sites with institutional controls in place. Institutional controls include administrative measures, such as groundwater use restrictions, construction restrictions, property use restrictions, and post remediation care requirements intended to prevent exposure to contaminants remaining on site. Deed restrictions are generally required as part of the institutional controls.

Date of Government Version: 12/20/2009 Date Data Arrived at EDR: 01/20/2010 Date Made Active in Reports: 04/12/2010

Number of Days to Update: 82

Source: Environmental Protection Agency

Telephone: 703-603-0695 Last EDR Contact: 09/13/2010

Next Scheduled EDR Contact: 12/27/2010 Data Release Frequency: Varies

Federal ERNS list

ERNS: Emergency Response Notification System

Emergency Response Notification System. ERNS records and stores information on reported releases of oil and hazardous substances.

Date of Government Version: 07/09/2010 Date Data Arrived at EDR: 07/09/2010 Date Made Active in Reports: 08/17/2010

Number of Days to Update: 39

Source: National Response Center, United States Coast Guard

Telephone: 202-267-2180 Last EDR Contact: 07/09/2010

Next Scheduled EDR Contact: 10/18/2010 Data Release Frequency: Annually

State- and tribal - equivalent CERCLIS

SHWS: Registry of Confirmed Abandoned or Uncontrolled Hazardous Waste Disposal Sites

State Hazardous Waste Sites. State hazardous waste site records are the states' equivalent to CERCLIS. These sites may or may not already be listed on the federal CERCLIS list. Priority sites planned for cleanup using state funds (state equivalent of Superfund) are identified along with sites where cleanup will be paid for by potentially responsible parties. Available information varies by state.

Date of Government Version: 07/08/2010 Date Data Arrived at EDR: 07/12/2010 Date Made Active in Reports: 08/17/2010

Number of Days to Update: 36

Source: Department of Natural Resources

Telephone: 573-751-1990 Last EDR Contact: 09/07/2010

Next Scheduled EDR Contact: 12/20/2010 Data Release Frequency: Quarterly

HWS DETAIL: Registry Annual Report

Each site is described in detail in this annual report and includeds the following information: a general description of the site; a summary of any significant environmental problems at and near the site; a summary of any serious health problems in the immediate vicinity of the site; the status of any testing, monitoring or remedial actions in progress or recommended by the department.

Date of Government Version: 06/30/2009 Date Data Arrived at EDR: 03/24/2010 Date Made Active in Reports: 04/26/2010

Number of Days to Update: 33

Source: Department of Natural Resources

Telephone: 573-751-3176 Last EDR Contact: 09/15/2010

Next Scheduled EDR Contact: 12/02/5007 Data Release Frequency: Annually

State and tribal landfill and/or solid waste disposal site lists

SWF/LF: Solid Waste Facility List

Solid Waste Facilities/Landfill Sites. SWF/LF type records typically contain an inventory of solid waste disposal facilities or landfills in a particular state. Depending on the state, these may be active or inactive facilities or open dumps that failed to meet RCRA Subtitle D Section 4004 criteria for solid waste landfills or disposal sites

Date of Government Version: 08/03/2010 Date Data Arrived at EDR: 08/03/2010 Date Made Active in Reports: 08/12/2010

Number of Days to Update: 9

Source: Department of Natural Resources

Telephone: 573-751-5401 Last EDR Contact: 09/07/2010

Next Scheduled EDR Contact: 12/20/2010 Data Release Frequency: Quarterly

State and tribal leaking storage tank lists

LUST: Leaking Underground Storage Tanks

Leaking Underground Storage Tank Incident Reports. LUST records contain an inventory of reported leaking underground storage tank incidents. Not all states maintain these records, and the information stored varies by state.

Date of Government Version: 06/17/2010 Date Data Arrived at EDR: 06/18/2010 Date Made Active in Reports: 06/29/2010

Number of Days to Update: 11

Source: Department of Natural Resources

Telephone: 573-751-0135 Last EDR Contact: 06/18/2010

Next Scheduled EDR Contact: 10/04/2010 Data Release Frequency: Semi-Annually

LAST: Leaking Aboveground Storage Tanks
A listing of leaking aboveground storage tanks.

Date of Government Version: 06/17/2010 Date Data Arrived at EDR: 06/18/2010 Date Made Active in Reports: 06/29/2010

Number of Days to Update: 11

Source: Department of Natural Resources

Telephone: 573-751-6822 Last EDR Contact: 06/18/2010

Next Scheduled EDR Contact: 10/04/2010 Data Release Frequency: Quarterly

INDIAN LUST R9: Leaking Underground Storage Tanks on Indian Land LUSTs on Indian land in Arizona, California, New Mexico and Nevada

Date of Government Version: 05/27/2010 Date Data Arrived at EDR: 05/28/2010 Date Made Active in Reports: 08/09/2010

Number of Days to Update: 73

Source: Environmental Protection Agency

Telephone: 415-972-3372 Last EDR Contact: 08/02/2010

Next Scheduled EDR Contact: 11/15/2010 Data Release Frequency: Quarterly

INDIAN LUST R4: Leaking Underground Storage Tanks on Indian Land LUSTs on Indian land in Florida, Mississippi and North Carolina.

Date of Government Version: 05/19/2010 Date Data Arrived at EDR: 05/21/2010 Date Made Active in Reports: 08/09/2010

Number of Days to Update: 80

Source: EPA Region 4 Telephone: 404-562-8677 Last EDR Contact: 08/02/2010

Next Scheduled EDR Contact: 11/15/2010 Data Release Frequency: Semi-Annually

INDIAN LUST R10: Leaking Underground Storage Tanks on Indian Land LUSTs on Indian land in Alaska, Idaho, Oregon and Washington.

Date of Government Version: 05/04/2010 Date Data Arrived at EDR: 05/05/2010 Date Made Active in Reports: 05/27/2010

Number of Days to Update: 22

Source: EPA Region 10 Telephone: 206-553-2857 Last EDR Contact: 08/02/2010

Next Scheduled EDR Contact: 11/15/2010 Data Release Frequency: Quarterly

INDIAN LUST R1: Leaking Underground Storage Tanks on Indian Land
A listing of leaking underground storage tank locations on Indian Land.

Date of Government Version: 02/19/2009 Date Data Arrived at EDR: 02/19/2009 Date Made Active in Reports: 03/16/2009

Number of Days to Update: 25

Source: EPA Region 1 Telephone: 617-918-1313 Last EDR Contact: 08/02/2010

Next Scheduled EDR Contact: 11/15/2010 Data Release Frequency: Varies

INDIAN LUST R6: Leaking Underground Storage Tanks on Indian Land LUSTs on Indian land in New Mexico and Oklahoma.

Date of Government Version: 05/03/2010 Date Data Arrived at EDR: 05/05/2010 Date Made Active in Reports: 05/27/2010

Number of Days to Update: 22

Source: EPA Region 6 Telephone: 214-665-6597 Last EDR Contact: 08/02/2010

Next Scheduled EDR Contact: 11/15/2010 Data Release Frequency: Varies

INDIAN LUST R7: Leaking Underground Storage Tanks on Indian Land

LUSTs on Indian land in Iowa, Kansas, and Nebraska

Date of Government Version: 11/04/2009 Date Data Arrived at EDR: 05/04/2010 Date Made Active in Reports: 07/07/2010

Number of Days to Update: 64

Source: EPA Region 7 Telephone: 913-551-7003 Last EDR Contact: 08/11/2010

Next Scheduled EDR Contact: 11/15/2010 Data Release Frequency: Varies

INDIAN LUST R8: Leaking Underground Storage Tanks on Indian Land

LUSTs on Indian land in Colorado, Montana, North Dakota, South Dakota, Utah and Wyoming.

Date of Government Version: 05/24/2010
Date Data Arrived at EDR: 05/27/2010
Date Made Active in Reports: 08/09/2010

Number of Days to Update: 74

Source: EPA Region 8 Telephone: 303-312-6271 Last EDR Contact: 08/02/2010

Next Scheduled EDR Contact: 11/15/2010 Data Release Frequency: Quarterly

State and tribal registered storage tank lists

UST: Petroleum Storage Tanks

Registered Underground Storage Tanks. UST's are regulated under Subtitle I of the Resource Conservation and Recovery Act (RCRA) and must be registered with the state department responsible for administering the UST program. Available information varies by state program.

Date of Government Version: 06/17/2010 Date Data Arrived at EDR: 06/18/2010 Date Made Active in Reports: 06/23/2010

Number of Days to Update: 5

Source: Department of Natural Resources

Telephone: 573-751-0135 Last EDR Contact: 06/18/2010

Next Scheduled EDR Contact: 10/04/2010 Data Release Frequency: Semi-Annually

AST: Aboveground Petroleum Storage Tanks Registered Aboveground Storage Tanks.

Date of Government Version: 12/31/2009 Date Data Arrived at EDR: 12/31/2009 Date Made Active in Reports: 01/28/2010

Number of Days to Update: 28

Source: Department of Agriculture Telephone: 573-751-7062 Last EDR Contact: 07/16/2010

Next Scheduled EDR Contact: 10/04/2010 Data Release Frequency: Semi-Annually

INDIAN UST R8: Underground Storage Tanks on Indian Land

The Indian Underground Storage Tank (UST) database provides information about underground storage tanks on Indian land in EPA Region 8 (Colorado, Montana, North Dakota, South Dakota, Utah, Wyoming and 27 Tribal Nations).

Date of Government Version: 05/24/2010 Date Data Arrived at EDR: 05/27/2010 Date Made Active in Reports: 08/09/2010

Number of Days to Update: 74

Source: EPA Region 8 Telephone: 303-312-6137 Last EDR Contact: 08/02/2010

Next Scheduled EDR Contact: 11/15/2010 Data Release Frequency: Quarterly

INDIAN UST R7: Underground Storage Tanks on Indian Land

The Indian Underground Storage Tank (UST) database provides information about underground storage tanks on Indian land in EPA Region 7 (Iowa, Kansas, Missouri, Nebraska, and 9 Tribal Nations).

Date of Government Version: 04/01/2008 Date Data Arrived at EDR: 12/30/2008 Date Made Active in Reports: 03/16/2009

Number of Days to Update: 76

Source: EPA Region 7 Telephone: 913-551-7003 Last EDR Contact: 08/11/2010

Next Scheduled EDR Contact: 11/15/2010 Data Release Frequency: Varies

INDIAN UST R1: Underground Storage Tanks on Indian Land

The Indian Underground Storage Tank (UST) database provides information about underground storage tanks on Indian land in EPA Region 1 (Connecticut, Maine, Massachusetts, New Hampshire, Rhode Island, Vermont and ten Tribal Nations).

Date of Government Version: 02/19/2009 Date Data Arrived at EDR: 02/19/2009 Date Made Active in Reports: 03/16/2009

Number of Days to Update: 25

Source: EPA, Region 1 Telephone: 617-918-1313 Last EDR Contact: 08/02/2010

Next Scheduled EDR Contact: 11/15/2010 Data Release Frequency: Varies

INDIAN UST R9: Underground Storage Tanks on Indian Land

The Indian Underground Storage Tank (UST) database provides information about underground storage tanks on Indian land in EPA Region 9 (Arizona, California, Hawaii, Nevada, the Pacific Islands, and Tribal Nations).

Date of Government Version: 05/27/2010 Date Data Arrived at EDR: 05/28/2010 Date Made Active in Reports: 08/09/2010

Number of Days to Update: 73

Source: EPA Region 9 Telephone: 415-972-3368 Last EDR Contact: 08/02/2010

Next Scheduled EDR Contact: 11/15/2010 Data Release Frequency: Quarterly

INDIAN UST R4: Underground Storage Tanks on Indian Land

The Indian Underground Storage Tank (UST) database provides information about underground storage tanks on Indian land in EPA Region 4 (Alabama, Florida, Georgia, Kentucky, Mississippi, North Carolina, South Carolina, Tennessee and Tribal Nations)

Date of Government Version: 05/19/2010 Date Data Arrived at EDR: 05/21/2010 Date Made Active in Reports: 08/09/2010

Number of Days to Update: 80

Source: EPA Region 4 Telephone: 404-562-9424 Last EDR Contact: 08/02/2010

Next Scheduled EDR Contact: 11/15/2010 Data Release Frequency: Semi-Annually

INDIAN UST R10: Underground Storage Tanks on Indian Land

The Indian Underground Storage Tank (UST) database provides information about underground storage tanks on Indian land in EPA Region 10 (Alaska, Idaho, Oregon, Washington, and Tribal Nations).

Date of Government Version: 05/04/2010 Date Data Arrived at EDR: 05/05/2010 Date Made Active in Reports: 05/27/2010

Number of Days to Update: 22

Source: EPA Region 10 Telephone: 206-553-2857 Last EDR Contact: 08/02/2010

Next Scheduled EDR Contact: 11/15/2010 Data Release Frequency: Quarterly

INDIAN UST R6: Underground Storage Tanks on Indian Land

The Indian Underground Storage Tank (UST) database provides information about underground storage tanks on Indian land in EPA Region 6 (Louisiana, Arkansas, Oklahoma, New Mexico, Texas and 65 Tribes).

Date of Government Version: 05/03/2010 Date Data Arrived at EDR: 05/05/2010 Date Made Active in Reports: 05/27/2010

Number of Days to Update: 22

Source: EPA Region 6 Telephone: 214-665-7591 Last EDR Contact: 08/02/2010

Next Scheduled EDR Contact: 11/15/2010 Data Release Frequency: Semi-Annually

INDIAN UST R5: Underground Storage Tanks on Indian Land

The Indian Underground Storage Tank (UST) database provides information about underground storage tanks on Indian land in EPA Region 5 (Michigan, Minnesota and Wisconsin and Tribal Nations).

Date of Government Version: 02/11/2010 Date Data Arrived at EDR: 02/11/2010 Date Made Active in Reports: 04/12/2010

Number of Days to Update: 60

Source: EPA Region 5 Telephone: 312-886-6136 Last EDR Contact: 08/02/2010

Next Scheduled EDR Contact: 11/15/2010 Data Release Frequency: Varies

FEMA UST: Underground Storage Tank Listing

A listing of all FEMA owned underground storage tanks.

Date of Government Version: 01/01/2010 Date Data Arrived at EDR: 02/16/2010 Date Made Active in Reports: 04/12/2010

Number of Days to Update: 55

Source: FEMA

Telephone: 202-646-5797 Last EDR Contact: 07/19/2010

Next Scheduled EDR Contact: 11/01/2010 Data Release Frequency: Varies

State and tribal institutional control / engineering control registries

AUL: Sites with Controls

Activity and use limitations include both engineering controls and institutional controls.

Date of Government Version: 05/17/2010 Date Data Arrived at EDR: 06/23/2010 Date Made Active in Reports: 06/29/2010

Number of Days to Update: 6

Source: Department of Natural Resources

Telephone: 573-751-3176 Last EDR Contact: 06/23/2010

Next Scheduled EDR Contact: 10/04/2010 Data Release Frequency: Varies

State and tribal voluntary cleanup sites

INDIAN VCP R1: Voluntary Cleanup Priority Listing

A listing of voluntary cleanup priority sites located on Indian Land located in Region 1.

Date of Government Version: 04/02/2008 Date Data Arrived at EDR: 04/22/2008 Date Made Active in Reports: 05/19/2008

Number of Days to Update: 27

Source: EPA, Region 1 Telephone: 617-918-1102 Last EDR Contact: 07/08/2010

Next Scheduled EDR Contact: 10/18/2010 Data Release Frequency: Varies

INDIAN VCP R7: Voluntary Cleanup Priority Lisitng

A listing of voluntary cleanup priority sites located on Indian Land located in Region 7.

Date of Government Version: 03/20/2008 Date Data Arrived at EDR: 04/22/2008 Date Made Active in Reports: 05/19/2008

Number of Days to Update: 27

Source: EPA, Region 7 Telephone: 913-551-7365 Last EDR Contact: 04/20/2009

Next Scheduled EDR Contact: 07/20/2009 Data Release Frequency: Varies

VCP: Sites Participating in the Voluntary Cleanup Program Sites participating in the Voluntary Cleanup Program.

Date of Government Version: 05/17/2010 Date Data Arrived at EDR: 06/23/2010 Date Made Active in Reports: 06/29/2010

Number of Days to Update: 6

Source: Department of Natural Resources

Telephone: 573-526-8913 Last EDR Contact: 06/23/2010

Next Scheduled EDR Contact: 10/04/2010 Data Release Frequency: Semi-Annually

State and tribal Brownfields sites

BROWNFIELDS: Brownfields Site List

Brownfields are sites where redevelopment and reuse is hampered by known or suspected contamination with hazardous substances. While many brownfield sites are minimally contaminated, potential environmental liability can be a problem for owners, operators, prospective buyers and financial institutions. Because of the large number of these sites, their economic impact especially in heavily industrial areas is substantial.

Date of Government Version: 05/17/2010 Date Data Arrived at EDR: 06/23/2010 Date Made Active in Reports: 06/29/2010

Number of Days to Update: 6

Source: Department of Natural Resources

Telephone: 573-526-8913 Last EDR Contact: 06/23/2010

Next Scheduled EDR Contact: 10/04/2010 Data Release Frequency: Semi-Annually

ADDITIONAL ENVIRONMENTAL RECORDS

Local Brownfield lists

US BROWNFIELDS: A Listing of Brownfields Sites

Included in the listing are brownfields properties addresses by Cooperative Agreement Recipients and brownfields properties addressed by Targeted Brownfields Assessments. Targeted Brownfields Assessments-EPA's Targeted Brownfields Assessments (TBA) program is designed to help states, tribes, and municipalities--especially those without EPA Brownfields Assessment Demonstration Pilots--minimize the uncertainties of contamination often associated with brownfields. Under the TBA program, EPA provides funding and/or technical assistance for environmental assessments at brownfields sites throughout the country. Targeted Brownfields Assessments supplement and work with other efforts under EPA's Brownfields Initiative to promote cleanup and redevelopment of brownfields. Cooperative Agreement Recipients-States, political subdivisions, territories, and Indian tribes become Brownfields Cleanup Revolving Loan Fund (BCRLF) cooperative agreement recipients when they enter into BCRLF cooperative agreements with the U.S. EPA selects BCRLF cooperative agreement recipients based on a proposal and application process. BCRLF cooperative agreement recipients must use EPA funds provided through BCRLF cooperative agreement for specified brownfields-related cleanup activities.

Date of Government Version: 06/24/2010 Date Data Arrived at EDR: 06/25/2010 Date Made Active in Reports: 08/17/2010

Number of Days to Update: 53

Source: Environmental Protection Agency

Telephone: 202-566-2777 Last EDR Contact: 06/25/2010

Next Scheduled EDR Contact: 10/11/2010 Data Release Frequency: Semi-Annually

Local Lists of Landfill / Solid Waste Disposal Sites

ODI: Open Dump Inventory

An open dump is defined as a disposal facility that does not comply with one or more of the Part 257 or Part 258 Subtitle D Criteria.

Date of Government Version: 06/30/1985 Date Data Arrived at EDR: 08/09/2004 Date Made Active in Reports: 09/17/2004

Number of Days to Update: 39

Source: Environmental Protection Agency

Telephone: 800-424-9346 Last EDR Contact: 06/09/2004 Next Scheduled EDR Contact: N/A

Data Release Frequency: No Update Planned

DEBRIS REGION 9: Torres Martinez Reservation Illegal Dump Site Locations

A listing of illegal dump sites location on the Torres Martinez Indian Reservation located in eastern Riverside County and northern Imperial County, California.

Source: EPA, Region 9 Telephone: 415-947-4219

Last EDR Contact: 07/28/2010

Data Release Frequency: Varies

Date of Government Version: 01/12/2009 Date Data Arrived at EDR: 05/07/2009 Date Made Active in Reports: 09/21/2009

Number of Days to Update: 137

SWRCY: Solid Waste Recycling Facilities A listing of recycling center locations.

> Date of Government Version: 11/05/2009 Date Data Arrived at EDR: 12/23/2009 Date Made Active in Reports: 01/21/2010

Number of Days to Update: 29

Source: Department of Natural Resources

Next Scheduled EDR Contact: 09/20/2010

Telephone: 573-526-3944 Last EDR Contact: 09/07/2010

Next Scheduled EDR Contact: 12/20/2010 Data Release Frequency: Varies

HIST LF: Solid Waste Facility Database List

This database contains detailed information per site. It is no longer maintained by the Department of Natural Resources. For current information on solid waste facilities/landfills see the SWF/LF database.

Date of Government Version: 04/12/2005 Date Data Arrived at EDR: 07/19/2006 Date Made Active in Reports: 08/18/2006

Number of Days to Update: 30

Source: Department of Natural Resources

Telephone: 573-751-5401 Last EDR Contact: 01/12/2009

Next Scheduled EDR Contact: 04/13/2009 Data Release Frequency: No Update Planned

INDIAN ODI: Report on the Status of Open Dumps on Indian Lands

Location of open dumps on Indian land.

Date of Government Version: 12/31/1998 Date Data Arrived at EDR: 12/03/2007 Date Made Active in Reports: 01/24/2008

Number of Days to Update: 52

Source: Environmental Protection Agency

Telephone: 703-308-8245 Last EDR Contact: 09/07/2010

Next Scheduled EDR Contact: 11/22/2010 Data Release Frequency: Varies

Local Lists of Hazardous waste / Contaminated Sites

US CDL: Clandestine Drug Labs

A listing of clandestine drug lab locations. The U.S. Department of Justice ("the Department") provides this web site as a public service. It contains addresses of some locations where law enforcement agencies reported they found chemicals or other items that indicated the presence of either clandestine drug laboratories or dumpsites. In most cases, the source of the entries is not the Department, and the Department has not verified the entry and does not guarantee its accuracy. Members of the public must verify the accuracy of all entries by, for example, contacting local law enforcement and local health departments.

Date of Government Version: 05/07/2010 Date Data Arrived at EDR: 06/18/2010 Date Made Active in Reports: 08/17/2010

Number of Days to Update: 60

Source: Drug Enforcement Administration

Telephone: 202-307-1000 Last EDR Contact: 03/08/2010

Next Scheduled EDR Contact: 09/20/2010 Data Release Frequency: Quarterly

DEL SHWS: Registry Sites Withdrawn or Deleted

A list of sites that were removed from the Registry or for which Registry action was suspended due to cleanup.

Date of Government Version: 07/08/2010 Date Data Arrived at EDR: 07/12/2010 Date Made Active in Reports: 08/17/2010

Number of Days to Update: 36

Source: Department of Natural Resources

Telephone: 573-522-3710 Last EDR Contact: 09/07/2010

Next Scheduled EDR Contact: 12/20/2010 Data Release Frequency: Annually

CDL: Environmental Emergency Response System

Incidents reported to the Department of Natural Resources where drug lab materials were involved.

Date of Government Version: 05/24/2010 Date Data Arrived at EDR: 06/23/2010 Date Made Active in Reports: 06/29/2010

Number of Days to Update: 6

Source: Department of Natural Resources

Telephone: 573-751-3443 Last EDR Contact: 06/23/2010

Next Scheduled EDR Contact: 10/04/2010 Data Release Frequency: Varies

US HIST CDL: National Clandestine Laboratory Register

A listing of clandestine drug lab locations. The U.S. Department of Justice ("the Department") provides this web site as a public service. It contains addresses of some locations where law enforcement agencies reported they found chemicals or other items that indicated the presence of either clandestine drug laboratories or dumpsites. In most cases, the source of the entries is not the Department, and the Department has not verified the entry and does not guarantee its accuracy. Members of the public must verify the accuracy of all entries by, for example, contacting local law enforcement and local health departments.

Date of Government Version: 09/01/2007 Date Data Arrived at EDR: 11/19/2008 Date Made Active in Reports: 03/30/2009

Number of Days to Update: 131

Source: Drug Enforcement Administration

Telephone: 202-307-1000 Last EDR Contact: 03/23/2009

Next Scheduled EDR Contact: 06/22/2009 Data Release Frequency: No Update Planned

Local Land Records

LIENS 2: CERCLA Lien Information

A Federal CERCLA ('Superfund') lien can exist by operation of law at any site or property at which EPA has spent Superfund monies. These monies are spent to investigate and address releases and threatened releases of contamination. CERCLIS provides information as to the identity of these sites and properties.

Date of Government Version: 05/06/2010 Date Data Arrived at EDR: 05/11/2010 Date Made Active in Reports: 08/09/2010

Number of Days to Update: 90

Source: Environmental Protection Agency

Telephone: 202-564-6023 Last EDR Contact: 08/02/2010

Next Scheduled EDR Contact: 11/15/2010 Data Release Frequency: Varies

LUCIS: Land Use Control Information System

LUCIS contains records of land use control information pertaining to the former Navy Base Realignment and Closure properties.

Date of Government Version: 12/09/2005 Date Data Arrived at EDR: 12/11/2006 Date Made Active in Reports: 01/11/2007

Number of Days to Update: 31

Source: Department of the Navy Telephone: 843-820-7326 Last EDR Contact: 09/08/2010

Next Scheduled EDR Contact: 12/06/2010 Data Release Frequency: Varies

Records of Emergency Release Reports

HMIRS: Hazardous Materials Information Reporting System

Hazardous Materials Incident Report System. HMIRS contains hazardous material spill incidents reported to DOT.

Date of Government Version: 04/06/2010 Date Data Arrived at EDR: 04/07/2010 Date Made Active in Reports: 05/27/2010

Number of Days to Update: 50

Source: U.S. Department of Transportation

Telephone: 202-366-4555 Last EDR Contact: 07/09/2010

Next Scheduled EDR Contact: 10/18/2010 Data Release Frequency: Annually

SPILLS: Environmental Response Tracking Database

Releases of hazardous substances reported to the department's Environmental Emergency Response (EER) section.

Date of Government Version: 05/24/2010 Date Data Arrived at EDR: 06/23/2010 Date Made Active in Reports: 06/29/2010

Number of Days to Update: 6

Source: Department of Natural Resources

Telephone: 573-526-3349 Last EDR Contact: 06/23/2010

Next Scheduled EDR Contact: 10/04/2010 Data Release Frequency: Semi-Annually

Other Ascertainable Records

RCRA-NonGen: RCRA - Non Generators

RCRAInfo is EPA's comprehensive information system, providing access to data supporting the Resource Conservation and Recovery Act (RCRA) of 1976 and the Hazardous and Solid Waste Amendments (HSWA) of 1984. The database includes selective information on sites which generate, transport, store, treat and/or dispose of hazardous waste as defined by the Resource Conservation and Recovery Act (RCRA). Non-Generators do not presently generate hazardous waste.

Date of Government Version: 02/17/2010 Date Data Arrived at EDR: 02/19/2010 Date Made Active in Reports: 05/17/2010

Number of Days to Update: 87

Source: Environmental Protection Agency

Telephone: 913-551-7003 Last EDR Contact: 08/19/2010

Next Scheduled EDR Contact: 10/18/2010 Data Release Frequency: Varies

DOT OPS: Incident and Accident Data

Department of Transporation, Office of Pipeline Safety Incident and Accident data.

Date of Government Version: 01/12/2010 Date Data Arrived at EDR: 02/09/2010 Date Made Active in Reports: 04/12/2010

Number of Days to Update: 62

Source: Department of Transporation, Office of Pipeline Safety

Telephone: 202-366-4595 Last EDR Contact: 08/11/2010

Next Scheduled EDR Contact: 11/22/2010 Data Release Frequency: Varies

DOD: Department of Defense Sites

This data set consists of federally owned or administered lands, administered by the Department of Defense, that have any area equal to or greater than 640 acres of the United States, Puerto Rico, and the U.S. Virgin Islands.

Date of Government Version: 12/31/2005 Date Data Arrived at EDR: 11/10/2006 Date Made Active in Reports: 01/11/2007

Number of Days to Update: 62

Source: USGS

Telephone: 703-692-8801 Last EDR Contact: 07/22/2010

Next Scheduled EDR Contact: 11/01/2010 Data Release Frequency: Semi-Annually

FUDS: Formerly Used Defense Sites

The listing includes locations of Formerly Used Defense Sites properties where the US Army Corps of Engineers is actively working or will take necessary cleanup actions.

Date of Government Version: 12/31/2008 Date Data Arrived at EDR: 09/30/2009 Date Made Active in Reports: 12/01/2009

Number of Days to Update: 62

Source: U.S. Army Corps of Engineers

Telephone: 202-528-4285 Last EDR Contact: 09/14/2010

Next Scheduled EDR Contact: 12/27/2010 Data Release Frequency: Varies

CONSENT: Superfund (CERCLA) Consent Decrees

Major legal settlements that establish responsibility and standards for cleanup at NPL (Superfund) sites. Released periodically by United States District Courts after settlement by parties to litigation matters.

Date of Government Version: 04/11/2010 Date Data Arrived at EDR: 04/19/2010 Date Made Active in Reports: 05/17/2010

Number of Days to Update: 28

Source: Department of Justice, Consent Decree Library

Telephone: Varies

Last EDR Contact: 07/08/2010

Next Scheduled EDR Contact: 10/18/2010

Data Release Frequency: Varies

ROD: Records Of Decision

Record of Decision. ROD documents mandate a permanent remedy at an NPL (Superfund) site containing technical and health information to aid in the cleanup.

Date of Government Version: 06/01/2010 Date Data Arrived at EDR: 06/16/2010 Date Made Active in Reports: 08/17/2010

Number of Days to Update: 62

Source: EPA

Telephone: 703-416-0223 Last EDR Contact: 09/15/2010

Next Scheduled EDR Contact: 12/27/2010 Data Release Frequency: Annually

UMTRA: Uranium Mill Tailings Sites

Uranium ore was mined by private companies for federal government use in national defense programs. When the mills shut down, large piles of the sand-like material (mill tailings) remain after uranium has been extracted from the ore. Levels of human exposure to radioactive materials from the piles are low; however, in some cases tailings were used as construction materials before the potential health hazards of the tailings were recognized.

Date of Government Version: 01/05/2009 Date Data Arrived at EDR: 05/07/2009 Date Made Active in Reports: 05/08/2009

Number of Days to Update: 1

Source: Department of Energy Telephone: 505-845-0011 Last EDR Contact: 09/01/2010

Next Scheduled EDR Contact: 12/13/2010 Data Release Frequency: Varies

MINES: Mines Master Index File

Contains all mine identification numbers issued for mines active or opened since 1971. The data also includes violation information.

Date of Government Version: 05/07/2010 Date Data Arrived at EDR: 06/09/2010 Date Made Active in Reports: 08/30/2010

Number of Days to Update: 82

Source: Department of Labor, Mine Safety and Health Administration

Telephone: 303-231-5959 Last EDR Contact: 09/09/2010

Next Scheduled EDR Contact: 12/20/2010 Data Release Frequency: Semi-Annually

TRIS: Toxic Chemical Release Inventory System

Toxic Release Inventory System. TRIS identifies facilities which release toxic chemicals to the air, water and land in reportable quantities under SARA Title III Section 313.

Date of Government Version: 12/31/2008 Date Data Arrived at EDR: 01/13/2010 Date Made Active in Reports: 02/18/2010

Number of Days to Update: 36

Source: EPA

Telephone: 202-566-0250 Last EDR Contact: 09/01/2010

Next Scheduled EDR Contact: 12/13/2010 Data Release Frequency: Annually

TSCA: Toxic Substances Control Act

Toxic Substances Control Act. TSCA identifies manufacturers and importers of chemical substances included on the TSCA Chemical Substance Inventory list. It includes data on the production volume of these substances by plant site.

Date of Government Version: 12/31/2002 Date Data Arrived at EDR: 04/14/2006 Date Made Active in Reports: 05/30/2006

Number of Days to Update: 46

Source: EPA

Telephone: 202-260-5521 Last EDR Contact: 07/07/2010

Next Scheduled EDR Contact: 10/11/2010 Data Release Frequency: Every 4 Years

FTTS: FIFRA/ TSCA Tracking System - FIFRA (Federal Insecticide, Fungicide, & Rodenticide Act)/TSCA (Toxic Substances Control Act)

FTTS tracks administrative cases and pesticide enforcement actions and compliance activities related to FIFRA, TSCA and EPCRA (Emergency Planning and Community Right-to-Know Act). To maintain currency, EDR contacts the Agency on a quarterly basis.

Date of Government Version: 04/09/2009 Date Data Arrived at EDR: 04/16/2009 Date Made Active in Reports: 05/11/2009

Number of Days to Update: 25

Source: EPA/Office of Prevention, Pesticides and Toxic Substances

Telephone: 202-566-1667 Last EDR Contact: 08/30/2010

Next Scheduled EDR Contact: 12/13/2010 Data Release Frequency: Quarterly

FTTS INSP: FIFRA/ TSCA Tracking System - FIFRA (Federal Insecticide, Fungicide, & Rodenticide Act)/TSCA (Toxic Substances Control Act) A listing of FIFRA/TSCA Tracking System (FTTS) inspections and enforcements.

Date of Government Version: 04/09/2009 Date Data Arrived at EDR: 04/16/2009 Date Made Active in Reports: 05/11/2009

Number of Days to Update: 25

Source: EPA

Telephone: 202-566-1667 Last EDR Contact: 08/30/2010

Next Scheduled EDR Contact: 12/13/2010 Data Release Frequency: Quarterly

HIST FTTS: FIFRA/TSCA Tracking System Administrative Case Listing

A complete administrative case listing from the FIFRA/TSCA Tracking System (FTTS) for all ten EPA regions. The information was obtained from the National Compliance Database (NCDB). NCDB supports the implementation of FIFRA (Federal Insecticide, Fungicide, and Rodenticide Act) and TSCA (Toxic Substances Control Act). Some EPA regions are now closing out records. Because of that, and the fact that some EPA regions are not providing EPA Headquarters with updated records, it was decided to create a HIST FTTS database. It included records that may not be included in the newer FTTS database updates. This database is no longer updated.

Date of Government Version: 10/19/2006 Date Data Arrived at EDR: 03/01/2007 Date Made Active in Reports: 04/10/2007

Number of Days to Update: 40

Source: Environmental Protection Agency

Telephone: 202-564-2501 Last EDR Contact: 12/17/2007

Next Scheduled EDR Contact: 03/17/2008 Data Release Frequency: No Update Planned

HIST FTTS INSP: FIFRA/TSCA Tracking System Inspection & Enforcement Case Listing

A complete inspection and enforcement case listing from the FIFRA/TSCA Tracking System (FTTS) for all ten EPA regions. The information was obtained from the National Compliance Database (NCDB). NCDB supports the implementation of FIFRA (Federal Insecticide, Fungicide, and Rodenticide Act) and TSCA (Toxic Substances Control Act). Some EPA regions are now closing out records. Because of that, and the fact that some EPA regions are not providing EPA Headquarters with updated records, it was decided to create a HIST FTTS database. It included records that may not be included in the newer FTTS database updates. This database is no longer updated.

Date of Government Version: 10/19/2006 Date Data Arrived at EDR: 03/01/2007 Date Made Active in Reports: 04/10/2007

Number of Days to Update: 40

Source: Environmental Protection Agency

Telephone: 202-564-2501 Last EDR Contact: 12/17/2008

Next Scheduled EDR Contact: 03/17/2008 Data Release Frequency: No Update Planned

SSTS: Section 7 Tracking Systems

Section 7 of the Federal Insecticide, Fungicide and Rodenticide Act, as amended (92 Stat. 829) requires all registered pesticide-producing establishments to submit a report to the Environmental Protection Agency by March 1st each year. Each establishment must report the types and amounts of pesticides, active ingredients and devices being produced, and those having been produced and sold or distributed in the past year.

Date of Government Version: 12/31/2008 Date Data Arrived at EDR: 01/06/2010 Date Made Active in Reports: 02/10/2010

Number of Days to Update: 35

Source: EPA

Telephone: 202-564-4203 Last EDR Contact: 08/16/2010

Next Scheduled EDR Contact: 11/15/2010 Data Release Frequency: Annually

ICIS: Integrated Compliance Information System

The Integrated Compliance Information System (ICIS) supports the information needs of the national enforcement and compliance program as well as the unique needs of the National Pollutant Discharge Elimination System (NPDES) program.

Date of Government Version: 04/24/2010 Date Data Arrived at EDR: 04/29/2010 Date Made Active in Reports: 05/17/2010

Number of Days to Update: 18

Source: Environmental Protection Agency

Telephone: 202-564-5088 Last EDR Contact: 06/25/2010

Next Scheduled EDR Contact: 10/11/2010 Data Release Frequency: Quarterly

PADS: PCB Activity Database System

PCB Activity Database. PADS Identifies generators, transporters, commercial storers and/or brokers and disposers of PCB's who are required to notify the EPA of such activities.

Date of Government Version: 02/01/2010
Date Data Arrived at EDR: 04/22/2010
Date Made Active in Reports: 08/09/2010
Number of Page to Undetect 100

Number of Days to Update: 109

Source: EPA

Telephone: 202-566-0500 Last EDR Contact: 07/30/2010

Next Scheduled EDR Contact: 11/01/2010 Data Release Frequency: Annually

MLTS: Material Licensing Tracking System

MLTS is maintained by the Nuclear Regulatory Commission and contains a list of approximately 8,100 sites which possess or use radioactive materials and which are subject to NRC licensing requirements. To maintain currency, EDR contacts the Agency on a quarterly basis.

Date of Government Version: 03/18/2010 Date Data Arrived at EDR: 04/06/2010 Date Made Active in Reports: 05/27/2010

Number of Days to Update: 51

Source: Nuclear Regulatory Commission

Telephone: 301-415-7169 Last EDR Contact: 09/13/2010

Next Scheduled EDR Contact: 12/27/2010 Data Release Frequency: Quarterly

RADINFO: Radiation Information Database

The Radiation Information Database (RADINFO) contains information about facilities that are regulated by U.S. Environmental Protection Agency (EPA) regulations for radiation and radioactivity.

Date of Government Version: 07/13/2010 Date Data Arrived at EDR: 07/14/2010 Date Made Active in Reports: 08/09/2010

Number of Days to Update: 26

Source: Environmental Protection Agency

Telephone: 202-343-9775 Last EDR Contact: 07/14/2010

Next Scheduled EDR Contact: 10/25/2010 Data Release Frequency: Quarterly

FINDS: Facility Index System/Facility Registry System

Facility Index System. FINDS contains both facility information and 'pointers' to other sources that contain more detail. EDR includes the following FINDS databases in this report: PCS (Permit Compliance System), AIRS (Aerometric Information Retrieval System), DOCKET (Enforcement Docket used to manage and track information on civil judicial enforcement cases for all environmental statutes), FURS (Federal Underground Injection Control), C-DOCKET (Criminal Docket System used to track criminal enforcement actions for all environmental statutes), FFIS (Federal Facilities Information System), STATE (State Environmental Laws and Statutes), and PADS (PCB Activity Data System).

Date of Government Version: 04/14/2010 Date Data Arrived at EDR: 04/16/2010 Date Made Active in Reports: 05/27/2010

Number of Days to Update: 41

Source: EPA

Telephone: (913) 551-7003 Last EDR Contact: 09/15/2010

Next Scheduled EDR Contact: 12/27/2010 Data Release Frequency: Quarterly

RAATS: RCRA Administrative Action Tracking System

RCRA Administration Action Tracking System. RAATS contains records based on enforcement actions issued under RCRA pertaining to major violators and includes administrative and civil actions brought by the EPA. For administration actions after September 30, 1995, data entry in the RAATS database was discontinued. EPA will retain a copy of the database for historical records. It was necessary to terminate RAATS because a decrease in agency resources made it impossible to continue to update the information contained in the database.

Date of Government Version: 04/17/1995 Date Data Arrived at EDR: 07/03/1995 Date Made Active in Reports: 08/07/1995

Number of Days to Update: 35

Source: EPA

Telephone: 202-564-4104 Last EDR Contact: 06/02/2008

Next Scheduled EDR Contact: 09/01/2008

Data Release Frequency: No Update Planned

BRS: Biennial Reporting System

The Biennial Reporting System is a national system administered by the EPA that collects data on the generation and management of hazardous waste. BRS captures detailed data from two groups: Large Quantity Generators (LQG) and Treatment, Storage, and Disposal Facilities.

Date of Government Version: 12/31/2007 Date Data Arrived at EDR: 02/25/2010 Date Made Active in Reports: 05/12/2010

Number of Days to Update: 76

Source: EPA/NTIS Telephone: 800-424-9346 Last EDR Contact: 08/24/2010

Next Scheduled EDR Contact: 12/06/2010 Data Release Frequency: Biennially

UIC: Underground Injection Wells Database

A listing of underground injection well locations. The UIC Program is responsible for regulating the construction, operation, permitting, and closure of injection wells that place fluids underground for storage or disposal.

Date of Government Version: 08/05/2010 Date Data Arrived at EDR: 08/06/2010 Date Made Active in Reports: 08/12/2010

Number of Days to Update: 6

Source: Department of Natural Resources

Telephone: 573-368-2183 Last EDR Contact: 08/02/2010

Next Scheduled EDR Contact: 11/15/2010 Data Release Frequency: Varies

DRYCLEANERS: Drycleaners in Missouri Listing

A listing of drycleaner facilities that are potentially eligible for reimbursement of department approved cleanup costs under the Drycleaning Environmental Response Trust Fund.

Date of Government Version: 06/24/2010 Date Data Arrived at EDR: 06/24/2010 Date Made Active in Reports: 08/17/2010

Number of Days to Update: 54

Source: Department of Natural Resources

Telephone: 573-526-8913 Last EDR Contact: 06/21/2010

Next Scheduled EDR Contact: 10/04/2010 Data Release Frequency: Varies

RRC: Certified Hazardous Waste Resource Recovery Facilities

Facilities that take hazardous waste material, either from on-site or off-site, and make it re-usable.

Date of Government Version: 06/11/2010 Date Data Arrived at EDR: 06/24/2010 Date Made Active in Reports: 08/17/2010

Number of Days to Update: 54

Source: Department of Natural Resources

Telephone: 573-751-3176 Last EDR Contact: 09/14/2010

Next Scheduled EDR Contact: 12/06/2010 Data Release Frequency: Semi-Annually

NPDES: Permitted Facility Listing

A listing of permitted facilities from the Water Pollution Branch.

Date of Government Version: 10/13/2009 Date Data Arrived at EDR: 10/15/2009 Date Made Active in Reports: 10/23/2009

Number of Days to Update: 8

Source: Department of Natural Resources

Telephone: 573-751-7023 Last EDR Contact: 09/02/2010

Next Scheduled EDR Contact: 10/25/2010 Data Release Frequency: Varies

AIRS: Permit Facility Listing

A listing of Air Pollution Control Program permits.

Date of Government Version: 06/21/2010 Date Data Arrived at EDR: 06/22/2010 Date Made Active in Reports: 08/17/2010

Number of Days to Update: 56

Source: Department of Natural Resources

Telephone: 573-751-4817 Last EDR Contact: 06/21/2010

Next Scheduled EDR Contact: 10/04/2010 Data Release Frequency: Varies

INDIAN RESERV: Indian Reservations

This map layer portrays Indian administered lands of the United States that have any area equal to or greater than 640 acres.

Date of Government Version: 12/31/2005 Date Data Arrived at EDR: 12/08/2006 Date Made Active in Reports: 01/11/2007

Number of Days to Update: 34

Source: USGS

Telephone: 202-208-3710 Last EDR Contact: 07/22/2010

Next Scheduled EDR Contact: 11/01/2010 Data Release Frequency: Semi-Annually

SCRD DRYCLEANERS: State Coalition for Remediation of Drycleaners Listing

The State Coalition for Remediation of Drycleaners was established in 1998, with support from the U.S. EPA Office of Superfund Remediation and Technology Innovation. It is comprised of representatives of states with established drycleaner remediation programs. Currently the member states are Alabama, Connecticut, Florida, Illinois, Kansas, Minnesota, Missouri, North Carolina, Oregon, South Carolina, Tennessee, Texas, and Wisconsin.

Date of Government Version: 05/12/2010 Date Data Arrived at EDR: 05/13/2010 Date Made Active in Reports: 08/17/2010

Number of Days to Update: 96

Source: Environmental Protection Agency

Telephone: 615-532-8599 Last EDR Contact: 08/23/2010

Next Scheduled EDR Contact: 11/08/2010 Data Release Frequency: Varies

PCB TRANSFORMER: PCB Transformer Registration Database

The database of PCB transformer registrations that includes all PCB registration submittals.

Date of Government Version: 01/01/2008 Date Data Arrived at EDR: 02/18/2009 Date Made Active in Reports: 05/29/2009

Number of Days to Update: 100

Source: Environmental Protection Agency

Telephone: 202-566-0517 Last EDR Contact: 08/10/2010

Next Scheduled EDR Contact: 11/15/2010 Data Release Frequency: Varies

COAL ASH EPA: Coal Combustion Residues Surface Impoundments List

A listing of coal combustion residues surface impoundments with high hazard potential ratings.

Date of Government Version: 11/09/2009 Date Data Arrived at EDR: 12/18/2009 Date Made Active in Reports: 02/10/2010

Number of Days to Update: 54

Source: Environmental Protection Agency

Telephone: N/A

Last EDR Contact: 09/15/2010

Next Scheduled EDR Contact: 12/27/2010 Data Release Frequency: Varies

COAL ASH DOE: Sleam-Electric Plan Operation Data

A listing of power plants that store ash in surface ponds.

Date of Government Version: 12/31/2005 Date Data Arrived at EDR: 08/07/2009 Date Made Active in Reports: 10/22/2009

Number of Days to Update: 76

Source: Department of Energy Telephone: 202-586-8719 Last EDR Contact: 07/21/2010

Next Scheduled EDR Contact: 11/01/2010 Data Release Frequency: Varies

FINANCIAL ASSURANCE: Financial Assurance Information Listing

Financial Assurance information.

Date of Government Version: 06/14/2010 Date Data Arrived at EDR: 06/16/2010 Date Made Active in Reports: 06/29/2010

Number of Days to Update: 13

Source: Department of Natural Resources

Telephone: 573-751-3553 Last EDR Contact: 09/13/2010

Next Scheduled EDR Contact: 12/27/2010 Data Release Frequency: Varies

FINANCIAL ASSURANCE 2: Financial Assurance Information Listing

Financial assurance information for solid waste facilities. Financial assurance is intended to ensure that resources are available to pay for the cost of closure, post-closure care, and corrective measures if the owner or operator of a regulated facility is unable or unwilling to pay

Date of Government Version: 05/12/2010 Date Data Arrived at EDR: 06/15/2010 Date Made Active in Reports: 06/29/2010

Number of Days to Update: 14

Source: Department of Natural Resources Telephone: 573-751-5401

Last EDR Contact: 09/15/2010

Next Scheduled EDR Contact: 12/27/2010 Data Release Frequency: Varies

COAL ASH: Coal Ash Disposal Sites

A listing of power plants with coal ash ponds.

Date of Government Version: 05/13/2010 Date Data Arrived at EDR: 06/03/2010 Date Made Active in Reports: 06/29/2010

Number of Days to Update: 26

Source: Department of Natural Resources

Telephone: 573-526-1825 Last EDR Contact: 07/12/2010

Next Scheduled EDR Contact: 10/25/2010 Data Release Frequency: Varies

FEDLAND: Federal and Indian Lands

Federally and Indian administrated lands of the United States. Lands included are administrated by: Army Corps of Engineers, Bureau of Reclamation, National Wild and Scenic River, National Wildlife Refuge, Public Domain Land, Wilderness, Wilderness Study Area, Wildlife Management Area, Bureau of Indian Affairs, Bureau of Land Management, Department of Justice, Forest Service, Fish and Wildlife Service, National Park Service.

Date of Government Version: 12/31/2005 Date Data Arrived at EDR: 02/06/2006 Date Made Active in Reports: 01/11/2007

Number of Days to Update: 339

Source: U.S. Geological Survey Telephone: 888-275-8747 Last EDR Contact: 07/22/2010

Next Scheduled EDR Contact: 11/01/2010

Data Release Frequency: N/A

EDR PROPRIETARY RECORDS

EDR Proprietary Records

Manufactured Gas Plants: EDR Proprietary Manufactured Gas Plants

The EDR Proprietary Manufactured Gas Plant Database includes records of coal gas plants (manufactured gas plants) compiled by EDR's researchers. Manufactured gas sites were used in the United States from the 1800's to 1950's to produce a gas that could be distributed and used as fuel. These plants used whale oil, rosin, coal, or a mixture of coal, oil, and water that also produced a significant amount of waste. Many of the byproducts of the gas production, such as coal tar (oily waste containing volatile and non-volatile chemicals), sludges, oils and other compounds are potentially hazardous to human health and the environment. The byproduct from this process was frequently disposed of directly at the plant site and can remain or spread slowly, serving as a continuous source of soil and groundwater contamination.

Date of Government Version: N/A
Date Data Arrived at EDR: N/A
Date Made Active in Reports: N/A

Number of Days to Update: N/A

Source: EDR, Inc. Telephone: N/A Last EDR Contact: N/A

Next Scheduled EDR Contact: N/A

Data Release Frequency: No Update Planned

OTHER DATABASE(S)

Depending on the geographic area covered by this report, the data provided in these specialty databases may or may not be complete. For example, the existence of wetlands information data in a specific report does not mean that all wetlands in the area covered by the report are included. Moreover, the absence of any reported wetlands information does not necessarily mean that wetlands do not exist in the area covered by the report.

CT MANIFEST: Hazardous Waste Manifest Data

Facility and manifest data. Manifest is a document that lists and tracks hazardous waste from the generator through transporters to a tsd facility.

Date of Government Version: 12/31/2007 Date Data Arrived at EDR: 08/26/2009 Date Made Active in Reports: 09/11/2009

Number of Days to Update: 16

Source: Department of Environmental Protection

Telephone: 860-424-3375 Last EDR Contact: 08/25/2010

Next Scheduled EDR Contact: 12/06/2010 Data Release Frequency: Annually

NY MANIFEST: Facility and Manifest Data

Manifest is a document that lists and tracks hazardous waste from the generator through transporters to a TSD

acility.

Date of Government Version: 04/30/2010 Date Data Arrived at EDR: 05/13/2010 Date Made Active in Reports: 06/21/2010

Number of Days to Update: 39

Source: Department of Environmental Conservation

Telephone: 518-402-8651 Last EDR Contact: 08/11/2010

Next Scheduled EDR Contact: 11/22/2010 Data Release Frequency: Annually

PA MANIFEST: Manifest Information
Hazardous waste manifest information.

Date of Government Version: 12/31/2008 Date Data Arrived at EDR: 12/01/2009 Date Made Active in Reports: 12/14/2009

Number of Days to Update: 13

Source: Department of Environmental Protection

Telephone: 717-783-8990 Last EDR Contact: 08/23/2010

Next Scheduled EDR Contact: 12/06/2010 Data Release Frequency: Annually

RI MANIFEST: Manifest information
Hazardous waste manifest information

Date of Government Version: 12/31/2009 Date Data Arrived at EDR: 07/19/2010 Date Made Active in Reports: 08/26/2010

Number of Days to Update: 38

Source: Department of Environmental Management

Telephone: 401-222-2797 Last EDR Contact: 08/30/2010

Next Scheduled EDR Contact: 12/13/2010 Data Release Frequency: Annually

WI MANIFEST: Manifest Information
Hazardous waste manifest information.

Date of Government Version: 12/31/2009 Date Data Arrived at EDR: 07/06/2010 Date Made Active in Reports: 07/26/2010

Number of Days to Update: 20

Source: Department of Natural Resources

Telephone: N/A

Last EDR Contact: 06/21/2010

Next Scheduled EDR Contact: 10/04/2010 Data Release Frequency: Annually

Oil/Gas Pipelines: This data was obtained by EDR from the USGS in 1994. It is referred to by USGS as GeoData Digital Line Graphs from 1:100,000-Scale Maps. It was extracted from the transportation category including some oil, but primarily gas pipelines.

Electric Power Transmission Line Data Source: Rextag Strategies Corp. Telephone: (281) 769-2247

U.S. Electric Transmission and Power Plants Systems Digital GIS Data

Sensitive Receptors: There are individuals deemed sensitive receptors due to their fragile immune systems and special sensitivity to environmental discharges. These sensitive receptors typically include the elderly, the sick, and children. While the location of all sensitive receptors cannot be determined, EDR indicates those buildings and facilities - schools, daycares, hospitals, medical centers, and nursing homes - where individuals who are sensitive receptors are likely to be located.

AHA Hospitals:

Source: American Hospital Association, Inc.

Telephone: 312-280-5991

The database includes a listing of hospitals based on the American Hospital Association's annual survey of hospitals.

Medical Centers: Provider of Services Listing

Source: Centers for Medicare & Medicaid Services

Telephone: 410-786-3000

A listing of hospitals with Medicare provider number, produced by Centers of Medicare & Medicaid Services,

a federal agency within the U.S. Department of Health and Human Services.

Nursing Homes

Source: National Institutes of Health

Telephone: 301-594-6248

Information on Medicare and Medicaid certified nursing homes in the United States.

Public Schools

Source: National Center for Education Statistics

Telephone: 202-502-7300

The National Center for Education Statistics' primary database on elementary

and secondary public education in the United States. It is a comprehensive, annual, national statistical database of all public elementary and secondary schools and school districts, which contains data that are

comparable across all states.

Private Schools

Source: National Center for Education Statistics

Telephone: 202-502-7300

The National Center for Education Statistics' primary database on private school locations in the United States.

Daycare Centers: Licensed Child Care Facilities Source: Department of Health & Senior Services

Telephone: 573-751-2450

Flood Zone Data: This data, available in select counties across the country, was obtained by EDR in 2003 & 2009 from the Federal Emergency Management Agency (FEMA). Data depicts 100-year and 500-year flood zones as defined by FEMA.

NWI: National Wetlands Inventory. This data, available in select counties across the country, was obtained by EDR in 2002 and 2005 from the U.S. Fish and Wildlife Service.

Scanned Digital USGS 7.5' Topographic Map (DRG)

Source: United States Geologic Survey

A digital raster graphic (DRG) is a scanned image of a U.S. Geological Survey topographic map. The map images are made by scanning published paper maps on high-resolution scanners. The raster image is georeferenced and fit to the Universal Transverse Mercator (UTM) projection.

STREET AND ADDRESS INFORMATION

© 2010 Tele Atlas North America, Inc. All rights reserved. This material is proprietary and the subject of copyright protection and other intellectual property rights owned by or licensed to Tele Atlas North America, Inc. The use of this material is subject to the terms of a license agreement. You will be held liable for any unauthorized copying or disclosure of this material.

GEOCHECK®-PHYSICAL SETTING SOURCE ADDENDUM

TARGET PROPERTY ADDRESS

WESTPORT MIDDLE 300 E. 39TH STREET KANSAS CITY, MO 64111

TARGET PROPERTY COORDINATES

Latitude (North): 39.05720 - 39° 3' 25.9" Longitude (West): 94.5827 - 94° 34' 57.7"

Universal Tranverse Mercator: Zone 15 UTM X (Meters): 363054.5 UTM Y (Meters): 4324108.0

Elevation: 911 ft. above sea level

USGS TOPOGRAPHIC MAP

Target Property Map: 39094-A5 KANSAS CITY, MO

Most Recent Revision: 1996

EDR's GeoCheck Physical Setting Source Addendum is provided to assist the environmental professional in forming an opinion about the impact of potential contaminant migration.

Assessment of the impact of contaminant migration generally has two principle investigative components:

- 1. Groundwater flow direction, and
- 2. Groundwater flow velocity.

Groundwater flow direction may be impacted by surface topography, hydrology, hydrogeology, characteristics of the soil, and nearby wells. Groundwater flow velocity is generally impacted by the nature of the geologic strata.

GROUNDWATER FLOW DIRECTION INFORMATION

Groundwater flow direction for a particular site is best determined by a qualified environmental professional using site-specific well data. If such data is not reasonably ascertainable, it may be necessary to rely on other sources of information, such as surface topographic information, hydrologic information, hydrogeologic data collected on nearby properties, and regional groundwater flow information (from deep aquifers).

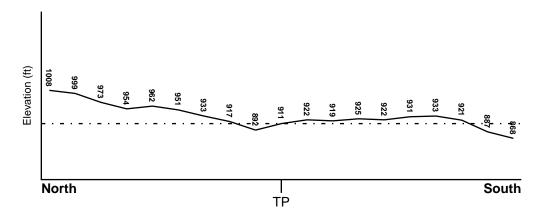
TOPOGRAPHIC INFORMATION

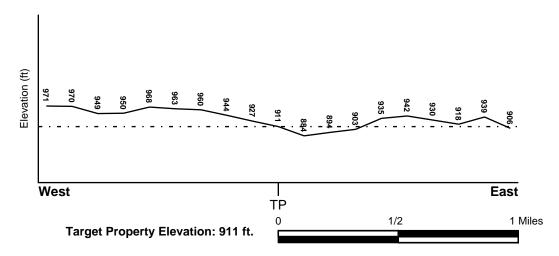
Surface topography may be indicative of the direction of surficial groundwater flow. This information can be used to assist the environmental professional in forming an opinion about the impact of nearby contaminated properties or, should contamination exist on the target property, what downgradient sites might be impacted.

TARGET PROPERTY TOPOGRAPHY

General Topographic Gradient: General East

SURROUNDING TOPOGRAPHY: ELEVATION PROFILES





Source: Topography has been determined from the USGS 7.5' Digital Elevation Model and should be evaluated on a relative (not an absolute) basis. Relative elevation information between sites of close proximity should be field verified.

HYDROLOGIC INFORMATION

Surface water can act as a hydrologic barrier to groundwater flow. Such hydrologic information can be used to assist the environmental professional in forming an opinion about the impact of nearby contaminated properties or, should contamination exist on the target property, what downgradient sites might be impacted.

Refer to the Physical Setting Source Map following this summary for hydrologic information (major waterways and bodies of water).

FEMA FLOOD ZONE

FEMA Flood

Target Property County JACKSON, MO

Electronic Data
YES - refer to the Overview Map and Detail Map

Flood Plain Panel at Target Property:

29095C - FEMA DFIRM Flood data

Additional Panels in search area:

Not Reported

NATIONAL WETLAND INVENTORY

NWI Electronic

NWI Quad at Target Property

Data Coverage

KANSAS CITY

YES - refer to the Overview Map and Detail Map

HYDROGEOLOGIC INFORMATION

Hydrogeologic information obtained by installation of wells on a specific site can often be an indicator of groundwater flow direction in the immediate area. Such hydrogeologic information can be used to assist the environmental professional in forming an opinion about the impact of nearby contaminated properties or, should contamination exist on the target property, what downgradient sites might be impacted.

AQUIFLOW®

Search Radius: 1.000 Mile.

EDR has developed the AQUIFLOW Information System to provide data on the general direction of groundwater flow at specific points. EDR has reviewed reports submitted by environmental professionals to regulatory authorities at select sites and has extracted the date of the report, groundwater flow direction as determined hydrogeologically, and the depth to water table.

MAP ID Not Reported LOCATION FROM TP GENERAL DIRECTION GROUNDWATER FLOW

GROUNDWATER FLOW VELOCITY INFORMATION

Groundwater flow velocity information for a particular site is best determined by a qualified environmental professional using site specific geologic and soil strata data. If such data are not reasonably ascertainable, it may be necessary to rely on other sources of information, including geologic age identification, rock stratigraphic unit and soil characteristics data collected on nearby properties and regional soil information. In general, contaminant plumes move more quickly through sandy-gravelly types of soils than silty-clayey types of soils.

GEOLOGIC INFORMATION IN GENERAL AREA OF TARGET PROPERTY

Geologic information can be used by the environmental professional in forming an opinion about the relative speed at which contaminant migration may be occurring.

ROCK STRATIGRAPHIC UNIT

GEOLOGIC AGE IDENTIFICATION


Era: Paleozoic Category: Stratifed Sequence

System: Pennsylvanian
Series: Missourian Series

Code: PP3 (decoded above as Era, System & Series)

Geologic Age and Rock Stratigraphic Unit Source: P.G. Schruben, R.E. Arndt and W.J. Bawiec, Geology of the Conterminous U.S. at 1:2,500,000 Scale - a digital representation of the 1974 P.B. King and H.M. Beikman Map, USGS Digital Data Series DDS - 11 (1994).

SSURGO SOIL MAP - 2870407.26s



SITE NAME: Westport Middle ADDRESS: 300 E. 39th Street Kansas City MO 64111 LAT/LONG: 39.0572 / 94.5827

CLIENT: Family ECS, Inc. CONTACT: Mike Dustman INQUIRY#: 2870407.26s

DATE: September 15, 2010 5:28 pm

DOMINANT SOIL COMPOSITION IN GENERAL AREA OF TARGET PROPERTY

The U.S. Department of Agriculture's (USDA) Soil Conservation Service (SCS) leads the National Cooperative Soil Survey (NCSS) and is responsible for collecting, storing, maintaining and distributing soil survey information for privately owned lands in the United States. A soil map in a soil survey is a representation of soil patterns in a landscape. The following information is based on Soil Conservation Service SSURGO data.

Soil Map ID: 1

Soil Component Name: Urban land

Soil Surface Texture:

Hydrologic Group: Not reported

Soil Drainage Class: Hydric Status: Not hydric

Corrosion Potential - Uncoated Steel: Not Reported

Depth to Bedrock Min: > 0 inches

Depth to Watertable Min: > 0 inches

Soil Layer Information							
	Boundary Classification		Saturated hydraulic				
Layer	Upper	Lower	Soil Texture Class	AASHTO Group	Unified Soil		Soil Reaction (pH)
1	0 inches	5 inches		Not reported	Not reported	Max: Min:	Max: Min:

Soil Map ID: 2

Soil Component Name: Sibley

Soil Surface Texture: silt loam

Hydrologic Group: Class B - Moderate infiltration rates. Deep and moderately deep,

moderately well and well drained soils with moderately coarse

textures.

Soil Drainage Class: Well drained

Hydric Status: Not hydric

Corrosion Potential - Uncoated Steel: Low

Depth to Bedrock Min: > 0 inches

Depth to Watertable Min: > 0 inches

	Soil Layer Information						
	Воц	ındary		Classi	fication	Saturated hydraulic	
Layer	Upper	Lower	Soil Texture Class	AASHTO Group	Unified Soil	conductivity micro m/sec	
1	0 inches	25 inches	silt loam	Silt-Clay Materials (more than 35 pct. passing No. 200), Clayey Soils.	FINE-GRAINED SOILS, Silts and Clays (liquid limit less than 50%), Lean Clay	Max: 14 Min: 4	Max: 7.3 Min: 5.6
2	25 inches	64 inches	silty clay loam	Silt-Clay Materials (more than 35 pct. passing No. 200), Clayey Soils.	FINE-GRAINED SOILS, Silts and Clays (liquid limit less than 50%), Lean Clay	Max: 14 Min: 4	Max: 7.3 Min: 5.6
3	64 inches	70 inches	silt loam	Silt-Clay Materials (more than 35 pct. passing No. 200), Clayey Soils.	FINE-GRAINED SOILS, Silts and Clays (liquid limit less than 50%), Lean Clay	Max: 14 Min: 4	Max: 7.3 Min: 5.6

Soil Map ID: 3

Soil Surface Texture:

Soil Component Name: Kennebec

Hydrologic Group: Class B - Moderate infiltration rates. Deep and moderately deep,

moderately well and well drained soils with moderately coarse

textures.

silt loam

Soil Drainage Class: Moderately well drained

Hydric Status: Partially hydric

Corrosion Potential - Uncoated Steel: Moderate

Depth to Bedrock Min: > 0 inches

Depth to Watertable Min: > 122 inches

			Soil Layer	r Information			
	Вои	ındary		Classi	fication	hydraulic	
Layer	Upper	Lower	Soil Texture Class	AASHTO Group	Unified Soil		Con recacion
1	0 inches	18 inches	silt loam	Silt-Clay Materials (more than 35 pct. passing No. 200), Clayey Soils.	FINE-GRAINED SOILS, Silts and Clays (liquid limit less than 50%), Lean Clay	Max: 14 Min: 4	Max: 7.3 Min: 6.1
2	18 inches	59 inches	silty clay loam	Silt-Clay Materials (more than 35 pct. passing No. 200), Clayey Soils.	FINE-GRAINED SOILS, Silts and Clays (liquid limit less than 50%), Lean Clay	Max: 14 Min: 4	Max: 7.3 Min: 6.1

Soil Map ID: 4

Soil Component Name: Urban land

Soil Surface Texture:

Hydrologic Group: Class B - Moderate infiltration rates. Deep and moderately deep,

moderately well and well drained soils with moderately coarse

textures.

Soil Drainage Class: Hydric Status: Not hydric

Corrosion Potential - Uncoated Steel: Not Reported

Depth to Bedrock Min: > 0 inches

Depth to Watertable Min: > 0 inches

Soil Layer Information							
	Bou	ndary		Classification Saturated hydraulic			
Layer	Upper	Lower	Soil Texture Class	AASHTO Group	Unified Soil		Soil Reaction (pH)
1	0 inches	5 inches		Not reported	Not reported	Max: Min:	Max: Min:

LOCAL / REGIONAL WATER AGENCY RECORDS

EDR Local/Regional Water Agency records provide water well information to assist the environmental professional in assessing sources that may impact ground water flow direction, and in forming an opinion about the impact of contaminant migration on nearby drinking water wells.

WELL SEARCH DISTANCE INFORMATION

DATABASE SEARCH DISTANCE (miles)

Federal USGS 1.000

Federal FRDS PWS Nearest PWS within 1 mile

State Database 1.000

FEDERAL USGS WELL INFORMATION

LOCATION

MAP ID WELL ID FROM TP

2 USGS2627105 1/2 - 1 Mile South

FEDERAL FRDS PUBLIC WATER SUPPLY SYSTEM INFORMATION

LOCATION FROM TP

MAP ID WELL ID

No PWS System Found

Note: PWS System location is not always the same as well location.

STATE DATABASE WELL INFORMATION

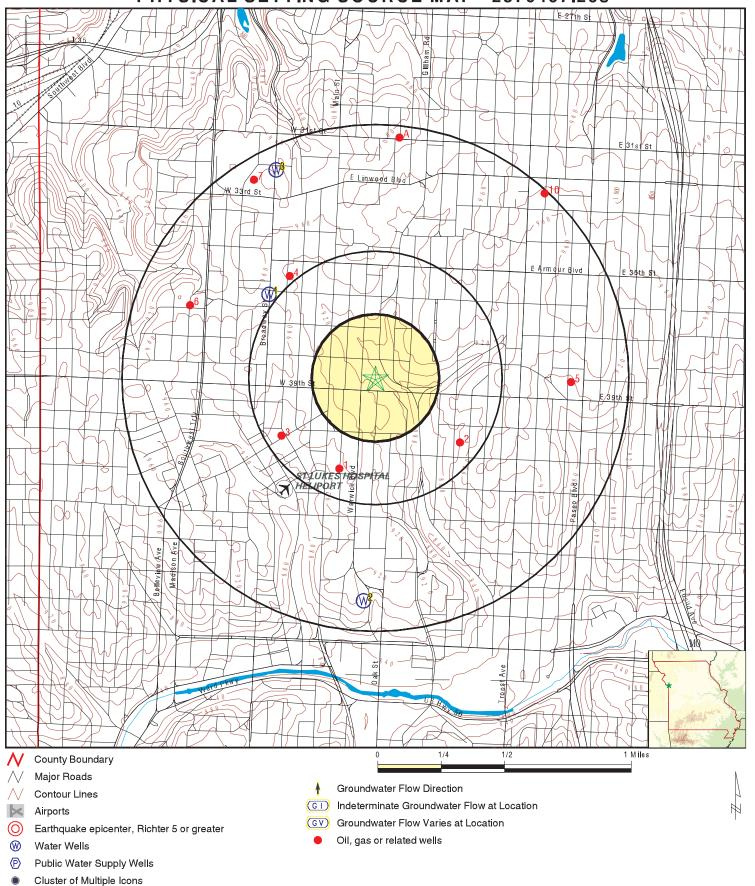
MAP ID	WELL ID	LOCATION FROM TP		
1	MOLOG1000021876	1/2 - 1 Mile NW		
3	MOLOG1000021917	1/2 - 1 Mile NNW		

OTHER STATE DATABASE INFORMATION

STATE OIL/GAS WELL INFORMATION

MAP ID	WELL ID	LOCATION FROM TP		
1	MOOG10000008338	1/4 - 1/2 Mile SSW		
2	MOOG10000008345	1/4 - 1/2 Mile SE		
3	MOOG10000008348	1/4 - 1/2 Mile WSW		
4	MOOG10000008397	1/2 - 1 Mile NW		
5	MOOG10000008366	1/2 - 1 Mile East		
6	MOOG10000008385	1/2 - 1 Mile WNW		
7	MOOG10000008449	1/2 - 1 Mile NNW		
A8	MOOG10000008463	1/2 - 1 Mile North		
A9	MOOG10000008464	1/2 - 1 Mile North		
10	MOOG10000008443	1/2 - 1 Mile NE		

PHYSICAL SETTING SOURCE MAP - 2870407.26s



SITE NAME: Westport Middle ADDRESS: 300 E. 39th Street

LAT/LONG:

Family ECS, Inc. CLIENT: CONTACT: Mike Dustman Kansas City MO 64111 INQUIRY #: 2870407.26s 39.0572 / 94.5827

DATE: September 15, 2010 5:28 pm

GEOCHECK®- PHYSICAL SETTING SOURCE MAP FINDINGS

Map ID
Direction
Distance

Sampsav:

Water at: Totdepth:

Intcrdtp:

Formation1:

Swlb:

0

1000

Not Reported

Not Reported

Not Reported

Database EDR ID Number Elevation 1 NW **MO WELLS** MOLOG1000021876 1/2 - 1 Mile Higher ld: 000361 Located: Not Reported 100k Notenough: Not Reported Scale: **MISSOURI** Locator: **VBProgram** Stname: Stabbrev: **JACKSON** MO County: Utm x: 362389 Utm y: 4324650 Latitude: 39.06198 Longitude: -94.5905 NW Qtr2: NW Qtr3: Qtr1: NWSection: 20 49 Tnsp: Tnspdir: Not Reported Rng: 33 Rngdir: W 363089 Plssx: 4324028 Plssy: Location p: 126 Elev: 942 361 Idnum: Swl: Quadrangle: KANSAS CITY Site id: MOLOG1000021876 Header Information: 000361 Well type: Unknown Well GEOLOGICAL SURVEY (DGLS) County: **JACKSON** Agencyname: 095 Stname: **MISSOURI** Fips: Stabbrev: MO Qtr3: NW Qtr2: NW Qtr1: NW Section: 20 Tnsp: 49 Tnspdir: 33 Ν Rng: Rngdir: W Latitude: 39.06198 Longitude: -94.5905 Utm x: 362389 Utm y: 4324650 KANSAS CITY Ohio code: 39094A5 Quadmap na: Llmeas: Scale: 100k Locator: **VBProgram** Typelog1: Typelog2: Not Reported Typelog3: Not Reported Ownerind: Owner: Mastin Not Reported Driller: Leasenam: Not Reported Drldate: Not Reported Permit: Not Reported Logdate: Not Reported Not Reported Logger: Elev: 942 Elevbase: S Prodyld: 0 Gpmcfs: Not Reported Depthbed: 30

Swla:

Formation:

Not Reported

Not Reported

GEOCHECK®-PHYSICAL SETTING SOURCE MAP FINDINGS

Intcrdbt: 0
Drawdown: 000

Aquclass: Not Reported Confind: Reldate: Not Reported Not Reported Not Reported Probind1: Probind2: Not Reported Probind3: Additional: Not Reported Alagncy1: Not Reported Add databa: Not Reported Addition 1: Not Reported Add data 1: Not Reported Alnum2: Not Reported Add data 2: Not Reported

Add data 3: Not Reported Rmkind:

C total: 0 C plugind: Not Reported

C remarks: Not Reported

Strata Information:

ld: 000361 Stratordr: 4800

Fmtop: 300 Fmbot: 830

Formation: PENNSYLVANIAN SYSTEM

Primlith: SANDSTONE

Seclith: LIMESTONE Minlith: COAL

Primmin: Not Reported

Primocc: 0

Secmin: Not Reported

Secocc: 0

Minrmin: Not Reported

Minrocc: 0

Rmk20: MUCH OF LOG IS BLANK

Strata Information:

ld: 000361 Stratordr: 15000

Fmtop: 30 Fmbot: 216

Formation: KANSAS CITY GROUP

Primlith: LIMESTONE

Seclith: Not Reported Minlith: Not Reported

Primmin: Not Reported

Primocc: 0

Secmin: Not Reported
Secocc: 0
Minrmin: Not Reported

Minrocc: 0 Rmk20: Not Reported

Strata Information:

ld: 000361 Stratordr: 18800

 Fmtop:
 216

 Fmbot:
 300

Formation: PLEASANTON GROUP

Primlith: CHERT

Seclith: Not Reported Minlith: Not Reported

Primmin: Not Reported

Primocc: 0

Secmin: Not Reported

Secocc: 0

Minrmin: Not Reported

GEOCHECK®-PHYSICAL SETTING SOURCE MAP FINDINGS

Stratordr:

28400

Not Reported

Minrocc: 0

Rmk20: LOG IS MAINLY BLANK

Strata Information:

ld: 000361 Fmtop: 830

Fmbot: 1000

Formation: MISSISSIPPIAN SYSTEM

Primlith: LIMESTONE Society: Not Reported

Seclith: Not Reported Minlith:

Not Reported

Primmin: Not Reported
Primocc: 0
Secmin: Not Reported
Secocc: 0
Minrmin: Not Reported
Minrocc: 0

Remarks:

Rmk20:

Id:000361Feature:WXAgency:GSFileid:H

Remarks: COMPOSITE LOG

2 South FED USGS USGS2627105 1/2 - 1 Mile

1/2 - 1 Mill Lower

Agency cd: USGS Site no: 390240094350001

Site name: T49N R23W 29

 Latitude:
 390240
 EDR Site id:
 USGS2627105

 Longitude:
 0943500
 Dec lat:
 39.04444967

-94.58356701 Dec Ion: Coor meth: М Coor accr: Μ Latlong datum: NAD27 NAD83 Dec latlong datum: District: 29 State: 29 County: 095

Country: US Land net: S29 T49N R23W 5

Location map: KANSAS CITY Map scale: 24000

Altitude: Not Reported
Altitude method: Not Reported
Altitude accuracy: Not Reported
Altitude datum: Not Reported

Hydrologic: Lower MissouriCrooked. Kansas, Missouri. Area = 2650 sq.mi.

Topographic: Not Reported

Site type: Ground-water other than Spring Date construction: Not Reported

Date inventoried: Not Reported Mean greenwich time offset: CST

Local standard time flag: Y

Type of ground water site: Single well, other than collector or Ranney type

Aquifer Type: Confined multiple aquifers

Aquifer: BLUEJACKET SANDSTONE MEMBER

Well depth: 360 Hole depth: 360

Source of depth data: logs

Project number: Not Reported

Real time data flag: 0 Daily flow data begin date: 0000-00-00

Daily flow data end date: 0000-00-00 Daily flow data count: 0

Peak flow data begin date: 0000-00-00 Peak flow data end date: 0000-00-00

GEOCHECK®- PHYSICAL SETTING SOURCE MAP FINDINGS

Peak flow data count: 0 Water quality data begin date: 1935-02-02

Water quality data end date:1935-02-02 Water quality data count: 1

Ground water data begin date: 0000-00-00 Ground water data end date: 0000-00-00

Ground water data count: 0

Ground-water levels, Number of Measurements: 0

3 MO WELLS MOLOG1000021917

1/2 - 1 Mile Higher

Longitude:

008432 Located: Not Reported Notenough: Not Reported Scale: 100k **MISSOURI** Locator: **VBProgram** Stname: **JACKSON** Stabbrev: MO County: Utm x: 362448 Utm y: 4325440 39.0691 Latitude:

Qtr3: SE Qtr2: NE

 Qtr1:
 SE

 Section:
 18

 Tnsp:
 49

Tnspdir: Not Reported

-94.58998

Rng: 33 W Rngdir: Plssx: 361748 Plssy: 4325722 Location p: 133 941 Elev: Idnum: 8432 0 Swl:

Quadrangle: KANSAS CITY Site id: MOLOG1000021917

Header Information:

 Id:
 008432
 Well type:
 Gas Well

 Agencyname:
 GEOLOGICAL SURVEY (DGLS) County:
 JACKSON

 Fips:
 095
 Stname:
 MISSOURI

 Stabbrev:
 MO
 Qtr3:
 SE

 Stabbrev:
 MO
 Qtr3:
 SE

 Qtr2:
 NE
 Qtr1:
 SE

 Section:
 18
 Tnsp:
 49

 Tnspdir:
 N
 Rng:
 33

 Rngdir:
 W

Latitude: 39.0691 Longitude: -94.58998 Utm x: 362448 Utm y: 4325440

Quadmap na:KANSAS CITYOhio code:39094A5LImeas:DScale:100kLocator:VBProgramTypelog1:S

Typelog2: Not Reported Typelog3: Not Reported

Ownerind: 1 Owner: Bradford & Hendricks
Leasenam: Wilson, P.B. - Well #3 Driller: Bradford, Jay and Son

Drldate: 1943/11/24 Permit: Not Reported Logdate: 1943/12/00 Logger: Grohskopf

GEOCHECK®-PHYSICAL SETTING SOURCE MAP FINDINGS

Elev: 941 Elevbase: S Prodyld: *

Gpmcfs: Not Reported

Depthbed: 10

Sampsav: 1 Swla: Not Reported

Swlb: Not Reported

Water at: *80,000 CU FT GAS

Totdepth: 455 Formation: KANSAS CITY GROUP

Formation1: CHEROKEE GROUP

Interdtp: 0

Intcrdbt: 0

Drawdown:Not ReportedAquclass:Not ReportedConfind:0Reldate:Not ReportedProbind1:Not ReportedProbind2:Not Reported

Probind3: Not Reported Additional: API OIL AND GAS FILE

Alagncy1:Not ReportedAdd databa:095-00102Addition 1:Not ReportedAdd data 1:Not ReportedAlnum2:Not ReportedAdd data 2:Not Reported

Add data 3: Not Reported Rmkind: N

Remarks: #3 P.B. WILSON

C total: 316 C plugind: N

C remarks: Not Reported

Construction Information:

Id:008432Well type:Gas WellAgencyname:GEOLOGICAL SURVEY (DGLS)Datecomp:194311Plugind:NDateplug:Not ReportedCasemat1:Not ReportedCasemat2:Not Reported

Casemat1: Not Reported Cas1dpth: 316 Cas1diam: 6.25

 Cas1dam:
 6.26

 Cas2dpth:
 0

 Cas2diam:
 0

 Cas3dpth:
 0

 Cas3diam:
 0

 Cas4dpth:
 0

Cas4diam: 0

Inout1: O Typgrt1: G

Typgrt2: Not Reported Typgrt3: Not Reported Mthgrout: Not Reported Rigtype: Not Reported Weltreat: Not Reported Rmkind: Not Reported

Dateabnd: Not Reported

Plgdpt1b: 0

Plgdpt1t: 0

Multcase: Not Reported

Szcashol: 0
Szbelcas: 0
Sizscrn: 0
Slotsize: 0
Lenscrn: 0

Typescrn: Not Reported Typedev: Not Reported

Typepump: Not Reported

Pumpcap: 0 Pumptdh: 0 Pumpset: 0

GEOCHECK®-PHYSICAL SETTING SOURCE MAP FINDINGS

Typecomp: Not Reported

Perfintt: 0 Perfintb: 0

Oilprod:9999Gasprod:99990008Tubepres:Not ReportedRemarks:Not ReportedOther data:Not ReportedFormation:MARMATON GROUP

Formation1: CHEROKEE GROUP

Strata Information:

ld: 008432 Stratordr: 0

 Fmtop:
 0

 Fmbot:
 10

 Formation:
 SOIL

 Primlith:
 CLAY

Seclith: Not Reported Minlith: Not Reported

Primmin: Not Reported

Primocc: 0

Secmin: Not Reported

Secocc: 0

Minrmin: Not Reported

Minrocc: 0

Rmk20: Not Reported

Strata Information:

ld: 008432 Stratordr: 4800

Fmtop: 10 Fmbot: 455

Formation: PENNSYLVANIAN SYSTEM

Primlith: Not Reported

Seclith: Not Reported Minlith: Not Reported

Primmin: Not Reported

Primocc: 0

Secmin: Not Reported

Secocc: 0

Minrmin: Not Reported

Minrocc: 0

Rmk20: Not Reported

Strata Information:

ld: 008432 Stratordr: 13500

Fmtop: 10 Fmbot: 308

Formation: MISSOURIAN SERIES

Primlith: Not Reported

Seclith: Not Reported Minlith: Not Reported

Primmin: Not Reported

Primocc: 0

Secmin: Not Reported

Secocc: 0

Minrmin: Not Reported

Minrocc: 0

Rmk20: Not Reported

Strata Information:

ld: 008432 Stratordr: 15000

Fmtop: 10 Fmbot: 151

Formation : KANSAS CITY GROUP

Primlith: LIMESTONE

Seclith: SHALE Minlith: Not Reported

Primmin: Not Reported Primocc: 0

Secmin: Not Reported Secocc: 0

Minrmin: Not Reported

nin: Not Reported TC2870407.26s Page A-16

Stratordr:

18300

Minrocc: 0

Rmk20: Not Reported

Strata Information:

ld: 008432 Fmtop: 138

Fmbot: 152

Formation: HERTHA FORMATION

Primlith: LIMESTONE

Seclith: Not Reported Minlith: Not Reported

Primmin: Not Reported
Primocc: 0
Secmin: Not Reported
Secocc: 0
Minrmin: Not Reported
Minrocc: 0

Strata Information:

Rmk20:

ld: 008432 Stratordr: 18800

Fmtop: 151 Fmbot: 308

Formation : PLEASANTON GROUP

Not Reported

Primlith: SHALE

Seclith: Not Reported Minlith: SAND

Primmin: Not Reported

Primocc: 0

Secmin: Not Reported

Secocc: 0

Minrmin: Not Reported

Minrocc: 0

Rmk20: Not Reported

Strata Information:

ld: 008432 Stratordr: 19500

Fmtop: 308 Fmbot: 455

Formation: DESMOINESIAN SERIES

Primlith: Not Reported

Seclith: Not Reported Minlith: Not Reported

Primmin: Not Reported

Primocc: 0

Secmin: Not Reported

Secocc: 0

Minrmin: Not Reported

Minrocc: 0

Rmk20: Not Reported

Strata Information:

ld: 008432 Stratordr: 19600

 Fmtop:
 308

 Fmbot:
 400

Formation: MARMATON GROUP

Primlith: SHALE

Seclith: LIMESTONE Minlith: Not Reported

Primmin: Not Reported

Primocc: 0

Secmin: Not Reported

Secocc: 0

Minrmin: Not Reported

Stratordr:

Minlith:

23400

Not Reported

Not Reported

Minrocc: 0

Rmk20: Not Reported

Strata Information:

ld: 008432 Fmtop: 400

Fmbot: 455

Formation: CHEROKEE GROUP

Primlith: SHALE

Seclith: Not Reported

Primmin: Not Reported

Primocc: 0

Secmin: Not Reported Secocc: 0
Minrmin: Not Reported Minrocc: 0

Rmk20: Not Reported

Strata Information:

ld: 008432 Stratordr: 99900

Fmtop: 455 Fmbot: 455

Formation : TOTAL DEPTH Primlith: Not Reported

Seclith: Not Reported Minlith:

Primmin: Not Reported

Primocc: 0

Secmin: Not Reported

Secocc: 0

Minrmin: Not Reported

Minrocc: 0

Rmk20: Not Reported

Map ID Direction Distance

Database EDR ID Number

SSW OIL_GAS MOOG10000008338 1/4 - 1/2 Mile

County: **JACKSON** Countycode: 095 Township: 49 Range: 33 W 20 Rangedir: Section:

Not Reported Surveyloc1: NW SE SW Surveyloc2: KANSAS CITY Ogcnumber: 01612 Quadname:

Coname: KIRK & BECHTEL Leasename: FEE Wellno: Well type: FU UNKNOWN Well stat: Status 1:

Bonded y n: Not Reported Dateapprov: Not Reported Spud date: Not Reported Can dt: Not Reported Compl dt: 11602 Plug dt: Not Reported

935 Proposedtd: 0 Elevation: Actualtd: 595 Pbtd: 0 Orig oper: Not Reported Latitude: 39 3 7

Longitude: -94 35 7 Latdec: 39.0519981384277 Longdec: -94.5854034423828 Log type: Not Reported Perf int: Not Reported lp: Not Reported Gravity: Not Reported Prod form: Not Reported

Mitcomment: Not Reported Comment 1: PRODUCED GAS

DR MOOG10000008338 Spl log: Site id:

SE 1/4 - 1/2 Mile

County: **JACKSON** Countycode: 095 Township: 49 Range: 33

Rangedir: W 20 Section: Surveyloc1: SW NE SE Surveyloc2: Not Reported Ogcnumber: KANSAS CITY 01611 Quadname:

DRUM Coname: Leasename: FEE Wellno: Well type: 11 UNKNOWN Well stat: NF Status 1: Not Reported Bonded y n: Not Reported Dateapprov:

Not Reported Can dt: Not Reported Spud date: Compl dt: 11575 Plug dt: Not Reported Elevation: 898 Proposedtd:

Pbtd: Actualtd: 609 0 Orig oper: Not Reported Latitude: 39 3 12

-94 34 35 39.0535011291504 Longitude: Latdec: -94.5764999389648 Longdec: Log type: Not Reported Not Reported Perf int: lp: Not Reported Not Reported Gravity: Prod form: Not Reported

Mitcomment: Not Reported

Comment 1: DRY, SHOWS OIL & GAS OIL_GAS

MOOG10000008345

 Spl log:
 DR
 Site id:
 MOOG10000008345

3 WSW OIL_GAS MOOG10000008348 1/4 - 1/2 Mile

JACKSON 095 Countycode: County: Township: Range: 33 49 W Rangedir: Section: 20 Surveyloc1: SW NW SW Surveyloc2: Not Reported Ogcnumber: 01613 Quadname: KANSAS CITY WESTPORT LAUNDRY CO. Coname: Leasename: FEE Wellno: Well type: 1 11 UNKNOWN Well stat: NF Status 1: Bonded y n: Not Reported Dateapprov:

Bonded y n: Not Reported Dateapprov: Not Reported Can dt: Not Reported Spud date: Not Reported Compl dt: Not Reported Plug dt: Not Reported Elevation: 936 Proposedtd: 0

Actualtd: 675 Pbtd: 0
Orig oper: Not Reported Latitude: 39 3 14

Longitude: -94 35 22 Latdec: 39.0539016723633 -94.589599609375 Not Reported Longdec: Log type: Perf int: Not Reported Not Reported lp: Gravity: Not Reported Prod form: Not Reported

Mitcomment: Not Reported

1/2 - 1 Mile

Comment 1: DRY, SHOWS OIL & GAS

 Spl log:
 DR
 Site id:
 MOOG10000008348

4 NW OIL_GAS MOOG10000008397

County:JACKSONCountycode:095Township:49Range:33Rangedir:WSection:20

Surveyloc1: NW NW NW Surveyloc2: Not Reported Ogcnumber: 00105 Quadname: KANSAS CITY FEE Coname: **MASTIN** Leasename: Wellno: Not Reported Well type: UNKNOWN Well stat: NF Status 1:

Bonded y n: Not Reported Dateapprov: Not Reported Can dt: Not Reported Spud date: Not Reported Compl dt: Not Reported Plug dt: Not Reported Elevation: 942 Proposedtd: 0

Actualtd: 1002 Pbtd: 0
Orig oper: Not Reported Latitude: 39 3 46

39.0629997253418 Longitude: -94 35 20 Latdec: -94.588996887207 Not Reported Longdec: Log type: Perf int: Not Reported Not Reported lp: Not Reported Prod form: **MISSISSIPPI** Gravity:

Mitcomment: Not Reported Comment 1: Not Reported

 Spl log:
 361
 Site id:
 MOOG10000008397

5
East OIL_GAS MOOG1000008366
1/2 - 1 Mile

 County:
 JACKSON
 Countycode:
 095

 Township:
 49
 Range:
 33

 Rangedir:
 W
 Section:
 21

 Surveyloc1:
 SE SW NW
 Surveyloc2:
 Not

Surveyloc1:SE SW NWSurveyloc2:Not ReportedOgcnumber:01614Quadname:KANSAS CITYConame:RUF DRILLING CO.Leasename:FEE

Coname: RUF DRILLING CO. Leasename: FEE
Wellno: 1 Well type: 11

NF UNKNOWN Well stat: Status 1: Bonded y n: Not Reported Dateapprov: Not Reported Not Reported Spud date: Not Reported Can dt: Compl dt: 12320 Plug dt: Not Reported

 Elevation:
 919
 Proposedtd:
 0

 Actualtd:
 715
 Pbtd:
 0

 Orig oper:
 Not Reported
 Latitude:
 39 3 25

Longitude: -94 34 6 Latdec: 39.056999206543 -94.5683975219727 Not Reported Longdec: Log type: Perf int: Not Reported Not Reported lp: Gravity: Not Reported Prod form: Not Reported

Mitcomment: Not Reported

1/2 - 1 Mile

Comment 1: DRY, SHOWS OIL & GAS

 Spl log:
 DR
 Site id:
 MOOG10000008366

6 WNW OIL_GAS MOOG10000008385

County:JACKSONCountycode:095Township:49Range:33Rangedir:WSection:19

Surveyloc1: SE NW NE Surveyloc2: Not Reported Ogcnumber: 01610 Quadname: KANSAS CITY FEE Coname: **GOAR** Leasename: Wellno: Not Reported Well type: 11

UNKNOWN Well stat: NF Status 1: Bonded y n: Not Reported Dateapprov: Not Reported Can dt: Not Reported Spud date: Not Reported Compl dt: 11592 Plug dt: Not Reported Elevation: 964 Proposedtd: 0

Actualtd: 456 Pbtd: 0
Orig oper: Not Reported Latitude: 39 3 40

Longitude: -94 35 46 Latdec: 39.0614013671875 Longdec: -94.5962982177734 Log type: Not Reported

Perf int: Not Reported Ip: 20 MCF
Gravity: Not Reported Prod form: Not Reported

Mitcomment: Not Reported Comment 1: DRY, SHOWS GAS

 Spl log:
 DR
 Site id:
 MOOG10000008385

/ NNW OIL_GAS MOOG1000008449 1/2 - 1 Mile

JACKSON 095 County: Countycode: Township: Range: 33 49 W Rangedir: Section: 18 Surveyloc1: SE NE SE Surveyloc2: Not Reported Ogcnumber: 00102 Quadname: KANSAS CITY **BRADFORD & HENDRICKS** Coname: Leasename: WILSON, P. B. Wellno: Well type: 3 2 FU UNKNOWN Well stat: Status 1: Bonded y n: Not Reported Dateapprov: Not Reported Not Reported Spud date: Not Reported Can dt: Compl dt: 16034 Plug dt: Not Reported

Elevation: 941 Proposedtd: 0
Actualtd: 455 Pbtd: 0
Orig oper: Not Reported Latitude: 39 4 6
Longitude: -94 35 29 Latdec: 39.068

 Longitude:
 -94 35 29
 Latdec:
 39.0685005187988

 Longdec:
 -94.5915985107422
 Log type:
 Not Reported

 Perf int:
 Not Reported
 lp:
 80 MCF

 Gravity:
 Not Reported
 Prod form:
 CHEROKEE

Mitcomment: Not Reported Comment 1: Not Reported

1/2 - 1 Mile

Spl log: 8432 Site id: MOOG10000008449

County: JACKSON Countycode: 095
Township: 49 Range: 33
Rangedir: W Section: 17

Surveyloc1:Not ReportedSurveyloc2:Not ReportedOgcnumber:01762Quadname:KANSAS CITYConame:MASTINLeasename:FEE

Wellno: Well type: 4 2 FU UNKNOWN Well stat: Status 1: Bonded y n: Not Reported Dateapprov: Not Reported Can dt: Not Reported Spud date: Not Reported Compl dt: Not Reported Plug dt: Not Reported

 Elevation:
 943
 Proposedtd:
 0

 Actualtd:
 1002
 Pbtd:
 0

 Orig oper:
 Not Reported
 Latitude:
 39 4 15

39.0708999633789 Longitude: -94 34 51 Latdec: -94.5809020996094 Not Reported Longdec: Log type: Perf int: Not Reported Not Reported lp: Gravity: Not Reported Prod form: Not Reported

Mitcomment: Not Reported

Comment 1: MAIN, N OF COMMONWEALTH

Spl log: MF,DR Site id: MOOG10000008463

A9
North
OIL_GAS MOOG1000008464

County: JACKSON Countycode: 095
Township: 49 Range: 33
Rangedir: W Section: 17
SurveyIgo1: Not Reported SurveyIgo2: Not

Surveyloc1: Not Reported Surveyloc2: Not Reported Ogcnumber: 01761 Quadname: KANSAS CITY Coname: **MASTIN** Leasename: FEE Wellno: 2 Well type: 2

FU UNKNOWN Well stat: Status 1: Bonded y n: Not Reported Dateapprov: Not Reported Not Reported Spud date: Not Reported Can dt: Compl dt: Not Reported Plug dt: Not Reported

Elevation:938Proposedtd:0Actualtd:478Pbtd:0Orig oper:Not ReportedLatitude:39 4 15

 Longitude:
 -94 34 51
 Latdec:
 39.0708999633789

 Longdec:
 -94.5809020996094
 Log type:
 Not Reported

 Perf int:
 Not Reported
 Ip:
 Not Reported

 Gravity:
 Not Reported
 Prod form:
 Not Reported

Mitcomment: Not Reported

1/2 - 1 Mile

Comment 1: SHOWS OIL & GAS

 Spl log:
 MF, DR
 Site id:
 MOOG10000008464

10 NE OIL_GAS MOOG10000008443 1/2 - 1 Mile

County:JACKSONCountycode:095Township:49Range:33Rangedir:WSection:16

Surveyloc1: SW NW SW Surveyloc2: Not Reported Ogcnumber: 01603 Quadname: KANSAS CITY

Coname: GOLDBERG, HARRY Leasename: COMMODORE HOTEL

 Wellno:
 1
 Well type:
 11

 Well stat:
 NF
 Status 1:
 UN

Well stat:NFStatus 1:UNKNOWNBonded y n:Not ReportedDateapprov:Not ReportedCan dt:Not ReportedSpud date:Not ReportedCompl dt:11478Plug dt:Not Reported

 Elevation:
 986
 Proposedtd:
 0

 Actualtd:
 753
 Pbtd:
 0

 Orig oper:
 Not Reported
 Latitude:
 39 4 3

39.067798614502 Longitude: -94 34 13 Latdec: -94.5702972412109 Not Reported Longdec: Log type: Perf int: Not Reported Not Reported lp: Gravity: Not Reported Prod form: Not Reported

Mitcomment: Not Reported Production Comment 1: DRY, SHOWS OIL

 Spl log:
 DR
 Site id:
 MOOG10000008443

AREA RADON INFORMATION

State Database: MO Radon

Radon Test Results

County	Average	Max Pci/L	Min Pci/L	Num Samples
				
JACKSON	3.9	29.9	<0.5	273

Federal EPA Radon Zone for JACKSON County: 1

Note: Zone 1 indoor average level > 4 pCi/L.

: Zone 2 indoor average level >= 2 pCi/L and <= 4 pCi/L.

: Zone 3 indoor average level < 2 pCi/L.

Federal Area Radon Information for Zip Code: 64111

Number of sites tested: 1

Area Average Activity % <4 pCi/L % 4-20 pCi/L % >20 pCi/L Living Area - 1st Floor Not Reported Not Reported Not Reported Not Reported Not Reported Living Area - 2nd Floor Not Reported Not Reported Not Reported 3.300 pCi/L Basement 100% 0%

PHYSICAL SETTING SOURCE RECORDS SEARCHED

TOPOGRAPHIC INFORMATION

USGS 7.5' Digital Elevation Model (DEM)

Source: United States Geologic Survey

EDR acquired the USGS 7.5' Digital Elevation Model in 2002 and updated it in 2006. The 7.5 minute DEM corresponds to the USGS 1:24,000- and 1:25,000-scale topographic quadrangle maps. The DEM provides elevation data with consistent elevation units and projection.

Scanned Digital USGS 7.5' Topographic Map (DRG)

Source: United States Geologic Survey

A digital raster graphic (DRG) is a scanned image of a U.S. Geological Survey topographic map. The map images are made by scanning published paper maps on high-resolution scanners. The raster image is georeferenced and fit to the Universal Transverse Mercator (UTM) projection.

HYDROLOGIC INFORMATION

Flood Zone Data: This data, available in select counties across the country, was obtained by EDR in 2003 & 2009 from the Federal Emergency Management Agency (FEMA). Data depicts 100-year and 500-year flood zones as defined by FEMA.

NWI: National Wetlands Inventory. This data, available in select counties across the country, was obtained by EDR in 2002 and 2005 from the U.S. Fish and Wildlife Service.

HYDROGEOLOGIC INFORMATION

AQUIFLOW^R Information System

Source: EDR proprietary database of groundwater flow information

EDR has developed the AQUIFLOW Information System (AIS) to provide data on the general direction of groundwater flow at specific points. EDR has reviewed reports submitted to regulatory authorities at select sites and has extracted the date of the report, hydrogeologically determined groundwater flow direction and depth to water table information.

GEOLOGIC INFORMATION

Geologic Age and Rock Stratigraphic Unit

Source: P.G. Schruben, R.E. Arndt and W.J. Bawiec, Geology of the Conterminous U.S. at 1:2,500,000 Scale - A digital representation of the 1974 P.B. King and H.M. Beikman Map, USGS Digital Data Series DDS - 11 (1994).

STATSGO: State Soil Geographic Database

Source: Department of Agriculture, Natural Resources Conservation Services

The U.S. Department of Agriculture's (USDA) Natural Resources Conservation Service (NRCS) leads the national Conservation Soil Survey (NCSS) and is responsible for collecting, storing, maintaining and distributing soil survey information for privately owned lands in the United States. A soil map in a soil survey is a representation of soil patterns in a landscape. Soil maps for STATSGO are compiled by generalizing more detailed (SSURGO) soil survey maps.

SSURGO: Soil Survey Geographic Database

Source: Department of Agriculture, Natural Resources Conservation Services (NRCS)

Telephone: 800-672-5559

SSURGO is the most detailed level of mapping done by the Natural Resources Conservation Services, mapping scales generally range from 1:12,000 to 1:63,360. Field mapping methods using national standards are used to construct the soil maps in the Soil Survey Geographic (SSURGO) database. SSURGO digitizing duplicates the original soil survey maps. This level of mapping is designed for use by landowners, townships and county natural resource planning and management.

PHYSICAL SETTING SOURCE RECORDS SEARCHED

LOCAL / REGIONAL WATER AGENCY RECORDS

FEDERAL WATER WELLS

PWS: Public Water Systems

Source: EPA/Office of Drinking Water

Telephone: 202-564-3750

Public Water System data from the Federal Reporting Data System. A PWS is any water system which provides water to at least 25 people for at least 60 days annually. PWSs provide water from wells, rivers and other sources.

PWS ENF: Public Water Systems Violation and Enforcement Data

Source: EPA/Office of Drinking Water

Telephone: 202-564-3750

Violation and Enforcement data for Public Water Systems from the Safe Drinking Water Information System (SDWIS) after August 1995. Prior to August 1995, the data came from the Federal Reporting Data System (FRDS).

USGS Water Wells: USGS National Water Inventory System (NWIS)

This database contains descriptive information on sites where the USGS collects or has collected data on surface water and/or groundwater. The groundwater data includes information on wells, springs, and other sources of groundwater.

STATE RECORDS

Missouri Public Drinking Water Wells

Source: Department of Natural Resources

Telephone: 573-526-5448

OTHER STATE DATABASE INFORMATION

Oil and Gas Well Database

Source: Department of Natural Resources

Telephone: 573-368-2195

RADON

Area Radon Information Source: USGS

Telephone: 703-356-4020

The National Radon Database has been developed by the U.S. Environmental Protection Agency

(USEPA) and is a compilation of the EPA/State Residential Radon Survey and the National Residential Radon Survey. The study covers the years 1986 - 1992. Where necessary data has been supplemented by information collected at private sources such as universities and research institutions.

EPA Radon Zones Source: EPA

Telephone: 703-356-4020

Sections 307 & 309 of IRAA directed EPA to list and identify areas of U.S. with the potential for elevated indoor

radon levels.

OTHER

Airport Landing Facilities: Private and public use landing facilities

Source: Federal Aviation Administration, 800-457-6656

Epicenters: World earthquake epicenters, Richter 5 or greater

Source: Department of Commerce, National Oceanic and Atmospheric Administration

PHYSICAL SETTING SOURCE RECORDS SEARCHED

STREET AND ADDRESS INFORMATION

© 2010 Tele Atlas North America, Inc. All rights reserved. This material is proprietary and the subject of copyright protection and other intellectual property rights owned by or licensed to Tele Atlas North America, Inc. The use of this material is subject to the terms of a license agreement. You will be held liable for any unauthorized copying or disclosure of this material.

APPENDIX C

HISTORICAL AERIAL PHOTOGRAPHS (16 PAGES)

Westport Middle

300 E. 39th Street Kansas City, MO 64111

Inquiry Number: 2870407.29

September 16, 2010

The EDR Aerial Photo Decade Package



EDR Aerial Photo Decade Package

Environmental Data Resources, Inc. (EDR) Aerial Photo Decade Package is a screening tool designed to assist environmental professionals in evaluating potential liability on a target property resulting from past activities. EDR's professional researchers provide digitally reproduced historical aerial photographs, and when available, provide one photo per decade.

When delivered electronically by EDR, the aerial photo images included with this report are for ONE TIME USE ONLY. Further reproduction of these aerial photo images is prohibited without permission from EDR. For more information contact your EDR Account Executive.

Thank you for your business.
Please contact EDR at 1-800-352-0050
with any questions or comments.

Disclaimer - Copyright and Trademark Notice

This Report contains certain information obtained from a variety of public and other sources reasonably available to Environmental Data Resources, Inc. It cannot be concluded from this Report that coverage information for the target and surrounding properties does not exist from other sources. NO WARRANTY EXPRESSED OR IMPLIED, IS MADE WHATSOEVER IN CONNECTION WITH THIS REPORT. ENVIRONMENTAL DATA RESOURCES, INC. SPECIFICALLY DISCLAIMS THE MAKING OF ANY SUCH WARRANTIES, INCLUDING WITHOUT LIMITATION, MERCHANTABILITY OR FITNESS FOR A PARTICULAR USE OR PURPOSE. ALL RISK IS ASSUMED BY THE USER. IN NO EVENT SHALL ENVIRONMENTAL DATA RESOURCES, INC. BE LIABLE TO ANYONE, WHETHER ARISING OUT OF ERRORS OR OMISSIONS, NEGLIGENCE, ACCIDENT OR ANY OTHER CAUSE, FOR ANY LOSS OF DAMAGE, INCLUDING, WITHOUT LIMITATION, SPECIAL, INCIDENTAL, CONSEQUENTIAL, OR EXEMPLARY DAMAGES. ANY LIABILITY ON THE PART OF ENVIRONMENTAL DATA RESOURCES, INC. IS STRICTLY LIMITED TO A REFUND OF THE AMOUNT PAID FOR THIS REPORT. Purchaser accepts this Report AS IS. Any analyses, estimates, ratings, environmental risk levels or risk codes provided in this Report are provided for illustrative purposes only, and are not intended to provide, nor should they be interpreted as providing any facts regarding, or prediction or forecast of, any environmental risk for any property. Only a Phase I Environmental Site Assessment performed by an environmental professional can provide information regarding the environmental risk for any property. Additionally, the information provided in this Report is not to be construed as legal advice.

Copyright 2010 by Environmental Data Resources, Inc., All rights reserved. Reproduction in any media or format, in whole or in part, of any report or map of Environmental Data Resources, Inc., or its affiliates, is prohibited without prior written permission.

EDR and its logos (including Sanborn and Sanborn Map) are trademarks of Environmental Data Resources, Inc. or its affiliates. All other trademarks used herein are the property of their respective owners.

Date EDR Searched Historical Sources:

Aerial Photography September 16, 2010


Target Property:


300 E. 39th Street

Kansas City, MO 64111


<u>Year</u>	<u>Scale</u>	<u>Details</u>	<u>Source</u>
1948	Aerial Photograph. Scale: 1"=1000'	Panel #: 39094-A5, Kansas City, MO;/Flight Date: September 01, 1948	rEDR
1952	Aerial Photograph. Scale: 1"=1000'	Panel #: 39094-A5, Kansas City, MO;/Flight Date: July 28, 1952	EDR
1957	Aerial Photograph. Scale: 1"=750'	Panel #: 39094-A5, Kansas City, MO;/Flight Date: June 10, 1957	EDR
1963	Aerial Photograph. Scale: 1"=500'	Panel #: 39094-A5, Kansas City, MO;/Flight Date: March 17 1963	, EDR
1969	Aerial Photograph. Scale: 1"=750'	Panel #: 39094-A5, Kansas City, MO;/Flight Date: September 10, 1969	rEDR
1975	Aerial Photograph. Scale: 1"=750'	Panel #: 39094-A5, Kansas City, MO;/Flight Date: May 15, 1975	EDR
1979	Aerial Photograph. Scale: 1"=750'	Panel #: 39094-A5, Kansas City, MO;/Flight Date: August 07, 1979	EDR
1983	Aerial Photograph. Scale: 1"=1000'	Panel #: 39094-A5, Kansas City, MO;/Flight Date: Novembe 20, 1983	r EDR
1986	Aerial Photograph. Scale: 1"=750'	Panel #: 39094-A5, Kansas City, MO;/Flight Date: Septembe 01, 1986	rEDR
1991	Aerial Photograph. Scale: 1"=750'	Panel #: 39094-A5, Kansas City, MO;/Flight Date: Septembe 23, 1991	rEDR
2002	Aerial Photograph. Scale: 1"=750'	Panel #: 39094-A5, Kansas City, MO;/Flight Date: February 13, 2002	EDR
2005	Aerial Photograph. Scale: 1"=604'	Panel #: 39094-A5, Kansas City, MO;/Flight Date: January 01, 2005	EDR
2006	Aerial Photograph. Scale: 1"=604'	Panel #: 39094-A5, Kansas City, MO;/Flight Date: January 01, 2006	EDR



























APPENDIX D

HISTORICAL USE INFORMATION (HISTORICAL TOPOGRAPHIC MAP, CITY DIRECTORY, SANBORN MAPS) (161 PAGES)

Westport Middle

300 E. 39th Street Kansas City, MO 64111

Inquiry Number: 2870407.30

September 15, 2010

The EDR-City Directory Abstract



TABLE OF CONTENTS

SECTION

Executive Summary

Findings

Thank you for your business.Please contact EDR at 1-800-352-0050 with any questions or comments.

Disclaimer - Copyright and Trademark Notice

This Report contains certain information obtained from a variety of public and other sources reasonably available to Environmental Data Resources, Inc. It cannot be concluded from this Report that coverage information for the target and surrounding properties does not exist from other sources. NO WARRANTY EXPRESSED OR IMPLIED, IS MADE WHATSOEVER IN CONNECTION WITH THIS REPORT. ENVIRONMENTAL DATA RESOURCES, INC. SPECIFICALLY DISCLAIMS THE MAKING OF ANY SUCH WARRANTIES, INCLUDING WITHOUT LIMITATION, MERCHANTABILITY OR FITNESS FOR A PARTICULAR USE OR PURPOSE. ALL RISK IS ASSUMED BY THE USER. IN NO EVENT SHALL ENVIRONMENTAL DATA RESOURCES, INC. BE LIABLE TO ANYONE, WHETHER ARISING OUT OF ERRORS OR OMISSIONS, NEGLIGENCE, ACCIDENT OR ANY OTHER CAUSE, FOR ANY LOSS OR DAMAGE, INCLUDING. WITHOUT LIMITATION, SPECIAL, INCIDENTAL, CONSEQUENTIAL, OR EXEMPLARY DAMAGES. ANY LIABILITY ON THE PART OF ENVIRONMENTAL DATA RESOURCES, INC. IS STRICTLY LIMITED TO A REFUND OF THE AMOUNT PAID FOR THIS REPORT. Purchaser accepts this Report "AS IS". Any analyses, estimates, ratings, environmental risk levels or risk codes provided in this Report are provided for illustrative purposes only, and are not intended to provide, nor should they be interpreted as providing any facts regarding, or prediction orforecast of, any environmental risk for any property. Only a Phase I Environmental Site Assessment performed by an environmental professional can provide information regarding the environmental risk for any property. Additionally, the information provided in this Report is not to be construed as legal advice.

Copyright 2009 by Environmental Data Resources, Inc. All rights reserved. Reproduction in any media or format, in whole or in part, of any report or map of Environmental Data Resources, Inc. or its affiliates is prohibited without prior written permission.

EDR and its logos (including Sanborn and Sanborn Map) are trademarks of Environmental Data Resources, Inc. or its affiliates. All other trademarks used herein are the property of their respective owners.

2009 Enhancements to EDR City Directory Abstract

New for 2009, the EDR City Directory Abstract has been enhanced with additional information and features. These enhancements will make your city directory research process more efficient, flexible, and insightful than ever before. The enhancements will improve the options for selecting adjoining properties, and will speed up your review of the report.

City Directory Report. Three important enhancements have been made to the EDR City Directory Abstract:

- 1. *Executive Summary*. The report begins with an Executive Summary that lists the sources consulted in the preparation of the report. Where available, a parcel map is also provided within the report, showing the locations of properties researched.
- 2. *Page Images.* Where available, the actual page source images will be included in the Appendix, so that you can review them for information that may provide additional insight. EDR has copyright permission to include these images.
- 3. Findings Listed by Location. Another useful enhancement is that findings are now grouped by address. This will significantly reduce the time you need to review your abstracts. Findings are provided under each property address, listed in reverse chronological order and referencing the source for each entry.

Options for Selecting Adjoining Properties. Ensuring that the right adjoining property addresses are searched is one of the biggest challenges that environmental professionals face when conducting city directory historical research. EDR's new enhancements make it easier for you to meet this challenge. Now, when you place an order for the EDR City Directory Abstract, you have the following choices for determining which addresses should be researched.

- 1. You Select Addresses and EDR Selects Addresses. Use the "Add Another Address" feature to specify the addresses you want researched. Your selections will be supplemented by addresses selected by EDR researchers using our established research methods. Where available, a digital map will be shown, indicating property lines overlaid on a color aerial photo and their corresponding addresses. Simply use the address list below the map to check off which properties shown on the map you want to include. You may also select other addresses using the "Add Another Address" feature at the bottom of the list.
- 2. *EDR Selects Addresses.* Choose this method if you want EDR's researchers to select the addresses to be researched for you, using our established research methods.
- 3. You Select Addresses. Use this method for research based solely on the addresses you select or enter into the system.
- 4. Hold City Directory Research Option. If you choose to select your own adjoining addresses, you may pause production of your EDR City Directory Abstract report until you have had a chance to look at your other EDR reports and sources. Sources for property addresses include: your Certified Sanborn Map Report may show you the location of property addresses; the new EDR Property Tax Map Report may show the location of property addresses; and your field research can supplement these sources with additional address information. To use this capability, simply click "Hold City Directory research" box under "Other Options" at the bottom of the page. Once you have determined what addresses you want researched, go to your EDR Order Status page, select the EDR City Directory Abstract, and enter the addresses and submit for production.

Questions? Contact your EDR representative at 800-352-0050. For more information about all of EDR's 2009 report and service enhancements, visit www.edrnet.com/2009enhancements

EXECUTIVE SUMMARY

DESCRIPTION

Environmental Data Resources, Inc.'s (EDR) City Directory Abstract is a screening tool designed to assist environmental professionals in evaluating potential liability on a target property resulting from past activities. EDR's City Directory Abstract includes a search and abstract of available city directory data. For each address, the directory lists the name of the corresponding occupant at five year intervals.

Business directories including city, cross reference and telephone directories were reviewed, if available, at approximately five year intervals for the years spanning 1909 through 2006. This report compiles information gathered in this review by geocoding the latitude and longitude of properties identified and gathering information about properties within 660 feet of the target property.

A summary of the information obtained is provided in the text of this report.

RESEARCH SUMMARY

The following research sources were consulted in the preparation of this report. An "X" indicates where information was identified in the source and provided in this report.

<u>Year</u>	Source	<u>TP</u>	<u>Adjoining</u>	Text Abstract	Source Image
2006	Cole Information Services	Χ	X	X	-
2000	R. L. Polk Co. Publishers	Χ	X	X	-
1995	Cole Publications	Χ	X	X	-
1990	R. L. Polk Co.	-	X	X	-
1985	Jackson	-	X	X	-
1980	R. L. Polk Co., Publishers	-	X	X	-
1975	R. L. Polk Co.	-	X	X	-
1970	R. L. Polk Co.	-	X	X	-
1966	Jackson	-	X	X	-
1961	R. L. Polk Co.	-	X	X	-
1956	R. L. Polk Co.	-	X	X	-
1951	R. L. Polk Co.	-	X	X	-
1945	Gate City Directory Co.	-	X	X	-
1940	Gate City Directory Co.	-	X	X	-
1935	Gate City Directory Co.	-	X	X	-
1930	Gate City Directory Co., Publishers	-	X	X	-
1925	Gate City Directory Co.	-	X	X	-
1920	Gate City Directory Co.	-	X	X	-
1909	Gould Directory Co.	-	-	-	-

FINDINGS

TARGET PROPERTY INFORMATION

ADDRESS

300 E. 39th Street Kansas City, MO 64111

FINDINGS DETAIL

Target Property research detail.

<u>Year</u>	<u>Uses</u>	<u>Source</u>
2006	School District Kansas Ct M	Cole Information Services
	Westport Middle School	Cole Information Services
2000	elmntry sendry sch	R. L. Polk Co. Publishers
	WESTPORT MIDDLE SCHOOL	R. L. Polk Co. Publishers
1995	Wstprt Cammu & Writ	Cole Publications

FINDINGS

ADJOINING PROPERTY DETAIL

The following Adjoining Property addresses were researched for this report. Detailed findings are provided for each address.

<u>39TH E</u>

111 39TH E

<u>Year</u>	<u>Uses</u>	Source
1951	Griffith F C	R. L. Polk Co.
1945	Emberton Harl	Gate City Directory Co.
1940	Lentz Edith Mrs	Gate City Directory Co.
1935	Highnote Minnie Mrs	Gate City Directory Co.
1930	Williams Howard pntr	Gate City Directory Co., Publishers
1920	Arthur J Perkins	Gate City Directory Co.

123 39TH E

<u>Year</u>	<u>Uses</u>	<u>Source</u>
1956	Bullock Wallace J dentist	R. L. Polk Co.
	Griesel Arth J dentist	R. L. Polk Co.
	Forbes Harvey dentist	R. L. Polk Co.
	Skoog Harold R dentist	R. L. Polk Co.
1951	Theel Otto W phys	R. L. Polk Co.
	dentist	R. L. Polk Co.
	Bullock Wallace J	R. L. Polk Co.
	dentist	R. L. Polk Co.
	Griesel Arth J dentist	R. L. Polk Co.
	Bullock Wallace J	R. L. Polk Co.
	Farrar Geo 0 dentist	R. L. Polk Co.
	Buell Harold D dentist	R. L. Polk Co.

131 39TH E

<u>Year</u>	<u>Uses</u>	<u>Source</u>
1995	Fast Stop Food Str	Cole Publications

203 39TH E

<u>Year</u>	<u>Uses</u>	<u>Source</u>
1956	Culp Printing Co	R. L. Polk Co.
	Investment Co	R. L. Polk Co.
	Martin Ken Realty	R. L. Polk Co.

2870407-30 Page 3

205 39TH E

<u>Year</u>	<u>Uses</u>	<u>Source</u>
1951	Culp Printing Co	R. L. Polk Co.

207 39TH E

<u>Year</u>	<u>Uses</u>	<u>Source</u>
1956	Nash Alma Studios	R. L. Polk Co.
	Music Co	R. L. Polk Co.
	Nash Alma M	R. L. Polk Co.
1951	Nash Alma School of	R. L. Polk Co.
	Music	R. L. Polk Co.
1945	Vacant	Gate City Directory Co.
1940	Mc Cabe Anna C Mrs	Gate City Directory Co.
1935	Mc Cabe Anna C Mrs	Gate City Directory Co.
1930	McCabe Anna C Mrs	Gate City Directory Co., Publishers
1920	Anna Mc Cabe	Gate City Directory Co.

209 39TH E

<u>Year</u>	<u>Uses</u>	<u>Source</u>
1956	Klee Kenneth C	R. L. Polk Co.
1951	Klee Kenneth C	R. L. Polk Co.
1945	Klee Kenneth C	Gate City Directory Co.
1940	Klee Kenneth C	Gate City Directory Co.
1935	Klee Kenneth C	Gate City Directory Co.
1930	Hutchison Clark A	Gate City Directory Co., Publishers
1920	O Wm Klee	Gate City Directory Co.

210 39TH E

<u>Year</u>	<u>Uses</u>	<u>Source</u>
1956	South Side Book	R. L. Polk Co.
	Supply Store	R. L. Polk Co.
1951	South Side Book	R. L. Polk Co.
	Supply Store	R. L. Polk Co.
1945	Glovers Dog Accessory Shop	Gate City Directory Co.
	Glovers Book Store	Gate City Directory Co.
1940	Glovers Dog Accessory	Gate City Directory Co.
	Glovers Book Store	Gate City Directory Co.
1935	Glovers Book Store	Gate City Directory Co.
1930	Glover J B school supplies	Gate City Directory Co., Publishers

211 39TH E

<u>Year</u>	<u>Uses</u>	<u>Source</u>
1956	Little Gem Cafe	R. L. Polk Co.
1951	Little Gem Cafe	R. L. Polk Co.
1945	Coons Emily G restr	Gate City Directory Co.
1940	Clark Glenn restr	Gate City Directory Co.
1935	Schenk Albert restr	Gate City Directory Co.
1930	Als Sandwich Shop	Gate City Directory Co., Publishers

212 39TH E

<u>Year</u>	<u>Uses</u>	<u>Source</u>
1956	Brewer Printing Co	R. L. Polk Co.
1951	Bre er Printing Co	R. L. Polk Co.
1945	Brewer Printing Co	Gate City Directory Co.
1940	212 14 Vacant	Gate City Directory Co.
1935	Vacant	Gate City Directory Co.
1930	Vacant	Gate City Directory Co., Publishers

214 39TH E

<u>Year</u>	<u>Uses</u>	<u>Source</u>
1956	Zopf Engineering Co	R. L. Polk Co.
1951	Vacant	R. L. Polk Co.
1940	212 14 Vacant	Gate City Directory Co.
1935	Vacant	Gate City Directory Co.
1930	Vacant	Gate City Directory Co., Publishers

215 39TH E

<u>Year</u>	<u>Uses</u>	<u>Source</u>
1956	Ernest Chas E	R. L. Polk Co.

217 39TH E

<u>Year</u>	<u>Uses</u>	<u>Source</u>
1956	Klee 0 Wm	R. L. Polk Co.
1951	Silverman Bros Amusement Co	R. L. Polk Co.
	Klee 0 Wm	R. L. Polk Co.
1945	Silverman Bros Amusement Co	Gate City Directory Co.
	Klee Frank E	Gate City Directory Co.
	Klee O Wm	Gate City Directory Co.
1940	Klee Frank E dentist	Gate City Directory Co.
	Klee 0 Wm	Gate City Directory Co.
1935	Kleen 0 Wm	Gate City Directory Co.

219 39TH E

<u>Year</u>	<u>Uses</u>	<u>Source</u>
1956	Silverman Bros Music	R. L. Polk Co.
	Co vending machs	R. L. Polk Co.
1940	Westport Drug	Gate City Directory Co.
	Book Store	Gate City Directory Co.
	Vacant	Gate City Directory Co.
1935	Laundry Co	Gate City Directory Co.
	Safeway Cleaning	Gate City Directory Co.
	Shifflett Edwin C gro	Gate City Directory Co.
1930	Vacant	Gate City Directory Co., Publishers
	Nichols Clnrs & Dyers	Gate City Directory Co., Publishers

221 39TH E

<u>Year</u>	<u>Uses</u>	<u>Source</u>
1956	lees Drug & Book Store	R. L. Polk Co.
1951	Klee 0 Wm drugs	R. L. Polk Co.
1945	Klee O Wm drugs	Gate City Directory Co.
1935	Store	Gate City Directory Co.
	Westport Drug & Book	Gate City Directory Co.
1930	Klee O Wm	Gate City Directory Co., Publishers
	Westport Drug & Book Store	Gate City Directory Co., Publishers

315 39TH E

<u>Year</u>	<u>Uses</u>	Source
1995	MHS Wstprt Bns Tch	Cole Publications
	MHS Cmmnc & Wrtng	Cole Publications
	Wstprt Commu & Writ	Cole Publications
	Westport Bus Schl	Cole Publications
1956	Westport High Sch	R. L. Polk Co.
1951	Westport High Sch	R. L. Polk Co.
1945	Westport High Sch	Gate City Directory Co.
1940	Westport High School	Gate City Directory Co.
1935	Westport High School	Gate City Directory Co.
1930	Westport High School	Gate City Directory Co., Publishers

<u>39TH ST E</u>

111 39TH ST E

<u>Year</u>	<u>Uses</u>	<u>Source</u>
1925	Virginia Hogue	Gate City Directory Co.

123 39TH ST E

<u>Year</u>	<u>Uses</u>	<u>Source</u>
1966	GRIESEL ARTH J DENTIST	Jackson
	BULLOCK WALLACE J DENTIST	Jackson
	ARRASMITH M E DENTIST	Jackson
	SMITH ROBT E DENTIST	Jackson
1961	Griesel Arth J dentist	R. L. Polk Co.
	Bullock Wallace J dentist	R. L. Polk Co.
	Smith Robt E dentist	R. L. Polk Co.
	Arrasmith M E dentist	R. L. Polk Co.
	Forbes Harvey dentist	R. L. Polk Co.

131 39TH ST E

<u>Year</u>	<u>Uses</u>	<u>Source</u>
1990	Quik Trip retail grocery	R. L. Polk Co.
1985	Quik Trip	Jackson
1980	Quik Trip Store No	R. L. Polk Co., Publishers
1975	Quik Trip Store No	R. L. Polk Co.
1970	UNDER CONSTN	R. L. Polk Co.

133 39TH ST E

<u>Year</u>	<u>Uses</u>	<u>Source</u>
1975	Charlies Back Room mens clothing	R. L. Polk Co.

200 39TH ST E

<u>Year</u>	<u>Uses</u>	<u>Source</u>
1990	Midtown Medical Center	R. L. Polk Co.
	Davis Alfred phys	R. L. Polk Co.
1980	Vacant	R. L. Polk Co., Publishers

201 39TH ST E

<u>Year</u>	<u>Uses</u>	<u>Source</u>
1990	No Return	R. L. Polk Co.
1980	Vacant	R. L. Polk Co., Publishers
1975	Vacant	R. L. Polk Co.

<u>Year</u>	<u>Uses</u>	<u>Source</u>
1970	VACANT	R. L. Polk Co.
1966	SOUTH SIDE BOOK & SUPPLY	Jackson
	STORE	Jackson
1961	South Side Book & Supply Store	R. L. Polk Co.

203 39TH ST E

<u>Year</u>	<u>Uses</u>	<u>Source</u>
1990	Vacant	R. L. Polk Co.
1980	Culp Printing Co Stge	R. L. Polk Co., Publishers
1975	Culp Printing Co	R. L. Polk Co.
1970	CULP PRINTING CO	R. L. Polk Co.
1966	PRNTR	Jackson
	CULP PRINTING CO COML	Jackson
1961	Culp Printing Co	R. L. Polk Co.

205 39TH ST E

<u>Year</u>	<u>Uses</u>	<u>Source</u>
1980	Vacant	R. L. Polk Co., Publishers
1975	Vacant	R. L. Polk Co.
1970	VACANT	R. L. Polk Co.
1966	RONS BARBER SHOP	Jackson
1961	Varsity Barber Shop	R. L. Polk Co.

207 39TH ST E

<u>Year</u>	<u>Uses</u>	<u>Source</u>
1985	Maune Roger	Jackson
1980	No Return	R. L. Polk Co., Publishers
1975	Bloomingdale John	R. L. Polk Co.
1970	CULP PRINTING CO STG	R. L. Polk Co.
1966	VACANT	Jackson
1961	Nash Alma Music Co & Studios	R. L. Polk Co.
	Nash Alma M B	R. L. Polk Co.
1925	Mrs Anna McCabe	Gate City Directory Co.

209 39TH ST E

<u>Year</u>	<u>Uses</u>	<u>Source</u>
1985	No Return	Jackson
1980	Vacant	R. L. Polk Co., Publishers
1975	Shelton Kenny	R. L. Polk Co.
1970	MITCHELL STEVEN	R. L. Polk Co.

<u>Year</u>	<u>Uses</u>	<u>Source</u>
1966	KLEE KENNETH C	Jackson
1961	Klee Kenneth C	R. L. Polk Co.
1925	Fred L Rose	Gate City Directory Co.

211 39TH ST E

<u>Year</u>	<u>Uses</u>	<u>Source</u>
1985	Vacant	Jackson
1975	Vacant	R. L. Polk Co.
1970	PICCADILLY FISH & CHIPS	R. L. Polk Co.
1966	TWO ELEVEN CAFE RESTR	Jackson
1961	Cottage Inn resir	R. L. Polk Co.
1925	Westport High School	Gate City Directory Co.
	Chas Moskovitz restr	Gate City Directory Co.

215 39TH ST E

<u>Year</u>	<u>Uses</u>	<u>Source</u>
1975	Vacant	R. L. Polk Co.
1970	VACANT	R. L. Polk Co.
1966	MID TOWN BARBER SHOP	Jackson
1961	Mid Town Barber Shop	R. L. Polk Co.

217 39TH ST E

<u>Year</u>	<u>Uses</u>	<u>Source</u>
1975	No Return	R. L. Polk Co.
1970	NO RETURN	R. L. Polk Co.
1966	NO RETURN	Jackson
	LARKIN MARTHA W MRS	Jackson
1961	Klee 0 Wrn B	R. L. Polk Co.
	Smith lobt	R. L. Polk Co.

219 39TH ST E

<u>Year</u>	<u>Uses</u>	<u>Source</u>
1970	VACANT	R. L. Polk Co.
1966	COLLEGE OFFICES	Jackson
	METROPOLITAN JUNIOR	Jackson
1961	Vacant	R. L. Polk Co.

221 39TH ST E

<u>Year</u>	<u>Uses</u>	Source
1975	Vacant	R. L. Polk Co.

<u>Year</u>	<u>Uses</u>	<u>Source</u>
1970	VACANT	R. L. Polk Co.
1966	KLEES DRUG & BOOK STORE	Jackson
	BALL RICHD A PRIN	Jackson
1961	Klees Drug & Book Store	R. L. Polk Co.

315 39TH ST E

<u>Year</u>	<u>Uses</u>	Source
1990	Westport Senior High School	R. L. Polk Co.
1985	Westport Senior High School	Jackson
1980	Westport High School	R. L. Polk Co., Publishers
1975	Westport High School	R. L. Polk Co.
1970	WESTPORT HIGH SCHOOL	R. L. Polk Co.
1966	WESTPORT HIGH SCHOOL	Jackson
1961	Westport High Sch	R. L. Polk Co.

E 39TH ST

131 E 39TH ST

<u>Year</u>	<u>Uses</u>	<u>Source</u>
2006	Fast Stop Food Store	Cole Information Services
	Building	Cole Information Services
2000	E 39TH ST K C	R. L. Polk Co. Publishers
	FAST STO P grocery stores	R. L. Polk Co. Publishers
	FAST TO	R. L. Polk Co. Publishers

315 E 39TH ST

<u>Year</u>	<u>Uses</u>	<u>Source</u>
2006	Westport Senior Academy	Cole Information Services

330 E 39TH ST

<u>Year</u>	<u>Uses</u>	<u>Source</u>
2000	Not Verified	R. L. Polk Co. Publishers

384 E 39TH ST

<u>Year</u>	<u>Uses</u>	<u>Source</u>
2006	T Watson Sr	Cole Information Services

GILLHAM RD

3800 GILLHAM RD

<u>Year</u>	<u>Uses</u>	<u>Source</u>
1925	Edw H Hart	Gate City Directory Co.

3801 GILLHAM RD

<u>Year</u>	<u>Uses</u>	<u>Source</u>
2006	Pilgrim Chapel	Cole Information Services
2000	Not Verified	R. L. Polk Co. Publishers
	Coleman Rev Elizabeth C	R. L. Polk Co. Publishers
	PILGRIM CHAPEL religious	R. L. Polk Co. Publishers
1990	Pilgrim Lutheran Church For The Deaf	R. L. Polk Co.
1985	Pilgrim Lutheran Church For The	Jackson
1980	Pilgrim Lutheran Church For The	R. L. Polk Co., Publishers
1975	Pilgrim Lutheran Church For The	R. L. Polk Co.
1970	PILGRIM LUTHERAN CHURCH	R. L. Polk Co.
	FOR THE DEAF	R. L. Polk Co.
1966	PILGRIM LUTHERAN CHURCH	Jackson
	FOR THE DEAF	Jackson
1961	Pilgrim Lutheran Church for the	R. L. Polk Co.
1956	Pilgrim Lutheran Church	R. L. Polk Co.
	for the Deaf	R. L. Polk Co.
1951	Pilgrim Lutheran Ch	R. L. Polk Co.
	for the Deaf	R. L. Polk Co.
1945	Pilgrim Lutheran Ch for the Deaf	Gate City Directory Co.

3804 GILLHAM RD

<u>Year</u>	<u>Uses</u>	<u>Source</u>
1925	Frank H Moore	Gate City Directory Co.

3807 GILLHAM RD

<u>Year</u>	<u>Uses</u>	<u>Source</u>
2006	Patrick Hail	Cole Information Services
2000	Coleman Rev Roger L A	R. L. Polk Co. Publishers
	Coleman Rev Elizabeth C	R. L. Polk Co. Publishers
1995	Pilgrim Luth Chrch	Cole Publications
1990	Vacant	R. L. Polk Co.
	Corcoran June J	R. L. Polk Co.
1985	Pilgrim Lutheran Church For The	Jackson

<u>Year</u>	<u>Uses</u>	<u>Source</u>
1985	Deaf pastors study	Jackson
1980	Pilgrim Lutheran Church For The	R. L. Polk Co., Publishers
	Deaf pastors study	R. L. Polk Co., Publishers
1975	Uhlig Walter D Rev	R. L. Polk Co.
1970	FERBER ALVIN E REV	R. L. Polk Co.
1966	FERBER ALVIN E REV e	Jackson
1961	Ferber Alvin E Rev	R. L. Polk Co.
1956	Ferber Alvin E Rev	R. L. Polk Co.
1951	Ferber Alvin E Rev	R. L. Polk Co.
1945	Ferber Alvin E Rev	Gate City Directory Co.

3808 GILLHAM RD

<u>Year</u>	<u>Uses</u>	<u>Source</u>

1925 Chas C Mill Gate City Directory Co.

3816 GILLHAM RD

<u>Year</u>	<u>Uses</u>	<u>Source</u>
1925	Sarah Pettit	Gate City Directory Co.
	Emanuel A Bondeson	Gate City Directory Co.
1920	Clay H Alexander	Gate City Directory Co.

3820 GILLHAM RD

<u>Year</u>	<u>Uses</u>	<u>Source</u>
1925	Mrs Sarah Eagle	Gate City Directory Co.

3821 GILLHAM RD

<u>Year</u>	<u>Uses</u>	<u>Source</u>
2006	Nick Cave	Cole Information Services
2000	Angerer Dell	R. L. Polk Co. Publishers
	Angerermillin Delia Y	R. L. Polk Co. Publishers
	Lambert Thomas D	R. L. Polk Co. Publishers
	Millin Franklin R 8 + A	R. L. Polk Co. Publishers
	Millin Delia A	R. L. Polk Co. Publishers
1995	Dell Angerer	Cole Publications
	F Russell Millin	Cole Publications
	S J Reynolds	Cole Publications
1990	Mi Uin Russell F	R. L. Polk Co.
	Corpenny Mym	R. L. Polk Co.
1985	Millin Russell F	Jackson
	r Love Jimmy Dale mgmt consultant	Jackson

<u>Year</u>	<u>Uses</u>	Source
1980	Millim F Russell	R. L. Polk Co., Publishers
1975	No Return	R. L. Polk Co.
1970	RIEDERER HENRY A HON	R. L. Polk Co.
	VACANT	R. L. Polk Co.
1966	RIEDERER HENRY H S	Jackson
	VACANT	Jackson
1961	Riederer Henry A Hon 0 L	R. L. Polk Co.
	Vacant	R. L. Polk Co.
1956	Riederer Henry A Hon	R. L. Polk Co.
	Vacant	R. L. Polk Co.
1951	Riederer Henry A	R. L. Polk Co.
	Wray Robt H	R. L. Polk Co.
1945	Riederer Henry A	Gate City Directory Co.
1940	Russell Marie S Mrs	Gate City Directory Co.
1935	Crabbs Leo B	Gate City Directory Co.
1930	McPherson J J	Gate City Directory Co., Publishers
1925	John J McPherson	Gate City Directory Co.
1920	John J Mc Pherson	Gate City Directory Co.

3826 GILLHAM RD

<u>Year</u>	<u>Uses</u>	<u>Source</u>
1980	No Return	R. L. Polk Co., Publishers
1925	John Orear	Gate City Directory Co.
	Calvin Stuart	Gate City Directory Co.
	Adolph A Heyendecker	Gate City Directory Co.
	Paul Glasse	Gate City Directory Co.
	Winthrop Apts	Gate City Directory Co.
	Fred L Van Degrift	Gate City Directory Co.
	Edw T Orear	Gate City Directory Co.

LOCUST

3900 LOCUST

<u>Year</u>	<u>Uses</u>	<u>Source</u>
1995	Larry W Smith	Cole Publications

3909 LOCUST

<u>Year</u>	<u>Uses</u>	<u>Source</u>
1995	William R Cory	Cole Publications

3914 LOCUST

<u>Year</u>	<u>Uses</u>	<u>Source</u>
1945	Mercer Clarence J	Gate City Directory Co.
	Carples Chas H	Gate City Directory Co.
1940	Masters Bert H	Gate City Directory Co.
	Vacant	Gate City Directory Co.
1935	Payne Walter E	Gate City Directory Co.
1930	Lewis Harry W	Gate City Directory Co., Publishers
	Payne Walter E	Gate City Directory Co., Publishers
1920	Arthur R Nelson	Gate City Directory Co.
	Thos W Mc Clelland	Gate City Directory Co.

3916 LOCUST

<u>Year</u>	<u>Uses</u>	<u>Source</u>
1945	Emerson Ruel F	Gate City Directory Co.
	Vacant	Gate City Directory Co.
1940	Blumberg Marie Mrs	Gate City Directory Co.
	Stolberg Edwin C	Gate City Directory Co.
1935	Johnson Ray	Gate City Directory Co.
1930	Johnson Andrew W	Gate City Directory Co., Publishers
	Todd F B	Gate City Directory Co., Publishers
1920	Leo F Brady	Gate City Directory Co.
	Maria L Thurber	Gate City Directory Co.

3920 LOCUST

<u>Year</u>	<u>Uses</u>	<u>Source</u>
1945	Dennington Jewell R	Gate City Directory Co.
	Farley Jeanette H Mrs	Gate City Directory Co.
	Vacant	Gate City Directory Co.
1940	Mc Farland Mary A	Gate City Directory Co.
	Williamson Elmer C	Gate City Directory Co.
1935	Erlandson C Albert	Gate City Directory Co.
1930	Lundberg Oscar O	Gate City Directory Co., Publishers
	Robinson Geo A	Gate City Directory Co., Publishers
1920	Willis K Bramwell	Gate City Directory Co.
	Carl E Rouse contr	Gate City Directory Co.

3922 LOCUST

<u>Year</u>	<u>Uses</u>	<u>Source</u>
1945	Gibson Max P	Gate City Directory Co.

<u>Year</u>	<u>Uses</u>	Source
1940	Kennedy John R	Gate City Directory Co.
	Kiser Martha Mrs	Gate City Directory Co.
1935	Settle Geo E	Gate City Directory Co.
1930	Richards Walter H	Gate City Directory Co., Publishers
	Watson Wm A	Gate City Directory Co., Publishers
1920	Arthur F Wagner	Gate City Directory Co.
	Geo A Robinson	Gate City Directory Co.

3924 LOCUST

<u>Year</u>	<u>Uses</u>	<u>Source</u>
1945	Rattes Bess M	Gate City Directory Co.
	Engel Walter O	Gate City Directory Co.
1940	rear Percy E	Gate City Directory Co.
	Starry Susie E Mrs	Gate City Directory Co.
	AStipe Wm D phys	Gate City Directory Co.
1935	Farley Frank W	Gate City Directory Co.
	Orear Percey E	Gate City Directory Co.
	Stipe W D phys	Gate City Directory Co.
1930	Bjorklund J R	Gate City Directory Co., Publishers
	Stipe W D phys	Gate City Directory Co., Publishers
	Williams P A	Gate City Directory Co., Publishers

3928 LOCUST

<u>Year</u>	<u>Uses</u>	<u>Source</u>
1945	Luckett Everett R	Gate City Directory Co.
	John L Leroy	Gate City Directory Co.
	Guffin Helen E	Gate City Directory Co.
1940	Bernauer Robt E	Gate City Directory Co.
	AFones Chas A	Gate City Directory Co.
	AOHoyt Raymond A	Gate City Directory Co.
	bsmt Bulkeley Martin L janitor	Gate City Directory Co.
1935	Phelps Richd K	Gate City Directory Co.
	bsmt Drake L P janitor	Gate City Directory Co.
	Edwards Frank	Gate City Directory Co.
1930	Turner T J	Gate City Directory Co., Publishers
	Jones Ada R Mrs	Gate City Directory Co., Publishers
	Maupin Harry W	Gate City Directory Co., Publishers
	Maupin Roy C	Gate City Directory Co., Publishers

3930 LOCUST

<u>Year</u>	<u>Uses</u>	<u>Source</u>
1945	Sweetin Arth G	Gate City Directory Co.
	Minnick Octavius H	Gate City Directory Co.
1940	Turner Beverly S	Gate City Directory Co.
	Gregory Jack A	Gate City Directory Co.
1935	Jones Jas L	Gate City Directory Co.
	Lewis Cora Mrs	Gate City Directory Co.
	Burton Carl A	Gate City Directory Co.
1930	Waddell R W	Gate City Directory Co., Publishers
	Curran Arth L	Gate City Directory Co., Publishers
	Emery G F	Gate City Directory Co., Publishers

3936 LOCUST

<u>Year</u>	<u>Uses</u>	<u>Source</u>
1945	Taylor Elsie Mrs	Gate City Directory Co.
	Saucke Lester H	Gate City Directory Co.
	Cooke Lawrence S	Gate City Directory Co.
1940	AShapiro Saml S	Gate City Directory Co.
	LOrear Richd H	Gate City Directory Co.
	Edelbrock Cornelius E	Gate City Directory Co.
1935	Middlekauff Trent R	Gate City Directory Co.
	Nail Wm H	Gate City Directory Co.
1930	Holtzclaw Rudolph	Gate City Directory Co., Publishers
	Milner Susan C Mrs	Gate City Directory Co., Publishers

3938 LOCUST

<u>Year</u>	<u>Uses</u>	<u>Source</u>
1945	Stacey John	Gate City Directory Co.
	Nedblake Gordon D	Gate City Directory Co.
	Landes Lester W	Gate City Directory Co.
1940	Tichenor Adaline B Mrs	Gate City Directory Co.
	Hennessy Francis A	Gate City Directory Co.
	Landes Lester W	Gate City Directory Co.
1935	Adams J M	Gate City Directory Co.
	Hamilton Earle J	Gate City Directory Co.
	Thompson Emma Mrs	Gate City Directory Co.
1930	Taylor Wm J	Gate City Directory Co., Publishers
	Ware Martin	Gate City Directory Co., Publishers

3940 LOCUST

<u>Year</u>	<u>Uses</u>	<u>Source</u>
1945	Parker Chas W	Gate City Directory Co.
1940	Vacant	Gate City Directory Co.
1935	Vacant	Gate City Directory Co.
1930	Booth J N	Gate City Directory Co., Publishers

LOCUST ST

3914 LOCUST ST

<u>Year</u>	<u>Uses</u>	<u>Source</u>
1985	BsmtBuchann Joe	Jackson
	nFarina R	Jackson
	nLadd Larry T	Jackson
	InGateley Patricia A	Jackson
	Apartments	Jackson
1975	Young Harold W	R. L. Polk Co.
	Vacant	R. L. Polk Co.
1970	BSMT VACANT	R. L. Polk Co.
	VACANT	R. L. Polk Co.
1966	NO RETURN	Jackson
	LAWERENCE HARRIET MRS	Jackson
	BSMT MILLER DESSIE MRS	Jackson
1961	bsmt Hathaway Martha J Mrs	R. L. Polk Co.
	Caldwell Robin D	R. L. Polk Co.
1956	Caldwell Lottie	R. L. Polk Co.
	Steel Ernest A	R. L. Polk Co.
	hsmt Carnpbell Harry J	R. L. Polk Co.
1951	Stockbridge Chas D	R. L. Polk Co.
	Hicks Aughtie	R. L. Polk Co.
1925	J J Lescher	Gate City Directory Co.
	Melvin J Shearer	Gate City Directory Co.

3916 LOCUST ST

<u>Year</u>	<u>Uses</u>	<u>Source</u>
1985	Apartments	Jackson
	IsPainter Jeffery	Jackson
	s Streeter Richd	Jackson
	s Baier	Jackson
1980	Avila Gerardo	R. L. Polk Co., Publishers

<u>Year</u>	<u>Uses</u>	Source
1980	Ramirez Theresa C	R. L. Polk Co., Publishers
	Reed Stewart	R. L. Polk Co., Publishers
1975	Heschmeyer J Dane	R. L. Polk Co.
1970	WARD CHARLES E	R. L. Polk Co.
	GILBERT WM H	R. L. Polk Co.
1966	COZAD DAVIO J L 01 24e	Jackson
	BOYD JOANNE 7 MRS	Jackson
1961	Mc Keown B Arline Mrs	R. L. Polk Co.
	Gerlit Betty Mrs	R. L. Polk Co.
1956	Keyton f Henry Y	R. L. Polk Co.
	Koontz Genevieve	R. L. Polk Co.
1951	Fincher Herman	R. L. Polk Co.
	Pack Kenneth V	R. L. Polk Co.
1925	Louis S Higginbotham	Gate City Directory Co.
	W Kurt Miller	Gate City Directory Co.

3920 LOCUST ST

<u>Year</u>	<u>Uses</u>	<u>Source</u>
1985	Apartments	Jackson
	InKlootwyk Neal	Jackson
	nFalta Barbara	Jackson
	nJarvis Steven	Jackson
	BsmtStepp Allan	Jackson
1980	Rumsey Francis A	R. L. Polk Co., Publishers
	May Jeffrey	R. L. Polk Co., Publishers
	Bsmt Vacant	R. L. Polk Co., Publishers
1975	Rumsey Francis A	R. L. Polk Co.
	Bsmt Vacant	R. L. Polk Co.
1970	FARLEY JEANNETTE	R. L. Polk Co.
	RUMSEY FRANCIS A	R. L. Polk Co.
	BSMT MURDOCK EDNA MRS	R. L. Polk Co.
1966	BSMT MURDOCK EDNA MRS	Jackson
	FARLEY JEANNETTE	Jackson
	RUMSEY FRANCIS A	Jackson
1961	bsmt Vacant	R. L. Polk Co.
	Ru sey Francis A	R. L. Polk Co.
	Farley Jeannetta	R. L. Polk Co.
1956	bsitnl Holloway Wm H	R. L. Polk Co.
	Rumsey Francis A	R. L. Polk Co.

<u>Year</u>	<u>Uses</u>	<u>Source</u>
1956	Farley Jeannette	R. L. Polk Co.
1951	Farley Jas L	R. L. Polk Co.
1925	Lewis B Pringle	Gate City Directory Co.
	Geo A Robinson	Gate City Directory Co.

3922 LOCUST ST

<u>Year</u>	<u>Uses</u>	<u>Source</u>
1990	Turner Thos E	R. L. Polk Co.
	Vacant	R. L. Polk Co.
	Apartments	R. L. Polk Co.
1985	Apartments	Jackson
	I Jackson Ruth B Mrs	Jackson
	Turner Thos E	Jackson
	Potter D	Jackson
1980	Jackson Ruth B Mrs	R. L. Polk Co., Publishers
	Turner Thos E	R. L. Polk Co., Publishers
1975	Jackson Ruth B Mrs	R. L. Polk Co.
	Turner Thos E	R. L. Polk Co.
	Anderson Mabel	R. L. Polk Co.
1970	BSMT VACANT	R. L. Polk Co.
	JACKSON RUTH B MRS	R. L. Polk Co.
1966	BSMT VACANT	Jackson
	TURNER THOS E	Jackson
	JACKSON EUG J S	Jackson
1961	Jackson Eug J B	R. L. Polk Co.
	bsmt Vacant	R. L. Polk Co.
1956	Jackson Eutg J	R. L. Polk Co.
	Albriglit Delina Mrs	R. L. Polk Co.
	hsmt Vacant	R. L. Polk Co.
1951	Jackson Eug JO	R. L. Polk Co.
1925	Ralph H Bradshaw	Gate City Directory Co.
	C B Watson	Gate City Directory Co.
	Wm A Watson	Gate City Directory Co.

3924 LOCUST ST

<u>Year</u>	<u>Uses</u>	Source
1985	Apartments	Jackson
	Looghofer Jeff	Jackson
	Seburn Margaret A	Jackson

<u>Year</u>	<u>Uses</u>	<u>Source</u>
1985	Disney Eric R	Jackson
1980	Vacant	R. L. Polk Co., Publishers
	Stoll Ed	R. L. Polk Co., Publishers
	Corcoran Ann E	R. L. Polk Co., Publishers
	Corcoran Tomas	R. L. Polk Co., Publishers
	n Fournet James	R. L. Polk Co., Publishers
	n Hodges J R	R. L. Polk Co., Publishers
	n Hayes S R	R. L. Polk Co., Publishers
	s Bahr Nell M	R. L. Polk Co., Publishers
	s Mc Luskie Steve	R. L. Polk Co., Publishers
	s Jones	R. L. Polk Co., Publishers
	s Coffey Marjorie	R. L. Polk Co., Publishers
1975	Corcoran A E	R. L. Polk Co.
	Engel Vicky K	R. L. Polk Co.
	Rattes Bess M Mrs	R. L. Polk Co.
1970	HIXON MICHL	R. L. Polk Co.
	FLEISCHAKER ALBERT A	R. L. Polk Co.
	RATTES BESS M MRS o	R. L. Polk Co.
1966	PRENGER HARRY J	Jackson
	RATTES BESS M MRS	Jackson
	SMITH SALLIE E	Jackson
1961	Rattas Bess M Mrs B	R. L. Polk Co.
	Prenger Harry J	R. L. Polk Co.
	Geer Blanche	R. L. Polk Co.
1956	Merz Richd	R. L. Polk Co.
	Engel Walter	R. L. Polk Co.
	Rattes Bess M Mrs a	R. L. Polk Co.
1951	Dalton Grace E	R. L. Polk Co.
	Engel Walter	R. L. Polk Co.
1925	Mrs Pattie Gates	Gate City Directory Co.
	Wm D Stipe phys	Gate City Directory Co.

3928 LOCUST ST

<u>Year</u>	<u>Uses</u>	<u>Source</u>
1985	Apartments	Jackson
	in Fournet Inez M Mrs	Jackson
	n Hodges John R	Jackson
	nWietharn Max E	Jackson
1975	Richert Boe Paul	R. L. Polk Co.

<u>Year</u>	<u>Uses</u>	<u>Source</u>
1975	Wheeland Wilma H	R. L. Polk Co.
	Vacant	R. L. Polk Co.
1970	BROWN WM H	R. L. Polk Co.
	KOLB RUSSELL A	R. L. Polk Co.
	WHEELAND WILMA H	R. L. Polk Co.
1966	BROWN MM H	Jackson
	KOLB RUSSELL A	Jackson
	WHEELAND WILMA H	Jackson
1961	Brown Wm H	R. L. Polk Co.
	Griffin Helen E	R. L. Polk Co.
	Kolb Russell A	R. L. Polk Co.
1956	Gay Wilbur M	R. L. Polk Co.
	Guffin Helen E	R. L. Polk Co.
	Clark Sara F Mrs	R. L. Polk Co.
1951	Luckett Everett R	R. L. Polk Co.
	John Leroy	R. L. Polk Co.
	Guffin Helen E	R. L. Polk Co.
1925	Bert B Bell	Gate City Directory Co.
	Geo E Simpson	Gate City Directory Co.

3930 LOCUST ST

<u>Year</u>	<u>Uses</u>	Source
1985	s Coffey Marjorie	Jackson
	sHayes Steph R	Jackson
	IsLamanna Juan Le	Jackson
	Apartments	Jackson
1975	Devore Edw L	R. L. Polk Co.
	Bahr Nell M	R. L. Polk Co.
	Coffey James	R. L. Polk Co.
1970	BAHR NELL M	R. L. Polk Co.
	HAYNES RICHO	R. L. Polk Co.
1966	GREGORY JACK A	Jackson
	EVANS NELLIE R	Jackson
1961	Evans Nellie R	R. L. Polk Co.
	Gregory Jack A	R. L. Polk Co.
	Wheeland Wilma H	R. L. Polk Co.
1956	Sweetin Arth G	R. L. Polk Co.
	Gregory Jack A	R. L. Polk Co.
	Wheeland Wilma H	R. L. Polk Co.

<u>Year</u>	<u>Uses</u>	<u>Source</u>
1951	Sweetin Arth G	R. L. Polk Co.
	Gregory Jack A	R. L. Polk Co.
1925	Geo F Emery	Gate City Directory Co.
	Robt W Waddell	Gate City Directory Co.

3936 LOCUST ST

<u>Year</u>	<u>Uses</u>	<u>Source</u>
1985	Apartments	Jackson
	InJohnson Carl D	Jackson
	Is No Return	Jackson
1980	Vacant	R. L. Polk Co., Publishers
	Crouch Robt M	R. L. Polk Co., Publishers
1975	Hults K	R. L. Polk Co.
	Gibbon Richd	R. L. Polk Co.
1970	MATTER MARIE	R. L. Polk Co.
	WALSH B	R. L. Polk Co.
1966	KUEHL GERTRUDE	Jackson
	BANKSTON DOUGLAS MRS	Jackson
1961	Bankstone Douglas Mrs	R. L. Polk Co.
	Campbell Caltha	R. L. Polk Co.
1956	Campbell Caltha	R. L. Polk Co.
1951	Bellew Ethel C Mrs	R. L. Polk Co.
	Davis Roy H	R. L. Polk Co.
	Shelley Velma E	R. L. Polk Co.
1925	John W Creasey	Gate City Directory Co.
	D W Bishop	Gate City Directory Co.
	Mrs Minnette B Arnold	Gate City Directory Co.

3938 LOCUST ST

<u>Year</u>	<u>Uses</u>	<u>Source</u>
1975	Berry Charles	R. L. Polk Co.
	Wood L W	R. L. Polk Co.
1970	TURNER WINIFRED A	R. L. Polk Co.
1966	MC CARTY ANN	Jackson
	MAGEE C	Jackson
	HARTWELL HELEN	Jackson
	CUTLER THOS H MUSIC TCHR	Jackson
1961	Mc Carty Ann	R. L. Polk Co.
	Magee Ada C	R. L. Polk Co.

<u>Year</u>	<u>Uses</u>	<u>Source</u>
1961	Crawford Tom R	R. L. Polk Co.
	Richter Carl E	R. L. Polk Co.
1956	Richler Carl E	R. L. Polk Co.
	Medlin Dorothy E	R. L. Polk Co.
1951	Fleming Marie	R. L. Polk Co.
	Engwall Dean	R. L. Polk Co.
	Trabue Donald B	R. L. Polk Co.
1925	C P Hucke contr	Gate City Directory Co.
	Mrs Ella L Tracy	Gate City Directory Co.
	Robt N Starkweather	Gate City Directory Co.

3940 LOCUST ST

<u>Year</u>	<u>Uses</u>	Source
1985	Coutellier Connie Upstairs Generaux Shari	Jackson
1980	Coutellier Connie	R. L. Polk Co., Publishers
	d Fl Vacant	R. L. Polk Co., Publishers
	d FI Vacant	R. L. Polk Co., Publishers
	Upper Guerra Arnold	R. L. Polk Co., Publishers
1975	Frey John R	R. L. Polk Co.
	Rickman Thos	R. L. Polk Co.
1970	VACANT	R. L. Polk Co.
1966	BRATTON CHARLES T	Jackson
1961	Bratton Chas T B	R. L. Polk Co.
1956	Bratlon Cnas T	R. L. Polk Co.
1951	Bratton Chas T o	R. L. Polk Co.
1925	Rev Henry B Jefferson	Gate City Directory Co.
	John M Booth	Gate City Directory Co.

MCGEE

3800 MCGEE

<u>Year</u>	<u>Uses</u>	<u>Source</u>
1995	No Current Listing	Cole Publications
1945	Halbert L H	Gate City Directory Co.
	Newhard Herbert Mrs	Gate City Directory Co.
	Richey Ben L	Gate City Directory Co.
1940	Moreland Thos L	Gate City Directory Co.
1935	Linton Walter R	Gate City Directory Co.
	Cates Geo D	Gate City Directory Co.

3804 MCGEE

<u>Year</u>	<u>Uses</u>	<u>Source</u>
1995	No Current Listing	Cole Publications
1945	Barnes Edw D	Gate City Directory Co.
1940	Taylor M Virginia Mrs	Gate City Directory Co.
1935	Ricker Betty M Mrs	Gate City Directory Co.

3808 MCGEE

<u>Year</u>	<u>Uses</u>	<u>Source</u>
1995	No Current Listing	Cole Publications
1945	Talge Henry J	Gate City Directory Co.
1940	Talge Henry J	Gate City Directory Co.
1935	Talge Henry J	Gate City Directory Co.

3812 MCGEE

<u>Year</u>	<u>Uses</u>	<u>Source</u>
1995	No Current Listing	Cole Publications
1945	Stair Edgar H	Gate City Directory Co.
1940	Stair Edgar H	Gate City Directory Co.
1935	Stair Edgar H	Gate City Directory Co.

3816 MCGEE

<u>Year</u>	<u>Uses</u>	<u>Source</u>
1995	No Current Listing	Cole Publications
1945	Waltner Wilfred R	Gate City Directory Co.
1940	Waltner Wilfred R	Gate City Directory Co.
1935	Alexander Clem	Gate City Directory Co.
	Alexander Alice C Mrs	Gate City Directory Co.

3820 MCGEE

<u>Year</u>	<u>Uses</u>	<u>Source</u>
1995	No Current Listing	Cole Publications
1945	Ethridge Avery	Gate City Directory Co.
1940	Ethridge Avery	Gate City Directory Co.
1935	Ethridge Avery	Gate City Directory Co.
	Alexander Alice C Mrs	Gate City Directory Co.

3826 MCGEE

<u>Year</u>	<u>Uses</u>	<u>Source</u>
1995	No Current Listing	Cole Publications
1945	Apartments	Gate City Directory Co.

<u>Year</u>	<u>Uses</u>	<u>Source</u>
1945	Whitney Sewell F	Gate City Directory Co.
	McCoy Lawrence	Gate City Directory Co.
	Wormhaudt Keith	Gate City Directory Co.
	Connell John	Gate City Directory Co.
	Schadler Francis G	Gate City Directory Co.
	Harris Jas H	Gate City Directory Co.
	Leake Sarah N	Gate City Directory Co.
	Vacant	Gate City Directory Co.
	Quinn Gertrude J Mrs	Gate City Directory Co.
	Mitchell Sylvia M	Gate City Directory Co.
	Vacant	Gate City Directory Co.
	Coyle Mary K	Gate City Directory Co.
	Vacant	Gate City Directory Co.
1940	Sanders Ellmore F	Gate City Directory Co.
	Butcher Clara M nurse	Gate City Directory Co.
	Zieke Mary Mrs	Gate City Directory Co.
	Williams John L	Gate City Directory Co.
	Faeth Wm H	Gate City Directory Co.
	West Wm E	Gate City Directory Co.
1935	Hanley Wallace	Gate City Directory Co.
	Ridgway Mary T Mrs	Gate City Directory Co.
	Keene Guy A	Gate City Directory Co.
	West Wm E	Gate City Directory Co.
	Rothschild Morton I	Gate City Directory Co.
	Ultch Ada Mrs	Gate City Directory Co.

3838 MCGEE

<u>Year</u>	<u>Uses</u>	<u>Source</u>
1945	Montrose Jack	Gate City Directory Co.
1940	Wingate Emma J Mrs	Gate City Directory Co.
1935	Reed Mabel A Mrs	Gate City Directory Co.

3840 MCGEE

<u>Year</u>	<u>Uses</u>	<u>Source</u>
1945	Martinek Kline	Gate City Directory Co.
	Bethmann Paul H	Gate City Directory Co.
1940	Bethmann Paul H	Gate City Directory Co.
	Martinek Kline	Gate City Directory Co.
1935	Vacant	Gate City Directory Co.

3844 MCGEE

<u>Year</u>	<u>Uses</u>	<u>Source</u>
1945	Waltner Minnie L Mrs	Gate City Directory Co.
1940	Waltner Harry G	Gate City Directory Co.
1935	Waltner Harry G	Gate City Directory Co.

3845 MCGEE

<u>Year</u>	<u>Uses</u>	<u>Source</u>
1995	Ms Wstprt Cmmn & Wt	Cole Publications
1945	Junior College	Gate City Directory Co.
1940	Westport Jr High School	Gate City Directory Co.
1935	Westport Jr High School	Gate City Directory Co.

3904 MCGEE

<u>Year</u>	<u>Uses</u>	<u>Source</u>
1995	No Current Listing	Cole Publications
1945	Reed Frances A Mrs	Gate City Directory Co.
1940	Reed Frances A Mrs	Gate City Directory Co.
1935	Pedersen Hans	Gate City Directory Co.

3908 MCGEE

<u>Year</u>	<u>Uses</u>	<u>Source</u>
1995	No Current Listing	Cole Publications
1945	Morgan Cecil L	Gate City Directory Co.
1940	Bowman Wiley J	Gate City Directory Co.
1935	Stanley Jesse R	Gate City Directory Co.

3912 MCGEE

<u>Year</u>	<u>Uses</u>	<u>Source</u>
1995	No Current Listing	Cole Publications
1945	Brennan Anna C Mrs	Gate City Directory Co.
1940	Brennan Wallace E	Gate City Directory Co.
1935	Brennan Wallace E	Gate City Directory Co.

3916 MCGEE

<u>Year</u>	<u>Uses</u>	<u>Source</u>
1995	No Current Listing	Cole Publications
1945	Rupe Chas W	Gate City Directory Co.
	Richardson Jos A	Gate City Directory Co.
1940	Cramm Elmer L	Gate City Directory Co.
	Rupe Chas W	Gate City Directory Co.

<u>Year</u>	<u>Uses</u>	<u>Source</u>
1940	Richardson Jos A	Gate City Directory Co.
1935	Hayes Clarence W	Gate City Directory Co.
	Rupe Chas W	Gate City Directory Co.

3918 MCGEE

<u>Year</u>	<u>Uses</u>	<u>Source</u>
1995	K Klobnak	Cole Publications
1945	Hyde Park Apts	Gate City Directory Co.
	Ryder Wendell M	Gate City Directory Co.
	Unruh C Ross	Gate City Directory Co.
	Boutross Eskeya	Gate City Directory Co.
	Harden J janitor	Gate City Directory Co.
1940	3918 20 Hyde Park Apts	Gate City Directory Co.
	Asmus Hugo C	Gate City Directory Co.
	Boutross Elias	Gate City Directory Co.
	Oppenheim Dorothy Mrs	Gate City Directory Co.
	bsmt Ha rden J janitor	Gate City Directory Co.
1935	3918 20 Hyde Park Apts	Gate City Directory Co.

3920 MCGEE

<u>Year</u>	<u>Uses</u>	<u>Source</u>
1995	Apartments	Cole Publications
	Gib Shell	Cole Publications
	S Matthew D Taylor	Cole Publications
1945	Hyde Park Apts	Gate City Directory Co.
	Ferrell Helen M	Gate City Directory Co.
	Moffatt W W	Gate City Directory Co.
	Beverforden Marguerite L	Gate City Directory Co.
1940	3918 20 Hyde Park Apts	Gate City Directory Co.
	Thompson Alberta K Mrs	Gate City Directory Co.
	Clark Lon M	Gate City Directory Co.
	Moffatt W W	Gate City Directory Co.
1935	Hackett Sami	Gate City Directory Co.
	Vacant	Gate City Directory Co.
	Carlson Aug	Gate City Directory Co.
	Rice Hallie F Mrs	Gate City Directory Co.
	3918 20 Hyde Park Apts	Gate City Directory Co.
	Parker Edwin F	Gate City Directory Co.
	Munn Murdock C	Gate City Directory Co.

<u>Year</u>	<u>Uses</u>	<u>Source</u>
1935	Deffenbaugh Wayne S	Gate City Directory Co.
	Kirks Merritt F	Gate City Directory Co.
	Boyer Lucy	Gate City Directory Co.
	Parrott Lucy mus tchr	Gate City Directory Co.
	Mc Candless Wm L	Gate City Directory Co.
	Chisholm Harry R	Gate City Directory Co.
	Hindman Albert H	Gate City Directory Co.
	Lackland Harold B	Gate City Directory Co.
	Robinson Mary A Mrs	Gate City Directory Co.
	Morphy Herbert L	Gate City Directory Co.
	Rolf Jessie H Mrs	Gate City Directory Co.
	Williams E L	Gate City Directory Co.
	Baker Ruth M Mrs	Gate City Directory Co.
	Peeler C Warren	Gate City Directory Co.
	Fisher Richd B	Gate City Directory Co.
	Guinn Lewis J	Gate City Directory Co.
	Dods Thos	Gate City Directory Co.
	Summerville J F	Gate City Directory Co.
	Means Geo J	Gate City Directory Co.
	Morgan Eunice A Mrs	Gate City Directory Co.

3924 MCGEE

<u>Year</u>	<u>Uses</u>	<u>Source</u>
1995	Apartments	Cole Publications
	J L Hartley	Cole Publications
1945	Boyer Lucy	Gate City Directory Co.
	Parrott Lucy mus tchr	Gate City Directory Co.
1940	Parrott Lucy mus tcnr	Gate City Directory Co.
	Boyer Lucy t	Gate City Directory Co.

3928 MCGEE

<u>Year</u>	<u>Uses</u>	<u>Source</u>
1995	No Current Listing	Cole Publications
1945	Isaak Arth C	Gate City Directory Co.
1940	Dods Arth W	Gate City Directory Co.

3932 MCGEE

<u>Year</u>	<u>Uses</u>	<u>Source</u>
1995	B Schulz	Cole Publications

<u>Year</u>	<u>Uses</u>	<u>Source</u>		
1945	Hindman Albert H	Gate City Directory Co.		
1940	Hindman Albert H	Gate City Directory Co.		
3933 MC	GEE			
<u>Year</u>	<u>Uses</u>	<u>Source</u>		
1995	No Current Listing	Cole Publications		
1945	Greiveldinger Agatha	Gate City Directory Co.		
1940	Vacant	Gate City Directory Co.		
3936 MC	GEE			
<u>Year</u>	<u>Uses</u>	<u>Source</u>		
1995	No Current Listing	Cole Publications		
1945	Robinson Eug C	Gate City Directory Co.		
1940	Robinson Mary A Mrs	Gate City Directory Co.		
3937 MC	GEE			
<u>Year</u>	<u>Uses</u>	<u>Source</u>		
1995	No Current Listing	Cole Publications		
1945	Morphy Herbert L	Gate City Directory Co.		
1940	Morphy Herbert L	Gate City Directory Co.		
3938 MC	GEE			
<u>Year</u>	<u>Uses</u>	<u>Source</u>		
1995	No Current Listing	Cole Publications		
1945	Rolf Jessie H Mrs	Gate City Directory Co.		
1940	Rolf Jessie H Mrs	Gate City Directory Co.		
3939 MC	GEE			
<u>Year</u>	<u>Uses</u>	<u>Source</u>		
1995	No Current Listing	Cole Publications		
1945	Ashford Robt A	Gate City Directory Co.		
1940	Stone Geo	Gate City Directory Co.		
3940 MCGEE				
<u>Year</u>	<u>Uses</u>	<u>Source</u>		
1945	Chaney Nora M	Gate City Directory Co.		
1940	Brewer Daphine	Gate City Directory Co.		
	Davis Mariam F Mrs	Gate City Directory Co.		

Wyrick John

2870407-30 Page 29

Gate City Directory Co.

3941 MCGEE

<u>Year</u>	<u>Uses</u>	<u>Source</u>
1995	No Current Listing	Cole Publications
1945	Halley Saml H	Gate City Directory Co.
1940	Todd David H	Gate City Directory Co.

3944 MCGEE

<u>Year</u>	<u>Uses</u>	<u>Source</u>
1995	Richard McConnell	Cole Publications
	Jonathan L Gloor	Cole Publications
	Ted Flowers	Cole Publications
	Apartments	Cole Publications
1945	Norris F Howard contr	Gate City Directory Co.
1940	Hedden Clyde	Gate City Directory Co.
	Brashears Wm J	Gate City Directory Co.
	Fenton W Richd	Gate City Directory Co.

3945 MCGEE

<u>Year</u>	<u>Uses</u>	<u>Source</u>
1995	No Current Listing	Cole Publications
1945	Steele Mary I Mrs	Gate City Directory Co.
1940	Dods Lucinda Mrs	Gate City Directory Co.

3947 MCGEE

<u>Year</u>	<u>Uses</u>	<u>Source</u>
1995	No Current Listing	Cole Publications
1945	Summerville Jay F	Gate City Directory Co.
1940	Summerville Jay F	Gate City Directory Co.

3948 MCGEE

<u>Year</u>	<u>Uses</u>	<u>Source</u>
1995	Evalyn Lee	Cole Publications
1945	Alley Jas O	Gate City Directory Co.
1940	Alley Jas	Gate City Directory Co.

3949 MCGEE

<u>Year</u>	<u>Uses</u>	<u>Source</u>
1995	No Current Listing	Cole Publications
1945	Summerwell Evan B	Gate City Directory Co.
1940	Roberts Donald S	Gate City Directory Co.

3950 MCGEE

_	<u>Year</u>	<u>Uses</u>	<u>Source</u>
•	1995	No Current Listing	Cole Publications
•	1945	Hedding Eunice	Gate City Directory Co.
•	1940	Jay Leslie N jr	Gate City Directory Co.
		Edwards Vernon H	Gate City Directory Co.
		Scott Cora Mrs	Gate City Directory Co.
		Hackett Sami S	Gate City Directory Co.

3951 MCGEE

<u>Year</u>	<u>Uses</u>	<u>Source</u>
1995	No Current Listing	Cole Publications
1945	Stuart Stanley W	Gate City Directory Co.
1940	Stuart Stanley W	Gate City Directory Co.

3953 MCGEE

<u>Year</u>	<u>Uses</u>	<u>Source</u>
1995	No Current Listing	Cole Publications
1945	Everard Richd T	Gate City Directory Co.
1940	Harrell Marie C Mrs	Gate City Directory Co.

3954 MCGEE

<u>Year</u>	<u>Uses</u>	<u>Source</u>
1945	Rice Wallace H real est	Gate City Directory Co.
1940	Rice Wallace H real est	Gate City Directory Co.

MCGEE ST

3800 MCGEE ST

<u>Year</u>	<u>Uses</u>	<u>Source</u>
1990	Batchman Kathy	R. L. Polk Co.
1985	Snyder L L	Jackson
1980	Snyder L L	R. L. Polk Co., Publishers
1975	Vacant	R. L. Polk Co.
1970	VACANT	R. L. Polk Co.
1966	BERRY RUTH MRS	Jackson
1961	Thompson Amy E	R. L. Polk Co.
	Berry Naomi R Mrs	R. L. Polk Co.
1956	De Witt Robt L	R. L. Polk Co.

3804 MCGEE ST

<u>Year</u>	<u>Uses</u>	<u>Source</u>
1990	Bums Jeff A	R. L. Polk Co.
1985	Scott Donna K	Jackson
1980	Cowden Wm	R. L. Polk Co., Publishers
1975	Vacant	R. L. Polk Co.
1970	BARNES DORA MRS	R. L. Polk Co.
1966	BARNES DORA MRS	Jackson
1961	Barnes Dora Mrs	R. L. Polk Co.
1956	Barnes Edw D	R. L. Polk Co.

3808 MCGEE ST

<u>Year</u>	<u>Uses</u>	<u>Source</u>
1990	Vacant	R. L. Polk Co.
1985	Scott Carl A	Jackson
1980	No Return 2 Hses	R. L. Polk Co., Publishers
1975	Scott Carl W	R. L. Polk Co.
1970	TALGE HENRY J	R. L. Polk Co.
1966	TALGE HENRY J	Jackson
1961	Talge Henry J	R. L. Polk Co.
1956	Talge Henry J	R. L. Polk Co.

3812 MCGEE ST

<u>Year</u>	<u>Uses</u>	<u>Source</u>
1990	Franklin Ronald K	R. L. Polk Co.
1985	Franklin Ronald K	Jackson
1975	Barton Barbara	R. L. Polk Co.
1970	FLOMERFELT LA VORA MRS	R. L. Polk Co.
1966	FLOMERFELT LA VORA MRS	Jackson
1961	Flomerfelt Glenn	R. L. Polk Co.
1956	Flomerfelt Glenn	R. L. Polk Co.

3816 MCGEE ST

<u>Year</u>	<u>Uses</u>	<u>Source</u>
1990	Building	R. L. Polk Co.
	Front Ritter K	R. L. Polk Co.
	Rear Greene Marion E	R. L. Polk Co.
	d Fl Vacant	R. L. Polk Co.
	d Fi Bruce Robt	R. L. Polk Co.
1985	Apartments	Jackson

<u>Year</u>	<u>Uses</u>	<u>Source</u>
1985	st FIPryor C	Jackson
	d FIO Heson Clovis	Jackson
	th FIBeach Maxine E	Jackson
	Thomson M E	Jackson
	eHammond M	Jackson
1980	Miller Wilson	R. L. Polk Co., Publishers
1975	Gawle Valerie Mrs	R. L. Polk Co.
	Vacant	R. L. Polk Co.
1970	LAKE GERALD	R. L. Polk Co.
1966	VACANT	Jackson
1961	Gordan Amanda F	R. L. Polk Co.
	Bender Cora R	R. L. Polk Co.
1956	Wacek Luree C mus	R. L. Polk Co.

3820 MCGEE ST

<u>Year</u>	<u>Uses</u>	<u>Source</u>
1990	Ceve Ulos	R. L. Polk Co.
	Budiani Gary L	R. L. Polk Co.
	Apartments	R. L. Polk Co.
	Vacant	R. L. Polk Co.
1985	MainSommers S R	Jackson
	wMock W Phillip	Jackson
	White R	Jackson
	Johnson Virginia	Jackson
1980	Yuelling Ellen	R. L. Polk Co., Publishers
	Cole Terry	R. L. Polk Co., Publishers
1975	Wenninghoff Harold G	R. L. Polk Co.
1970	WENNINGHOFF HAROLD G	R. L. Polk Co.
1966	VACANT	Jackson
1961	Highley Ronald E	R. L. Polk Co.
	Ethridge Vesta L Mrs	R. L. Polk Co.
1956	Ethridge Vesta Mrs	R. L. Polk Co.

3826 MCGEE ST

<u>Year</u>	<u>Uses</u>	<u>Source</u>
1990	Apartments	R. L. Polk Co.
	Vacant	R. L. Polk Co.
	Vacant	R. L. Polk Co.
	England Wm S	R. L. Polk Co.

<u>Year</u>	<u>Uses</u>	<u>Source</u>
1990	Williams Marie E	R. L. Polk Co.
	Vacant	R. L. Polk Co.
	Meyers Greg	R. L. Polk Co.
	White T D	R. L. Polk Co.
	Vacant	R. L. Polk Co.
	Vacant	R. L. Polk Co.
	Sullivan K	R. L. Polk Co.
	Vacant	R. L. Polk Co.
1985	Apartments	Jackson
	No Return	Jackson
	Jankovich D M	Jackson
	Mosley Josephas E	Jackson
	Brandt Jonathan C	Jackson
	Ragen M	Jackson
	Cummins C D	Jackson
	No Return	Jackson
	Fudemberg Mark A	Jackson
	Montagnino G	Jackson
	Madden K	Jackson
	Edder Dee	Jackson
1980	Vacant	R. L. Polk Co., Publishers
	Gaynor Mark	R. L. Polk Co., Publishers
	Vacant	R. L. Polk Co., Publishers
	Gander Mark	R. L. Polk Co., Publishers
	Honas M A	R. L. Polk Co., Publishers
	Anderson Phil	R. L. Polk Co., Publishers
	Durfee D D	R. L. Polk Co., Publishers
	Pratt R	R. L. Polk Co., Publishers
	Tully Mike	R. L. Polk Co., Publishers
	Andrus David R	R. L. Polk Co., Publishers
	Vacant	R. L. Polk Co., Publishers
	Vacant	R. L. Polk Co., Publishers
	Apartments	R. L. Polk Co., Publishers
	Parker J C	R. L. Polk Co., Publishers
1975	Apartments	R. L. Polk Co.
	Cockrell Gerald	R. L. Polk Co.
	Milor M	R. L. Polk Co.
	Calvalary Georgeann	R. L. Polk Co.

<u>Year</u>	<u>Uses</u>	<u>Source</u>
1975	Shaffer Larry	R. L. Polk Co.
	Harms Patricia	R. L. Polk Co.
	Halbert Paul	R. L. Polk Co.
	Dolt Herman	R. L. Polk Co.
	Homan Steve	R. L. Polk Co.
	Vacant	R. L. Polk Co.
	Kitchen Mike	R. L. Polk Co.
	Davison Stewart	R. L. Polk Co.
	Kester Jim	R. L. Polk Co.
1970	APARTMENTS	R. L. Polk Co.
	VACANT	R. L. Polk Co.
	SORENSEN K L	R. L. Polk Co.
	ERVIN JOHN E	R. L. Polk Co.
	VACANT	R. L. Polk Co.
	BLACKMAN WM R	R. L. Polk Co.
	HARMS PATRICIA A	R. L. Polk Co.
	EDWARDS SHARRON	R. L. Polk Co.
	VACANT	R. L. Polk Co.
	MC GUIRK S T	R. L. Polk Co.
	CLOSTERMAN C	R. L. Polk Co.
	MALONE ROGAN	R. L. Polk Co.
	MUEAKS PETER	R. L. Polk Co.
	FORTHUN AUDELLE	R. L. Polk Co.
1966	APARTMENTS	Jackson
	RIEGEL ETHEL MRS	Jackson
	DICKERSON JOHN F	Jackson
	NO RETURN	Jackson
	SANDERS EUG	Jackson
	CHEZEM OPAL R MRS	Jackson
	PATEJDL MICHL	Jackson
	VACANT	Jackson
	VACANT	Jackson
	ALBRIGHT A KIRK JR	Jackson
	VACANT	Jackson
	NO RETURN	Jackson
	VACANT	Jackson
	BSMT VACANT	Jackson
1961	Katekaro Kenneth K	R. L. Polk Co.

<u>Year</u>	<u>Uses</u>	<u>Source</u>
1961	Scott Virgil	R. L. Polk Co.
	Vacant	R. L. Polk Co.
	Miller Mary M	R. L. Polk Co.
	Miller Fred N	R. L. Polk Co.
	bsmt Vacant	R. L. Polk Co.
	Bailey Wallace R	R. L. Polk Co.
	Vacant	R. L. Polk Co.
	Wilson Carrol H	R. L. Polk Co.
	Duran Gladys Mrs	R. L. Polk Co.
	Hood Cary	R. L. Polk Co.
	Cowley Helene N	R. L. Polk Co.
	Bennett Howard L	R. L. Polk Co.
	Caufield Lillie Mrs	R. L. Polk Co.
	Apartments	R. L. Polk Co.
1956	Apartments	R. L. Polk Co.
	bsmt Vacant	R. L. Polk Co.
	Vacant	R. L. Polk Co.
	Carleton Chas	R. L. Polk Co.
	Duran Gladys	R. L. Polk Co.
	Menninger Edw J	R. L. Polk Co.
	Vacant	R. L. Polk Co.
	Morgan Harry L	R. L. Polk Co.
	Driscoll Edw L	R. L. Polk Co.
	Claxton Donald L	R. L. Polk Co.
	Miller Ferd N	R. L. Polk Co.
	Bresleara Willis	R. L. Polk Co.
	Eggert David	R. L. Polk Co.
	Vandeventer Thos C	R. L. Polk Co.
	Between E 36th and E 8th changed to Gillham rd	R. L. Polk Co.

3838 MCGEE ST

<u>Year</u>	<u>Uses</u>	<u>Source</u>
1956	Montrose Jack H	R. L. Polk Co.

3840 MCGEE ST

<u>Year</u>	<u>Uses</u>	<u>Source</u>
1956	Stroeter Geo W	R. L. Polk Co.
	dentist	R. L. Polk Co.

3844 MCGEE ST

<u>Year</u>	<u>Uses</u>	<u>Source</u>
1956	Waltner Minnie L Mrs 6g	R. L. Polk Co.

3845 MCGEE ST

<u>Year</u>	<u>Uses</u>	<u>Source</u>
1990	Westport Middle School	R. L. Polk Co.
1985	Westport Junior High School	Jackson
1980	Westport Junior High School	R. L. Polk Co., Publishers
1975	Manual High School	R. L. Polk Co.
1970	MANUEL HIGH SCHOOL	R. L. Polk Co.
1966	COLLEGE	Jackson
	METROPOLITAN JUNIOR	Jackson
1961	Junior College of Kansas City	R. L. Polk Co.
1956	Junior College	R. L. Polk Co.

3904 MCGEE ST

<u>Year</u>	<u>Uses</u>	Source
1990	d FI Vacant	R. L. Polk Co.
	d FI Vacant	R. L. Polk Co.
	st FI Barretto AI	R. L. Polk Co.
	Apartments	R. L. Polk Co.
1985	Hipolito	Jackson
	Saenz Mario	Jackson
1980	Saenz Enrique	R. L. Polk Co., Publishers
1975	Saenz Enrique	R. L. Polk Co.
1970	CHRANE WM H	R. L. Polk Co.
1966	CRANE WALTER H a	Jackson
1961	Bush Allen C	R. L. Polk Co.
	Barenberg Maurice	R. L. Polk Co.
	Beck Alvin	R. L. Polk Co.
1956	Wheeler Ted R	R. L. Polk Co.

3908 MCGEE ST

<u>Year</u>	<u>Uses</u>	<u>Source</u>
1990	Apartments	R. L. Polk Co.
	Vacant	R. L. Polk Co.
	Vacant	R. L. Polk Co.
	Soils Gilberto	R. L. Polk Co.
	Vacant	R. L. Polk Co.

<u>Year</u>	<u>Uses</u>	<u>Source</u>
1990	Vacant	R. L. Polk Co.
1985	Apartments	Jackson
	Lopez Henry G	Jackson
	Mucia Beatriz	Jackson
	Solis Gilberto	Jackson
	Solis Jose	Jackson
	Lerma	Jackson
1980	Apartments	R. L. Polk Co., Publishers
	Murcia Beatrice	R. L. Polk Co., Publishers
	Lopez Enrique	R. L. Polk Co., Publishers
	Cole Terry	R. L. Polk Co., Publishers
	Munoz Juan	R. L. Polk Co., Publishers
	Vacant	R. L. Polk Co., Publishers
	Ramos Ramundo	R. L. Polk Co., Publishers
1975	Apartments	R. L. Polk Co.
	Anderson Wm	R. L. Polk Co.
	Murcia Beatrix	R. L. Polk Co.
	Valasquez Pedro	R. L. Polk Co.
	Vacant	R. L. Polk Co.
1970	LIVINGSTON DANL B	R. L. Polk Co.
	ROBERTS MIKE	R. L. Polk Co.
	ANDERSON WM	R. L. Polk Co.
1966	WILSON ANNA M B	Jackson
	STAKLEY JOHN R	Jackson
	HEIM JOHN	Jackson
	ANDERSON WM	Jackson
	YOUNG JIM	Jackson
1961	Wilson Anna M	R. L. Polk Co.
	Hess Bonnie Mrs	R. L. Polk Co.
1956	Wilson Anna M	R. L. Polk Co.

3912 MCGEE ST

<u>Year</u>	<u>r Uses</u>	<u>Source</u>
1990	Vacant	R. L. Polk Co.
1985	Vacant	Jackson
1980	Peak Clarence	R. L. Polk Co., Publishers
1975	Peak David	R. L. Polk Co.
1970	STUART LEROY	R. L. Polk Co.
	ANDERSON WM	R. L. Polk Co.

<u>Year</u>	<u>Uses</u>	<u>Source</u>
1966	JAHANGIR AZMA	Jackson
	KEENY CHARLES	Jackson
	SAEGER MAYBELLE C	Jackson
1961	Rector Sue F	R. L. Polk Co.
1956	Rector Glenn A	R. L. Polk Co.

3915 MCGEE ST

<u>Year</u>	<u>Uses</u>	<u>Source</u>
1990	Westport High School Side	R. L. Polk Co.
	Entrance	R. L. Polk Co.
1985	Entrance	Jackson
	Westport High School Side	Jackson

3916 MCGEE ST

<u>Year</u>	<u>Uses</u>	<u>Source</u>
1975	Apartments	R. L. Polk Co.
	Vacant	R. L. Polk Co.
	No Return	R. L. Polk Co.
	Vacant	R. L. Polk Co.
1970	BENSON JANET MRS	R. L. Polk Co.
	BERNAL LYDIA	R. L. Polk Co.
	LIPOSCHAK MARLENE	R. L. Polk Co.
1966	MC GRAW GRACE	Jackson
	BENSON JANET MRS	Jackson
1961	Clou hley John P	R. L. Polk Co.
	Sherry Edith H Mrs	R. L. Polk Co.
	Wyland Arlene	R. L. Polk Co.
	Harley G Leon	R. L. Polk Co.
1956	Harley G Leon	R. L. Polk Co.

3918 MCGEE ST

<u>Year</u>	<u>Uses</u>	<u>Source</u>
2006	Lazarus Earvin	Cole Information Services
	JI Maintenance & Mechanical	Cole Information Services
	Chigh L Kaim	Cole Information Services
	Sally Vanidestine	Cole Information Services
2000	Seawood S	R. L. Polk Co. Publishers
	N Not Verified	R. L. Polk Co. Publishers
	N Braun Christopher J	R. L. Polk Co. Publishers

<u>Year</u>	<u>Uses</u>	<u>Source</u>
1990	Hyde Park Apartments	R. L. Polk Co.
	n Mertz J S	R. L. Polk Co.
	n Vacant	R. L. Polk Co.
	n Draper Lester	R. L. Polk Co.
1985	Hyde Park Apartments	Jackson
	In Draper Delores	Jackson
	IsWilson Pearl E	Jackson
	n Swopes Florence L	Jackson
	nAldis Roby	Jackson
	Volle Doug	Jackson
	s Wohtert L M	Jackson
	s Moore Evin pntr	Jackson
1980	Hyde Park Apartments	R. L. Polk Co., Publishers
	n Draper Lester	R. L. Polk Co., Publishers
	s Vacant	R. L. Polk Co., Publishers
	n Habermehl R	R. L. Polk Co., Publishers
	n Vacant	R. L. Polk Co., Publishers
	s Ellsworth Y C	R. L. Polk Co., Publishers
	s Wohlert Linda M	R. L. Polk Co., Publishers
	a Vacant	R. L. Polk Co., Publishers
1975	Hyde Park Apartments	R. L. Polk Co.
	n Draper Lester	R. L. Polk Co.
	s No Return	R. L. Polk Co.
	n Kennedy Rose M Mrs	R. L. Polk Co.
	n Boutross Eskeya	R. L. Polk Co.
1970	HYDE PARK APARTMENTS	R. L. Polk Co.
	DRAPER LESTER	R. L. Polk Co.
	KENNEDY ROSE M MRS	R. L. Polk Co.
	BOUTROSS ESKEYA	R. L. Polk Co.
	STEINIG M W	R. L. Polk Co.
1966	HYDE PARK APARTMENTS	Jackson
	DRAPER LESTER	Jackson
	KENNEDY ROSE M MRS	Jackson
	BOUTROSS ESKEYA	Jackson
	KIRCHER JAMES G	Jackson
1961	3918 20 Yfyde Park Apts	R. L. Polk Co.
	Boutross Eskeya	R. L. Polk Co.
	Draper Lester	R. L. Polk Co.

<u>Year</u>	<u>Uses</u>	<u>Source</u>
1961	Ramsey Wanda	R. L. Polk Co.
	Lee Baxter L	R. L. Polk Co.
1956	3918 20 Hyde Park Apts	R. L. Polk Co.
	Boutross Eskye	R. L. Polk Co.
	Timmons Mary J Mrs	R. L. Polk Co.
	Cohen Maynard	R. L. Polk Co.

3920 MCGEE ST

<u>Year</u>	<u>Uses</u>	<u>Source</u>
2006	Mary Brown	Cole Information Services
2000	S Williams Royale M o	R. L. Polk Co. Publishers
	S 2 S Not Verified 2 Apts	R. L. Polk Co. Publishers
	Zajicek Daniel J	R. L. Polk Co. Publishers
1990	s Vacant	R. L. Polk Co.
	s Carr Cheryl	R. L. Polk Co.
	s Vacant	R. L. Polk Co.
	Apartments	R. L. Polk Co.
1966	NO RETURN	Jackson
1961	Rowlett Donald E	R. L. Polk Co.
	Kircher Jas G	R. L. Polk Co.
	3918 20 Yfyde Park Apts	R. L. Polk Co.
	Asjes Hugh D	R. L. Polk Co.
1956	3918 20 Hyde Park Apts	R. L. Polk Co.
	Maxwell John L	R. L. Polk Co.
	Ferrell Hellen M	R. L. Polk Co.
	Kircher Jas G	R. L. Polk Co.

3924 MCGEE ST

<u>Year</u>	<u>Uses</u>	<u>Source</u>
2006	Larry J Klobnak	Cole Information Services
	Joan L Klobnak	Cole Information Services
2000	Harley J L	R. L. Polk Co. Publishers
	INTERIORS BY PHOEBE	R. L. Polk Co. Publishers
	busn svcs	R. L. Polk Co. Publishers
	Klobnak Larry J 0+ A	R. L. Polk Co. Publishers
1990	Klobnak Larry J O	R. L. Polk Co.
	Interiors By Phobe interior decorating	R. L. Polk Co.
1985	Klobnak Larry	Jackson
1980	Broskow Bruce	R. L. Polk Co., Publishers

<u>Year</u>	<u>Uses</u>	<u>Source</u>
1975	Parrott Lucy mus tchr	R. L. Polk Co.
1970	PARROTT LUCY MUS TCHR	R. L. Polk Co.
1966	PARROTT LUCY MUS TCHR	Jackson
1961	bsmt Vacant	R. L. Polk Co.
	Parrott Lucy 8 mus tchr	R. L. Polk Co.
1956	bsmt Adair Laura L Mrs	R. L. Polk Co.
	Parrott Lucy mus tchr	R. L. Polk Co.

3928 MCGEE ST

<u>Year</u>	<u>Uses</u>	<u>Source</u>
2006	No Current Listing	Cole Information Services
2000	Koop Johnnie E	R. L. Polk Co. Publishers
1990	Childrass Veronic	R. L. Polk Co.
1985	Duggan Peter	Jackson
1980	Hayden Robt L	R. L. Polk Co., Publishers
1975	Hayden Robt L	R. L. Polk Co.
1970	FOSHEE CHARLES W	R. L. Polk Co.
1966	FOSHEE CHARLES W	Jackson
1961	Foshee Chas W	R. L. Polk Co.
1956	Foshee Chas W	R. L. Polk Co.

3932 MCGEE ST

<u>Year</u>	<u>Uses</u>	<u>Source</u>
2006	Renee L Sweeden	Cole Information Services
	Sweeden Construction Lic	Cole Information Services
2000	Schulz Brent	R. L. Polk Co. Publishers
1990	Hindman Albert H	R. L. Polk Co.
1985	Hindman Albert H	Jackson
1980	Hindman Albert H	R. L. Polk Co., Publishers
1975	Hindman Albert H	R. L. Polk Co.
1970	HINDMAN ALBERT H	R. L. Polk Co.
1966	HINOMAN ALBERT H	Jackson
1961	Hindman Albert H	R. L. Polk Co.
1956	Hindman Albert H	R. L. Polk Co.

3933 MCGEE ST

<u>Year</u>	<u>Uses</u>	<u>Source</u>
1990	Abnos Oliver	R. L. Polk Co.
1985	Vacant	Jackson

<u>Year</u>	<u>Uses</u>	<u>Source</u>
1980	Greiveldinger Agatha	R. L. Polk Co., Publishers
1975	White Agatha E Mrs	R. L. Polk Co.
1970	GREIVELDINGER AGATHA E MRS	R. L. Polk Co.
1966	GREIVELDINGER AGATHA E	Jackson
	MRS B	Jackson
1961	Greiveldinger Agatha Mrs	R. L. Polk Co.
1956	Greiveldinger Agatha Mrs	R. L. Polk Co.

3936 MCGEE ST

<u>Year</u>	<u>Uses</u>	<u>Source</u>
2006	Sam Leroy Howell Jr	Cole Information Services
2000	Young Sean T & Elizabeth	R. L. Polk Co. Publishers
	Mi+ a	R. L. Polk Co. Publishers
1990	No Return	R. L. Polk Co.
1985	Wagner	Jackson
1980	Apartments	R. L. Polk Co., Publishers
	Vacant	R. L. Polk Co., Publishers
	Winston	R. L. Polk Co., Publishers
	Merkle	R. L. Polk Co., Publishers
	Carter Phyllis	R. L. Polk Co., Publishers
	Smith Mickey L	R. L. Polk Co., Publishers
1975	Smith Mickey	R. L. Polk Co.
1970	WILLIAMS J P	R. L. Polk Co.
1966	BICKNER GLEN E	Jackson
	FUNK CONLEY	Jackson
1961	Bickner Glen E 8 JE	R. L. Polk Co.
	Hookham Robt	R. L. Polk Co.
	Raney David	R. L. Polk Co.
1956	Bickner Glen E	R. L. Polk Co.

3937 MCGEE ST

<u>Year</u>	<u>Uses</u>	<u>Source</u>
1990	d Fl Abnos Damon	R. L. Polk Co.
	d Fl OSullivan	R. L. Polk Co.
	st Fi Smith Haywood	R. L. Polk Co.
	Building	R. L. Polk Co.
1985	Lane Edw G	Jackson
	Findley Ron	Jackson
	nd FlInnes Ann	Jackson

<u>Year</u>	<u>Uses</u>	Source
1985	d FIWallace Dennis	Jackson
1980	Vacant	R. L. Polk Co., Publishers
1975	No Return	R. L. Polk Co.
1970	WUNNICKE OTTO H	R. L. Polk Co.
1966	WUNNICKS OTTC H B	Jackson
1961	Preuett Harold D	R. L. Polk Co.
	Hollingsworth Mae Mrs	R. L. Polk Co.
	Wunnicke Otto	R. L. Polk Co.
	Thompson Ronald	R. L. Polk Co.
	Brown Wmi	R. L. Polk Co.
	Furber Josephine A Mrs	R. L. Polk Co.
	Hull Faye	R. L. Polk Co.
	Westport Nursing Home	R. L. Polk Co.
	Darby Eug M	R. L. Polk Co.
	Sloan R G	R. L. Polk Co.
	Hauschel Jim J	R. L. Polk Co.
	Stafford Jesse L	R. L. Polk Co.
	Wright Sally H	R. L. Polk Co.
1956	Morphy Herbert L	R. L. Polk Co.

3938 MCGEE ST

<u>Year</u>	<u>Uses</u>	<u>Source</u>
2006	No Current Listing	Cole Information Services
2000	Laurie E + A	R. L. Polk Co. Publishers
	Williams Christopher A	R. L. Polk Co. Publishers
1990	Williams Christopher	R. L. Polk Co.
1985	Ducrunt Charles D	Jackson
	Atterborry Vernon L	Jackson
1980	Apartments	R. L. Polk Co., Publishers
	Montana David	R. L. Polk Co., Publishers
	Vacant	R. L. Polk Co., Publishers
	Jones Scott	R. L. Polk Co., Publishers
1975	Suggs Darlene	R. L. Polk Co.
1970	EHLERS VIRGINIA	R. L. Polk Co.
	WHITE PAUL A	R. L. Polk Co.
1966	NO RETURN	Jackson
1956	Weber Derral W	R. L. Polk Co.
	Lightfoot Park B	R. L. Polk Co.

3939 MCGEE ST

<u>Year</u>	<u>Uses</u>	<u>Source</u>
1990	Mc Kenna Leigh	R. L. Polk Co.
1985	Vacant	Jackson
1980	Phillips M L	R. L. Polk Co., Publishers
1975	Furber Josephine A Mrs	R. L. Polk Co.
1970	FURBER JOSEPHINE A MRS	R. L. Polk Co.
1966	FURBER JOSEPHINE A MRS B	Jackson
1956	Hoover Robt L	R. L. Polk Co.

3940 MCGEE ST

<u>Year</u>	<u>Uses</u>	<u>Source</u>
2000	Wiehe Debra G EM	R. L. Polk Co. Publishers
1990	Vacant	R. L. Polk Co.
1985	Westport Nursing Home	Jackson
1980	Westport Nursing Home	R. L. Polk Co., Publishers
1975	Westport Nursing Home	R. L. Polk Co.
1970	WESTPORT NURSING HOME	R. L. Polk Co.
1966	WESTPORT NURSING HOME	Jackson
1956	Westport Rest Home	R. L. Polk Co.

3941 MCGEE ST

<u>Year</u>	<u>Uses</u>	<u>Source</u>
1990	Darby Mancene Mrs	R. L. Polk Co.
1985	Darby Eug	Jackson
1980	Darby Eug	R. L. Polk Co., Publishers
1975	Darby Eug M	R. L. Polk Co.
1970	DARBY EUG M	R. L. Polk Co.
1966	DARBY EUG M 0 L	Jackson
1956	Gibbons Wm S	R. L. Polk Co.

3944 MCGEE ST

<u>Year</u>	<u>Uses</u>	<u>Source</u>
2000	1 Not Verified	R. L. Polk Co. Publishers
1990	Apartments	R. L. Polk Co.
	Mc Connell Medlin	R. L. Polk Co.
	Vacant	R. L. Polk Co.
	Gloor Jon L	R. L. Polk Co.
	Buck Don	R. L. Polk Co.
	Kinder L	R. L. Polk Co.

<u>Year</u>	<u>Uses</u>	<u>Source</u>
1985	Apartments	Jackson
	Welch Harry S Jr	Jackson
	Faust	Jackson
	Gloor Jon L	Jackson
	Mc Connell Medlin	Jackson
	Hull Greg G	Jackson
1980	Apartments	R. L. Polk Co., Publishers
	Vacant	R. L. Polk Co., Publishers
1975	Apartments	R. L. Polk Co.
	No Return	R. L. Polk Co.
	No Return	R. L. Polk Co.
	Sellman Mike	R. L. Polk Co.
	Lunday Cora	R. L. Polk Co.
	Carrillo Carlos	R. L. Polk Co.
1970	APARTMENTS	R. L. Polk Co.
	SLOAN RICHO G	R. L. Polk Co.
	ZALANKA JOHN	R. L. Polk Co.
	STEWART VIRGINIA W MRS	R. L. Polk Co.
	YOUNG VANECIA	R. L. Polk Co.
1966	APARTMENTS	Jackson
	SLOAN RICHD G	Jackson
	WEBER LINDA	Jackson
	RAY JAMES	Jackson
	BIRD KENNETH H	Jackson
	COOK BETTE A	Jackson
1956	Norris Virginia R Mrs	R. L. Polk Co.

3945 MCGEE ST

<u>Year</u>	<u>Uses</u>	<u>Source</u>
1990	Bernal Richd E	R. L. Polk Co.
1985	Bemal Richd E	Jackson
1980	No Return	R. L. Polk Co., Publishers
1975	Steele Mary I Mrs	R. L. Polk Co.
1970	STEELE MARY I MRS	R. L. Polk Co.
1966	5 TEELE MARY I MRS	Jackson
1961	Steele Mary I Mrs	R. L. Polk Co.
	Dominik Rose A Mrs nurse	R. L. Polk Co.
1956	Steele Mary I Mrs s	R. L. Polk Co.

3947 MCGEE ST

<u>Year</u>	<u>Uses</u>	<u>Source</u>
1990	Hemandez Felix V	R. L. Polk Co.
1985	Hemendez Felix	Jackson
1980	Hecnandez Felix V	R. L. Polk Co., Publishers
1975	Hernandez Felix V	R. L. Polk Co.
1970	HERNANDEZ FELIX G	R. L. Polk Co.
1966	VACANT	Jackson
1961	Summerville Maude R Mrs	R. L. Polk Co.
1956	Sumnimerville Maude R	R. L. Polk Co.

3948 MCGEE ST

<u>Year</u>	<u>Uses</u>	<u>Source</u>
2006	Rita L Price Kalmus	Cole Information Services
	Shawn M Kalmus	Cole Information Services
2000	3948 3950 Not Verified 2 Hses	R. L. Polk Co. Publishers
1990	Allen Gary	R. L. Polk Co.
1985	Lee Gary	Jackson
1980	Faly Cecil F Mrs	R. L. Polk Co., Publishers
1975	Ealy Cecil F Mrs	R. L. Polk Co.
1970	EALY CECIL F MRS	R. L. Polk Co.
1966	EALY CECIL F MRS B	Jackson
	YOUNG BURT	Jackson
1961	Ealy Cecil Mrs	R. L. Polk Co.
1956	Ealy Cecil Mrs	R. L. Polk Co.

3949 MCGEE ST

<u>Year</u>	<u>Uses</u>	<u>Source</u>
1990	Vacant	R. L. Polk Co.
1985	Hernandez Felix S	Jackson
1980	Hernandez Felix Jr	R. L. Polk Co., Publishers
1975	Procter Nina	R. L. Polk Co.
1970	PROCTOR NOAH L	R. L. Polk Co.
1966	PROCTOR NOAH L B	Jackson
1961	Proctor Noah L	R. L. Polk Co.
1956	Proctor Noah L	R. L. Polk Co.

3950 MCGEE ST

<u>Year</u>	<u>Uses</u>	<u>Source</u>
2006	Jackie F Ulivarri	Cole Information Services

<u>Year</u>	<u>Uses</u>	<u>Source</u>
2000	3948 3950 Not Verified 2 Hses	R. L. Polk Co. Publishers
1990	No Return	R. L. Polk Co.
1985	ilivarri Jock F	Jackson
1980	Vacant	R. L. Polk Co., Publishers
1975	No Return	R. L. Polk Co.
1970	COLLINS MICHL L	R. L. Polk Co.
1966	BSMT VACANT	Jackson
	NIEHUES RAYMOND J	Jackson
1961	Rainey Gayle	R. L. Polk Co.
	Niehues Raymond J	R. L. Polk Co.
	bsmt Vacant	R. L. Polk Co.
1956	Airheart Eunice G Mrs	R. L. Polk Co.

3951 MCGEE ST

<u>Year</u>	<u>Uses</u>	<u>Source</u>
1990	Roby Pius B	R. L. Polk Co.
1985	Roby Pius B	Jackson
1980	Rogers Stanley	R. L. Polk Co., Publishers
1975	No Return	R. L. Polk Co.
1970	HAMMOND MOLLIE MRS	R. L. Polk Co.
1966	HAMMOND TWAIN	Jackson
	CHIROPRACTOR	Jackson
1961	White Evelyn D Mrs	R. L. Polk Co.
1956	Wedding Herbert C	R. L. Polk Co.
	White Wm A	R. L. Polk Co.

3953 MCGEE ST

<u>Year</u>	<u>Uses</u>	<u>Source</u>
1990	Vacant	R. L. Polk Co.
1985	No Return	Jackson
1980	Barnes Richd L	R. L. Polk Co., Publishers
1975	0De U P K	R. L. Polk Co.
1970	NO RETURN	R. L. Polk Co.
1966	MOORE GENE	Jackson
1961	Combs Ann E Mrs	R. L. Polk Co.
	Striegel Anita	R. L. Polk Co.
1956	Cross Ada L Mrs	R. L. Polk Co.

3954 MCGEE ST

<u>Year</u>	<u>Uses</u>	<u>Source</u>
1966	UNDER CONSTN	Jackson
1961	Vacant	R. L. Polk Co.
1956	Vacant	R. L. Polk Co.

<u>OAK</u>

3911 OAK

<u>Year</u>	<u>Uses</u>	<u>Source</u>
1951	a Hines Marjorie	R. L. Polk Co.
	Ready Inez D	R. L. Polk Co.
1945	Jones Jas E	Gate City Directory Co.
	Ready Inez D	Gate City Directory Co.
1935	A Roberts Kath Mrs	Gate City Directory Co.
	Hagood Sally Mrs	Gate City Directory Co.
1930	Wetzell Blanch M Mrs	Gate City Directory Co., Publishers
1920	Geo J Reardon	Gate City Directory Co.
	Alfred J Simpson	Gate City Directory Co.

3915 OAK

<u>Year</u>	<u>Uses</u>	<u>Source</u>
1951	a Flood Beni E	R. L. Polk Co.
	Larkin Martha W	R. L. Polk Co.
1945	Thompson Chas E	Gate City Directory Co.
	Young Martha W Mrs	Gate City Directory Co.
1935	Moffatt Wm W	Gate City Directory Co.
	A Wilson Jas T	Gate City Directory Co.
1930	Ecclefield Francis G	Gate City Directory Co., Publishers
	Linn Chester E	Gate City Directory Co., Publishers
1920	James E Harris	Gate City Directory Co.
	Finlay D Hubbell	Gate City Directory Co.

3917 OAK

<u>Year</u>	<u>Uses</u>	<u>Source</u>
1951	a Taylor Cath Mrs O	R. L. Polk Co.
	Ogletree Claude Po	R. L. Polk Co.
1945	ONeill Mary C Mrs	Gate City Directory Co.
	Cowger Wm H	Gate City Directory Co.
1935	A Cowger Wm H	Gate City Directory Co.

<u>Year</u>	<u>Uses</u>	<u>Source</u>
1935	Reed Wm E	Gate City Directory Co.
1930	Johnson E L	Gate City Directory Co., Publishers
	Calvert Edw D	Gate City Directory Co., Publishers
1920	Elizabeth Hurt	Gate City Directory Co.
	Wm F Jackson	Gate City Directory Co.

3919 OAK

<u>Year</u>	<u>Uses</u>	<u>Source</u>
1951	a Newland Allen C	R. L. Polk Co.
	Shierk Danl Q	R. L. Polk Co.
1945	Batchelor Byron H	Gate City Directory Co.
	Grubb Walter	Gate City Directory Co.
1935	Andreasen Della Mrs	Gate City Directory Co.
	A Seiglar Tillie	Gate City Directory Co.
1930	Davis Ruth Mrs	Gate City Directory Co., Publishers
	Martin Frank	Gate City Directory Co., Publishers
1920	John Pieschl	Gate City Directory Co.
	Frances V Powell	Gate City Directory Co.

3921 OAK

<u>Year</u>	<u>Uses</u>	<u>Source</u>
1951	Bullis Anna M Mrs	R. L. Polk Co.
1945	Simons Mervin	Gate City Directory Co.
	Kahmann Henry	Gate City Directory Co.
1935	A Simon Mervin	Gate City Directory Co.
	Israel Ray	Gate City Directory Co.
1930	Vacant	Gate City Directory Co., Publishers
1920	Harlan L Everett dentist	Gate City Directory Co.

3923 OAK

<u>Year</u>	<u>Uses</u>	<u>Source</u>
1951	Shadley Eliz F	R. L. Polk Co.
	a Carter Oscar L	R. L. Polk Co.
1945	Rider Ruth H Mrs	Gate City Directory Co.
	Moore Sidney	Gate City Directory Co.
1935	Vacant	Gate City Directory Co.
	A Farkuer Russell H	Gate City Directory Co.
1930	Johnston Wm S	Gate City Directory Co., Publishers
	Peck Geo L	Gate City Directory Co., Publishers

<u>Year</u>	<u>Uses</u>	<u>Source</u>
1920	Otis W Green	Gate City Directory Co.
	Helen Thomes	Gate City Directory Co.
	Marie Thomes	Gate City Directory Co.

3929 OAK

<u>Year</u>	<u>Uses</u>	Source
1951	Cooper Lassie M Mrs	R. L. Polk Co.
1945	Cooper Jesse D	Gate City Directory Co.
1935	Cooper Jesse D	Gate City Directory Co.
1930	Hertwick Chas D	Gate City Directory Co., Publishers
1920	Marvin H Creager	Gate City Directory Co.

3931 OAK

<u>Year</u>	<u>Uses</u>	<u>Source</u>
1951	bsmt Musick John	R. L. Polk Co.
	Bledsoe Russell	R. L. Polk Co.
	Treasure Dorothy Mrs	R. L. Polk Co.
	Cooper Robt F	R. L. Polk Co.
	Whatley Hardie B jr	R. L. Polk Co.
1945	Hinkle Leon C	Gate City Directory Co.
	Moore Penelope F Mrs	Gate City Directory Co.
	Whatley Hardie B	Gate City Directory Co.
	Alexander Thos janitor	Gate City Directory Co.
	Elliott Otis D	Gate City Directory Co.
	Cohen Henry W	Gate City Directory Co.
1935	Hinkle Leon C	Gate City Directory Co.
	Young Roy	Gate City Directory Co.
	Todd Floyd B	Gate City Directory Co.
1930	Jones Hal A	Gate City Directory Co., Publishers
	Lingley Artley	Gate City Directory Co., Publishers
	Young Edwin S	Gate City Directory Co., Publishers
	Martin Burl H	Gate City Directory Co., Publishers

3932 OAK

<u>Year</u>	<u>Uses</u>	Source
1951	Broyles Virgil R	R. L. Polk Co.
1945	Hary Clem M	Gate City Directory Co.
1935	Wells Walter B	Gate City Directory Co.
1930	Larson Danl E	Gate City Directory Co., Publishers

<u>Year</u>	<u>Uses</u>	<u>Source</u>
1920	John N Ballentine	Gate City Directory Co.

3933 OAK

<u>Year</u>	<u>Uses</u>	<u>Source</u>
1951	Kuntz Otto W	R. L. Polk Co.
	Gillespie Wiles L	R. L. Polk Co.
	Rogers Edna M	R. L. Polk Co.
	bsmt Garrett Wm H	R. L. Polk Co.
	Weil Clarence A	R. L. Polk Co.
	Garrett Roy HO	R. L. Polk Co.
1945	Kuntz Otto W	Gate City Directory Co.
	Gillespie Wiles L	Gate City Directory Co.
	Johnson Ethel W Mrs	Gate City Directory Co.
1935	Maupin Harry W	Gate City Directory Co.
	Fisher Grace W Mrs	Gate City Directory Co.
	Phillips Frank L	Gate City Directory Co.
	Johnson Louis A	Gate City Directory Co.
1930	Adams H Leslie	Gate City Directory Co., Publishers
	Stevens John	Gate City Directory Co., Publishers
	Waltner W R Mrs	Gate City Directory Co., Publishers
	Hail Geo W	Gate City Directory Co., Publishers

3934 OAK

<u>Year</u>	<u>Uses</u>	<u>Source</u>
1951	Schley Robt L	R. L. Polk Co.
1945	McDowell Chas S contr	Gate City Directory Co.
	Schowengerdt Fredk L	Gate City Directory Co.
1935	Hammons Jos R	Gate City Directory Co.
1930	McCandless Wm L	Gate City Directory Co., Publishers
1920	Amelia J Mann	Gate City Directory Co.

3937 OAK

<u>Year</u>	<u>Uses</u>	<u>Source</u>
1951	Estes Edith	R. L. Polk Co.
1945	Lawes Mary E Mrs	Gate City Directory Co.
1935	Rowland Carl A	Gate City Directory Co.
1930	Welch C O	Gate City Directory Co., Publishers
1920	Gerald W Albert	Gate City Directory Co.

3938 OAK

<u>Year</u>	<u>Uses</u>	<u>Source</u>
1951	Jones Leo	R. L. Polk Co.
1945	Shipp J C	Gate City Directory Co.
	Pokash Golda	Gate City Directory Co.
1935	Brashears Wm J	Gate City Directory Co.
1930	Alter Elwyn L	Gate City Directory Co., Publishers
1920	Edw M Jolley	Gate City Directory Co.

3939 OAK

<u>Year</u>	<u>Uses</u>	<u>Source</u>
1951	Whelan Alla L Mrs	R. L. Polk Co.
1945	Whelan AllaLee Mrs	Gate City Directory Co.
1935	Whelan Marion	Gate City Directory Co.
1930	Whelan Marion O pntr	Gate City Directory Co., Publishers
	Willock Stanton C	Gate City Directory Co., Publishers
1920	Stanton Willock	Gate City Directory Co.
	Allison T Farmer	Gate City Directory Co.

3940 OAK

<u>Year</u>	<u>Uses</u>	Source
1951	Hopper J Forrest	R. L. Polk Co.
1945	Hopper J Forrest	Gate City Directory Co.
1935	Lang Albert E	Gate City Directory Co.
1930	Miller H G	Gate City Directory Co., Publishers
1920	Horace G Miller	Gate City Directory Co.

3942 OAK

<u>Year</u>	<u>Uses</u>	<u>Source</u>
1951	Hayward Madeline	R. L. Polk Co.
1945	Stroud Harry B	Gate City Directory Co.
1935	Bretto Louis	Gate City Directory Co.
1930	Ahlstrom A P	Gate City Directory Co., Publishers
1920	Andrew P Ahlstrom	Gate City Directory Co.

3943 OAK

<u>Year</u>	<u>Uses</u>	<u>Source</u>
1951	Sevier Chas D	R. L. Polk Co.
1945	Sevier Chas D	Gate City Directory Co.
1935	Hartman Chas P	Gate City Directory Co.
1930	Vacant	Gate City Directory Co., Publishers

<u>Year</u>	<u>Uses</u>	<u>Source</u>		
1920	Lloyd R Gates	Gate City Directory Co.		
3944 OAF	(
<u>Year</u>	<u>Uses</u>	<u>Source</u>		
1951	Waddell Richd A	R. L. Polk Co.		
1945	Waddell Richd A	Gate City Directory Co.		
1935	Turner Alf F	Gate City Directory Co.		
1930	Davis Delbert L	Gate City Directory Co., Publishers		
1920	Wm Bugg	Gate City Directory Co.		
3948 OAF	(
<u>Year</u>	<u>Uses</u>	<u>Source</u>		
1951	Durborow Newton G	R. L. Polk Co.		
1945	Durborow Newton G	Gate City Directory Co.		
1935	Vinson Hyra R	Gate City Directory Co.		
1930	Tuel Gilba H	Gate City Directory Co., Publishers		
1920	Effie L Vinson	Gate City Directory Co.		
3949 OAF	3949 OAK			
<u>Year</u>	<u>Uses</u>	<u>Source</u>		
1951	Miner Dewey H	R. L. Polk Co.		
1945	Miner Dewey H	Gate City Directory Co.		
	Clyce Harold F	Gate City Directory Co.		
1935	Clyce Harold F	Gate City Directory Co.		
	Reed R J	Gate City Directory Co.		
1930	McConaughey Jas C	Gate City Directory Co., Publishers		
3950 OA	(
<u>Year</u>	<u>Uses</u>	<u>Source</u>		
1951	Hoagland Donald R	R. L. Polk Co.		
1945	Vacant	Gate City Directory Co.		
1935	Fletcher Forrest R	Gate City Directory Co.		
1930	Keller Everett	Gate City Directory Co., Publishers		
1920	Cyrus D Cantrell phys	Gate City Directory Co.		
3954 OAK	(
<u>Year</u>	<u>Uses</u>	<u>Source</u>		
1951	Czarlinski Chas K	R. L. Polk Co.		
1945	Czarlinsky Chas K	Gate City Directory Co.		
1935	Czarlinsky Chas K	Gate City Directory Co.		

<u>Year</u>	<u>Uses</u>	<u>Source</u>
1930	Dimond Merrill R	Gate City Directory Co., Publishers
1920	J H Long	Gate City Directory Co.

3956 OAK

<u>Year</u>	<u>Uses</u>	<u>Source</u>
1951	Tague John WO	R. L. Polk Co.
1945	Crowe Jesse J	Gate City Directory Co.
1935	Fields Thos T	Gate City Directory Co.
1930	Rankin A T	Gate City Directory Co., Publishers
1920	Arthur W Sharpsteen	Gate City Directory Co.

OAK ST

3911 OAK ST

Year	<u>Uses</u>	<u>Source</u>
1985	bMyers Michi	Jackson
	aZakovich Geo	Jackson
1980	a Barr Barbara	R. L. Polk Co., Publishers
	Mc Gill Vincent	R. L. Polk Co., Publishers
	b Bond	R. L. Polk Co., Publishers
	Bond	R. L. Polk Co., Publishers
1975	Ross Elmer W Mrs	R. L. Polk Co.
	a Mc Cord Thos G	R. L. Polk Co.
1970	OXFORD WILLIAM	R. L. Polk Co.
	ROSS ELMER W MRS	R. L. Polk Co.
1966	NO RETURN	Jackson
	VACANT	Jackson
1961	Carter Harry R	R. L. Polk Co.
	Hedrick Marietta	R. L. Polk Co.
	Meeham Mary G	R. L. Polk Co.
	Serwon Geo E	R. L. Polk Co.
1956	Smith Ralph C	R. L. Polk Co.
	a Lieber Herbert A	R. L. Polk Co.
1940	Stubbs Mildred E Mrs	Gate City Directory Co.
	Bermond Harry	Gate City Directory Co.
1925	Horace H Duffield	Gate City Directory Co.
	John G Cruise	Gate City Directory Co.

3915 OAK ST

<u>Year</u>	<u>Uses</u>	<u>Source</u>
1985	d FICole Peter C	Jackson
	b Weaver Michi	Jackson
	a Garnmeister E	Jackson
1980	a Weiner Sandra	R. L. Polk Co., Publishers
	Ackmann Richd	R. L. Polk Co., Publishers
1975	a Schollars Fred	R. L. Polk Co.
	Reeves Larry	R. L. Polk Co.
1970	VACANT	R. L. Polk Co.
	SIRVAN JULIA	R. L. Polk Co.
1966	VACANT	Jackson
	VACAN	Jackson
	REPAIR	Jackson
1961	Neff Kenneth W JE	R. L. Polk Co.
	Rivers M Jean	R. L. Polk Co.
1956	a Hudson Virginia	R. L. Polk Co.
	Larkin Martha W Mrs	R. L. Polk Co.
1940	Jones Jas E	Gate City Directory Co.
	Olsen Chas C	Gate City Directory Co.
1925	Laura Lane	Gate City Directory Co.
	Ollie R Grant	Gate City Directory Co.

3917 OAK ST

<u>Year</u>	<u>Uses</u>	<u>Source</u>
1980	a No Return	R. L. Polk Co., Publishers
	Howell Ken	R. L. Polk Co., Publishers
1975	a Baumer Joe	R. L. Polk Co.
	Whitener T S	R. L. Polk Co.
1970	TAYLOR CATH B MRS	R. L. Polk Co.
	VACANT	R. L. Polk Co.
1966	SHANKS ALINE MRS	Jackson
	TAYLOR CATH B MRS	Jackson
1961	Shanks Aline Mrs VA	R. L. Polk Co.
	Taylor Cath B Mrs	R. L. Polk Co.
1956	Shanks Aline Mrs	R. L. Polk Co.
	a Taylor Cath B Mrs	R. L. Polk Co.
1940	Young Opal	Gate City Directory Co.
	Cowger Wm H	Gate City Directory Co.
1925	Cecil R Penrod	Gate City Directory Co.

<u>Year</u>	<u>Uses</u>	<u>Source</u>
1925	Vacant	Gate City Directory Co.

3919 OAK ST

<u>Year</u>	<u>Uses</u>	Source
1985	d FlBaker John	Jackson
	a Holderby Omer	Jackson
	n Vacant	Jackson
	In Bell John	Jackson
1980	Holderby Omer	R. L. Polk Co., Publishers
1975	Jones Diane B	R. L. Polk Co.
1970	NORMAN B H	R. L. Polk Co.
	GRUPS LULA	R. L. Polk Co.
1966	NORMAN HOPE MRS	Jackson
	VACANT	Jackson
1961	Vacant	R. L. Polk Co.
	Feike Wilhelmina B	R. L. Polk Co.
1956	a Davis Nell M Mrs	R. L. Polk Co.
	Feike Wilhelmina	R. L. Polk Co.
	nurse	R. L. Polk Co.
1940	Batchelor Byron H	Gate City Directory Co.
	Mc Cray W D	Gate City Directory Co.
1925	Mrs Frances Sullivan	Gate City Directory Co.
	Wm Morgan	Gate City Directory Co.
	Vacant	Gate City Directory Co.

3921 OAK ST

<u>Year</u>	<u>Uses</u>	<u>Source</u>
1980	Crawford F	R. L. Polk Co., Publishers
	a Bell John	R. L. Polk Co., Publishers
1975	a Vacant	R. L. Polk Co.
	Tracy Harold T	R. L. Polk Co.
1970	RANDLE JAMES	R. L. Polk Co.
	GARDNER ROST L	R. L. Polk Co.
1966	TOWNE LAURA A MRS	Jackson
	NO RETURN	Jackson
1961	Mc Cann John R	R. L. Polk Co.
	Morton Martha M Mrs	R. L. Polk Co.
1956	Claxton James	R. L. Polk Co.
	Morton Albert R	R. L. Polk Co.

<u>Year</u>	<u>Uses</u>	<u>Source</u>
1940	Simons Mervin	Gate City Directory Co.
	Kahmann Henry	Gate City Directory Co.
1925	Vacant	Gate City Directory Co.

3923 OAK ST

<u>Year</u>	<u>Uses</u>	<u>Source</u>
1985	b Smith R H	Jackson
	a Harms Lois A	Jackson
1980	Hestand Gary	R. L. Polk Co., Publishers
	a Harms Lois A	R. L. Polk Co., Publishers
1975	No Return	R. L. Polk Co.
	a Gibbs Dorothy J Mrs	R. L. Polk Co.
1970	VACANT	R. L. Polk Co.
	HAYWOOD FRANK A	R. L. Polk Co.
1966	VACANT	Jackson
	NO RETURN	Jackson
1961	Gore Dani B	R. L. Polk Co.
	Flanagan Melvin L	R. L. Polk Co.
1956	Gore Dani B	R. L. Polk Co.
1940	Vacant	Gate City Directory Co.
	Moore Sidney	Gate City Directory Co.
1925	N L Whipple	Gate City Directory Co.
	Mrs Dora Waterman	Gate City Directory Co.

3927 OAK ST

<u>Year</u>	<u>Uses</u>	<u>Source</u>
1966	ESTES EDITH	Jackson

3929 OAK ST

<u>Year</u>	<u>Uses</u>	<u>Source</u>
1985	Helvey Carl	Jackson
1980	Hall Dale B	R. L. Polk Co., Publishers
1975	Hall Dale B	R. L. Polk Co.
1970	HALL DALE B	R. L. Polk Co.
1966	COOPER LASSIE M MRS	Jackson
1961	Bartell Mary C Mrs	R. L. Polk Co.
	Cooper Lassie M Mrs	R. L. Polk Co.
1956	Cooper Lassie Mrs	R. L. Polk Co.
	Spengler Nora H Ms	R. L. Polk Co.

<u>Year</u>	<u>Uses</u>	Source
1940	Cooper Jesse D	Gate City Directory Co.
1925	Geo H Farrell	Gate City Directory Co.

3931 OAK ST

<u>Year</u>	<u>Uses</u>	<u>Source</u>
2000	Hahn Paula R M	R. L. Polk Co. Publishers
1990	Apartments	R. L. Polk Co.
	s Myers Dorothy G	R. L. Polk Co.
	n Duester Mary	R. L. Polk Co.
	s Layson Rod	R. L. Polk Co.
	n Beeson Helen L	R. L. Polk Co.
1985	Apartments	Jackson
	S Myers Dorothy G Mrs	Jackson
	N Duester Mary A	Jackson
	n Beeson Helen L	Jackson
1980	Myers Dorothy Mrs	R. L. Polk Co., Publishers
	Vacant Beeson Helen L	R. L. Polk Co., Publishers
	Bsmnt Fabac Helen	R. L. Polk Co., Publishers
1975	Keen Wm	R. L. Polk Co.
	Beeson Helen L	R. L. Polk Co.
	Bsmt Fabac Helen	R. L. Polk Co.
	Myers Dorothy Mrs	R. L. Polk Co.
1970	MYERS PALMER	R. L. Polk Co.
	KEEN WILLIAM	R. L. Polk Co.
	BSMT VACANT	R. L. Polk Co.
1966	BSMT FABAC HELEN	Jackson
	SMITH GRANT C	Jackson
	KEEN WILLIAM	Jackson
	MYERS PALMER	Jackson
	HENDRIX JERRY	Jackson
1961	Monahan Leo A	R. L. Polk Co.
	Miller Jas F	R. L. Polk Co.
1956	bsmt Morgan Richd	R. L. Polk Co.
	Close Edwin R	R. L. Polk Co.
	Hock Dorothy Mrs	R. L. Polk Co.
	Smith Hiram R	R. L. Polk Co.
	Kearns Gladys Mrs	R. L. Polk Co.
	Smith Hiram R	R. L. Polk Co.
1940	Opitz Geo W	Gate City Directory Co.

<u>Year</u>	<u>Uses</u>	<u>Source</u>
1940	Whatley Hardie B	Gate City Directory Co.
	Hinkle Leon	Gate City Directory Co.
	Young Roy	Gate City Directory Co.

3932 OAK ST

<u>Year</u>	<u>Uses</u>	<u>Source</u>
1961	Vacant	R. L. Polk Co.
	bsmt Vacant	R. L. Polk Co.
1956	Thompson Howard	R. L. Polk Co.
1940	Howk Blanche Mrs	Gate City Directory Co.
1925	John H Colvin	Gate City Directory Co.

3933 OAK ST			
<u>Year</u>	<u>Uses</u>	<u>Source</u>	
1985	Apartments	Jackson	
	In Weir Elaine M Mrs	Jackson	
	Is Worley Thos R	Jackson	
	sRowe Carolyn S	Jackson	
	nMiller Bernice	Jackson	
1980	Weir Elaine Mrs	R. L. Polk Co., Publishers	
	Gray Don	R. L. Polk Co., Publishers	
	Miller Bernice	R. L. Polk Co., Publishers	
	Miller Bernice	R. L. Polk Co., Publishers	
	Smith Rose	R. L. Polk Co., Publishers	
	Carey Phil E	R. L. Polk Co., Publishers	
	South Griffin Terrance	R. L. Polk Co., Publishers	
1975	Mi Uler Bernice	R. L. Polk Co.	
	Weir Elaine Mrs	R. L. Polk Co.	
	Crawford M	R. L. Polk Co.	
1970	WEIR ELAINE MRS	R. L. Polk Co.	
	SLEPAH PAUL	R. L. Polk Co.	
	BLASSINGAMO K	R. L. Polk Co.	
	RICHARDSON A E	R. L. Polk Co.	
1966	WEIR ELAINE MRS	Jackson	
	HUDSON JAMES H	Jackson	
	VACANT	Jackson	
	LEMONS EMMA	Jackson	
	BSMT WILKEN WAYNE	Jackson	
1961	bsmt Grauer Geraldine Mrs	R. L. Polk Co.	

Page 60 2870407-30

<u>Year</u>	<u>Uses</u>	<u>Source</u>
1961	Elliott Clell L	R. L. Polk Co.
	Mc Masters Bess Mrs	R. L. Polk Co.
	Weir J W	R. L. Polk Co.
	Richardson Aubrey E	R. L. Polk Co.
1956	bsmt Haworth Joseph	R. L. Polk Co.
	Bolt C E	R. L. Polk Co.
	Mc Masters J A Mrs	R. L. Polk Co.
	Weir J W	R. L. Polk Co.
	Bradford Robt W	R. L. Polk Co.
1940	Kluntz Otto W	Gate City Directory Co.
	Phillips Frank L	Gate City Directory Co.
	Ulery C Kenneth	Gate City Directory Co.
	Johnson Louis A	Gate City Directory Co.

3934 OAK ST

<u>Year</u>	<u>Uses</u>	<u>Source</u>
1961	Crow Alva B i	R. L. Polk Co.
1956	Schley Robt L	R. L. Polk Co.
1940	Spring Harling A	Gate City Directory Co.
1925	Mrs Amelia J Mann	Gate City Directory Co.

3937 OAK ST

<u>Year</u>	<u>Uses</u>	<u>Source</u>
1985	Estes Edith	Jackson
1980	Vacant	R. L. Polk Co., Publishers
	Estes Edith	R. L. Polk Co., Publishers
1975	Estes Edith	R. L. Polk Co.
	Linton David W	R. L. Polk Co.
1970	HOMANE ELAINE	R. L. Polk Co.
	ESTES EDITH	R. L. Polk Co.
1966	NO RETURN	Jackson
1961	Estes Edith M B	R. L. Polk Co.
1956	Estes Edith M	R. L. Polk Co.
1940	Lawes Mary Mrs	Gate City Directory Co.
1925	Chas E Welsh	Gate City Directory Co.

3938 OAK ST

<u>Year</u>	<u>Uses</u>	<u>Source</u>
1985	Vacant	Jackson

<u>Year</u>	<u>Uses</u>	<u>Source</u>
1985	d FI Amos Jas B	Jackson
	st FI Hochstedler Dean R	Jackson
1980	May Jon E	R. L. Polk Co., Publishers
	Crane Charles	R. L. Polk Co., Publishers
	Rasmussen Wayne	R. L. Polk Co., Publishers
1975	Vacant	R. L. Polk Co.
	Brewer Mary B	R. L. Polk Co.
1970	KUROK SYBILLE	R. L. Polk Co.
	BREWER MARY B	R. L. Polk Co.
1966	SIMMONS J W	Jackson
	BREWER MARY B	Jackson
	JASPERING GRACE M	Jackson
1961	Seay Ivy H Mrs	R. L. Polk Co.
	Brock Marie S	R. L. Polk Co.
	Schoonover Donald	R. L. Polk Co.
1956	Thompson Robt L	R. L. Polk Co.
1940	Brewer I Ed Wt	Gate City Directory Co.
1925	Richd Learmonth	Gate City Directory Co.

3939 OAK ST

<u>Year</u>	<u>Uses</u>	<u>Source</u>
1980	Hockstedler Dean R	R. L. Polk Co., Publishers
	Gift Jerry	R. L. Polk Co., Publishers
1975	Crawford Lucille	R. L. Polk Co.
1970	BREWER MARY B	R. L. Polk Co.
	KNEWELL JIM D	R. L. Polk Co.
1966	VACANT	Jackson
1961	Williams Lottie	R. L. Polk Co.
	Hochstedler Dean R i	R. L. Polk Co.
1956	bsmt Griffin Elmer	R. L. Polk Co.
	Goforth Fred W	R. L. Polk Co.
	Whelan Allalee Mrs Q	R. L. Polk Co.
1940	Whelan Alla L Mrs	Gate City Directory Co.
1925	Marion O Whelan	Gate City Directory Co.

3940 OAK ST

<u>Year</u>	<u>Uses</u>	<u>Source</u>
1985	Hopper Lois M Mrs	Jackson
1980	Hopper Lois M Mrs	R. L. Polk Co., Publishers

<u>Year</u>	<u>Uses</u>	<u>Source</u>
1975	Hopper Lois M Mrs	R. L. Polk Co.
1970	HOPPER JOHN F	R. L. Polk Co.
1966	HOPPER JOHN F	Jackson
1961	Hooper J Forrest	R. L. Polk Co.
1956	Hopper J Forrest	R. L. Polk Co.
1940	Spicer Wm S phys	Gate City Directory Co.
1925	Horace G Miller	Gate City Directory Co.

3942 OAK ST

<u>Year</u>	<u>Uses</u>	<u>Source</u>
1990	Vacant	R. L. Polk Co.
1985	Mc Donald Marlan H	Jackson
1980	Blake Darlene M	R. L. Polk Co., Publishers
1975	Mc Quiston Donald	R. L. Polk Co.
1970	VACANT	R. L. Polk Co.
1966	HOPKINS STEPHEN	Jackson
1961	Castor Bernard L i	R. L. Polk Co.
	Walton Barbara J	R. L. Polk Co.
1956	Hayward Madelynne	R. L. Polk Co.
1940	Stroud Harry	Gate City Directory Co.
1925	Andrew P Ahlstrom contr	Gate City Directory Co.

3943 OAK ST

<u>Year</u>	<u>Uses</u>	<u>Source</u>
1990	Vacant	R. L. Polk Co.
1985	Pritchard Jas S	Jackson
1980	Remer Bob	R. L. Polk Co., Publishers
1975	Henry Melvin J	R. L. Polk Co.
1970	HENRY MELVIN J	R. L. Polk Co.
1966	HENRY MELVIN F	Jackson
1961	Sevier Chas D i	R. L. Polk Co.
1956	Sevier Chas D	R. L. Polk Co.
1940	Young Martha W Mrs	Gate City Directory Co.
1925	Walter W Robinson contr	Gate City Directory Co.

3944 OAK ST

<u>Year</u>	<u>Uses</u>	<u>Source</u>
1985	Wiedower Marty	Jackson
1980	Acosta Pedro M	R. L. Polk Co., Publishers

<u>Year</u>	<u>Uses</u>	<u>Source</u>
1975	Waddell Richd A	R. L. Polk Co.
1970	WADDELL RICHD A	R. L. Polk Co.
1966	WADDELL RICHD A	Jackson
1961	Waddell Richd A i	R. L. Polk Co.
1956	Waddell Richd A	R. L. Polk Co.
1940	Penrod David R	Gate City Directory Co.
1925	Chas S Walden	Gate City Directory Co.

3948 OAK ST

<u>Year</u>	<u>Uses</u>	<u>Source</u>
1990	Murphy John W	R. L. Polk Co.
1985	Murphy John W	Jackson
1980	Murphy John W	R. L. Polk Co., Publishers
1975	Murphy John W	R. L. Polk Co.
1970	VACANT	R. L. Polk Co.
1966	DURBORAW KATH A MRS	Jackson
1961	Durbcraw Kath A Mrs i	R. L. Polk Co.
1956	Durboraw Kath A Mrs	R. L. Polk Co.
1940	Vinson Harry R	Gate City Directory Co.
1925	Warren L Wilson	Gate City Directory Co.

3949 OAK ST

00 10 07 1		
<u>Year</u>	<u>Uses</u>	Source
1990	Apartments	R. L. Polk Co.
	st FI Hochstedler Michi D	R. L. Polk Co.
1985	lst Fl Petrechko Paula L	Jackson
	d FI Hochstedler Michi D	Jackson
	Apartments	Jackson
1980	Drinan Robt L	R. L. Polk Co., Publishers
	Hoel Brian J	R. L. Polk Co., Publishers
1975	Mc Connell Bob	R. L. Polk Co.
	Putnam Nathl D	R. L. Polk Co.
1970	BUGG WM	R. L. Polk Co.
	MINER DEWEY H a	R. L. Polk Co.
1966	BAKER FAY	Jackson
	MINER DEWEY H	Jackson
1961	Miner Dewey H	R. L. Polk Co.
	Baker Fay	R. L. Polk Co.
1956	Miner Dewey H	R. L. Polk Co.

<u>Year</u>	<u>Uses</u>	<u>Source</u>
1956	Bugg Wm K	R. L. Polk Co.
1940	Miner Dewey H	Gate City Directory Co.
	Clyce Harold F	Gate City Directory Co.
1925	Wm Bugg	Gate City Directory Co.
	Frank H Betton	Gate City Directory Co.

3950 OAK ST

1985 Self E Jackson	
1980 Self E R. L. Polk Co., Publish	ners
1975 Rivera E R. L. Polk Co.	
1970 VACANT R. L. Polk Co.	
1966 SELF ELINORE MRS Jackson	
1961 Earhart Ora L Mrs i R. L. Polk Co.	
1956 Hougland Donald R R. L. Polk Co.	
1940 Ballew Chas E Gate City Directory Co	
1925 Cyrus D Cantrell phys Gate City Directory Co	

3954 OAK ST

<u>Year</u>	<u>Uses</u>	<u>Source</u>
1985	No Return	Jackson
1980	Walkley Jim A	R. L. Polk Co., Publishers
1975	Sherwood Myrtle 0 Mrs	R. L. Polk Co.
1970	SHERWOOD MYRTLE 0 MRS	R. L. Polk Co.
1966	SHERWOOD ALVIN J	Jackson
1961	Czarlinsky Geneva W Mrs i	R. L. Polk Co.
1956	Czarllnsky Genevra W Mrs	R. L. Polk Co.
1940	Czarlinsky Chas K	Gate City Directory Co.
1925	L C Kline	Gate City Directory Co.

3956 OAK ST

<u>Year</u>	<u>Uses</u>	<u>Source</u>
1980	Smith Judy	R. L. Polk Co., Publishers
1975	Patton Mary E Mrs	R. L. Polk Co.
1970	PATTON CHARLES E	R. L. Polk Co.
1966	TAGUE JOHN W	Jackson
1961	Tague John W i	R. L. Polk Co.
1956	Tague John W	R. L. Polk Co.
1940	Ploesser John H	Gate City Directory Co.

<u>Year</u> <u>Uses</u> <u>Source</u>

1925 Edw A Schockey Gate City Directory Co.

WARWICK

3807 WARWICK

<u>Year</u> <u>Uses</u> <u>Source</u>

1995 No Current Listing Cole Publications

3809 WARWICK

<u>Year</u> <u>Uses</u> <u>Source</u>

1995 No Current Listing Cole Publications

3810 WARWICK

<u>Year</u> <u>Uses</u> <u>Source</u>

1995 Jas L Alverson Cole Publications

3811 WARWICK

<u>Year</u> <u>Uses</u> <u>Source</u>

1995 No Current Listing Cole Publications

3814 WARWICK

<u>Year</u> <u>Uses</u> <u>Source</u>

1995 Noe Pecina Cole Publications
Apartments Cole Publications

3817 WARWICK

<u>Year</u> <u>Uses</u> <u>Source</u>

1995 No Current Listing Cole Publications

3818 WARWICK

<u>Year</u> <u>Uses</u> <u>Source</u>

Nouth Thammabongsa Cole PublicationsV Sirithssack Cole Publications

3819 WARWICK

<u>Year</u> <u>Uses</u> <u>Source</u>

1995 No Current Listing Cole Publications

3820 WARWICK

<u>Year</u> <u>Uses</u> <u>Source</u>

1995 Kamran Tehrani Cole Publications

3821 WARWICK

<u>Year</u> <u>Uses</u> <u>Source</u>

1995 No Current Listing Cole Publications

3823 WARWICK

<u>Year</u> <u>Uses</u> <u>Source</u>

1995 No Current Listing Cole Publications

3824 WARWICK

<u>Year</u> <u>Uses</u> <u>Source</u>

1995 Apartments Cole Publications
Julio Perez Cole Publications

S Washington Cole Publications
Michael D Sherman Cole Publications

Antonia R Sheller Cole Publications

3825 WARWICK

<u>Year</u> <u>Uses</u> <u>Source</u>

1995 No Current Listing Cole Publications

3826 WARWICK

<u>Year</u> <u>Uses</u> <u>Source</u>

1995 Thomas Krowas Cole Publications

Darren Blair Cole Publications

Joelle Biederman Cole Publications

3828 WARWICK

<u>Year</u> <u>Uses</u> <u>Source</u>

1995 R A Nichols Cole Publications

Actors Craft Stdio Cole Publications
A E Rome Cole Publications
Richard A Nichols Cole Publications

No Current Listing Cole Publications

3829 WARWICK

<u>Year</u> <u>Uses</u> <u>Source</u>

1995 No Current Listing Cole Publications

3830 WARWICK

<u>Year</u> <u>Uses</u> <u>Source</u>

1995 S M Kinnison Cole Publications

J S Baker Cole Publications

<u>Year</u> <u>Uses</u> <u>Source</u>

1995 Carlos O Contreras Cole Publications

Apartments Cole Publications

3901 WARWICK

<u>Year</u> <u>Uses</u> <u>Source</u>

1995 No Current Listing Cole Publications

3903 WARWICK

<u>Year</u> <u>Uses</u> <u>Source</u>

1995 No Current Listing Cole Publications

3905 WARWICK

<u>Year</u> <u>Uses</u> <u>Source</u>

1995 No Current Listing Cole Publications

3906 WARWICK

<u>Year</u> <u>Uses</u> <u>Source</u>

1995 No Current Listing Cole Publications

3910 WARWICK

<u>Year</u> <u>Uses</u> <u>Source</u>

1995 No Current Listing Cole Publications

3912 WARWICK

<u>Year</u> <u>Uses</u> <u>Source</u>

1995 No Current Listing Cole Publications

3914 WARWICK

<u>Year</u> <u>Uses</u> <u>Source</u>

1995 No Current Listing Cole Publications

3916 WARWICK

<u>Year</u> <u>Uses</u> <u>Source</u>

1995 No Current Listing Cole Publications

3917 WARWICK

<u>Year</u> <u>Uses</u> <u>Source</u>

1995 No Current Listing Cole Publications

3918 WARWICK

<u>Year</u> <u>Uses</u> <u>Source</u>

1995 No Current Listing Cole Publications

3919 WARWICK

<u>Year</u> <u>Uses</u> <u>Source</u>

1995 No Current Listing Cole Publications

3920 WARWICK

<u>Year</u> <u>Uses</u> <u>Source</u>

1995 No Current Listing Cole Publications

3921 WARWICK

<u>Year</u> <u>Uses</u> <u>Source</u>

1995 No Current Listing Cole Publications

3923 WARWICK

<u>Year</u> <u>Uses</u> <u>Source</u>

1995 No Current Listing Cole Publications

3924 WARWICK

<u>Year</u> <u>Uses</u> <u>Source</u>

1995 Rainbow House Cole Publications

3926 WARWICK

<u>Year</u> <u>Uses</u> <u>Source</u>

1995 Becky Williams Cole Publications

3927 WARWICK

<u>Year</u> <u>Uses</u> <u>Source</u>

1995 Sandra Potts Cole Publications

Mark Kramer Cole Publications

3930 WARWICK

<u>Year</u> <u>Uses</u> <u>Source</u>

1995 E Brown Cole Publications

Douglas Davis Cole Publications

3932 WARWICK

<u>Year</u> <u>Uses</u> <u>Source</u>

1995 Regina Ricks Cole Publications

3933 WARWICK

<u>Year</u> <u>Uses</u> <u>Source</u>

1995 Apartments Cole Publications

Brian G McAfee Cole Publications

<u>Year</u> <u>Uses</u> <u>Source</u>

1995 Clint Blew Cole Publications

3934 WARWICK

<u>Year</u> <u>Uses</u> <u>Source</u>

1995 Marvin Wilson Cole Publications

3936 WARWICK

<u>Year</u> <u>Uses</u> <u>Source</u>

1995 No Current Listing Cole Publications

3939 WARWICK

<u>Year</u> <u>Uses</u> <u>Source</u>

1995 Condominium Cole Publications

Randall W Penn Cole Publications
Scott Misialek Cole Publications

Harold Barackman Cole Publications

3940 WARWICK

<u>Year</u> <u>Uses</u> <u>Source</u>

1995 No Current Listing Cole Publications

3949 WARWICK

<u>Year</u> <u>Uses</u> <u>Source</u>

1995 No Current Listing Cole Publications

3950 WARWICK

<u>Year</u> <u>Uses</u> <u>Source</u>

1995 Robert S Wood Cole Publications

3952 WARWICK

<u>Year</u> <u>Uses</u> <u>Source</u>

1995 No Current Listing Cole Publications

3953 WARWICK

<u>Year</u> <u>Uses</u> <u>Source</u>

1995 No Current Listing Cole Publications

3954 WARWICK

<u>Year</u> <u>Uses</u> <u>Source</u>

1995 S Antonopoulos Cole Publications

3955 WARWICK

<u>Year</u> <u>Uses</u> <u>Source</u>

1995 T Rolf Cole Publications

3957 WARWICK

<u>Year</u> <u>Uses</u> <u>Source</u>

1995 Robert Walker Cole Publications
Ladonna Tate Cole Publications

Apartments Cole Publications

3958 WARWICK

<u>Year</u> <u>Uses</u> <u>Source</u>

1995 No Current Listing Cole Publications

3962 WARWICK

<u>Year</u> <u>Uses</u> <u>Source</u>

1995 No Current Listing Cole Publications

3964 WARWICK

<u>Year</u> <u>Uses</u> <u>Source</u>

1995 No Current Listing Cole Publications

3966 WARWICK

<u>Year</u> <u>Uses</u> <u>Source</u>

1995 Paul Gutierrez II Cole Publications
Rodney Araiza Cole Publications

WARWICK BLVD

3807 WARWICK BLVD

<u>Year</u>	<u>Uses</u>	<u>Source</u>
1990	Apartments	R. L. Polk Co.
	s Long Vergil E	R. L. Polk Co.
	s Vacant	R. L. Polk Co.
1985	Apartments	Jackson
	st FI Long Virgle E	Jackson
	d FI Hightower C Edger	Jackson
1980	Apartments	R. L. Polk Co., Publishers
	st FI Vacant	R. L. Polk Co., Publishers
	d Fl Vacant	R. L. Polk Co., Publishers
1975	Sumner Blanche Mrs	R. L. Polk Co.

<u>Year</u>	<u>Uses</u>	<u>Source</u>
1970	SUMMER BLANCHE MRS	R. L. Polk Co.
1966	LITTLETON EDWIN P	Jackson
1961	Littleton Edwin P	R. L. Polk Co.
	Barnhart Edw A	R. L. Polk Co.
1956	Llttleton Edwin P	R. L. Polk Co.
	Chinn Richd J	R. L. Polk Co.
1951	Elliott Anna Mrs	R. L. Polk Co.
	Norton O Glenn	R. L. Polk Co.
1945	Henry Minnie E Mrs	Gate City Directory Co.
	Trocon Florence K Mrs	Gate City Directory Co.
1940	Harris Leland L	Gate City Directory Co.
	Trocon Florence K Mrs	Gate City Directory Co.
1935	Deaver Daisy Mrs	Gate City Directory Co.
	Adams Sadie Mrs C S P	Gate City Directory Co.
1930	Rapp P John	Gate City Directory Co., Publishers
	Braun Carl L	Gate City Directory Co., Publishers
1925	Robt G Armstrong	Gate City Directory Co.
	Edw M Jolley	Gate City Directory Co.
1920	Harry L Ebert	Gate City Directory Co.
	Milton Welsh jr	Gate City Directory Co.

3809 WARWICK BLVD

<u>Year</u>	<u>Uses</u>	<u>Source</u>
1990	Apartments	R. L. Polk Co.
	n Vacant	R. L. Polk Co.
	n Chandler D	R. L. Polk Co.
	n Bogle Lynn	R. L. Polk Co.
1985	Gajewski Pat	Jackson
	Carpenter Chrystee	Jackson
	Apartments	Jackson
1980	d Fl Van Buskirk J	R. L. Polk Co., Publishers
	st Fl Sullivan Mark	R. L. Polk Co., Publishers
	Apartments	R. L. Polk Co., Publishers
1975	Shontz Imogene	R. L. Polk Co.
	Bedell Colleen	R. L. Polk Co.
1970	SHONTZ IMOGENE	R. L. Polk Co.
	CAMPO MARY M	R. L. Polk Co.
1966	CROWLEY EDNA M MRS	Jackson
	LESCHIN BERNICE MRS	Jackson

<u>Year</u>	<u>Uses</u>	Source
1961	Leschin Bernice Mrs	R. L. Polk Co.
	Crowley Edna Mi	R. L. Polk Co.
1956	Richter Versa	R. L. Polk Co.
	Smith Denta G Mrs	R. L. Polk Co.
1951	Miller Robt B	R. L. Polk Co.
	Hoch Ivan T	R. L. Polk Co.
1945	Miller Roy S	Gate City Directory Co.
1940	Foley Jas	Gate City Directory Co.
1935	OCallaghan Thos	Gate City Directory Co.
1930	OCallaghan Thos	Gate City Directory Co., Publishers
	Miller Betty Eliz	Gate City Directory Co., Publishers
1925	Tracy L Cockle	Gate City Directory Co.
	Thos OCallaghan	Gate City Directory Co.
1920	Henry A Herndon	Gate City Directory Co.
	Justin E Ross	Gate City Directory Co.

3810 WARWICK BLVD

<u>Year</u>	<u>Uses</u>	Source
2006	Michael B Shirk	Cole Information Services
	M B Shirk	Cole Information Services
	Mary Jo Shirk	Cole Information Services
2000	Alvarson James L	R. L. Polk Co. Publishers
1980	La Porte Charles	R. L. Polk Co., Publishers
1975	Wheat Jack	R. L. Polk Co.
1970	LA PORTE CHARLES C	R. L. Polk Co.
1966	OLENDORY JACK	Jackson
1961	Gover Anna E Mrs	R. L. Polk Co.
1956	Relger Effie Mrs	R. L. Polk Co.
1951	Wornall Frank C	R. L. Polk Co.
1945	Wornall Frank C	Gate City Directory Co.
1940	Wornall Frank C	Gate City Directory Co.
1935	Wornall Frank C	Gate City Directory Co.
1930	Wornall F C	Gate City Directory Co., Publishers
1925	Frank C Wornall	Gate City Directory Co.
1920	Frank C Wornall	Gate City Directory Co.
	Louis Hood	Gate City Directory Co.

3811 WARWICK BLVD

<u>Year</u>	<u>Uses</u>	<u>Source</u>
1990	Apartments	R. L. Polk Co.
	s Lyon Larry	R. L. Polk Co.
	s Rosenblath Michi Stanton	R. L. Polk Co.
	Vacant	R. L. Polk Co.
	Bsmt Vacant	R. L. Polk Co.
1985	Apartments	Jackson
	ITripp Karl	Jackson
	Lyon L K	Jackson
	BsmtWissman Debra	Jackson
1980	d FI Thomas Helen	R. L. Polk Co., Publishers
	Bsmt Wheeler Joseph A	R. L. Polk Co., Publishers
	Wood Robt H	R. L. Polk Co., Publishers
	Apartments	R. L. Polk Co., Publishers
1975	Pohlman A	R. L. Polk Co.
	Wood Robt H	R. L. Polk Co.
	Bsmt Thomas Helen	R. L. Polk Co.
1970	GITZEN EDW H	R. L. Polk Co.
	WHEELER JOSEPH A	R. L. Polk Co.
	BSMT VAN ENGEN JOHN C	R. L. Polk Co.
	BSMT VAN ENGEN JOHN C	R. L. Polk Co.
1966	GITZEN EDW H	Jackson
	WOOD ROBT H	Jackson
	BSMT CARPENTER RICHD	Jackson
1961	Gitzen Edw H	R. L. Polk Co.
	Wood Robt H	R. L. Polk Co.
	bsmt Divine Lawrence L	R. L. Polk Co.
1956	Klng L Robinson	R. L. Polk Co.
	bsmt Hemme Burdett	R. L. Polk Co.
1951	Kopelman Oscar	R. L. Polk Co.
	Moon Jack	R. L. Polk Co.
1945	Galitzky Boris	Gate City Directory Co.
	Hudler Mary E	Gate City Directory Co.
1940	OCallaghan Anne Mrs	Gate City Directory Co.
	Hudler Mary E	Gate City Directory Co.
1935	Urie John S	Gate City Directory Co.
	Mc Kissick Martha J Mrs	Gate City Directory Co.
1930	Harper Floyd W	Gate City Directory Co., Publishers

<u>Year</u>	<u>Uses</u>	<u>Source</u>
1930	Kitner Wilbur	Gate City Directory Co., Publishers
1925	Mary C Firth	Gate City Directory Co.
	Joseph C Liefetz	Gate City Directory Co.
1920	Lulu G Jones	Gate City Directory Co.
3814 WAF	RWICK BLVD	
<u>Year</u>	<u>Uses</u>	Source
2006	Angela J Zarger	Cole Information Services
	Angela J Zarger	Cole Information Services
2000	Kester Kurt F M	R. L. Polk Co. Publishers
	Pecina Cruz I+ A	R. L. Polk Co. Publishers
	Pecina Noe	R. L. Polk Co. Publishers
1990	Apartments	R. L. Polk Co.
	Pecina Ricardo J	R. L. Polk Co.
	Pecina Noe	R. L. Polk Co.
	Pecinia Crus	R. L. Polk Co.
1985	Apartments	Jackson
	Pecina Cruz	Jackson
	Bradley Dennis	Jackson
	Pecina Ricardo J	Jackson
1980	Apartments	R. L. Polk Co., Publishers
	st Fl Pecina Y	R. L. Polk Co., Publishers
1975	Olendorff Betty R Mrs	R. L. Polk Co.
1970	OLENDORFF BETTY R MRS	R. L. Polk Co.
1966	OLENDORFF BETTY R MRS S	Jackson
1961	Olendorff Betty R Mrs Si	R. L. Polk Co.
1956	Durham Ida J Mrs	R. L. Polk Co.
1951	Durham Ida J Mrs	R. L. Polk Co.
1945	Durham Ida J Mrs	Gate City Directory Co.
1940	Durham Ida J Mrs	Gate City Directory Co.
1935	Durham Ida J Mrs	Gate City Directory Co.
1930	Durham Ida J Mrs	Gate City Directory Co., Publishers
1925	Frank C Wornall	Gate City Directory Co.
1920	Wm A Durham	Gate City Directory Co.
3816 WARWICK BLVD		
<u>Year</u>	<u>Uses</u>	<u>Source</u>

1925

Wm A Durham

2870407-30 Page 75

Gate City Directory Co.

3817 WARWICK BLVD

<u>Year</u>	<u>Uses</u>	Source
1985	Collings Howard L	Jackson
1980	Ellis R	R. L. Polk Co., Publishers
1975	Vogt Arth C	R. L. Polk Co.
1970	HOWELL LINDA	R. L. Polk Co.
1966	BRATCHER HERSHELL V	Jackson
1961	Kordes Ernestine Mrs A	R. L. Polk Co.
1956	Kordes Ernestine	R. L. Polk Co.
1951	Fields Hilda R Mrs	R. L. Polk Co.
1945	Groves Hannah W Mrs	Gate City Directory Co.
1940	Jenkins Mialcolm G	Gate City Directory Co.
	Hamilton Gussie Mrs nurse	Gate City Directory Co.
1935	Wheeler Robt W	Gate City Directory Co.
1930	Graham Harry V	Gate City Directory Co., Publishers
1925	Elam C Hersh	Gate City Directory Co.
1920	Robt S Coffman	Gate City Directory Co.

3818 WARWICK BLVD

<u>Year</u>	<u>Uses</u>	<u>Source</u>
2006	Elizabeth Hale	Cole Information Services
	SAI Sinthusy	Cole Information Services
	Anthony Strozier	Cole Information Services
2000	1 3 Not Verified 3 Apts	R. L. Polk Co. Publishers
1990	Apartments	R. L. Polk Co.
	Qandil Frank	R. L. Polk Co.
	Qualla Mustefha	R. L. Polk Co.
	Nithsinthousy Vieng	R. L. Polk Co.
	Clark	R. L. Polk Co.
	Vacant	R. L. Polk Co.
	Vacant	R. L. Polk Co.
1985	Apartments	Jackson
	lWilbern Kip	Jackson
	Somdy Somluck	Jackson
	Gandil Farhrl	Jackson
	Lewis M	Jackson
	Stockton Wm K	Jackson
	Freitag Trudy	Jackson
	Harper C J	Jackson
	Ellis R	Jackson

<u>Year</u>	<u>Uses</u>	<u>Source</u>
1985	Stockton Della	Jackson
	Hanebuth Sandy D	Jackson
1980	Smith C I M	R. L. Polk Co., Publishers
	Hayden Jim	R. L. Polk Co., Publishers
	Apartments	R. L. Polk Co., Publishers
	Smith Pam M	R. L. Polk Co., Publishers
	Walker Jim	R. L. Polk Co., Publishers
1975	Apartments	R. L. Polk Co.
	Vacant	R. L. Polk Co.
	Smith R	R. L. Polk Co.
	Main K	R. L. Polk Co.
	Vacant	R. L. Polk Co.
1970	APARTMENTS	R. L. Polk Co.
	CALHOUN JOHN	R. L. Polk Co.
	TOMASYZAK W	R. L. Polk Co.
	MANHART DON	R. L. Polk Co.
	TAFT WM H	R. L. Polk Co.
1966	NO RETURN	Jackson
1961	Brown Marion	R. L. Polk Co.
	Wilson Ervil L S	R. L. Polk Co.
1956	Wilson ErvII L	R. L. Polk Co.
1951	No return	R. L. Polk Co.
1945	Pollard Mary F Mrs	Gate City Directory Co.
1940	Pollard Mary F Mrs	Gate City Directory Co.
1935	Pollard Mary F Mrs a	Gate City Directory Co.
	Slade Kemmie B Mrs	Gate City Directory Co.
1930	Pollard Mary F Mrs	Gate City Directory Co., Publishers
	Tillery Dora nurse	Gate City Directory Co., Publishers
	Edmonds Anna Mrs	Gate City Directory Co., Publishers
	Summerfield Chas jan	Gate City Directory Co., Publishers
1925	Joseph E Martin	Gate City Directory Co.
	Mary F Pollard	Gate City Directory Co.
	Geo F MacGregor	Gate City Directory Co.
1920	John M Pollard	Gate City Directory Co.

3819 WARWICK BLVD

<u>Year</u>	<u>Uses</u>	<u>Source</u>
1990	Apartments	R. L. Polk Co.
	Berry G	R. L. Polk Co.

<u>Year</u>	<u>Uses</u>	Source
1990	Vacant	R. L. Polk Co.
	Pauley	R. L. Polk Co.
	Edwards	R. L. Polk Co.
	Sims P	R. L. Polk Co.
	Vacant	R. L. Polk Co.
1975	Parker Larry	R. L. Polk Co.
1970	STOVER JUDY	R. L. Polk Co.
1966	SMISHEK JAMES A	Jackson
	NO RETURN	Jackson
1961	Schaefer Irene E Mrs	R. L. Polk Co.
	Owens Mary E Mrs	R. L. Polk Co.
	Terrell Kenneth R	R. L. Polk Co.
	Schaefer Irene E	R. L. Polk Co.
1956	Johnson Eug G	R. L. Polk Co.
	Gllchrist Louis P	R. L. Polk Co.
	Kordes Myron G	R. L. Polk Co.
	Stephens Jas A	R. L. Polk Co.
1951	Kerns H D	R. L. Polk Co.
	Pudih Carl	R. L. Polk Co.
	Horstman Cordes	R. L. Polk Co.
	Finders E W	R. L. Polk Co.
1945	Burke John J	Gate City Directory Co.
	Morehead A Harold	Gate City Directory Co.
	Groves Frank Mrs	Gate City Directory Co.
	Austin Jas janitor	Gate City Directory Co.
1940	Burke John J	Gate City Directory Co.
	Morehead A Harold	Gate City Directory Co.
	bsmt Austin Jas janitor	Gate City Directory Co.
	Golden John H	Gate City Directory Co.
1935	Moss Nora L Mrs mus	Gate City Directory Co.
	Morehead Ashburn H	Gate City Directory Co.
1930	Davey Floyd D	Gate City Directory Co., Publishers
1925	John L Harrington	Gate City Directory Co.

3820 WARWICK BLVD

<u>Year</u>	<u>Uses</u>	<u>Source</u>
2000	Tehrani Kamran	R. L. Polk Co. Publishers
1990	Apartments	R. L. Polk Co.
	Vacant	R. L. Polk Co.

<u>Year</u>	<u>Uses</u>	<u>Source</u>
1990	Vacant	R. L. Polk Co.
	Vacant	R. L. Polk Co.
	Vacant	R. L. Polk Co.
	Vacant	R. L. Polk Co.
	Vacant	R. L. Polk Co.
1985	Apartments	Jackson
1980	No Return	R. L. Polk Co., Publishers
1975	Anderson Eva Mrs	R. L. Polk Co.
	Swayne Marlyn	R. L. Polk Co.
1970	ANDERSON EVA MRS	R. L. Polk Co.
1966	ANDERSON EVA MRS	Jackson
1961	King Hazel	R. L. Polk Co.
1956	Ravell Earl C	R. L. Polk Co.
	Minnick Ray B	R. L. Polk Co.
1951	Harrison J K	R. L. Polk Co.
1945	McCarty Mary L Mrs	Gate City Directory Co.
1940	Mc Carty Mary L Mrs	Gate City Directory Co.
1935	Mc Carty Mary A Mrs	Gate City Directory Co.
1930	McCarty R J	Gate City Directory Co., Publishers
1925	Richd J McCarty	Gate City Directory Co.
1920	Richard J Mc Carty	Gate City Directory Co.

3821 WARWICK BLVD

<u>Year</u>	<u>Uses</u>	<u>Source</u>
1990	Apartments	R. L. Polk Co.
	Kuchenmeister Karl E	R. L. Polk Co.
	Balsly Geo	R. L. Polk Co.
	Acton R	R. L. Polk Co.
	Kuchenmeister Carla K	R. L. Polk Co.
	Eckert Wm B Jr	R. L. Polk Co.
1985	Apartments	Jackson
	st FITehrani Massoud	Jackson
	d FIDehghani Hamid K	Jackson
	Kuchenmeister Karl E	Jackson
	Jones Jas C	Jackson
	Kuchenmeister Karla K	Jackson
	Beckley Herb	Jackson
	Eckert Wm B Jr	Jackson
1980	Personal Financial Services	R. L. Polk Co., Publishers

<u>Year</u>	<u>Uses</u>	Source
1980	Kuchenmeister Karl E	R. L. Polk Co., Publishers
	Kuchenmeister Karla K	R. L. Polk Co., Publishers
1975	Kuchenmeister Karl E	R. L. Polk Co.
	Kuchenmeister Karla K	R. L. Polk Co.
	Bsmt Eckert Wm	R. L. Polk Co.
	2d fl Utz Anna	R. L. Polk Co.
1970	KARLS TOWEL SUPPLY	R. L. Polk Co.
	KUCHENMEISTER KARLA K	R. L. Polk Co.
	BSMT VACANT	R. L. Polk Co.
	KUCHENMEISTER KARL E	R. L. Polk Co.
1966	KUCHENMEISTER KARL E	Jackson
	MC DONALD MICHAEL P	Jackson
	WOODWARD MARVIN	Jackson
	HOPE LAWRENCE	Jackson
	BSMT VACANT	Jackson
1961	Kuchenmeister Karl E	R. L. Polk Co.
	Fowler W H	R. L. Polk Co.
	Vargo Ronald G	R. L. Polk Co.
	bsmt Hinrichs Minnie A Mrs VA!	R. L. Polk Co.
1956	bsmt Markley Stella	R. L. Polk Co.
	Kuchenmeister Karl E a	R. L. Polk Co.
	Barrett Harold D	R. L. Polk Co.
	Fowler Jas E	R. L. Polk Co.
1951	Kuchenmeister Karl E	R. L. Polk Co.
	Mosbacher Doris Mrs	R. L. Polk Co.
1945	Mosbacher Frank	Gate City Directory Co.
	Ellis Edna J Mrs	Gate City Directory Co.
	Hine Ethel J	Gate City Directory Co.
1940	Hine Ethel J Mrs	Gate City Directory Co.
	Fischbein Julius	Gate City Directory Co.
	Fischbein Charlotte E	Gate City Directory Co.
	bsmt Holloway Namon janitor	Gate City Directory Co.
1935	Hine Ethel Mrs	Gate City Directory Co.
	Mc Kay Wm H	Gate City Directory Co.
	Mc Kay Wm H	Gate City Directory Co.
1930	Williams Frank jan	Gate City Directory Co., Publishers
	Callaway Ralph D	Gate City Directory Co., Publishers
	Hockaday Grace Mrs	Gate City Directory Co., Publishers

<u>Year</u>	<u>Uses</u>	<u>Source</u>
1925	Walton H Holmes jr	Gate City Directory Co.
	Harold D Copeland	Gate City Directory Co.
	Chester Newman	Gate City Directory Co.
1920	Clinton D Cockrill	Gate City Directory Co.
	George B Langan	Gate City Directory Co.
	Mary S Blue	Gate City Directory Co.

3823 WARWICK BLVD

<u>Year</u>	<u>Uses</u>	<u>Source</u>
1980	Vacant	R. L. Polk Co., Publishers
1961	Holt Lelia A	R. L. Polk Co.
	Foster LJoy	R. L. Polk Co.
1956	Holt Lelia A	R. L. Polk Co.
1951	Reichart Fred	R. L. Polk Co.
1945	Vacant	Gate City Directory Co.
1940	Hazard Roderick K	Gate City Directory Co.
	King Howard M	Gate City Directory Co.
	Killick Arth F	Gate City Directory Co.

3824 WARWICK BLVD

<u>Year</u>	<u>Uses</u>	<u>Source</u>
2006	Apartments	Cole Information Services
	C Allen	Cole Information Services
	Neal Allen	Cole Information Services
	G Billings	Cole Information Services
	H Farr	Cole Information Services
	Dewayne K Isaiah	Cole Information Services
	Elijah Murray	Cole Information Services
	Nina Porsch	Cole Information Services
	Cathy Sandy	Cole Information Services
	L Singleton	Cole Information Services
	Phillip Smee	Cole Information Services
	Edward Venable	Cole Information Services
	Ronald Lee Wilson	Cole Information Services
2000	Holmes Patrick K M	R. L. Polk Co. Publishers
	Not Verified	R. L. Polk Co. Publishers
	Coleman Joyce	R. L. Polk Co. Publishers
	Drew Stanley	R. L. Polk Co. Publishers
	Forbush Herbert	R. L. Polk Co. Publishers

<u>Year</u>	<u>Uses</u>	<u>Source</u>
2000	Gross Michael	R. L. Polk Co. Publishers
	Harrell Geraldine	R. L. Polk Co. Publishers
	Hughey R M	R. L. Polk Co. Publishers
	Neely Rachel	R. L. Polk Co. Publishers
	1 5 Not Verified 3 Apts	R. L. Polk Co. Publishers
	1 5 Not Verified 3 Apts	R. L. Polk Co. Publishers
1990	Apartments	R. L. Polk Co.
	Gray Robt	R. L. Polk Co.
	Pratt Georgia	R. L. Polk Co.
	Rich Jas	R. L. Polk Co.
	West Richd	R. L. Polk Co.
	Roble Mark	R. L. Polk Co.
	Pickett Vio	R. L. Polk Co.
	Price S K	R. L. Polk Co.
	Harp Jas	R. L. Polk Co.
	Judy L S	R. L. Polk Co.
	Kenagy Jerilyn	R. L. Polk Co.
	Suzuki	R. L. Polk Co.
	Black Stephanie	R. L. Polk Co.
	Bsmt Mgmt Ofc	R. L. Polk Co.
1985	Apartments	Jackson
	Howard Eileen	Jackson
	Byrd Charles	Jackson
	Bondoc Nicole	Jackson
	Devore Ann	Jackson
	Davenport Claralene	Jackson
	Greyer R	Jackson
	Schleicher Robt	Jackson
	Vacant	Jackson
	Joice Richd P	Jackson
	Jones L D	Jackson
	Vacant	Jackson
	Vacant	Jackson
	Mc Carthy Kimberly J	Jackson
	Jackson David	Jackson
	Hupperts M C	Jackson
4000	Clow Robt E	Jackson
1980	Apartments	R. L. Polk Co., Publishers

<u>Year</u>	<u>Uses</u>	<u>Source</u>
1980	Green Kenneth M	R. L. Polk Co., Publishers
	Holker Gertrude N	R. L. Polk Co., Publishers
	Troia K J	R. L. Polk Co., Publishers
	Lara J	R. L. Polk Co., Publishers
	Hassett Patk F	R. L. Polk Co., Publishers
	Hurd Kevin P	R. L. Polk Co., Publishers
	Barton Richd	R. L. Polk Co., Publishers
	Noble Karen S	R. L. Polk Co., Publishers
	Reese L C	R. L. Polk Co., Publishers
	Weir John W	R. L. Polk Co., Publishers
	Campbell M	R. L. Polk Co., Publishers
	Hellen M	R. L. Polk Co., Publishers
	Hirschbiegel D L	R. L. Polk Co., Publishers
	Mc Donald Jane L	R. L. Polk Co., Publishers
	Lichti Loren L	R. L. Polk Co., Publishers
1975	Apartments	R. L. Polk Co.
	Adler James R	R. L. Polk Co.
	Holker Gertrude N	R. L. Polk Co.
	Farber A C	R. L. Polk Co.
	Beckman Edw	R. L. Polk Co.
	Frogge Wm	R. L. Polk Co.
	Bowen Julie G	R. L. Polk Co.
	Varce N	R. L. Polk Co.
	King J	R. L. Polk Co.
	Reese Louise C Mrs	R. L. Polk Co.
	Ansley Y	R. L. Polk Co.
	Adams K	R. L. Polk Co.
	Vacant	R. L. Polk Co.
1970	SCHMIDT RICHO	R. L. Polk Co.
	LLOYD ALICE	R. L. Polk Co.
	HOMACAHER HERBERT H	R. L. Polk Co.
	NAEGELE RUTH M	R. L. Polk Co.
	MANN FLORENCE B	R. L. Polk Co.
	REESE L	R. L. Polk Co.
	FOWKES CONSTANCE M	R. L. Polk Co.
	CROUTHEIR	R. L. Polk Co.
	RUSSEL EVA A MRS	R. L. Polk Co.
	APARTMENTS	R. L. Polk Co.

<u>Year</u>	<u>Uses</u>	Source
1970	ANDERSON B J	R. L. Polk Co.
	HOLKER GERTRUDE N	R. L. Polk Co.
	MC CARTHY K	R. L. Polk Co.
1961	Apartments	R. L. Polk Co.
	A Schuler Carl it HAI A	R. L. Polk Co.
	Elwell Ed:th IR Airs	R. L. Polk Co.
	Holker Gertrude N	R. L. Polk Co.
	Mc Dowell Ada	R. L. Polk Co.
	Land Linda L	R. L. Polk Co.
	Ward Florita	R. L. Polk Co.
	Henning Anna	R. L. Polk Co.
	Mc Glothlin Betty	R. L. Polk Co.
	Mann Florence	R. L. Polk Co.
	Taylor Lulu	R. L. Polk Co.
	Dickcrson Alice J	R. L. Polk Co.
	Burton Edith	R. L. Polk Co.
	lilo Dorothy	R. L. Polk Co.
1956	Apartments	R. L. Polk Co.
	Howard G P Mrs	R. L. Polk Co.
	Jullen Berry	R. L. Polk Co.
	Norcroff Richd Q	R. L. Polk Co.
	Martin Gese R	R. L. Polk Co.
	Buehanan Robt	R. L. Polk Co.
	Hennlg Anna M Mrs	R. L. Polk Co.
	Mc 1 Gothlin Betty	R. L. Polk Co.
	Vacant	R. L. Polk Co.
	Johnson Andrew	R. L. Polk Co.
	Holthaus Robt J	R. L. Polk Co.
	Hays Barbara Mrs	R. L. Polk Co.
	Botteron Lawrence U	R. L. Polk Co.
	bsmt Simpson Lois	R. L. Polk Co.
	Fowler Jas E	R. L. Polk Co.
1951	Apartments	R. L. Polk Co.
	Vaughn Edw B	R. L. Polk Co.
	Shelton Myrtle Mrs	R. L. Polk Co.
	No return	R. L. Polk Co.
	Connor Leo M	R. L. Polk Co.
	Kappelman H Martin	R. L. Polk Co.

<u>Year</u>	<u>Uses</u>	<u>Source</u>
1951	Hennig Anna M	R. L. Polk Co.
	Mc Glothlin Betty	R. L. Polk Co.
	Swing David	R. L. Polk Co.
	No return	R. L. Polk Co.
	Maloney Mae S Mrs	R. L. Polk Co.
	Dodson Thelma	R. L. Polk Co.
	Maher Edna	R. L. Polk Co.
	bsmt Hood Wm jan	R. L. Polk Co.
	Mosbacher Doris Mrs	R. L. Polk Co.
1945	Apartments	Gate City Directory Co.
	Rees Marjorie	Gate City Directory Co.
	Young Lyle	Gate City Directory Co.
	Vaughn Edw B	Gate City Directory Co.
	Thomason Gertrude Mrs	Gate City Directory Co.
	Maher Edna	Gate City Directory Co.
	Wyckoff Clyde R	Gate City Directory Co.
	McGothlin Betty	Gate City Directory Co.
	Cooper Ray C	Gate City Directory Co.
	Gates Eldon F	Gate City Directory Co.
	Maloney Mae Mrs	Gate City Directory Co.
	Hankins E H	Gate City Directory Co.
	Merritt H Jos	Gate City Directory Co.
	Wimberly Geo	Gate City Directory Co.
	Wimberly Geo	Gate City Directory Co.
1940	Apartments	Gate City Directory Co.
	Greenamyer Glen T	Gate City Directory Co.
	Greenamyer Cary Jo Mrs	Gate City Directory Co.
	Threlkeld Berenice F Mrs	Gate City Directory Co.
	Hoyt Chas A	Gate City Directory Co.
	Mc Cutchan Perry A	Gate City Directory Co.
	Little C M	Gate City Directory Co.
	Simpson W R	Gate City Directory Co.
	Mc Gothlin Betty	Gate City Directory Co.
	Reed Danl	Gate City Directory Co.
	Jackson Teresa	Gate City Directory Co.
	Gotshall Lillian N	Gate City Directory Co.
	Taylor Clarence	Gate City Directory Co.
	ODell Gregory	Gate City Directory Co.

<u>Year</u>	<u>Uses</u>	<u>Source</u>
1940	bsmt Sneed Alf janitor	Gate City Directory Co.
	Greenamyer Cary Jo Mrs	Gate City Directory Co.
1930	Apartments	Gate City Directory Co., Publishers
	Fitzmaurice Edmond J	Gate City Directory Co., Publishers
	Hillix W C	Gate City Directory Co., Publishers
	Rusk Glen W	Gate City Directory Co., Publishers
	Hunter Roma	Gate City Directory Co., Publishers
	Price Bernard A	Gate City Directory Co., Publishers
	Phillips Frank L	Gate City Directory Co., Publishers
	Carlson Oscar	Gate City Directory Co., Publishers
	Vacant	Gate City Directory Co., Publishers
	Meek Harold A	Gate City Directory Co., Publishers
	Thornton Henry C	Gate City Directory Co., Publishers
	Owen Robt S	Gate City Directory Co., Publishers
	Fraser John A jr	Gate City Directory Co., Publishers
1925	Frank L Kemerling	Gate City Directory Co.
	Louis E Niehouse	Gate City Directory Co.
	Flora Crowell	Gate City Directory Co.
	Abe Polskey	Gate City Directory Co.
	Harvey Hess contr	Gate City Directory Co.
	Walter D Johnson	Gate City Directory Co.
	Ralph E Hoyt	Gate City Directory Co.
	Fred Fisby	Gate City Directory Co.
	Hugh Wallace	Gate City Directory Co.
	Jennie Perkins	Gate City Directory Co.
	Wm Cannon	Gate City Directory Co.
	Bessie Hoyt	Gate City Directory Co.
	M A Molitor	Gate City Directory Co.
	Bess McDaniel	Gate City Directory Co.

3825 WARWICK BLVD

<u>Year</u>	<u>Uses</u>	<u>Source</u>
1990	Apartments	R. L. Polk Co.
	Vacant	R. L. Polk Co.
	Johnson John	R. L. Polk Co.
	Gillham Kyle	R. L. Polk Co.
	Wilson Nid	R. L. Polk Co.
1970	VACANT	R. L. Polk Co.
1966	CERVANTES JOSE WEI II O	Jackson

<u>Year</u>	<u>Uses</u>	<u>Source</u>
1961	Lockwood Finan B S	R. L. Polk Co.
1956	Lockwood Einar B t	R. L. Polk Co.
1951	Lockwood Einar B	R. L. Polk Co.
1945	Lockwood Einar	Gate City Directory Co.
1940	Vacant	Gate City Directory Co.
1935	Burke John J	Gate City Directory Co.
1930	Burke J J	Gate City Directory Co., Publishers
1925	John J Burke	Gate City Directory Co.
	Edw P Heller	Gate City Directory Co.
1920	John J Burke	Gate City Directory Co.
	Alice Hastings	Gate City Directory Co.

3826 WARWICK BLVD

<u>Year</u>	<u>Uses</u>	Source
2006	Apartments	Cole Information Services
	Katherine E Evans	Cole Information Services
	Nick Evans	Cole Information Services
	Sara Messina	Cole Information Services
	Callie Nguyen	Cole Information Services
	N Teachey	Cole Information Services
	Vinnie M Webber	Cole Information Services
2000	Horman Brian	R. L. Polk Co. Publishers
	Not Verified	R. L. Polk Co. Publishers
	Nicola! Katherine M	R. L. Polk Co. Publishers
1990	Apartments	R. L. Polk Co.
	st FI Vacant	R. L. Polk Co.
	d Fl Vacant	R. L. Polk Co.
	d FI Vacant	R. L. Polk Co.
1985	Apartments	Jackson
	st FIPaulson Richd	Jackson
	d FITomek Pat	Jackson
	d FIStitt Adul	Jackson
1980	st FI Burt Dudley	R. L. Polk Co., Publishers
	Vacant	R. L. Polk Co., Publishers
	d Fl Vacant	R. L. Polk Co., Publishers
	Apartments	R. L. Polk Co., Publishers
1975	Fines Dave	R. L. Polk Co.
1970	MILTON GILBERT	R. L. Polk Co.
1961	Milton Gilbert	R. L. Polk Co.

<u>Year</u>	<u>Uses</u>	<u>Source</u>
1956	Banta Maude M Mrs	R. L. Polk Co.
1951	Milton Gilbert A a	R. L. Polk Co.
1945	Milton Gilbert A	Gate City Directory Co.
1940	Milton Gilbert A	Gate City Directory Co.
1930	Milton T A	Gate City Directory Co., Publishers
1925	Turner A Milton	Gate City Directory Co.
1920	Simon M Barnet	Gate City Directory Co.

3828 WARWICK BLVD

<u>Year</u>	<u>Uses</u>	Source
2006	Duke Howze Jr	Cole Information Services
	William Duke Howze Jr	Cole Information Services
2000	Nichols Richard A	R. L. Polk Co. Publishers
	ACTORS CRAFT STUDIO	R. L. Polk Co. Publishers
	schs edcti svcs	R. L. Polk Co. Publishers
	Rome Eugene M	R. L. Polk Co. Publishers
1990	Aprtments	R. L. Polk Co.
	1st Fl May Raefel	R. L. Polk Co.
	2nd Fl Nichols Richd A	R. L. Polk Co.
	3d Vacant	R. L. Polk Co.
1985	Apartments	Jackson
	st Fl May Raefel	Jackson
	d FI Troxel Allen L	Jackson
	st Fl Brooks	Jackson
	d FIKinnison S M	Jackson
	d FPHiggins	Jackson
1975	Hale Phillip	R. L. Polk Co.
1970	HAYS SAML P	R. L. Polk Co.
1961	Neet Janice L	R. L. Polk Co.
1956	Warriner Robt L pntr	R. L. Polk Co.
1951	Hofmann Ottokar	R. L. Polk Co.
1945	Pitzer Jas L	Gate City Directory Co.
1940	Crump R Traevelin	Gate City Directory Co.
	Herrmann Chas R	Gate City Directory Co.
1935	Dunn Louise M Mrs	Gate City Directory Co.
1930	Dunn Louise M	Gate City Directory Co., Publishers
	Reamer Arth M	Gate City Directory Co., Publishers
1925	Gus F Werner	Gate City Directory Co.
1920	James S Lapsley	Gate City Directory Co.

3830 WARWICK BLVD

<u>Year</u>	<u>Uses</u>	Source
2006	Apartments	Cole Information Services
	Irene Cardena	Cole Information Services
	Irene Cardenaslopez	Cole Information Services
	L Frank	Cole Information Services
	Joseph Hammers	Cole Information Services
	Marilyn Johnson	Cole Information Services
	Francisco S Meri	Cole Information Services
	S Meri	Cole Information Services
	G Opal Mustion	Cole Information Services
2000	Soto Tomas A	R. L. Polk Co. Publishers
	Not Verified	R. L. Polk Co. Publishers
	Soto Carmello B 2 M	R. L. Polk Co. Publishers
	iz Alejandria	R. L. Polk Co. Publishers
	Valdez Alexander & Nora	R. L. Polk Co. Publishers
	Not Verified	R. L. Polk Co. Publishers
1990	Apartments	R. L. Polk Co.
	st FI Brooks Don C	R. L. Polk Co.
	d Fl Costa Robert	R. L. Polk Co.
	d Fl Baker Judie	R. L. Polk Co.
	Bsmt Stephens	R. L. Polk Co.
1975	Syvinski Dave	R. L. Polk Co.
	Puscheck John	R. L. Polk Co.
1970	DAU BRESSE HENRY	R. L. Polk Co.
	BROWNING VICKI	R. L. Polk Co.
1961	Hohman Stan Ft	R. L. Polk Co.
1956	Houser Eddie R	R. L. Polk Co.
1951	Houser Eddie	R. L. Polk Co.
1945	Crotty Wm	Gate City Directory Co.
1940	Estes Shirley C chiropractor	Gate City Directory Co.
1935	Hahn Gus W	Gate City Directory Co.
1930	Fink Leroy W	Gate City Directory Co., Publishers
1925	Gus W Hahn	Gate City Directory Co.
1920	Tracy L Cockle	Gate City Directory Co.

3832 WARWICK BLVD

<u>Year</u>	<u>Uses</u>	<u>Source</u>
2006	Car Detailing	Cole Information Services
	Midtown Signs	Cole Information Services

<u>Year</u>	<u>Uses</u>	<u>Source</u>
1980	Adkins Service Center auto repr	R. L. Polk Co., Publishers
1961	Roller Tire & Brake Service gas sta	R. L. Polk Co.
1956	Service gas sta	R. L. Polk Co.
	Roller Tire & Brake	R. L. Polk Co.
1951	Service	R. L. Polk Co.
	Roller Tire & Brake	R. L. Polk Co.
1945	Rollis Gaylord G fill sta	Gate City Directory Co.
1940	Skelly Oil Co fill sta	Gate City Directory Co.
1935	Skelly Oil Co fill sta	Gate City Directory Co.
1930	Thompson A J	Gate City Directory Co., Publishers
1925	Augutus J Thompson	Gate City Directory Co.
1920	Augustus J Thompson	Gate City Directory Co.

3833 WARWICK BLVD

<u>Year</u>	<u>Uses</u>	<u>Source</u>
1930	Longan Geo B School	Gate City Directory Co., Publishers

3836 WARWICK BLVD

<u>Year</u>	<u>Uses</u>	<u>Source</u>
1925	Kausas City Telephone Co	Gate City Directory Co.
1920	and 39th Geo B Langan School	Gate City Directory Co.
	Kansas City Home Telephone	Gate City Directory Co.

3840 WARWICK BLVD

<u>Year</u>	<u>Uses</u>	Source
2006	Tikis Car Detailing	Cole Information Services

3900 WARWICK BLVD

<u>Year</u>	<u>Uses</u>	<u>Source</u>
1920	Bernard Hamilton	Gate City Directory Co.

3901 WARWICK BLVD

<u>Year</u>	<u>Uses</u>	<u>Source</u>
1990	Culp Anna L Mrs	R. L. Polk Co.
1985	Culp Raymond S	Jackson
1980	Culp Raymond S	R. L. Polk Co., Publishers
1975	Culp Raymond S	R. L. Polk Co.
1970	CVLP RAYMOND S	R. L. Polk Co.
1966	CULP RAYMOND S S	Jackson
1961	Cu Ip Raymond S	R. L. Polk Co.

<u>Year</u>	<u>Uses</u>	<u>Source</u>
1951	Culp Raymond S	R. L. Polk Co.
	printer	R. L. Polk Co.
1945	Brewer Isaac E	Gate City Directory Co.
1940	Moran Billy School of	Gate City Directory Co.
	Commercial Art	Gate City Directory Co.
	Moran Billy	Gate City Directory Co.
1935	Litchfield Lena Mrs	Gate City Directory Co.
	chiropractor	Gate City Directory Co.
1930	Gove Louis C	Gate City Directory Co., Publishers
1925	Chas P Bryant	Gate City Directory Co.
1920	Henry T Brace	Gate City Directory Co.
	Chas P Bryant	Gate City Directory Co.

3903 WARWICK BLVD

<u>Year</u>	<u>Uses</u>	<u>Source</u>
1990	Yost Donna Mrs	R. L. Polk Co.
1985	Barrett Mich M	Jackson
1980	Vacant	R. L. Polk Co., Publishers
1975	Ussaly Antonio	R. L. Polk Co.
1970	VACANT	R. L. Polk Co.
1966	FINLEY MARJORIE	Jackson
1961	Fnley Alarjorie	R. L. Polk Co.
1956	Hennen Lynn	R. L. Polk Co.
1951	Maze Maurice E	R. L. Polk Co.
1945	Rownd Greta C Mrs	Gate City Directory Co.
1940	Keith Robt S	Gate City Directory Co.
1935	Mc Clain Bryson L	Gate City Directory Co.
1930	McClain B L	Gate City Directory Co., Publishers
1925	Helen M Ferrell	Gate City Directory Co.
	Bryson L McClain	Gate City Directory Co.
1920	Mary Nolan	Gate City Directory Co.

3904 WARWICK BLVD

<u>Year</u>	<u>Uses</u>	<u>Source</u>
1945	Tompkins Clude S	Gate City Directory Co.
1940	Gorham Floyd L	Gate City Directory Co.
1935	Braun Carl L	Gate City Directory Co.
1930	Highnote Minnie Mrs	Gate City Directory Co., Publishers
1925	John P Prescott	Gate City Directory Co.

<u>Year</u>	<u>Uses</u>	<u>Source</u>
1920	John P Prescott	Gate City Directory Co.

3905 WARWICK BLVD

<u>Year</u>	<u>Uses</u>	Source
1990	Floors	R. L. Polk Co.
	st FI Humphrey Dorothy	R. L. Polk Co.
	nd Fl Bolin Walter	R. L. Polk Co.
1985	Humphrey Dorothy	Jackson
	ISchmitz Guy T	Jackson
1980	Rathlisberger Emma	R. L. Polk Co., Publishers
	Hiumphrey Dorothy	R. L. Polk Co., Publishers
	Barber Ernest	R. L. Polk Co., Publishers
	Mc Daniel Thos	R. L. Polk Co., Publishers
1975	Larson Elaine	R. L. Polk Co.
	Humphrey Dorothy	R. L. Polk Co.
1970	ROTHLISBERGER EMMA MRS	R. L. Polk Co.
1966	ROTHLISBERGER EMMA MRS	Jackson
1961	Rothlisberger Emma Alrs	R. L. Polk Co.
1956	Rothllsberger Emma Mrs	R. L. Polk Co.
1951	Rothlisberger Emma Mrs	R. L. Polk Co.
1945	Hays Carl W	Gate City Directory Co.
1940	Hale Calvin L	Gate City Directory Co.
1935	Pendergrass Atticus A	Gate City Directory Co.
1930	Brown Albert C	Gate City Directory Co., Publishers
1925	Nathaniel Leonard	Gate City Directory Co.
1920	Leo Gallagher	Gate City Directory Co.

3906 WARWICK BLVD

<u>Year</u>	<u>Uses</u>	Source
1990	Vacant	R. L. Polk Co.
	Apartments	R. L. Polk Co.
	Luckey Kimberly	R. L. Polk Co.
	Humphrey S	R. L. Polk Co.
	Sanders	R. L. Polk Co.
1980	Vacant	R. L. Polk Co., Publishers
1975	Bolen Merlin	R. L. Polk Co.
1970	WINFREY JOHN P	R. L. Polk Co.
1966	WINFREY JOHN P S LO 9199	Jackson
1961	irif rev John P	R. L. Polk Co.

<u>Year</u>	<u>Uses</u>	<u>Source</u>
1956	Winfrey John P	R. L. Polk Co.
1951	Winfrey John P D	R. L. Polk Co.
1945	Harvey Nannie V Mrs	Gate City Directory Co.
1940	Harvey Nannie V Mrs	Gate City Directory Co.
1935	Harvey Nannie V Mrs	Gate City Directory Co.
1930	Harvey Nannie V Mrs	Gate City Directory Co., Publishers
	Middaugh Trean Mrs	Gate City Directory Co., Publishers
1925	Mrs Nannie V Harvey	Gate City Directory Co.
1920	Sherman Noggle	Gate City Directory Co.

3910 WARWICK BLVD

3310 WARWICK BEVD			
<u>Year</u>	<u>Uses</u>	<u>Source</u>	
1975	Kester Denny J	R. L. Polk Co.	
	Cornett Judy	R. L. Polk Co.	
1970	ZIMMER W L	R. L. Polk Co.	
	WOODS JAMES H	R. L. Polk Co.	
1966	BASORE ONIE P	Jackson	
	LEE LILLIAN F MRS	Jackson	
	MC LAUGHLIN L H	Jackson	
	WOODS JAMES H	Jackson	
1961	3910 12 Apartments	R. L. Polk Co.	
	Brown Maarie PL	R. L. Polk Co.	
	Hoban John	R. L. Polk Co.	
	Musich Dollie	R. L. Polk Co.	
	L e Lillian F Mrs PL	R. L. Polk Co.	
	Woods James H	R. L. Polk Co.	
1956	3910 12 Apartments	R. L. Polk Co.	
	Stover Donald A	R. L. Polk Co.	
	Williams Guy	R. L. Polk Co.	
	Van Dyke G W	R. L. Polk Co.	
	Meier Richd	R. L. Polk Co.	
	Jones Chas R	R. L. Polk Co.	
	Hiockaday Roy F	R. L. Polk Co.	
1951	3910 12 Doris Apartments	R. L. Polk Co.	
	Higgins Walter J	R. L. Polk Co.	
	Albright Delina B Mrs	R. L. Polk Co.	
	Morgan Isaac C	R. L. Polk Co.	
	Gearhart Beulah Mrs	R. L. Polk Co.	
1945	Doris Apartments	Gate City Directory Co.	

<u>Year</u>	<u>Uses</u>	<u>Source</u>
1945	Higgins Walter J	Gate City Directory Co.
	Albright Delina B Mrs	Gate City Directory Co.
	Gearhart Beulah Mrs	Gate City Directory Co.
1940	3910 12 Dioris Apts	Gate City Directory Co.
	Gearhart Beulah C Mrs	Gate City Directory Co.
	Holt Arle C	Gate City Directory Co.
	Higgins Walter J	Gate City Directory Co.
1935	3910 12 Doris Apts	Gate City Directory Co.
1930	Doris Apts	Gate City Directory Co., Publishers
	Pierce Geo H	Gate City Directory Co., Publishers
	Magill Ethel R	Gate City Directory Co., Publishers
	King Harry A	Gate City Directory Co., Publishers
1925	Doris Apts	Gate City Directory Co.
	David H Webber	Gate City Directory Co.
	Harry A King	Gate City Directory Co.
	J Shirley Conner	Gate City Directory Co.
1920	Mattle E Bowers	Gate City Directory Co.
	Virgil L Kerns	Gate City Directory Co.
	H L Stubbs dentist	Gate City Directory Co.
	3910 12 Doris Apartments	Gate City Directory Co.

3912 WARWICK BLVD

<u>Year</u>	<u>Uses</u>	<u>Source</u>
1975	Brotemarkle Mabel Mrs	R. L. Polk Co.
	Muirhead Debye	R. L. Polk Co.
	Karpinski Gary	R. L. Polk Co.
	No Return	R. L. Polk Co.
	No Return	R. L. Polk Co.
	Vacant	R. L. Polk Co.
	Vacant	R. L. Polk Co.
	No Return	R. L. Polk Co.
1970	BROTEMARKLE MABEL MRS	R. L. Polk Co.
	ZORN C IRENE MRS	R. L. Polk Co.
	GOODRICH CATH A	R. L. Polk Co.
	HAMMES J W	R. L. Polk Co.
	COOK BETTY MRS 753 27 S	R. L. Polk Co.
1966	BROTEMARKLE MABEL MRS	Jackson
	ROGERS LAURA E MRS	Jackson
	ZORN C IRENE	Jackson

<u>Year</u>	<u>Uses</u>	Source
1961	3910 12 Apartments	R. L. Polk Co.
	Zorn C Irene	R. L. Polk Co.
	Siman Mary PL	R. L. Polk Co.
	Brotemarkle Mabel Mrs	R. L. Polk Co.
	Rogers Chris	R. L. Polk Co.
	bsmt Richardson Geraldine Mrs	R. L. Polk Co.
1956	3910 12 Apartments	R. L. Polk Co.
	Zorn C Irene	R. L. Polk Co.
	Dotson Hubert L	R. L. Polk Co.
	Collins Edwn	R. L. Polk Co.
	Losey James E	R. L. Polk Co.
	bsmt Phillips Burell	R. L. Polk Co.
1951	3910 12 Doris Apartments	R. L. Polk Co.
	Shaw David H	R. L. Polk Co.
	Pierce Laura H Mrs	R. L. Polk Co.
	Stoll Victor E	R. L. Polk Co.
1945	Doris Apartments	Gate City Directory Co.
	Pierce Laura H Mrs	Gate City Directory Co.
	Morgan Isaac C	Gate City Directory Co.
1940	3910 12 Dioris Apts	Gate City Directory Co.
	Woods Louise Mrs	Gate City Directory Co.
	Pierce Laura H Mrs CSP	Gate City Directory Co.
	Morgan Isaac C	Gate City Directory Co.
	bsmt Abernathy Chas janitor	Gate City Directory Co.
1935	3910 12 Doris Apts	Gate City Directory Co.
	King Dollie T Mrs	Gate City Directory Co.
	Herron Mark W jr	Gate City Directory Co.
1930	Doris Apts	Gate City Directory Co., Publishers
	Pierce Laura H Mrs	Gate City Directory Co., Publishers
	Higinbotham Cath M Mrs	Gate City Directory Co., Publishers
	Miller Louis	Gate City Directory Co., Publishers
	Miller Robt H	Gate City Directory Co., Publishers
1925	Doris Apts	Gate City Directory Co.
	W C West phys	Gate City Directory Co.
	John J Higinbotham	Gate City Directory Co.
	Mrs Laura Pierce	Gate City Directory Co.
1920	3910 12 Doris Apartments	Gate City Directory Co.
	Robt Hyndman	Gate City Directory Co.

<u>Year</u>	<u>Uses</u>	<u>Source</u>
1920	Georgia Griffith	Gate City Directory Co.
	Rose Burkhead	Gate City Directory Co.

3914 WARWICK BLVD

<u>Year</u>	<u>Uses</u>	<u>Source</u>
2006	R L Johnson	Cole Information Services
	Michael A Shanaburg	Cole Information Services
2000	Johnson R L	R. L. Polk Co. Publishers
	Moore M	R. L. Polk Co. Publishers
1990	Vacant	R. L. Polk Co.
1985	Delgado Mary M	Jackson
1980	Steward Jesse	R. L. Polk Co., Publishers
	Johnson R C	R. L. Polk Co., Publishers
1975	Bottoms Earl	R. L. Polk Co.
	Ivie J	R. L. Polk Co.
1970	POWELL HLEN L MRS	R. L. Polk Co.
	EATON HOWARD E	R. L. Polk Co.
1966	POWELL HELEN L MRS	Jackson
	PARKINSON JAMES T	Jackson
1961	Powell Helen L Mrs	R. L. Polk Co.
1956	Park Robt E	R. L. Polk Co.
	Park Jas E	R. L. Polk Co.
1951	Park Robt E	R. L. Polk Co.
1945	Brazelton Jas A	Gate City Directory Co.
	Hagan Clifton C	Gate City Directory Co.
1940	Halley Myrtle E Mrs	Gate City Directory Co.
1935	Halley John H	Gate City Directory Co.
1930	Halley J H	Gate City Directory Co., Publishers
	Kuemmin Alf J	Gate City Directory Co., Publishers
1925	Lee E Clark	Gate City Directory Co.
	Arthur A Shafer	Gate City Directory Co.
1920	Arthur A Shafer	Gate City Directory Co.

3916 WARWICK BLVD

<u>Year</u>	<u>Uses</u>	<u>Source</u>
2006	Jerry F Cipolla	Cole Information Services
2000	Horn Wade E	R. L. Polk Co. Publishers
	1 Sherwin Judah M	R. L. Polk Co. Publishers
1990	nd FI Vacant	R. L. Polk Co.

<u>Year</u>	<u>Uses</u>	Source
1990	st FI No Return	R. L. Polk Co.
	Apartments	R. L. Polk Co.
1985	Lacey Jeff	Jackson
1980	Vonhausen Jan M	R. L. Polk Co., Publishers
1975	Taylor P	R. L. Polk Co.
	Mc Kinis Edw	R. L. Polk Co.
	Teener David	R. L. Polk Co.
1970	VACANT	R. L. Polk Co.
1966	MARFISE PATK	Jackson
1961	Richcreek T S B	R. L. Polk Co.
1956	Kane Jennie	R. L. Polk Co.
1951	No return	R. L. Polk Co.
1945	Hoy Chas T	Gate City Directory Co.
1940	Vacant	Gate City Directory Co.
1935	Vacant	Gate City Directory Co.
1930	Farnum Henry R	Gate City Directory Co., Publishers
1925	Henry A Farnum	Gate City Directory Co.
1920	Wm W Adams	Gate City Directory Co.

3917 WARWICK BLVD

<u>Year</u>	<u>Uses</u>	<u>Source</u>
1990	Bsmt Rutledge Mich	R. L. Polk Co.
	d FI Summerfield Paul	R. L. Polk Co.
	d FI Senior Lora	R. L. Polk Co.
	st Fl Rice W Sam	R. L. Polk Co.
	Apartments	R. L. Polk Co.
1985	BsmtDavis Donald	Jackson
	d FI Hanks Donna K	Jackson
	Rice W S	Jackson
1980	Rice W S	R. L. Polk Co., Publishers
1975	No Return	R. L. Polk Co.
	Rice Sam	R. L. Polk Co.
	Klingle John	R. L. Polk Co.
	Bsmt Phillips Fred	R. L. Polk Co.
1970	BSMT KELLER ROBT	R. L. Polk Co.
	SNEDDEN WAYNE	R. L. Polk Co.
	RICE SAM W	R. L. Polk Co.
1966	RICE SAM W	Jackson
	BSMT BARB EARL D	Jackson

<u>Year</u>	<u>Uses</u>	<u>Source</u>
1961	bsmt Barb Earl D	R. L. Polk Co.
	Ward Jerry	R. L. Polk Co.
	Thompson Bernice Mrs	R. L. Polk Co.
	Rice Wm S	R. L. Polk Co.
	Shepard David	R. L. Polk Co.
1956	bsmt Johnson Darrell	R. L. Polk Co.
	Gentry Peel K carp	R. L. Polk Co.
1951	Barr Jerry C	R. L. Polk Co.
	Harris Frank P	R. L. Polk Co.
1945	Barnes Orval W	Gate City Directory Co.
	Harris Frank P	Gate City Directory Co.
1940	Duncan Wm A	Gate City Directory Co.
1935	Noonan Kate Mrs	Gate City Directory Co.
1930	Strode J C	Gate City Directory Co., Publishers
1925	Mrs Belva Dormer	Gate City Directory Co.
	James C Strode	Gate City Directory Co.
1920	Hugh J Curran	Gate City Directory Co.

3918 WARWICK BLVD

<u>Year</u>	<u>Uses</u>	Source
2000	Christman A J	R. L. Polk Co. Publishers
1990	Banks Patrick J	R. L. Polk Co.
1985	Kline K A	Jackson
1980	Monroe Robt	R. L. Polk Co., Publishers
1975	Merchant Kathy	R. L. Polk Co.
1970	FROGLEY ETHEL	R. L. Polk Co.
1966	FROGLEY ETHEL	Jackson
1961	Frogley Ethel B	R. L. Polk Co.
1956	Frogley Anna	R. L. Polk Co.
1951	Frogley Anna	R. L. Polk Co.
1945	Frogley Anna	Gate City Directory Co.
1940	Round Greta C Mrs	Gate City Directory Co.
	Guhne Isabelle CSP	Gate City Directory Co.
1935	White Emma Mrs	Gate City Directory Co.
1930	Noonen Kate G Mrs	Gate City Directory Co., Publishers
1925	James S Reber	Gate City Directory Co.

3919 WARWICK BLVD

<u>Year</u>	<u>Uses</u>	<u>Source</u>
1990	Vacant	R. L. Polk Co.
	1st FI Vacant	R. L. Polk Co.
	2nd FI Vacant	R. L. Polk Co.
1985	Dewell	Jackson
1980	Greathouse A W	R. L. Polk Co., Publishers
1975	Mestdagh Brian	R. L. Polk Co.
	Shepard Sherry	R. L. Polk Co.
1970	SWQGER THOS J	R. L. Polk Co.
1966	JEWELL TOM E	Jackson
1961	Rains John C	R. L. Polk Co.
	Walton Vincent C B	R. L. Polk Co.
1956	Walton Vincent C	R. L. Polk Co.
1951	Clark Jos F	R. L. Polk Co.
1945	Clark Jos	Gate City Directory Co.
	Grant Charlotte Mrs	Gate City Directory Co.
1940	Clark Jos	Gate City Directory Co.
1935	Diemer Peter	Gate City Directory Co.
1930	Croysdale Fannie S	Gate City Directory Co., Publishers
1925	Effie M Wright	Gate City Directory Co.
1920	Chas F Connor	Gate City Directory Co.

3920 WARWICK BLVD

<u>Year</u>	<u>Uses</u>	<u>Source</u>
2006	Jessica Stone	Cole Information Services
2000	Not Verified	R. L. Polk Co. Publishers
1985	Moore K R	Jackson
1980	Vacant	R. L. Polk Co., Publishers
1975	Mcanany Kevin G	R. L. Polk Co.
1970	CHAMBERS T R	R. L. Polk Co.
1966	BUCKLEY BRYANT S	Jackson
1961	Vacant	R. L. Polk Co.
1956	Vacant	R. L. Polk Co.
1951	Vacant	R. L. Polk Co.
1945	DeHaven Geo	Gate City Directory Co.
1940	De Haven Geo	Gate City Directory Co.
1930	Vacant	Gate City Directory Co., Publishers
1925	Chas F Curry	Gate City Directory Co.

3921 WARWICK BLVD

2006 Richard Coward Cole Information Services Maura Coward Cole Information Services Cole Information Services Cole Information Services R. L. Polk Co. Publishers Ohison Michael G Sr 0+ A R. L. Polk Co. Publishers Dicus Kent T R. L. Polk Co. Publishers	
2000 Not Verified R. L. Polk Co. Publishers Ohison Michael G Sr 0+ A R. L. Polk Co. Publishers	
Ohison Michael G Sr 0+ A R. L. Polk Co. Publishers	
Cinesti iniciae. C el exyt	
Dicus Kent T R. L. Polk Co. Publishers	
1990 Townley James P III R. L. Polk Co.	
1985 Wood Michael C contractor Jackson	
1980 Henderson Rae R. L. Polk Co., Publishers	
1975 Henderson Roy C R. L. Polk Co.	
1970 HENDERSON ROY C R. L. Polk Co.	
1966 HENDERSON ROY C S Jackson	
1961 Henderson Roy C B R. L. Polk Co.	
1956 Alexander Robt W R. L. Polk Co.	
1951 Proffit D MO chiro R. L. Polk Co.	
1945 Bayliss John H Gate City Directory Co.	
1940 Bayliss John H Gate City Directory Co.	
1935 Diemer Peter G Gate City Directory Co.	
Bayliss John H Gate City Directory Co.	
1930 Primo Mary A Mrs Gate City Directory Co., Publisher	S
1925 Wm McMaster Gate City Directory Co.	
1920 William W Ford Gate City Directory Co.	

3923 WARWICK BLVD

<u>Year</u>	<u>Uses</u>	Source
2006	Aaron G Hoyt	Cole Information Services
2000	Jansen J	R. L. Polk Co. Publishers
	Kleier Paul E	R. L. Polk Co. Publishers
	Kieler Jana J	R. L. Polk Co. Publishers
	WARWICK BLVD	R. L. Polk Co. Publishers
	Walton Clint M	R. L. Polk Co. Publishers
	Not Verified	R. L. Polk Co. Publishers
1990	Apartments	R. L. Polk Co.
	Stone Steven	R. L. Polk Co.
	Vacant	R. L. Polk Co.
	No Return	R. L. Polk Co.
1985	Apartments	Jackson
	I0Bryan P	Jackson
	Snyder Nicolay J	Jackson

<u>Year</u>	<u>Uses</u>	<u>Source</u>
1985	Jenkins Martha E	Jackson
	Vacant	Jackson
1980	Apartments	R. L. Polk Co., Publishers
	Vacant	R. L. Polk Co., Publishers
	Davison Kathy	R. L. Polk Co., Publishers
	Jenkins Martha E	R. L. Polk Co., Publishers
	Vacant	R. L. Polk Co., Publishers
1975	Apartments	R. L. Polk Co.
	Vacant	R. L. Polk Co.
	Alexander Ruthanne	R. L. Polk Co.
	Hammad Ahmad	R. L. Polk Co.
	Kaufmann Paul	R. L. Polk Co.
	Jenkins Martha Mrs	R. L. Polk Co.
1970	APARTMENTS	R. L. Polk Co.
	VACANT	R. L. Polk Co.
	ALEXANDER RUTHANNE	R. L. Polk Co.
	VACANT	R. L. Polk Co.
	VACANT	R. L. Polk Co.
	JEN BINS RAYMOND L	R. L. Polk Co.
1966	APARTMENTS	Jackson
	CHURCH JOSEPHINE B MRS	Jackson
	ALEXANDER RUTHANNE	Jackson
	SEXTON FLOSSIE M MRS	Jackson
	TENNEY MILDRED M	Jackson
	WALK ER OLLIE M	Jackson
	VACANT	Jackson
1961	Apartments	R. L. Polk Co.
	Church Estill C	R. L. Polk Co.
	Schauffler Alfred T	R. L. Polk Co.
	Co ffman Berthol L	R. L. Polk Co.
	Achenhach Mary J	R. L. Polk Co.
	Hader Herbert E	R. L. Polk Co.
1956	Apartments	R. L. Polk Co.
	Church Estill C	R. L. Polk Co.
	Dawson Marguerite B	R. L. Polk Co.
	Parsons Muriel C Mrs	R. L. Polk Co.
	Anderson Betty L	R. L. Polk Co.
	Cady John J	R. L. Polk Co.

<u>Year</u>	<u>Uses</u>	<u>Source</u>
1951	Wright Ruth W Mrs	R. L. Polk Co.
	Coffman Berthol L	R. L. Polk Co.
	Hinden Earl L	R. L. Polk Co.
1945	Coffman Berthol L	Gate City Directory Co.
	Poe Lillie M	Gate City Directory Co.
	Dewitt Georgia A	Gate City Directory Co.
	Parsons Muriel C Mrs	Gate City Directory Co.
	Dimmock Viola L Mrs	Gate City Directory Co.
	Bristol Nina Mrs	Gate City Directory Co.
1940	Sapp Mary S Mrs	Gate City Directory Co.
1935	Vacant	Gate City Directory Co.
1930	McGill Earl D phys	Gate City Directory Co., Publishers
1925	Margaret S Cockle	Gate City Directory Co.
1920	Frank Huntoori	Gate City Directory Co.

3924 WARWICK BLVD

<u>Year</u>	<u>Uses</u>	Source
2006	Model Cities Health Kans Cy	Cole Information Services
2000	CORP residential care	R. L. Polk Co. Publishers
	MODEL CITIES HEALTH	R. L. Polk Co. Publishers
	Baker Craig A	R. L. Polk Co. Publishers
1990	Vacant	R. L. Polk Co.
1985	Berger Kevin	Jackson
1980	Koontz Bruce A	R. L. Polk Co., Publishers
1975	Crowe Brenda G	R. L. Polk Co.
1970	DUNN NANCY MRS	R. L. Polk Co.
1966	DUNN CHARLES L	Jackson
1961	Dunn Chas L	R. L. Polk Co.
1956	Dunn Chas L	R. L. Polk Co.
1951	Dunn Chas Lo	R. L. Polk Co.
1945	Bhear Mary	Gate City Directory Co.
1940	Harrison Quarton W	Gate City Directory Co.
1935	Cockle Margt S	Gate City Directory Co.
1930	Cockle Margt S	Gate City Directory Co., Publishers
	Cockle Tracy L	Gate City Directory Co., Publishers
1920	Wm B Finney	Gate City Directory Co.

3926 WARWICK BLVD

<u>Year</u>	<u>Uses</u>	<u>Source</u>
2006	Anita Downy	Cole Information Services
	Barbara Garner	Cole Information Services
	Mark Haliburton	Cole Information Services
	T Harrision	Cole Information Services
	Rachael Jude	Cole Information Services
	Laura Lutz	Cole Information Services
	Tina McCane	Cole Information Services
	Apartments	Cole Information Services
	Kawanna Combs	Cole Information Services
	Denise E Dixon	Cole Information Services
	Robert Nelson	Cole Information Services
	Fawn Y Roden	Cole Information Services
	A Williams	Cole Information Services
2000	Collier Daiele	R. L. Polk Co. Publishers
	Cooper Taquela	R. L. Polk Co. Publishers
	Roland Tyra L	R. L. Polk Co. Publishers
	Williams Marond	R. L. Polk Co. Publishers
	Wilson Lachon D	R. L. Polk Co. Publishers
	7 10 Not Verified 4 Apts	R. L. Polk Co. Publishers
	7 10 Not Verified 4 Apts	R. L. Polk Co. Publishers
1990	Villa Terrace Apts	R. L. Polk Co.
	Owens Sheila J	R. L. Polk Co.
	Johnson	R. L. Polk Co.
	Lucas P	R. L. Polk Co.
	Vacant	R. L. Polk Co.
	Moore Tammy	R. L. Polk Co.
	Petrovsky Adam	R. L. Polk Co.
1985	Carlos Don Apartments	Jackson
	Reznicek	Jackson
	Charles Jack	Jackson
	Mc Cormack C	Jackson
	Weitz Angin C	Jackson
	Ross J	Jackson
	IIAbu Hasna Blanca	Jackson
	Vacant	Jackson
1980	Carlos Don Apartments	R. L. Polk Co., Publishers
	Hodges Leigh T	R. L. Polk Co., Publishers

<u>Year</u>	<u>Uses</u>	<u>Source</u>
1980	Springer Ruby	R. L. Polk Co., Publishers
	Killet Marly	R. L. Polk Co., Publishers
	Wells Lee	R. L. Polk Co., Publishers
	Vacant	R. L. Polk Co., Publishers
	Shirley Janice	R. L. Polk Co., Publishers
1975	Apartments	R. L. Polk Co.
	Hering Edna	R. L. Polk Co.
	Law Fred	R. L. Polk Co.
	Killip M	R. L. Polk Co.
	Love Don	R. L. Polk Co.
	Brown Geo	R. L. Polk Co.
	Hawkins John	R. L. Polk Co.
1970	APARTMENTS	R. L. Polk Co.
	HOLLIDAY JOHN	R. L. Polk Co.
	POLLARD LINDA	R. L. Polk Co.
	CAIN PRESTON	R. L. Polk Co.
	REYNOLDS ELLEN	R. L. Polk Co.
	REED BUTCH	R. L. Polk Co.
1966	VACANT	Jackson
1961	Branham Catli	R. L. Polk Co.
1956	Ware Nannie R Mrs	R. L. Polk Co.
1951	Ware Nannie R Mrs	R. L. Polk Co.
1945	Ware Nannie R Mrs	Gate City Directory Co.
1940	Ware Nannie R Mrs	Gate City Directory Co.
1935	Ware Thos	Gate City Directory Co.
1930	Ware Thos	Gate City Directory Co., Publishers
1925	Thos Ware	Gate City Directory Co.
1920	Thos Ware	Gate City Directory Co.

3927 WARWICK BLVD

<u>Year</u>	<u>Uses</u>	<u>Source</u>
2006	Apartments	Cole Information Services
	L Rev Dwight D Frizzell	Cole Information Services
	L Rhonda Marie Frizzell	Cole Information Services
	Christine Frueh	Cole Information Services
	Daniel T Frueh	Cole Information Services
	Thor Ludeman	Cole Information Services
2000	Francis Rhonda M E	R. L. Polk Co. Publishers
	Frizzell Rev Dwight Bl	R. L. Polk Co. Publishers

<u>Year</u>	<u>Uses</u>	Source
2000	FRUEH DAN PHOTOGRAPHY	R. L. Polk Co. Publishers
	photo stdios prtrt	R. L. Polk Co. Publishers
	Not Verified	R. L. Polk Co. Publishers
1985	Wheeler Grahan W contractor	Jackson
	nd PI Clark Linda	Jackson
1980	Wheeler Grahan W	R. L. Polk Co., Publishers
1975	Harvey Robt E	R. L. Polk Co.
	Rear Morales Joe	R. L. Polk Co.
1970	HARVEY ROBT E	R. L. Polk Co.
	REAR BENNETT LARRY	R. L. Polk Co.
1966	HARVEY ROBT E	Jackson
	REAR TOMLINSON JANICE K	Jackson
1961	Harvey Robt E N	R. L. Polk Co.
	Harvey Ida Mr	R. L. Polk Co.
1956	Vacant	R. L. Polk Co.
1951	Wheeler Emma G Mrs antiques	R. L. Polk Co.
1945	Wheeler Emma S Mrs antiques	Gate City Directory Co.
1940	Wheeler Emma G Mrs	Gate City Directory Co.
	antiques	Gate City Directory Co.
1935	Wheeler Emma G Mrs	Gate City Directory Co.
1930	Wheeler Emma G Mrs	Gate City Directory Co., Publishers
1925	Mrs Emma G Wheeler	Gate City Directory Co.
	Arthur E Hertzler phys	Gate City Directory Co.
1920	Emma G Wheeler	Gate City Directory Co.

3928 WARWICK BLVD

<u>Year</u>	<u>Uses</u>	<u>Source</u>
2006	Tim Ellis	Cole Information Services
	Rebecca Hernandez	Cole Information Services
	Stacy Jackson	Cole Information Services
	John J Mihale	Cole Information Services
2000	Shaw Billie	R. L. Polk Co. Publishers
	1 4 Not Verified 3 Apts	R. L. Polk Co. Publishers
	1 4 Not Verified 3 Apts	R. L. Polk Co. Publishers
	Hartzler Frances M El	R. L. Polk Co. Publishers
	Johnson Tina	R. L. Polk Co. Publishers
	Mason June L	R. L. Polk Co. Publishers
1990	Apartments	R. L. Polk Co.
	Vacant	R. L. Polk Co.

<u>Year</u>	<u>Uses</u>	<u>Source</u>
1990	Vacant	R. L. Polk Co.
	Owens	R. L. Polk Co.
	Jackson	R. L. Polk Co.
1985	Apartments	Jackson
	Evans Donald J	Jackson
	Weaver Michl	Jackson
	Angelica Nelson Y	Jackson
	Soerries Scott R	Jackson
	Roach S	Jackson
	Griffin Steve A	Jackson
1980	Apartments	R. L. Polk Co., Publishers
	Mc Bride Dan	R. L. Polk Co., Publishers
	Vacant	R. L. Polk Co., Publishers
	Mc Clintock Chris	R. L. Polk Co., Publishers
	Kinerk James	R. L. Polk Co., Publishers
	Vacant	R. L. Polk Co., Publishers
	Hinojosa Mark	R. L. Polk Co., Publishers
1975	Apartments	R. L. Polk Co.
	Tucker Douglas E	R. L. Polk Co.
	Dutton Theodore	R. L. Polk Co.
	Durham Morgan	R. L. Polk Co.
	Allen Andrew N	R. L. Polk Co.
	Popko James M	R. L. Polk Co.
	Coble S	R. L. Polk Co.
1970	APARTMENTS	R. L. Polk Co.
	BRITT JOHN	R. L. Polk Co.
	BROWN GARY	R. L. Polk Co.
	STOVAL CHARLES	R. L. Polk Co.
	KANTOR HARRIET	R. L. Polk Co.
	VACANT	R. L. Polk Co.
1966	KREITLER JACQUELINE	Jackson
	MC THOMPSON LARRY A	Jackson
1961	Fellows Donna	R. L. Polk Co.
	Pitts r Wilma I Mrs	R. L. Polk Co.
	Rogers Lillian C Mrs	R. L. Polk Co.
	Rtoberts Virgil	R. L. Polk Co.
1956	Woodward Donald	R. L. Polk Co.
1951	Aldrich Helen Mrs	R. L. Polk Co.

<u>Year</u>	<u>Uses</u>	<u>Source</u>
1945	Young Eddie	Gate City Directory Co.
1940	Forster Peter T	Gate City Directory Co.
1935	Forester Peter T	Gate City Directory Co.
1930	Laybourne John A	Gate City Directory Co., Publishers
1925	John Laybourne	Gate City Directory Co.
1920	Fredk W Fratt	Gate City Directory Co.

3930 WARWICK BLVD

<u>Year</u>	<u>Uses</u>	<u>Source</u>
2006	Apartments	Cole Information Services
	Dwayne Eddie Howard	Cole Information Services
	Phillip Hudson	Cole Information Services
	Markos L Jones	Cole Information Services
	Marsha J Kirkendoll	Cole Information Services
	Martha J Rivers	Cole Information Services
	David Spencer	Cole Information Services
	Samoretta Stoops	Cole Information Services
	Terrance Orlando Taylor	Cole Information Services
	Irma C Veal	Cole Information Services
	L C Wilson	Cole Information Services
2000	Davis Douglas	R. L. Polk Co. Publishers
	Rivers Martha S	R. L. Polk Co. Publishers
	Veal Robert E	R. L. Polk Co. Publishers
	Veal Irma C	R. L. Polk Co. Publishers
	3 4 Not Verified 2 Apts	R. L. Polk Co. Publishers
	3 4 Not Verified 2 Apts	R. L. Polk Co. Publishers
1990	Apartments	R. L. Polk Co.
	Barrett Ceclia	R. L. Polk Co.
	Prince Wm Jr	R. L. Polk Co.
	Brown	R. L. Polk Co.
	Charay L E	R. L. Polk Co.
	Newman Angela R	R. L. Polk Co.
1985	Apartments	Jackson
	iMartinez Michael	Jackson
	Smith J F	Jackson
	Mitchell Herman R Jr	Jackson
	Harris M Augilan	Jackson
	Sikora Stephen J	Jackson
1980	Apartments	R. L. Polk Co., Publishers

<u>Year</u>	<u>Uses</u>	<u>Source</u>
1980	Widener Randy	R. L. Polk Co., Publishers
	Putman Mary	R. L. Polk Co., Publishers
	Roberts Geo	R. L. Polk Co., Publishers
	Brown Charles R	R. L. Polk Co., Publishers
	Barchus Robt	R. L. Polk Co., Publishers
1975	Abernathy Gary L	R. L. Polk Co.
	Schaumberg R M	R. L. Polk Co.
	Rezayani Hassan	R. L. Polk Co.
	Apartments	R. L. Polk Co.
	Mc Donald Bobby J	R. L. Polk Co.
1970	APARTMENTS	R. L. Polk Co.
	MAC DONALD JOHN	R. L. Polk Co.
	NORRIS THOS	R. L. Polk Co.
	SLAVISH JIM A	R. L. Polk Co.
	RAEHL TERRY	R. L. Polk Co.
1966	JOHNSON ROBERTA MRS	Jackson
1961	Jones Gail P Mrs	R. L. Polk Co.
	Phillips B J	R. L. Polk Co.
	Golkoski Gene	R. L. Polk Co.
1956	Dillinger John	R. L. Polk Co.
1951	Hanrahan Madaline J	R. L. Polk Co.
1945	Cherry Amy U drsmkr	Gate City Directory Co.
	Hanrahan Madaline Mrs	Gate City Directory Co.
	Grandestaff Jas L	Gate City Directory Co.
1940	Phillips Irving A	Gate City Directory Co.
1935	Phillips Irving A	Gate City Directory Co.
1930	Phillips Irving A	Gate City Directory Co., Publishers
1925	Joseph Lorie	Gate City Directory Co.
1920	Joseph Lorie	Gate City Directory Co.

3932 WARWICK BLVD

<u>Year</u>	<u>Uses</u>	<u>Source</u>
2006	Apartments	Cole Information Services
	Michelle Gibson	Cole Information Services
	Rachel Gibson	Cole Information Services
	Buie Lakendra	Cole Information Services
	Eduardo Mendez	Cole Information Services
	Javier Mendez	Cole Information Services
	Nicole Moland	Cole Information Services

<u>Year</u>	<u>Uses</u>	<u>Source</u>
2006	Craig Pace	Cole Information Services
	Latanya Smith	Cole Information Services
	John Stevens	Cole Information Services
	Derrick Watson	Cole Information Services
	Silvie Wilson	Cole Information Services
2000	Alcorn A	R. L. Polk Co. Publishers
	Words Tonia	R. L. Polk Co. Publishers
	1 3 Not Verified 2 Apts	R. L. Polk Co. Publishers
	1 3 Not Verified 2 Apts	R. L. Polk Co. Publishers
	Morrow Francis L	R. L. Polk Co. Publishers
	5 6 Not Verified 2 Apts	R. L. Polk Co. Publishers
	5 6 Not Verified 2 Apts	R. L. Polk Co. Publishers
1990	Apartments	R. L. Polk Co.
	Vacant	R. L. Polk Co.
	Vacant	R. L. Polk Co.
	Vacant	R. L. Polk Co.
	Keller Lois	R. L. Polk Co.
	Maxwell M L	R. L. Polk Co.
	Alisma Elius	R. L. Polk Co.
1985	Apartments	Jackson
	Gorden C	Jackson
	Judson Brett	Jackson
	Albert John D	Jackson
	Hackney C L	Jackson
	son P	Jackson
	Meyer Richd K	Jackson
1980	Vacant	R. L. Polk Co., Publishers
	Henderson Robt	R. L. Polk Co., Publishers
	Davis Greg	R. L. Polk Co., Publishers
	Apartments	R. L. Polk Co., Publishers
	Deithcman Allen	R. L. Polk Co., Publishers
	Smith James Jr	R. L. Polk Co., Publishers
	Mc Cormack Craig	R. L. Polk Co., Publishers
1975	Apartments	R. L. Polk Co.
	Kodner Gary	R. L. Polk Co.
	Hoke Phyllis	R. L. Polk Co.
	Vacant	R. L. Polk Co.
	Hall E M	R. L. Polk Co.

<u>Year</u>	<u>Uses</u>	<u>Source</u>
1975	Vacant	R. L. Polk Co.
	Davis Larry A	R. L. Polk Co.
1970	APARTMENTS	R. L. Polk Co.
	NELSON MIKE	R. L. Polk Co.
	WILLIAMS DIANNA	R. L. Polk Co.
	MARTINDALE JAMES K	R. L. Polk Co.
	HULL DENNIS	R. L. Polk Co.
	CEFELA BOB	R. L. Polk Co.
	VACANT	R. L. Polk Co.

3933 WARWICK BLVD

	ARWICK BLVD	
<u>Year</u>	<u>Uses</u>	<u>Source</u>
2006	Apartments	Cole Information Services
	Harold Earle Barackman	Cole Information Services
	Hunter Knaack	Cole Information Services
	Julie Gaye Porter	Cole Information Services
	Rex Buell Porter	Cole Information Services
	Corrie Vansice	Cole Information Services
	Jeremiah D Zentz	Cole Information Services
2000	Kelly Sean	R. L. Polk Co. Publishers
	2 4 Not Verifiod 2 Apts	R. L. Polk Co. Publishers
	2 4 Not Verifiod 2 Apts	R. L. Polk Co. Publishers
	Schneider Scott J	R. L. Polk Co. Publishers
1990	Apartments	R. L. Polk Co.
	Vacant	R. L. Polk Co.
	Vacant	R. L. Polk Co.
	Vacant	R. L. Polk Co.
	Vacant	R. L. Polk Co.
	Vacant	R. L. Polk Co.
	Vacant	R. L. Polk Co.
	Vacant	R. L. Polk Co.
	Vacant	R. L. Polk Co.
	Vacant	R. L. Polk Co.
	Vacant	R. L. Polk Co.
1985	Apartments	Jackson
	I Huffman E L	Jackson
	Davis Gardenia	Jackson
	Hopkins Lee A	Jackson
	Findling Allan	Jackson

<u>Year</u>	<u>Uses</u>	<u>Source</u>
1985	Sachau I	Jackson
	Phillips W	Jackson
	Todd Harold C	Jackson
	Smith Eug	Jackson
	Gardner V	Jackson
	Davis Wm	Jackson
1980	Apartments	R. L. Polk Co., Publishers
	Huffman	R. L. Polk Co., Publishers
	Mandelbaum Jeffrey	R. L. Polk Co., Publishers
	Middleton David	R. L. Polk Co., Publishers
	Hainke Dani	R. L. Polk Co., Publishers
	Sachau Ida M	R. L. Polk Co., Publishers
	Burchett Gary W	R. L. Polk Co., Publishers
	Mooney J D	R. L. Polk Co., Publishers
	Palmer Tracy	R. L. Polk Co., Publishers
	Jacks James P	R. L. Polk Co., Publishers
	Huffman E L	R. L. Polk Co., Publishers
1975	Apartments	R. L. Polk Co.
	Skidmore Ted	R. L. Polk Co.
	Riseman Odelia	R. L. Polk Co.
	Brokeshoulder Sue	R. L. Polk Co.
	No Return	R. L. Polk Co.
	Sachau Ida M	R. L. Polk Co.
	Meyers Eliz	R. L. Polk Co.
	Delaney Joe	R. L. Polk Co.
	No Return	R. L. Polk Co.
	No Return	R. L. Polk Co.
	Vacant	R. L. Polk Co.
1970	APARTMENTS	R. L. Polk Co.
	VACANT	R. L. Polk Co.
	DYSART FRANKIE M	R. L. Polk Co.
	VACANT	R. L. Polk Co.
	VACANT	R. L. Polk Co.
	SACHAU IDA M	R. L. Polk Co.
	BROCK PATRICIA	R. L. Polk Co.
	DOOLEY ROBT	R. L. Polk Co.
	WARD JERRY L	R. L. Polk Co.
	VACANT	R. L. Polk Co.

<u>Year</u>	<u>Uses</u>	<u>Source</u>
1970	VACANT	R. L. Polk Co.
1966	APARTMENTS	Jackson
	REED RICK	Jackson
	DYSART FRANKIE M	Jackson
	HUMPHREY CHARLES	Jackson
	CLOE LARK A	Jackson
	BRATCHER JON P	Jackson
	SACHAU IDA M	Jackson
	RICKETTS ALICE M	Jackson
	PAFUNDI JOSEPH	Jackson
	WARD JERRY L	Jackson
	CHRISTY JOYCE	Jackson
	VACANT	Jackson
	STREET CONTI INUED	Jackson
1961	Apartments	R. L. Polk Co.
	Watkins Miary F Mrs	R. L. Polk Co.
	Dysart Frankie M	R. L. Polk Co.
	Clo Lark A	R. L. Polk Co.
	Amos Gary Al	R. L. Polk Co.
	Palmer Lee	R. L. Polk Co.
	Ricketts Alice M	R. L. Polk Co.
	Tucker Pauline I	R. L. Polk Co.
	Gott Patricia	R. L. Polk Co.
	Shepherd Jane B	R. L. Polk Co.
	Vacant	R. L. Polk Co.
1956	Apartments	R. L. Polk Co.
	Boehmer Robt L	R. L. Polk Co.
	Dysart Frankie M	R. L. Polk Co.
	Hayner Marshall B	R. L. Polk Co.
	bldg contr	R. L. Polk Co.
	Jones Eliz B	R. L. Polk Co.
	Watkins Mary F Mrs	R. L. Polk Co.
	Ricketts Alice M	R. L. Polk Co.
	Drunert Ella	R. L. Polk Co.
	Gott Patricia	R. L. Polk Co.
	Jackson Marjorie	R. L. Polk Co.
	Brown EL	R. L. Polk Co.
	bldg contr	R. L. Polk Co.

<u>Year</u>	<u>Uses</u>	<u>Source</u>
1951	Apartments	R. L. Polk Co.
	Marten Mae Mrs	R. L. Polk Co.
	Vacant	R. L. Polk Co.
	Hayner Marshall B	R. L. Polk Co.
	Hess Otto	R. L. Polk Co.
	Willert Joan Mrs	R. L. Polk Co.
	Ricketts Alice M	R. L. Polk Co.
	Thomas Le Roy G	R. L. Polk Co.
	Shannon John	R. L. Polk Co.
	Puckett Resol B	R. L. Polk Co.
	White Jewell Mrs	R. L. Polk Co.
	Wright Ruth W Mrs	R. L. Polk Co.
1940	Hayner Marshall B	Gate City Directory Co.
	contr	Gate City Directory Co.
1935	Morton J E	Gate City Directory Co.
1930	Morton J E	Gate City Directory Co., Publishers
1925	James E Morton	Gate City Directory Co.
1920	James E Morton	Gate City Directory Co.

3934 WARWICK BLVD

<u>Year</u>	<u>Uses</u>	<u>Source</u>
2006	Apartments	Cole Information Services
	Kiesha Buie	Cole Information Services
	Anthony T Fields	Cole Information Services
	Laketria D Fields	Cole Information Services
	Barry Hamilton	Cole Information Services
	James Herriford	Cole Information Services
	Rick Herriford	Cole Information Services
	Lenny Morrison	Cole Information Services
	Cynthia Nelson	Cole Information Services
	Mattie M Reese	Cole Information Services
	Chardae Roby	Cole Information Services
	Cornelius Sexton	Cole Information Services
	Sarah Williams	Cole Information Services
	Pam Wood	Cole Information Services
	Diana Wooden	Cole Information Services
	Karen D Young	Cole Information Services
2000	Rease Mattie	R. L. Polk Co. Publishers
	Young Loretta	R. L. Polk Co. Publishers

<u>Year</u>	<u>Uses</u>	<u>Source</u>
2000	Summers Cherisase	R. L. Polk Co. Publishers
	8 10 Not Verified 3 Apts	R. L. Polk Co. Publishers
	8 10 Not Verified 3 Apts	R. L. Polk Co. Publishers
	Bradley Babe & Erica	R. L. Polk Co. Publishers
	Not Verified	R. L. Polk Co. Publishers
1990	Apartments	R. L. Polk Co.
	Howard Nathan	R. L. Polk Co.
	Rice Rodney	R. L. Polk Co.
	Davis Edw	R. L. Polk Co.
	Vacant	R. L. Polk Co.
	Bates Roy	R. L. Polk Co.
	Vacant	R. L. Polk Co.
1985	Apartments	Jackson
	Davis Eddie	Jackson
	Vacant	Jackson
	Jones	Jackson
	Bryan Mike	Jackson
	Davidson David	Jackson
	Brostrom Mark W	Jackson
1980	Apartments	R. L. Polk Co., Publishers
	Harvey Evelyn	R. L. Polk Co., Publishers
	Smith Michi	R. L. Polk Co., Publishers
	Hayes Deborah	R. L. Polk Co., Publishers
	Light Mary	R. L. Polk Co., Publishers
	Harris Wm G	R. L. Polk Co., Publishers
	Shipp Joe	R. L. Polk Co., Publishers
1975	Apartments	R. L. Polk Co.
	No Return	R. L. Polk Co.
	Mc Cutchen Susan	R. L. Polk Co.
	Banks Christina	R. L. Polk Co.
	Vacant	R. L. Polk Co.
	Johnson Frank	R. L. Polk Co.
	Vacant	R. L. Polk Co.
1970	APARTMENTS	R. L. Polk Co.
	HAL GERRY	R. L. Polk Co.
	HEFLIN SHARON	R. L. Polk Co.
	LILLIS ANN	R. L. Polk Co.
	MITCHEM CARL	R. L. Polk Co.

<u>Year</u>	<u>Uses</u>	<u>Source</u>
1970	VAN JOHNSON FRANK	R. L. Polk Co.
	CHANOWSKI JOE	R. L. Polk Co.

3936 WARWICK BLVD

<u>Year</u>	<u>Uses</u>	<u>Source</u>
2006	Henry Williams	Cole Information Services
1985	Combs A	Jackson
1970	RADER CLAUDE MUS TCHR	R. L. Polk Co.
1966	RADER CLAUDE MUS TCHR	Jackson
1961	Radar Claude B mus tchr	R. L. Polk Co.
1956	Rader Claude mus tchr	R. L. Polk Co.
1951	Rader Claude	R. L. Polk Co.
1945	Rader Claude	Gate City Directory Co.
1940	Rader Claude	Gate City Directory Co.
1935	Rader Claude	Gate City Directory Co.
1930	Rader Claude mus tchr	Gate City Directory Co., Publishers
1925	Claude Rader	Gate City Directory Co.
1920	Claude Rader	Gate City Directory Co.

3938 WARWICK BLVD

<u>Year</u>	<u>Uses</u>	<u>Source</u>
1985	Rear Trost Wolfgang	Jackson
	Vacant	Jackson
1980	Vacant	R. L. Polk Co., Publishers

3939 WARWICK BLVD

<u>Year</u>	<u>Uses</u>	<u>Source</u>
2006	Barry L Porter	Cole Information Services
	Reparovox	Cole Information Services
2000	Barackman Harold	R. L. Polk Co. Publishers
	Cunnius S	R. L. Polk Co. Publishers
	Mc Tier David	R. L. Polk Co. Publishers
	Nadeau Joe B	R. L. Polk Co. Publishers
	Penn Randall W	R. L. Polk Co. Publishers
1990	Apartments	R. L. Polk Co.
	Rear No Return	R. L. Polk Co.
	Hoffman	R. L. Polk Co.
	Muckerman	R. L. Polk Co.
	Lederer P	R. L. Polk Co.

<u>Year</u>	<u>Uses</u>	<u>Source</u>
1990	Crews Brad	R. L. Polk Co.
	No Return	R. L. Polk Co.
	Trost Wolfgang	R. L. Polk Co.
1985	Campbell	Jackson
	Lofton Roy	Jackson
	Eramer Charles	Jackson
1980	Trost Wolfgang	R. L. Polk Co., Publishers
	Mehler Edw A	R. L. Polk Co., Publishers
	Hoffman J S	R. L. Polk Co., Publishers
	Lofton Roy	R. L. Polk Co., Publishers
1975	Swoger Eliz A Mrs	R. L. Polk Co.
1970	BERUBE VALMORE	R. L. Polk Co.
	LOFTON R J	R. L. Polk Co.
1966	BERUBE VALMORE	Jackson
	OWENS JOSEPH M	Jackson
	SCHWEIGER PAUL L	Jackson
	TURNER HELEN	Jackson
	WOLF JOAN	Jackson
1961	Berube Valmore C B	R. L. Polk Co.
	Dorsett Lyle	R. L. Polk Co.
	Vogel Walter jr	R. L. Polk Co.
1956	Berube Valmore C	R. L. Polk Co.
	Wenger Eldon G	R. L. Polk Co.
	Mainard Ory A	R. L. Polk Co.
1951	Berube Valmore Co	R. L. Polk Co.
1945	Terry Gifford V	Gate City Directory Co.
1940	Mead Chas L Rev	Gate City Directory Co.
1935	Mead Chas L Rev	Gate City Directory Co.
1930	Waldorf E L Rev	Gate City Directory Co., Publishers
1925	Timothy Mulford	Gate City Directory Co.
	Rev Ernest L Waldorf	Gate City Directory Co.
1920	Gettie Cottingham	Gate City Directory Co.

3940 WARWICK BLVD

<u>Year</u>	<u>Uses</u>	<u>Source</u>
2006	Connie Vigil Johnson	Cole Information Services
	Kevin L Johnson	Cole Information Services
2000	Johnson Connie V	R. L. Polk Co. Publishers
	Johneo Kevin L	R. L. Polk Co. Publishers

<u>Year</u>	<u>Uses</u>	Source
1990	Vacant	R. L. Polk Co.
	Fair D L	R. L. Polk Co.
	Vacant	R. L. Polk Co.
	Apartments	R. L. Polk Co.
1985	Golembiewski Anthony A	Jackson
	Cooper Cathy	Jackson
	Babgielivari Mohammadali	Jackson
	Everchal Jek	Jackson
	Damary Hannah Al	Jackson
	Kongphan Jupa	Jackson
	Mavai A	Jackson
1980	Coquillard J N	R. L. Polk Co., Publishers
1975	Horton Larrie	R. L. Polk Co.
	Phillips Harvey	R. L. Polk Co.
1970	CLAYBROOK BILL	R. L. Polk Co.
	DENNIS RODGER	R. L. Polk Co.
	MC CARNEY GENE	R. L. Polk Co.
1966	CLAYBROOK DEWEY S	Jackson
	PEARSON RUTH	Jackson
1961	Claybrook J Dewey	R. L. Polk Co.
1956	Davis Carl E	R. L. Polk Co.
1951	Stokes Jas	R. L. Polk Co.
	Davis Carl E	R. L. Polk Co.
1945	Hansen Roy W	Gate City Directory Co.
	Truskey Betty M Mrs	Gate City Directory Co.
1940	Hansen Roy W	Gate City Directory Co.
	Truskey Edw G	Gate City Directory Co.
1935	Trusky Edw G	Gate City Directory Co.
	Bignall Roy E	Gate City Directory Co.
1930	Truskey E G	Gate City Directory Co., Publishers
	Bignall Roy E	Gate City Directory Co., Publishers
1925	Edw G Truskey	Gate City Directory Co.
1920	Edw G Truskey	Gate City Directory Co.

3941 WARWICK BLVD

<u>Year</u>	<u>Uses</u>	<u>Source</u>
1961	Delep Eliz P Mrs	R. L. Polk Co.
	Chroninger Caroline	R. L. Polk Co.
	Blankenship Viola M Mrs	R. L. Polk Co.

3949 WARWICK BLVD

<u>Year</u>	<u>Uses</u>	Source
2006	No Current Listing	Cole Information Services
1990	Apartments	R. L. Polk Co.
	Vacant	R. L. Polk Co.
	Vacant	R. L. Polk Co.
	Vacant	R. L. Polk Co.
1980	Vacant	R. L. Polk Co., Publishers
1975	Wallach Dan	R. L. Polk Co.
1970	BLANKENSHIP VIOLA M MRS	R. L. Polk Co.
	DELAP ELIZ P MRS	R. L. Polk Co.
1966	BLANKENSHIP VIOLA M MRS S	Jackson
	BUMGARDNER WRETHA L	Jackson
	DELAP ELIZ P MRS	Jackson
1956	De Looze Gerald S	R. L. Polk Co.
	Blankenshlp Roy E	R. L. Polk Co.
	Chroninger Carloline	R. L. Polk Co.
1951	Blankenshlp Roy E	R. L. Polk Co.
1945	Segler Max W	Gate City Directory Co.
	Childers Wm M	Gate City Directory Co.
1940	Heim Warren	Gate City Directory Co.
	Childers Wm	Gate City Directory Co.
	Palmer Besse K Mrs	Gate City Directory Co.
	Ormsbee Gladys Mrs	Gate City Directory Co.
1935	Mulford Harriet L	Gate City Directory Co.
1930	Mulford Harriet L	Gate City Directory Co., Publishers
	Monroe Warren E	Gate City Directory Co., Publishers
1920	Timothy Mulford	Gate City Directory Co.

3950 WARWICK BLVD

<u>Year</u>	<u>Uses</u>	<u>Source</u>
2006	Sheldon Kallevig	Cole Information Services
2000	8 2 Not Verified 2 Apts	R. L. Polk Co. Publishers
1990	Vacant	R. L. Polk Co.
1985	Vacant	Jackson
	Fuller N M	Jackson
	ilLamy Joseph	Jackson
	Vacant	Jackson
	Martin C A	Jackson
1980	Vacant	R. L. Polk Co., Publishers

<u>Year</u>	<u>Uses</u>	<u>Source</u>
1975	No Return	R. L. Polk Co.
	Matsuoka Paul	R. L. Polk Co.
1970	VACANT	R. L. Polk Co.
1966	BOOTH JAMES	Jackson
	BROWNBECK LAUREL	Jackson
	JACOBS LOIS	Jackson
	ROWLAND LINDA LOI 50 S	Jackson
1961	Lillibnidge Harold H	R. L. Polk Co.
	Crowley Kate F Mrs	R. L. Polk Co.
1956	AManker Harley A	R. L. Polk Co.
	Crowley Kate F Mrs	R. L. Polk Co.
1951	Zivell Wm L	R. L. Polk Co.
	Milburn Thelma E	R. L. Polk Co.
1945	Crowley Kate Mrs	Gate City Directory Co.
	Stade Fred	Gate City Directory Co.
1940	Henry Howard B	Gate City Directory Co.
1935	Henry Howard B	Gate City Directory Co.
1930	Henry Howard	Gate City Directory Co., Publishers
1925	Mrs Louise J Page	Gate City Directory Co.
1920	James Reid	Gate City Directory Co.

3951 WARWICK BLVD

<u>Year</u>	<u>Uses</u>	<u>Source</u>
2006	Regina Darby	Cole Information Services
	Jeanna Darby	Cole Information Services
	Ryan McIntosh	Cole Information Services
2000	Beckar Joe	R. L. Polk Co. Publishers
1990	Apartments	R. L. Polk Co.
	Fuentes Octavian V	R. L. Polk Co.
1980	Howard John C	R. L. Polk Co., Publishers
	Rogers Susan	R. L. Polk Co., Publishers
	Bsmaint Fuller N M	R. L. Polk Co., Publishers
1975	Vacant	R. L. Polk Co.
1970	LUNDY C B	R. L. Polk Co.
1966	LUNDY C B	Jackson
1961	Lundy C B B	R. L. Polk Co.
1956	HastIngs Harry L o	R. L. Polk Co.
1951	Hastings Harry LO	R. L. Polk Co.
1945	Hastings Harry L	Gate City Directory Co.

<u>Year</u>	<u>Uses</u>	Source
1940	Hastings Alice C	Gate City Directory Co.
	Reynolds Anna B Mrs nurse	Gate City Directory Co.
1935	Hastings Alice C	Gate City Directory Co.
	Ferguson Kate Mrs	Gate City Directory Co.
1930	Ferguson Kate H Mrs	Gate City Directory Co., Publishers
1925	Mrs Kate H Ferguson	Gate City Directory Co.

3952 WARWICK BLVD

<u>Year</u>	<u>Uses</u>	<u>Source</u>
2006	No Current Listing	Cole Information Services
2000	3953 2 1 Not Verified	R. L. Polk Co. Publishers
	Ap Is	R. L. Polk Co. Publishers
	Williams John E & Barbara	R. L. Polk Co. Publishers
	Not Verified	R. L. Polk Co. Publishers
	Barnhart Mary J	R. L. Polk Co. Publishers
	Not Verified	R. L. Polk Co. Publishers
	Douglas Sandra M	R. L. Polk Co. Publishers
1990	No Return	R. L. Polk Co.
1985	No Return	Jackson
1975	Henderson Robt M	R. L. Polk Co.
1970	VACANT	R. L. Polk Co.
1966	SMITH GEO A S	Jackson
1961	Smith Geo A B	R. L. Polk Co.
1956	Jackson Laura M Mrs	R. L. Polk Co.
1951	Walker Gertrude Mrs	R. L. Polk Co.
1945	Walker Gertrude	Gate City Directory Co.
1940	Henry Wm B	Gate City Directory Co.
1935	Henry W B	Gate City Directory Co.
1930	Henry W B	Gate City Directory Co., Publishers
1925	Wm B Henry	Gate City Directory Co.
1920	Wm B Henry	Gate City Directory Co.
2052 WA	BWICK BLVD	

3953 WARWICK BLVD

<u>Year</u>	<u>Uses</u>	<u>Source</u>
2006	Apartments	Cole Information Services
	B Barner	Cole Information Services
	Tommie Helton	Cole Information Services
	Carol A Kolz	Cole Information Services
	Christopher R Kolz	Cole Information Services

<u>Year</u>	<u>Uses</u>	<u>Source</u>
2006	Joan F Lonchar	Cole Information Services
	John M Lonchar	Cole Information Services
	Jessica Nealon	Cole Information Services
	Barbara G Williams	Cole Information Services
	John E Williams	Cole Information Services
1990	Apartments	R. L. Polk Co.
	Criswell Anthony	R. L. Polk Co.
	Baker	R. L. Polk Co.
	Richey	R. L. Polk Co.
	Anwaegbu Florence	R. L. Polk Co.
	Frazier	R. L. Polk Co.
	Kimber	R. L. Polk Co.
1985	Ramin Anita F	Jackson
	Mezger Dee Ann	Jackson
	Maeda	Jackson
	Vacant	Jackson
	Jesmore Curnow	Jackson
	Moore Eaton	Jackson
1975	Warwick House apts	R. L. Polk Co.
	Matsuoka Paul	R. L. Polk Co.
	n Turner Roma	R. L. Polk Co.
	Williams Walter	R. L. Polk Co.
	Binford Robt	R. L. Polk Co.
	Perkins Don	R. L. Polk Co.
	Hardrick Helen	R. L. Polk Co.
	n Glass D	R. L. Polk Co.
	n Waltemath Doug	R. L. Polk Co.
1970	WARWICK HOUSE APTS	R. L. Polk Co.
	N MORGAN CAPOL J	R. L. Polk Co.
	KLEMENZ CHARLES A	R. L. Polk Co.
	BUDIN ELLIS J	R. L. Polk Co.
	N VACANT	R. L. Polk Co.
	TURMAN MARIANNE W	R. L. Polk Co.
	N COKER GARY C	R. L. Polk Co.
	S VACANT	R. L. Polk Co.
	N PHIPPS W	R. L. Polk Co.
1966	WARWICK HOUSE APTS	Jackson
	N SMITH FRANK E	Jackson

<u>Year</u>	<u>Uses</u>	Source
1966	JACKSON NETTILOU	Jackson
	TAPP MARY L	Jackson
	SCOTT SHARON K	Jackson
	BROOKS BARBARA H	Jackson
	SMITH SALLY S	Jackson
	N PATTERSON LANA K MRS	Jackson
	SUTTON JACK	Jackson
	N NO RETURN	Jackson
	N JOHNSON KAREN	Jackson

3954 WARWICK BLVD

<u>Year</u>	<u>Uses</u>	<u>Source</u>
2006	Stephan J Antonopoulos	Cole Information Services
2000	Antonopoulos Stephanie C	R. L. Polk Co. Publishers
1990	Hilton Thos W	R. L. Polk Co.
1985	Childers Randy	Jackson
1980	Vacant	R. L. Polk Co., Publishers
1975	Robinson Robt Rev	R. L. Polk Co.
1970	COLWELL VIRGIL R JR	R. L. Polk Co.
1966	VACANT	Jackson
1961	Walker Vilena	R. L. Polk Co.
1956	Hamlin Ida M Mrs	R. L. Polk Co.
1951	Hamlin Ida M Mrs	R. L. Polk Co.
1945	Spencer Lotus L Mrs	Gate City Directory Co.
1940	Hamlin Ida M Mrs	Gate City Directory Co.
1935	Hamlin Ida M Mrs	Gate City Directory Co.
1930	Hamlin Ida M Mrs	Gate City Directory Co., Publishers
1925	Mrs Ida N Hamlin	Gate City Directory Co.
1920	lda M Hamlin	Gate City Directory Co.

3955 WARWICK BLVD

<u>Year</u>	<u>Uses</u>	<u>Source</u>
2006	K Angelo	Cole Information Services
	Jesus Arevalo	Cole Information Services
	Martin B Gomez	Cole Information Services
	D Price	Cole Information Services
	Geory Summerow	Cole Information Services
	Carlos Veneroso	Cole Information Services
	Apartments	Cole Information Services

<u>Year</u>	<u>Uses</u>	<u>Source</u>
2000	West Dayna	R. L. Polk Co. Publishers
	Nordack lan T	R. L. Polk Co. Publishers
	St 1001 Kimbarly M	R. L. Polk Co. Publishers
	Hammer Molly B	R. L. Polk Co. Publishers
	Shank Darin N	R. L. Polk Co. Publishers
1990	Apartments	R. L. Polk Co.
	Smith	R. L. Polk Co.
	Myles Jeanette E	R. L. Polk Co.
	Babick	R. L. Polk Co.
	Short Richard	R. L. Polk Co.
	Williams	R. L. Polk Co.
	White	R. L. Polk Co.
1985	Apartments	Jackson
	Garcia John	Jackson
	Yazdani	Jackson
	Saleh Mustafa A	Jackson
	Hastings Barry	Jackson
	Saxer	Jackson
	Votruba Ladene J	Jackson
1980	Apartments	R. L. Polk Co., Publishers
	Vacant	R. L. Polk Co., Publishers
1975	Apartments	R. L. Polk Co.
	Hitchye Arnold	R. L. Polk Co.
	Lofton B R	R. L. Polk Co.
	Gurss John	R. L. Polk Co.
	Herzog J Mrs	R. L. Polk Co.
	Perry Floyd	R. L. Polk Co.
	Votruba L J	R. L. Polk Co.
1970	APARTMENTS	R. L. Polk Co.
	KARY FRANK R	R. L. Polk Co.
	JUSTUS HERSCHEL C	R. L. Polk Co.
	SOKKOLOVE HOWARD	R. L. Polk Co.
	SWOVELAN EDW	R. L. Polk Co.
	SANDAHL JOAN	R. L. Polk Co.
	JACKSON J	R. L. Polk Co.
1966	GRIGG BARTON K	Jackson
	INKS SAUNDRA	Jackson
	PARRIS EDDIE L	Jackson

<u>Year</u>	<u>Uses</u>	<u>Source</u>
1961	Saundiers Gordon T	R. L. Polk Co.
	Elliott Roy L	R. L. Polk Co.
	Cousins J R contr	R. L. Polk Co.
1956	Rieders Robt R	R. L. Polk Co.
	Campfield Joseph E	R. L. Polk Co.
	Robinson Venita Mrs	R. L. Polk Co.
	Elliott Roy L	R. L. Polk Co.
1951	No return	R. L. Polk Co.
1945	Hoyt Raymond A	Gate City Directory Co.
1940	Connelly Chas H	Gate City Directory Co.
1935	Horan Chas F	Gate City Directory Co.
1930	Cutlip Taylor	Gate City Directory Co., Publishers
1925	Mrs Margaret Ingraham	Gate City Directory Co.
1940 1935 1930	Connelly Chas H Horan Chas F Cutlip Taylor	Gate City Directory Co. Gate City Directory Co. Gate City Directory Co., Publishers

3957 WARWICK BLVD

<u>Year</u>	<u>Uses</u>	<u>Source</u>
2006	Apartments	Cole Information Services
	George R Bateman Jr	Cole Information Services
	Debbie I Deaver	Cole Information Services
	Jorge Calvo	Cole Information Services
	Valerie Hull	Cole Information Services
2000	2 Jackson John A	R. L. Polk Co. Publishers
	3 4 Not Verified 2 Apts	R. L. Polk Co. Publishers
	3 4 Not Verified 2 Apts	R. L. Polk Co. Publishers
	Hodes Sue A	R. L. Polk Co. Publishers
1990	Apartments	R. L. Polk Co.
	Hadley R G	R. L. Polk Co.
	Roberts Michl	R. L. Polk Co.
	Vacant	R. L. Polk Co.
	Jenkins Todd	R. L. Polk Co.
	Murphy	R. L. Polk Co.
	Battenfield Wyatt	R. L. Polk Co.
1985	Pierce Willa M Mrs	Jackson
	Mansour	Jackson
	Chamberlain Louise	Jackson
	Apartments	Jackson
	Albers Fredrick J	Jackson
	Benson Ross	Jackson
	Snodgrass Alan L	Jackson

<u>Year</u>	<u>Uses</u>	Source
1980	Apartments	R. L. Polk Co., Publishers
	Palmerken L	R. L. Polk Co., Publishers
	Vacant	R. L. Polk Co., Publishers
	Beneccio Ray A	R. L. Polk Co., Publishers
	Luper Larry	R. L. Polk Co., Publishers
	Vacant	R. L. Polk Co., Publishers
1975	Apartments	R. L. Polk Co.
	Boley Wendey	R. L. Polk Co.
	0defey Jerry D	R. L. Polk Co.
	Howard Wm	R. L. Polk Co.
	Edwards Frank	R. L. Polk Co.
	Hatcher B	R. L. Polk Co.

3958 WARWICK BLVD

<u>Year</u>	<u>Uses</u>	Source
2006	Randall J Paske	Cole Information Services
	Apartments	Cole Information Services
	Elbert M Henderson	Cole Information Services
2000	2 R Not Veritfid	R. L. Polk Co. Publishers
1990	No Return	R. L. Polk Co.
1985	Huse K	Jackson
1980	Depasquale P	R. L. Polk Co., Publishers
	Schulze Robin	R. L. Polk Co., Publishers
1975	Beeson Dillard	R. L. Polk Co.
1970	BEESON DILLARD	R. L. Polk Co.
1966	BESSON DILLARD	Jackson
1961	Beeson Dillard B	R. L. Polk Co.
1956	Beeson Dillard	R. L. Polk Co.
1951	Stewart Nell G Mrs	R. L. Polk Co.
	Knight Daye L	R. L. Polk Co.
1945	Teeters J Edw	Gate City Directory Co.
1940	Teeters J Edw	Gate City Directory Co.
1935	Mc Collough Bolin P	Gate City Directory Co.
1930	Hendron E Harold	Gate City Directory Co., Publishers
1925	Arthur W Sharpsteen	Gate City Directory Co.
1920	Sami E Harburger	Gate City Directory Co.

3959 WARWICK BLVD

<u>Year</u>	<u>Uses</u>	<u>Source</u>
1975	New Warwick House	R. L. Polk Co.
1970	VACANT	R. L. Polk Co.
1966	MULLIN D A a	Jackson
	BROWN WM J	Jackson
	ROBINETTE RONALD A	Jackson
	ROHRE ADELE M	Jackson
	SANDERS DALE	Jackson
	SHELLEY JANE D MRS	Jackson
1961	Mullin 1D A	R. L. Polk Co.
	Sachan Ida M	R. L. Polk Co.
1956	Mullin D A	R. L. Polk Co.
1951	Mullin D A	R. L. Polk Co.
1945	Nichols Wm M	Gate City Directory Co.
1940	Littleton Emma G Mrs	Gate City Directory Co.
1935	add Sanford B	Gate City Directory Co.
1930	Ladd S B	Gate City Directory Co., Publishers
1925	Sanford B Ladd	Gate City Directory Co.
1920	Sanford B Ladd	Gate City Directory Co.

3964 WARWICK BLVD

<u>Year</u>	<u>Uses</u>	<u>Source</u>
2006	Eric Canseco	Cole Information Services
	Nicholas Foster	Cole Information Services
	Rose Gall	Cole Information Services
2000	Ashby Jonathan	R. L. Polk Co. Publishers
	Wilson David C	R. L. Polk Co. Publishers
	Not Verified	R. L. Polk Co. Publishers
	Rios Gloria A	R. L. Polk Co. Publishers
	Gates Harvey D H	R. L. Polk Co. Publishers
1990	Apartments	R. L. Polk Co.
	Vacant	R. L. Polk Co.
	Timmons D	R. L. Polk Co.
	Greiner J	R. L. Polk Co.
	Redburn Dennis J	R. L. Polk Co.
1985	Apartments	Jackson
	Bowman	Jackson
	Gilbreath	Jackson
	Ripke Ursula	Jackson

<u>Year</u>	<u>Uses</u>	<u>Source</u>
1980	Apartments	R. L. Polk Co., Publishers
	Vacant	R. L. Polk Co., Publishers
	No Return	R. L. Polk Co., Publishers
	Vacant	R. L. Polk Co., Publishers
	Rowan Becca A	R. L. Polk Co., Publishers
	Bonds Ted	R. L. Polk Co., Publishers
	Swearingen Lon	R. L. Polk Co., Publishers
1975	No Return	R. L. Polk Co.
1970	DAVIS LYNN T	R. L. Polk Co.
1966	DAVIS LYNN T e	Jackson
1961	Davis Lynn T B	R. L. Polk Co.
1956	Heatlh Chester V	R. L. Polk Co.
1951	Crawford Velma Mrs	R. L. Polk Co.
1945	Crawford Foster	Gate City Directory Co.
	Caudle Agnes Mrs	Gate City Directory Co.
1940	Lovell Carrie Mrs	Gate City Directory Co.
1935	Newton Wm H	Gate City Directory Co.
	chiropodist	Gate City Directory Co.
1930	Cooper Esther E Mrs	Gate City Directory Co., Publishers
1925	Mrs Flora Strawn	Gate City Directory Co.
1920	John B Bostic	Gate City Directory Co.

3966 WARWICK BLVD

<u>Year</u>	<u>Uses</u>	<u>Source</u>
2006	Apartments	Cole Information Services
	Byron H Bremer	Cole Information Services
	Henry Bremer	Cole Information Services
	Jennifer Cook	Cole Information Services
	Justin Copling	Cole Information Services
	Marquita Hair	Cole Information Services
	Jerry Knaack	Cole Information Services
	Eddy Lammons	Cole Information Services
	Jason Lowe	Cole Information Services
	Rosie A Martin	Cole Information Services
	Allsa Phillips	Cole Information Services
	Amy R Phillips	Cole Information Services
	Matthew Ricks	Cole Information Services
2000	Detwiller Kristna	R. L. Polk Co. Publishers
	Winger D	R. L. Polk Co. Publishers

<u>Year</u>	<u>Uses</u>	<u>Source</u>
2000	1 3 Not Verified 3 AA ts	R. L. Polk Co. Publishers
	1 3 Not Verified 3 AA ts	R. L. Polk Co. Publishers
1990	Apartments	R. L. Polk Co.
	Vacant	R. L. Polk Co.
1985	Apartments	Jackson
	Martin P Scott	Jackson
	Whittaker Kay	Jackson
	Chapin Jas	Jackson
1980	Apartments	R. L. Polk Co., Publishers
	Dolan David	R. L. Polk Co., Publishers
	Briggs Leon	R. L. Polk Co., Publishers
	Rister D	R. L. Polk Co., Publishers
	Ferguson Nick	R. L. Polk Co., Publishers
1975	Hoh Peter	R. L. Polk Co.
1970	BERNATIS CHRIS	R. L. Polk Co.
	THWEATT JOSEPH	R. L. Polk Co.
1966	BURKE JOHN F	Jackson
	MANN GARY L	Jackson
	SAUNDERS DAVID	Jackson
	HARDER RAYMOND A	Jackson
1961	Bartlett Betty L	R. L. Polk Co.
	Trader Robt	R. L. Polk Co.
1956	Griffith Powell C	R. L. Polk Co.
1951	Harris Alvin T	R. L. Polk Co.
1945	Davis Lewis A	Gate City Directory Co.
1940	Davis Lewis A	Gate City Directory Co.
1935	OReilly Frank L	Gate City Directory Co.
1930	OReilly Frank L	Gate City Directory Co., Publishers
1925	Frank L OReilly	Gate City Directory Co.
1920	Frank OReilly	Gate City Directory Co.

WARWICK CT

3838 WARWICK CT

<u>Year</u>	<u>Uses</u>	<u>Source</u>
1956	Glenn John B	R. L. Polk Co.

TARGET PROPERTY: ADDRESS NOT IDENTIFIED IN RESEARCH SOURCE

The following Target Property addresses were researched for this report, and the addresses were not identified in the research source.

Address Researched	Address Not Identified in Research Source
300 E. 39th Street	1990, 1985, 1980, 1975, 1970, 1966, 1961, 1956, 1951, 1945, 1940, 1935, 1930, 1925, 1920, 1909

ADJOINING PROPERTY: ADDRESSES NOT IDENTIFIED IN RESEARCH SOURCE

The following Adjoining Property addresses were researched for this report, and the addresses were not identified in research source.

Address Researched	Address Not Identified in Research Source
111 39TH E	2006, 2000, 1995, 1990, 1985, 1980, 1975, 1970, 1966, 1961, 1956, 1925, 1909
111 39TH ST E	2006, 2000, 1995, 1990, 1985, 1980, 1975, 1970, 1966, 1961, 1956, 1951, 1945, 1940, 1935, 1930, 1920, 1909
123 39TH E	2006, 2000, 1995, 1990, 1985, 1980, 1975, 1970, 1966, 1961, 1945, 1940, 1935, 1930, 1925, 1920, 1909
123 39TH ST E	2006, 2000, 1995, 1990, 1985, 1980, 1975, 1970, 1956, 1951, 1945, 1940, 1935, 1930, 1925, 1920, 1909
131 39TH E	2006, 2000, 1990, 1985, 1980, 1975, 1970, 1966, 1961, 1956, 1951, 1945, 1940, 1935, 1930, 1925, 1920, 1909
131 39TH ST E	2006, 2000, 1995, 1966, 1961, 1956, 1951, 1945, 1940, 1935, 1930, 1925, 1920, 1909
131 E 39TH ST	1995, 1990, 1985, 1980, 1975, 1970, 1966, 1961, 1956, 1951, 1945, 1940, 1935, 1930, 1925, 1920, 1909
133 39TH ST E	2006, 2000, 1995, 1990, 1985, 1980, 1970, 1966, 1961, 1956, 1951, 1945, 1940, 1935, 1930, 1925, 1920, 1909
200 39TH ST E	2006, 2000, 1995, 1985, 1975, 1970, 1966, 1961, 1956, 1951, 1945, 1940, 1935, 1930, 1925, 1920, 1909
201 39TH ST E	2006, 2000, 1995, 1985, 1956, 1951, 1945, 1940, 1935, 1930, 1925, 1920, 1909
203 39TH E	2006, 2000, 1995, 1990, 1985, 1980, 1975, 1970, 1966, 1961, 1951, 1945, 1940, 1935, 1930, 1925, 1920, 1909
203 39TH ST E	2006, 2000, 1995, 1985, 1956, 1951, 1945, 1940, 1935, 1930, 1925, 1920, 1909
205 39TH E	2006, 2000, 1995, 1990, 1985, 1980, 1975, 1970, 1966, 1961, 1956, 1945, 1940, 1935, 1930, 1925, 1920, 1909
205 39TH ST E	2006, 2000, 1995, 1990, 1985, 1956, 1951, 1945, 1940, 1935, 1930, 1925, 1920, 1909
207 39TH E	2006, 2000, 1995, 1990, 1985, 1980, 1975, 1970, 1966, 1961, 1925, 1909
207 39TH ST E	2006, 2000, 1995, 1990, 1956, 1951, 1945, 1940, 1935, 1930, 1920, 1909
209 39TH E	2006, 2000, 1995, 1990, 1985, 1980, 1975, 1970, 1966, 1961, 1925, 1909
209 39TH ST E	2006, 2000, 1995, 1990, 1956, 1951, 1945, 1940, 1935, 1930, 1920, 1909

Address Researched	Address Not Identified in Research Source
210 39TH E	2006, 2000, 1995, 1990, 1985, 1980, 1975, 1970, 1966, 1961, 1925, 1920, 1909
211 39TH E	2006, 2000, 1995, 1990, 1985, 1980, 1975, 1970, 1966, 1961, 1925, 1920, 1909
211 39TH ST E	2006, 2000, 1995, 1990, 1980, 1956, 1951, 1945, 1940, 1935, 1930, 1920, 1909
212 39TH E	2006, 2000, 1995, 1990, 1985, 1980, 1975, 1970, 1966, 1961, 1925, 1920, 1909
214 39TH E	2006, 2000, 1995, 1990, 1985, 1980, 1975, 1970, 1966, 1961, 1945, 1925, 1920, 1909
215 39TH E	2006, 2000, 1995, 1990, 1985, 1980, 1975, 1970, 1966, 1961, 1951, 1945, 1940, 1935, 1930, 1925, 1920, 1909
215 39TH ST E	2006, 2000, 1995, 1990, 1985, 1980, 1956, 1951, 1945, 1940, 1935, 1930, 1925, 1920, 1909
217 39TH E	2006, 2000, 1995, 1990, 1985, 1980, 1975, 1970, 1966, 1961, 1930, 1925, 1920, 1909
217 39TH ST E	2006, 2000, 1995, 1990, 1985, 1980, 1956, 1951, 1945, 1940, 1935, 1930, 1925, 1920, 1909
219 39TH E	2006, 2000, 1995, 1990, 1985, 1980, 1975, 1970, 1966, 1961, 1951, 1945, 1925, 1920, 1909
219 39TH ST E	2006, 2000, 1995, 1990, 1985, 1980, 1975, 1956, 1951, 1945, 1940, 1935, 1930, 1925, 1920, 1909
221 39TH E	2006, 2000, 1995, 1990, 1985, 1980, 1975, 1970, 1966, 1961, 1940, 1925, 1920, 1909
221 39TH ST E	2006, 2000, 1995, 1990, 1985, 1980, 1956, 1951, 1945, 1940, 1935, 1930, 1925, 1920, 1909
315 39TH E	2006, 2000, 1990, 1985, 1980, 1975, 1970, 1966, 1961, 1925, 1920, 1909
315 39TH ST E	2006, 2000, 1995, 1956, 1951, 1945, 1940, 1935, 1930, 1925, 1920, 1909
315 E 39TH ST	2000, 1995, 1990, 1985, 1980, 1975, 1970, 1966, 1961, 1956, 1951, 1945, 1940, 1935, 1930, 1925, 1920, 1909
330 E 39TH ST	2006, 1995, 1990, 1985, 1980, 1975, 1970, 1966, 1961, 1956, 1951, 1945, 1940, 1935, 1930, 1925, 1920, 1909
3800 GILLHAM RD	2006, 2000, 1995, 1990, 1985, 1980, 1975, 1970, 1966, 1961, 1956, 1951, 1945, 1940, 1935, 1930, 1920, 1909
3800 MCGEE	2006, 2000, 1990, 1985, 1980, 1975, 1970, 1966, 1961, 1956, 1951, 1930, 1925, 1920, 1909
3800 MCGEE ST	2006, 2000, 1995, 1951, 1945, 1940, 1935, 1930, 1925, 1920, 1909
3801 GILLHAM RD	1995, 1940, 1935, 1930, 1925, 1920, 1909
3804 GILLHAM RD	2006, 2000, 1995, 1990, 1985, 1980, 1975, 1970, 1966, 1961, 1956, 1951, 1945, 1940, 1935, 1930, 1920, 1909
3804 MCGEE	2006, 2000, 1990, 1985, 1980, 1975, 1970, 1966, 1961, 1956, 1951, 1930, 1925, 1920, 1909
3804 MCGEE ST	2006, 2000, 1995, 1951, 1945, 1940, 1935, 1930, 1925, 1920, 1909
3807 GILLHAM RD	1940, 1935, 1930, 1925, 1920, 1909
3807 WARWICK	2006, 2000, 1990, 1985, 1980, 1975, 1970, 1966, 1961, 1956, 1951, 1945, 1940, 1935, 1930, 1925, 1920, 1909
3807 WARWICK BLVD	2006, 2000, 1995, 1909

Address Researched	Address Not Identified in Research Source
3808 GILLHAM RD	2006, 2000, 1995, 1990, 1985, 1980, 1975, 1970, 1966, 1961, 1956, 1951, 1945, 1940, 1935, 1930, 1920, 1909
3808 MCGEE	2006, 2000, 1990, 1985, 1980, 1975, 1970, 1966, 1961, 1956, 1951, 1930, 1925, 1920, 1909
3808 MCGEE ST	2006, 2000, 1995, 1951, 1945, 1940, 1935, 1930, 1925, 1920, 1909
3809 WARWICK	2006, 2000, 1990, 1985, 1980, 1975, 1970, 1966, 1961, 1956, 1951, 1945, 1940, 1935, 1930, 1925, 1920, 1909
3809 WARWICK BLVD	2006, 2000, 1995, 1909
3810 WARWICK	2006, 2000, 1990, 1985, 1980, 1975, 1970, 1966, 1961, 1956, 1951, 1945, 1940, 1935, 1930, 1925, 1920, 1909
3810 WARWICK BLVD	1995, 1990, 1985, 1909
3811 WARWICK	2006, 2000, 1990, 1985, 1980, 1975, 1970, 1966, 1961, 1956, 1951, 1945, 1940, 1935, 1930, 1925, 1920, 1909
3811 WARWICK BLVD	2006, 2000, 1995, 1909
3812 MCGEE	2006, 2000, 1990, 1985, 1980, 1975, 1970, 1966, 1961, 1956, 1951, 1930, 1925, 1920, 1909
3812 MCGEE ST	2006, 2000, 1995, 1980, 1951, 1945, 1940, 1935, 1930, 1925, 1920, 1909
3814 WARWICK	2006, 2000, 1990, 1985, 1980, 1975, 1970, 1966, 1961, 1956, 1951, 1945, 1940, 1935, 1930, 1925, 1920, 1909
3814 WARWICK BLVD	1995, 1909
3816 GILLHAM RD	2006, 2000, 1995, 1990, 1985, 1980, 1975, 1970, 1966, 1961, 1956, 1951, 1945, 1940, 1935, 1930, 1909
3816 MCGEE	2006, 2000, 1990, 1985, 1980, 1975, 1970, 1966, 1961, 1956, 1951, 1930, 1925, 1920, 1909
3816 MCGEE ST	2006, 2000, 1995, 1951, 1945, 1940, 1935, 1930, 1925, 1920, 1909
3816 WARWICK BLVD	2006, 2000, 1995, 1990, 1985, 1980, 1975, 1970, 1966, 1961, 1956, 1951, 1945, 1940, 1935, 1930, 1920, 1909
3817 WARWICK	2006, 2000, 1990, 1985, 1980, 1975, 1970, 1966, 1961, 1956, 1951, 1945, 1940, 1935, 1930, 1925, 1920, 1909
3817 WARWICK BLVD	2006, 2000, 1995, 1990, 1909
3818 WARWICK	2006, 2000, 1990, 1985, 1980, 1975, 1970, 1966, 1961, 1956, 1951, 1945, 1940, 1935, 1930, 1925, 1920, 1909
3818 WARWICK BLVD	1995, 1909
3819 WARWICK	2006, 2000, 1990, 1985, 1980, 1975, 1970, 1966, 1961, 1956, 1951, 1945, 1940, 1935, 1930, 1925, 1920, 1909
3819 WARWICK BLVD	2006, 2000, 1995, 1985, 1980, 1920, 1909
3820 GILLHAM RD	2006, 2000, 1995, 1990, 1985, 1980, 1975, 1970, 1966, 1961, 1956, 1951, 1945, 1940, 1935, 1930, 1920, 1909
3820 MCGEE	2006, 2000, 1990, 1985, 1980, 1975, 1970, 1966, 1961, 1956, 1951, 1930, 1925, 1920, 1909
3820 MCGEE ST	2006, 2000, 1995, 1951, 1945, 1940, 1935, 1930, 1925, 1920, 1909
3820 WARWICK	2006, 2000, 1990, 1985, 1980, 1975, 1970, 1966, 1961, 1956, 1951, 1945, 1940, 1935, 1930, 1925, 1920, 1909

Address Researched	Address Not Identified in Research Source
3820 WARWICK BLVD	2006, 1995, 1909
3821 GILLHAM RD	1909
3821 WARWICK	2006, 2000, 1990, 1985, 1980, 1975, 1970, 1966, 1961, 1956, 1951, 1945, 1940, 1935, 1930, 1925, 1920, 1909
3821 WARWICK BLVD	2006, 2000, 1995, 1909
3823 WARWICK	2006, 2000, 1990, 1985, 1980, 1975, 1970, 1966, 1961, 1956, 1951, 1945, 1940, 1935, 1930, 1925, 1920, 1909
3823 WARWICK BLVD	2006, 2000, 1995, 1990, 1985, 1975, 1970, 1966, 1935, 1930, 1925, 1920, 1909
3824 WARWICK	2006, 2000, 1990, 1985, 1980, 1975, 1970, 1966, 1961, 1956, 1951, 1945, 1940, 1935, 1930, 1925, 1920, 1909
3824 WARWICK BLVD	1995, 1966, 1935, 1920, 1909
3825 WARWICK	2006, 2000, 1990, 1985, 1980, 1975, 1970, 1966, 1961, 1956, 1951, 1945, 1940, 1935, 1930, 1925, 1920, 1909
3825 WARWICK BLVD	2006, 2000, 1995, 1985, 1980, 1975, 1909
3826 GILLHAM RD	2006, 2000, 1995, 1990, 1985, 1975, 1970, 1966, 1961, 1956, 1951, 1945, 1940, 1935, 1930, 1920, 1909
3826 MCGEE	2006, 2000, 1990, 1985, 1980, 1975, 1970, 1966, 1961, 1956, 1951, 1930, 1925, 1920, 1909
3826 MCGEE ST	2006, 2000, 1995, 1951, 1945, 1940, 1935, 1930, 1925, 1920, 1909
3826 WARWICK	2006, 2000, 1990, 1985, 1980, 1975, 1970, 1966, 1961, 1956, 1951, 1945, 1940, 1935, 1930, 1925, 1920, 1909
3826 WARWICK BLVD	1995, 1966, 1935, 1909
3828 WARWICK	2006, 2000, 1990, 1985, 1980, 1975, 1970, 1966, 1961, 1956, 1951, 1945, 1940, 1935, 1930, 1925, 1920, 1909
3828 WARWICK BLVD	1995, 1980, 1966, 1909
3829 WARWICK	2006, 2000, 1990, 1985, 1980, 1975, 1970, 1966, 1961, 1956, 1951, 1945, 1940, 1935, 1930, 1925, 1920, 1909
3830 WARWICK	2006, 2000, 1990, 1985, 1980, 1975, 1970, 1966, 1961, 1956, 1951, 1945, 1940, 1935, 1930, 1925, 1920, 1909
3830 WARWICK BLVD	1995, 1985, 1980, 1966, 1909
3832 WARWICK BLVD	2000, 1995, 1990, 1985, 1975, 1970, 1966, 1909
3833 WARWICK BLVD	2006, 2000, 1995, 1990, 1985, 1980, 1975, 1970, 1966, 1961, 1956, 1951, 1945, 1940, 1935, 1925, 1920, 1909
3836 WARWICK BLVD	2006, 2000, 1995, 1990, 1985, 1980, 1975, 1970, 1966, 1961, 1956, 1951, 1945, 1940, 1935, 1930, 1909
3838 MCGEE	2006, 2000, 1995, 1990, 1985, 1980, 1975, 1970, 1966, 1961, 1956, 1951, 1930, 1925, 1920, 1909
3838 MCGEE ST	2006, 2000, 1995, 1990, 1985, 1980, 1975, 1970, 1966, 1961, 1951, 1945, 1940, 1935, 1930, 1925, 1920, 1909
3838 WARWICK CT	2006, 2000, 1995, 1990, 1985, 1980, 1975, 1970, 1966, 1961, 1951, 1945, 1940, 1935, 1930, 1925, 1920, 1909
384 E 39TH ST	2000, 1995, 1990, 1985, 1980, 1975, 1970, 1966, 1961, 1956, 1951, 1945, 1940, 1935, 1930, 1925, 1920, 1909

Address Researched	Address Not Identified in Research Source
3840 MCGEE	2006, 2000, 1995, 1990, 1985, 1980, 1975, 1970, 1966, 1961, 1956, 1951, 1930, 1925, 1920, 1909
3840 MCGEE ST	2006, 2000, 1995, 1990, 1985, 1980, 1975, 1970, 1966, 1961, 1951, 1945, 1940, 1935, 1930, 1925, 1920, 1909
3840 WARWICK BLVD	2000, 1995, 1990, 1985, 1980, 1975, 1970, 1966, 1961, 1956, 1951, 1945, 1940, 1935, 1930, 1925, 1920, 1909
3844 MCGEE	2006, 2000, 1995, 1990, 1985, 1980, 1975, 1970, 1966, 1961, 1956, 1951, 1930, 1925, 1920, 1909
3844 MCGEE ST	2006, 2000, 1995, 1990, 1985, 1980, 1975, 1970, 1966, 1961, 1951, 1945, 1940, 1935, 1930, 1925, 1920, 1909
3845 MCGEE	2006, 2000, 1990, 1985, 1980, 1975, 1970, 1966, 1961, 1956, 1951, 1930, 1925, 1920, 1909
3845 MCGEE ST	2006, 2000, 1995, 1951, 1945, 1940, 1935, 1930, 1925, 1920, 1909
3900 LOCUST	2006, 2000, 1990, 1985, 1980, 1975, 1970, 1966, 1961, 1956, 1951, 1945, 1940, 1935, 1930, 1925, 1920, 1909
3900 WARWICK BLVD	2006, 2000, 1995, 1990, 1985, 1980, 1975, 1970, 1966, 1961, 1956, 1951, 1945, 1940, 1935, 1930, 1925, 1909
3901 WARWICK	2006, 2000, 1990, 1985, 1980, 1975, 1970, 1966, 1961, 1956, 1951, 1945, 1940, 1935, 1930, 1925, 1920, 1909
3901 WARWICK BLVD	2006, 2000, 1995, 1956, 1909
3903 WARWICK	2006, 2000, 1990, 1985, 1980, 1975, 1970, 1966, 1961, 1956, 1951, 1945, 1940, 1935, 1930, 1925, 1920, 1909
3903 WARWICK BLVD	2006, 2000, 1995, 1909
3904 MCGEE	2006, 2000, 1990, 1985, 1980, 1975, 1970, 1966, 1961, 1956, 1951, 1930, 1925, 1920, 1909
3904 MCGEE ST	2006, 2000, 1995, 1951, 1945, 1940, 1935, 1930, 1925, 1920, 1909
3904 WARWICK BLVD	2006, 2000, 1995, 1990, 1985, 1980, 1975, 1970, 1966, 1961, 1956, 1951, 1909
3905 WARWICK	2006, 2000, 1990, 1985, 1980, 1975, 1970, 1966, 1961, 1956, 1951, 1945, 1940, 1935, 1930, 1925, 1920, 1909
3905 WARWICK BLVD	2006, 2000, 1995, 1909
3906 WARWICK	2006, 2000, 1990, 1985, 1980, 1975, 1970, 1966, 1961, 1956, 1951, 1945, 1940, 1935, 1930, 1925, 1920, 1909
3906 WARWICK BLVD	2006, 2000, 1995, 1985, 1909
3908 MCGEE	2006, 2000, 1990, 1985, 1980, 1975, 1970, 1966, 1961, 1956, 1951, 1930, 1925, 1920, 1909
3908 MCGEE ST	2006, 2000, 1995, 1951, 1945, 1940, 1935, 1930, 1925, 1920, 1909
3909 LOCUST	2006, 2000, 1990, 1985, 1980, 1975, 1970, 1966, 1961, 1956, 1951, 1945, 1940, 1935, 1930, 1925, 1920, 1909
3910 WARWICK	2006, 2000, 1990, 1985, 1980, 1975, 1970, 1966, 1961, 1956, 1951, 1945, 1940, 1935, 1930, 1925, 1920, 1909
3910 WARWICK BLVD	2006, 2000, 1995, 1990, 1985, 1980, 1909
3911 OAK	2006, 2000, 1995, 1990, 1985, 1980, 1975, 1970, 1966, 1961, 1956, 1940, 1925, 1909
3911 OAK ST	2006, 2000, 1995, 1990, 1951, 1945, 1935, 1930, 1920, 1909

Address Researched	Address Not Identified in Research Source
3912 MCGEE	2006, 2000, 1990, 1985, 1980, 1975, 1970, 1966, 1961, 1956, 1951, 1930, 1925, 1920, 1909
3912 MCGEE ST	2006, 2000, 1995, 1951, 1945, 1940, 1935, 1930, 1925, 1920, 1909
3912 WARWICK	2006, 2000, 1990, 1985, 1980, 1975, 1970, 1966, 1961, 1956, 1951, 1945, 1940, 1935, 1930, 1925, 1920, 1909
3912 WARWICK BLVD	2006, 2000, 1995, 1990, 1985, 1980, 1909
3914 LOCUST	2006, 2000, 1995, 1990, 1985, 1980, 1975, 1970, 1966, 1961, 1956, 1951, 1925, 1909
3914 LOCUST ST	2006, 2000, 1995, 1990, 1980, 1945, 1940, 1935, 1930, 1920, 1909
3914 WARWICK	2006, 2000, 1990, 1985, 1980, 1975, 1970, 1966, 1961, 1956, 1951, 1945, 1940, 1935, 1930, 1925, 1920, 1909
3914 WARWICK BLVD	1995, 1909
3915 MCGEE ST	2006, 2000, 1995, 1980, 1975, 1970, 1966, 1961, 1956, 1951, 1945, 1940, 1935, 1930, 1925, 1920, 1909
3915 OAK	2006, 2000, 1995, 1990, 1985, 1980, 1975, 1970, 1966, 1961, 1956, 1940, 1925, 1909
3915 OAK ST	2006, 2000, 1995, 1990, 1951, 1945, 1935, 1930, 1920, 1909
3916 LOCUST	2006, 2000, 1995, 1990, 1985, 1980, 1975, 1970, 1966, 1961, 1956, 1951, 1925, 1909
3916 LOCUST ST	2006, 2000, 1995, 1990, 1945, 1940, 1935, 1930, 1920, 1909
3916 MCGEE	2006, 2000, 1990, 1985, 1980, 1975, 1970, 1966, 1961, 1956, 1951, 1930, 1925, 1920, 1909
3916 MCGEE ST	2006, 2000, 1995, 1990, 1985, 1980, 1951, 1945, 1940, 1935, 1930, 1925, 1920, 1909
3916 WARWICK	2006, 2000, 1990, 1985, 1980, 1975, 1970, 1966, 1961, 1956, 1951, 1945, 1940, 1935, 1930, 1925, 1920, 1909
3916 WARWICK BLVD	1995, 1909
3917 OAK	2006, 2000, 1995, 1990, 1985, 1980, 1975, 1970, 1966, 1961, 1956, 1940, 1925, 1909
3917 OAK ST	2006, 2000, 1995, 1990, 1985, 1951, 1945, 1935, 1930, 1920, 1909
3917 WARWICK	2006, 2000, 1990, 1985, 1980, 1975, 1970, 1966, 1961, 1956, 1951, 1945, 1940, 1935, 1930, 1925, 1920, 1909
3917 WARWICK BLVD	2006, 2000, 1995, 1909
3918 MCGEE	2006, 2000, 1990, 1985, 1980, 1975, 1970, 1966, 1961, 1956, 1951, 1930, 1925, 1920, 1909
3918 MCGEE ST	1995, 1951, 1945, 1940, 1935, 1930, 1925, 1920, 1909
3918 WARWICK	2006, 2000, 1990, 1985, 1980, 1975, 1970, 1966, 1961, 1956, 1951, 1945, 1940, 1935, 1930, 1925, 1920, 1909
3918 WARWICK BLVD	2006, 1995, 1920, 1909
3919 OAK	2006, 2000, 1995, 1990, 1985, 1980, 1975, 1970, 1966, 1961, 1956, 1940, 1925, 1909
3919 OAK ST	2006, 2000, 1995, 1990, 1951, 1945, 1935, 1930, 1920, 1909

Address Researched	Address Not Identified in Research Source
3919 WARWICK	2006, 2000, 1990, 1985, 1980, 1975, 1970, 1966, 1961, 1956, 1951, 1945, 1940, 1935, 1930, 1925, 1920, 1909
3919 WARWICK BLVD	2006, 2000, 1995, 1909
3920 LOCUST	2006, 2000, 1995, 1990, 1985, 1980, 1975, 1970, 1966, 1961, 1956, 1951, 1925, 1909
3920 LOCUST ST	2006, 2000, 1995, 1990, 1945, 1940, 1935, 1930, 1920, 1909
3920 MCGEE	2006, 2000, 1990, 1985, 1980, 1975, 1970, 1966, 1961, 1956, 1951, 1930, 1925, 1920, 1909
3920 MCGEE ST	1995, 1985, 1980, 1975, 1970, 1951, 1945, 1940, 1935, 1930, 1925, 1920, 1909
3920 WARWICK	2006, 2000, 1990, 1985, 1980, 1975, 1970, 1966, 1961, 1956, 1951, 1945, 1940, 1935, 1930, 1925, 1920, 1909
3920 WARWICK BLVD	1995, 1990, 1935, 1920, 1909
3921 OAK	2006, 2000, 1995, 1990, 1985, 1980, 1975, 1970, 1966, 1961, 1956, 1940, 1925, 1909
3921 OAK ST	2006, 2000, 1995, 1990, 1985, 1951, 1945, 1935, 1930, 1920, 1909
3921 WARWICK	2006, 2000, 1990, 1985, 1980, 1975, 1970, 1966, 1961, 1956, 1951, 1945, 1940, 1935, 1930, 1925, 1920, 1909
3921 WARWICK BLVD	1995, 1909
3922 LOCUST	2006, 2000, 1995, 1990, 1985, 1980, 1975, 1970, 1966, 1961, 1956, 1951, 1925, 1909
3922 LOCUST ST	2006, 2000, 1995, 1945, 1940, 1935, 1930, 1920, 1909
3923 OAK	2006, 2000, 1995, 1990, 1985, 1980, 1975, 1970, 1966, 1961, 1956, 1940, 1925, 1909
3923 OAK ST	2006, 2000, 1995, 1990, 1951, 1945, 1935, 1930, 1920, 1909
3923 WARWICK	2006, 2000, 1990, 1985, 1980, 1975, 1970, 1966, 1961, 1956, 1951, 1945, 1940, 1935, 1930, 1925, 1920, 1909
3923 WARWICK BLVD	1995, 1909
3924 LOCUST	2006, 2000, 1995, 1990, 1985, 1980, 1975, 1970, 1966, 1961, 1956, 1951, 1925, 1920, 1909
3924 LOCUST ST	2006, 2000, 1995, 1990, 1945, 1940, 1935, 1930, 1920, 1909
3924 MCGEE	2006, 2000, 1990, 1985, 1980, 1975, 1970, 1966, 1961, 1956, 1951, 1935, 1930, 1925, 1920, 1909
3924 MCGEE ST	1995, 1951, 1945, 1940, 1935, 1930, 1925, 1920, 1909
3924 WARWICK	2006, 2000, 1990, 1985, 1980, 1975, 1970, 1966, 1961, 1956, 1951, 1945, 1940, 1935, 1930, 1925, 1920, 1909
3924 WARWICK BLVD	1995, 1925, 1909
3926 WARWICK	2006, 2000, 1990, 1985, 1980, 1975, 1970, 1966, 1961, 1956, 1951, 1945, 1940, 1935, 1930, 1925, 1920, 1909
3926 WARWICK BLVD	1995, 1909
3927 OAK ST	2006, 2000, 1995, 1990, 1985, 1980, 1975, 1970, 1961, 1956, 1951, 1945, 1940, 1935, 1930, 1925, 1920, 1909

Address Researched	Address Not Identified in Research Source
3927 WARWICK	2006, 2000, 1990, 1985, 1980, 1975, 1970, 1966, 1961, 1956, 1951, 1945, 1940, 1935, 1930, 1925, 1920, 1909
3927 WARWICK BLVD	1995, 1990, 1909
3928 LOCUST	2006, 2000, 1995, 1990, 1985, 1980, 1975, 1970, 1966, 1961, 1956, 1951, 1925, 1920, 1909
3928 LOCUST ST	2006, 2000, 1995, 1990, 1980, 1945, 1940, 1935, 1930, 1920, 1909
3928 MCGEE	2006, 2000, 1990, 1985, 1980, 1975, 1970, 1966, 1961, 1956, 1951, 1935, 1930, 1925, 1920, 1909
3928 MCGEE ST	1995, 1951, 1945, 1940, 1935, 1930, 1925, 1920, 1909
3928 WARWICK BLVD	1995, 1909
3929 OAK	2006, 2000, 1995, 1990, 1985, 1980, 1975, 1970, 1966, 1961, 1956, 1940, 1925, 1909
3929 OAK ST	2006, 2000, 1995, 1990, 1951, 1945, 1935, 1930, 1920, 1909
3930 LOCUST	2006, 2000, 1995, 1990, 1985, 1980, 1975, 1970, 1966, 1961, 1956, 1951, 1925, 1920, 1909
3930 LOCUST ST	2006, 2000, 1995, 1990, 1980, 1945, 1940, 1935, 1930, 1920, 1909
3930 WARWICK	2006, 2000, 1990, 1985, 1980, 1975, 1970, 1966, 1961, 1956, 1951, 1945, 1940, 1935, 1930, 1925, 1920, 1909
3930 WARWICK BLVD	1995, 1909
3931 OAK	2006, 2000, 1995, 1990, 1985, 1980, 1975, 1970, 1966, 1961, 1956, 1940, 1925, 1920, 1909
3931 OAK ST	2006, 1995, 1951, 1945, 1935, 1930, 1925, 1920, 1909
3932 MCGEE	2006, 2000, 1990, 1985, 1980, 1975, 1970, 1966, 1961, 1956, 1951, 1935, 1930, 1925, 1920, 1909
3932 MCGEE ST	1995, 1951, 1945, 1940, 1935, 1930, 1925, 1920, 1909
3932 OAK	2006, 2000, 1995, 1990, 1985, 1980, 1975, 1970, 1966, 1961, 1956, 1940, 1925, 1909
3932 OAK ST	2006, 2000, 1995, 1990, 1985, 1980, 1975, 1970, 1966, 1951, 1945, 1935, 1930, 1920, 1909
3932 WARWICK	2006, 2000, 1990, 1985, 1980, 1975, 1970, 1966, 1961, 1956, 1951, 1945, 1940, 1935, 1930, 1925, 1920, 1909
3932 WARWICK BLVD	1995, 1966, 1961, 1956, 1951, 1945, 1940, 1935, 1930, 1925, 1920, 1909
3933 MCGEE	2006, 2000, 1990, 1985, 1980, 1975, 1970, 1966, 1961, 1956, 1951, 1935, 1930, 1925, 1920, 1909
3933 MCGEE ST	2006, 2000, 1995, 1951, 1945, 1940, 1935, 1930, 1925, 1920, 1909
3933 OAK	2006, 2000, 1995, 1990, 1985, 1980, 1975, 1970, 1966, 1961, 1956, 1940, 1925, 1920, 1909
3933 OAK ST	2006, 2000, 1995, 1990, 1951, 1945, 1935, 1930, 1925, 1920, 1909
3933 WARWICK	2006, 2000, 1990, 1985, 1980, 1975, 1970, 1966, 1961, 1956, 1951, 1945, 1940, 1935, 1930, 1925, 1920, 1909
3933 WARWICK BLVD	1995, 1945, 1909

Address Researched	Address Not Identified in Research Source
3934 OAK	2006, 2000, 1995, 1990, 1985, 1980, 1975, 1970, 1966, 1961, 1956, 1940, 1925, 1909
3934 OAK ST	2006, 2000, 1995, 1990, 1985, 1980, 1975, 1970, 1966, 1951, 1945, 1935, 1930, 1920, 1909
3934 WARWICK	2006, 2000, 1990, 1985, 1980, 1975, 1970, 1966, 1961, 1956, 1951, 1945, 1940, 1935, 1930, 1925, 1920, 1909
3934 WARWICK BLVD	1995, 1966, 1961, 1956, 1951, 1945, 1940, 1935, 1930, 1925, 1920, 1909
3936 LOCUST	2006, 2000, 1995, 1990, 1985, 1980, 1975, 1970, 1966, 1961, 1956, 1951, 1925, 1920, 1909
3936 LOCUST ST	2006, 2000, 1995, 1990, 1945, 1940, 1935, 1930, 1920, 1909
3936 MCGEE	2006, 2000, 1990, 1985, 1980, 1975, 1970, 1966, 1961, 1956, 1951, 1935, 1930, 1925, 1920, 1909
3936 MCGEE ST	1995, 1951, 1945, 1940, 1935, 1930, 1925, 1920, 1909
3936 WARWICK	2006, 2000, 1990, 1985, 1980, 1975, 1970, 1966, 1961, 1956, 1951, 1945, 1940, 1935, 1930, 1925, 1920, 1909
3936 WARWICK BLVD	2000, 1995, 1990, 1980, 1975, 1909
3937 MCGEE	2006, 2000, 1990, 1985, 1980, 1975, 1970, 1966, 1961, 1956, 1951, 1935, 1930, 1925, 1920, 1909
3937 MCGEE ST	2006, 2000, 1995, 1951, 1945, 1940, 1935, 1930, 1925, 1920, 1909
3937 OAK	2006, 2000, 1995, 1990, 1985, 1980, 1975, 1970, 1966, 1961, 1956, 1940, 1925, 1909
3937 OAK ST	2006, 2000, 1995, 1990, 1951, 1945, 1935, 1930, 1920, 1909
3938 LOCUST	2006, 2000, 1995, 1990, 1985, 1980, 1975, 1970, 1966, 1961, 1956, 1951, 1925, 1920, 1909
3938 LOCUST ST	2006, 2000, 1995, 1990, 1985, 1980, 1945, 1940, 1935, 1930, 1920, 1909
3938 MCGEE	2006, 2000, 1990, 1985, 1980, 1975, 1970, 1966, 1961, 1956, 1951, 1935, 1930, 1925, 1920, 1909
3938 MCGEE ST	1995, 1961, 1951, 1945, 1940, 1935, 1930, 1925, 1920, 1909
3938 OAK	2006, 2000, 1995, 1990, 1985, 1980, 1975, 1970, 1966, 1961, 1956, 1940, 1925, 1909
3938 OAK ST	2006, 2000, 1995, 1990, 1951, 1945, 1935, 1930, 1920, 1909
3938 WARWICK BLVD	2006, 2000, 1995, 1990, 1975, 1970, 1966, 1961, 1956, 1951, 1945, 1940, 1935, 1930, 1925, 1920, 1909
3939 MCGEE	2006, 2000, 1990, 1985, 1980, 1975, 1970, 1966, 1961, 1956, 1951, 1935, 1930, 1925, 1920, 1909
3939 MCGEE ST	2006, 2000, 1995, 1961, 1951, 1945, 1940, 1935, 1930, 1925, 1920, 1909
3939 OAK	2006, 2000, 1995, 1990, 1985, 1980, 1975, 1970, 1966, 1961, 1956, 1940, 1925, 1909
3939 OAK ST	2006, 2000, 1995, 1990, 1985, 1951, 1945, 1935, 1930, 1920, 1909
3939 WARWICK	2006, 2000, 1990, 1985, 1980, 1975, 1970, 1966, 1961, 1956, 1951, 1945, 1940, 1935, 1930, 1925, 1920, 1909
3939 WARWICK BLVD	1995, 1909

Address Researched	Address Not Identified in Research Source
3940 LOCUST	2006, 2000, 1995, 1990, 1985, 1980, 1975, 1970, 1966, 1961, 1956, 1951, 1925, 1920, 1909
3940 LOCUST ST	2006, 2000, 1995, 1990, 1945, 1940, 1935, 1930, 1920, 1909
3940 MCGEE	2006, 2000, 1995, 1990, 1985, 1980, 1975, 1970, 1966, 1961, 1956, 1951, 1935, 1930, 1925, 1920, 1909
3940 MCGEE ST	2006, 1995, 1961, 1951, 1945, 1940, 1935, 1930, 1925, 1920, 1909
3940 OAK	2006, 2000, 1995, 1990, 1985, 1980, 1975, 1970, 1966, 1961, 1956, 1940, 1925, 1909
3940 OAK ST	2006, 2000, 1995, 1990, 1951, 1945, 1935, 1930, 1920, 1909
3940 WARWICK	2006, 2000, 1990, 1985, 1980, 1975, 1970, 1966, 1961, 1956, 1951, 1945, 1940, 1935, 1930, 1925, 1920, 1909
3940 WARWICK BLVD	1995, 1909
3941 MCGEE	2006, 2000, 1990, 1985, 1980, 1975, 1970, 1966, 1961, 1956, 1951, 1935, 1930, 1925, 1920, 1909
3941 MCGEE ST	2006, 2000, 1995, 1961, 1951, 1945, 1940, 1935, 1930, 1925, 1920, 1909
3941 WARWICK BLVD	2006, 2000, 1995, 1990, 1985, 1980, 1975, 1970, 1966, 1956, 1951, 1945, 1940, 1935, 1930, 1925, 1920, 1909
3942 OAK	2006, 2000, 1995, 1990, 1985, 1980, 1975, 1970, 1966, 1961, 1956, 1940, 1925, 1909
3942 OAK ST	2006, 2000, 1995, 1951, 1945, 1935, 1930, 1920, 1909
3943 OAK	2006, 2000, 1995, 1990, 1985, 1980, 1975, 1970, 1966, 1961, 1956, 1940, 1925, 1909
3943 OAK ST	2006, 2000, 1995, 1951, 1945, 1935, 1930, 1920, 1909
3944 MCGEE	2006, 2000, 1990, 1985, 1980, 1975, 1970, 1966, 1961, 1956, 1951, 1935, 1930, 1925, 1920, 1909
3944 MCGEE ST	2006, 1995, 1961, 1951, 1945, 1940, 1935, 1930, 1925, 1920, 1909
3944 OAK	2006, 2000, 1995, 1990, 1985, 1980, 1975, 1970, 1966, 1961, 1956, 1940, 1925, 1909
3944 OAK ST	2006, 2000, 1995, 1990, 1951, 1945, 1935, 1930, 1920, 1909
3945 MCGEE	2006, 2000, 1990, 1985, 1980, 1975, 1970, 1966, 1961, 1956, 1951, 1935, 1930, 1925, 1920, 1909
3945 MCGEE ST	2006, 2000, 1995, 1951, 1945, 1940, 1935, 1930, 1925, 1920, 1909
3947 MCGEE	2006, 2000, 1990, 1985, 1980, 1975, 1970, 1966, 1961, 1956, 1951, 1935, 1930, 1925, 1920, 1909
3947 MCGEE ST	2006, 2000, 1995, 1951, 1945, 1940, 1935, 1930, 1925, 1920, 1909
3948 MCGEE	2006, 2000, 1990, 1985, 1980, 1975, 1970, 1966, 1961, 1956, 1951, 1935, 1930, 1925, 1920, 1909
3948 MCGEE ST	1995, 1951, 1945, 1940, 1935, 1930, 1925, 1920, 1909
3948 OAK	2006, 2000, 1995, 1990, 1985, 1980, 1975, 1970, 1966, 1961, 1956, 1940, 1925, 1909
3948 OAK ST	2006, 2000, 1995, 1951, 1945, 1935, 1930, 1920, 1909

Address Researched	Address Not Identified in Research Source
3949 MCGEE	2006, 2000, 1990, 1985, 1980, 1975, 1970, 1966, 1961, 1956, 1951, 1935, 1930, 1925, 1920, 1909
3949 MCGEE ST	2006, 2000, 1995, 1951, 1945, 1940, 1935, 1930, 1925, 1920, 1909
3949 OAK	2006, 2000, 1995, 1990, 1985, 1980, 1975, 1970, 1966, 1961, 1956, 1940, 1925, 1920, 1909
3949 OAK ST	2006, 2000, 1995, 1951, 1945, 1935, 1930, 1920, 1909
3949 WARWICK	2006, 2000, 1990, 1985, 1980, 1975, 1970, 1966, 1961, 1956, 1951, 1945, 1940, 1935, 1930, 1925, 1920, 1909
3949 WARWICK BLVD	2000, 1995, 1985, 1961, 1925, 1909
3950 MCGEE	2006, 2000, 1990, 1985, 1980, 1975, 1970, 1966, 1961, 1956, 1951, 1935, 1930, 1925, 1920, 1909
3950 MCGEE ST	1995, 1951, 1945, 1940, 1935, 1930, 1925, 1920, 1909
3950 OAK	2006, 2000, 1995, 1990, 1985, 1980, 1975, 1970, 1966, 1961, 1956, 1940, 1925, 1909
3950 OAK ST	2006, 2000, 1995, 1990, 1951, 1945, 1935, 1930, 1920, 1909
3950 WARWICK	2006, 2000, 1990, 1985, 1980, 1975, 1970, 1966, 1961, 1956, 1951, 1945, 1940, 1935, 1930, 1925, 1920, 1909
3950 WARWICK BLVD	1995, 1909
3951 MCGEE	2006, 2000, 1990, 1985, 1980, 1975, 1970, 1966, 1961, 1956, 1951, 1935, 1930, 1925, 1920, 1909
3951 MCGEE ST	2006, 2000, 1995, 1951, 1945, 1940, 1935, 1930, 1925, 1920, 1909
3951 WARWICK BLVD	1995, 1985, 1920, 1909
3952 WARWICK	2006, 2000, 1990, 1985, 1980, 1975, 1970, 1966, 1961, 1956, 1951, 1945, 1940, 1935, 1930, 1925, 1920, 1909
3952 WARWICK BLVD	1995, 1980, 1909
3953 MCGEE	2006, 2000, 1990, 1985, 1980, 1975, 1970, 1966, 1961, 1956, 1951, 1935, 1930, 1925, 1920, 1909
3953 MCGEE ST	2006, 2000, 1995, 1951, 1945, 1940, 1935, 1930, 1925, 1920, 1909
3953 WARWICK	2006, 2000, 1990, 1985, 1980, 1975, 1970, 1966, 1961, 1956, 1951, 1945, 1940, 1935, 1930, 1925, 1920, 1909
3953 WARWICK BLVD	2000, 1995, 1980, 1961, 1956, 1951, 1945, 1940, 1935, 1930, 1925, 1920, 1909
3954 MCGEE	2006, 2000, 1995, 1990, 1985, 1980, 1975, 1970, 1966, 1961, 1956, 1951, 1935, 1930, 1925, 1920, 1909
3954 MCGEE ST	2006, 2000, 1995, 1990, 1985, 1980, 1975, 1970, 1951, 1945, 1940, 1935, 1930, 1925, 1920, 1909
3954 OAK	2006, 2000, 1995, 1990, 1985, 1980, 1975, 1970, 1966, 1961, 1956, 1940, 1925, 1909
3954 OAK ST	2006, 2000, 1995, 1990, 1951, 1945, 1935, 1930, 1920, 1909
3954 WARWICK	2006, 2000, 1990, 1985, 1980, 1975, 1970, 1966, 1961, 1956, 1951, 1945, 1940, 1935, 1930, 1925, 1920, 1909
3954 WARWICK BLVD	1995, 1909

Address Researched	Address Not Identified in Research Source
3955 WARWICK	2006, 2000, 1990, 1985, 1980, 1975, 1970, 1966, 1961, 1956, 1951, 1945, 1940, 1935, 1930, 1925, 1920, 1909
3955 WARWICK BLVD	1995, 1920, 1909
3956 OAK	2006, 2000, 1995, 1990, 1985, 1980, 1975, 1970, 1966, 1961, 1956, 1940, 1925, 1909
3956 OAK ST	2006, 2000, 1995, 1990, 1985, 1951, 1945, 1935, 1930, 1920, 1909
3957 WARWICK	2006, 2000, 1990, 1985, 1980, 1975, 1970, 1966, 1961, 1956, 1951, 1945, 1940, 1935, 1930, 1925, 1920, 1909
3957 WARWICK BLVD	1995, 1970, 1966, 1961, 1956, 1951, 1945, 1940, 1935, 1930, 1925, 1920, 1909
3958 WARWICK	2006, 2000, 1990, 1985, 1980, 1975, 1970, 1966, 1961, 1956, 1951, 1945, 1940, 1935, 1930, 1925, 1920, 1909
3958 WARWICK BLVD	1995, 1909
3959 WARWICK BLVD	2006, 2000, 1995, 1990, 1985, 1980, 1909
3962 WARWICK	2006, 2000, 1990, 1985, 1980, 1975, 1970, 1966, 1961, 1956, 1951, 1945, 1940, 1935, 1930, 1925, 1920, 1909
3964 WARWICK	2006, 2000, 1990, 1985, 1980, 1975, 1970, 1966, 1961, 1956, 1951, 1945, 1940, 1935, 1930, 1925, 1920, 1909
3964 WARWICK BLVD	1995, 1909
3966 WARWICK	2006, 2000, 1990, 1985, 1980, 1975, 1970, 1966, 1961, 1956, 1951, 1945, 1940, 1935, 1930, 1925, 1920, 1909
3966 WARWICK BLVD	1995, 1909

Westport Middle

300 E. 39th Street Kansas City, MO 64111

Inquiry Number: 2870407.28

September 16, 2010

EDR Historical Topographic Map Report



EDR Historical Topographic Map Report

Environmental Data Resources, Inc.s (EDR) Historical Topographic Map Report is designed to assist professionals in evaluating potential liability on a target property resulting from past activities. EDRs Historical Topographic Map Report includes a search of a collection of public and private color historical topographic maps, dating back to the early 1900s.

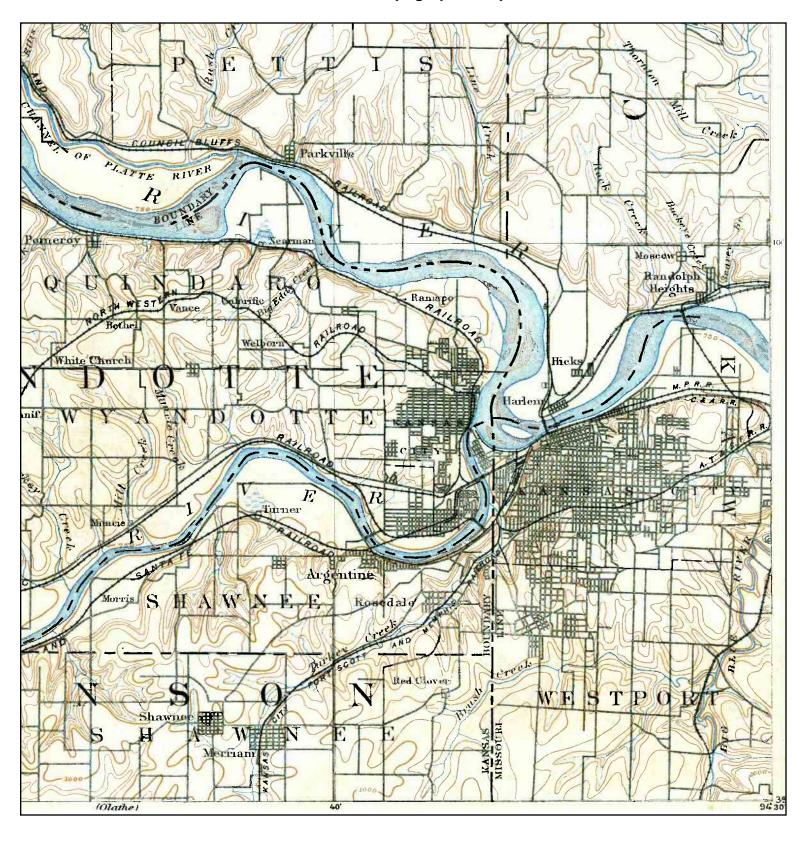
Thank you for your business.
Please contact EDR at 1-800-352-0050 with any questions or comments.

Disclaimer - Copyright and Trademark Notice

This Report contains certain information obtained from a variety of public and other sources reasonably available to Environmental Data Resources, Inc. It cannot be concluded from this Report that coverage information for the target and surrounding properties does not exist from other sources. NO WARRANTY EXPRESSED OR IMPLIED, IS MADE WHATSOEVER IN CONNECTION WITH THIS REPORT. ENVIRONMENTAL DATA RESOURCES, INC. SPECIFICALLY DISCLAIMS THE MAKING OF ANY SUCH WARRANTIES, INCLUDING WITHOUT LIMITATION, MERCHANTABILITY OR FITNESS FOR A PARTICULAR USE OR PURPOSE. ALL RISK IS ASSUMED BY THE USER. IN NO EVENT SHALL ENVIRONMENTAL DATA RESOURCES, INC. BE LIABLE TO ANYONE, WHETHER ARISING OUT OF ERRORS OR OMISSIONS, NEGLIGENCE, ACCIDENT OR ANY OTHER CAUSE, FOR ANY LOSS OF DAMAGE, INCLUDING, WITHOUT LIMITATION, SPECIAL, INCIDENTAL, CONSEQUENTIAL, OR EXEMPLARY DAMAGES. ANY LIABILITY ON THE PART OF ENVIRONMENTAL DATA RESOURCES, INC. IS STRICTLY LIMITED TO A REFUND OF THE AMOUNT PAID FOR THIS REPORT. Purchaser accepts this Report AS IS. Any analyses, estimates, ratings, environmental risk levels or risk codes provided in this Report are provided for illustrative purposes only, and are not intended to provide, nor should they be interpreted as providing any facts regarding, or prediction or forecast of, any environmental risk for any property. Only a Phase I Environmental Site Assessment performed by an environmental professional can provide information regarding the environmental risk for any property. Additionally, the information provided in this Report is not to be construed as legal advice.

Copyright 2010 by Environmental Data Resources, Inc. All rights reserved. Reproduction in any media or format, in whole or in part, of any report or map of Environmental Data Resources, Inc., or its affiliates, is prohibited without prior written permission.

EDR and its logos (including Sanborn and Sanborn Map) are trademarks of Environmental Data Resources, Inc. or its affiliates. All other trademarks used herein are the property of their respective owners.





TARGET QUAD

NAME: KANSAS CITY

MAP YEAR: 1894

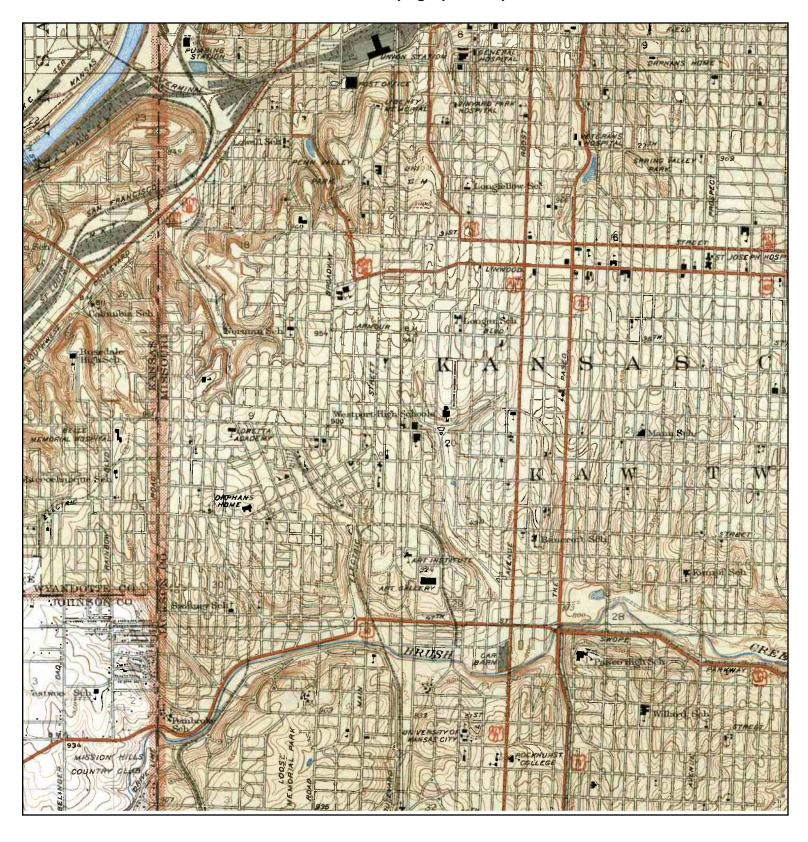
SERIES: 30

SCALE: 1:125000

SITE NAME: Westport Middle ADDRESS: 300 E. 39th Street

Kansas City, MO 64111

LAT/LONG: 39.0572 / -94.5827





TARGET QUAD

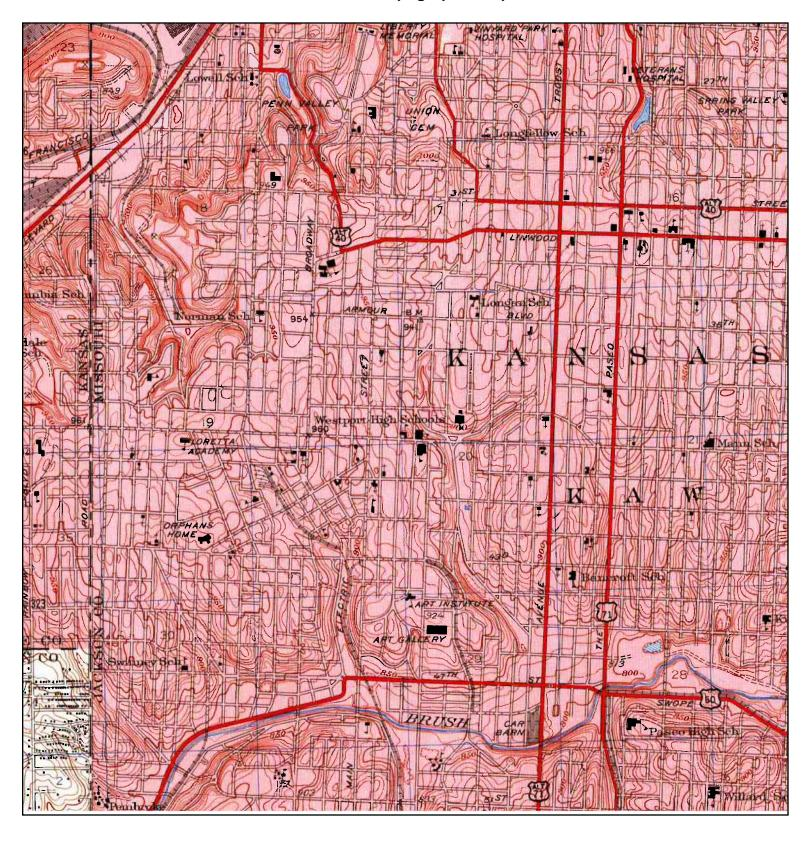
NAME: KANSAS CITY

MAP YEAR: 1940

SERIES: 7.5 SCALE: 1:31680 SITE NAME: Westport Middle ADDRESS: 300 E. 39th Street

Kansas City, MO 64111

LAT/LONG: 39.0572 / -94.5827





TARGET QUAD

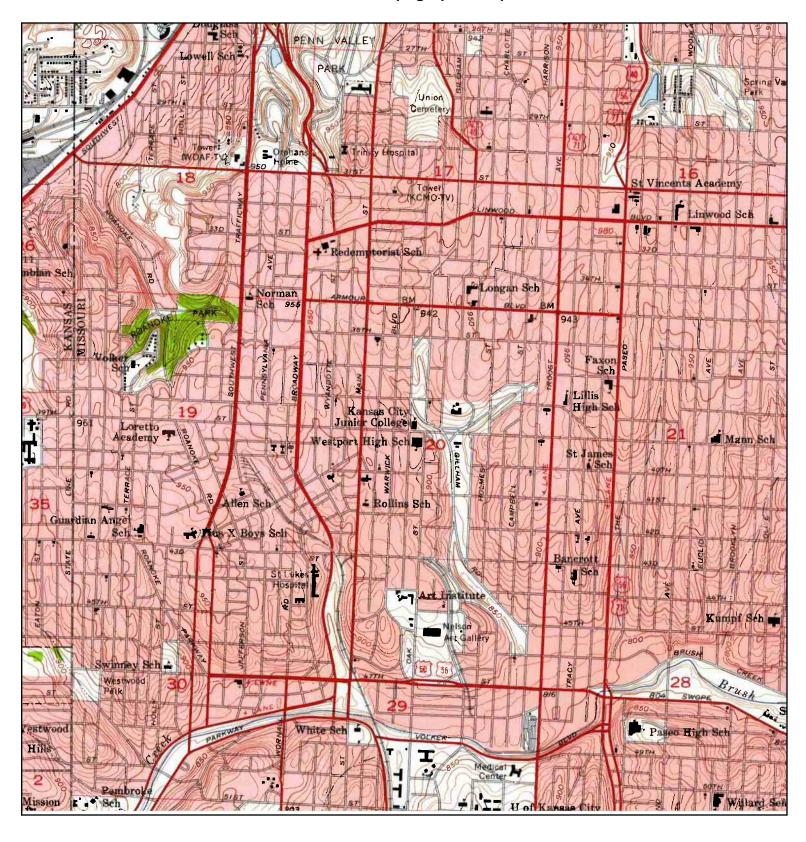
NAME: KANSAS CITY

MAP YEAR: 1948

SERIES: 7.5 SCALE: 1:25000 SITE NAME: Westport Middle ADDRESS: 300 E. 39th Street

Kansas City, MO 64111

LAT/LONG: 39.0572 / -94.5827





TARGET QUAD

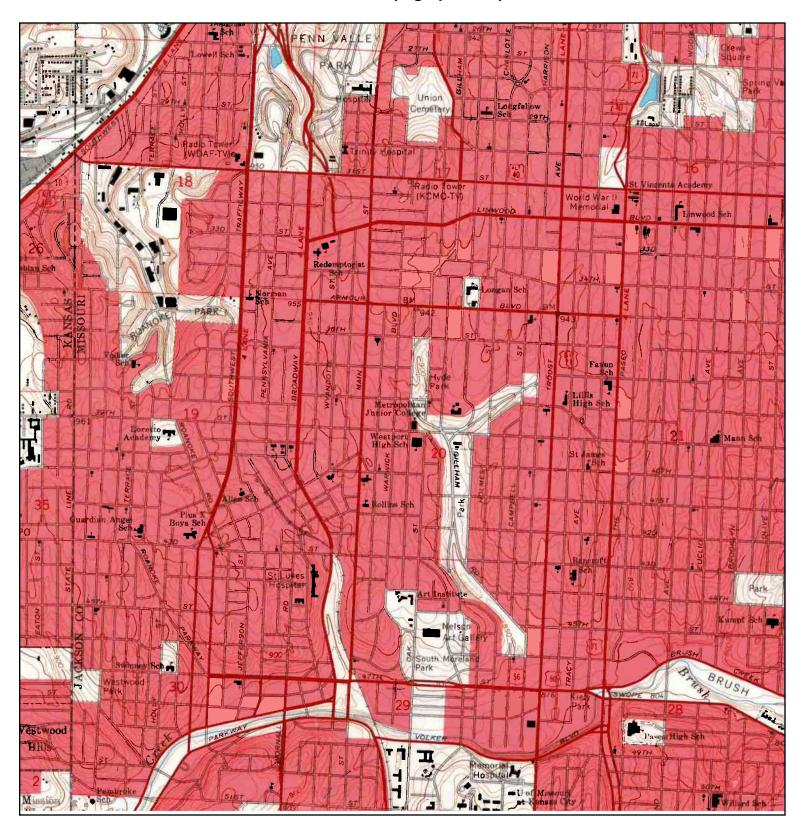
NAME: KANSAS CITY

MAP YEAR: 1957

SERIES: 7.5 SCALE: 1:24000 SITE NAME: Westport Middle ADDRESS: 300 E. 39th Street

Kansas City, MO 64111

LAT/LONG: 39.0572 / -94.5827





TARGET QUAD

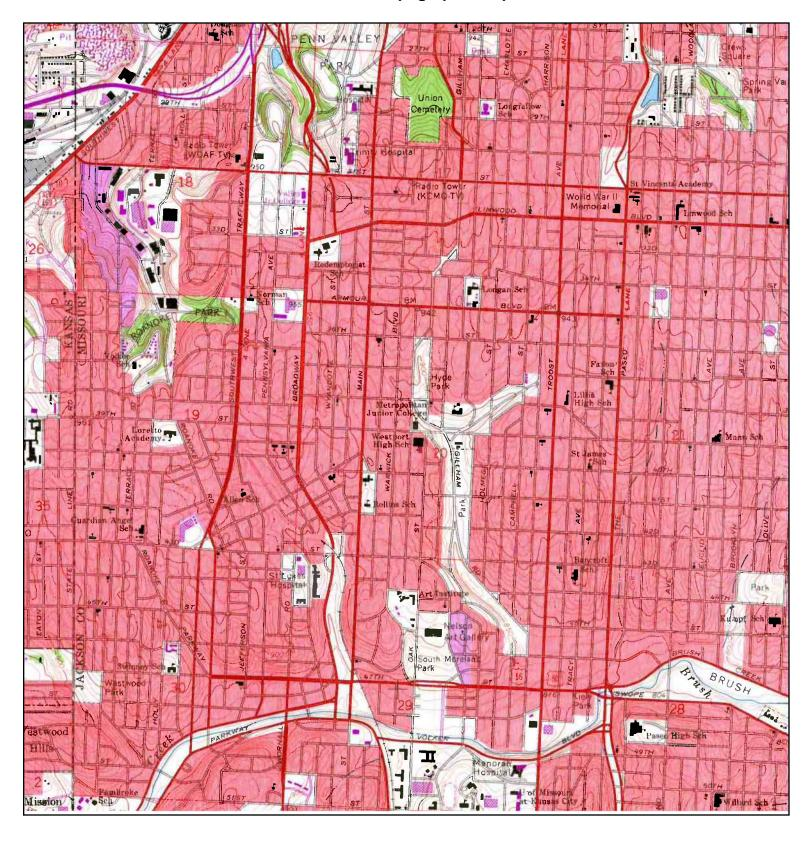
NAME: KANSAS CITY

MAP YEAR: 1964

SERIES: 7.5 SCALE: 1:24000 SITE NAME: Westport Middle ADDRESS: 300 E. 39th Street

Kansas City, MO 64111

LAT/LONG: 39.0572 / -94.5827



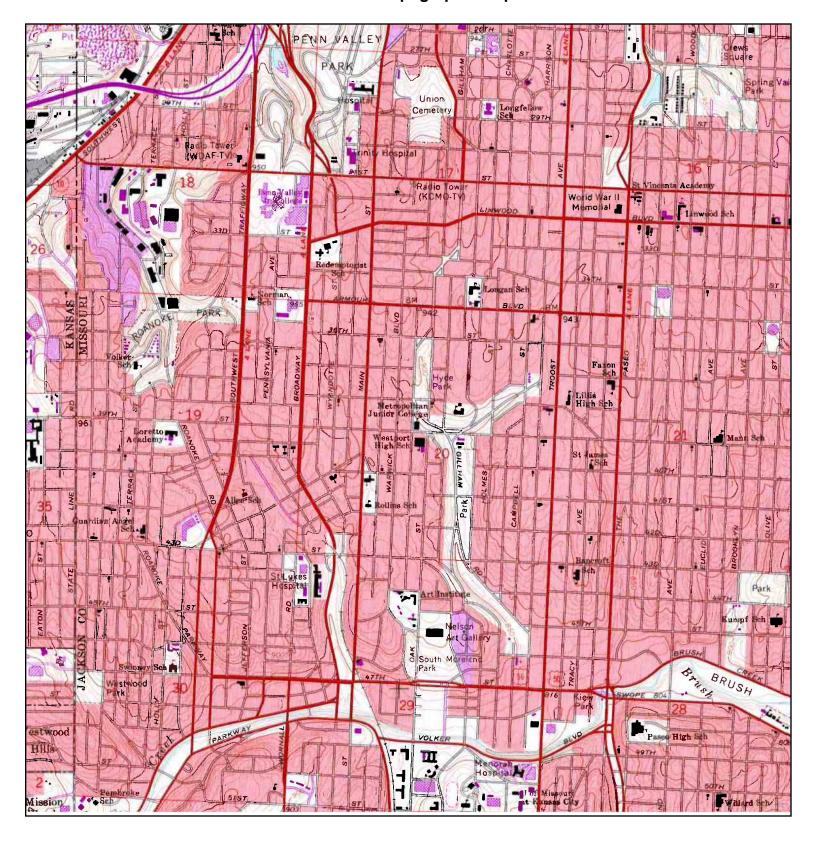


TARGET QUAD

NAME: KANSAS CITY MAP YEAR: 1970 PHOTOREVISED:1964

SERIES: 7.5 SCALE: 1:24000 SITE NAME: Westport Middle ADDRESS: 300 E. 39th Street

Kansas City, MO 64111 LAT/LONG: 39.0572 / -94.5827 CLIENT: Family ECS, Inc.
CONTACT: Mike Dustman
INQUIRY#: 2870407.28
RESEARCH DATE: 09/16/2010



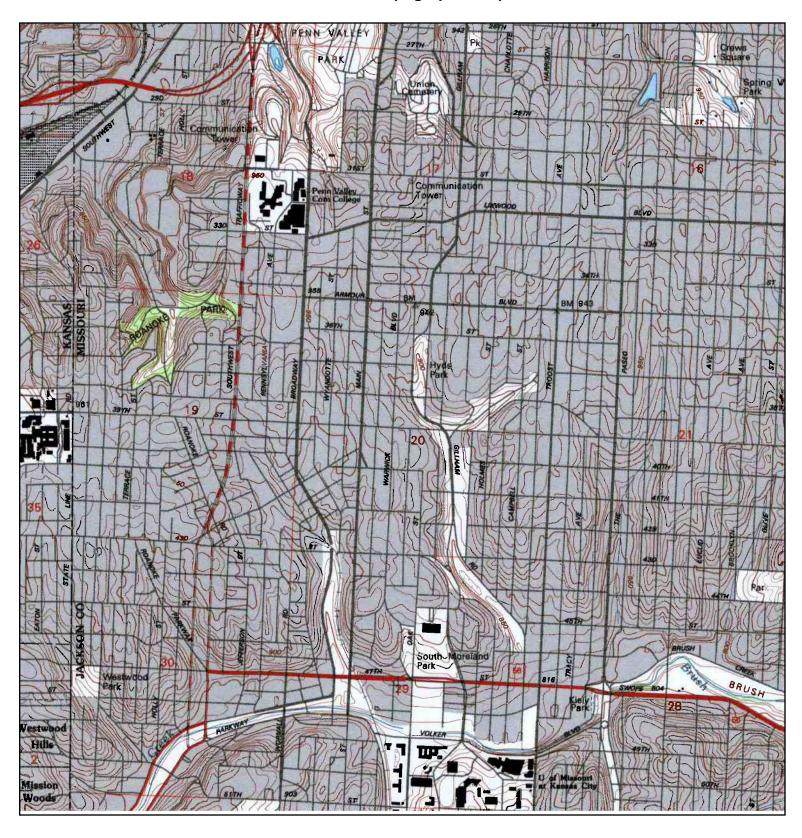


TARGET QUAD

NAME: KANSAS CITY MAP YEAR: 1975 PHOTOREVISED:1964

SERIES: 7.5 SCALE: 1:24000 SITE NAME: Westport Middle ADDRESS: 300 E. 39th Street

Kansas City, MO 64111 LAT/LONG: 39.0572 / -94.5827 CLIENT: Family ECS, Inc.
CONTACT: Mike Dustman
INQUIRY#: 2870407.28
RESEARCH DATE: 09/16/2010





TARGET QUAD

NAME: KANSAS CITY

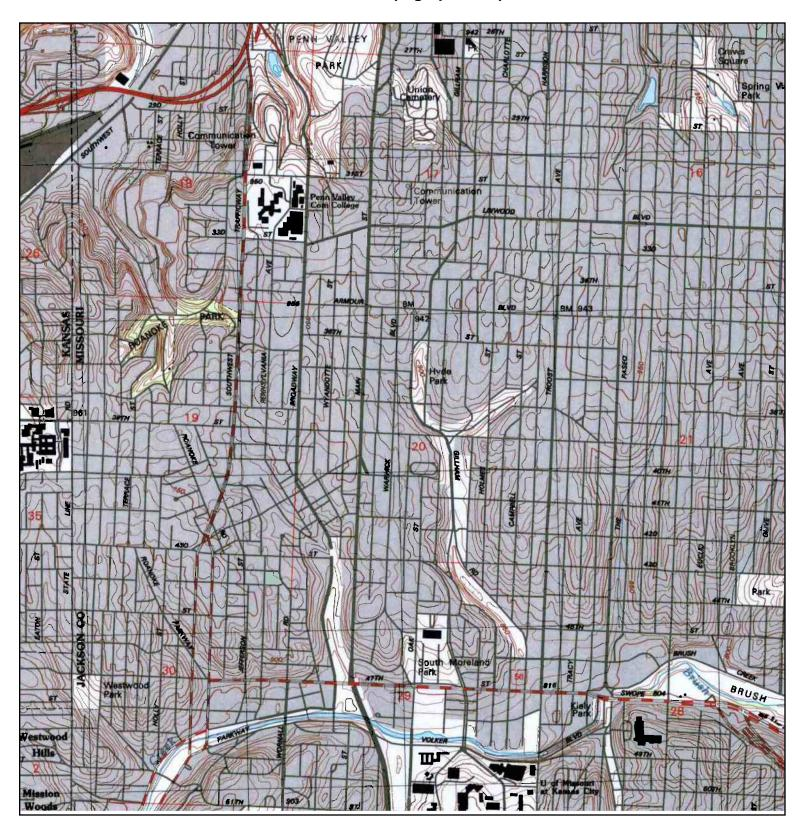
MAP YEAR: 1991

SERIES: 7.5 SCALE: 1:24000 SITE NAME: Westport Middle ADDRESS: 300 E. 39th Street

Kansas City, MO 64111

LAT/LONG: 39.0572 / -94.5827

CLIENT: Family ECS, Inc. CONTACT: Mike Dustman INQUIRY#: 2870407.28 RESEARCH DATE: 09/16/2010





TARGET QUAD

NAME: KANSAS CITY

MAP YEAR: 1996

SERIES: 7.5 SCALE: 1:24000 SITE NAME: Westport Middle ADDRESS: 300 E. 39th Street

Kansas City, MO 64111

LAT/LONG: 39.0572 / -94.5827

CLIENT: Family ECS, Inc.
CONTACT: Mike Dustman
INQUIRY#: 2870407.28
RESEARCH DATE: 09/16/2010

Westport Middle

300 E. 39th Street Kansas City, MO 64111

Inquiry Number: 2870407.27

September 16, 2010

Certified Sanborn® Map Report



Certified Sanborn® Map Report

9/16/10

Site Name: Client Name:
Westport Middle Family ECS, Inc.
300 E. 39th Street 600 East 8th St

Kansas City, MO 64111 Kansas City, MO 64106

EDR Inquiry # 2870407.27 Contact: Mike Dustman



The complete Sanborn Library collection has been searched by EDR, and fire insurance maps covering the target property location provided by Family ECS, Inc. were identified for the years listed below. The certified Sanborn Library search results in this report can be authenticated by visiting www.edrnet.com/sanborn and entering the certification number. Only Environmental Data Resources Inc. (EDR) is authorized to grant rights for commercial reproduction of maps by Sanborn Library LLC, the copyright holder for the collection.

Certified Sanborn Results:

Site Name: Westport Middle
Address: 300 E. 39th Street
City, State, Zip: Kansas City, MO 64111

Cross Street:

P.O. # NA Project: NA

Certification # FFCB-4367-846E

Maps Provided:

1963

1951

1909

1895



Sanborn® Library search results Certification # FFCB-4367-846E

The Sanborn Library includes more than 1.2 million Sanborn fire insurance maps, which track historical property usage in approximately 12,000 American cities and towns. Collections searched:

✓ Library of Congress

University Publications of America

▼ EDR Private Collection

The Sanborn Library LLC Since 1866™

Limited Permission To Make Copies

Family ECS, Inc. (the client) is permitted to make up to THREE photocopies of this Sanborn Map transmittal and each fire insurance map accompanying this report solely for the limited use of its customer. No one other than the client is authorized to make copies. Upon request made directly to an EDR Account Executive, the client may be permitted to make a limited number of additional photocopies. This permission is conditioned upon compliance by the client, its customer and their agents with EDR's copyright policy; a copy of which is available upon request.

Disclaimer - Copyright and Trademark notice

This Report contains certain information obtained from a variety of public and other sources reasonably available to Environmental Data Resources, Inc. It cannot be concluded from this Report that coverage information for the target and surrounding properties does not exist from other sources. NO WARRANTY EXPRESSED OR IMPLIED, IS MADE WHATSOEVER IN CONNECTION WITH THIS REPORT. ENVIRONMENTAL DATA RESOURCES, INC. SPECIFICALLY DISCLAIMS THE MAKING OF ANY SUCH WARRANTIES, INCLUDING WITHOUT LIMITATION, MERCHANTABILITY OR FITNESS FOR A PARTICULAR USE OR PURPOSE. ALL RISK IS ASSUMED BY THE USER. IN NO EVENT SHALL ENVIRONMENTAL DATA RESOURCES, INC. BE LIABLE TO ANYONE, WHETHER ARISING OUT OF ERRORS OR OMISSIONS, NEGLIGENCE, ACCIDENT OR ANY OTHER CAUSE, FOR ANY LOSS OF DAMAGE, INCLUDING, WITHOUT LIMITATION, SPECIAL, INCIDENTAL CONSEQUENTIAL, OR EXEMPLARY DAMAGES. ANY LIABILITY ON THE PART OF ENVIRONMENTAL DATA RESOURCES, INC. IS STRICTLY LIMITED TO A REFUND OF THE AMOUNT PAID FOR THIS REPORT. Purchaser accepts this Report "AS IS". Any analyses, estimates, ratings, environmental risk levels or risk codes provided in this Report are provided for illustrative purposes only, and are not intended to provide, nor should they be interpreted as providing any facts regarding, or prediction or forecast of, any environmental risk for any property. Only a Phase I Environmental Site Assessment performed by an environmental professional can provide information regarding the environmental risk for any property. Additionally, the information provided in this Report is not to be construed as legal advice.

Copyright 2010 by Environmental Data Resources, Inc. All rights reserved. Reproduction in any media or format, in whole or in part, of any report or map of Environmental Data Resources, Inc., or its affiliates, is prohibited without prior written permission.

EDR and its logos (including Sanborn and Sanborn Map) are trademarks of Environmental Data Resources, Inc. or its affiliates. All other trademarks used herein are the property of their respective owners.

Sanborn Sheet Thumbnails

This Certified Sanborn Map Report is based upon the following Sanborn Fire Insurance map sheets.



1963 Source Sheets






Volume 4, Sheet 502

Volume 4, Sheet 527

1951 Source Sheets





Volume 4, Sheet 502

Volume 4, Sheet 527

1909 Source Sheets





Volume 4, Sheet 527

Volume 4, Sheet 502

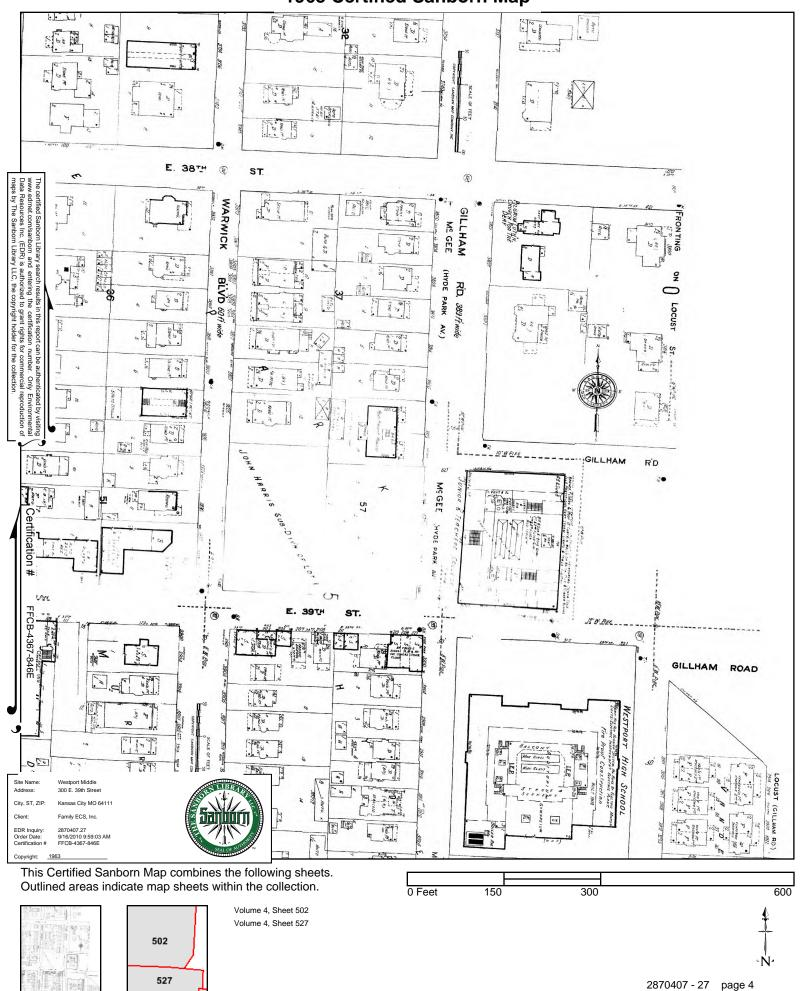
1895 Source Sheets

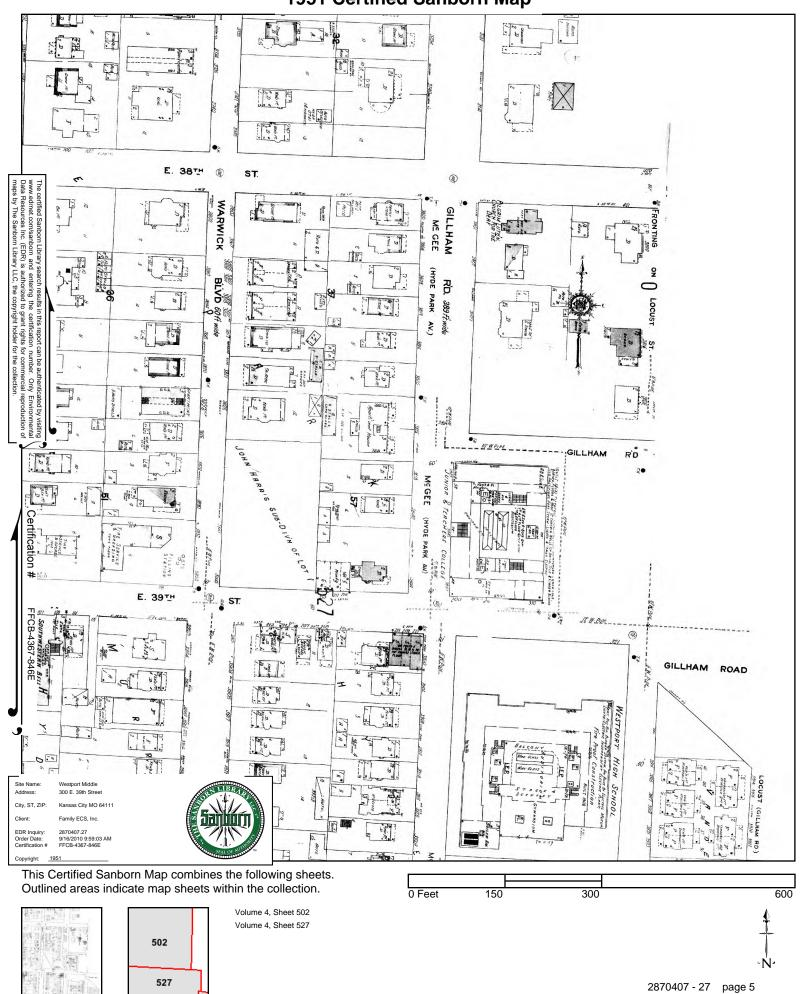




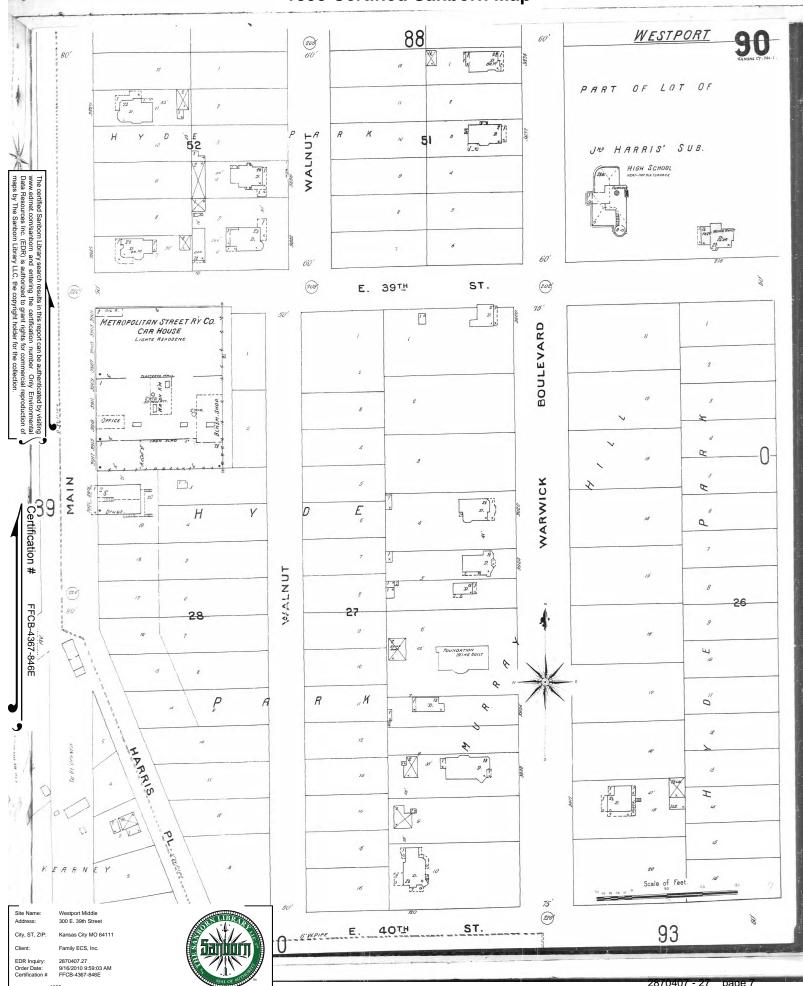
Volume 1, Sheet 88

Volume 1, Sheet 90









APPENDIX E

ENVIRONMENTAL LIEN AND TITLE INFORMATION (14 PAGES)

WESTPORT MIDDLE

 $300~\mathrm{E.~}39^{\mathrm{TH}}~\mathrm{STREET}$ KANSAS CITY, MO 64111

Inquiry Number: 2870407.31 SEPTEMBER 28, 2010

The EDR Environmental LienSearch™ Report



The EDR Environmental LienSearch Report provides results from a search of available current land title records for environmental cleanup liens and other activity and use limitations, such as engineering controls and institutional controls.

A network of professional, trained researchers, following established procedures, uses client supplied address information to:

- search for parcel information and/or legal description;
- search for ownership information;
- research official land title documents recorded at jurisdictional agencies such as recorders' offices, registries of deeds, county clerks' offices, etc.;
- · access a copy of the deed;
- search for environmental encumbering instrument(s) associated with the deed;
- provide a copy of any environmental encumbrance(s) based upon a review of key words in the instrument(s) (title, parties involved, and description); and
- provide a copy of the deed or cite documents reviewed.

Thank you for your business.

Please contact EDR at 1-800-352-0050 with any questions or comments.

Disclaimer - Copyright and Trademark Notice

This report was prepared for the use of Environmental Data Resources, Inc., and National Real Estate Information Services, exclusively. This report is neither a guarantee of title, a commitment to insure, or a policy of title insurance. **NO WARRANTY**, **EXPRESSED OR IMPLIED, IS MADE WHATSOEVER IN CONNECTION WTH THIS REPORT**. Environmental Data Resources, Inc. (EDR) and INSERT LIENSEARCH COMPANY NAME specifically disclaim the making of any such warranties, including without limitation, merchantability or fitness for a particular use or purpose. The information contained in this report is retrieved as it is recorded from the various agencies that make it available. The total liability is limited to the fee paid for this report.

Copyright 2010 by Environmental Data Resources, Inc. All rights reserved. Reproduction in any media or format, in whole or in part, of any report or map of Environmental Data Resources, Inc., or its affiliates, is prohibited without prior written permission.

EDR and its logos are trademarks of Environmental Data Resources, Inc. or its affiliates. All other trademarks used herein are the property of their respective owners.

TARGET PROPERTY INFORMATION

ADDRESS

WESTPORT MIDDLE 300 E. 39TH STREET KANSAS CITY, MO 64111

RESEARCH SOURCE

Source 1: JACKSON COUNTY RECORDER OF DEEDS JACKSON COUNTY, MO

PROPERTY INFORMATION

Deed 1:

Type of Deed: WARRANTY DEED

Title is vested in: SCHOOL DISTRICT OF KANSAS CITY, MISSOURI BUILDING CORPORATION

Deed Dated: 06/01/1991 Deed Recorded: 06/17/1991

Book: 2134 Page: 1000

Legal Description: SEE ATTACHED DEED EXHIBIT

Legal Current Owner: SCHOOL DISTRICT OF KANSAS CITY, MISSOURI BUILDING CORPORATION

Property Identifiers: 30-220-29-18-00-0-000

Comments: DEED COVERS MORE THAN ONE PARCEL;

PER ABSTRACTOR: THE CURRENT LEGAL FOR THIS ADDRESS IS LISTED ON THE TAX PRINTOUT:

WESTPORT PLAT LOT 1; WESTPORT PLAT WAS FILED 3/5/1992 BOOK 38 PAGE 75;

THE LEGALS COMBINED FOR THE CURRENT PARCEL NUMBER (30-220-29-18-00-00-000) ARE CIRCLED ON THE ATTACHED PAGES. THE CURRENT NEW LEGAL WAS PULLED OUT OF THE 3 DEEDS ATTACHED. THERE

IS NO CURRENT DEED SHOWING THIS COMBINED NEW LEGAL.

Deed 1:

Type of Deed: WARRANTY DEED

Title is vested in: SCHOOL DISTRICT OF KANSAS CITY, MISSOURI BUILDING CORPORATION

Deed Dated: 10/1/1990
Deed Recorded: 12/5/1990

Book: 2080 Page: 881

Legal Description: SEE ATTACHED DEED EXHIBIT

Legal Current Owner: SCHOOL DISTRICT OF KANSAS CITY, MISSOURI BUILDING CORPORATION

Property Identifiers: 30-220-29-18-00-0-000

Comments: DEED COVERS MORE THAN ONE PARCEL

Type of Deed:	WARRANTY DEED
Title is vested in:	SCHOOL DISTRICT OF KANSAS CITY, MISSOURI BUILDING CORPORATION
Deed Dated:	7/5/1991
Deed Recorded:	8/6/1991
Book: 2150	
Page: 2393	
Legal Description:	SEE ATTACHED DEED EXHIBIT
Legal Current Own	er: SCHOOL DISTRICT OF KANSAS CITY, MISSOURI BUILDING CORPORATION
Property Identifiers	s: 30-220-29-18-00-0-000
	COVERS MORE THAN ONE PARCEL
ENVIRONMENTAL L	<u>.IEN</u>
Environmental Lien:	Found Not Found
If found:	
1 st Party:	
2 nd Party:	
Dated:	
Recorded:	
Book:	
Page:	
Docket:	
Volume:	
Instrument:	
Comments:	
Miscellaneous:	

Deed 1:

OTHER ACTIVITY AND USE LIMITATIONS (AULs)

Other AUL's:	Found	Not Found 🔀
If found:		
1 st Party:		
2 nd Party:		
Dated:		
Recorded:		
Book:		
Page:		
Docket:		
Volume:		
Instrument:		
Comments:		
Miscellaneous:		

JOB . DO10 1167 39 DATE OF SEARCH: 9,24,10 CURRENT AS OF: 9,21,10
JOB - DO 10 116 DATE OF SEARCH: 9,24,10 CURRENT AS OF: 4,21,10 NOTES:
LAST DEED OF RECORD OR HOW PRESENT OWNERS OBTAINED TITLE
DEED OTHER TYPE OF INSTRUMENT (DESCRIBE):
GRANTOR: The School District Of
Lansus City Missour
GRANTEE: School District of
Kansas City Missouri Building Corporation
MARITAL STATUS GRANTOR: GRANTEE:
DATED: (0) (9) RECORDED: (0) 17/91 VOLUME: 2/34 PAGE: 1000
CONSIDERATION: \$ /00 COUNTY: DACKSON
TOWNSHIP: BOROUGH: CITY: PANCE COM
BRIEF LEGAL DESCRIPTION: 10 1 1 1 1 1 1 1 1 1 1 1 1 1 1 1 1 1 1
TAXES
ASSESSED VALUE: LAND: 9 BUILDING: \$
TOTAL: \$ PARCEL I.D. #: 30-220-29-18-00-20-000
TAX TYPE: YEAR: AMOUNT \$:
PAID UNPAID COMMENTS:
MORTGAGES OR SECURITY INSTRUMENTS SATISFIED PMM INFORMATION:
NOTE: IF NO PURCHASE MONEY MORTGAGE LENDERS NAME:
IS LISTED BELOW SHOW SATISIFIED PUR- CHASE MONEY MORTGAGE INFORMATION. DATE MTGE. RECORDED: / / SAT.: / _ /
HOW MANY TOTAL OPEN MORTGAGES/DEEDS OF TRUST FOUND?:
BORROWER'S SIGNATURE:
HOLDER:
DATED:/ RECORDED:/ VOLUME: PAGE:
AMOUNT: \$ O/E7: YES NO IF YES, AMOUNT \$:
LAST ASSIGNED TO: RECORDED:/
VQLUME: PAGE;
BORROWER'S SIGNATURE:
HOLDER:
DATED: / / RECORDED: / / VOLUME: PAGE:
AMOUNT: \$ O/E7: YES NO IF YES, AMOUNT 6:
LAST ASSIGNED TO: RECORDED:/
VOLUME: PAGE:
JUDGMENTS/LIENS
HOW MANY TOTAL OPEN JUDGMENTS/LIENS FOUND?:
TYPE OF LIEN:

JOB . DO 10 1142 39 DATE OF SEARCH: 9,24,10 CURRENT AS OF: 9,21,10 NOTES:
LAST DEED OF RECORD OR HOW PRESENT OWNERS OBTAINED TITLE
DEED OTHER TYPE OF INSTRUMENT (DESCRIBE):
GRANTOR: The Schol District of Kansas City
mis sour
GRANTEE SCHOOL DISTRICT OF Ransas City Missouri
Building Corporation
MARITAL STATUS GRANTOR: GRANTEE: QO 60 887
DATED: 1 90 RECORDED: 12,5,90 VOLUME: 2080 PAGE: 881
CONSIDERATION: \$ COUNTY: COUNTY: CITY: LANGE COM
BRIEF LEGAL DESCRIPTION: BOROUGH: BOROUGH: CITY: RANGE COMP.
LEGAL DESCRIPTION.
TAXES
ASSESSED VALUE: LAND: \$BUILDING: \$
TOTAL: \$ PARCEL I.D. #:_50-320-19-18-00-00-00
TAX TYPE: YEAR: AMOUNT \$:
PAID COMMENTS:
MORTGAGES OR SECURITY INSTRUMENTS SATISFIED PMM INFORMATION:
NOTE: IF NO PURCHASE MONEY MORTGAGE IS LISTED BELOW SHOW SATISIFIED PUR- CHASE MONEY MORTGAGE INFORMATION. DATE MTGE. RECORDED:
HOW MANY TOTAL OPEN MORTGAGES/DEEDS OF TRUST FOUND?:
BORROWER'S SIGNATURE:
HOLDER:
DATED: / / RECORDED: / / VOLUME: PAGE:
AMOUNT: 0 O/E7: YES NO IF YES, AMOUNT \$:
LAST ASSIGNED TO: RECORDED:
VOLUME: PAGE:
BORROWER'S SIGNATURE:
HOLDER:
DATED:// RECORDED:// VOLUME: PAGE:
AMOUNT: \$ O/E7: YES NO IF YES, AMOUNT 8:
LAST ASSIGNED TO: RECORDED:/
VOLUME: PAGE:
JUDGMENTS/LIENS
HOW MANY TOTAL OPEN JUDGMENTS/LIENS FOUND?
TYPE OF HEN

DO 10 1147 39 DATE OF SEARCH: 9,24,10 CURRENT AS OF: 9,21,10 NOTES:
LAST DEED OF RECORD OR HOW PRESENT OWNERS OBTAINED TITLE
DEED TOTHER TYPE OF INSTRUMENT (DESCRIBE):
GRANTOR: The School District of Kansas City
mis sour
GRANTEE SCHOOL DISTACT OF RUNSUS CITY MISSOURI
MARITAL STATUS GRANTOR: GRANTEE: 2/57)
DATED: 7 /5/9/ RECORDED: 8 16 /9/ VOLUME: 2/30, PAGE: 39
CONSIDERATION: \$COUNTY:_COUNTY:_COUNT
TOWNSHIP: BOROUGH: CITY: PANGE COM
BRIEF LEGAL DESCRIPTION: (A) (C) T (A)
TAXES
ASSESSED VALUE: LAND: \$
TOTAL: 9 PARCEL I.D. #: 30-220-29-1800-2000
TAX TYPE: YEAR: AMOUNT \$:
PAID TOMMENTS:
MORTGAGES OR SECURITY INSTRUMENTS SATISFIED PMM INFORMATION:
NOTE: IE NO BURCHASE MONEY MORTGAGE LENDERS NAME:
IS LISTED BELOW SHOW SATISIFIED PUR- CHASE MONEY MORTGAGE INFORMATION. DATE MTGE. RECORDED: /_ / DATE SAT.:
HOW MANY TOTAL OPEN MORTGAGES/DEEDS OF TRUST FOUND?
BORROWER'S SIGNATURE:
HOLDER:
DATED:// RECORDED:/_/ VOLUME:PAGE:
AMOUNT: \$ O/E7: YES NO IF YES, AMOUNT \$:
LAST ASSIGNED TO: RECORDED:/
VOLUME:PAGE:
BORROWER'S SIGNATURE:
n e
DATED: / / RECORDED: / / VOLUME: PAGE:
AMOUNT: \$ O/E7: YES NO IF YES, AMOUNT \$:
LAST ASSIGNED TO: RECORDED:/
VOLUME: PAGE:
JUDGMENTS/LIENS
HOW MANY TOTAL OPEN JUDGMENTS/LIENS FOUND?:
TYPE OF LIEN:FILED:

The current legal for this address is listed on the tax address is listed on the tax printout Westport plat Lt1 Westport Plat Was Filed 3-5-92 Buok 38 page 75

There were 10th of legals/parcels combined to make this plat

The legals combined for the current parcel # are circled current parcel # are circled on attached pages-There were 15 parcel/legals combined for the New parcel # 30-220-29-18 00-00-000

Property Summary

Page 1 of 2



Printable Version

Home Other Property Data

Property Search > Search Results > Property Summary

Property Account Summary

Where are my tax dollars going?

Parcel Number	30-220-29-18-00-0-00-000	Property Address 300 E 39TH ST , KANSAS CITY, MO 64111					
General Inform	ation						
Property Descrip	tlon	WESTPORT PLAT LOT 1					
Property Categor	-y	Land and Improvements	Land and Improvements				
Status		Active, Locally Assessed					
Tax Code Area 001							
Property Charac	cteristics						

2010 Property Class

Parties									
Role	Percent	Name	Address						
Taxpayer	100	SCHOOL DIST-KC BUILDING CORP	1211 MCGEE ST, KANSAS CITY, MO 64106 UNITED STATES						
Owner	100	SCHOOL DIST-KC BUILDING CORP	1211 MCGEE ST, KANSAS CITY, MO 64106 UNITED STATES						

Property Values					
Market Trees	Tax Year	Tax Year	Tax Year	Tax Year	Тах Үеаг
Value Type	2010	2009	2008	2007	2006
Market Value Total	7,928,000	7,928,000	7,928,000	7,928,000	5,656,683
Taxable Value Total	0	0	0	0	0
Assessed Value Total	2,536,960	2,536,960		2,536,960	1,810,138

	 1
Active Exemptions	
E07 Schools	

No Charges are currently due.

No Charge Amounts are currently due for this property. If you believe this is incorrect, please contact the Taxpayer Services Unit at (816) 881 - 3232.

Distribution of Current Taxes	
District	Amount

Receipts		,			
Date	Receipt No.	Amount Applied	Amount Due	Tendered	Change
03/11/2008 10:56	5200995	601.64	601.64	601.65	0.00
01/05/2007 08:44	4571309	894.70	894.70	894.70	0.00
12/07/2005 11:31	3762793	894.70	894.70	894.70	0.00

Printable Version

REMINDER: Occasionally, the parcel number for a real estate parcel changes, due to a split, merger or re-blocking. In such a case, the new parcel number may not reflect tax delinquency or other tax history concerning the prior parcel number, and you will need to contact us to obtain that information.

ATTENTION: This website will close at 7:00 p.m. on December 31.

K2150P2400

of the vacated alley lying East of and adjoining Lot 26, Block 7, RESURVEY OF PAYME'S ADDITION, a subdivision in Kansas City, Jackson County, Missouri, excepting therefrom $(1)^{n+1} (1)^{n+1} (1)^$ that part thereof in 16th Street and that part thereof condemned by Suit CV76-4556, filed November 5, 1976.

Lots 13 through 28, Block 6, RESURVEY OF PAYNE'S ADDITION, // a subdivision in Kansas City, Jackson County, Missouri.

11. New Attucks School.

Lots 1 through 14, Block 4, PROSPECT SUMMIT, a subdivision in Kansas City, Jackson County, Missouri.

Lots 1 through 10, Block 2, PROSPECT REIGHTS, a subdivision 19

Lots 1 through 14, Block 3, PROSPECT SUMMIT, a subdivision in Kansas City, Jackson County, Missouri, and the vacated alley lying therein.

Lots 1 through 10, Block 1, PROSPECT HEIGHTS, a subdivision in Kensas City, Jackson County, Missouri, and the vacated alley lying therein from the North line of Lots 5 and 6 to the South line of Lots 4 and 7, except that part thereof in Prospect Avenue.

12. Westport Middle School.

TRACT 1:

Lots 3 thru 6, inclusive, Block 52, HYDE PARK, a subdivision in Kansas City, Jackson County, Missouri.

<u>3</u>19

TRACT II:

Part of Lot 1, JOHN HARRIS' SUBDIVISION, described as Eollows:

Beginning at a point on South line of Lot 1, JOHN HARRIST SUBDIVISION of the Northwest 1/4 of Section 20, Township 49, Range 33, 667.3 feat East of the Bouthwest corner of the East 1/2 of said Lot 1, thence East 164.21 feet, thence North 328.36 feet, thence West 164.35 feet, thence South 328.36 feet to beginning except part in Warwick Boulevard, and except the North 75 feet, all in Kansas City, Jackson County, Missouri.

9397X

K2134P1002

EXHIBIT A

The property located at 3801 Warwick Boulevard and more particularly described as follows:

95-0444

Lot 12, Block 37/ HYDE PARK, a subdivision in Kansas City, Jackson County, Missouri, except that part thereof in Warwick Boulevard:

The property located at 3803 Warwick Boulevard and more particularly described as follows;

The North 46 feet of Lot 11, the West 5 1/3 feet of Lot 1 and the West 9 1/3 feet of the North 47 feet of Lot 2, Block 37, HYDE PARK, a subdivision in Kansas City, Jackson County, Missouri, except that part thereof in Warwick Boulevard;

2/12

The property located at 3805 Warwick Boulevard and more particularly described as follows:

The North 47 feet of Lot 10 and the South 4 feet of Lot 11, Block 37, HYDE PARK, a subdivision in Kansas City, Jackson County, Missouri, except that part thereof in Warwick Boulevard;

21/2

The property located at 3800 McGee Street and more particularly described as follows:

The East 129 feet of Lot 1, Block 37, HYDE PARK, a subdivision in Kansas City Jackson County, Missouri;

2/2

The property located at 3901 Warwick Boulevard and more particularly described as follows:

The North 56 feet of the West 87.4 feet of Lot 11, MURRAY HILL, a subdivision in Kansas City, Jackson County, Missouri, except that part thereof in 39th Street;

Chinage with the state of the s

W es

K208GP 884

The property located at 3812 McGee Street and described as follows:

The South 3 feet of Lot 3 and the North 47 feet of Lot 4, Block 37, HYDE PARK, a subdivision in Kansas City, Jackson County, Missouri;

1/2

The property located at 3816 McGee Street and described as follows:

The South 3 feet of Lot 4 and the North 44 feet of Lot 5, Block 37, HYDE PARK, a subdivision in Kansas City, Jackson County, Missouri;

1/2

The property located at 3820 McGee Street and described as Follows:

Lot 6 and the South 6 feet of Lot 5, Block 37, HYDE PARK, a subdivision in Kansas City, Jackson County, Missouri;

1/2

The property located at 3826 McGee Street and described as follows:

Lots 1 and 2, Block 57, HYDE PARK, a subdivision in Kansas City, Jackson County, Missouri;

1/2

The property located at 3903 Warwick Boulevard and described as follows:

The South 35 feet of the West 87.4 feet of Lot 11 and the North 2 1/2 feet of the West 87.4 feet of Lot 12, MURRAY HILL, a subdivision in Kansas City, Jackson County, Missouri;

20 23/

The property located at 209 East 39th Street and described as follows:

The East 35 feet of Lot 11 and the East 35 feet of North 1/2 of Lot 12, MURRAY HILL, a subdivision in Kansas City, Jackson County, Missouri, except that part thereof in 39th Street;

20

The property located at 207 East 39th Street and described as follows:

The West 35 feet of East 70 feet of Lot 11 and the West 35 feet of East 70 feet of the North 2.5 feet of Lot 12, MURRAY HILL, a subdivision in Kensas City, Jackson County, Missouri, except that part thereof in 39th Street;

20,3/

والمراوية والمراوية ومعاولات فالمواجه والمنافظة والمتعاولة والمتعاولة والمتعاولة والمتعاولة والمتعاولة والمتعاولة

KROSCP 883

EXHIBIT A

The property located at 3009 Warwick Boulevard and described as follows:

The North 48 feet of Lot 9 and the South 3 feet of Lot 10, Block 37, HYDE PARK, a subdivision in Kansas City, Jackson County, Missouri, except that part thereof in Warwick Boulevard;

The property located at 3817 Warwick Boulevard and described as follows:

Lot 8 and the South 2 feet of Lot 9, Block 37, HYDE PARK, a subdivision in Kansas City, Jackson County, Missouri, except that part thereof in Warwick Boulevard;

2/12

The property located at 3821 Warwick Bouleverd and described as follows:

Lot 7, Block 37, HYDE PARK, a subdivision in Kansas City, Jackson County, Missouri, except that part thereof in Warwick Boulevard;

12/ 1/2.

The property located at 3825 Warwick Boulevard and described as follows:

All of the North 75 feet of a tract described as follows: Beginning at a point on the South line of Lot 1, JOHN HARRIS' SUBDIVISION of the Northwest 1/4 of Section 20, Township 49, Range 33, 667.30 feet East of the Southwest corner of the East 1/2 of said Lot 1, 399 of the Southwest corner of the East 1/2 of said Lot 1, thence East 164.21 feet, thence North 328.36 feet, thence West 164.35 feet, thence South 328.36 feet to the point of beginning, in Kanses City, Jackson County, Missouri, except part thereof in Warwick Boulevard:

The property located at 3804 McGee Street and described as follows:

The North 47 feet of Lot 2, except the West 9 1/3 feet thereof, Block 37, HYDE PARK, a subdivision in Kandas City, Jackson County, Missouri;

7/2

The property located at 3808 McGee Street and described as follows:

The South 3 Feet of Lot 2 and the North 47 feet of Lot 3, Block 37, HYDE PARK, a subdivision in Kansas City, Jackson County, Missouri; 2/12

Sast

APPENDIX F

PROPERTY TAX MAP REPORT (7 PAGES)

Westport Middle

300 E. 39th Street Kansas City, MO 64111

Inquiry Number: 2870407.32

September 15, 2010

The EDR Property Tax Map Report



EDR Property Tax Map Report

Environmental Data Resources, Inc.'s EDR Property Tax Map Report is designed to assist environmental professionals in evaluating potential environmental conditions on a target property by understanding property boundaries and other characteristics. The report includes a search of available property tax maps, which include information on boundaries for the target property and neighboring properties, addresses, parcel identification numbers, as well as other data typically used in property location and identification.

Thank you for your business.

Please contact EDR at 1-800-352-0050 with any questions or comments.

Disclaimer - Copyright and Trademark Notice

This Report contains certain information obtained from a variety of public and other sources reasonably available to Environmental Data Resources, Inc. It cannot be concluded from this Report that coverage information for the target and surrounding properties does not exist from other sources. NO WARRANTY EXPRESSED OR IMPLIED, IS MADE WHATSOEVER IN CONNECTION WITH THIS REPORT. ENVIRONMENTAL DATA RESOURCES. INC. SPECIFICALLY DISCLAIMS THE MAKING OF ANY SUCH WARRANTIES, INCLUDING WITHOUT LIMITATION, MERCHANTABILITY OR FITNESS FOR A PARTICULAR USE OR PURPOSE. ALL RISK IS ASSUMED BY THE USER. IN NO EVENT SHALL ENVIRONMENTAL DATA RESOURCES, INC. BE LIABLE TO ANYONE, WHETHER ARISING OUT OF ERRORS OR OMISSIONS, NEGLIGENCE, ACCIDENT OR ANY OTHER CAUSE, FOR ANY LOSS OR DAMAGE, INCLUDING, WITHOUT LIMITATION, SPECIAL, INCIDENTAL, CONSEQUENTIAL, OR EXEMPLARY DAMAGES. ANY LIABILITY ON THE PART OF ENVIRONMENTAL DATA RESOURCES, INC. IS STRICTLY LIMITED TO A REFUND OF THE AMOUNT PAID FOR THIS REPORT. Purchaser accepts this Report "AS IS". Any analyses, estimates, ratings, environmental risk levels or risk codes provided in this Report are provided for illustrative purposes only, and are not intended to provide, nor should they be interpreted as providing any facts regarding, or prediction orforecast of, any environmental risk for any property. Only a Phase I Environmental Site Assessment performed by an environmental professional can provide information regarding the environmental risk for any property. Additionally, the information provided in this Report is not to be construed as legal advice.

Copyright 2008 by Environmental Data Resources, Inc. All rights reserved. Reproduction in any media or format, in whole or in part, of any report or map of Environmental Data Resources, Inc. or its affiliates is prohibited without prior written permission.

EDR and its logos (including Sanborn and Sanborn Map) are trademarks of Environmental Data Resources, Inc. or its affiliates. All other trademarks used herein are the property of their respective owners.

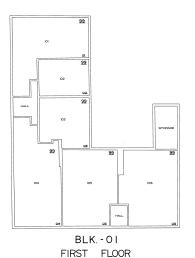


THE LONDONAIRE CONDOMINIUM (PARCEL NO. 30-220-16-11-01-0 00 000)



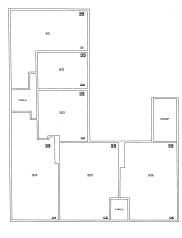
SUBDIVISIO

THE LONDONAIRE COND I BLDG, 3FLOORS, IS UNIT: PB.-35 PG.-43 OS-3928



SECOND FLOOR

FLOOR ELEV 18719' CEILING ELEV 19525



THIRD FLOOR

PARCEL COUNT DIE 027 PARCE 0.8 07/97/93 IS

. .

PREPARED UNDER DIRECTION OF

JACKSON COUNTY, MISSOURI
DIVISION OF ASSESSMENT

MICHAEL T. WHITE, COUNTY EXECUTIVE
AYNE A. TENENBAUM, MANAGER, DIVISION OF ASSESSMENT

FLOOR ELEV 17842' CEILING ELEV 18642'

06 PARCEL NI
06 RETIRED PARCEL NI
PARCEL HOOK
- GRIGINAL PLATTED LOT

EL NO SECTION LINE
RED PARCEL IN SECTION LINE
SEL HOOK SEL

TON LINE
COTION LINE
TON CORNERS
IN
TON CORNERS
IN
TO LINE
E LINE
TO L

BLOCK NE

FIGHT OF WAY

FIGHT



PARCEL IDENTIFICATION

BOOK-MAP or PAGE- BLOCK-PARCEL

OO - OOO - OO - OO



THE WARWICK ARMS CONDOMINIUM





GROUND FLOOR



FIRST FLOOR



SECOND FLOOR





PREPARED UNDER DIRECTION OF JACKSON COUNTY, MISSOURI MICHAEL T. WHITE, COUNTY EXECUTIVE

DE PARCE NO SCOTON LINE SECTION LINE SCOTON LINE SCOTON LINE SCOTON LINE SCOTON LINE SCOTON LINE SCOTON COMERS SCO

LEGEND

BLOOK NA

RIGHT OF WAY

BEETER ROAD (ROW UNAWALABLE)

GENETIER

OHURCH

BOHOOL

LINE SEE BURDIVISION INDEX

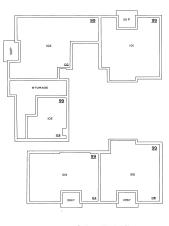


PARCEL IDENTIFICATION



.32 Page 3

THE WARWICK 38 (PARCEL NO. 30-220-17-17-01-0 00 000)



BLK. - OI

Г

FIRST FLOOR FLOOR ELEV 19042' CEILING ELEV 19842'



301B THIRD FLOOR FLOOR ELEV 208/02' CEILING ELEV 218/06'





JACKSON COUNTY, MISSOURI MICHAEL T. WHITE, COUNTY EXECUTIVE

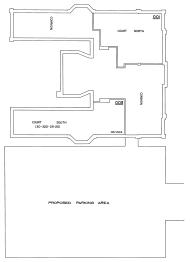
DE PARCEL HO SECTION LINE SCOTO LINE SECTION LINE SCOTO LINE SECTION LINE SCOTO LINE SECTION LINE SCOTO COMERN SCOTO LINE SCOTO COMERN SCOTO CO

PARCEL IDENTIFICATION

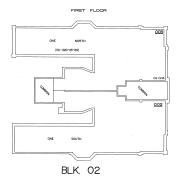



.32 Page 4

BALTIMORE PLACE CONDOMINIUM (PARCEL NO. 30-220-25-01.01.0 00 000)



BLK. 03

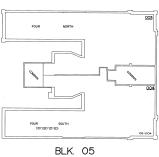






FOURTH FLOOR







PREPARED UNDER DIRECTION OF
JACKSON COUNTY, MISSOURI
DIVISION OF ASSESSMENT
MICHAEL T. WHITE, COUNTY EXECUTIVE WAYNE A. TENENBAUM, MANAGER, DIVISION OF ASSESSME

LEGEND

SECTION LINE

\$ SECTION LINE

SECTION CORNERS

SECTION LIMITE

COUNTY LIME

STATE LINE

SUBGIVISION BLOCK IOI



.32 Page 5

APPENDIX G

ASTM TRANSACTION SCREEN QUESTIONNAIRE (6 PAGES)

ASTM1528-96 TRANSACTION SCREEN ENVIRONMENTAL SITE ASSESSMENT QUESTIONNAIRE

Site Location: Westport Middle School		Land Owner: Kansas City School District									
DATE: September 23, 2010		How Long Owned?									
PROJECT NUMBER:		Previous Land Use? School									
SITI	E ADDRESS: 300 E. 39th Street	KEY SITE MANAGER: Teresa Pacheco									
Kan	sas City, Missouri 64111										
PRE	PARED BY: Keith Slider	occ	:UP#	NT	: Und	occu	pied	Bui	ildir	ng	
COI	MPANY: Expert Environmental										
	OUESTION	0	wne	r	Ос	cupa	nts	Ok	ser	ved	COMMENTO
	QUESTION	Υ	N	U	Υ	N	U	Y	N	U	COMMENTS
1a	Is the property used for an industrial use?		x						х		
41-	la any adiamina property year for an indirectial year										
1b	Is any adjoining property used for an industrial use?		Х						X		
2a	Did you observe evidence or do you have any prior										
	knowledge that the property has had industrial use in the		x						х		
	past?										
2b	Did you observe evidence or do you have any prior										
	knowledge that the adjoining property has had industrial use			x					х		
	in the past?										
3a	Is the property used as a gasoline station, motor repair										
	facility, commercial printing facility, dry cleaners, photo										
	developing laboratory, junkyard or landfill, or as a waste		X						X		
	treatment, storage, disposal, processing, or recycling										
facility?(If applicable, identify which.)											
3b	Is the adjoining property used as a gasoline station, motor repair facility, commercial printing facility, dry cleaners,										
	photo developing laboratory, junkyard or landfill, or as a		v						J		
	waste treatment, storage, disposal, processing, or recycling		X						X		
	facility?(If applicable, identify which.)										

	QUESTION		Owner		Oc	cupa	nts	Ok	oser	ved	
			N	U	Υ	N	U	Υ	N	U	COMMENTS
4a	Did you observe evidence or do you have any prior knowledge that the property has been used as a gasoline station, motor repair facility, commercial printing facility, dry cleaners, photo developing laboratory, junkyard or landfill, or as a waste treatment storage, disposal, processing, or recycling facility?(If applicable, identify which.)		x						x		
4b	Did you observe evidence or do you have any prior knowledge that the adjoining property has been used as a gasoline station, motor repair facility, commercial printing facility, dry cleaners, photo developing laboratory, junkyard or landfill, or as a waste treatment storage, disposal, processing, or recycling facility ?(If applicable, identify which.)			x				x			
5a	Are there currently any damaged or discarded automotive or industrial batteries, pesticides, paints or other chemicals in individual containers of > 5 gal (19 L) in volume or 50 gal (190 L) in the aggregate currently stored on or used at the property or at the facility?		x						x		
5b	Did you observe evidence or do you have any prior knowledge that there have been previously any damaged or discarded automotive or industrial batteries, pesticides, paints or other chemicals in individual containers of > 5 gal (19 L) in volume or 50 gal (190 L) in the aggregate, stored on or used at the property or at the facility?		x						x		

		Owner		r	Oc	cupa	nts	Observed			
	QUESTION	Υ	N	U	Υ	N	U	Υ	N	U	COMMENTS
	Are there currently any industrial drums (typically 55 gal(208 L)) or sacks of chemicals located on the property or at the facility?		x						х		
	Did you observe evidence or do you have any prior knowledge that there have been previously any industrial drums (typically 55 gal(208 L)) or sacks of chemicals located on the property or at the facility?	x						x			Quanities of cleaning supplies, water paints, glues, etc. incidental to school operations were present and observable on the subject property. Additionally, large quantities of chemicals used for school operations were present and observable.
	Did you observe evidence or do you have any prior knowledge that fill dirt from a contaminated site has been brought onto the property?		x						x		
	Did you observe evidence or do you have any prior knowledge that fill dirt of unknown origin has been brought onto the property?		x						x		
	Are any pits, ponds, or lagoons currently in connection with waste treatment or waste disposal located on the property?		х						х		
8b	Did you observe evidence or do you have any prior knowledge that there have been previously any pits, ponds or lagoons in connection with waste treatment or waste disposal located on the property?		x						х		
9a	Is any stained soil currently on the property?		Х						Х		
	Did you observe evidence or do you have any prior knowledge that there has been previously any stained soil on the property?		х						x		
10a	Are any registered or unregistered storage tanks (above or underground) currently located on the property?		х						х		
	Did you observe evidence or do you have any prior knowledge that there have been previously any registered or unregistered storage tanks (above or underground) on the property?		x						x		

			Owner			cupa	nts	Ok	ser	ved	
	QUESTION	Υ	N	U	Υ	N	U	Υ	N		COMMENTS
	Are there currently any vent pipes, fill pipes, or access ways indicating a fill pipe protruding from the ground on the property or adjacent to any structure on the property?		x						x		
	Did you observe evidence or do you have any prior knowledge that there have been previously any vent pipes, fill pipes, or access ways indicating a fill pipe protruding from the ground on the property or adjacent to any structure located on the property?		x						x		
12a	Are flooring, drains, or walls currently within the facility that are stained by substances other than water or are emitting foul odors?		x						x		
12b	Did you observe evidence or do you have any prior knowledge that there have been previously any flooring, drains, or walls within the facility that are stained by substances other than water or were emitting foul odors?		x						x		
13a	If the property is served by a private well or non-public water system, is there evidence or do you have prior knowledge of contaminants identified in the well or system that exceed guidelines applicable to the water system?		x						x		
13b	If the property is served by a private well or non-public water system, is there evidence or do you have prior knowledge that the well has been designated as contaminated by any government environmental/health agency?		x						x		
	Does the owner or occupant of the property have any knowledge of environmental liens or governmental notification relating to past or recurrent violations of environmental laws with respect to the property or any facility located on the property?		x						x		
15a	Has the owner or occupant of the property been informed of the past existence of hazardous substances or petroleum products with respect to the property or any facility located on the property?		x						x		

			Owner			cupa	nts	Ok	oser	ved	
	QUESTION	Υ	N	U	Υ	N	U	Υ	N	U	COMMENTS
	Has the owner or occupant of the property been informed of the current existence of hazardous substances or petroleum products with respect to the property or any facility located on the property?		х					x			
15c	Has the owner or occupant of the property been informed of the past existence of environmental violations with respect to the property or any facility located on the property?		x					x			
	Has the owner or occupant of the property been informed of the current existence of environmental violations with respect to the property or any facility located on the property?		X						x		
	Does the owner or occupant of the property have any knowledge of any environmental site assessment of the property or facility that indicated the presence of hazardous substances or petroleum products on, or contamination of, the property or recommended further assessment of the property?		x						x		
17	Does the owner or occupant of the property know of any past, threatened, or pending lawsuits or administrative proceedings concerning a release or threatened release of any hazardous substance or petroleum products involving the property by any owner or occupant of the property?		x						x		
	Does the property discharge waste water on or adjacent to the property (other than storm water) into a storm water sewer system?		х						x		
	Does the property discharge waste water on or adjacent to the property (other than storm water) into a sanitary sewer system?		х						x		
	Did you observe evidence or do you have any prior knowledge that any hazardous substances or petroleum products, unidentified waste materials, tires, automotive or industrial batteries, or any other waste materials have been dumped above grade, buried, and/or burned on the property?			x					x		

	QUESTION		Owner Occupa					Ok	oser	ved		
			N	U	Υ	N	U	Υ	N	U	COMMENTS	
20	Is there a transformer, capacitor, or any hydraulic equipment for which any records indicate the presence of PCBs?			х					х		Elevators powered by hydraulic equipment exist on the property.	
	GOVERNMENT	RE	COR	DS/I	HIST	ORIO	AL:	sol	JRC	ES I	NQUIRY	
21	Do any of the following Federal government record systems I property within the circumference of the area noted below:	ist th	ne pro	oper	ty or	any			Y	N	COMMENTS	
	National Priorities List – within 1.0 mile									х		
	CERCLIS List – within 0.5 mile									х		
	RCRA CORRACTS Facilities – within 1.0 mile									Х	There elies were identified within one half of a will	
22	RCRA non-CORRACTS TSD Facilities – within 0.5 mile	or o	nv n	ono	rtv. va.	ithin	tha		Х		Three sites were identified within one half of a mile.	
22	Do any of the following state record systems list the property circumference of the area noted below:	or a	пу рг	ope	ity w	IUIIII	ıne		Y		COMMENTS	
	List maintained by state environmental agency of hazardous waste sites identified for investigation or remediation that is the state equivalent to National Priorities List – within 1.0 mile									х		
	List maintained by state environmental agency of sites identi- remediation that is the state equivalent to CERCLIS List – wi				igatio	on or				х		
	Leaking Underground Storage Tank (LUST) List - within 0.5 mile								х		12 LUST sites were identified	
	Solid Waste/Landfill Facilities – within 0.5 mile									Х		
23	Based upon a review of fire insurance maps or consultation videpartment serving the property, all as specified in the guide.					or o	ther	Y	N	N/A	COMMENTS	
	improvements on the property or on an adjoining property identified with previous industrial use or uses likely to lead to contamination of the property?								x			
Pre	pared by: Keith Slider	Sign	natur	·e &	Date):		,	70	S	h d lieur 9/23/201	

APPENDIX H SITE PHOTOGRAPHS (4 PAGES)

Westport Middle School Building This photograph shows the north side of the subject Photo No. **Direction: Description:** property. South Date **Client:** City of Kansas City Missouri 09/21/2010 Keith Slider **Photographer:** 3634 193 This photograph shows the north side of Structure No. 2 Photo No. **Direction: Description:** of the subject property. 2 Southwest City of Kansas City Missouri Date **Client:** 09/21/2010

Keith Slider


Photographer:

Westport Middle School Building This photograph shows domestic trash on the ground Photo No. **Description: Direction:** 3 East Date **Client:** City of Kansas City Missouri 09/21/2010 **Photographer:** Keith Slider This photograph shows domestic trash in 35 gallon Photo No. **Description: Direction:** drums on the north side of the subject property South City of Kansas City Missouri Date **Client:** 09/21/2010 Keith Slider **Photographer:**

Westport Middle School Building



Direction:Description:This photograph shows chemical cabinet with minimal chemicals.Photo No. 5NorthClient:City of Kansas City, MissouriDate 08/19/2010Photographer:Keith Slider



Direction:Description:This photograph pipes and stairwell with coal bin access underneath stairs.Photo No. 6NortheastClient:City of Kansas City MissouriDate 09/21/2010Photographer:Keith Slider



APPENDIX I

WEB SOIL SURVEY (17 PAGES)



Natural Resources Conservation Service A product of the National Cooperative Soil Survey, a joint effort of the United States Department of Agriculture and other Federal agencies, State agencies including the Agricultural Experiment Stations, and local participants

Custom Soil Resource Report for Jackson County, Missouri

Westport Middle



Preface

Soil surveys contain information that affects land use planning in survey areas. They highlight soil limitations that affect various land uses and provide information about the properties of the soils in the survey areas. Soil surveys are designed for many different users, including farmers, ranchers, foresters, agronomists, urban planners, community officials, engineers, developers, builders, and home buyers. Also, conservationists, teachers, students, and specialists in recreation, waste disposal, and pollution control can use the surveys to help them understand, protect, or enhance the environment.

Various land use regulations of Federal, State, and local governments may impose special restrictions on land use or land treatment. Soil surveys identify soil properties that are used in making various land use or land treatment decisions. The information is intended to help the land users identify and reduce the effects of soil limitations on various land uses. The landowner or user is responsible for identifying and complying with existing laws and regulations.

Although soil survey information can be used for general farm, local, and wider area planning, onsite investigation is needed to supplement this information in some cases. Examples include soil quality assessments (http://soils.usda.gov/sqi/) and certain conservation and engineering applications. For more detailed information, contact your local USDA Service Center (http://offices.sc.egov.usda.gov/locator/app? agency=nrcs) or your NRCS State Soil Scientist (http://soils.usda.gov/contact/state_offices/).

Great differences in soil properties can occur within short distances. Some soils are seasonally wet or subject to flooding. Some are too unstable to be used as a foundation for buildings or roads. Clayey or wet soils are poorly suited to use as septic tank absorption fields. A high water table makes a soil poorly suited to basements or underground installations.

The National Cooperative Soil Survey is a joint effort of the United States Department of Agriculture and other Federal agencies, State agencies including the Agricultural Experiment Stations, and local agencies. The Natural Resources Conservation Service (NRCS) has leadership for the Federal part of the National Cooperative Soil Survey.

Information about soils is updated periodically. Updated information is available through the NRCS Soil Data Mart Web site or the NRCS Web Soil Survey. The Soil Data Mart is the data storage site for the official soil survey information.

The U.S. Department of Agriculture (USDA) prohibits discrimination in all its programs and activities on the basis of race, color, national origin, age, disability, and where applicable, sex, marital status, familial status, parental status, religion, sexual orientation, genetic information, political beliefs, reprisal, or because all or a part of an individual's income is derived from any public assistance program. (Not all prohibited bases apply to all programs.) Persons with disabilities who require alternative means

for communication of program information (Braille, large print, audiotape, etc.) should contact USDA's TARGET Center at (202) 720-2600 (voice and TDD). To file a complaint of discrimination, write to USDA, Director, Office of Civil Rights, 1400 Independence Avenue, S.W., Washington, D.C. 20250-9410 or call (800) 795-3272 (voice) or (202) 720-6382 (TDD). USDA is an equal opportunity provider and employer.

Contents

Preface	2
How Soil Surveys Are Made	
Soil Map	
Soil Map	8
Legend	9
Map Unit Legend	
Map Unit Descriptions	
Jackson County, Missouri	12
10137—Sibley-Urban land complex, 5 to 9 percent slopes	12
60025—Urban land-Harvester complex, 2 to 9 percent slopes	13
99033—Udarents-Urban land complex, 2 to 9 percent slopes	14
References	

How Soil Surveys Are Made

Soil surveys are made to provide information about the soils and miscellaneous areas in a specific area. They include a description of the soils and miscellaneous areas and their location on the landscape and tables that show soil properties and limitations affecting various uses. Soil scientists observed the steepness, length, and shape of the slopes; the general pattern of drainage; the kinds of crops and native plants; and the kinds of bedrock. They observed and described many soil profiles. A soil profile is the sequence of natural layers, or horizons, in a soil. The profile extends from the surface down into the unconsolidated material in which the soil formed or from the surface down to bedrock. The unconsolidated material is devoid of roots and other living organisms and has not been changed by other biological activity.

Currently, soils are mapped according to the boundaries of major land resource areas (MLRAs). MLRAs are geographically associated land resource units that share common characteristics related to physiography, geology, climate, water resources, soils, biological resources, and land uses (USDA, 2006). Soil survey areas typically consist of parts of one or more MLRA.

The soils and miscellaneous areas in a survey area occur in an orderly pattern that is related to the geology, landforms, relief, climate, and natural vegetation of the area. Each kind of soil and miscellaneous area is associated with a particular kind of landform or with a segment of the landform. By observing the soils and miscellaneous areas in the survey area and relating their position to specific segments of the landform, a soil scientist develops a concept, or model, of how they were formed. Thus, during mapping, this model enables the soil scientist to predict with a considerable degree of accuracy the kind of soil or miscellaneous area at a specific location on the landscape.

Commonly, individual soils on the landscape merge into one another as their characteristics gradually change. To construct an accurate soil map, however, soil scientists must determine the boundaries between the soils. They can observe only a limited number of soil profiles. Nevertheless, these observations, supplemented by an understanding of the soil-vegetation-landscape relationship, are sufficient to verify predictions of the kinds of soil in an area and to determine the boundaries.

Soil scientists recorded the characteristics of the soil profiles that they studied. They noted soil color, texture, size and shape of soil aggregates, kind and amount of rock fragments, distribution of plant roots, reaction, and other features that enable them to identify soils. After describing the soils in the survey area and determining their properties, the soil scientists assigned the soils to taxonomic classes (units). Taxonomic classes are concepts. Each taxonomic class has a set of soil characteristics with precisely defined limits. The classes are used as a basis for comparison to classify soils systematically. Soil taxonomy, the system of taxonomic classification used in the United States, is based mainly on the kind and character of soil properties and the arrangement of horizons within the profile. After the soil scientists classified and named the soils in the survey area, they compared the

Custom Soil Resource Report

individual soils with similar soils in the same taxonomic class in other areas so that they could confirm data and assemble additional data based on experience and research.

The objective of soil mapping is not to delineate pure map unit components; the objective is to separate the landscape into landforms or landform segments that have similar use and management requirements. Each map unit is defined by a unique combination of soil components and/or miscellaneous areas in predictable proportions. Some components may be highly contrasting to the other components of the map unit. The presence of minor components in a map unit in no way diminishes the usefulness or accuracy of the data. The delineation of such landforms and landform segments on the map provides sufficient information for the development of resource plans. If intensive use of small areas is planned, onsite investigation is needed to define and locate the soils and miscellaneous areas.

Soil scientists make many field observations in the process of producing a soil map. The frequency of observation is dependent upon several factors, including scale of mapping, intensity of mapping, design of map units, complexity of the landscape, and experience of the soil scientist. Observations are made to test and refine the soil-landscape model and predictions and to verify the classification of the soils at specific locations. Once the soil-landscape model is refined, a significantly smaller number of measurements of individual soil properties are made and recorded. These measurements may include field measurements, such as those for color, depth to bedrock, and texture, and laboratory measurements, such as those for content of sand, silt, clay, salt, and other components. Properties of each soil typically vary from one point to another across the landscape.

Observations for map unit components are aggregated to develop ranges of characteristics for the components. The aggregated values are presented. Direct measurements do not exist for every property presented for every map unit component. Values for some properties are estimated from combinations of other properties.

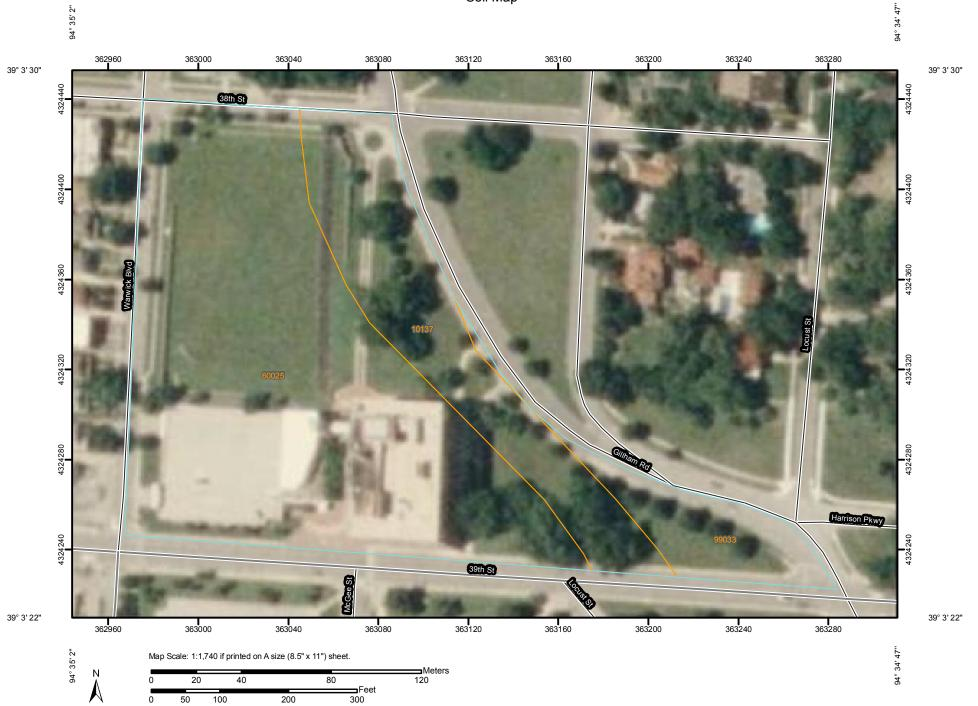
While a soil survey is in progress, samples of some of the soils in the area generally are collected for laboratory analyses and for engineering tests. Soil scientists interpret the data from these analyses and tests as well as the field-observed characteristics and the soil properties to determine the expected behavior of the soils under different uses. Interpretations for all of the soils are field tested through observation of the soils in different uses and under different levels of management. Some interpretations are modified to fit local conditions, and some new interpretations are developed to meet local needs. Data are assembled from other sources, such as research information, production records, and field experience of specialists. For example, data on crop yields under defined levels of management are assembled from farm records and from field or plot experiments on the same kinds of soil.

Predictions about soil behavior are based not only on soil properties but also on such variables as climate and biological activity. Soil conditions are predictable over long periods of time, but they are not predictable from year to year. For example, soil scientists can predict with a fairly high degree of accuracy that a given soil will have a high water table within certain depths in most years, but they cannot predict that a high water table will always be at a specific level in the soil on a specific date.

After soil scientists located and identified the significant natural bodies of soil in the survey area, they drew the boundaries of these bodies on aerial photographs and identified each as a specific map unit. Aerial photographs show trees, buildings, fields, roads, and rivers, all of which help in locating boundaries accurately.

Soil Map

The soil map section includes the soil map for the defined area of interest, a list of soil map units on the map and extent of each map unit, and cartographic symbols displayed on the map. Also presented are various metadata about data used to produce the map, and a description of each soil map unit.



MAP LEGEND MAP INFORMATION Map Scale: 1:1,740 if printed on A size (8.5" × 11") sheet. Area of Interest (AOI) Very Stony Spot Area of Interest (AOI) Wet Spot The soil surveys that comprise your AOI were mapped at 1:24,000. Soils Other Soil Map Units Please rely on the bar scale on each map sheet for accurate map Special Line Features measurements. **Special Point Features** Gully Blowout Short Steep Slope Source of Map: Natural Resources Conservation Service Borrow Pit Web Soil Survey URL: http://websoilsurvey.nrcs.usda.gov Other Coordinate System: UTM Zone 15N NAD83 Clay Spot **Political Features** Closed Depression Cities This product is generated from the USDA-NRCS certified data as of Gravel Pit the version date(s) listed below. **Water Features Gravelly Spot** Oceans Soil Survey Area: Jackson County, Missouri Landfill Streams and Canals Survey Area Data: Version 9, Jun 3, 2009 Lava Flow Transportation Date(s) aerial images were photographed: 7/6/2007 Rails Marsh or swamp Interstate Highways The orthophoto or other base map on which the soil lines were Mine or Quarry compiled and digitized probably differs from the background **US Routes** Miscellaneous Water imagery displayed on these maps. As a result, some minor shifting Major Roads of map unit boundaries may be evident. Perennial Water Local Roads Rock Outcrop Saline Spot Sandy Spot Severely Eroded Spot Sinkhole Slide or Slip Sodic Spot Spoil Area Stony Spot

Map Unit Legend

Jackson County, Missouri (MO095)												
Map Unit Symbol	Map Unit Name	Acres in AOI	Percent of AOI									
10137	Sibley-Urban land complex, 5 to 9 percent slopes	2.0	22.7%									
60025	Urban land-Harvester complex, 2 to 9 percent slopes	5.9	68.4%									
99033	Udarents-Urban land complex, 2 to 9 percent slopes	0.8	8.9%									
Totals for Area of Interest		8.7	100.0%									

Map Unit Descriptions

The map units delineated on the detailed soil maps in a soil survey represent the soils or miscellaneous areas in the survey area. The map unit descriptions, along with the maps, can be used to determine the composition and properties of a unit.

A map unit delineation on a soil map represents an area dominated by one or more major kinds of soil or miscellaneous areas. A map unit is identified and named according to the taxonomic classification of the dominant soils. Within a taxonomic class there are precisely defined limits for the properties of the soils. On the landscape, however, the soils are natural phenomena, and they have the characteristic variability of all natural phenomena. Thus, the range of some observed properties may extend beyond the limits defined for a taxonomic class. Areas of soils of a single taxonomic class rarely, if ever, can be mapped without including areas of other taxonomic classes. Consequently, every map unit is made up of the soils or miscellaneous areas for which it is named and some minor components that belong to taxonomic classes other than those of the major soils.

Most minor soils have properties similar to those of the dominant soil or soils in the map unit, and thus they do not affect use and management. These are called noncontrasting, or similar, components. They may or may not be mentioned in a particular map unit description. Other minor components, however, have properties and behavioral characteristics divergent enough to affect use or to require different management. These are called contrasting, or dissimilar, components. They generally are in small areas and could not be mapped separately because of the scale used. Some small areas of strongly contrasting soils or miscellaneous areas are identified by a special symbol on the maps. If included in the database for a given area, the contrasting minor components are identified in the map unit descriptions along with some characteristics of each. A few areas of minor components may not have been observed, and consequently they are not mentioned in the descriptions, especially where the pattern was so complex that it was impractical to make enough observations to identify all the soils and miscellaneous areas on the landscape.

The presence of minor components in a map unit in no way diminishes the usefulness or accuracy of the data. The objective of mapping is not to delineate pure taxonomic classes but rather to separate the landscape into landforms or landform segments that have similar use and management requirements. The delineation of such segments

Custom Soil Resource Report

on the map provides sufficient information for the development of resource plans. If intensive use of small areas is planned, however, onsite investigation is needed to define and locate the soils and miscellaneous areas.

An identifying symbol precedes the map unit name in the map unit descriptions. Each description includes general facts about the unit and gives important soil properties and qualities.

Soils that have profiles that are almost alike make up a *soil series*. Except for differences in texture of the surface layer, all the soils of a series have major horizons that are similar in composition, thickness, and arrangement.

Soils of one series can differ in texture of the surface layer, slope, stoniness, salinity, degree of erosion, and other characteristics that affect their use. On the basis of such differences, a soil series is divided into *soil phases*. Most of the areas shown on the detailed soil maps are phases of soil series. The name of a soil phase commonly indicates a feature that affects use or management. For example, Alpha silt loam, 0 to 2 percent slopes, is a phase of the Alpha series.

Some map units are made up of two or more major soils or miscellaneous areas. These map units are complexes, associations, or undifferentiated groups.

A *complex* consists of two or more soils or miscellaneous areas in such an intricate pattern or in such small areas that they cannot be shown separately on the maps. The pattern and proportion of the soils or miscellaneous areas are somewhat similar in all areas. Alpha-Beta complex, 0 to 6 percent slopes, is an example.

An association is made up of two or more geographically associated soils or miscellaneous areas that are shown as one unit on the maps. Because of present or anticipated uses of the map units in the survey area, it was not considered practical or necessary to map the soils or miscellaneous areas separately. The pattern and relative proportion of the soils or miscellaneous areas are somewhat similar. Alpha-Beta association, 0 to 2 percent slopes, is an example.

An *undifferentiated group* is made up of two or more soils or miscellaneous areas that could be mapped individually but are mapped as one unit because similar interpretations can be made for use and management. The pattern and proportion of the soils or miscellaneous areas in a mapped area are not uniform. An area can be made up of only one of the major soils or miscellaneous areas, or it can be made up of all of them. Alpha and Beta soils, 0 to 2 percent slopes, is an example.

Some surveys include *miscellaneous areas*. Such areas have little or no soil material and support little or no vegetation. Rock outcrop is an example.

Jackson County, Missouri

10137—Sibley-Urban land complex, 5 to 9 percent slopes

Map Unit Setting

Mean annual precipitation: 33 to 41 inches Mean annual air temperature: 50 to 55 degrees F

Frost-free period: 177 to 220 days

Map Unit Composition

Sibley and similar soils: 60 percent

Urban land: 35 percent

Description of Sibley

Setting

Landform: Ridges

Landform position (two-dimensional): Summit Landform position (three-dimensional): Crest

Down-slope shape: Convex Across-slope shape: Convex Parent material: Loess

Properties and qualities

Slope: 5 to 9 percent

Depth to restrictive feature: More than 80 inches

Drainage class: Well drained

Capacity of the most limiting layer to transmit water (Ksat): Moderately high (0.20 to

0.57 in/hr)

Depth to water table: More than 80 inches

Frequency of flooding: None Frequency of ponding: None

Maximum salinity: Nonsaline (0.0 to 2.0 mmhos/cm) Available water capacity: High (about 12.0 inches)

Interpretive groups

Land capability (nonirrigated): 3e

Other vegetative classification: Grass/Prairie (Herbaceous Vegetation)

Typical profile

0 to 26 inches: Silt loam 26 to 65 inches: Silty clay loam 65 to 80 inches: Silt loam

Description of Urban Land

Setting

Landform: Ridges

Landform position (two-dimensional): Summit Landform position (three-dimensional): Crest

60025—Urban land-Harvester complex, 2 to 9 percent slopes

Map Unit Setting

Mean annual precipitation: 37 to 47 inches Mean annual air temperature: 52 to 57 degrees F

Frost-free period: 184 to 228 days

Map Unit Composition

Urban land: 50 percent

Harvester and similar soils: 40 percent

Description of Urban Land

Interpretive groups

Land capability (nonirrigated): 8s

Description of Harvester

Setting

Landform: Interfluves, hillslopes

Landform position (two-dimensional): Summit, shoulder Landform position (three-dimensional): Interfluve, side slope

Down-slope shape: Linear, convex Across-slope shape: Linear, convex

Parent material: Loess

Properties and qualities

Slope: 2 to 9 percent

Depth to restrictive feature: More than 80 inches

Drainage class: Moderately well drained

Capacity of the most limiting layer to transmit water (Ksat): Moderately high (0.20 to

0.57 in/hr)

Depth to water table: About 30 to 36 inches

Frequency of flooding: None Frequency of ponding: None

Maximum salinity: Nonsaline (0.0 to 2.0 mmhos/cm) Available water capacity: Moderate (about 8.7 inches)

Interpretive groups

Land capability (nonirrigated): 3e

Other vegetative classification: Trees/Timber (Woody Vegetation)

Typical profile

0 to 7 inches: Silt loam 7 to 31 inches: Silty clay loam 31 to 80 inches: Clay loam

99033—Udarents-Urban land complex, 2 to 9 percent slopes

Map Unit Setting

Elevation: 720 to 1,050 feet

Mean annual precipitation: 33 to 43 inches Mean annual air temperature: 46 to 57 degrees F

Frost-free period: 170 to 200 days

Map Unit Composition

Udarents and similar soils: 50 percent

Urban land: 47 percent

Description of Udarents

Setting

Landform position (two-dimensional): Shoulder, summit Landform position (three-dimensional): Side slope, crest

Down-slope shape: Convex Across-slope shape: Convex

Parent material: Mine spoil or earthy fill

Properties and qualities

Slope: 2 to 9 percent

Depth to restrictive feature: More than 80 inches Drainage class: Somewhat poorly drained

Capacity of the most limiting layer to transmit water (Ksat): Moderately low to

moderately high (0.14 to 0.57 in/hr)

Depth to water table: More than 80 inches

Frequency of flooding: None Frequency of ponding: None

Maximum salinity: Nonsaline (0.0 to 2.0 mmhos/cm) Available water capacity: Moderate (about 9.0 inches)

Interpretive groups

Land capability (nonirrigated): 6e

Other vegetative classification: Mixed/Transitional (Mixed Native Vegetation)

Typical profile

0 to 5 inches: Silt loam

5 to 80 inches: Silty clay loam

Description of Urban Land

Setting

Landform position (two-dimensional): Backslope

Across-slope shape: Convex

Interpretive groups

Land capability (nonirrigated): 8

Custom Soil Resource Report

References

American Association of State Highway and Transportation Officials (AASHTO). 2004. Standard specifications for transportation materials and methods of sampling and testing. 24th edition.

American Society for Testing and Materials (ASTM). 2005. Standard classification of soils for engineering purposes. ASTM Standard D2487-00.

Cowardin, L.M., V. Carter, F.C. Golet, and E.T. LaRoe. 1979. Classification of wetlands and deep-water habitats of the United States. U.S. Fish and Wildlife Service FWS/OBS-79/31.

Federal Register. July 13, 1994. Changes in hydric soils of the United States.

Federal Register. September 18, 2002. Hydric soils of the United States.

Hurt, G.W., and L.M. Vasilas, editors. Version 6.0, 2006. Field indicators of hydric soils in the United States.

National Research Council. 1995. Wetlands: Characteristics and boundaries.

Soil Survey Division Staff. 1993. Soil survey manual. Soil Conservation Service. U.S. Department of Agriculture Handbook 18. http://soils.usda.gov/

Soil Survey Staff. 1999. Soil taxonomy: A basic system of soil classification for making and interpreting soil surveys. 2nd edition. Natural Resources Conservation Service, U.S. Department of Agriculture Handbook 436. http://soils.usda.gov/

Soil Survey Staff. 2006. Keys to soil taxonomy. 10th edition. U.S. Department of Agriculture, Natural Resources Conservation Service. http://soils.usda.gov/

Tiner, R.W., Jr. 1985. Wetlands of Delaware. U.S. Fish and Wildlife Service and Delaware Department of Natural Resources and Environmental Control, Wetlands Section.

United States Army Corps of Engineers, Environmental Laboratory. 1987. Corps of Engineers wetlands delineation manual. Waterways Experiment Station Technical Report Y-87-1.

United States Department of Agriculture, Natural Resources Conservation Service. National forestry manual. http://soils.usda.gov/

United States Department of Agriculture, Natural Resources Conservation Service. National range and pasture handbook. http://www.glti.nrcs.usda.gov/

United States Department of Agriculture, Natural Resources Conservation Service. National soil survey handbook, title 430-VI. http://soils.usda.gov/

United States Department of Agriculture, Natural Resources Conservation Service. 2006. Land resource regions and major land resource areas of the United States, the Caribbean, and the Pacific Basin. U.S. Department of Agriculture Handbook 296. http://soils.usda.gov/

Custom Soil Resource Report

United States Department of Agriculture, Soil Conservation Service. 1961. Land capability classification. U.S. Department of Agriculture Handbook 210.