## PHASE I ENVIRONMENTAL SITE ASSESSMENT

## Westport High School 315 East 39th Street Kansas City, Missouri 64111



Prepared for

Department of City Planning and Development City of Kansas City Kansas City, Missouri



December 31, 2010

Prepared By:



Family Environmental Compliance Services, Inc. 600 E. 8<sup>th</sup> Street, Suite B. Kansas City, Missouri 64106

# PHASE I ENVIRONMENTAL SITE ASSESSMENT

## Westport High School 315 East 39th Street Kansas City, Missouri 64111

Prepared for

**Department of City Planning and Development** City of Kansas City Kansas City, Missouri

December 31, 2010

Prepared By:



Family Environmental Compliance Services, Inc. 600 E. 8<sup>th</sup> Street, Suite B. Kansas City, Missouri 64106

## TABLE OF CONTENTS

## Page 1

EXECUTIV	VE SUMMARY	1
SECTION	1 INTRODUCTION	1
1.1	PURPOSE	1
1.2	SCOPE OF WORK	2
1.3	INVOLVED PARTIES	2
SECTION 2	2 SITE DESCRIPTION AND PHYSICAL SETTING	3
2.1	SITE DESCRIPTION	3
2.2	PHYSICAL SETTING	3
SECTION 3	3 RECORDS REVIEW	4
3.1	REGULATORY AGENCY DATABASE REVIEW	4
3.2	HISTORICAL USE INFORMATION	8
SECTION 4	4 ENVIRONMENTAL LIEN AND TITLE INFORMATION	12
	5 PROPERTY TAX MAP	
SECTION	6 SITE RECONNAISSANCE	
6.1	GENERAL SITE SETTING AND OBSERVATIONS	14
6.2	SPECIFIC RECONNAISSANCE ITEMS	15
6.3	VICINITY RECONNAISSANCE	18
SECTION '	7 INTERVIEWS	20
7.1	INTERVIEW WITH OWNER	20
SECTION 8	8 FINDINGS	21
8.1	SUBJECT PROPERTY RECS	21
8.2	ADJACENT PROPERTY RECS	21
	9 CONCLUSIONS AND RECOMMENDATIONS	
SECTION	10 DEVIATIONS	24
SECTION	11 DECLARATIONS OF ENVIRONMENTAL PROFESSIONAL	25
SECTION	12 LIMITATIONS	26
SECTION	13 REFERENCES	27

#### **APPENDICES**

- FIGURE 1 SITE LOCATION MAP
- APPENDIX A ASSESSOR'S RESUME
- APPENDIX B EDR RADIUS MAP WITH GEOCHECK®
- APPENDIX C HISTORICAL AERIAL PHOTOGRAPHS
- APPENDIX D HISTORICAL USE INFORMATION (HISTORICAL TOPOGRAPHIC MAP REPORT, CITY DIRECTORY, SANBORN COVERAGE,)
- APPENDIX E ENVIRONMENTAL LIEN AND TITLE REPORT
- APPENDIX F PROPERTY TAX MAP REPORT
- APPENDIX G ASTM TRANSACTION SCREEN QUESTIONNAIRE
- APPENDIX H SITE PHOTOGRAPHS
- APPENDIX I WEB SOIL SURVEY

# **EXECUTIVE SUMMARY**

This Phase I Environmental Site Assessment (ESA) was conducted by Family Environmental Compliance Services, Inc. (Family Environmental) and Expert Environmental Consulting, Inc. (Expert), at the direction of the City of Kansas City, Missouri (City), in accordance with the *Standard Practice for Environmental Site Assessments: Phase I Environmental Site Assessment Process*, American Society of Testing Materials Designation: E 1527-05; and the Environmental Protection Agency's (EPA) All Appropriate Inquiry (AAI) regulation (40 Code of Federal Regulation (CFR) Part 312) for the property located at 315 East 39<sup>th</sup> Street, Kansas City, Missouri (Westport High School). The purpose of this Phase I ESA is to identify whether recognized environmental concerns (REC) are present on the property.

Westport High School (subject property) is currently developed with three structures; an adjoining parking lot structure; a detached parking lot; a running track; and a football field. The building is a partially occupied four-story brick and cobblestone former high school building. This building has reportedly always been utilized as a high school. The facility's current occupants primarily consist of a seasonal student training program in approximately three first floor classrooms. At the time of this report, the facilities main gym was being used to store and stage apparent surplus school and office furniture, appliances, and equipment. This property is currently owned by the Kansas City Missouri School District.

Mr. Pat Engles of Family Environmental and Mr. Keith Slider, of Expert conducted a comprehensive site reconnaissance of the subject property on September 23, 2010 and September 29, 2010. Additionally, federal, state, regional, and local records were reviewed to assess whether the property or properties in the vicinity have undergone significant releases of hazardous substances or other events with potentially adverse environmental effects.

Family Environmental and Expert reviewed historic records, environmental databases, conducted site reconnaissance and performed interviews of appropriate individuals associated with the subject property. The subject property is located in a mostly residential area with single family residences. The history of ownership for this property throughout database searches indicated the subject property was utilized as a school from 1925 to present day. Several RECs in connection with the subject property were discovered upon completion of this Phase I ESA. The RECs are as follows:

#### SUBJECT PROPERTY RECS

The subject property is listed in LUST and UST database as not being closed. This site contained one UST that was removed from the site. The size, contents, date removed, date of NFA letter for this UST was not reported. No additional information concerning the LUST or UST listing was available. Based on the databases searched concerning the subject property, the non closure of the LUST listing, and the lack of information available for the UST, this site is considered a REC to the subject property.

- 1. During site reconnaissance a vent port associated with unknown potential UST was observed. This vent port poses a REC to the subject property.
- 2. Chemical staining in the mechanical room observed during site reconnaissance poses a REC to the subject property.
- 3. A firing range for lead pellets was observed during site reconnaissance. The accumulation of lead pellets in this school building from the firing range poses a REC to the subject property.

#### ADJACENT PROPERTY RECS

 Other properties listed in the database search revealed the following: 90 Minute Drycleaners, located at 3951 Main Street, Kansas City, Missouri is located one-eighth to one-quarter of a mile west of the subject property and is listed in the Drycleaners, Air Pollution Control Program Permits (AIRS), RCRA-SQG, and FINDS databases. This site is operating as a dry cleaning plant and the plant number is listed as 095-2136. This plant utilizes chlorinated solvents. The AIRS facility ID is listed as AP0000952136. The FINDS Registry Identification number for this site is listed as 110009414311. This facility is listed in the RCRA-SQG database as generating spent halogenated solvents. This site is also listed as violating state statutes or regulations in 2006, 2007, and 2009. State compliance has not been reported as achieved. Based on known state violations of statutes and regulations, the use of halogenated solvents, distance, and topographic gradient to the subject property, this site poses a REC to the subject property.

Based on these findings of this Phase I ESA report, Family Environmental recommends a comprehensive Phase II ESA be conducted at the subject property to determine if contaminated soils associated with past UST operations exist on the subject property and the extent of any soil contamination. The UST must be located and properly closed according to MDNR standards. Family Environmental also recommends the proper cleanup and disposal of the firing range located on the main level of this building. Since this firing range could be contaminated with lead, proper precautions must be taken. All staining located in the mechanical room must be properly cleaned up. All sources of leakage causing the staining must be corrected. All hazardous substances observed and located on the subject property should be properly stored or disposed of at a legally licensed waste disposal facility that accepts these types of hazardous substances. Areas of the subject property were not evaluated because access to these areas could not be established. These areas are therefore characterized as data gaps and will ultimately need to be evaluated. These areas include: a photo lab and radio/TV broadcast classroom, both located on the ground floor. No other deviations from ASTM E 1527-05 occurred during the preparation of this Phase I ESA. Family Environmental does not believe these data gaps affect the opinion or rendering an outcome of the Phase I ESA.

# SECTION 1 INTRODUCTION

Family Environmental Compliance Services, Inc. (Family Environmental) was tasked by the City of Kansas City, Missouri (City), to conduct a Phase I Environmental Site Assessment (ESA) at Westport High School (subject property), located at 315 East 39<sup>th</sup> Street, Kansas City, Missouri. Family Environmental subcontracted portions of the Phase I ESA activities to Expert Environmental Consulting, Inc. (Expert). Field reconnaissance activities were conducted on September 23, 2010 and September 29, 2010 by Mr. Pat Engles of Family Environmental and Mr. Keith Slider of Expert.

The Phase I ESA was conducted in accordance with the American Society of Testing Materials Standards E 1527-05, entitled: *Standard Practices for Environmental Site Assessments: Phase I Environmental Site Assessment Process*; and in conformance with, the Environmental Protection Agency's (EPA) *All Appropriate Inquiry* (AAI) regulation (40 CFR Part 312).

The subject property is currently developed with three structures, an adjoining parking lot structure, a detached parking lot, a running track, and a football field. The building is a partially occupied four-story brick and cobblestone high school. This building has reportedly always been utilized as a school building. The facility primarily consists of a student training program in approximately three first floor classrooms. At the time of this report, the facilities main gym was being used to store apparent surplus school and office furniture and equipment. This property is currently owned by the Kansas City Missouri School District.

#### 1.1 PURPOSE

The purpose of this Phase I ESA is to identify whether recognized environmental concerns (REC) are present on the property. RECs are the presence or likelihood of environmental concerns being present at the subject property, and may include any hazardous substances, or petroleum products on a property under conditions that indicate an existing release, a past release, or a material threat of release of any hazardous substances or petroleum products into structures on the property or into the ground, groundwater, or surface water of the subject property. The term (REC) includes: hazardous substances or petroleum products that are also under conditions that are in compliance with current laws. This term,

REC, is not intended to include de minimis conditions that generally do not present a material risk of harm to public health or the environment and that generally would not be the subject of an enforcement action if brought to the attention of appropriate governmental agencies (Section 1.1.1 E–1527-05, American Society for Testing and Materials [ASTM] 2005).

This Phase I ESA is in conformance with the Comprehensive Environmental Response, Compensation, and Liability Act (CERCLA), which defines the practices that constitute "all appropriate inquiry into the previous ownership and uses of the property consistent with good customary practice," as defined in 42 CFR Section 9601 (35)(B).

#### **1.2 SCOPE OF WORK**

The scope of work (SOW), as defined by ASTM E 1527-05, entitled: *Environmental Site Assessments: Phase I Environmental Site Assessment Process*, is to identify whether RECs are present on the subject property. Phase I ESAs typically proceed in a four-phase process: (1) records review; (2) site reconnaissance; (3) interviews with current owners, occupants of the property, and local government agencies; and; (4) preparation of a report.

Any items listed in the ASTM method not expressly identified as present in the report can be assumed not present within the proposed subject property or within such distance to the proposed subject property as to be of potential concern to the proposed subject property. Additionally, any item mentioned but not identified as an REC can be assumed not an REC for the proposed subject property.

Deviations from ASTM 1527-05 are described in Section10. Report limitations are described in Section 11. Additionally, the resume of the environmental assessors preparing the report is located in Appendix A.

#### 1.3 INVOLVED PARTIES

This Phase I ESA was conducted by Family Environmental and Expert. The Kansas City Missouri School District's representative, Teresa Pacheco, accompanied the reconnaissance team on the site reconnaissance activities.

# SECTION 2 SITE DESCRIPTION AND PHYSICAL SETTING

#### 2.1 SITE DESCRIPTION

The subject property is currently developed with three structures, an adjoining parking lot structure, a detached parking lot, a running track, and a football field. The building is a partially occupied four-story brick and cobblestone high school building that has reportedly always been utilized as a school. This property is currently owned by the Kansas City Missouri School District.

#### 2.2 PHYSICAL SETTING

The subject property is depicted on the Kansas City Quadrangle, U.S. Geological Survey (USGS), 7.5minute topographic series (1996) (see Appendix D). The subject property is located in the northwest quadrant of Section 20, Township 49 North, and Range 33 West. The approximate coordinates of the subject property are: 39° 3' 19.8" north latitude and 94° 34' 53.7" west longitude. Based on the most recent topographic map reviewed, the subject property is about 917 feet, above mean sea level. The topographic gradient of the property is generally southwest.

#### 2.2.1 Geologic Setting

The subject property is located in Jackson County, Missouri. According to a USDA Jackson County, Missouri Soil Survey excerpt, the soils featured at the subject property represent the Urband land-sibley complex. (A complex of soils primarily consists of two or more soils or miscellaneous areas of soil that are observed in such an intricate pattern that they cannot be considered separately). Surface water drainage is to the north-northeast with moderately well drained soils. Soil information can be located in Appendix H. Generally, depth to bedrock in this area is approximately 30 feet below ground surface. No readily available depth to water table information for the subject property was available at the time of this report.

#### 2.2.2 Hydrology

The majority of surface water surrounding the subject property drains to the north-northeast into the city combined municipal storm water/sewer system. The annual mean precipitation is estimated at 33 to 44 inches. No groundwater gradient information was readily available for the subject property at the time of this report.

# SECTION 3 RECORDS REVIEW

#### 3.1 REGULATORY AGENCY DATABASE REVIEW

Federal, state, regional, and local records were reviewed to assess whether the property or properties in the vicinity have undergone significant releases of hazardous substances or other events with potentially adverse environmental effects. EDR performed a database search of the property in accordance with current ASTM standards. A copy of this report is included as Appendix B.

The databases searched have been developed and are updated by federal, state, and local agencies and not Family Environmental or Expert and therefore should not be considered a "stand-alone document". While these databases generally are reliable and comprehensive, cases do occur in which data are out of date and no longer reflect actual property conditions. Further, the information reflected in each report is based on data that was immediately, electronically retrievable (or reasonably ascertainable) at the time the subject property was targeted and evaluated by EDR.

Family Environmental conducted a review of the sites listed within the EDR Radius Map with GeoCheck<sup>®</sup> (EDR 2010a) within a quarter mile of the subject property to identify potential RECs. Results of the review are as follows:

The subject property is listed in the Underground Storage Tank (UST), Leaking • Underground Storage Tank (LUST), Resource Conservation Recovery Act (RCRA)-Conditionally Exempt Small Quantity Generator (CESQG), and Federal Index System The FINDS Registry Identification number is listed as (FINDS) databases. The RCRA-CESQG database lists this facility as a handler that 110015908623. generates 100 kg or less of hazardous waste per calendar month, and accumulates 1000 kg or less of hazardous waste at any time; or generates 1 kg or less of acutely hazardous waste per calendar month, and accumulates at any time; 1 kg or less of acutely hazardous waste; or 100 kg or less of any residue or contaminated soil, waste or other debris resulting from the cleanup of a spill, into or on any land or water, of acutely hazardous waste; or generates 100 kg or less of any residue or contaminated soil, waste or other debris resulting from the cleanup of a spill, into or on and land or water, or acutely hazardous waste during and calendar month, and accumulates at any time; 1 kg or less of acutely hazardous waste; or 100 kg or less of any residue or contaminated soil, waste or other debris resulting from the cleanup of a spill, into or on any land or water, of acutely hazardous waste. The current RCRA-CESQG status is "No Violations Found". The LUST release date was not reported. The media was listed as affected, but the type of

media affected was not reported. The cleanup of the site was completed on June 29, 2009. Issuance of a No Further Action (NFA) letter has not been reported for the LUST site by the Missouri Department of Natural Resources (MDNR). This site contained one UST that was removed from the site. The size, contents, date removed, date of NFA letter for this UST was not reported. No additional information concerning the LUST or UST listing was available. Based on the databases searched concerning the subject property, the non closure of the LUST listing, and the lack of information available for the UST, this site is considered a REC to the subject property.

- An unknown address is listed at 39<sup>th</sup> and McGee Street, Kansas City, Missouri. This address is listed in the UST database. The current owner of this UST is listed as the Kansas City Missouri School District. The listed status of the UST is removed. The date the UST was last used was listed on February 4, 1991. A NFA letter was issued for this UST on March 14, 1991. No other information was available for this UST. Based on the removed status of the UST and the issuance of a NFA letter, this site does not pose a REC to the subject property.
- District 2 Maintenance Facility, located at 3915 Gillham Road, Kansas City, Missouri is listed as less than one-eighth of a mile east-southeast of the subject property and is listed in the UST, LUST and RCRA-NonGen databases. The current owner of this site is the Kansas City, Missouri Parks and Recreation Department. The LUST release date is listed on June 1, 1995. Cleanup of this site was completed on September 22, 1999. The date of the MDNR issued NFA letter is dated September 22, 1999. This site contained a total of one 6,000 gallon steel gasoline UST and one 6,000 gallon steel diesel UST. Both USTs were removed from the site on April 17, 1999. The firm responsible for closing this UST site was PSI. This UST site was issued a NFA letter dated April 17, 1999. The RCRA-Non-Gen database listing indicates that this site currently does not generate hazardous waste. This listing also is reported as "no violations found". Based on the removed status of the UST and the issuance of a NFA for the UST and LUST and the RCRA-NonGen "no violation found" status, this site does not pose a REC to the subject property.
- 410 East 41<sup>st</sup> Street, Kansas City, Missouri (no facility name) is located one-eighth to one-quarter of a mile south of the subject property is listed in the RCRA-NonGen database. This site is listed as a generator that does not presently generate hazardous waste. This site is also listed as a historical SGQ with no violations found. Based on the no violations found status and that this site presently does not generate hazardous waste, this site does not pose a REC to the subject property.
- C.E.C. Realty, located at 3840 Warwick Boulevard, Kansas City, Missouri is located oneeighth to one-quarter of a mile northwest of the subject property and is listed in the UST and LUST databases. This site reported a release on October 1, 1999. The cleanup completion date of this site was not reported. This site had been issued a MDNR NFA letter dated August 12, 2003. Soil was the media affected at this site. This site contained one 4,000 gallon steel gasoline UST that was removed from the site on July 14, 1999. Fine Environmental was the firm responsible for closing this UST. This UST received a NFA letter dated November 5, 1999. This site also contained three 4,000 gallon gasoline USTs that were permanently closed in place on January 1, 1984 by Fine Environmental.

This site also contained one 4,000 gallon fiberglass gasoline UST that was removed from the site on February 1, 2002. Based on the removed USTs, closed in place USTs, and the MDNR NFA letter for the LUST, this site does not pose a REC to the subject property.

- Southwestern Bell, located at 107 East 39<sup>th</sup> Street, Kansas City, Missouri is located oneeighth to one-quarter of a mile west-northwest of the subject property and is listed in the UST and RCRA-NonGen databases. This site contains one 2,175 gallon steel diesel UST that has been permanently closed in place by Unger Construction. This UST was last used on June 9, 1997 and was officially closed on February 15, 1999. This site was issued an MDNR NFA letter dated July 13, 1999. This site is also listed in the RCRA-NonGen database as presently not generating hazardous waste with no violations found. Based on the MDNR NFA letter and that this site does not presently generate hazardous waste, this site does not pose a REC to the subject property.
- George Barnhouse, located at 3832 Warwick Boulevard, Kansas City, Missouri is located one-eighth to one-quarter of a mile northwest of the subject property and is listed in the UST database. This site contains two 4,000 gallon steel USTs, one 6,000 gallon steel UST, one 4,000 gallon fiberglass UST, and one 550 gallon steel UST. All of these USTs have been permanently closed in place. The contents of the USTs, date closed, MDNR NFA letter all have not been reported. The topography in the area will not allow for potential contamination of this site to reach the subject property. Based on the closed in place status, distance, and topographic gradient to the subject property, this site does not pose a REC to the subject property.
- C.E.C Realty Corporation, located at 100 East 39<sup>th</sup> Street, Kansas City, Missouri is listed in the RCRA-NonGen, UST and LUST databases. The site reported a release on September 21, 1999. Cleanup of this site was completed on March 29, 2000. The MDNR issued a NFA letter on March 29, 2000. This site contained three 1,000 gallon steel gasoline USTs. All three USTs have been removed from the site. The firm responsible for closing this UST site was Fine Environmental. All three USTs were removed on September 16, 1999. The MDNR issued a NFA letter for these three USTs on September 16, 1999. This site is also listed in the RCRA-NonGen database as presently not generating hazardous waste. The RCRA-NonGen database lists this site as "no violations found". Based on the removed USTs and associated MDNR NFA letter along with the "no violations found status", this site does not pose a REC to the subject property.
- Equine Laundry, located at 4107 Oak Street, Kansas City, Missouri is located one-eighth to one-quarter of a mile south of the subject property and is listed in the Drycleaners database. This drycleaner is currently not a dry cleaning plant, supplier, using chlorinated solvents, or using non-chlorinated solvents. No violations were reported with this drycleaner. Due to the no violation status and that chlorinated and non-chlorinated solvents are not used, this site does not pose an REC to the subject property.
- 90 Minute Drycleaners, located at 3951 Main Street, Kansas City, Missouri is located one-eighth to one-quarter of a mile west of the subject property and is listed in the Drycleaners, Air Pollution Control Program Permits (AIRS), RCRA-SQG, and FINDS databases. This site is operating as a dry cleaning plant and the plant number is listed as 095-2136. This plant utilizes chlorinated solvents. The AIRS facility ID is listed as

AP0000952136. The FINDS Registry Identification number for this site is listed as 110009414311. This facility is listed in the RCRA-SQG database as generating spent halogenated solvents. This site is also listed as violating state statutes or regulations in 2006, 2007, and 2009. State compliance has not been reported as achieved. Based on known state violations of statutes and regulations, the use of halogenated solvents, distance, and topographic gradient to the subject property, this site poses a REC to the subject property.

- St. Paul's Episcopal Day School, located at 4043 Main Street, Kansas City, Missouri is located one-quarter to one-half of a mile southwest of the subject property and is listed in the UST and LUST databases. A release was reported at this site on March 31, 1993. Cleanup of this site was completed on May 26, 1993. The date of the MDNR NFA letter was not reported. No information was available as to the size, construction, contents, removal date, responsible firm closing the site, etc. Based on distance, and topographic gradient from this site to the subject property, this site does not pose a REC to the subject property.
- New Plaza Pontiac/BMW Dealership, located at 4200 Main Street, Kansas City, Missouri is located one-quarter to one-half of a mile southwest of the subject property and is listed in the UST and LUST databases. A release was reported at this site on April 23, 1991. Cleanup of this site was completed on February 23, 1993. A MDNR NFA letter date was not reported. This site contained one 4,000 gallon steel gasoline UST and one 300 gallon steel used oil UST. Both USTs were removed on February 26, 1993 and a MDNR NFA letter, distance, and topographic gradient from this site to the subject property, this site does not pose a REC to the subject property.
- Westport Facility, located at 331 Westport Road, Kansas City, Missouri is located onequarter to one-half of a mile west-southwest of the subject property and is listed in the UST an LUST databases. The release date was not reported for this site. The cleanup of this site began on December 29, 2004 and was completed on February 24, 2009. No additional information was listed for the UST. Based on distance, and topographic gradient from this site to the subject property, this site does not pose a REC to the subject property.
- Former UST Site (Rudy Langer Property), located at 3626 Main Street, Kansas City, Missouri is located one-quarter to one-half of a mile north-northwest of the subject property and is listed in the UST and LUST databases. A release date was not reported, but soil was the affected media at this site. Cleanup of this site began on July 17, 2000 and was completed on July 17, 2000. A MDNR NFA letter was issued on July 19, 2000. No additional information was available for the UST located at this site. Based on distance, and topographic gradient from this site to the subject property, this site does not pose a REC to the subject property.
- Due to poor or inadequate address information, 16 orphan sites are listed in the EDR report, Orphan Summary. Family Environmental and Expert reviewed these address listings and compared them to the area for which the subject property is located. The following assumption can be made concerning the Orphan Summary: either the address is

located outside the recommended ASTM search distance or the address does not exist. No RECs were identified based on the orphan summary review.

#### 3.2 HISTORICAL USE INFORMATION

Historical data about the subject property and surrounding area was gathered to determine past uses and potential RECs impacting the subject property. The following sections describe aerial photographs, topographic maps, city directories, and any previous reports available for the subject property.

#### **3.2.1** Aerial Photographs

The EDR Aerial Photo Decade Package (EDR 2010b) returned twelve historic aerial photographs of the subject property and surrounding properties. See Appendix C for all historic aerial photographs.

EDR conducted a search of aerial photographs for the subject property. EDR returned aerial photographs for the years 1948, 1950, 1957, 1963, 1969, 1975, 1979, 1983, 1986, 1991, 1996, 2005, and 2006. The current structure appears in all aerials provided by EDR. No RECs were observed in the abovementioned aerial photographs. Appendix C provides a depiction of each aerial photograph. A brief analysis is provided below:

Aerial Photograph Year(s)	Description
1948, 1950, 1957, and 1963	The subject property is depicted on these aerial photographs as one large square structure. The surrounding properties appear to be residential. No RECs were observed based on review of these aerial photographs.
1969, 1975, and 1979	An additional structure appears to have been attached to the southeast corner of the subject property building. The surrounding properties appear to be mainly residential with commercial developments approximately three blocks west of the subject property. No RECs were identified based on review of these aerial photographs.
1983	This aerial photograph is quite out of focus. The subject property building can barely be depicted. No RECs were identified based on review of this aerial photograph.
1986	This aerial photograph depicts the subject property with the current structure. The surrounding properties appear to be the same as depicted in the 1979 photograph. No RECs were identified based on review of this aerial photograph.

Aerial Photograph Year(s), ContinuedDescription	
1991	The subject property structure appears as it does presently. The south portion of land on the subject property appears to be under construction. The surrounding properties appear to be the same as in the 1986 photograph. No RECs were identified based on review of this aerial photograph.
1996	The subject property structure appears as it does presently. The south portion of land on the subject property is no longer under construction. It its' place is a running track and football field. The surrounding properties appear to be the same as in the 1991 photograph. No RECs were identified based on review of this aerial photograph.
2005 and 2006	These aerial photographs are in color and depict everything as in the 1991 aerial photograph. No RECs were identified based on review of these aerial photographs.

## 3.2.2 Sanborn<sup>®</sup> Map Report

EDR (EDR 2010e) conducted a search for historical fire insurance maps; three maps dated 1909; 1951; and 1963 were available (see Appendix D). No RECs were observed in connection with the Sanborn<sup>®</sup> Map review. Appendix D provides each Sanborn<sup>®</sup> Map. A brief description of each Sanborn<sup>®</sup> map is provided below:

Sanborn <sup>®</sup> Map Year(s)	Description		
1909	The subject property is depicted as Westport High School. The surrounding properties appear to be residential dwellings. No RECs were observed during this Sanborn <sup>®</sup> Map review for the subject property or surrounding properties.		
1951	The subject property is depicted as Westport High School. The surrounding properties appear to be residential dwellings. No RECs were observed during this Sanborn <sup>®</sup> Map review for the subject property or surrounding properties.		
1963	The subject property is depicted as Westport High School. The surrounding properties appear to be residential dwellings. No RECs were observed during this Sanborn <sup>®</sup> Map review for the subject property or surrounding properties.		

#### 3.2.3 Historical Topographic Maps

EDR conducted a search for historical topographic maps; seven maps dated: 1894, 1940, 1948, 1957, 1964, 1970, 1975, 1991, and 1996 were available (see Appendix D). No significant changes were observed in the topographic maps mentioned above.

Topographic Map Year(s)	Description
1894	This topographic map shows a general overview of the Kansas and Missouri areas along the stateliness depicting streets and railroads.
1940 and 1948	These topographic maps depict the subject property building and the north adjacent building labeled as Westport High Schools. Very few other structures are present on this map.
1957	This topographic map depicts the subject property building as Westport High School and the north adjacent property as Kansas City Junior College.
1964, 1970, and 1975	These topographic maps depict the subject property building as Westport High School and the north adjacent property as Metropolitan Junior College.
1991 and1996	These topographic maps show the subject property in a developed area of Kansas City, Missouri. No structures are depicted on these maps for the subject property or surrounding properties.

#### 3.2.4 City Directories

Family Environmental reviewed the City Directory from EDR (EDR 2010d), which covered listings in City Directories for relevant portions of the subject property and surrounding properties in the following years 1930, 1935, 1940, 1945, 1951, 1956, 1961, 1966, 1970, 1975, 1980, 1985, 1990, 1995, and 2006.

Subject Property City Directory Listing	Description	
1925	Westport High School is listed at 211 East 39 <sup>th</sup> Street in 1925.	
1930 through 2006	The subject property was listed as Westport High School at 315 East 39 <sup>th</sup> Street, Kansas City, Missouri from 1930 to 2006.	

Surrounding Property City Directory Listings	Description	
East 39 <sup>th</sup> Street	Numerous residences are listed from 1920 through 2006. Also listed in the area is a music studio from 1951 through 1956, a school supply store from 1930 through 1966, a restaurant from 1930 through 1956, Brewer Printing from 1945 through 1956, Quick Trip from 1975 through 1990, and Westport Middle School from 2000 through 2006.	
Gillham Road	Numerous residences are listed from 1922 through 2006. Pilgrim Lutheran is listed from 1945 through 2006.	
Harrison Boulevard	Several residences are listed for the year 1985.	
Locust Street	Residences are listed from 1920 through 1990.	
McGee Street	Numerous residences (single family and multi-family) are listed from 1935 through 1995. Westport Junior College is listed from 1935 through 1940, Junior college from 1945 through 1956, Junior College of Kansas City in 1961, Metropolitan Junior College in 1966, Manuel High School in 1970 through 1975, and Westport Middle School from 1980 through 2006. Westport rest home was listed from 1956 through 1985.	
Oak Street Numerous residences (single family and multi-family) are listed from 1920 through 1990.		
Warwick Boulevard	bulevard Numerous residences (single family and multi-family) are listed from 1920 through 2006.	

There were numerous residential listings throughout the city directory search. Not all addresses could be listed. The table above offers a brief overview of the main commercial businesses listed in the city directory search. No RECs were identified based on a review of the city directory search in connection with the subject property. Appendix D contains more details of the city directory search.

#### 3.2.5 Previous Environmental Reports

Family Environmental received a KCMSD Triennial Re-inspection report from Mr. Matt Levy, a representative of the school district. This Triennial Re-inspection report is not comprehensive in nature and only describes asbestos containing materials (ACM) that are located in the building. This report also details the approximate quantity and condition of the ACM. No other environmental reports were provided to Family Environmental for review for this Phase I ESA.

## SECTION 4 ENVIRONMENTAL LIEN AND TITLE INFORMATION

#### 4.1.1 Environmental Lien Search Report

Family Environmental reviewed the Environmental Liens and Search Report from EDR (EDR 2010f). This report showed that two general warranty deeds exist and the titles are vested in The School District of Kansas City, Missouri Building Corporation. The first warranty deed is dated October 1, 1990 and was recorded on December 5, 1990. This deed is located in book 2080 on page 881. The second warranty deed is dated June 1, 1991 and was recorded on June 17, 1991. This deed is located in Book 2134 on page 1000. No environmental liens or other activity and use limitations were listed for the subject property (see Appendix D). No RECs were identified based on the environmental lien and title information.

# SECTION 5 PROPERTY TAX MAP

#### 5.1.1 Property Tax Map Report

Family Environmental received tax information from EDR. The Tax Map report depicted the subject property bounded by East 39<sup>th</sup> Street to the north, East 40<sup>th</sup> Street to the south, Oak Street to the east, and McGee Street to west. The subject property is listed on map number 30-230 of the Assessment of Jackson County, Missouri in the northeastern most upper corner of the map. The Property Tax Map Report is located in Appendix F. No RECs were identified based on a review of the Property Tax Map Report.

# SECTION 6 SITE RECONNAISSANCE

Mr. Pat Engles of Family Environmental and Mr. Keith Slider of Expert conducted a comprehensive site reconnaissance visit of the subject property on September 23, 2010 and September 29, 2010. Ms. Teresa Pacheco, Kansas City School District Representative, accompanied the reconnaissance team on the site reconnaissance activities. Observations made during the site reconnaissance are described below and were noted during the site reconnaissance (see Appendix G). All areas of the subject property were accessible for reconnaissance. As site access manager, Ms. Pacheco provided additional information described in Section 7, Interviews. Photographic documentation of the site reconnaissance is in Appendix H.

#### 6.1 GENERAL SITE SETTING AND OBSERVATIONS

The following sections describe the subject property's current use and exterior and interior features.

#### 6.1.1 Site Description

The subject property is located at 300 East 39<sup>th</sup> Street, Kansas City, Missouri. The site is bound to the north by East 39<sup>th</sup> Street, to the south by East 40<sup>th</sup> Street, to the east by Oak Street and to the west by McGee Street. Surrounding the site includes: Immediately north of the subject property is Westport Middle School, immediately south and east of the subject property are residential areas consisting of single family and multi-family residences, and immediately west of the subject property are single family residences with intermittent commercial areas.

#### 6.1.2 Current Site Use

The subject property is currently developed with three structures, an adjoining parking lot structure, a detached parking lot, a running track, and a football field. The building is a partially occupied four-story brick and cobblestone high school building that has reportedly always been utilized as a school. This property is currently owned by the Kansas City Missouri School District.

#### 6.1.3 Exterior Observations

The structure is currently a four-story unoccupied building. The subject property was assumed to be secure since it was partially occupied. One REC was identified on the subject property exterior, but not immediately observable during the exterior observations. The REC consisted of a vent pipe associated with an unknown or unobservable UST located on the subject property (Photograph 2).

#### 6.1.4 Interior Observations

Access to all of the interior rooms and the roof of the subject property structure were available during the site visit. Evidence of vandalism was not observed. The subject property appeared to be intact and secure. Family Environmental and Expert observed a mechanical room, cafeteria/kitchen, class rooms, office spaces, two gymnasiums, a library, and an auditorium. The only REC identified during the subject property interior observations appeared to be a firing range located on the ground floor. This firing range was utilized for firing lead pellets. The quantities of pellets pose a REC due to the amount of lead quantities. Also, visible, apparent chemical staining was observed on the floor of the mechanical room (Photograph 8)

#### 6.2 SPECIFIC RECONNAISSANCE ITEMS

The following sections are related to observed reconnaissance items.

#### 6.2.1 Hazardous Substances and Petroleum Products

No hazardous substances or petroleum products were observed on the exterior of the property. Quantities of industrial grade cleaning supplies and latex paint were observed throughout. These chemicals pose an environmental concern, however, de minimus. Quantities of chemicals used for chemistry, biology, physics and earth science courses were identified. Though these chemicals are considered incidental to teaching operations, it is necessary to report them given their class, type, and quantity. No evidence of spills, staining, or leakage were observed.

#### 6.2.2 Hazardous Waste

No evidence of storage or discharge of hazardous waste was observed during site reconnaissance of the subject property.

#### 6.2.3 Landfills, Dumps, Burials, or Solid Waste Disposal

No landfills, dumps, evidence of burial activities, or solid waste disposal were observed on the exterior of the subject property. Dumping of domestic trash was observed in various locations on the subject property's parking lot.

#### 6.2.4 Storage Tanks

#### **Aboveground Storage Tanks**

No ASTs were observed on the subject property.

#### Underground Storage Tanks

A vent port was observed along the west side of the subject property. This vent port is likely associated with the UST. This unknown UST poses a REC to the subject property.

#### **Drums or Other Containers**

Drums of domestic trash was present on the site. A grease tank (an apparent food grease tank) was located on the loading dock, which is located along the west side of the subject property. This tank should be properly emptied and the contents properly disposed of.

#### 6.2.5 Polychlorinated Biphenyl-Containing Equipment

Assumed PCB containing materials were observed on the subject property. Several light ballasts were observed in the mechanical room. It is presumed that these and the light ballasts associated with the functioning lighting systems in the building contain PCBs until further testing demonstrates otherwise. All transformers observed were marked with "No PCBs" stickers and therefore, are not considered RECs to the subject property.

#### 6.2.6 Heating, Ventilation, and Air Conditioning System and Fuel Source

The building HVAC system is currently being controlled by electric powered motors supplying air conditioning to the building.

#### 6.2.7 Drains, Sumps, Pits, Cisterns, and Cesspools

No sumps, pits, cisterns, or cesspools were observed on the subject property. Family Environmental and expert did observe numerous floor drains in the building.

#### 6.2.8 Ponds, and Lagoons

No lagoons, or open pools likely to contain hazardous substance or petroleum products or waste were observed on the subject property. However, a retention pond is located along the east side of the building. It is believed that this retention pond contains surface water only, due to the topography of the subject property. It should however be noted that there is no known empirical data to confirm or refute this observation.

### 6.2.9 Stains or Corrosion on Soil or Pavement

No staining or corrosion was observed on soil or pavement on the <u>exterior</u> of subject property. However, apparent chemical staining was observed on the mechanical room floor (Photograph 8). This chemical staining poses a REC to the subject property.

### 6.2.10 Areas of Dead, Distressed, Discolored, or Stained Vegetation

No areas of dead, distressed, discolored, or stained vegetation were observed on the subject property.

## 6.2.11 Possible Fill or Grading

No evidence of possible fill or grading was observed during the site visit.

### 6.2.12 Storm Water

No ditches or streams were observed on the subject property. Storm water drains naturally onto the subject property and then drains north-northeast into the city combined municipal storm water/sewer system.

## 6.2.13 Wells and Potable Water Supply

No irrigation, public water supply, private water supply, or injection wells were observed on the subject property.

#### 6.2.14 Lead-Based Paint

Inspecting for lead-based paint is outside the scope of services in performing this Phase I Environmental Site Assessment and not required by ASTM E-1527-05. Future work planned for this building includes completing a "Hazardous Materials Survey" which includes the testing of ACM, lead-based paint, and quantifying containerized household hazardous waste.

#### 6.2.15 Asbestos-Containing Building Materials

Inspecting for lead-based paint is outside the scope of services in performing this Phase I Environmental Site Assessment and not required by ASTM E-1527-05. Future work planned for this building includes completing a "Hazardous Materials Survey" which includes the testing of ACM, lead-based paint, and quantifying containerized household hazardous waste.

#### 6.2.16 Radon

Testing for radon gas is beyond the scope of this Phase I ESA and not required by ASTM E-1527-05.

#### 6.2.17 Other Site-specific Environmental Conditions

No other site-specific environmental conditions were noted during the site reconnaissance.

#### 6.3 VICINITY RECONNAISSANCE

The subject property is located a historic residential area of Kansas City, Missouri. No RECs were observed in the immediate vicinity.

#### 6.3.1 Adjacent Properties

Direction	Description
North	Westport Middle School, followed by residences. No RECs were observed.
South	Single family residential properties were observed. No RECs were observed.
East	Locust Road, Gillham Road, Kenwood Avenue and single family residential properties were observed. No RECs were observed.
West	Single family residential properties were observed followed by intermittent commercial businesses. No RECs were observed.

#### 6.3.2 Potential for Contamination from Adjacent Properties

No other areas of potential contamination were observed on adjacent properties during site reconnaissance.

# SECTION 7 INTERVIEWS

The objective of the interviews is to obtain information concerning RECs in connection with the subject property. This information was either obtained from the TSQ in Appendix G or conveyed verbally, as indicated below.

#### 7.1 INTERVIEW WITH OWNER

Ms. Teresa Pacheco, Kansas City School District Representative, provided Expert with details regarding the site and answered all questions relating to the subject property. Specific questions were asked regarding: her knowledge of environmental concerns (with the exception of ACM); chemical usage; environmental violations (if any); existing environmental reports (with the exception of ACM); underground storage tanks at the subject property; among others. It should be noted that with the exception of ACM surveys, no other environmental reports or concerns were believed to be in existence. Findings during this interview indicated no significant deviations of the subject property's intended use as a school building. Further findings regarding this interview are provided in Appendix G of this report.

Additionally, Expert personnel contacted the Kansas City Fire Marshall's Office and MDNR for additional information on the subject property, if any. No additional information was available. Further findings regarding these interviews are provided in Appendix G of this report.

# SECTION 8 FINDINGS

Family Environmental and Expert reviewed historic records, environmental databases, conducted site reconnaissance and performed interviews of appropriate individuals associated with the subject property. The subject property is located in a mostly residential area with single family residences. The history of ownership for this property throughout database searches indicated the subject property was utilized as a school from 1925 to present day. Several RECs in connection with the subject property were discovered upon completion of this Phase I ESA. The RECs are as follows:

#### 8.1 SUBJECT PROPERTY RECS

- 4. The subject property is listed in LUST and UST database as not being closed. This site contained one UST that was removed from the site. The size, contents, date removed, date of NFA letter for this UST was not reported. No additional information concerning the LUST or UST listing was available. Based on the databases searched concerning the subject property, the non closure of the LUST listing, and the lack of information available for the UST, this site is considered a REC to the subject property.
- 5. During site reconnaissance a vent port associated with unknown potential UST was observed. This vent port poses a REC to the subject property.
- 6. Chemical staining in the mechanical room observed during site reconnaissance poses a REC to the subject property.
- 7. A firing range for lead pellets was observed during site reconnaissance. The accumulation of lead pellets in this school building from the firing range poses a REC to the subject property.

#### 8.2 ADJACENT PROPERTY RECS

1. Other properties listed in the database search revealed the following: 90 Minute Drycleaners, located at 3951 Main Street, Kansas City, Missouri is located one-eighth to one-quarter of a mile west of the subject property and is listed in the Drycleaners, Air Pollution Control Program Permits (AIRS), RCRA-SQG, and FINDS databases. This site is operating as a dry cleaning plant and the plant number is listed as 095-2136. This plant utilizes chlorinated solvents. The AIRS facility ID is listed as AP0000952136. The FINDS Registry Identification number for this site is listed as 110009414311. This facility is listed in the RCRA-SQG database as generating spent halogenated solvents. This site is also listed as violating state statutes or regulations in 2006, 2007, and 2009. State compliance has not been reported as achieved. Based on known state violations of statutes and regulations, the use of halogenated solvents, distance, and topographic gradient to the subject property, this site poses a REC to the subject property.

21

Quantities of industrial-grade cleaning supplies, latex paints, mercury-containing light bulbs and other supplies incidental to daily school operations (i.e. ink toners, computers and other appliances, water paints, glues, etc.) were observed throughout the subject property. These particular materials may pose de minimus environmental concern. Quantities of chemicals used for chemistry, biology, physics and earth science courses were identified. Though these chemicals are considered incidental to teaching operations, it is necessary to report them given their class, type, and quantity. More detail is provided in each appropriate section of this Phase I ESA report as to the determination of each REC.

# SECTION 9 CONCLUSIONS AND RECOMMENDATIONS

Family Environmental has performed a Phase I ESA in compliance with the scope and limitations of ASTM Practice E 1527-05 for the property located at 315 East 39<sup>th</sup> Street, Kansas City, Missouri. Any exceptions to or deviations from this practice are described in Section 10 of this report. This Phase I ESA has revealed RECs in connection with this property and surrounding properties, based on: review of available data of subject property and adjacent properties; site reconnaissance, and interviews conducted with subject property personnel.

Based on these findings of this Phase I ESA report, Family Environmental recommends a comprehensive Phase II ESA be conducted at the subject property to determine if contaminated soils associated with past UST operations exist on the subject property and the extent of any soil contamination. The UST must be located and properly closed according to MDNR standards. Family Environmental also recommends the proper cleanup and disposal of the firing range located on the main level of this building. Since this firing range could be contaminated with lead, proper precautions must be taken. All staining located in the mechanical room must be properly cleaned up. All sources of leakage causing the staining must be corrected. All hazardous substances observed and located on the subject property should be properly stored or disposed of at a legally licensed waste disposal facility that accepts these types of hazardous substances.

# SECTION 10 DEVIATIONS

Several areas of the subject property were not evaluated because access to these areas could not be established. These areas are therefore characterized as data gaps and will ultimately need to be evaluated. These areas include: a photo lab and radio/TV broadcast classroom, both located on the ground floor. No other deviations from ASTM E 1527-05 occurred during the preparation of this Phase I ESA. Family Environmental does not believe these data gaps affect the opinion or outcome of the Phase I ESA.

# SECTION 11 DECLARATIONS OF ENVIRONMENTAL PROFESSIONAL

I declare that, to the best of my professional knowledge and belief, I meet the definition of Environmental Professional as defined in 40 CFR §312.10. I have the specific qualifications based on education, training, and experience to assess a property of the nature, history, and setting of the subject property. I have developed and performed the all appropriate inquiries in conformance with the standards and practices set forth in 40 CFR Part 312.

Signature: Name (printed): Keith Slider Title: Environmental Professional

Date: December 31, 2010

# SECTION 12 LIMITATIONS

This report was compiled based partially on information supplied to Family Environmental and Expert from outside sources and other information in the public domain. The conclusions and opinions herein are based on the information Family Environmental and Expert obtained in compiling this report. This information is on file at Family Environmental's office in Kansas City, Missouri. Family Environmental makes no warranty as to the accuracy of statements made by others which may be contained in the report, nor are any other warranties or guarantees, expressed or implied, included or intended by the report except that it has been prepared in accordance with the current generally accepted practices and standards consistent with the level of care and skill exercised under similar circumstances by other professional consultants or firms performing the same or similar services. Because the facts forming the basis for the report are subject to professional interpretation, differing conclusions could be reached. Family Environmental does not assume responsibility for the discovery and elimination of hazards that could possibly cause accidents, injuries, or damage. Compliance with submitted recommendations or suggestions does not assure elimination of hazards or the fulfillment of client's obligations under local, state, or federal laws or any modifications or changes to such laws. None of the work performed hereunder shall constitute or be represented as a legal opinion of any kind or nature, but shall be a representation of findings of fact from records examined.

We appreciate the opportunity to work with you on this project. If you have any questions concerning the findings and conclusions contained in this report, please contact Mr. Michael Dustman at (816) 527-0101.

Prepared by:

édir

Keith Slider Environmental Professional Expert Environmental, Inc.

Reviewed by:

Michael E. Bust

Michael Dustman Senior Environmental Scientist Family Environmental Compliance Services, Inc.

# SECTION 13 REFERENCES

Standard Practice for Environmental Site Assessments: Phase I Environmental Site Assessment Process; American Society for Testing and Materials E1527-05; 2005.

- Radius Map with GeoCheck<sup>©</sup>; Environmental Data Resources, Inc. (EDR), September 16, 2010.
- Aerial Photo Decade Package; Environmental Data Resources, Inc. (EDR), September 16, 2010.
- Historical Quadrangle, U.S. Geological Survey (USGS), 7.5-minute Topographic Map Report; Environmental Data Resources, Inc. (EDR), September 16, 2010.

City Directory Search; Environmental Data Resources, Inc. (EDR), September 16, 2010.

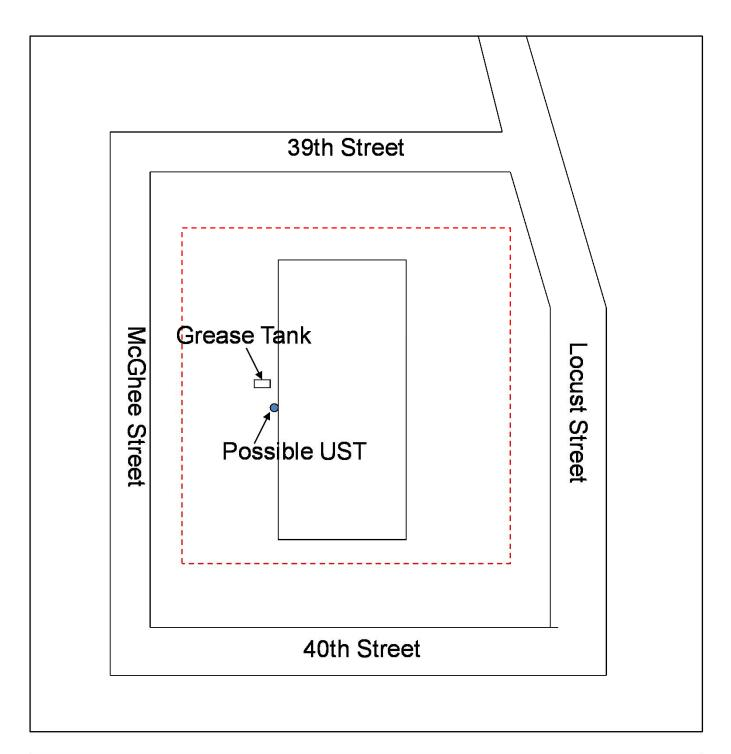
Sanborn Coverage; Environmental Data Resources, Inc. (EDR), September 16, 2010.

Environmental Lien Search Report; Environmental Data Resources, Inc. (EDR), September 16, 2010.

Web Soil Survey of Jackson County, Missouri; U.S. Department of Agriculture (USDA); 2010.

## FIGURE

SITE LOCATION MAP (1 PAGE)



Legend		FIGURE 1: SITE LOCATION M	IAP – Westport High School
Subject Property	•	315 E. 39 <sup>th</sup> St.,, Kansas City, MO	
Boundary Line		Date Drawn: 10-1-10	Emil En innendallar
		Drawn By: KAS	
	North	Scale: Not to Scale	COMPLIANCE SERVICES / SITE CLEARING SERVICES

## APPENDIX A

ASSESSOR'S RESUME (6 PAGES)

### MICHAEL E. DUSTMAN REGIONAL OPERATIONS MANAGER

### SPECIALTIES

- i Phase I and Phase II ESAs
- i Air Monitoring
- i Asbestos Inspections
- i Asbestos Project Design
- i Asbestos Abatement Oversight
- i Mold Air Sampling
- i Mold Remedial Design
- i Mold Abatement Oversight
- i Lead-Based Paint Inspections
- i Lead-Based Paint Risk Assessments
- i Underground Storage Tank Remedial Design and Oversight
- i Groundwater Sampling
- i Soil Sampling
- i Field Screening Technologies
- i Enforcement Support

### RELEVANT EXPERIENCE

Mr. Dustman has over 7 years of experience in project management, building inspection, remedial design activities, environmental site assessments, and field training. He possesses an in-depth knowledge of relevant and applicable federal and state environmental laws, and protocols. Mr. Dustman has been the project manager for a number of local agencies and private clients, including the U.S. Environmental Protection (EPA) Region Agency 4 Superfund Technical Assessment and Response Team (START) contracts; in response to Hurricane Katrina. Mr. Dustman has managed over 100 Phase Environmental Site I Assessments (ESAs) and 30 Phase II ESAs. Upon completion of Phase II activities, Mr. Dustman completed the required oversight for all removal actions. He has prepared sampling and analysis plans; health and safety plans; and reports for emergency

### EDUCATION

B.S., 2003, Environmental Geology, Northwest Missouri State University, Maryville, Missouri

### WORK HISTORY

- Family Environmental Compliance Services, Inc., April 2005 to Present
- Terracon, August 2003 to November 2004
- Summit Envirosolutions, May 2003 to June 2003
- Northwest Missouri State University, Research Assistant, 2002-2003

### **PROFESSIONAL CERTIFICATIONS**

- EPA Missouri Certified Project Designer
- EPA Missouri Certified Asbestos Inspector
- EPA Missouri Air Sampling Professional
- EPA Missouri Certified Lead-Based Paint Inspector/ Risk Assessor
- EPA Kansas Certified Asbestos Inspector
- EPA Kansas Certified Lead-Based Paint Risk Assessor
- Innov-X Analyzer XRF Certified
- EPA Iowa Certified Asbestos Project Designer
- Iowa Certified Lead Inspector/Risk Assessor
- EPA Nebraska Certified Asbestos Inspector

### TRAINING

- 40-Hour HAZWOPER
- 8-Hour Refresher
- SCBA Operation and Maintenance
- Emergency Response Procedures
- Field Documentation
- Field Screening Technologies
- Air Monitoring for Hazardous Materials

responses. Mr. Dustman has completed over 200 asbestos building inspections and prepared 15 asbestos abatement project design specifications. Mr. Dustman has completed at least 32

lead-based paint inspections and performed risk assessments. Mr. Dustman has performed over 100 mold investigations for both residential and commercial facilities.

Mr. Dustman has extensive knowledge and experience with Geoprobe<sup>©</sup> direct-push technology (DPT), decontamination procedures, and management of investigative derived waste, which he has applied at over 100 private sector projects in Region 7 states to investigate subsurface soil and ground water contamination. Furthermore, Mr. Dustman has conducted training on direct-push technology to clients.

### PROJECT EXPERIENCE

Mr. Dustman designed, managed, and executed the asbestos abatement and building demolition of the former Greyhound Bus Terminal building (Block 100) and the Former Fire Brigade Museum building (Block 82) for the City of Kansas City Missouri, Capital Improvements Management Office (CIMO). Mr. Dustman performed the initial Phase I ESA and performed the Update Phase I ESA for which a Phase II ESA was recommended. Mr. Dustman designed and performed the Phase II ESA which consisted of drilling eight soil borings to bedrock around the perimeter of the property, assessing the on-site soils and groundwater for potential contaminants of concern (COCs), and reporting the findings to the City of Kansas City, Brownfields Coordinator. Mr. Dustman performed an asbestos and lead-based paint inspection which determined that all interior porous building materials would be disposed of as asbestos containing material (ACM) due to a massive asbestos spill located inside the building. All ACM had been intentionally removed and thrown to the floor to salvage copper piping. Mr. Dustman then prepared the remedial design specifications for potential bidders to bid against for the project. The specifications included local regulations, proper work practices, daily reporting, and project oversight. Once the buildings were completely abated they were demolished. Block 82 building materials went to a landfill for disposal. Block 100 was composed of concrete. This building was crumbled to a three inch minus so the structural steel could be removed and recycled. During the building demolition two 10,000 gallon underground storage tanks (USTs) were discovered. Mr. Dustman designed the removal action, collected confirmation soil samples, and submitted the Missouri Risk-Based Corrective Action (MRBCA) Closure Report to the Missouri Department of Natural Resources (MDNR) for review in order to obtain a No Further Action (NFA) letter. The remaining concrete was utilized as engineered fill for the site. A six inch top soil cap was placed on the concrete and seeded for downtown green space. This project was stared in October 2008 and completed in March 2010.

Mr. Dustman managed the Downtown Sprint Center Arena on-site mass excavation of soils in Kansas City, Missouri, where 16 Underground Storage Tanks (USTs) were suspected to have been buried. He conducted sampling of soil, surface water, and groundwater, and coordinated a geotechnical survey

"Mike delivers positive responses to negative situations and remains professional at all times and will make sure his client is protected from potential hazards." - John Popovich, Project Manager, 11500 LLC (former TWA office building)

to locate the buried USTs. In addition, Mr. Dustman oversaw the installation of over 268 piers and screened all soils and water when encountered. Mr. Dustman led a field team that characterized the 4-block arena site for lead-contaminated soil using a Innov-X x-ray fluorescence (XRF) spectrometer and a photo ionization detector (PID) while searching for volatiles in the on-site soils.

Mr. Dustman has managed over 200 on-site asbestos inspections and completed the oversight of multiple story buildings following AHERA protocol. The inspections consisted of identifying homogenous areas and miscellaneous materials for analytical determination. The oversight

consisted of visually inspecting containments, setting daily air samples and setting final air clearance samples.

Mr. Dustman has managed over 100 lead-based paint inspections and completed the oversight of many multi-family residential housing complexes in and around the city of Kansas City, Missouri using HUD protocols. The lead inspections consisted of identifying lead painted components with an XRF analyzer. Mr. Dustman oversaw the implementation of interim controls and developed hazard control plans during risk assessments to better assist clients.

Mr. Dustman has conducted numerous mold investigations of private and commercial properties in and around the city of Kansas City, Missouri. The investigations consisted of visually inspecting commercial buildings or residential houses for mold and running air samples to confirm the presence or absence of mold. Mr. Dustman would then design abatement measures to successfully remove mold from the structure. Final air clearance samples would then be run to determine if abatement measures were complete. A final report would be prepared and delivered to the client in a timely manner.

Mr. Dustman designed a UST removal and led a project team in the removal of a 12,000 gallon heating oil UST, 15,000 gallon JP4-Jet Fuel UST, and a 3,000 gallon heating oil UST at the former TWA World Headquarters building. The USTs were pumped out and their contents disposed of properly. The USTs were then uncovered and removed from their locations exposing soils to be remediated. Soils were tested and remediated to MRBCA standards. Clean fill was brought in to fill the excavations and concreted over. The USTs were cleaned and the metal recycled as scrap.

Mr. Dustman led a project team that assessed more than 10 ammonia anhydrous facilities in northwestern Kansas. The team evaluated historical information to identify the former sites. Once identified, field team members conducted site visits where information was collected to document current site conditions and potential contamination of environmental media. Once assessed, Mr. Dustman instituted interim remedial investigation activities which, included the advancement of 39 probes using a Geoprobe<sup>®</sup> on a grid system to institute direct-push technology, to assess nitrate and ammonia levels in the on-site soils.

Mr. Dustman conducted numerous Phase I ESAs in Missouri, Kansas, Colorado, and Oklahoma including undeveloped land, residential developments, gasoline refueling stations, and automobile repair facilities. Duties included data analysis, report preparation, and interpreting topographic maps and aerial photography.

Mr. Dustman led a team to Junction City Foundry in Junction City, Kansas, he compiled subsurface sampling data utilizing an XRF and screening for lead in soils in conjunction with Geoprobe© direct-push technology. The data was used to plan for the removal of lead-contaminated soil from the site.

## Keith A. Slider

EDUCATION	B.S., Biology, Central Missouri State University, 1993 M.S., Industrial Hygiene, Central Missouri State University, 1996 MBA, Rockhurst University, 2003
AFFLIATIONS/ AWARDS	Air and Waste Management Association Missouri/Kansas Bownfield Consulting Consortium Midwest Environmental Association Missouri Waste Coalition Environmental Assessment Association
REGISTRATIONS	Cerified Missouri Air Sampling Professional Certified NIOSH 582 Air Sampling Professional Certified Solid Waste Technician Certified Asbestos Planner and Designer Certified AHERA Asbestos Inspector Certified Lead Based Paint Inspector
<b>QUALIFICATIONS</b> <b>SUMMARY</b>	Mr. Slider has eighteen years of combined professional experience in Environmental Project Management and Environmental Health and Safety including soil, sediment, water and product sampling, air monitoriring, environmental evaluation, water resource investigation, hazardous waste project management, remedial design, safety management and safety training. He has performed Preliminary Assessment (Pas), Site Inspection (Sis), Expanded Site Inspections (ESIs) and Emergency Response removal activities in support of SARA mandated goals; provided evaluation of sources and targets for surface water, groundwater, soil and air migration pathways; used EPA PAScore, PREscore, Hazard Ranking System (hrs) Superscreen, and LAST software packages to develop HRS data packages in support of site risk assessment and prioritization; prepared Site-specific Health and Safety Plans, Field Sampling Plans (FSP) and Quality Assurance Project Plans (QAPP); and applied computer modeling to support hazardous waste projects. Mr. Slider is familiar with state and federal regulations including the Clean Air Act; CERCLA, and the Toxic Substances Control Act.

PROFESSIONAL EXPERIENCE	Senior Project Manager/Environmental Scientist, Expert Environmental Consulting, Inc., Kansas City, Missouir, 1995- Present
	<ul> <li>Mr. Slider is a Senior Project Manager and Environmental Scientist in Expert's Kansas City, Missouri office. He provides technical support on a variety of projectys. His primary responsibility is to assist EPA Region VII in evaluating Formally Used Defense Sites (FUDS) where there is a known or threatened release of a hazardous substance. Activities at these sites include performing Pre-CERCLIS Screenings, PAs, Sis, Expanded Sis (ESIs), and HRS scoring. Mr. Slider is responsible for managing all work assignment activities. Including work plan developemnet, budget maintenance, technical support, scheduling and reporting. Mr. Slider has conducted large and small scale projects, involving the collection of air, soil, sediment, water, and product samdples. He also serves as project manager for an ESI at a former army pode storage farm, near St. Louis, Missouri. This project encompassed approximately 2,600 acres and involved the collection of over 2,000 samples.</li> <li>Mr. Slider also serves as Health and Safety Coordinator. In this position, he tracks pertinent certifications for office-wide field personnel, coordinates training, prepares and reviews Site-Specific Health and Safety Plans, and is responsible for maintaining compliance with OSHA's 29 CFR 1910.1450 regulations.</li> </ul>
	Environmental Scientist, Missouri Department of Natural Resources, Kansas City, Missouri, 1999- 2000
	Assigned to the Solid Waste Management Program. Mr. Slider regulated solid waste concerns for twenty-one counties within Missouri; provide technical assistance to sanitary landfills, waste tire haulers and collection lcenters; provided enforcement support and expert testimony to the Missouri State Attorney General Office; and interacted and coordinated enforcement activities with local, state, and federal government officials.

Project Manager/Safety Engineer, BRAL Environmental, Kansas City, Missouri 1995- 1999
<ul> <li>Specialized in Environmental Biology as a Project Manager for the EPA Region VII Superfund Technical Assessment and Response Team (START) Contract. Performed Administrative (ARs), Pas, Sis, and Emergency Response removal activities in support of SARA mandated goals; provided evaluation of sources and targets for surface water, groundwater, soil and air migration pathways; used EPA PA Score, PREscore, and LAST software packages to develop HRS data packages in support of site risk assessment and prioritization; prepared Site-Specific Health and Safety Plans; and applied computer modeling to support hazardous waste projects.</li> <li>As Safety Engineer, he was responsible for maintaining compliance with OSHA's 29 CFR 1910.1450 regulations. Performed safety compliance audits and inspections; conducted safety orientation and training for 5,000 employees; maintained employee safety records and Material Safety Data Sheets (MSDSs); and developed procedures for improving the working environment based on OSHA regulations.</li> </ul>
EPA Model Hazard Ranking Systems Training
EPA PA/ SI Analyst Training EPA Risk Assessment Training NIOSH 582 Air Monitoring Training

## **APPENDIX B**

## EDR RADIUS MAP WITH GEOCHECK<sup>®</sup> (116 PAGES)

## Westport High

315 E. 39th Street Kansas City, MO 64111

Inquiry Number: 2870407.42s September 15, 2010

# The EDR Radius Map<sup>™</sup> Report with GeoCheck®



440 Wheelers Farms Road Milford, CT 06461 Toll Free: 800.352.0050 www.edrnet.com

## TABLE OF CONTENTS

### SECTION

### PAGE

Executive Summary	ES1
Overview Map	2
Detail Map	3
Map Findings Summary	4
Map Findings	7
Orphan Summary	65
Government Records Searched/Data Currency Tracking	GR-1

### **GEOCHECK ADDENDUM**

Physical Setting Source Addendum	A-1
Physical Setting Source Summary	A-2
Physical Setting SSURGO Soil Map	A-5
Physical Setting Source Map	A-9
Physical Setting Source Map Findings	A-11
Physical Setting Source Records Searched	A-21

*Thank you for your business.* Please contact EDR at 1-800-352-0050 with any questions or comments.

#### **Disclaimer - Copyright and Trademark Notice**

This Report contains certain information obtained from a variety of public and other sources reasonably available to Environmental Data Resources, Inc. It cannot be concluded from this Report that coverage information for the target and surrounding properties does not exist from other sources. NO WARRANTY EXPRESSED OR IMPLIED, IS MADE WHATSOEVER IN CONNECTION WITH THIS REPORT. ENVIRONMENTAL DATA RESOURCES, INC. SPECIFICALLY DISCLAIMS THE MAKING OF ANY SUCH WARRANTIES, INCLUDING WITHOUT LIMITATION, MERCHANTABILITY OR FITNESS FOR A PARTICULAR USE OR PURPOSE. ALL RISK IS ASSUMED BY THE USER. IN NO EVENT SHALL ENVIRONMENTAL DATA RESOURCES, INC. BE LIABLE TO ANYONE, WHETHER ARISING OUT OF ERRORS OR OMISSIONS, NEGLIGENCE, ACCIDENT OR ANY OTHER CAUSE, FOR ANY LOSS OF DAMAGE, INCLUDING, WITHOUT LIMITATION, SPECIAL, INCIDENTAL, CONSEQUENTIAL, OR EXEMPLARY DAMAGES. ANY LIABILITY ON THE PART OF ENVIRONMENTAL DATA RESOURCES, INC. IS STRICTLY LIMITED TO A REFUND OF THE AMOUNT PAID FOR THIS REPORT. Purchaser accepts this Report "AS IS". Any analyses, estimates, ratings, environmental risk levels or risk codes provided in this Report are provided for illustrative purposes only, and are not intended to provide, nor should they be interpreted as providing any facts regarding, or prediction or forecast of, any environmental risk for any property. Only a Phase I Environmental Sit Assessment performed by an environmental professional can provide information regarding the environmental risk for any property. Additionally, the information provided in this Report is not to be construed as legal advice.

Copyright 2010 by Environmental Data Resources, Inc. All rights reserved. Reproduction in any media or format, in whole or in part, of any report or map of Environmental Data Resources, Inc., or its affiliates, is prohibited without prior written permission.

EDR and its logos (including Sanborn and Sanborn Map) are trademarks of Environmental Data Resources, Inc. or its affiliates. All other trademarks used herein are the property of their respective owners.

A search of available environmental records was conducted by Environmental Data Resources, Inc (EDR). The report was designed to assist parties seeking to meet the search requirements of EPA's Standards and Practices for All Appropriate Inquiries (40 CFR Part 312), the ASTM Standard Practice for Environmental Site Assessments (E 1527-05) or custom requirements developed for the evaluation of environmental risk associated with a parcel of real estate.

#### TARGET PROPERTY INFORMATION

#### ADDRESS

315 E. 39TH STREET KANSAS CITY, MO 64111

### COORDINATES

Latitude (North):	39.055500 - 39° 3' 19.8"
Longitude (West):	94.581600 - 94° 34' 53.8"
Universal Tranverse Mercator:	Zone 15
UTM X (Meters):	363146.4
UTM Y (Meters):	4323917.5
Elevation:	917 ft. above sea level

#### USGS TOPOGRAPHIC MAP ASSOCIATED WITH TARGET PROPERTY

Target Property Map:	39094-A5 KANSAS CITY, MO
Most Recent Revision:	1996

#### **AERIAL PHOTOGRAPHY IN THIS REPORT**

Portions of Photo from:	2005, 2006, 2007, 2008
Source:	USDA

#### TARGET PROPERTY SEARCH RESULTS

The target property was identified in the following records. For more information on this property see page 7 of the attached EDR Radius Map report:

Site	Database(s)	EPA ID
WESTPORT HIGH SCHOOL 315 E 39TH ST KANSAS CITY, MO 64111	FINDS	N/A
WESTPORT HIGH SCHOOL 315 E 39TH ST KANSAS CITY, MO 64111	RCRA-CESQG	MOD981714801

#### DATABASES WITH NO MAPPED SITES

No mapped sites were found in EDR's search of available ("reasonably ascertainable ") government records either on the target property or within the search radius around the target property for the following databases:

#### STANDARD ENVIRONMENTAL RECORDS

#### Federal NPL site list

NPL	National Priority List
Proposed NPL	Proposed National Priority List Sites
NPL LIENS	

#### Federal Delisted NPL site list

Delisted NPL\_\_\_\_\_ National Priority List Deletions

#### Federal CERCLIS list

CERCLIS\_\_\_\_\_ Comprehensive Environmental Response, Compensation, and Liability Information System FEDERAL FACILITY\_\_\_\_\_ Federal Facility Site Information listing

#### Federal CERCLIS NFRAP site List

CERC-NFRAP...... CERCLIS No Further Remedial Action Planned

#### Federal RCRA CORRACTS facilities list

CORRACTS\_\_\_\_\_ Corrective Action Report

#### Federal RCRA non-CORRACTS TSD facilities list

RCRA-TSDF..... RCRA - Treatment, Storage and Disposal

#### Federal RCRA generators list

RCRA-LQG\_\_\_\_\_\_ RCRA - Large Quantity Generators

#### Federal institutional controls / engineering controls registries

US ENG CONTROLS....... Engineering Controls Sites List US INST CONTROL........ Sites with Institutional Controls

#### Federal ERNS list

ERNS\_\_\_\_\_ Emergency Response Notification System

#### State- and tribal - equivalent CERCLIS

SHWS\_\_\_\_\_\_ Registry of Confirmed Abandoned or Uncontrolled Hazardous Waste Disposal Sites

#### State and tribal landfill and/or solid waste disposal site lists

SWF/LF..... Permitted Facility List

#### State and tribal leaking storage tank lists

LAST\_\_\_\_\_\_Leaking Aboveground Storage Tanks INDIAN LUST\_\_\_\_\_\_ Leaking Underground Storage Tanks on Indian Land

#### State and tribal registered storage tank lists

AST	Aboveground Petroleum Storage Tanks
	Underground Storage Tanks on Indian Land
FEMA UST	Underground Storage Tank Listing

#### State and tribal institutional control / engineering control registries

AUL\_\_\_\_\_ Sites with Controls

#### State and tribal voluntary cleanup sites

INDIAN VCP...... Voluntary Cleanup Priority Listing VCP...... Voluntary Cleanup Program Site Listing

#### State and tribal Brownfields sites

BROWNFIELDS\_\_\_\_\_ Brownfields Site List

#### ADDITIONAL ENVIRONMENTAL RECORDS

#### Local Brownfield lists

US BROWNFIELDS..... A Listing of Brownfields Sites

#### Local Lists of Landfill / Solid Waste Disposal Sites

DEBRIS REGION 9	. Torres Martinez Reservation Illegal Dump Site Locations
ODI	Open Dump Inventory
	Solid Waste Recycling Facilities
HIST LF	Solid Waste Facility Database List
	Report on the Status of Open Dumps on Indian Lands

#### Local Lists of Hazardous waste / Contaminated Sites

US CDL	Clandestine Drug Labs
DEL SHWS	. Registry Sites Withdrawn or Deleted
	Environmental Emergency Response System
	National Clandestine Laboratory Register

#### Local Land Records

LIENS 2	CERCLA Lien Information
LUCIS	Land Use Control Information System

#### **Records of Emergency Release Reports**

HMIRS..... Hazardous Materials Information Reporting System

SPILLS Environmental Response Tracking Database

#### Other Ascertainable Records

DOD.Department of Defense SitesFUDS.Formerly Used Defense SitesCONSENT.Superfund (CERCLA) Consent DecreesROD.Records Of DecisionUMTRA.Uranium Mill Tailings SitesMINES.Mines Master Index FileTRIS.Toxic Chemical Release Inventory SystemTSCA.Toxic Substances Control ActFTTS.FIFRA/ TSCA Tracking System - FIFRA (Federal Insecticide, Fungicide, & Rodenticide Act/TSCA (Toxic Substances Control Act)HIST FTTS.FIFRA/TSCA Tracking System Administrative Case ListingSSTS.Section 7 Tracking SystemsICIS.Integrated Compliance Information SystemPADS.PCB Activity Database SystemMLTS.Material Licensing Tracking SystemRADINFO.Radiation Information DatabaseRAATS.RCRA Administrative Action Tracking System
FUDS.Formerly Used Defense SitesCONSENT.Superfund (CERCLA) Consent DecreesROD.Records Of DecisionUMTRA.Uranium Mill Tailings SitesMINES.Mines Master Index FileTRIS.Toxic Chemical Release Inventory SystemTSCA.Toxic Substances Control ActFTTS.FIFRA/ TSCA Tracking System - FIFRA (Federal Insecticide, Fungicide, & Rodenticide Act)/TSCA (Toxic Substances Control Act)HIST FTTS.FIFRA/TSCA Tracking System Administrative Case ListingSSTS.Section 7 Tracking SystemsICIS.Integrated Compliance Information SystemPADS.PCB Activity Database SystemMLTS.Material Licensing Tracking SystemRADINFO.Radiation Information Database
CONSENT.       Superfund (CERCLA) Consent Decrees         ROD.       Records Of Decision         UMTRA.       Uranium Mill Tailings Sites         MINES.       Mines Master Index File         TRIS.       Toxic Chemical Release Inventory System         TSCA.       Toxic Substances Control Act         FTTS.       FIFRA/ TSCA Tracking System - FIFRA (Federal Insecticide, Fungicide, & Rodenticide Act)/TSCA (Toxic Substances Control Act)         HIST FTTS.       FIFRA/TSCA Tracking System Administrative Case Listing         SSTS.       Section 7 Tracking Systems         ICIS.       Integrated Compliance Information System         PADS.       PCB Activity Database System         MLTS.       Material Licensing Tracking System         RADINFO.       Radiation Information Database
ROD       Records Of Decision         UMTRA       Uranium Mill Tailings Sites         MINES       Mines Master Index File         TRIS       Toxic Chemical Release Inventory System         TSCA       Toxic Substances Control Act         FTTS       FIFRA/ TSCA Tracking System - FIFRA (Federal Insecticide, Fungicide, & Rodenticide Act)/TSCA (Toxic Substances Control Act)         HIST FTTS       FIFRA/TSCA Tracking System Administrative Case Listing         SSTS       Section 7 Tracking Systems         ICIS       Integrated Compliance Information System         PADS       PCB Activity Database System         MLTS       Material Licensing Tracking System         RADINFO       Radiation Information Database
UMTRA
MINES.       Mines Master Index File         TRIS.       Toxic Chemical Release Inventory System         TSCA.       Toxic Substances Control Act         FTTS.       FIFRA/ TSCA Tracking System - FIFRA (Federal Insecticide, Fungicide, & Rodenticide Act)/TSCA (Toxic Substances Control Act)         HIST FTTS.       FIFRA/TSCA Tracking System Administrative Case Listing         SSTS.       Section 7 Tracking Systems         ICIS.       Integrated Compliance Information System         PADS.       PCB Activity Database System         MLTS.       Material Licensing Tracking System         RADINFO.       Radiation Information Database
TRIS
TSCA
FTTS       FIFRA/ TSCA Tracking System - FIFRA (Federal Insecticide, Fungicide, & Rodenticide Act)/TSCA (Toxic Substances Control Act)         HIST FTTS       FIFRA/TSCA Tracking System Administrative Case Listing         SSTS       Section 7 Tracking Systems         ICIS       Integrated Compliance Information System         PADS       PCB Activity Database System         MLTS       Material Licensing Tracking System         RADINFO       Radiation Information Database
Act)/TSCA (Toxic Substances Control Act)         HIST FTTS         SSTS         SCION 7 Tracking Systems         ICIS         Integrated Compliance Information System         PADS         PCB Activity Database System         MLTS         RADINFO         Radiation Information Database
HIST FTTS       FIFRA/TSCA Tracking System Administrative Case Listing         SSTS       Section 7 Tracking Systems         ICIS       Integrated Compliance Information System         PADS       PCB Activity Database System         MLTS       Material Licensing Tracking System         RADINFO       Radiation Information Database
SSTS       Section 7 Tracking Systems         ICIS       Integrated Compliance Information System         PADS       PCB Activity Database System         MLTS       Material Licensing Tracking System         RADINFO       Radiation Information Database
PADS PCB Activity Database System MLTS Material Licensing Tracking System RADINFO Radiation Information Database
MLTS Material Licensing Tracking System RADINFO Radiation Information Database
RADINFO Radiation Information Database
RADINFO Radiation Information Database
PAATS BCBA Administrative Action Treaking System
UIC Underground Injection Wells Database
MO RRC Certified Hazardous Waste Resource Recovery Facilities
NPDES Permitted Facility Listing
AIRS Permit Facility Listing
INDIAN RESERV Indian Reservations
SCRD DRYCLEANERS State Coalition for Remediation of Drycleaners Listing
PCB TRANSFORMER PCB Transformer Registration Database
COAL ASH EPA Coal Combustion Residues Surface Impoundments List
COAL ASH DOE Sleam-Electric Plan Operation Data
FINANCIAL ASSURANCE Financial Assurance Information Listing
COAL ASH Coal Ash Disposal Sites

#### EDR PROPRIETARY RECORDS

#### EDR Proprietary Records

Manufactured Gas Plants\_\_\_\_\_ EDR Proprietary Manufactured Gas Plants

#### SURROUNDING SITES: SEARCH RESULTS

Surrounding sites were identified in the following databases.

Elevations have been determined from the USGS Digital Elevation Model and should be evaluated on a relative (not an absolute) basis. Relative elevation information between sites of close proximity should be field verified. Sites with an elevation equal to or higher than the target property have been differentiated below from sites with an elevation lower than the target property. Page numbers and map identification numbers refer to the EDR Radius Map report where detailed data on individual sites can be reviewed.

Sites listed in *bold italics* are in multiple databases.

Unmappable (orphan) sites are not considered in the foregoing analysis.

#### STANDARD ENVIRONMENTAL RECORDS

#### Federal RCRA generators list

RCRA-SQG: RCRAInfo is EPA's comprehensive information system, providing access to data supporting the Resource Conservation and Recovery Act (RCRA) of 1976 and the Hazardous and Solid Waste Amendments (HSWA) of 1984. The database includes selective information on sites which generate, transport, store, treat and/or dispose of hazardous waste as defined by the Resource Conservation and Recovery Act (RCRA). Small quantity generators (SQGs) generate between 100 kg and 1,000 kg of hazardous waste per month.

A review of the RCRA-SQG list, as provided by EDR, and dated 02/17/2010 has revealed that there is 1 RCRA-SQG site within approximately 0.25 miles of the target property.

Equal/Higher Elevation	Address	Direction / Distance	Map ID	Page
90 MINUTE DRY CLEANERS	3951 MAIN STREET	W 1/8 - 1/4 (0.242 mi.)	F16	50

#### State and tribal leaking storage tank lists

LUST: Leaking Underground Storage Tanks.

A review of the LUST list, as provided by EDR, and dated 06/17/2010 has revealed that there are 8 LUST sites within approximately 0.5 miles of the target property.

Equal/Higher Elevation	Address	Direction / Distance	Map ID	Page	
WESTPORT HIGH SCHOOL	MCGEE & 40TH ST	SSW 0 - 1/8 (0.115 mi.)	4	12	
C E C REALTY CORPORATION Date Of NFA Letter From DNR: 03/29/20	<b>100 E 39TH ST</b> 00	WNW 1/8 - 1/4 (0.199 mi.)	E13	43	
ST PAUL'S EPISCOPAL DAY SCHOOL	4043 MAIN	SW 1/4 - 1/2 (0.315 mi.)	17	52	
WESTPORT FACILITY	331 WESTPORT RD	WSW 1/4 - 1/2 (0.452 mi.)	19	59	
FORMER UST SITE (RUDY LANGER P Date Of NFA Letter From DNR: 07/19/20	<b>3626 MAIN</b> 00	NNW 1/4 - 1/2 (0.470 mi.)	20	62	
Lower Elevation	Address	Direction / Distance	Map ID	Page	
DISTRICT 2 MAINTENANCE FACILIT Date Of NFA Letter From DNR: 09/22/19	<b>3915 GILLHAM</b> 99	ESE 0 - 1/8 (0.118 mi.)	B5	16	
C.E.C. REALTY Date Of NFA Letter From DNR: 08/12/20	<b>3840 WARWICK</b> 03	NW 1/8 - 1/4 (0.185 mi.)	D8	23	
NEW PLAZA PONTIAC/BMW DEALERSH	4200 MAIN ST	SW 1/4 - 1/2 (0.428 mi.)	18	55	

#### State and tribal registered storage tank lists

UST: Underground Storage Tank Information.

A review of the UST list, as provided by EDR, and dated 06/17/2010 has revealed that there are 7 UST sites within approximately 0.25 miles of the target property.

ligher Elevation Address Dir			
39TH & MCGEE ST	NW 0 - 1/8 (0.083 mi.)	3	10
MCGEE & 40TH ST	SSW 0 - 1/8 (0.115 mi.)	4	12
107 E 39TH	WNW 1/8 - 1/4 (0.188 mi.)	E9	31
100 E 39TH ST	WNW 1/8 - 1/4 (0.199 mi.)	E13	43
Address	Direction / Distance	Map ID	Page
3915 GILLHAM	ESE 0 - 1/8 (0.118 mi.)	B5	16
3840 WARWICK	NW 1/8 - 1/4 (0.185 mi.)	D8	23
3832 WARWICK	NW 1/8 - 1/4 (0.190 mi.)	D11	35
	39TH & MCGEE ST MCGEE & 40TH ST 107 E 39TH 100 E 39TH ST Address 3915 GILLHAM 3840 WARWICK	39TH & MCGEE ST       NW 0 - 1/8 (0.083 mi.)         MCGEE & 40TH ST       SSW 0 - 1/8 (0.115 mi.)         107 E 39TH       WNW 1/8 - 1/4 (0.188 mi.)         100 E 39TH ST       WNW 1/8 - 1/4 (0.199 mi.)         Address       Direction / Distance         3915 GILLHAM       ESE 0 - 1/8 (0.118 mi.)         3840 WARWICK       NW 1/8 - 1/4 (0.185 mi.)	39TH & MCGEE ST       NW 0 - 1/8 (0.083 mi.)       3         MCGEE & 40TH ST       SSW 0 - 1/8 (0.115 mi.)       4         107 E 39TH       WNW 1/8 - 1/4 (0.188 mi.)       E9         100 E 39TH ST       WNW 1/8 - 1/4 (0.199 mi.)       E13         Address       Direction / Distance       Map ID         3915 GILLHAM       ESE 0 - 1/8 (0.118 mi.)       B5         3840 WARWICK       NW 1/8 - 1/4 (0.185 mi.)       D8

#### ADDITIONAL ENVIRONMENTAL RECORDS

#### **Other Ascertainable Records**

RCRA-NonGen: RCRAInfo is EPA's comprehensive information system, providing access to data supporting the Resource Conservation and Recovery Act (RCRA) of 1976 and the Hazardous and Solid Waste Amendments (HSWA) of 1984. The database includes selective information on sites which generate, transport, store, treat and/or dispose of hazardous waste as defined by the Resource Conservation and Recovery Act (RCRA). Non-Generators do not presently generate hazardous waste.

A review of the RCRA-NonGen list, as provided by EDR, and dated 02/17/2010 has revealed that there are 4 RCRA-NonGen sites within approximately 0.25 miles of the target property.

Equal/Higher Elevation	Address	Direction / Distance	Map ID	Page	
SOUTHWESTERN BELL TELEPHONE C E C REALTY CORP	107 E 39TH ST 100 E 39TH ST	WNW 1/8 - 1/4 (0.188 mi.) WNW 1/8 - 1/4 (0.199 mi.)		33 42	
Lower Elevation	Address	Direction / Distance	Map ID	Page	
	Add 033	Direction / Distance		Page	

DRYCLEANERS: A listing of drycleaner facilities that are potentially eligible for reimbursement of department approved cleanup costs under the Drycleaning Environmental Response Trust Fund.

A review of the DRYCLEANERS list, as provided by EDR, and dated 06/24/2010 has revealed that there are 2 DRYCLEANERS sites within approximately 0.25 miles of the target property.

Equal/Higher Elevation	Address	Direction / Distance	Map ID	Page	
90 MINUTE DRYCLEANERS	3951 MAIN	W 1/8 - 1/4 (0.242 mi.)	F15	49	
Lower Elevation	Address	Direction / Distance	Map ID	Page	

Due to poor or inadequate address information, the following sites were not mapped:

#### Site Name

DRY CLEANING MACHINE, INC., FIELDE PLAZA FORD IDEAL LAUNDRY & DRY CLE 200TH N OF HARLEM & BALTIMORE RUMBLE SLF NO. 2 PHASE IV EXPANSIO

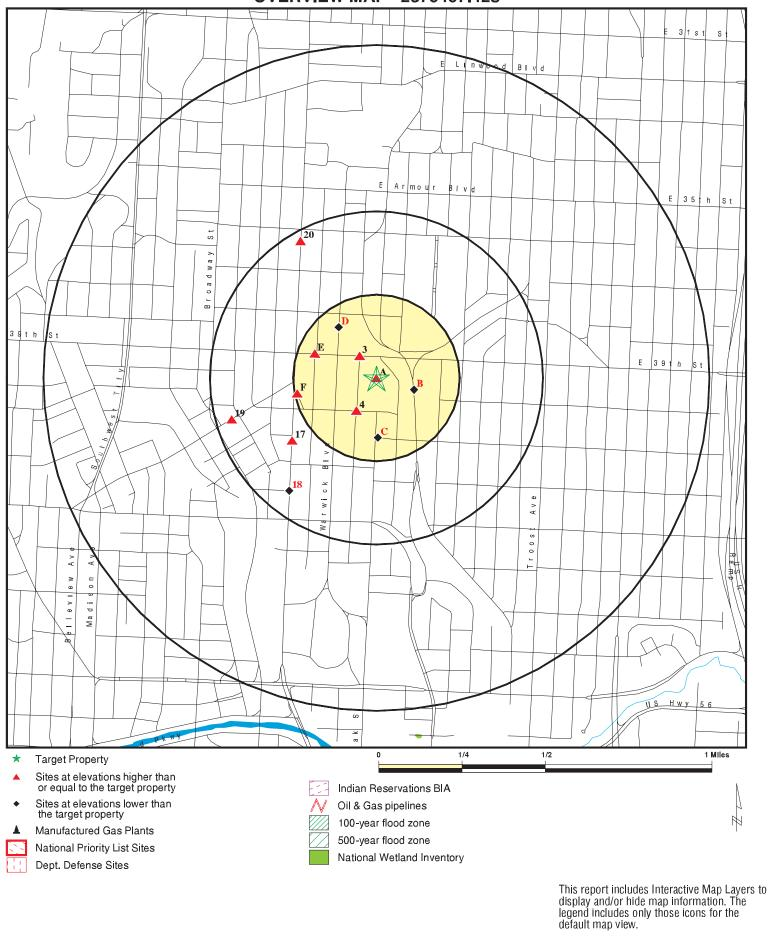
COURTNEY RIDGE LANDFILL

BAMBOO HUT CAMPER'S CORNER MHTD MO HIGHWAY & TRANSPORTATION DEPART HALE TRAILER PARK JEFFERSON AT THE PLAZA HALLMARK CARDS NORTH KANSAS CITY SR. HIGH SCHOOL LEE'S SUMMIT SANITARY LANDFILL SOUTHEAST SANITARY LANDFILL INDEPENDENCE SOLID WASTE TRANSFER

#### Database(s)

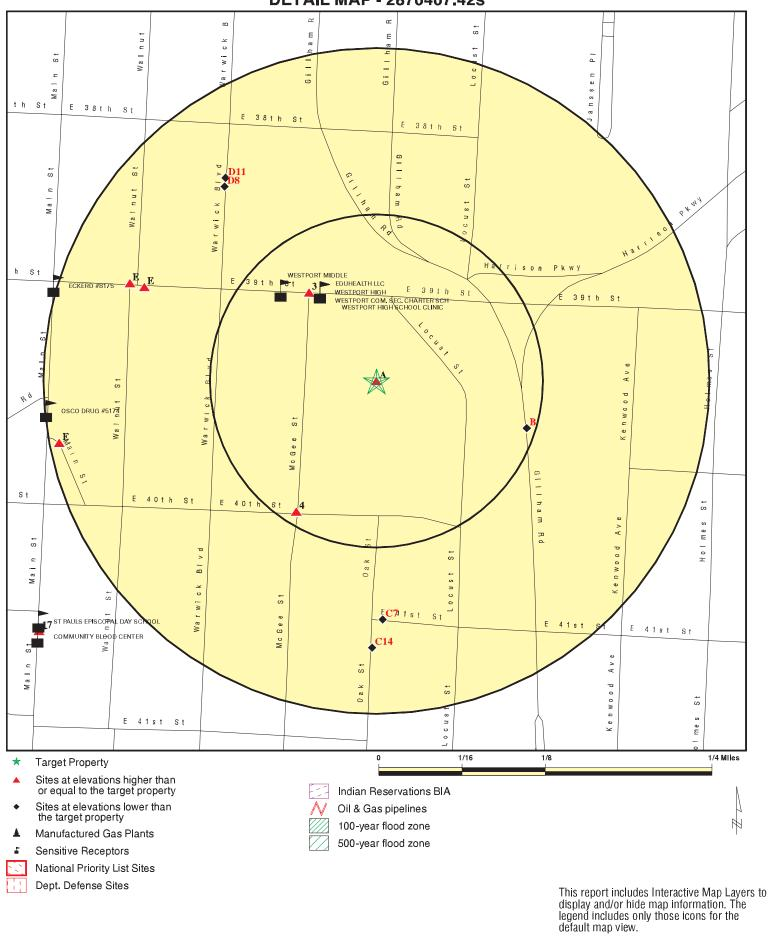
DRYCLEANERS DRYCLEANERS CERC-NFRAP SWF/LF, HIST LF, FINANCIAL ASSURANCE SWF/LF, HIST LF, FINANCIAL ASSURANCE LUST, UST LUST, UST LUST, UST LUST, UST LUST, UST VCP RCRA-NonGen FINDS HIST LF, FINANCIAL ASSURANCE HIST LF, FINANCIAL ASSURANCE HIST LF

**OVERVIEW MAP - 2870407.42s** 



			Family ECS, Inc. Mike Dustman
LAT/LONG:	Kansas City MO 64111 39.0555 / 94.5816	DATE:	2870407.42s September 15, 2010 4:48 pm

**DETAIL MAP - 2870407.42s** 



SITE NAME:	Westport High	CLIENT:	Family ECS, Inc.
ADDRESS:	315 E. 39th Street	CONTACT:	Mike Dustman
	Kansas City MO 64111	INQUIRY #:	2870407.42s
LAT/LONG:	39.0555 / 94.5816	DATE:	September 15, 2010 4:48 pm

## **MAP FINDINGS SUMMARY**

Database	Target Property	Search Distance (Miles)	< 1/8	1/8 - 1/4	1/4 - 1/2	1/2 - 1	>1	Total Plotted
STANDARD ENVIRONMEN	TAL RECORDS							
Federal NPL site list								
NPL Proposed NPL NPL LIENS		1.000 1.000 TP	0 0 NR	0 0 NR	0 0 NR	0 0 NR	NR NR NR	0 0 0
Federal Delisted NPL sit	te list							
Delisted NPL		1.000	0	0	0	0	NR	0
Federal CERCLIS list								
CERCLIS FEDERAL FACILITY		0.500 1.000	0 0	0 0	0 0	NR 0	NR NR	0 0
Federal CERCLIS NFRA	P site List							
CERC-NFRAP		0.500	0	0	0	NR	NR	0
Federal RCRA CORRAC	TS facilities li	ist						
CORRACTS		1.000	0	0	0	0	NR	0
Federal RCRA non-COR	RACTS TSD f							
RCRA-TSDF		0.500	0	0	0	NR	NR	0
Federal RCRA generator	rs list							
RCRA-LQG RCRA-SQG RCRA-CESQG	х	0.250 0.250 0.250	0 0 0	0 1 0	NR NR NR	NR NR NR	NR NR NR	0 1 0
Federal institutional con engineering controls reg								
US ENG CONTROLS US INST CONTROL		0.500 0.500	0 0	0 0	0 0	NR NR	NR NR	0 0
Federal ERNS list								
ERNS		TP	NR	NR	NR	NR	NR	0
State- and tribal - equiva	alent CERCLIS	S						
SHWS		1.000	0	0	0	0	NR	0
State and tribal landfill a solid waste disposal site								
SWF/LF		0.500	0	0	0	NR	NR	0
State and tribal leaking	storage tank l	lists						
LUST LAST		0.500 0.500	2 0	2 0	4 0	NR NR	NR NR	8 0
INDIAN LUST	ad atoxec: 4	0.500	0	0	0	NR	NR	0
State and tribal registere	eu storage tai		0	Α				7
UST		0.250	3	4	NR	NR	NR	7

## **MAP FINDINGS SUMMARY**

Database	Target Property	Search Distance (Miles)	< 1/8	1/8 - 1/4	1/4 - 1/2	1/2 - 1	> 1	Total Plotted
AST INDIAN UST FEMA UST		0.250 0.250 0.250	0 0 0	0 0 0	NR NR NR	NR NR NR	NR NR NR	0 0 0
State and tribal instituti control / engineering co		es						
AUL		0.500	0	0	0	NR	NR	0
State and tribal volunta	ry cleanup sit	es						
INDIAN VCP VCP		0.500 0.500	0 0	0 0	0 0	NR NR	NR NR	0 0
State and tribal Brownf	ields sites							
BROWNFIELDS		0.500	0	0	0	NR	NR	0
ADDITIONAL ENVIRONME	NTAL RECORD	<u>s</u>						
Local Brownfield lists								
US BROWNFIELDS		0.500	0	0	0	NR	NR	0
Local Lists of Landfill / Waste Disposal Sites	Solid							
DEBRIS REGION 9 ODI SWRCY HIST LF INDIAN ODI		0.500 0.500 0.500 0.500 0.500	0 0 0 0	0 0 0 0	0 0 0 0	NR NR NR NR NR	NR NR NR NR NR	0 0 0 0
Local Lists of Hazardou Contaminated Sites	is waste /							
US CDL DEL SHWS CDL US HIST CDL		TP 1.000 TP TP	NR 0 NR NR	NR 0 NR NR	NR 0 NR NR	NR 0 NR NR	NR NR NR NR	0 0 0 0
Local Land Records								
LIENS 2 LUCIS		TP 0.500	NR 0	NR 0	NR 0	NR NR	NR NR	0 0
Records of Emergency	Release Repo	orts						
HMIRS SPILLS		TP TP	NR NR	NR NR	NR NR	NR NR	NR NR	0 0
Other Ascertainable Re	cords							
RCRA-NonGen DOT OPS DOD FUDS CONSENT ROD		0.250 TP 1.000 1.000 1.000 1.000	1 NR 0 0 0	3 NR 0 0 0 0	NR NR 0 0 0	NR NR 0 0 0	NR NR NR NR NR	4 0 0 0 0 0

## **MAP FINDINGS SUMMARY**

Database	Target Property	Search Distance (Miles)	< 1/8	1/8 - 1/4	1/4 - 1/2	1/2 - 1	> 1	Total Plotted
UMTRA		0.500	0	0	0	NR	NR	0
MINES		0.250	0	0	NR	NR	NR	0
TRIS		TP	NR	NR	NR	NR	NR	0
TSCA		TP	NR	NR	NR	NR	NR	0
FTTS		TP	NR	NR	NR	NR	NR	0
HIST FTTS		TP	NR	NR	NR	NR	NR	0
SSTS		TP	NR	NR	NR	NR	NR	0
ICIS		TP	NR	NR	NR	NR	NR	0
PADS MLTS		TP TP	NR NR	NR NR	NR NR	NR NR	NR NR	0
RADINFO		TP	NR	NR	NR	NR	NR	0 0
FINDS	х	TP	NR	NR	NR	NR	NR	0
RAATS	Χ	TP	NR	NR	NR	NR	NR	0
UIC		TP	NR	NR	NR	NR	NR	0
DRYCLEANERS		0.250	0	2	NR	NR	NR	2
MORRC		TP	NR	NR	NR	NR	NR	0
NPDES		TP	NR	NR	NR	NR	NR	Õ
AIRS		TP	NR	NR	NR	NR	NR	0
INDIAN RESERV		1.000	0	0	0	0	NR	0
SCRD DRYCLEANERS		0.500	0	0	0	NR	NR	0
PCB TRANSFORMER		TP	NR	NR	NR	NR	NR	0
COAL ASH EPA		0.500	0	0	0	NR	NR	0
COAL ASH DOE		TP	NR	NR	NR	NR	NR	0
FINANCIAL ASSURANCE		TP	NR	NR	NR	NR	NR	0
COAL ASH		0.500	0	0	0	NR	NR	0
EDR PROPRIETARY RECOR	DS							
EDR Proprietary Records	;							
Manufactured Gas Plants		1.000	0	0	0	0	NR	0

### NOTES:

TP = Target Property

NR = Not Requested at this Search Distance

Sites may be listed in more than one database

Property	WESTPORT HIGH SCI 315 E 39TH ST KANSAS CITY, MO 64		1007142472 N/A
	Site 1 of 2 in cluster A	N Contraction of the second	
Actual:	FINDS:		
917 ft.	Registry ID:	110015908623	
	Environmental Int	erest/Information System NCES (National Center for Education Statistics) is the primary federal entity for collecting and analyzing data related to education in the United States and other nations and the institute of education sciences.	
		The MO-DNR (Missouri Department of Natural Resources) program involves a Resource Assessment and Monitoring Program, biological criteria development, monitoring of targeted sites to determine compliance with the designated use of aquatic life protection in the standards, monitoring for 303(3) purposes, and the development of a stream classification framework.	
		RCRAInfo is a national information system that supports the Resource Conservation and Recovery Act (RCRA) program through the tracking of events and activities related to facilities that generate, transport, and treat, store, or dispose of hazardous waste. RCRAInfo allows RCRA program staff to track the notification, permit, compliance, and corrective action activities required under RCRA.	
Target	WESTPORT HIGH SCI 315 E 39TH ST KANSAS CITY, MO 64		1007106255 MOD981714801
A2 Target Property	315 E 39TH ST	4111	

EDR ID Number Database(s) EPA ID Number

#### WESTPORT HIGH SCHOOL (Continued)

#### 1007106255

of any residue or contaminated soil, waste or other debris resulting from the cleanup of a spill, into or on any land or water, of acutely hazardous waste during any calendar month, and accumulates at any time: 1 kg or less of acutely hazardous waste; or 100 kg or less of any residue or contaminated soil, waste or other debris resulting from the cleanup of a spill, into or on any land or water, of acutely hazardous waste

Owner/Operator Summary:			
		NSAS CITY MO SCHOOL DISTRICT	
Owner/operator address:	MCG	EE	
	KANS	SAS CITY, MO 64106	
Owner/operator country:	US		
Owner/operator telephone:	(816)	418-7438	
Legal status:	Distri		
Owner/Operator Type:	Owne	er	
Owner/Op start date:	12/09	9/2008	
Owner/Op end date:	Not r	eported	
Owner/operator name:	KANS	SAS CITY MO SCHOOL DISTRICT	
Owner/operator address:	MCG	EE	
·	KANS	SAS CITY, MO 64106	
Owner/operator country:	US		
Owner/operator telephone:	(816)	418-7438	
Legal status:	Distri		
Owner/Operator Type:	Oper	ator	
Owner/Op start date:	12/09	9/2008	
Owner/Op end date:	Not r	eported	
Handler Activities Summary:			
U.S. importer of hazardous wa	aste:	No	
Mixed waste (haz. and radioa		No	
Recycler of hazardous waste:		No	
Transporter of hazardous was	te:	No	
Treater, storer or disposer of I		No	
Underground injection activity		No	
On-site burner exemption:		No	
Furnace exemption:		No	
Used oil fuel burner:		No	
Used oil processor:		No	
User oil refiner:		No	
Used oil fuel marketer to burn	er:	No	
Used oil Specification markete	er:	No	
Used oil transfer facility:		No	
Used oil transporter:		No	
Off-site waste receiver:		Verified to be non-commercial	
Universal Waste Summary:			
Waste type:	Batte	ries	

ennioreal tracte caninary.	
Waste type:	Batteries
Accumulated waste on-site:	No
Generated waste on-site:	Not reported

Waste type:	Lamps
Accumulated waste on-site:	No
Generated waste on-site:	Not reported

Database(s)

EDR ID Number EPA ID Number

WESTPORT HIGH SCHOOL (Co	ontinued) 1007106255	
Waste type:	Pesticides	
Accumulated waste on-site:	No	
Generated waste on-site:	Not reported	
Waste type:	Thermostats	
Accumulated waste on-site:	No	
Generated waste on-site:	Not reported	
Historical Generators:		
Date form received by agence		
Facility name:	WESTPORT HIGH SCHOOL	
Classification:	Not a generator, verified	
Date form received by agence		
Facility name:	WESTPORT HIGH SCHOOL	
Classification:	Small Quantity Generator	
Date form received by agence	cy: 06/25/1987	
Facility name:	WESTPORT HIGH SCHOOL	
Classification:	Small Quantity Generator	
Hazardous Waste Summary:		
Waste code:	D001	
Waste name:	IGNITABLE HAZARDOUS WASTES ARE THOSE WASTES WHICH HAVE A FLASHPO LESS THAN 140 DEGREES FAHRENHEIT AS DETERMINED BY A PENSKY-MARTEN CLOSED CUP FLASH POINT TESTER. ANOTHER METHOD OF DETERMINING THE FLASH POINT OF A WASTE IS TO REVIEW THE MATERIAL SAFETY DATA SHEET, WHICH CAN BE OBTAINED FROM THE MANUFACTURER OR DISTRIBUTOR OF THI MATERIAL. LACQUER THINNER IS AN EXAMPLE OF A COMMONLY USED SOLVEN WHICH WOULD BE CONSIDERED AS IGNITABLE HAZARDOUS WASTE.	IS
Waste code:	D002	
Waste name:	A WASTE WHICH HAS A PH OF LESS THAN 2 OR GREATER THAN 12.5 IS CONSIDERED TO BE A CORROSIVE HAZARDOUS WASTE. SODIUM HYDROXIDE, CAUSTIC SOLUTION WITH A HIGH PH, IS OFTEN USED BY INDUSTRIES TO CLEAN OR DEGREASE PARTS. HYDROCHLORIC ACID, A SOLUTION WITH A LOW PH, IS USED BY MANY INDUSTRIES TO CLEAN METAL PARTS PRIOR TO PAINTING. WHI THESE CAUSTIC OR ACID SOLUTIONS BECOME CONTAMINATED AND MUST BE DISPOSED, THE WASTE WOULD BE A CORROSIVE HAZARDOUS WASTE.	١
Waste code: Waste name:	D003 A MATERIAL IS CONSIDERED TO BE A REACTIVE HAZARDOUS WASTE IF IT IS NORMALLY UNSTABLE, REACTS VIOLENTLY WITH WATER, GENERATES TOXIC G WHEN EXPOSED TO WATER OR CORROSIVE MATERIALS, OR IF IT IS CAPABLE O DETONATION OR EXPLOSION WHEN EXPOSED TO HEAT OR A FLAME. ONE EXAM OF SUCH WASTE WOULD BY WASTE GUNPOWDER.	)F
Violation Status:	No violations found	

Database(s)

EDR ID Number EPA ID Number

3 NW < 1/8 0.083 mi.	UNKNOWN 39TH & MCGEE ST KANSAS CITY, MO 64111			UST	U000285362 N/A
441 ft. Relative: Equal Actual: 917 ft.	UST: Facility ID: Region: Lat/Long: Lat/Long (dms): Easting: Northing: Method Data Was Obta Accuracy Of Geospatial D Amount Of Deviation In Deviation In Meters; Fe Geospatial Point Line A Geospatial Horizontal F Where Geospatial Data Geospatial Source Data Geospatial Data Collect Geospatial Elevation M	l Data: ata: Accuracy: et; Pdop; Score: a Indicator: Reference Datum: Collected On Site: a Location: ted By:	Not reported Not reported Not reported Not reported Not reported Hazardous Waste Program Not reported Not reported		
	Geospatial Elevation M Geospatial Elevation R Date Gis Data Collecte	efernce Datum:	Not reported Not reported		
	Owner: Owner ID: Owner Name: Owner Address: Owner City,St,Zip: Owner County Code: Owner Phone: Mail Was Not Deliverat Is Owner Active?: Date Registration Rece Date Record Added: Date Record Edited: Name of Person Editing	800 EAST 21ST S KANSAS CITY, M 95 8718054 ble: Yes ived: 6/30/1995 2/20/2003			
	Tank ID: Tank Double Wall: Tank Type: <b>Tank Status:</b> Meet 98 Update Requin Date Tank Installed: Tank Material: Other Type Of Tank Ma Tank Internal Protection Other Tank Internal Protection Other Type Tank Extrn Tank External Protect D Date Tank Last Used: Date Tank Permanently Tank Fees Waived: Expedite Closure On Ta	Not reported Not reported aterial: n: otection: n Date: on: Protec: ate: v Closed/ Removed:	No Not reported Not reported Not reported Not reported Not reported Not reported 2/4/1991 Not reported No No No		

Database(s)

EDR ID Number EPA ID Number

### UNKNOWN (Continued)

(,	
Responsible Person Expediting C	Closure: Not reported
Temporary Status Verified Date:	Not reported
Admin Fee 585:	Not reported
Date Administratively Closed:	Not reported
Registration Fee 586:	0
Date Record Added:	6/30/1995
Date Record Edited:	7/31/2007
Person Adding/Editing Record:	LIGHT, K
Amt Assessed By Current Cycle:	0
Amount Curently Due:	0
Date Of NFA Letter:	3/14/1991
Is Tank Used For Emergency Ge Date Closure Notice Received:	2/4/1991
Date Of Aprroval Letter:	Not reported
Firm Closing Tank:	KANSAS CITY, MO SCHOOL
Date Closure Report Received:	Not reported
Registration End Date:	Not reported
LockOut Flag:	No
Site Useage:	Not reported
Risk Type:	Not reported
Soil Type:	Not reported
GW Flow:	Not reported
Offsite Impact:	Not reported
Free Product:	Not reported
Drinking Water:	Not reported
Closed Under:	Not reported
No Drinking Wells:	0
No Buildings:	0
Vapor Barrier:	0
St Louis Mo:	0
Special Well Area:	0
No Excavation:	0
Comments: Not repo	orted
Tank Compartment:	
Tank Compartment PK:	18351
Tank PK:	18351
Compartment No:	1
Compartment Status:	Removed
Compartment Temp Verified Dt:	Not reported
Capacity:	Not reported
Pipe Installation Dt:	Not reported
Pipe System:	Not reported
Pipe Material:	Not reported
Pipe Material Other:	Not reported
Pipe Protection:	Not reported
Pipe Protection Dt:	Not reported
Pipe Double Wall:	0
Substance:	Not reported
Substance Other:	Not reported
Hazardous Substance:	Not reported
Case Number:	Not reported
Mixture:	0
Date of Last Use:	2/4/1991
Spill Protection:	0
Tanks Use:	0
. anto 000.	~

Database(s)

EDR ID Number EPA ID Number

4	WESTPORT HIGH SCHOOL		LUST	U003980661
SSW	MCGEE & 40TH ST		UST	N/A
< 1/8	KANSAS CITY, MO 64108			
0.115 mi.				
607 ft.				
Relative:	LUST:			
Higher	Facility ID:	ST5700270		
Actual	Region:	KC - Kansas City Regional Office		
Actual: 918 ft.	Spill Number:	Not reported		
01010	Release Date: Release Type:	Not reported UNKNOWN		
	Source:	Not reported		
	Media Affected:	Y, e, s		
	Date Cleanup Started:	07/27/2001		
	Date Cleanup Finished:	06/29/2009		
	Expedite:	No		
	Active:	No		
	Date Of NFA Letter From DNR:	Not reported		
	Date Record Meets Archive Criteria:	Not reported		
	Remediation ID:	R007240		
	Funding Agency:	1 22		
	Rank: Emergeny Response Date:	Not reported		
	Emergency Cleanup Start:	Not reported		
	Referred To DGLS for Investigation:	Not reported		
	Contractor Performing Clean Up:	Not reported		
	Remediation Techniques:	Not reported		
	RBCA NFA:	0		
	Project Manager:	Μ		
	Next Correspondence/Update With Fac:	Not reported		
	Date Added:	07/27/2001		
	Date Record Edited:	03/28/2010		
	Person Adding Or Editing Record: Facility Sent To State Archive:	LUTHER, L No		
	Date Remediation Unit Closed The File:	06/29/2009		
	Site Affectd By Funding Level From PSTIF			
	Lust 2a Flag:	-1		
	Lust 2a Flag Date:	03/31/2010		
	Lust 2b Flag:	0		
	Lust 2b Flag Date:	Not reported		
	Lust 3a Flag:	-1		
	Lust 3a Flag Date:	09/30/2009		
	Lust 3b Flag:	0 National and a		
	Lust 3b Flag Date:	Not reported 0		
	Lust 4 Flag: Lust 4 Flag Date:	Not reported		
	Lat/Long (dms):	Not reported		
	General Comments:	Not reported		
	Facility ID:	ST5700270		
	Region:	KC - Kansas City Regional Office		
	Spill Number:	Not reported		
	Release Date:	04/12/1991		
	Release Type:	UNDERGROUND STORAGE TANK		
	Source: Media Affected:	Not reported		
		Not reported 04/12/1991		
	Date Cleanup Started: Date Cleanup Finished:	10/15/1992		
	Date Ordinup i misileu.	10/10/1002		

Database(s)

EDR ID Number EPA ID Number

#### WESTPORT HIGH SCHOOL (Continued)

Expedite: No Active: No Date Of NFA Letter From DNR: Not reported Date Record Meets Archive Criteria: Not reported R002463 Remediation ID: Funding Agency: Rank: Not reported Emergeny Response Date: Not reported **Emergency Cleanup Start:** Not reported Referred To DGLS for Investigation: Not reported Contractor Performing Clean Up: Not reported Remediation Techniques: Excavation RBCA NFA: 0 Project Manager: Т Next Correspondence/Update With Fac: Not reported Date Added: 06/30/1995 Date Record Edited: 09/19/1996 Person Adding Or Editing Record: N\$TAYLK Facility Sent To State Archive: Yes Date Remediation Unit Closed The File: Not reported Site Affectd By Funding Level From PSTIF: No Lust 2a Flag: -1 Lust 2a Flag Date: 09/30/2003 Lust 2b Flag: 0 Lust 2b Flag Date: Not reported Lust 3a Flag: -1 Lust 3a Flag Date: 09/30/2003 Lust 3b Flag: 0 Lust 3b Flag Date: Not reported Lust 4 Flag: 0 Lust 4 Flag Date: Not reported Lat/Long (dms): Not reported General Comments: Not reported Facility ID: ST5700270 KC - Kansas City Regional Office Region: Spill Number: Not reported Release Date: 07/08/1991 UNDERGROUND STORAGE TANK Release Type: Source: Not reported Media Affected: Not reported Date Cleanup Started: 07/08/1991 Date Cleanup Finished: 09/10/1992 Expedite: No Active: No Date Of NFA Letter From DNR: Not reported Date Record Meets Archive Criteria: Not reported R002573 Remediation ID: Funding Agency: 1 Rank: Not reported Emergeny Response Date: Not reported **Emergency Cleanup Start:** Not reported Referred To DGLS for Investigation: Not reported Contractor Performing Clean Up: Not reported **Remediation Techniques:** Excavation **RBCA NFA:** 0 Project Manager: L

Database(s)

EDR ID Number EPA ID Number

#### WESTPORT HIGH SCHOOL (Continued)

Next Correspondence/Update With Fac: Not reported Date Added: 06/30/1995 Date Record Edited: Not reported Person Adding Or Editing Record: Not reported Facility Sent To State Archive: Yes Date Remediation Unit Closed The File: Not reported Site Affectd By Funding Level From PSTIF: No Lust 2a Flag: -1 Lust 2a Flag Date: 09/30/2003 Lust 2b Flag: 0 Lust 2b Flag Date: Not reported Lust 3a Flag: -1 Lust 3a Flag Date: 09/30/2003 Lust 3b Flag: 0 Lust 3b Flag Date: Not reported Lust 4 Flag: 0 Lust 4 Flag Date: Not reported Lat/Long (dms): Not reported General Comments: Not reported

#### UST:

US	ST:		
	Facility ID:	ST5700270	
	Region:	KC	
	Lat/Long:		39.055436657 / -94.582500153
	Lat/Long (dms):		Not reported
	Easting:		363071.903845
	Northing:		4324120.09107
	Method Data Was Obtai	ned:	GPS, Differential Post Processing
	Accuracy Of Geospatial	Data:	8
	Owner Of Geospatial Da	ata:	Hazardous Waste Program
	Amount Of Deviation In	Accuracy:	4.9
	Deviation In Meters; Fee	et; Pdop; Score:	PDOP
	Geospatial Point Line Ar	rea Indicator:	001
	Geospatial Horizontal R	eference Datum:	WGS84
	Where Geospatial Data	Collected On Site:	MG
	Geospatial Source Data	Location:	HWP
	Geospatial Data Collect	ed By:	ROBERTS, J
	Geospatial Elevation Me	ethod:	Not reported
	Geospatial Elevation Re	fernce Datum:	Not reported
	Date Gis Data Collected	l:	10/28/2004
٥١	wner:		
-	Owner ID:	Not reported	
	Owner Name:	Not reported	
	Owner Address:	Not reported	
	Owner City, St, Zip:	Not reported	
	Owner County Code:	Not reported	
	Owner Phone:	Not reported	
	Mail Was Not Deliverabl		Not reported
	Is Owner Active?:	Not reported	
	Date Registration Recei	•	Not reported
	Date Record Added:	Not reported	
	Date Record Edited:	Not reported	
	Name of Person Editing		Not reported

Tank ID:

Not reported

Database(s)

EDR ID Number EPA ID Number

#### WESTPORT HIGH SCHOOL (Continued)

Tank Double Wall: Not reported Tank Type: Not reported Tank Status: Not reported Meet 98 Update Requirements: Not reported Date Tank Installed: Not reported Tank Material: Not reported Other Type Of Tank Material: Not reported Tank Internal Protection: Not reported Other Tank Internal Protection: Not reported Tank Internal Protection Date: Not reported Tank External Protection: Not reported Other Type Tank Extrn Protec: Not reported Tank External Protec Date: Not reported Date Tank Last Used: Not reported Date Tank Permanently Closed/ Removed: Not reported Tank Fees Waived: Not reported Not reported Expedite Closure On Tank?: **Responsible Person Expediting Closure:** Not reported Temporary Status Verified Date: Not reported Admin Fee 585: Not reported Date Administratively Closed: Not reported Registration Fee 586: Not reported Date Record Added: Not reported Date Record Edited: Not reported Person Adding/Editing Record: Not reported Amt Assessed By Current Cycle: Not reported Amount Curently Due: Not reported Date Of NFA Letter: Not reported Is Tank Used For Emergency Generator: Not reported Date Closure Notice Received: Not reported Date Of Aprroval Letter: Not reported Firm Closing Tank: Not reported Date Closure Report Received: Not reported Registration End Date: Not reported Not reported LockOut Flag: Not reported Site Useage: Not reported Risk Type: Soil Type: Not reported GW Flow: Not reported Offsite Impact: Not reported Free Product: Not reported Drinking Water: Not reported Closed Under: Not reported No Drinking Wells: Not reported No Buildings: Not reported Vapor Barrier: Not reported St Louis Mo: Not reported Special Well Area: Not reported No Excavation: Not reported Comments: Not reported

Database(s)

EDR ID Number EPA ID Number

B5 ESE < 1/8 0.118 mi.	DISTRICT 2 MAINTENANCE FACILITY 3915 GILLHAM KANSAS CITY, MO 64110		LUST UST	U000751554 N/A
625 ft.	Site 1 of 2 in cluster B			
0.118 mi.		ST0012650 KC - Kansas City Regional Office Not reported 06/01/1995 UNDERGROUND STORAGE TANK Not reported SOIL, GROUND WATER 06/01/1995 09/22/1999 No No No 09/22/1999 Not reported R006563 1 Not reported Not reported Not reported Not reported 3 271 Excavation, Tank Closure 0 L Not reported 0/22/1999 02/13/2008 MUKHTAR, H Yes Not reported No -1 09/30/2003 0 Not reported -1 09/30/2003 0 Not reported -1 09/30/2003 0 Not reported -1 09/30/2003 0 Not reported -1 0 Not reported 0 Not reported Closure report indicates contamination above detect below cleanup levels in the groundwater. Previous si were conducted at the site prior to closure, however were not submitted. These reports have been reques further investigation is necessary at the site. 9-22-19	te investi these rep sted to de	gations ports
		previous site investigation showed contamination in a pit that were overexcavated during closure and clear achieved. issued NoFA on site		

UST: Facility ID:

ST0012650

Database(s)

EDR ID Number EPA ID Number

#### DISTRICT 2 MAINTENANCE FACILITY (Continued)

-			
	Region:	KC	
	Lat/Long:		39.0345 / -94.5731
	Lat/Long (dms):		Not reported
	Easting:		Not reported
	Northing:		•
	Ū		Not reported
	Method Data Was Obtai		Zip Code Centroid
	Accuracy Of Geospatial		8
	Owner Of Geospatial Da		Hazardous Waste Program
	Amount Of Deviation In		Not reported
	Deviation In Meters; Fee	et; Pdop; Score:	Not reported
	Geospatial Point Line Ar	ea Indicator:	Not reported
	Geospatial Horizontal R	eference Datum:	Not reported
	Where Geospatial Data		
	Geospatial Source Data		Not reported
	Geospatial Data Collecte		Not reported
	Geospatial Elevation Me		
			Not reported
	Geospatial Elevation Re		Not reported
	Date Gis Data Collected	:	Not reported
0	wner:		
Ŭ	Owner ID:	OW04532	
	Owner Name:		O PARKS & REC DEPT
	Owner Address:	4600 E 63RD STR	
	Owner City,St,Zip:	KANSAS CITY, M	0 64130
	Owner County Code:	95	
	Owner Phone:	5137622	
	Mail Was Not Deliverabl	e:	No
	Is Owner Active?:	No	
	Date Registration Recei	ved:	Not reported
	Date Record Added:	6/30/1995	
	Date Record Edited:	7/3/2001	
	Name of Person Editing	Record:	ESSNER, K
			,
	Tank ID:	1	
	Tank Double Wall:	0	
	Tank Type:	Below Ground	
	•••		
	Tank Status:	Removed	Ne
	Meet 98 Update Require		No
	Date Tank Installed:	1/1/1978	
	Tank Material:	Steel	
	Other Type Of Tank Mat	terial:	Not reported
	Tank Internal Protection	:	No
	Other Tank Internal Prot	ection:	Not reported
	Tank Internal Protection	Date:	Not reported
	Tank External Protection	ו:	None
	Other Type Tank Extrn I		Not reported
	Tank External Protec Da		Not reported
	Date Tank Last Used:	ale.	•
			12/21/1999
	Date Tank Permanently	Ciosea/ Removed:	
	Tank Fees Waived:		No
	Expedite Closure On Ta		No
	Responsible Person Exp		Not reported
	Temporary Status Verifie	ed Date:	Not reported
	Admin Fee 585:		Not reported
	Date Administratively CI	osed:	Not reported
	Registration Fee 586:		0
	Date Record Added:		6/30/1995
	////////////////////////////////		

Database(s)

EDR ID Number EPA ID Number

### DISTRICT 2 MAINTENANCE FACILITY (Continued)

	()
Date Record Edited:	1/6/1999
Person Adding/Editing Record:	NREQHW-VIETS
Amt Assessed By Current Cycle:	0
Amount Curently Due:	0
Date Of NFA Letter:	4/17/1999
Is Tank Used For Emergency Ge	nerator: No
Date Closure Notice Received:	4/12/1999
Date Of Aprroval Letter:	4/17/1999
Firm Closing Tank:	PROFESIONAL SERVICE IND. (PSI)
Date Closure Report Received:	8/27/1999
Registration End Date:	Not reported
LockOut Flag:	No
Site Useage:	Not reported
Risk Type:	Not reported
Soil Type:	Not reported
GW Flow:	Not reported
Offsite Impact:	Not reported
Free Product:	Not reported
Drinking Water:	Not reported
Closed Under:	Not reported
No Drinking Wells:	0
No Buildings:	0
Vapor Barrier:	0
St Louis Mo:	0
Special Well Area:	0
No Excavation:	0
Comments: Not repo	orted
Tank Comportment	
Tank Compartment: Tank Compartment PK:	31630
Tank PK:	31629
	31629 1
Compartment No:	-
Compartment Status: Compartment Temp Verified Dt:	Removed
Compariment Temp Verned Dt. Capacity:	Not reported
Pipe Installation Dt:	6000 Not reported
Pipe System:	Not reported 0
Pipe System. Pipe Material:	1
Pipe Material Other:	Not reported
•	Not reported
Pipe Protection: Pipe Protection Dt:	Not reported
Pipe Double Wall:	0
Substance:	-
Substance Other:	Gasoline, Including Blends Not reported
Hazardous Substance:	Not reported
Case Number:	Not reported
	•
Mixture: Date of Last Use:	0 12/21/1999
Spill Protection:	0
Tanks Use:	0
	•

Tank ID:	2	
Tank Double Wall:	0	
Tank Type:	Below Ground	
Tank Status:	Removed	
Meet 98 Update Requirements:		

Database(s)

EDR ID Number EPA ID Number

#### **DISTRICT 2 MAINTENANCE FACILITY (Continued)**

Date Tank Installed: 1/1/1978 Tank Material: Steel Other Type Of Tank Material: Not reported Tank Internal Protection: No Other Tank Internal Protection: Not reported Tank Internal Protection Date: Not reported Tank External Protection: None Other Type Tank Extrn Protec: Not reported Tank External Protec Date: Not reported 12/21/1999 Date Tank Last Used: Date Tank Permanently Closed/ Removed: 4/17/1999 Tank Fees Waived: No Expedite Closure On Tank?: No Responsible Person Expediting Closure: Not reported Not reported Temporary Status Verified Date: Admin Fee 585: Not reported Date Administratively Closed: Not reported Registration Fee 586: 0 Date Record Added: 6/30/1995 1/6/1999 Date Record Edited: Person Adding/Editing Record: NREQHW-VIETS Amt Assessed By Current Cycle: 0 Amount Curently Due: 0 Date Of NFA Letter: 4/17/1999 Is Tank Used For Emergency Generator: No Date Closure Notice Received: 4/12/1999 Date Of Aprroval Letter: 4/17/1999 Firm Closing Tank: PROFESIONAL SERVICE IND. (PSI) Date Closure Report Received: 8/27/1999 Registration End Date: Not reported LockOut Flag: No Site Useage: Not reported Risk Type: Not reported Soil Type: Not reported GW Flow: Not reported Offsite Impact: Not reported Free Product: Not reported Drinking Water: Not reported Closed Under: Not reported No Drinking Wells: 0 No Buildings: 0 Vapor Barrier: 0 St Louis Mo: 0 Special Well Area: 0 No Excavation: 0 Comments: Not reported Tank Compartment: Tank Compartment PK: 31630 Tank PK: 31630 Compartment No: 1 Compartment Status: Removed Compartment Temp Verified Dt: Not reported Capacity: 6000 Pipe Installation Dt: Not reported Pipe System: 0 Pipe Material: Pipe Material Other: Not reported

Map ID		MAP FINDINGS		
Direction Distance Elevation	Site	Database(s	EDR ID Number EPA ID Number	
	DISTRICT 2 MAINTENANCE FACILITY (Continued)			
	Pipe Protection:	Not reported		
	Pipe Protection Dt:	Not reported		
	Pipe Double Wall:	0 Discul		
	Substance: Substance Other:	Diesel Not reported		
	Hazardous Substance:	Not reported		
	Case Number:	Not reported		
	Mixture:	0		
	Date of Last Use: Spill Protection:	12/21/1999 0		
	Tanks Use:	0		
B6 ESE < 1/8	KANSAS CITY PARKS DIST 2 N 3915 GILLHAM RD KANSAS CITY, MO 64109	IAINTEN CITY OF RCRA-NonGer	n 1010786288 MOR000024695	
0.121 mi. 641 ft.	Site 2 of 2 in cluster B			
Relative:	RCRA-NonGen:			
Lower	Date form received by agen Facility name:	CY: 07/19/2007 KANSAS CITY PARKS DIST 2 MAINTEN CITY OF		
Actual:	Facility address:	3915 GILLHAM RD		
869 ft.	-	KANSAS CITY, MO 64110		
	EPA ID:	MOR000024695		
	Mailing address:	E 63RD ST KANSAS CITY, MO 64130		
	Contact:	RICHARD ENFIELD		
	Contact address:	4600 E 63RD ST		
	Contact country:	KANSAS CITY, MO 64130 US		
	Contact telephone:	(816) 513-7615		
	Contact email:	Not reported		
	EPA Region:	07		
	Classification: Description:	Non-Generator Handler: Non-Generators do not presently generate hazardous waste		
	Description.			
	Owner/Operator Summary:			
	Owner/operator name: Owner/operator address:	CITY OF KANSAS CITY PARKS & REC 4140 E 12TH ST		
	Owner/operator address.	KANSAS CITY, MO 64106		
	Owner/operator country:	US		
	Owner/operator telephone:	(816) 513-7615		
	Legal status: Owner/Operator Type:	Municipal Owner		
	Owner/Op start date:	01/01/0001		
	Owner/Op end date:	Not reported		
	Owner/operator name: Owner/operator address:	CITY OF KANSAS CITY PARKS & RECREATION 414 E 12TH ST		
	e monoporator address.	KANSAS CITY, MO 64106		
	Owner/operator country:	US		
	Owner/operator telephone:	(816) 513-7615 Municipal		
	Legal status: Owner/Operator Type:	Municipal Operator		
	Owner/Op start date:	02/21/2003		
	Owner/Op end date:	Not reported		

Map ID	MAP FINDINGS			
Direction Distance Elevation	Site		Database(s)	EDR ID Number EPA ID Number
	KANSAS CITY PARKS DIST 2 MAI	NTEN CITY OF (Continued)		1010786288
	Handler Activities Summary:			
	U.S. importer of hazardous wa			
	Mixed waste (haz. and radioac	,		
	Recycler of hazardous waste: Transporter of hazardous wast	No No		
	Treater, storer or disposer of H			
	Underground injection activity:	No		
	On-site burner exemption:	No		
	Furnace exemption:	No		
	Used oil fuel burner:	No		
	Used oil processor:	No		
	User oil refiner:	No		
	Used oil fuel marketer to burne	er: No		
	Used oil Specification markete	r: No		
	Used oil transfer facility:	No		
	Used oil transporter:	No		
	Off-site waste receiver:	Commercial status unknown		
	Historical Generators:			
	Date form received by agency:			
	5	KANSAS CITY PARKS DIST 2 MAINTEN CITY OF		
	Classification:	Small Quantity Generator		
	Date form received by agency:	02/21/2003		
		KANSAS CITY PARKS DIST 2 MAINTEN CITY OF		
	Site name:	KC PARKS DIST 2 MAINTENANCE CITY OF		
	Classification:	Not a generator, verified		
	Date form received by agency:			
		KANSAS CITY PARKS DIST 2 MAINTEN CITY OF		
		KC PARKS DIST 2 MAINTENANCE CITY OF		
	Classification:	Small Quantity Generator		
	Date form received by agency:			
	Facility name:	KANSAS CITY PARKS DIST 2 MAINTEN CITY OF		
	Site name:	KC PARKS DIST 2 MAINTENANCE CITY OF		
	Classification:	Not a generator, verified		
	Violation Status:	No violations found		
C7	410 E 41ST ST		RCRA-NonGen	1010565199
South	410 E 41ST ST			MOR000525048
1/8-1/4	KANSAS CITY, MO 64110			
0.179 mi.				
945 ft.	Site 1 of 2 in cluster C			
Relative:	RCRA-NonGen:			
Lower	Date form received by agency:			
Actual:		410 E 41ST ST		
907 ft.	-	410 E 41ST ST KANSAS CITY, MO 641101027		
		KANSAS CITY, MO 641101027 MOR000525048		
	Mailing address:	PO BOX 10110		
		KANSAS CITY, MO 64171		
		DANIEL WEINDLING		
	Contact address:	PO BOX 10110		

PO BOX 10110

KANSAS CITY, MO 64171 US

Database(s)

EDR ID Number EPA ID Number

1010565199

# 410 E 41ST ST (Continued)

Contact email:	(816) 561-9210 DW@TERRAMGMT.COM
EPA Region:	07
Classification:	Non-Generator
Description:	Handler: Non-Generators do not presently generate hazardous waste
Owner/Operator Summary:	
Owner/operator name:	PROPERTIES PLUS LLC
Owner/operator address:	PO BOX 10110 KANSAS CITY, MO 64171
Owner/operator country:	US
Owner/operator telephone:	(816) 561-9210
Legal status:	Private
Owner/Operator Type:	Owner
Owner/Op start date:	02/21/2008
Owner/Op end date:	Not reported
Owner/operator name:	PROPERTIES PLUS LLC
Owner/operator address:	PO BOX 10110 KANSAS CITY, MO 64171
Owner/operator country:	US
Owner/operator telephone:	(816) 561-9210
Legal status:	Private
Owner/Operator Type:	Operator
owner/operator Type.	
Owner/Op start date:	02/21/2008
	•
Owner/Op start date:	02/21/2008 Not reported aste: No active): No : No ste: No HW: No /: No No No No No No No No No
Owner/Op start date: Owner/Op end date: Handler Activities Summary: U.S. importer of hazardous w Mixed waste (haz. and radioa Recycler of hazardous waste Transporter of hazardous wast Treater, storer or disposer of Underground injection activity On-site burner exemption: Furnace exemption: Used oil fuel burner: Used oil fuel burner: Used oil processor: User oil refiner: Used oil fuel marketer to burr Used oil fuel marketer to burr Used oil Specification market Used oil transfer facility: Used oil transporter: Off-site waste receiver:	02/21/2008 Not reported raste: No i. No ste: No HW: No V: No No No No No No No No No No
Owner/Op start date: Owner/Op end date: Handler Activities Summary: U.S. importer of hazardous w Mixed waste (haz. and radioa Recycler of hazardous waste Transporter of hazardous wast Treater, storer or disposer of Underground injection activity On-site burner exemption: Furnace exemption: Used oil fuel burner: Used oil fuel burner: Used oil fuel burner: Used oil processor: User oil refiner: Used oil fuel marketer to burr Used oil Specification market Used oil transfer facility: Used oil transporter: Off-site waste receiver: Historical Generators: Date form received by agency	02/21/2008 Not reported maste: No iNo iste: No HW: No iNo HW: No iNo No No No No No No No No No
Owner/Op start date: Owner/Op end date: Handler Activities Summary: U.S. importer of hazardous w Mixed waste (haz. and radioa Recycler of hazardous waste Transporter of hazardous waste Underground injection activity On-site burner exemption: Used oil fuel burner: Used oil fuel burner: Used oil fuel marketer to burn Used oil transporter: Off-site waste receiver: Historical Generators: Date form received by agency Facility name:	02/21/2008 Not reported maste: No ictive): No i: No ste: No HW: No i': No No No No No No No No No No
Owner/Op start date: Owner/Op end date: Handler Activities Summary: U.S. importer of hazardous w Mixed waste (haz. and radioa Recycler of hazardous waste Transporter of hazardous wast Treater, storer or disposer of Underground injection activity On-site burner exemption: Furnace exemption: Used oil fuel burner: Used oil fuel burner: Used oil fuel burner: Used oil processor: User oil refiner: Used oil fuel marketer to burr Used oil Specification market Used oil transfer facility: Used oil transporter: Off-site waste receiver: Historical Generators: Date form received by agency	02/21/2008 Not reported maste: No iNo iste: No HW: No iNo HW: No iNo No No No No No No No No No

Database(s)

EDR ID Number EPA ID Number

D8 NW 1/8-1/4 0 185 mi	C.E.C. REALTY 3840 WARWICK KANSAS CITY, MO 64111		LUST UST	U003652816 N/A
978 ft.	Site 1 of 2 in cluster D			
0.185 mi. 978 ft. Relative: Lower Actual: 915 ft.	Site 1 of 2 in cluster D LUST: Facility ID: Region: Spill Number: Release Date: Release Type: Source: Media Affected: Date Cleanup Started: Date Cleanup Finished: Expedite: Active: Date Of NFA Letter From DNR: Date Record Meets Archive Criteria: Remediation ID: Funding Agency: Rank: Emergency Cleanup Start: Referred To DGLS for Investigation: Contractor Performing Clean Up: Remediation Techniques: RBCA NFA: Project Manager: Next Correspondence/Update With Fac: Date Record Edited: Person Adding Or Editing Record: Facility Sent To State Archive: Date Remediation Unit Closed The File: Site Affectd By Funding Level From PSTIF Lust 2a Flag: Lust 2b Flag Date: Lust 2b Flag Date: Lust 3b Flag Date: Lust 3b Flag Date: Lust 4 Flag: Lust 4 Flag: Lust 4 Flag: Lust 4 Flag: Lust 4 Flag Date: Lust 4 Flag: Lust 4 Flag:	-1 09/30/2003 0 Not reported -1 09/30/2003 0 Not reported 0 Not reported 0 Not reported Site being worked under one claim w/ W&C. ST2059 PAH contamination detected in follow-up closure sa CALM cleanup levels. Requested plan for further act 01/12/2000 JLG reviewed Phase II - requested addit tanks previously closed in place (high benzene) and PAH's with reservations (no previous GW found). 3/ corr. action report (for R6640) and assessment work 6613). NOFA issued for R6640. Approval granted for 10/12/00 kk rev site assessment report (7/19/00). Gritering and the second seco	mples tha tion 11/4/ tional bor approve 24/00 rdh plan prop r wp for F w cont in	at exceeds 99 JS ing for d mw for orev'd posal (for R6613. B-2,7,
		and 8. Soil cont in B-7 and B-8. 1.08 ppb benzopyre 4/30/01 JLG call from Bob Fine - review of assessm		

EDR ID Number Database(s) EPA ID Number

C.E.C. REALTY (Continued)

#### U003652816

Feb 01? 5/29/01 TH reviewed off-site sc rpt. Requested workplan as recommended. 7/5/01 JLG call from Bob Fine - is a workplan needed? Yes, keep it simple, indicate planned extent of OE, gw sampling, follow closure report. 8/30/01 TH reviewed workplan. 3/5/02 TH reviewed closure report. 3/18/02 TH gave verbal approval for the installation of the two wells that were destroyed. 6/3/02 TH reviewed GWM report. 11/9/02 kk rev gwmr dated Sept 5, 2002. GW cont below cleanup in all wells. Look forward to next report. 2-28-03; LJB, rvw'd 3rd GWM rpt, all MWs below cleanup levels, look forward to next rpt. 6-12-03; LJB, rvw'd 4th qtrly GWM rpt, all MW's below cleanup levels, look forward to next rpt. galandon wells sent. 7-11-03; LJB, rcv'd copies of well abandonment records submitted to GSRAD by FINE, wrote NFA Itr.

TOT	
0.01	

-	Facility ID:	ST0020513	
	Region:	KC	
	Lat/Long:		39.057621589 / -94.583707142
	Lat/Long (dms):		Not reported
	Easting:		362971.686111
	Northing:		4324364.39558
	Method Data Was Obtai	ned:	Street Centerline
	Accuracy Of Geospatial	Data:	8
	Owner Of Geospatial Da	ata:	Hazardous Waste Program
	Amount Of Deviation In	Accuracy:	66
	Deviation In Meters; Fee	et; Pdop; Score:	Score
	Geospatial Point Line Ar	ea Indicator:	001
	Geospatial Horizontal R	eference Datum:	NAD83
	Where Geospatial Data	Collected On Site:	Not reported
	Geospatial Source Data	Location:	HWP
	Geospatial Data Collected	ed By:	ROBERTS, J
	Geospatial Elevation Me	ethod:	Not reported
	Geospatial Elevation Re	fernce Datum:	Not reported
	Date Gis Data Collected	:	10/24/2002
$\cap$	wner:		
0	Owner ID:	OW10678	
	Owner Name:	C.E.C. REALTY	
	Owner Address:	4901 BRISTOL	
	Owner City,St,Zip:	KANSAS CITY, M	0 64120
	Owner County Code:	95	0 04123
	Owner Phone:	7532166	
	Mail Was Not Deliverabl		No
	Is Owner Active?:	No	110
	Date Registration Recei		4/28/1999
	0	5/20/1999	4/20/1000
	Date Record Edited:	2/25/2002	
	Name of Person Editing		NEVINS, H.
	Name of Ferson Euling		
	Tank ID:	1	
	Tank Double Wall:	0	
	Tank Type:	Below Ground	
	Tank Status:	Removed	
	Meet 98 Update Require	ements:	No
	Date Tank Installed:	Not reported	
	Tank Material:	Steel	
	Other Type Of Tank Mat	terial:	Not reported

Database(s)

EDR ID Number EPA ID Number

#### U003652816

### C.E.C. REALTY (Continued)

.E.(	C. REALTY (Continued)		
	Tank Internal Protection:		No
	Other Tank Internal Protection:		Not reported
	Tank Internal Protection Date:		Not reported
	Tank External Protection:		None
	Other Type Tank Extrn Protec:		Not reported
	Tank External Protec Date:		Not reported
	Date Tank Last Used:		1/1/1962
	Date Tank Permanently Closed/ R	emoved.	
	Tank Fees Waived:	cinoveu.	Yes
	Expedite Closure On Tank?:		No
	Responsible Person Expediting C	locuro:	Not reported
	Temporary Status Verified Date:	103016.	Not reported
	Admin Fee 585:		Not reported
	Date Administratively Closed:		· · ·
	-		Not reported
	Registration Fee 586:		0
	Date Record Added:		5/20/1999
	Date Record Edited:		5/24/1999
	Person Adding/Editing Record:		NREQHW-SESSD
	Amt Assessed By Current Cycle:		0
	Amount Curently Due:		0
	Date Of NFA Letter:		11/5/1999
	Is Tank Used For Emergency Ger	nerator:	No
	Date Closure Notice Received:		4/19/1999
	Date Of Aprroval Letter:		5/30/1999
	Firm Closing Tank:		FINE ENVIRONMENTAL
	Date Closure Report Received:		8/12/1999
	Registration End Date:		Not reported
	LockOut Flag:		No
	Site Useage:		Not reported
	Risk Type:		Not reported
	Soil Type:		Not reported
	GW Flow:		Not reported
	Offsite Impact:		Not reported
	Free Product:		Not reported
	Drinking Water:		Not reported
	Closed Under:		Not reported
	No Drinking Wells:		0
	No Buildings:		0
	Vapor Barrier:		0
	St Louis Mo:		0
	Special Well Area:		0
	No Excavation:		0
	Comments: removal of	of one 50	0-gallon waste oil UST update tank info & NFA date
	on 7/16/0		5
т		Ū	
là	ank Compartment:	27265	
		37365	
		37368	
	Compartment No:	1	
		Removed	
		Not report	rted
		500	
		Not repo	πεα
	Pipe System:	4	
	Pipe Material:	1	
	•	Not repo	
		Not repo	
	Pipe Protection Dt:	Not repo	rted

Database(s)

EDR ID Number EPA ID Number

## C.E.C. REALTY (Continued)

Tank ID	0	
Tank ID: Tank Double Wall:	2	
Tank Type:	0 Below Ground	
Tank Status:	Permanently Clos	sed in place
Meet 98 Update Require	•	No
Date Tank Installed:	Not reported	
Tank Material:	Steel	
Other Type Of Tank Ma	terial:	Not reported
Tank Internal Protection	1:	Not reported
Other Tank Internal Pro	tection:	Not reported
Tank Internal Protection	Date:	Not reported
Tank External Protectio		Not reported
Other Type Tank Extrn	Protec:	Not reported
Tank External Protec Da	ate:	Not reported
Date Tank Last Used:		1/1/1984
Date Tank Permanently	Closed/ Removed:	
Tank Fees Waived:		No
Expedite Closure On Ta		No
Responsible Person Ex		Not reported
Temporary Status Verifi Admin Fee 585:	ed Date:	Not reported
Date Administratively C	locod:	Not reported Not reported
Registration Fee 586:	10560.	0
Date Record Added:		12/17/2001
Date Record Edited:		12/17/2001
Person Adding/Editing F	Record:	ESSNER, K
Amt Assessed By Curre		0
Amount Curently Due:		0
Date Of NFA Letter:		Not reported
Is Tank Used For Emer	gency Generator:	No
Date Closure Notice Re	ceived:	12/17/2001
Date Of Aprroval Letter:		12/17/2001
Firm Closing Tank:		FINE ENVIRONMENTAL INC
Date Closure Report Re	eceived:	2/22/2002
Registration End Date:		Not reported
LockOut Flag:		No
Site Useage:		Not reported
Risk Type:		Not reported
Soil Type:		Not reported
GW Flow:		Not reported
Offsite Impact:		Not reported
Free Product: Drinking Water:		Not reported Not reported
Closed Under:		Not reported
No Drinking Wells:		0
No Dhinking Weils.		0

Database(s)

EDR ID Number EPA ID Number

#### U003652816

# C.E.C. REALTY (Continued)

No Buildings: Vapor Barrier: St Louis Mo: Special Well Area: No Excavation: Comments:	0 0 0 0 Not reported
Tank Compartment: Tank Compartment PK: Tank PK: Compartment No: Compartment Status: Compartment Temp Ve Capacity: Pipe Installation Dt: Pipe System: Pipe Material: Pipe Material Other: Pipe Protection: Pipe Protection Dt: Pipe Protection Dt: Pipe Pouble Wall: Substance: Substance: Substance: Substance: Case Number: Mixture: Date of Last Use: Spill Protection: Tanks Use:	37369 1 Permanently Closed in place

Tank ID:	3	
Tank Double Wall:	0	
Tank Type:	Below Ground	
Tank Status:	Permanently Clo	sed in place
Meet 98 Update Requir	ements:	No
Date Tank Installed:	Not reported	
Tank Material:	Steel	
Other Type Of Tank Ma	terial:	Not reported
Tank Internal Protection	1:	Not reported
Other Tank Internal Pro	tection:	Not reported
Tank Internal Protection	Date:	Not reported
Tank External Protectio	n:	Not reported
Other Type Tank Extrn	Protec:	Not reported
Tank External Protec Date:		Not reported
Date Tank Last Used:		1/1/1984
Date Tank Permanently	1/1/1984	
Tank Fees Waived:	No	
Expedite Closure On Ta	No	
Responsible Person Expediting Closure:		Not reported
Temporary Status Verif	Not reported	
Admin Fee 585:	Not reported	
Date Administratively C	Not reported	
Registration Fee 586:		0
Date Record Added:		12/17/2001
Date Record Edited:		12/17/2001
Person Adding/Editing I	Record:	ESSNER, K

Database(s)

EDR ID Number EPA ID Number

### C.E.C. REALTY (Continued)

Amt Assessed By Current Cycle: Amount Curently Due: Date Of NFA Letter: Is Tank Used For Emergency Ge Date Closure Notice Received: Date Of Aprroval Letter: Firm Closing Tank: Date Closure Report Received: Registration End Date: LockOut Flag: Site Useage: Risk Type: Soil Type: GW Flow: Offsite Impact: Free Product: Drinking Water: Closed Under: No Drinking Wells: No Buildings: Vapor Barrier: St Louis Mo: Special Well Area: No Excavation:	12/17/2001 12/17/2001 FINE ENVIRONMENTAL INC 2/22/2002 Not reported Not reported Not reported Not reported Not reported Not reported Not reported Not reported Not reported Not reported O 0 0 0 0 0
Comments: Not report Tank Compartment: Tank Compartment PK: Tank PK: Compartment No: Compartment Status: Compartment Temp Verified Dt: Capacity: Pipe Installation Dt: Pipe System: Pipe Material: Pipe Material Other: Pipe Protection: Pipe Protection Dt: Pipe Pouble Wall: Substance: Substance: Substance Other: Hazardous Substance: Case Number: Mixture: Date of Last Use: Spill Protection: Tanks Use:	rted 37367 37370 1 Permanently Closed in place Not reported 4000 Not reported Not reported Not reported Not reported Not reported O Gasoline, Including Blends Not reported Not reported 0 1/1/1984 0 0

 Tank ID:
 4

 Tank Double Wall:
 0

 Tank Type:
 Below Ground

 Tank Status:
 Permanently Closed in place

 Meet 98 Update Requirements:
 No

 Date Tank Installed:
 Not reported

 Tank Material:
 Steel

Database(s)

EDR ID Number EPA ID Number

#### U003652816

## C.E.C. REALTY (Continued)

(***********	
Other Type Of Tank Material:	Not reported
Tank Internal Protection:	Not reported
Other Tank Internal Protection:	Not reported
Tank Internal Protection Date:	Not reported
Tank External Protection:	Not reported
Other Type Tank Extrn Protec:	Not reported
Tank External Protec Date:	Not reported
Date Tank Last Used:	1/1/1984
Date Tank Permanently Closed/ F	Removed: 1/1/1984
Tank Fees Waived:	No
Expedite Closure On Tank?:	No
Responsible Person Expediting C	losure: Not reported
Temporary Status Verified Date:	Not reported
Admin Fee 585:	Not reported
Date Administratively Closed:	Not reported
Registration Fee 586:	0
Date Record Added:	12/17/2001
Date Record Edited:	2/25/2002
Person Adding/Editing Record:	NEVINS, H.
Amt Assessed By Current Cycle:	0
Amount Curently Due:	0
Date Of NFA Letter:	Not reported
Is Tank Used For Emergency Ger	
Date Closure Notice Received:	12/17/2001
Date Of Aprroval Letter:	12/17/2001
Firm Closing Tank:	FINE ENVIRONMENTAL INC
Date Closure Report Received:	
Registration End Date:	2/22/2002
5	Not reported
LockOut Flag:	No
Site Useage:	Not reported
Risk Type:	Not reported
Soil Type:	Not reported
GW Flow:	Not reported
Offsite Impact:	Not reported
Free Product:	Not reported
Drinking Water:	Not reported
Closed Under:	Not reported
No Drinking Wells:	0
No Buildings:	0
Vapor Barrier:	0
St Louis Mo:	0
Special Well Area:	0
No Excavation:	0
Comments: Not repo	rted
Tank Compartment:	
Tank Compartment PK:	37368
Tank PK:	37371
Compartment No:	1 Dermonantly Closed in place
Compartment Status:	Permanently Closed in place
Compartment Temp Verified Dt:	Not reported
Capacity:	4000
Pipe Installation Dt:	Not reported
Pipe System:	Not reported
Pipe Material:	1
Pipe Material Other:	Not reported
Pipe Protection:	Not reported
Pipe Protection Dt:	Not reported

Database(s)

EDR ID Number EPA ID Number

## C.E.C. REALTY (Continued)

Blends
Blends

Tank ID:	5		
Tank Double Wall:	0		
Tank Type:	Below Ground		
Tank Status:	Removed		
Meet 98 Update Require		No	
Date Tank Installed:	Not reported		
Tank Material:	Fiberglass		
Other Type Of Tank Ma		Not reported	
Tank Internal Protection		Not reported	
Other Tank Internal Prot		Not reported	
Tank Internal Protection		Not reported	
Tank External Protection		Not reported	
Other Type Tank Extrn I		Not reported	
Tank External Protec Da	ate:	Not reported	
Date Tank Last Used:		2/1/2002	
Date Tank Permanently	Closed/ Removed:		
Tank Fees Waived:		No	
Expedite Closure On Ta		No	
Responsible Person Exp		Not reported	
Temporary Status Verifi	ed Date:	Not reported	
Admin Fee 585:		Not reported	
Date Administratively CI	osed:	Not reported	
Registration Fee 586:		105	
Date Record Added:		2/25/2002	
Date Record Edited:	)	2/26/2002	
Person Adding/Editing F		NEVINS, H.	
Amt Assessed By Curre	nt Cycle:	105	
Amount Curently Due:		0 Not reported	
Date Of NFA Letter:		Not reported	
Is Tank Used For Emerg Date Closure Notice Re		No Not reported	
	ceived.	Not reported	
Date Of Aprroval Letter:		Not reported	
Firm Closing Tank:	a a iva di	Not reported	
Date Closure Report Re	ceived.	Not reported	
Registration End Date:		Not reported	
LockOut Flag:		No Not reported	
Site Useage:		Not reported	
Risk Type:		Not reported	
Soil Type: GW Flow:		Not reported Not reported	
		Not reported	
Offsite Impact: Free Product:		•	
Drinking Water:		Not reported Not reported	
Closed Under:		Not reported	
No Drinking Wells:		0	
No Drinking Weils.		0	

Database(s)

EDR ID Number EPA ID Number

### C.E.C. REALTY (Continued)

No Buildings: Vapor Barrier: St Louis Mo: Special Well Area: No Excavation: Comments:	0 0 0 0 Not reported
Tank Compartment: Tank Compartment PK: Tank PK: Compartment No: Compartment Status: Compartment Temp Ve Capacity: Pipe Installation Dt: Pipe System: Pipe Material: Pipe Material Other: Pipe Protection Pipe Protection Dt: Pipe Protection Dt: Pipe Protection Dt: Pipe Double Wall: Substance: Substance Other: Hazardous Substance: Case Number: Mixture: Date of Last Use: Spill Protection: Tanks Use:	37372 1 Removed
Taliks Use.	U

### E9 SOUTHWESTERN BELL

Relative: HigherUST: Facility ID: Region: Lat/Long:ST0002602 Region: KCActual: 931 ft.Lat/Long: Lat/Long (dms):39.0572 / -94.59355931 ft.Lat/Long: Lat/Long (dms):362119.179172Northing: Northing:362119.179172Northing: Accuracy Of Geospatial Data:362119.179172Norner Of Geospatial Data: Amount Of Deviation In Accuracy:Not reportedDeviation In Meters; Feet; Pdop; Score: Geospatial Point Line Area Indicator: Geospatial Point Line Area Indicator:Not reportedWhere Geospatial Data Collected On Site: Geospatial Data Collected By: Geospatial Data Collected By: Geospatial Elevation Method: Geospatial Elevation Refernce Datum: Not reported Geospatial Elevation Refernce Datum: Not reported Not reported Date Gis Data Collected:Not reported	WNW 1/8-1/4 0.188 mi. 993 ft.	107 E 39TH KANSAS CITY, MO 64111 Site 1 of 4 in cluster E		
	Higher Actual:	Facility ID: Region: Lat/Long: Lat/Long (dms): Easting: Northing: Method Data Was Obtai Accuracy Of Geospatial Owner Of Geospatial Da Amount Of Deviation In Deviation In Meters; Fee Geospatial Point Line Ar Geospatial Point Line Ar Geospatial Horizontal Re Where Geospatial Data Geospatial Source Data Geospatial Data Collecto Geospatial Elevation Me	KC Data: ata: Accuracy: et; Pdop; Score: rea Indicator: eference Datum: Collected On Site: Location: ed By: ethod:	Not reported 362119.179172 4324332.49058 Zip Code Centroid 8 Hazardous Waste Program Not reported Not reported
		Date Gis Data Collected	:	Not reported

UST 1000410601 N/A

Database(s)

EDR ID Number EPA ID Number

1000410601

#### SOUTHWESTERN BELL (Continued)

Owner: Owner ID: OW04700 SOUTHWESTERN BELL TELEPHONE DBA ATT SERS INC Owner Name: **Owner Address:** 3 BELL PLZA/308 S AKARD/RM 1700 Owner City, St, Zip: DALLAS, TX 75202 5399 **Owner County Code:** 59 4926836 Owner Phone: Mail Was Not Deliverable: No Is Owner Active?: Yes Date Registration Received: Not reported Date Record Added: 6/30/1995 Date Record Edited: 6/8/2007 Name of Person Editing Record: KIRCHNER, M Tank ID: 1 Tank Double Wall: 0 Tank Type: Below Ground **Tank Status:** Permanently Closed in place Meet 98 Update Requirements: No Date Tank Installed: 1/1/1976 Tank Material: Steel Other Type Of Tank Material: Not reported Tank Internal Protection: No Other Tank Internal Protection: Not reported Tank Internal Protection Date: Not reported Tank External Protection: Present Other Type Tank Extrn Protec: Not reported Tank External Protec Date: Not reported 6/9/1997 Date Tank Last Used: Date Tank Permanently Closed/ Removed: 2/15/1998 Tank Fees Waived: No Expedite Closure On Tank?: No Responsible Person Expediting Closure: Not reported Temporary Status Verified Date: Not reported Admin Fee 585: Not reported Date Administratively Closed: Not reported Registration Fee 586: 45 Date Record Added: 6/30/1995 Date Record Edited: 6/4/1998 Person Adding/Editing Record: admin 8/5/98 Amt Assessed By Current Cycle: 45 Amount Curently Due: 0 Date Of NFA Letter: 7/13/1999 Is Tank Used For Emergency Generator: No Date Closure Notice Received: 6/9/1997 Date Of Aprroval Letter: 7/28/1997 UNGER CONSTRUCTION CO Firm Closing Tank: Date Closure Report Received: 4/3/1998 Registration End Date: Not reported LockOut Flag: No Site Useage: Not reported Risk Type: Not reported Soil Type: Not reported GW Flow: Not reported Offsite Impact: Not reported Free Product: Not reported

Database(s)

EDR ID Number EPA ID Number

### SOUTHWESTERN BELL (Continued)

Drinking Water:	Not reported
Closed Under:	Not reported
No Drinking Wells:	0
No Buildings:	0
Vapor Barrier:	0
St Louis Mo:	0
Special Well Area:	0
No Excavation:	0
Comments:	Closed in place 2175 gal diesel
Tank Compartment:	
Tank Compartment PK:	6437

Tank Compartment PK:	6437
Tank PK:	6437
Compartment No:	1
Compartment Status:	Permanently Closed in place
Compartment Temp Verified Dt:	Not reported
Capacity:	2175
Pipe Installation Dt:	Not reported
Pipe System:	Not reported
Pipe Material:	22
Pipe Material Other:	S.
Pipe Protection:	Not reported
Pipe Protection Dt:	Not reported
Pipe Double Wall:	0
Substance:	Diesel
Substance Other:	Not reported
Hazardous Substance:	Not reported
Case Number:	Not reported
Mixture:	0
Date of Last Use:	6/9/1997
Spill Protection:	0
Tanks Use:	0

E10 WNW 1/8-1/4 0.188 mi.	SOUTHWESTERN BELL TELEPH 107 E 39TH ST KANSAS CITY, MO 64111	HONE	RCRA-NonGen	1007111074 MOT30001109
993 ft.	Site 2 of 4 in cluster E			
Relative: Higher	RCRA-NonGen: Date form received by agenc Facility name:	SY: 07/08/2002 SOUTHWESTERN BELL TELEPHONE		
Actual: 931 ft.	Facility address:	107 E 39TH ST KANSAS CITY, MO 64111		
	EPA ID:	MOT300011095		
	Mailing address:	S AKARD  RM 900 DALLAS, TX 75202		
	Contact:	LARRY HARRELL		
	Contact address:	308 S AKARD RM 900 DALLAS, TX 75202		
	Contact country:	US		
	Contact telephone:	(214) 464-1942		
	Contact email:	Not reported		
	EPA Region:	07		
	Land type:	Private		
	Classification:	Non-Generator		
	Description:	Handler: Non-Generators do not presently generate ha	zardous waste	

#### 1000410601

MOT300011095

Database(s)

EDR ID Number EPA ID Number

### SOUTHWESTERN BELL TELEPHONE (Continued)

Owner/Operator Summary: Owner/operator name: Owner/operator address: Owner/operator country: Owner/operator telephone: Legal status: Owner/Operator Type: Owner/Op start date: Owner/Op end date:	SOUTHWESTERN BELL TELEPHONE 308 S AKARD RM 900 DALLAS, TX 75202 Not reported (214) 464-1942 Private Owner 01/01/0001 Not reported
Handler Activities Summary: U.S. importer of hazardous was Mixed waste (haz. and radioad Recycler of hazardous waste: Transporter of hazardous wass Treater, storer or disposer of H Underground injection activity: On-site burner exemption: Furnace exemption: Used oil fuel burner: Used oil fuel burner: Used oil processor: User oil refiner: Used oil fuel marketer to burnet Used oil transfer facility: Used oil transporter: Off-site waste receiver:	ctive): Unknown No te: No HW: No No No No No No No er: No
Historical Generators: Date form received by agency Facility name: Classification: Date form received by agency Facility name: Classification: Violation Status:	SOUTHWESTERN BELL TELEPHONE Large Quantity Generator
Evaluation Action Summary: Evaluation date: Evaluation: Area of violation: Date achieved compliance: Evaluation lead agency:	06/19/2003 COMPLIANCE EVALUATION INSPECTION ON-SITE Not reported Not reported State

Database(s)

EDR ID Number EPA ID Number

D11	GEORGE BARNHOUSE			UST	U001159725
NW	3832 WARWICK				N/A
1/8-1/4 0.190 mi.	KANSAS CITY, MO 64108				
0.190 ml. 1003 ft.	Site 2 of 2 in cluster D				
Relative:	UST:				
Lower	Facility ID:	ST0013227			
	Region:	KC			
Actual: 913 ft.	Lat/Long:		39.08555 / -94.58385		
913 IL.	Lat/Long (dms):		Not reported		
	Easting: Northing:		Not reported Not reported		
	Method Data Was Obta	ained.	Zip Code Centroid		
	Accuracy Of Geospatia		8		
	Owner Of Geospatial D		Hazardous Waste Program		
	Amount Of Deviation In	Accuracy:	Not reported		
	Deviation In Meters; Fe	•	Not reported		
	Geospatial Point Line A		Not reported		
	Geospatial Horizontal R		Not reported		
	Where Geospatial Data Geospatial Source Data		Not reported		
	Geospatial Data Collect		Not reported		
	Geospatial Elevation M		Not reported		
	Geospatial Elevation Re		Not reported		
	Date Gis Data Collected	d:	Not reported		
	Owner:				
	Owner ID:	OW10341			
	Owner Name:	GEORGE BARNH	HOUSE		
	Owner Address:	3832 WARWICK [			
	Owner City,St,Zip:	KANSAS CITY, M	IO 64108		
	Owner County Code:	95 National anti-			
	Owner Phone: Mail Was Not Deliverab	Not reported	Yes		
	Is Owner Active?:	No	165		
	Date Registration Rece		Not reported		
	Date Record Added:	6/30/1995			
	Date Record Edited:	Not reported			
	Name of Person Editing	g Record:	Not reported		
	Tank ID:	1			
	Tank Double Wall:	0			
	Tank Type:	Below Ground			
	Tank Status:	Permanently Clo	•		
	Meet 98 Update Requir Date Tank Installed:	Not reported	No		
	Tank Material:	Steel			
	Other Type Of Tank Ma		Not reported		
	Tank Internal Protection		No		
	Other Tank Internal Pro	otection:	Not reported		
	Tank Internal Protection		Not reported		
	Tank External Protectio		Unknown		
	Other Type Tank Extrn Tank External Protec D		Not reported		
	Date Tank Last Used:	מוב.	Not reported Not reported		
	Date Tank Permanently	/ Closed/ Removed	•		
	Tank Fees Waived:		No		
	Expedite Closure On Ta	ank?:	No		

Database(s)

EDR ID Number EPA ID Number

## GEORGE BARNHOUSE (Continued)

Responsible Person Expediting O Temporary Status Verified Date: Admin Fee 585: Date Administratively Closed: Registration Fee 586: Date Record Added: Date Record Edited: Person Adding/Editing Record: Amt Assessed By Current Cycle: Amount Curently Due: Date Of NFA Letter: Is Tank Used For Emergency Ge Date Closure Notice Received: Date Of Aprroval Letter: Firm Closing Tank: Date Closure Report Received: Registration End Date: LockOut Flag: Site Useage: Risk Type: Soil Type: GW Flow: Offsite Impact: Free Product: Drinking Water: Closed Under: No Drinking Wells: No Buildings: Vapor Barrier: St Louis Mo:	Not reported Not reported Not reported 0 6/30/1995 Not reported Not reported 0 0 Not reported
Special Well Area: No Excavation:	0
Comments: Not repo	
Tank Compartment: Tank Compartment: Tank Compartment PK: Tank PK: Compartment No: Compartment Status: Compartment Temp Verified Dt: Capacity: Pipe Installation Dt: Pipe System: Pipe Material: Pipe Material Other: Pipe Protection: Pipe Protection Dt: Pipe Protection Dt: Pipe Double Wall: Substance: Substance: Substance: Substance: Case Number: Mixture: Date of Last Use: Spill Protection: Tanks Use:	33502 33503 1 Permanently Closed in place Not reported 4000 Not reported Not reported Not reported Not reported Not reported Not reported O Other U. Not reported Not reported Not reported O Other U. Not reported Not reported O Other U. Not reported O Other U. Not reported O Other U. Not reported Not reported O Other U. Not reported Not reported O O Other U. Not reported O O Other U. Not reported O O Other U. Not reported O O Other O O O Other O O O O O O T O O O O T O T O O O O O

Database(s)

EDR ID Number EPA ID Number

## GEORGE BARNHOUSE (Continued)

(-		·	
Tank ID:	2		
Tank Double Wall:	0		
Tank Type:	Below G	round	
Tank Status:	Perman	ently Clos	sed in place
Meet 98 Update Requir	rements:		No
Date Tank Installed:	Not repo	orted	
Tank Material:	Steel		
Other Type Of Tank Ma			Not reported
Tank Internal Protection			No
Other Tank Internal Pro			Not reported
Tank Internal Protection			Not reported
Tank External Protection			Unknown
Other Type Tank Extrn			Not reported
Tank External Protec D			
	ale.		Not reported
Date Tank Last Used:			Not reported
Date Tank Permanently	/ Closed/	Removed:	
Tank Fees Waived:			No
Expedite Closure On T			No
Responsible Person Ex		closure:	Not reported
Temporary Status Veril	ied Date:		Not reported
Admin Fee 585:			Not reported
Date Administratively C	losed:		Not reported
Registration Fee 586:			0
Date Record Added:			6/30/1995
Date Record Edited:			Not reported
Person Adding/Editing	Record:		Not reported
Amt Assessed By Curr	ent Cycle:		0
Amount Curently Due:			0
Date Of NFA Letter:			Not reported
Is Tank Used For Eme	rgency Ge	nerator:	No
Date Closure Notice Re			Not reported
Date Of Aprroval Letter	·:		Not reported
Firm Closing Tank:			Not reported
Date Closure Report R	eceived:		Not reported
Registration End Date:			Not reported
LockOut Flag:			No
Site Useage:			Not reported
Risk Type:			Not reported
Soil Type:			Not reported
GW Flow:			Not reported
Offsite Impact:			Not reported
Free Product:			Not reported
Drinking Water:			Not reported
Closed Under:			
			Not reported
No Drinking Wells:			0
No Buildings:			0
Vapor Barrier:			0
St Louis Mo:			0
Special Well Area:			0
No Excavation:			0
Comments:	Not repo	orted	
Tank Compartment:			
Tank Compartment PK	:	33503	
Tank PK:		33504	
Compartment No:		1	
Compartment Status:		-	ntly Closed in place
Compartment Temp Ve	erified Dt:	Not repo	
comparation romp ve			

Database(s)

EDR ID Number EPA ID Number

#### GEORGE BARNHOUSE (Continued)

4000 Capacity: Pipe Installation Dt: Not reported Pipe System: Not reported Pipe Material: 0 Pipe Material Other: Not reported Not reported Pipe Protection: Pipe Protection Dt: Not reported Pipe Double Wall: 0 Substance: Other Substance Other: U. Not reported Hazardous Substance: Case Number: Not reported Mixture: 0 Date of Last Use: Not reported Spill Protection: 0 . Tanks Use: 0

Tank ID:	3	
Tank Double Wall:	0	
Tank Type:	Below Ground	
Tank Status:	Permanently Close	sed in place
Meet 98 Update Require	ements:	No
Date Tank Installed:	Not reported	
Tank Material:	Steel	
Other Type Of Tank Ma	terial:	Not reported
Tank Internal Protection	:	No
Other Tank Internal Pro		Not reported
Tank Internal Protection	Date:	Not reported
Tank External Protectio	n:	Unknown
Other Type Tank Extrn	Protec:	Not reported
Tank External Protec Da	ate:	Not reported
Date Tank Last Used:		Not reported
Date Tank Permanently	Closed/ Removed:	Not reported
Tank Fees Waived:		No
Expedite Closure On Ta		No
Responsible Person Ex		Not reported
Temporary Status Verifi	ed Date:	Not reported
Admin Fee 585:		Not reported
Date Administratively C	losed:	Not reported
Registration Fee 586:		0
Date Record Added:		6/30/1995
Date Record Edited:		Not reported
Person Adding/Editing F		Not reported
Amt Assessed By Curre	ent Cycle:	0
Amount Curently Due:		0
Date Of NFA Letter:	_	Not reported
Is Tank Used For Emer		No
Date Closure Notice Re		Not reported
Date Of Aprroval Letter:		Not reported
Firm Closing Tank:		Not reported
Date Closure Report Re	eceived:	Not reported
Registration End Date:		Not reported
LockOut Flag:		No
Site Useage:		Not reported
Risk Type:		Not reported

Database(s)

EDR ID Number EPA ID Number

## GEORGE BARNHOUSE (Continued)

Soil Type: GW Flow: Offsite Impact: Free Product: Drinking Water: Closed Under: No Drinking Wells: No Buildings: Vapor Barrier: St Louis Mo: Special Well Area: No Excavation: Comments:	Not reported Not reported Not reported Not reported Not reported 0 0 0 0 0 0 0 0 0 0 0 0 0 0 0 0 0 0 0
Tank Compartment: Tank Compartment PK: Tank PK: Compartment No: Compartment Status: Compartment Status: Compartment Temp Ver Capacity: Pipe Installation Dt: Pipe System: Pipe Material Pipe Material Pipe Material Other: Pipe Protection Pipe Protection Dt: Pipe Protection Dt: Pipe Double Wall: Substance: Substance: Substance Other: Hazardous Substance: Case Number: Mixture: Date of Last Use: Spill Protection: Tanks Use:	33504 33505 1 Permanently Closed in place rified Dt: Not reported 550 Not reported Not reported Not reported Not reported Not reported O Other U. Not reported Not reported Not reported O Other U. Not reported Not reported O Other U. Not reported O O Other U.
Tank ID: Tank Double Wall: Tank Type: <b>Tank Status:</b> Meet 98 Update Require Date Tank Installed:	4 0 Below Ground <b>Permanently Closed in place</b> ements: No Not reported

	7	
Tank Double Wall:	0	
Tank Type:	Below Ground	
Tank Status:	<b>Permanently Clos</b>	sed in place
Meet 98 Update Require	ements:	No
Date Tank Installed:	Not reported	
Tank Material:	Steel	
Other Type Of Tank Ma	terial:	Not reported
Tank Internal Protection	:	No
Other Tank Internal Prot	tection:	Not reported
Tank Internal Protection	Date:	Not reported
Tank External Protection	n:	Unknown
Other Type Tank Extrn I	Protec:	Not reported
Tank External Protec Da	ate:	Not reported
Date Tank Last Used:		Not reported
Date Tank Permanently	Closed/ Removed:	Not reported
Tank Fees Waived:		No
Expedite Closure On Ta	nk?:	No
Responsible Person Exp	pediting Closure:	Not reported

Database(s)

EDR ID Number EPA ID Number

### GEORGE BARNHOUSE (Continued)

Temporary Status Verified Date: Admin Fee 585: Date Administratively Closed: Registration Fee 586: Date Record Added: Date Record Edited: Person Adding/Editing Record: Amt Assessed By Current Cycle: Amount Curently Due: Date Of NFA Letter: Is Tank Used For Emergency Ge Date Closure Notice Received: Date Of Aprroval Letter:	Not reported Not reported Not reported 0 6/30/1995 Not reported Not reported 0 0 Not reported nerator: No Not reported Not reported Not reported
Firm Closing Tank:	Not reported
Date Closure Report Received:	Not reported
Registration End Date: LockOut Flag:	Not reported No
Site Useage:	Not reported
Risk Type:	Not reported
Soil Type:	Not reported
GW Flow:	Not reported
Offsite Impact: Free Product:	Not reported Not reported
Drinking Water:	Not reported
Closed Under:	Not reported
No Drinking Wells:	0
No Buildings:	0
Vapor Barrier:	0
St Louis Mo: Special Well Area:	0 0
No Excavation:	9
Comments: Not repo	orted
Tank Compartment:	
Tank Compartment PK: Tank PK:	33505 33506
Compartment No:	1
Compartment Status:	Permanently Closed in place
Compartment Temp Verified Dt:	Not reported
Capacity: Pipe Installation Dt:	6000 Not reported
Pipe System:	Not reported
Pipe Material:	0
Pipe Material Other:	Not reported
Pipe Protection:	Not reported
Pipe Protection Dt:	Not reported
Pipe Double Wall: Substance:	0 Other
Substance Other:	U.
Hazardous Substance:	Not reported
Case Number:	Not reported
Mixture:	0
Date of Last Use:	Not reported
Spill Protection:	0
Tanks Use:	0

Database(s)

EDR ID Number EPA ID Number

## GEORGE BARNHOUSE (Continued)

· ·	,		
Tank ID:	5		
Tank Double Wall:	0		
Tank Type:	Below G	round	
Tank Status:	Perman	ently Clos	sed in place
Meet 98 Update Require	ements:		No
Date Tank Installed:	Not repo	rted	
Tank Material:	Fiberglas		
Other Type Of Tank Ma	0		Not reported
Tank Internal Protection			No
Other Tank Internal Pro			Not reported
Tank Internal Protection			Not reported
Tank External Protection			Unknown
Other Type Tank Extrn I			Not reported
Tank External Protec Da			Not reported
Date Tank Last Used:	ale.		
	Closed/	Domovod.	Not reported
Date Tank Permanently	Closed/ r	kemoved.	•
Tank Fees Waived:			No
Expedite Closure On Ta			No
Responsible Person Ex	-		Not reported
Temporary Status Verifi	ed Date:		Not reported
Admin Fee 585:			Not reported
Date Administratively Cl	losed:		Not reported
Registration Fee 586:			0
Date Record Added:			6/30/1995
Date Record Edited:			Not reported
Person Adding/Editing F	Record:		Not reported
Amt Assessed By Curre	ent Cycle:		0
Amount Curently Due:			0
Date Of NFA Letter:			Not reported
Is Tank Used For Emerg	gency Ge	nerator:	No
Date Closure Notice Re	ceived:		Not reported
Date Of Aprroval Letter:			Not reported
Firm Closing Tank:			Not reported
Date Closure Report Re	eceived:		Not reported
Registration End Date:			Not reported
LockOut Flag:			No
Site Useage:			Not reported
Risk Type:			Not reported
Soil Type:			Not reported
GW Flow:			Not reported
Offsite Impact:			Not reported
Free Product:			Not reported
Drinking Water:			Not reported
Closed Under:			Not reported
No Drinking Wells:			0
No Buildings:			0
Vapor Barrier:			0
St Louis Mo:			
			0
Special Well Area:			0
No Excavation:			0
Comments:	Not repo	rtea	
Tank Compartment:			
Tank Compartment PK:		33506	
Tank PK:		33507	
Compartment No:		1	
Compartment Status:		Permane	ntly Closed in place
Compartment Temp Ver	rified Dt:	Not repor	•

Database(s)

EDR ID Number EPA ID Number

## GEORGE BARNHOUSE (Continued)

E12 WNW 1/8-1/4 0.199 mi.	C E C REALTY CORP 100 E 39TH ST KANSAS CITY, MO 64111	RCRA-NonGen
1050 ft.	Site 3 of 4 in cluster E	
Relative: Higher	RCRA-NonGen: Date form received by agency:	C6/21/2000
Actual: 932 ft.	Facility name: Facility address:	100 E 39TH ST KANSAS CITY, MO 64111
	EPA ID: Mailing address:	MOP000035246 E 39TH ST KANSAS CITY, MO 64111
	Contact: Contact address:	WENDALL R HATHHORN 100 E 39TH ST KANSAS CITY, MO 64111
	Contact country: Contact telephone: Contact email: EPA Region:	US (816) 753-2166 Not reported 07
	Classification: Description:	Non-Generator Handler: Non-Generators do not presently generate hazardous waste
	Owner/Operator Summary: Owner/operator name: Owner/operator address: Owner/operator country: Owner/operator telephone: Legal status: Owner/Operator Type: Owner/Op start date: Owner/Op end date:	CEC REALTY CORP 100 E 39TH ST KANSAS CITY, MO 64111 Not reported (816) 753-2166 Private Owner 01/01/0001 Not reported
	Handler Activities Summary: U.S. importer of hazardous wa Mixed waste (haz. and radioac Recycler of hazardous waste:	

1007108644 MOP000035246

Map ID Direction		MAP FINDINGS		
Distance Elevation	Site		Database(s)	EDR ID Number EPA ID Number
	C E C REALTY CORP (Continued)			1007108644
	1	No		
	· · ·	No No		
	On-site burner exemption:	No		
		No No		
		No		
	User oil refiner:	No		
		No		
	•	No No		
		No		
	Off-site waste receiver:	Verified to be non-commercial		
	Historical Generators:			
	Date form received by agency: 12/02/ Facility name: CEC	1999 REALTY CORP		
	,	generator, verified		
	Violation Status: No vio	lations found		
E13 WNW 1/8-1/4 0.199 mi. 1050 ft.	C E C REALTY CORPORATION 100 E 39TH ST KANSAS CITY, MO 64111 Site 4 of 4 in cluster E		LUST UST	U003661936 N/A
Relative:	LUST:	070000001		
Higher	Facility ID: Region:	ST0020591 KC - Kansas City Regional Office		
Actual:	Spill Number:	Not reported		
932 ft.	Release Date:	09/21/1999		
	Release Type: Source:	UNDERGROUND STORAGE TANK		
	Media Affected:	Not reported SOIL		
	Date Cleanup Started:	09/21/1999		
	Date Cleanup Finished:	03/29/2000		
	Expedite: Active:	No No		
	Date Of NFA Letter From DNR:	03/29/2000		
	Date Record Meets Archive Criteria:	Not reported		
	Remediation ID: Funding Agency:	R006640 1		
	Rank:	Not reported		
	Emergeny Response Date:	Not reported		
	Emergency Cleanup Start: Referred To DGLS for Investigation:	Not reported 3		
	Contractor Performing Clean Up:	156		
	Remediation Techniques:	Excavation, Tank Closure		
	RBCA NFA: Project Manager:	0 K		
	Next Correspondence/Update With F			
	Date Added:	11/22/1999		
	Date Record Edited: Person Adding Or Editing Record:	12/02/2001 KOON, K		
	Facility Sent To State Archive:	Yes		
	Date Remediation Unit Closed The Fi	•		
	Site Affectd By Funding Level From F	311F.INO		

-1

Database(s) EP

EDR ID Number EPA ID Number

U003661936

#### C E C REALTY CORPORATION (Continued)

Lust 2a Flag: Lust 2a Flag Date: Lust 2b Flag Date: Lust 2b Flag Date: Lust 3a Flag: Lust 3a Flag Date: Lust 3b Flag Date: Lust 3b Flag Date: Lust 4 Flag Date: Lust 4 Flag Date: Lat/Long (dms): General Comments:

09/30/2003 0 Not reported -1 09/30/2003 0 Not reported 0 Not reported Not reported Closure report submitted with a proposal to do additional excavation at the site. Contamination remains at the site above the cleanup levels established. Approved plan. 11-22-1999. D.L. work w/ ST20513--same PSTIF claim. 3/24/00 rdh rev'd corr. action report (for R6640) and assessment workplan proposal (for 6613). NOFA issued for R6640, 12/2/01 kk rev file, NFA issued on 3/29/01. Closed file

#### UST:

ST0020591 Facility ID: Region: KC Lat/Long: Lat/Long (dms): Easting: Northing: Method Data Was Obtained: Accuracy Of Geospatial Data: Owner Of Geospatial Data: Amount Of Deviation In Accuracy: Deviation In Meters; Feet; Pdop; Score: Geospatial Point Line Area Indicator: Geospatial Horizontal Reference Datum: Where Geospatial Data Collected On Site: Not reported Geospatial Source Data Location: Geospatial Data Collected By: Geospatial Elevation Method: Geospatial Elevation Refernce Datum: Date Gis Data Collected:

Owner:

when.		
Owner ID:	OW10678	
Owner Name:	C.E.C. REALTY	
Owner Address:	4901 BRISTOL	
Owner City,St,Zip:	KANSAS CITY, M	1O 64129
Owner County Code:	95	
Owner Phone:	7532166	
Mail Was Not Deliverat	ole:	No
Is Owner Active?:	No	
Date Registration Rece	eived:	4/28/1999
Date Record Added:	5/20/1999	
Date Record Edited:	2/25/2002	
Name of Person Editing	g Record:	NEVINS, H.
	-	

Tank ID:1Tank Double Wall:0Tank Type:Below Ground

39.056559552 / -94.584958231 Not reported 362861.376478 4324248.4163 Street Centerline 8 Hazardous Waste Program 100 Score 001 NAD83 HWP ROBERTS, J Not reported Not reported 1/15/2004

Database(s)

EDR ID Number EPA ID Number

#### C E C REALTY CORPORATION (Continued)

**Tank Status:** Removed Meet 98 Update Requirements: No Date Tank Installed: 1/1/1960 Tank Material: Steel Other Type Of Tank Material: Not reported Tank Internal Protection: No Other Tank Internal Protection: Not reported Tank Internal Protection Date: Not reported Tank External Protection: None Other Type Tank Extrn Protec: Not reported Tank External Protec Date: Not reported 1/1/1962 Date Tank Last Used: Date Tank Permanently Closed/ Removed: 9/16/1999 Tank Fees Waived: Yes Expedite Closure On Tank?: No Responsible Person Expediting Closure: Not reported Temporary Status Verified Date: Not reported Admin Fee 585: Not reported Date Administratively Closed: Not reported Registration Fee 586: 0 9/1/1999 Date Record Added: Date Record Edited: 9/2/1999 Person Adding/Editing Record: NREQHW-VEITS Amt Assessed By Current Cycle: 0 Amount Curently Due: 0 Date Of NFA Letter: 9/16/1999 Is Tank Used For Emergency Generator: No Date Closure Notice Received: 8/30/1999 Date Of Aprroval Letter: 9/16/1999 FINE EVIRONMENTAL Firm Closing Tank: Date Closure Report Received: 10/25/1999 Registration End Date: Not reported LockOut Flag: No Site Useage: Not reported Risk Type: Not reported Soil Type: Not reported GW Flow: Not reported Offsite Impact: Not reported Free Product: Not reported Drinking Water: Not reported Closed Under: Not reported No Drinking Wells: 0 No Buildings: 0 Vapor Barrier: 0 St Louis Mo: 0 Special Well Area: 0 No Excavation: 0 Comments: Not reported Tank Compartment: Tank Compartment PK: 37524 Tank PK: 37527 Compartment No: 1 Compartment Status: Removed Compartment Temp Verified Dt: Not reported Capacity: 1000 Pipe Installation Dt: Not reported Pipe System: Not reported

Database(s)

EDR ID Number EPA ID Number

## C E C REALTY CORPORATION (Continued)

Pipe Material: Pipe Material Other: Pipe Protection:	4 N/A Not reported
Pipe Protection Dt:	Not reported
Pipe Double Wall:	0
Substance:	Gasoline, Including Blends
Substance Other:	Not reported
Hazardous Substance:	Not reported
Case Number:	Not reported
Mixture:	0
Date of Last Use:	1/1/1962
Spill Protection:	0
Tanks Use:	0

Tank ID:	2	
Tank Double Wall:	0	
Tank Type:	Below Ground	
Tank Status:	Removed	
Meet 98 Update Require	ements:	No
Date Tank Installed:	1/1/1960	
Tank Material:	Steel	
Other Type Of Tank Ma	terial:	Not reported
Tank Internal Protection	:	No
Other Tank Internal Prot	tection:	Not reported
Tank Internal Protection	Date:	Not reported
Tank External Protection	า:	None
Other Type Tank Extrn I	Protec:	Not reported
Tank External Protec Da	ate:	Not reported
Date Tank Last Used:		1/1/1962
Date Tank Permanently	Closed/ Removed:	9/16/1999
Tank Fees Waived:		Yes
Expedite Closure On Ta	nk?:	No
Responsible Person Exp		Not reported
Temporary Status Verifi	ed Date:	Not reported
Admin Fee 585:		Not reported
Date Administratively Cl	osed:	Not reported
Registration Fee 586:		0
Date Record Added:		9/1/1999
Date Record Edited:		9/2/1999
Person Adding/Editing F		NREQHW-VEITS
Amt Assessed By Curre	nt Cycle:	0
Amount Curently Due:		0
Date Of NFA Letter:		9/16/1999
Is Tank Used For Emerg		No
Date Closure Notice Re	ceived:	8/30/1999
Date Of Aprroval Letter:		9/16/1999
Firm Closing Tank:		FINE EVIRONMENTAL
Date Closure Report Re	ceived:	10/25/1999
Registration End Date:		Not reported
LockOut Flag:		No
Site Useage:		Not reported
Risk Type:		Not reported
Soil Type:		Not reported
GW Flow:		Not reported
Offsite Impact:		Not reported

Database(s) EPA ID N

EDR ID Number EPA ID Number

### C E C REALTY CORPORATION (Continued)

Free Product: Drinking Water: Closed Under: No Drinking Wells: No Buildings: Vapor Barrier: St Louis Mo: Special Well Area: No Excavation: Comments: Not repo	Not reported Not reported 0 0 0 0 0 0 0 0 0 0
Tank Compartment: Tank Compartment PK: Tank PK: Compartment No: Compartment Status: Compartment Temp Verified Dt: Capacity: Pipe Installation Dt: Pipe System: Pipe Material: Pipe Material Other: Pipe Protection: Pipe Protection Dt: Pipe Protection Dt: Pipe Double Wall: Substance: Substance: Substance Other: Hazardous Substance: Case Number: Mixture: Date of Last Use: Spill Protection: Tanks Use:	37525 37528 1 Removed Not reported 1000 Not reported Not reported A N/A Not reported Not reported 0 Gasoline, Including Blends Not reported Not reported Not reported Not reported 0 1/1/1962 0 0

Tank ID:	3	
Tank Double Wall:	0	
Tank Type:	Below Ground	
Tank Status:	Removed	
Meet 98 Update Require	ements:	No
Date Tank Installed:	1/1/1960	
Tank Material:	Steel	
Other Type Of Tank Ma	terial:	Not reported
Tank Internal Protection	:	No
Other Tank Internal Pro	tection:	Not reported
Tank Internal Protection Date:		Not reported
Tank External Protection:		None
Other Type Tank Extrn Protec:		Not reported
Tank External Protec Date:		Not reported
Date Tank Last Used:		1/1/1962
Date Tank Permanently Closed/ Removed:		9/16/1999
Tank Fees Waived:		Yes
Expedite Closure On Tank?:		No
Responsible Person Expediting Closure:		Not reported
Temporary Status Verifi	ed Date:	Not reported
Admin Fee 585:		Not reported
Date Administratively Cl	osed:	Not reported

Database(s)

EDR ID Number EPA ID Number

#### C E C REALTY CORPORATION (Continued)

Registration Fee 586: 0 Date Record Added: 9/1/1999 Date Record Edited: 9/2/1999 Person Adding/Editing Record: NREQHW-VEITS Amt Assessed By Current Cycle: 0 Amount Curently Due: 0 Date Of NFA Letter: 9/16/1999 Is Tank Used For Emergency Generator: No Date Closure Notice Received: 8/30/1999 Date Of Aprroval Letter: 9/16/1999 FINE EVIRONMENTAL Firm Closing Tank: Date Closure Report Received: 10/25/1999 Registration End Date: Not reported LockOut Flag: No Site Useage: Not reported Risk Type: Not reported Soil Type: Not reported GW Flow: Not reported Offsite Impact: Not reported Free Product: Not reported Drinking Water: Not reported Closed Under: Not reported No Drinking Wells: 0 No Buildings: 0 Vapor Barrier: 0 St Louis Mo: 0 Special Well Area: 0 No Excavation: 0 Comments: Not reported Tank Compartment: Tank Compartment PK: 37526 Tank PK: 37529 Compartment No: 1 Compartment Status: Removed Compartment Temp Verified Dt: Not reported Capacity: 1000 Pipe Installation Dt: Not reported Pipe System: Not reported Pipe Material: 4 Pipe Material Other: N/A Pipe Protection: Not reported Pipe Protection Dt: Not reported Pipe Double Wall: 0 Gasoline, Including Blends Substance: Substance Other: Not reported Not reported Hazardous Substance: Case Number: Not reported Mixture: 0 Date of Last Use: 1/1/1962 Spill Protection: 0 Tanks Use: 0

Database(s) EPA ID

EDR ID Number EPA ID Number

C14 South 1/8-1/4 0.200 mi.	EQUINE LAUNDRY 4107 OAK KANSAS CITY, MO 64111		DRYCLEANERS	S106876965 N/A
1057 ft.	Site 2 of 2 in cluster C			
Relative: Lower Actual: 910 ft.	DRYCLEANERS: Plant Number: DC Number: Facility Phone: Facility Contact: Site NA: Dry Store: Facility Status: DC Plant: Supplier: Chlorinated: Non Chlorinated:	- 01386 Not reported Not reported False False False False False False False		
F15 West 1/8-1/4 0.242 mi. 1280 ft.	90 MINUTE DRYCLEANERS 3951 MAIN KANSAS CITY, MO 64111 Site 1 of 2 in eluptor 5		DRYCLEANERS AIRS	S106875779 N/A
1280 ft.	Site 1 of 2 in cluster F			
Relative: Higher	DRYCLEANERS: Plant Number: DC Number:	095-2136 00003		
Actual: 948 ft.	Facility Phone: Facility Contact: Site NA: Dry Store: Facility Status: DC Plant: Supplier: Chlorinated: Non Chlorinated:	816-753-0497 Charles J Jefferson False False Active True False True False		
	Facility Id: Start Review Date: Completion Date: Permit No: StepName: PermName: Program Reference Id: SA Description: Locatorx: Received Submittal Date: Permit Expires Date: Cont Name: Consulting Firm: FIPS Plant: Description: General OF Facility Id: Start Review Date: Completion Date: Permit No:	AP0000952136 4/5/2004 7/6/2005 OP AP: Amendment Approved AOP: Basic Operating Permit Renewal AP200404023 Not reported 3951 Main 4/5/2004 4/4/2009 Kansas City Air Quality Section Charles Jefferson 952136 - Dry Cleaner AP0000952136 5/10/1999 7/21/1999 OP		

Map ID		MAP FINDINGS		
Direction Distance Elevation	Site		Database(s)	EDR ID Number EPA ID Number
	90 MINUTE DRYCLEANERS (Co	ntinued)		S106875779
	StepName:	AP: Permit Issued		
	PermName:	AOP: Local Issued OP		
	Program Reference Id: SA Description:	EX199905051 Not reported		
	Locatorx:	3951 Main		
	Received Submittal Date:	5/10/1999		
	Permit Expires Date: Cont Name:	Not reported Kansas City Air Quality Section		
	Consulting Firm:	Charles Jefferson		
	FIPS Plant:	952136		
	Description: General O	P-dry cleaner		
F16 West	90 MINUTE DRY CLEANERS 3951 MAIN STREET		RCRA-SQG FINDS	1000300317 MOD985771047
1/8-1/4	KANSAS CITY, MO 64111			
0.242 mi. 1280 ft.	Site 2 of 2 in cluster F			
Relative:	RCRA-SQG:			
Higher	Date form received by agenc			
Actual:	Facility name:	90 MINUTE DRY CLEANERS 3951 MAIN ST		
948 ft.	Facility address:	KANSAS CITY, MO 64111		
	EPA ID:	MOD985771047		
	Mailing address:	MAIN ST		
	Contact:	KANSAS CITY, MO 64111 JOANN THOMPSON		
	Contact address:	3951 MAIN ST		
		KANSAS CITY, MO 64111		
	Contact country: Contact telephone:	US (816) 753-0497		
	Contact email:	Not reported		
	EPA Region:	07		
	Land type:	Facility is not located on Indian land. Additional info	ormation is not known.	
	Classification: Description:	Small Small Quantity Generator Handler: generates more than 100 and less than 1	000 kg of bazardous	
	Description.	waste during any calendar month and accumulates		
		hazardous waste at any time; or generates 100 kg	or less of hazardous	
		waste during any calendar month, and accumulate hazardous waste at any time	s more than 1000 kg of	
	Owner/Operator Summer :			
	Owner/Operator Summary: Owner/operator name:	CHARLES J JEFFERSON		
	Owner/operator address:	Not reported		
		Not reported		
	Owner/operator country: Owner/operator telephone:	Not reported Not reported		
	Legal status:	Private		
	Owner/Operator Type:	Owner		
	Owner/Op start date: Owner/Op end date:	Not reported Not reported		
	Handler Activities Summary:			
	U.S. importer of hazardous w			
	Mixed waste (haz. and radioa Recycler of hazardous waste	,		
	Transporter of hazardous wa			

Database(s)

EDR ID Number **EPA ID Number** 

1000300317

#### 90 MINUTE DRY CLEANERS (Continued)

Treater, storer or disposer of HW:	No
Underground injection activity:	No
On-site burner exemption:	No
Furnace exemption:	No
Used oil fuel burner:	No
Used oil processor:	No
User oil refiner:	No
Used oil fuel marketer to burner:	No
Used oil Specification marketer:	No
Used oil transfer facility:	No
Used oil transporter:	No
Off-site waste receiver:	Vei

erified to be non-commercial

Hazardous Waste Summary:

Waste code:

Waste name:

F002 THE FOLLOWING SPENT HALOGENATED SOLVENTS: TETRACHLOROETHYLENE,

METHYLENE CHLORIDE, TRICHLOROETHYLENE, 1,1,1-TRICHLOROETHANE, CHLOROBENZENE, 1,1,2-TRICHLORO-1,2,2-TRIFLUOROETHANE, ORTHO-DICHLOROBENZENE, TRICHLOROFLUOROMETHANE, AND 1,1,2-TRICHLOROETHANE; ALL SPENT SOLVENT MIXTURES/BLENDS CONTAINING, BEFORE USE, A TOTAL OF TEN PERCENT OR MORE (BY VOLUME) OF ONE OR MORE OF THE ABOVE HALOGENATED SOLVENTS OR THOSE LISTED IN F001, F004, OR F005, AND STILL BOTTOMS FROM THE RECOVERY OF THESE SPENT SOLVENTS AND SPENT SOLVENT MIXTURES.

Facility Has Received Notices of Violations:

Regulation violated:	Not reported
Area of violation:	State Statute or Regulation
Date violation determined:	02/10/2009
Date achieved compliance:	Not reported
Violation lead agency:	State
Enforcement action:	NOTICE OF DETERMINATION
Enforcement action date:	02/10/2009
Enf. disposition status:	Not reported
Enf. disp. status date:	Not reported
Enforcement lead agency:	State
Proposed penalty amount:	Not reported
Final penalty amount:	Not reported
Paid penalty amount:	Not reported

**Evaluation Action Summary:** Evaluation date: Evaluation: Area of violation: Date achieved compliance: Evaluation lead agency:

02/10/2009 NON-FINANCIAL RECORD REVIEW State Statute or Regulation Not reported State

Evaluation date: 08/27/2007 COMPLIANCE EVALUATION INSPECTION ON-SITE Evaluation: Area of violation: Not reported Date achieved compliance: Not reported Evaluation lead agency: State

Evaluation date: 06/01/2006 Evaluation: COMPLIANCE ASSISTANCE VISIT Area of violation: Not reported

Database(s)

EDR ID Number EPA ID Number

#### 1000300317

#### 90 MINUTE DRY CLEANERS (Continued)

Date achieved compliance:	Not reported
Evaluation lead agency:	State

FINDS:

Registry ID: 110009414311

Environmental Interest/Information System

AFS (Aerometric Information Retrieval System (AIRS) Facility Subsystem) replaces the former Compliance Data System (CDS), the National Emission Data System (NEDS), and the Storage and Retrieval of Aerometric Data (SAROAD). AIRS is the national repository for information concerning airborne pollution in the United States. AFS is used to track emissions and compliance data from industrial plants. AFS data are utilized by states to prepare State Implementation Plans to comply with regulatory programs and by EPA as an input for the estimation of total national emissions. AFS is undergoing a major redesign to support facility operating permits required under Title V of the Clean Air Act.

The NEI (National Emissions Inventory) database contains information on stationary and mobile sources that emit criteria air pollutants and their precursors, as well as hazardous air pollutants (HAPs).

The MO-DNR (Missouri Department of Natural Resources) program involves a Resource Assessment and Monitoring Program, biological criteria development, monitoring of targeted sites to determine compliance with the designated use of aquatic life protection in the standards, monitoring for 303(3) purposes, and the development of a stream classification framework.

RCRAInfo is a national information system that supports the Resource Conservation and Recovery Act (RCRA) program through the tracking of events and activities related to facilities that generate, transport, and treat, store, or dispose of hazardous waste. RCRAInfo allows RCRA program staff to track the notification, permit, compliance, and corrective action activities required under RCRA.

17 SW 1/4-1/2 0.315 mi. 1663 ft.	ST PAUL'S EPISCOPAL DAY SCHOOL 4043 MAIN KANSAS CITY, MO 64111		LUST UST	U003981013 N/A
Relative:	LUST:			
Higher	Facility ID:	ST5800545		
•	Region:	KC - Kansas City Regional Office		
Actual:	Spill Number:	Not reported		
929 ft.	Release Date:	03/31/1993		
	Release Type:	UNDERGROUND STORAGE TANK		
	Source:	Not reported		
	Media Affected:	Not reported		
	Date Cleanup Started:	03/31/1993		
	Date Cleanup Finished:	05/26/1993		
	Expedite:	No		
	Active:	No		
	Date Of NFA Letter From DNR:	Not reported		

Database(s)

EDR ID Number EPA ID Number

#### ST PAUL'S EPISCOPAL DAY SCHOOL (Continued)

Date Record Meets Archive Criteria: Not reported R003862 Remediation ID: Funding Agency: 1 Rank: Not reported Emergeny Response Date: Not reported **Emergency Cleanup Start:** Not reported Referred To DGLS for Investigation: Not reported Contractor Performing Clean Up: Not reported Remediation Techniques: Excavation RBCA NFA: 0 Project Manager: L Next Correspondence/Update With Fac: Not reported Date Added: 06/30/1995 Date Record Edited: Not reported Person Adding Or Editing Record: Not reported Facility Sent To State Archive: Yes Date Remediation Unit Closed The File: Not reported Site Affectd By Funding Level From PSTIF: No Lust 2a Flag: -1 Lust 2a Flag Date: 09/30/2003 Lust 2b Flag: 0 Lust 2b Flag Date: Not reported Lust 3a Flag: -1 Lust 3a Flag Date: 09/30/2003 Lust 3b Flag: 0 Lust 3b Flag Date: Not reported Lust 4 Flag: 0 Lust 4 Flag Date: Not reported Lat/Long (dms): Not reported General Comments: Not reported

#### UST:

	Facility ID:	ST5800545	
	Region:	KC	
	Lat/Long:		39.052553
	Lat/Long (dms):		Not report
	Easting:		362725.19
	Northing:		4323806.0
	Method Data Was Obtai	ned:	Street Cer
	Accuracy Of Geospatial	Data:	8
	Owner Of Geospatial Da	ata:	Hazardous
	Amount Of Deviation In	Accuracy:	82
	Deviation In Meters; Fee	et; Pdop; Score:	Score
	Geospatial Point Line An	ea Indicator:	001
	Geospatial Horizontal R	eference Datum:	NAD83
	Where Geospatial Data	Collected On Site:	Not report
	Geospatial Source Data	Location:	HWP
	Geospatial Data Collected	ed By:	ROBERTS
	Geospatial Elevation Me	ethod:	Not report
	Geospatial Elevation Re	fernce Datum:	Not report
	Date Gis Data Collected	:	1/15/2004
١,	whore		

Owner:

Owner ID:	Not reported
Owner Name:	Not reported
Owner Address:	Not reported
Owner City,St,Zip:	Not reported

	39.052553651 / -94.586442397
	Not reported
	362725.194178
	4323806.07754
	Street Centerline
	8
	Hazardous Waste Program
	82
	Score
	001
	NAD83
e:	Not reported
	HWP
	ROBERTS, J
	Not reported
	Not reported
	1/15/2004

Database(s) EPA

EDR ID Number EPA ID Number

PAUL'S EPISCOPAL DAY SCHOOL (Continued)				
Owner County Code: Not reported				
Owner Phone: Not reported				
Mail Was Not Deliverable:	Not reported			
Is Owner Active?: Not reported	Not you out out			
Date Registration Received: Date Record Added: Not reported	Not reported			
Date Record Edited: Not reported				
Name of Person Editing Record:	Not reported			
· · · · · · · · · · · · · · · · · · ·				
Tank ID: Not reported				
Tank Double Wall: Not reported Tank Type: Not reported				
Tank Status: Not reported				
Meet 98 Update Requirements:	Not reported			
Date Tank Installed: Not reported				
Tank Material: Not reported				
Other Type Of Tank Material:	Not reported			
Tank Internal Protection:	Not reported			
Other Tank Internal Protection:	Not reported			
Tank Internal Protection Date:	Not reported			
Tank External Protection: Other Type Tank Extrn Protec:	Not reported Not reported			
Tank External Protec Date:	Not reported			
Date Tank Last Used:	Not reported			
Date Tank Permanently Closed/ Removed	•			
Tank Fees Waived:	Not reported			
Expedite Closure On Tank?:	Not reported			
Responsible Person Expediting Closure:	Not reported			
Temporary Status Verified Date:	Not reported			
Admin Fee 585: Date Administratively Closed:	Not reported Not reported			
Registration Fee 586:	Not reported			
Date Record Added:	Not reported			
Date Record Edited:	Not reported			
Person Adding/Editing Record:	Not reported			
Amt Assessed By Current Cycle:	Not reported			
Amount Curently Due:	Not reported			
Date Of NFA Letter:	Not reported			
Is Tank Used For Emergency Generator: Date Closure Notice Received:	Not reported Not reported			
Date Of Aprroval Letter:	Not reported			
Firm Closing Tank:	Not reported			
Date Closure Report Received:	Not reported			
Registration End Date:	Not reported			
LockOut Flag:	Not reported			
Site Useage:	Not reported			
Risk Type:	Not reported Not reported			
Soil Type: GW Flow:	Not reported			
Offsite Impact:	Not reported			
Free Product:	Not reported			
Drinking Water:	Not reported			
Closed Under:	Not reported			
No Drinking Wells:	Not reported			
No Buildings:	Not reported			
Vapor Barrier:	Not reported			

## ST PAUL'S EPISCOPAL DAY SCHOOL (Continued)

Database(s)

EDR ID Number EPA ID Number

	ST PAUL'S EPISCOPAL DAY SCHOOL (Continued)		U003981013
	St Louis Mo: Special Well Area: No Excavation: Comments: Not reported	Not reported Not reported Not reported	
18 SW 1/4-1/2 0.428 mi. 2262 ft.	NEW PLAZA PONTIAC/BMW DEALERSHIF 4200 MAIN ST KANSAS CITY, MO 64111	,	LUST 1000127977 UST N/A
Relative: Lower	LUST: Facility ID:	ST0007267	
LOwei	Region:	KC - Kansas City Regional Office	
Actual:	Spill Number:	Not reported	
914 ft.	Release Date:	04/23/1991	
	Release Type:	UNDERGROUND STORAGE TANK	
	Source:	Not reported	
	Media Affected:	Not reported	
	Date Cleanup Started:	04/23/1991	
	Date Cleanup Finished:	02/23/1993	
	Expedite:	No	
	Active:	No	
	Date Of NFA Letter From DNR:	Not reported	
	Date Record Meets Archive Criteria: Remediation ID:	Not reported R003277	
	Funding Agency:	1	
	Rank:	Not reported	
	Emergeny Response Date:	Not reported	
	Emergency Cleanup Start:	Not reported	
	Referred To DGLS for Investigation:	Not reported	
	Contractor Performing Clean Up:	Not reported	
	Remediation Techniques:	Excavation	
	RBCA NFA:	0	
	Project Manager:	L	
	Next Correspondence/Update With Fac	Not reported	
	Date Added:	06/30/1995	
	Date Record Edited:	10/30/1998	
	Person Adding Or Editing Record:	N\$PEARJ	
	Facility Sent To State Archive:	Yes	
	Date Remediation Unit Closed The File:	•	
	Site Affectd By Funding Level From PS	-1	
	Lust 2a Flag: Lust 2a Flag Date:	09/30/2003	
	Lust 2b Flag:	0	
	Lust 2b Flag Date:	Not reported	
	Lust 3a Flag:	-1	
	Lust 3a Flag Date:	09/30/2003	
	Lust 3b Flag:	0	
	Lust 3b Flag Date:	Not reported	
	Lust 4 Flag:	0	
	Lust 4 Flag Date:	Not reported	
	Lat/Long (dms):	Not reported	
	General Comments:	Not reported	

### UST:

Facility ID:

ST0007267

Database(s)

EDR ID Number EPA ID Number

#### NEW PLAZA PONTIAC/BMW DEALERSHIP (Continued)

Region: KC 39.05058851 / -94.5865772 Lat/Long: Lat/Long (dms): Not reported 362709.723252 Easting: Northing: 4323588.18793 Method Data Was Obtained: Street Centerline Accuracy Of Geospatial Data: 8 Owner Of Geospatial Data: Hazardous Waste Program Amount Of Deviation In Accuracy: 100 Deviation In Meters; Feet; Pdop; Score: Score Geospatial Point Line Area Indicator: 001 Geospatial Horizontal Reference Datum: NAD83 Where Geospatial Data Collected On Site: Not reported Geospatial Source Data Location: HWP ROBERTS, J Geospatial Data Collected By: Geospatial Elevation Method: Not reported Geospatial Elevation Refernce Datum: Not reported Date Gis Data Collected: 1/15/2004 Owner: Owner ID: OW02942 GENERAL MOTORS ACCEPTANCE CORP Owner Name: Owner Address: 1310 E 104TH STREET Owner City, St, Zip: KANSAS CITY, MO 64131 **Owner County Code:** 95 Owner Phone: 9411644 Mail Was Not Deliverable: No Is Owner Active?: No Date Registration Received: Not reported Date Record Added: 6/30/1995 Not reported Date Record Edited: Name of Person Editing Record: Not reported Tank ID: 1 Tank Double Wall: 0 Tank Type: Below Ground **Tank Status:** Removed Meet 98 Update Requirements: No Date Tank Installed: Not reported Tank Material: Steel Other Type Of Tank Material: Not reported Tank Internal Protection: No Other Tank Internal Protection: Not reported Tank Internal Protection Date: Not reported Tank External Protection: Unknown Other Type Tank Extrn Protec: Not reported Tank External Protec Date: Not reported Date Tank Last Used: 2/26/1993 Date Tank Permanently Closed/ Removed: 2/26/1993 Tank Fees Waived: Yes Expedite Closure On Tank?: No Responsible Person Expediting Closure: Not reported Temporary Status Verified Date: Not reported Admin Fee 585: Not reported Date Administratively Closed: Not reported Registration Fee 586: 0 6/30/1995 Date Record Added:

#### 1000127977

Database(s)

EDR ID Number EPA ID Number

EW FLAZA FONTIAC/DIVIW DEALE	Konir (Conunueu)
Date Record Edited:	Not reported
Person Adding/Editing Record:	Not reported
Amt Assessed By Current Cycle:	0
Amount Curently Due:	0
Date Of NFA Letter:	2/26/1993
Is Tank Used For Emergency Ge	
Date Closure Notice Received:	3/1/1991
Date Of Aprroval Letter:	2/26/1993
Firm Closing Tank:	GENERAL MOTORS ACCEPT
Date Closure Report Received:	Not reported
Registration End Date:	Not reported
LockOut Flag:	No
Site Useage:	Not reported
Risk Type:	Not reported
Soil Type:	Not reported
GW Flow:	Not reported
Offsite Impact:	Not reported
Free Product:	Not reported
Drinking Water:	Not reported
Closed Under:	Not reported
No Drinking Wells:	0 0
No Buildings: Vapor Barrier:	0
	0
St Louis Mo: Special Well Area:	0
•	0
No Excavation:	•
Comments: Not repo	inted
Tank Compartment:	
Tank Compartment PK:	18413
Tank PK:	18413
Compartment No:	1
Compartment Status:	Removed
Compartment Temp Verified Dt:	Not reported
Capacity:	4000
Pipe Installation Dt:	Not reported
Pipe System:	Not reported
Pipe Material:	0
Pipe Material Other:	Not reported
Pipe Protection:	Not reported
Pipe Protection Dt:	Not reported
Pipe Double Wall:	0
Substance:	Gasoline, Including Blends
Substance Other:	Not reported
Hazardous Substance:	Not reported
Case Number:	Not reported
Mixture:	0
Date of Last Use:	2/26/1993
Spill Protection:	0
Tanks Use:	0

Tank ID: 2 Tank Double Wall: 0 Tank Type: Tank Status: Below Ground Removed Meet 98 Update Requirements: No

# 1000127977

Database(s)

EDR ID Number EPA ID Number

#### NEW PLAZA PONTIAC/BMW DEALERSHIP (Continued)

Date Tank Installed: Not reported Tank Material: Steel Other Type Of Tank Material: Not reported Tank Internal Protection: No Other Tank Internal Protection: Not reported Not reported Tank Internal Protection Date: Unknown Tank External Protection: Other Type Tank Extrn Protec: Not reported Tank External Protec Date: Not reported Date Tank Last Used: 2/26/1993 Date Tank Permanently Closed/ Removed: 2/26/1993 Tank Fees Waived: Yes Expedite Closure On Tank?: No Responsible Person Expediting Closure: Not reported Temporary Status Verified Date: Not reported Admin Fee 585: Not reported Date Administratively Closed: Not reported Registration Fee 586: 0 6/30/1995 Date Record Added: Not reported Date Record Edited: Person Adding/Editing Record: Not reported Amt Assessed By Current Cycle: 0 Amount Curently Due: 0 Date Of NFA Letter: 2/26/1993 Is Tank Used For Emergency Generator: No 3/1/1991 Date Closure Notice Received: Date Of Aprroval Letter: 2/26/1993 Firm Closing Tank: GENERAL MOTORS ACCEPT Date Closure Report Received: Not reported Registration End Date: Not reported LockOut Flag: No Site Useage: Not reported Risk Type: Not reported Soil Type: Not reported GW Flow: Not reported Offsite Impact: Not reported Free Product: Not reported Drinking Water: Not reported Closed Under: Not reported No Drinking Wells: 0 No Buildings: 0 Vapor Barrier: 0 St Louis Mo: 0 Special Well Area: 0 No Excavation: 0 Comments: Not reported Tank Compartment: Tank Compartment PK: 18414 18414 Tank PK: Compartment No: 1 Compartment Status: Removed Compartment Temp Verified Dt: Not reported Capacity: 300 Pipe Installation Dt: Not reported Pipe System: 4 Pipe Material: 0 Pipe Material Other: Not reported

#### 1000127977

19

wsw 1/4-1/2 0.452 mi. 2385 ft. Relative: Higher Actual: 928 ft.

#### MAP FINDINGS

Database(s)

EDR ID Number

Pipe Protection: Pipe Protection Dt: Pipe Double Wall: Substance: Substance Other: Hazardous Substance: Case Number: Mixture: Date of Last Use: Spill Protection: Tanks Use:

Active:

Rank:

**RBCA NFA:** 

Date Added:

Lust 2a Flag:

Lust 2b Flag:

Lust 3a Flag:

Lust 3b Flag:

Lust 2a Flag Date:

Lust 2b Flag Date:

Lust 3a Flag Date:

Lust 3b Flag Date:

Project Manager:

Date Record Edited:

Remediation ID:

Funding Agency:

Date Of NFA Letter From DNR:

Emergeny Response Date:

Emergency Cleanup Start:

**Remediation Techniques:** 

Date Record Meets Archive Criteria:

Referred To DGLS for Investigation:

Next Correspondence/Update With Fac:

Date Remediation Unit Closed The File:

Site Affectd By Funding Level From PSTIF: No

Contractor Performing Clean Up:

Person Adding Or Editing Record:

Facility Sent To State Archive:

#### Not reported Not reported 0 Used Oil Not reported Not reported Not reported 0 2/26/1993

0

0

WESTPORT FACILITY 331 WESTPORT RD KANSAS CITY, MO 64111		LUST UST	U003989 N/A
LUST:			
Facility ID:	ST5015656		
Region:	KC - Kansas City Regional Office		
Spill Number:	Not reported		
Release Date:	Not reported		
Release Type:	UNDERGROUND STORAGE TANK		
Source:	6		
Media Affected:	-, SOIL		
Date Cleanup Started:	12/29/2004		
Date Cleanup Finished:	02/24/2009		
Expedite:	No		

No

1

41

108

0

Μ

No

-1

0

-1

0

Not reported 05/28/2009

Not reported

Not reported

Not reported

Not reported

Not reported

03/29/2005

03/09/2009

02/24/2009

03/31/2007

Not reported

03/31/2009

Not reported

ANDERSON, T

R007902

9157

**EPA ID Number** 

1000127977

Database(s)

EDR ID Number EPA ID Number

### U003989157

# WESTPORT FACILITY (Continued)

Lust 4 Flag: Lust 4 Flag Date: Lat/Long (dms): General Comments:	0 Not reported Not reported 04/04/2005 - Requested WP for site investigation based on contamination found during phase II LL 2/24/09 - LTA reviewed file. Based on a review of the file and public information obtained from the Internet, the following is inferred: 1) Current and future use of the site is non-residential. The site is currently a banking facility. 2) Based on the location of the site, the groundwater use pathway is likely incomplete. 3) The impacts to soil have been delineated horizontally and vertically. 4) Groundwater is not impacted above the DTLs. Impacts to soil were not identified above the Tier 1 (sandy soil), non-residential, subsurface soil, indoor inhalation of vapor emissions risk-based target levels. Based on the information obtained from the file, the inferences above, and the lack of a responsible party, R0007902 is recommended for administrative closure. At a future date, should the current owner of the site (Downtown Investments L.L.C., 3629 N. Hydraulic Street, Wichita, Kansas 67219) request a No Further Action letter, permanent monitoring wells for confirmation of the source area and groundwater quality might be required.
UST:	
UST: Facility ID: ST5015656 Region: KC Lat/Long: Lat/Long (dms): Easting: Northing: Method Data Was Obtained: Accuracy Of Geospatial Data: Owner Of Geospatial Data: Owner Of Geospatial Data: Amount Of Deviation In Accuracy: Deviation In Meters; Feet; Pdop; Score: Geospatial Point Line Area Indicator: Geospatial Horizontal Reference Datum: Where Geospatial Data Collected On Site Geospatial Source Data Location: Geospatial Elevation Method: Geospatial Elevation Refernce Datum: Date Gis Data Collected:	39.0538 / -94.5894 Not reported 362400.505 4323902.166 GPS, Differential Post Processing 5 Hazardous Waste Program 3.2 PDOP 001 NAD83 EL HWP LEROY, J Not reported Not reported Not reported 7/15/2008
Owner:Not reportedOwner ID:Not reportedOwner Name:Not reportedOwner Address:Not reportedOwner City,St,Zip:Not reportedOwner County Code:Not reportedOwner Phone:Not reported	
Mail Was Not Deliverable: Is Owner Active?: Not reported Date Registration Received: Date Record Added: Not reported Date Record Edited: Not reported	Not reported Not reported
Name of Person Editing Record:	Not reported

Database(s)

EDR ID Number EPA ID Number

#### WESTPORT FACILITY (Continued)

Tank ID: Not reported Tank Double Wall: Not reported Not reported Tank Type: Tank Status: Not reported Meet 98 Update Requirements: Not reported Date Tank Installed: Not reported Tank Material: Not reported Other Type Of Tank Material: Not reported Tank Internal Protection: Not reported Other Tank Internal Protection: Not reported Tank Internal Protection Date: Not reported Tank External Protection: Not reported Other Type Tank Extrn Protec: Not reported Tank External Protec Date: Not reported Date Tank Last Used: Not reported Date Tank Permanently Closed/ Removed: Not reported Tank Fees Waived: Not reported Expedite Closure On Tank?: Not reported Responsible Person Expediting Closure: Not reported Temporary Status Verified Date: Not reported Admin Fee 585: Not reported Date Administratively Closed: Not reported Registration Fee 586: Not reported Date Record Added: Not reported Date Record Edited: Not reported Person Adding/Editing Record: Not reported Amt Assessed By Current Cycle: Not reported Amount Curently Due: Not reported Date Of NFA Letter: Not reported Is Tank Used For Emergency Generator: Not reported Date Closure Notice Received: Not reported Date Of Aprroval Letter: Not reported Firm Closing Tank: Not reported Date Closure Report Received: Not reported Not reported Registration End Date: Not reported LockOut Flag: Site Useage: Not reported Risk Type: Not reported Soil Type: Not reported GW Flow: Not reported Offsite Impact: Not reported Free Product: Not reported Drinking Water: Not reported Closed Under: Not reported No Drinking Wells: Not reported No Buildings: Not reported Vapor Barrier: Not reported St Louis Mo: Not reported Special Well Area: Not reported No Excavation: Not reported Comments: Not reported

#### U003989157

Database(s)

EDR ID Number EPA ID Number

20			
20 NNW	FORMER UST SITE (RUDY LANGER PROPEI 3626 MAIN	RTY) LUST U003980828 UST N/A	5
1/4-1/2	KANSAS CITY, MO 64111		
0.470 mi.			
2483 ft.			
Relative:		075000000	
Higher	Facility ID: Region:	ST5800292 KC - Kansas City Regional Office	
Actual:	Spill Number:	Not reported	
924 ft.	Release Date:	Not reported	
	Release Type:	UNDERGROUND STORAGE TANK	
	Source:	6	
	Media Affected:	SOIL	
	Date Cleanup Started:	07/18/2000	
	Date Cleanup Finished:	07/18/2000	
	Expedite: Active:	No No	
	Date Of NFA Letter From DNR:	07/19/2000	
	Date Record Meets Archive Criteria:	Not reported	
	Remediation ID:	R006798	
	Funding Agency:	1	
	Rank:	Not reported	
	Emergeny Response Date:	Not reported	
	Emergency Cleanup Start:	Not reported	
	Referred To DGLS for Investigation:	Not reported	
	Contractor Performing Clean Up: Remediation Techniques:	86 Phase I	
	RBCA NFA:	0	
	Project Manager:	8	
	Next Correspondence/Update With Fac:	Not reported	
	Date Added:	05/12/2000	
	Date Record Edited:	04/22/2002	
	Person Adding Or Editing Record:	HUTSON, F	
	Facility Sent To State Archive:	Yes	
	Date Remediation Unit Closed The File: Site Affectd By Funding Level From PSTIF	Not reported	
	Lust 2a Flag:	-1	
	Lust 2a Flag Date:	09/30/2003	
	Lust 2b Flag:	0	
	Lust 2b Flag Date:	Not reported	
	Lust 3a Flag:	-1	
	Lust 3a Flag Date:	09/30/2003	
	Lust 3b Flag:	0 Not reported	
	Lust 3b Flag Date: Lust 4 Flag:	Not reported 0	
	Lust 4 Flag Date:	Not reported	
	Lat/Long (dms):	Not reported	
	General Comments:	Request additional sampling to verify presence or absence of	
		contamination. 7-18-2000, DL reviewed site assessment. Issued NFA.	
	UST:		
	Facility ID: ST5800292 Region: KC		
	Lat/Long:	39.061528565 / -94.585870525	
	Lat/Long (dms):	Not reported	
	Easting:	362792.056524	
	Northing:	4324801.25927	
	Method Data Was Obtained:	Street Centerline	

Map ID	
Direction	
Distance	
Elevation	Site

Database(s)

EDR ID Number EPA ID Number

Accuracy Of Geospatia		8		
Owner Of Geospatial Data:		Hazardous Waste Program		
Amount Of Deviation In		82		
Deviation In Meters; Feet; Pdop; Score: Geospatial Point Line Area Indicator:		Score		
		001		
Geospatial Horizontal		NAD83		
Where Geospatial Data		•		
Geospatial Source Dat		HWP		
Geospatial Data Collec Geospatial Elevation M		ROBERTS, J		
Geospatial Elevation R		Not reported Not reported		
Date Gis Data Collecte		1/15/2004		
Owner:				
Owner ID:	Not reported			
Owner Name:	Not reported			
Owner Address:	Not reported			
Owner City,St,Zip:	Not reported			
Owner County Code:	Not reported			
Owner Phone:	Not reported			
Mail Was Not Deliveral		Not reported		
Is Owner Active?:	Not reported			
Date Registration Rece	eived:	Not reported		
Date Record Added:	Not reported			
Date Record Edited:	Not reported			
Name of Person Editin	g Recold.	Not reported		
Tank ID:	Not reported			
Tank Double Wall:	Not reported			
Tank Type:	Not reported			
Tank Status:	Not reported			
Meet 98 Update Requi		Not reported		
Date Tank Installed:	Not reported			
Tank Material:	Not reported	Not reported		
Other Type Of Tank M Tank Internal Protectio		Not reported		
Other Tank Internal Protection		Not reported Not reported		
Tank Internal Protectio		Not reported		
Tank External Protectio		Not reported		
Other Type Tank Extrn		Not reported		
Tank External Protec I		Not reported		
Date Tank Last Used:		Not reported		
Date Tank Permanentl	y Closed/ Removed	•		
Tank Fees Waived:		Not reported		
Expedite Closure On T	ank?:	Not reported		
Responsible Person E	xpediting Closure:	Not reported		
Temporary Status Veri	fied Date:	Not reported		
Admin Fee 585:		Not reported		
Date Administratively (	Closed:	Not reported		
Registration Fee 586:		Not reported		
Date Record Added:		Not reported		
Date Record Edited:	-	Not reported		
Person Adding/Editing		Not reported		
Amt Assessed By Curr	ent Cycle:	Not reported		
Amount Curently Due:		Not reported Not reported		
Date Of NFA Letter: Is Tank Used For Emergency Generator:				

Database(s)

EDR ID Number EPA ID Number

### FORMER UST SITE (RUDY LANGER PROPERTY) (Continued)

Date Closure Notice Received: Not reported Date Of Aprroval Letter: Not reported Firm Closing Tank: Not reported Date Closure Report Received: Not reported Registration End Date: Not reported Not reported LockOut Flag: Not reported Site Useage: Risk Type: Not reported Soil Type: Not reported GW Flow: Not reported Not reported Offsite Impact: Free Product: Not reported Drinking Water: Not reported Closed Under: Not reported No Drinking Wells: Not reported No Buildings: Not reported Vapor Barrier: Not reported St Louis Mo: Not reported Special Well Area: Not reported No Excavation: Not reported Comments: Not reported

# U003980828

ORPHAN SUMMARY

City	EDR ID	Site Name	Site Address	Zip	Database(s)
JACKSON COUNTY	S106614813	LEE'S SUMMIT SANITARY LANDFILL	HWY 50 TO HAMBLEN RD, S. 2 MIL		HIST LF, FINANCIAL ASSURANCE
JACKSON COUNTY	S106614782	SOUTHEAST SANITARY LANDFILL	BRUCE R. WATKINS FREEWAY / H		HIST LF, FINANCIAL ASSURANCE
JACKSON COUNTY	S106614841	INDEPENDENCE SOLID WASTE TRANSFER	FIVE-TENTHS MILES E OF HWY 291		HIST LF
JACKSON COUNTY	S106614811	RUMBLE SLF NO. 2 PHASE IV EXPANSIO	TWO MILES NE OF SUGAR CREEK OF		SWF/LF, HIST LF, FINANCIAL
					ASSURANCE
JACKSON COUNTY	S106614830	COURTNEY RIDGE LANDFILL	TWO MILES NE OF SUGAR CREEK, E		SWF/LF, HIST LF, FINANCIAL
					ASSURANCE
KANSAS CITY	S106976470	DRY CLEANING MACHINE, INC., FIELDE	&		DRYCLEANERS
KANSAS CITY	1003877060		200TH N OF HARLEM & BALTIMORE		CERC-NFRAP
KANSAS CITY	1012120612	NORTH KANSAS CITY SR. HIGH SCHOOL	23RD & GENTRY		FINDS
KANSAS CITY	1011489820	HALLMARK CARDS	27TH & MAIN		RCRA-NonGen
KANSAS CITY	U003981089	BAMBOO HUT	10111 E 40 HWY		LUST, UST
KANSAS CITY	U003981090	CAMPER'S CORNER	10005 E 40 HWY		LUST, UST
KANSAS CITY	S107136158	JEFFERSON AT THE PLAZA	48TH AND OAK ST	64112	VCP
KANSAS CITY	U001163302	MHTD	RT 76		LUST, UST
KANSAS CITY	U003980889	MO HIGHWAY & TRANSPORTATION DEPART	RT AA & I 29		LUST, UST
KANSAS CITY	U003981088	HALE TRAILER PARK	10009 E HWY 40		LUST, UST
KANSAS CITY	S107420679	PLAZA FORD IDEAL LAUNDRY & DRY CLE	WESTPORT PLZ	64111	DRYCLEANERS

To maintain currency of the following federal and state databases, EDR contacts the appropriate governmental agency on a monthly or quarterly basis, as required.

**Number of Days to Update:** Provides confirmation that EDR is reporting records that have been updated within 90 days from the date the government agency made the information available to the public.

#### STANDARD ENVIRONMENTAL RECORDS

#### Federal NPL site list

#### NPL: National Priority List

National Priorities List (Superfund). The NPL is a subset of CERCLIS and identifies over 1,200 sites for priority cleanup under the Superfund Program. NPL sites may encompass relatively large areas. As such, EDR provides polygon coverage for over 1,000 NPL site boundaries produced by EPA's Environmental Photographic Interpretation Center (EPIC) and regional EPA offices.

Date of Government Version: 03/31/2010 Date Data Arrived at EDR: 04/02/2010 Date Made Active in Reports: 04/12/2010 Number of Days to Update: 10 Source: EPA Telephone: N/A Last EDR Contact: 07/14/2010 Next Scheduled EDR Contact: 10/25/2010 Data Release Frequency: Quarterly

**NPL Site Boundaries** 

Sources:

EPA's Environmental Photographic Interpretation Center (EPIC) Telephone: 202-564-7333

EPA Region 1 Telephone 617-918-1143

EPA Region 3 Telephone 215-814-5418

EPA Region 4 Telephone 404-562-8033

EPA Region 5 Telephone 312-886-6686

EPA Region 10 Telephone 206-553-8665

Proposed NPL: Proposed National Priority List Sites

A site that has been proposed for listing on the National Priorities List through the issuance of a proposed rule in the Federal Register. EPA then accepts public comments on the site, responds to the comments, and places on the NPL those sites that continue to meet the requirements for listing.

EPA Region 6

EPA Region 7

EPA Region 8

**EPA Region 9** 

Telephone: 214-655-6659

Telephone: 913-551-7247

Telephone: 303-312-6774

Telephone: 415-947-4246

Date of Government Version: 03/31/2010 Date Data Arrived at EDR: 04/02/2010 Date Made Active in Reports: 04/12/2010 Number of Days to Update: 10

Source: EPA Telephone: N/A Last EDR Contact: 07/14/2010 Next Scheduled EDR Contact: 10/25/2010 Data Release Frequency: Quarterly

#### NPL LIENS: Federal Superfund Liens

Federal Superfund Liens. Under the authority granted the USEPA by CERCLA of 1980, the USEPA has the authority to file liens against real property in order to recover remedial action expenditures or when the property owner received notification of potential liability. USEPA compiles a listing of filed notices of Superfund Liens.

Date of Government Version: 10/15/1991 Date Data Arrived at EDR: 02/02/1994 Date Made Active in Reports: 03/30/1994 Number of Days to Update: 56 Source: EPA Telephone: 202-564-4267 Last EDR Contact: 08/16/2010 Next Scheduled EDR Contact: 11/29/2010 Data Release Frequency: No Update Planned

#### Federal Delisted NPL site list

DELISTED NPL: National Priority List Deletions

The National Oil and Hazardous Substances Pollution Contingency Plan (NCP) establishes the criteria that the EPA uses to delete sites from the NPL. In accordance with 40 CFR 300.425.(e), sites may be deleted from the NPL where no further response is appropriate.

Date of Government Version: 03/31/2010 Date Data Arrived at EDR: 04/02/2010 Date Made Active in Reports: 04/12/2010 Number of Days to Update: 10 Source: EPA Telephone: N/A Last EDR Contact: 07/14/2010 Next Scheduled EDR Contact: 10/25/2010 Data Release Frequency: Quarterly

#### Federal CERCLIS list

CERCLIS: Comprehensive Environmental Response, Compensation, and Liability Information System CERCLIS contains data on potentially hazardous waste sites that have been reported to the USEPA by states, municipalities, private companies and private persons, pursuant to Section 103 of the Comprehensive Environmental Response, Compensation, and Liability Act (CERCLA). CERCLIS contains sites which are either proposed to or on the National Priorities List (NPL) and sites which are in the screening and assessment phase for possible inclusion on the NPL.

Date of Government Version: 01/29/2010 Date Data Arrived at EDR: 02/09/2010 Date Made Active in Reports: 04/12/2010 Number of Days to Update: 62 Source: EPA Telephone: 703-412-9810 Last EDR Contact: 09/02/2010 Next Scheduled EDR Contact: 10/11/2010 Data Release Frequency: Quarterly

#### FEDERAL FACILITY: Federal Facility Site Information listing

A listing of National Priority List (NPL) and Base Realignment and Closure (BRAC) sites found in the Comprehensive Environmental Response, Compensation and Liability Information System (CERCLIS) Database where EPAa??s Federal Facilities Restoration and Reuse Office is involved in cleanup activities.

Date of Government Version: 06/23/2009 Date Data Arrived at EDR: 01/15/2010 Date Made Active in Reports: 02/10/2010 Number of Days to Update: 26 Source: Environmental Protection Agency Telephone: 703-603-8704 Last EDR Contact: 07/21/2010 Next Scheduled EDR Contact: 10/25/2010 Data Release Frequency: Varies

#### Federal CERCLIS NFRAP site List

#### CERCLIS-NFRAP: CERCLIS No Further Remedial Action Planned

Archived sites are sites that have been removed and archived from the inventory of CERCLIS sites. Archived status indicates that, to the best of EPA's knowledge, assessment at a site has been completed and that EPA has determined no further steps will be taken to list this site on the National Priorities List (NPL), unless information indicates this decision was not appropriate or other considerations require a recommendation for listing at a later time. This decision does not necessarily mean that there is no hazard associated with a given site; it only means that, based upon available information, the location is not judged to be a potential NPL site.

Date of Government Version: 06/23/2009 Date Data Arrived at EDR: 09/02/2009 Date Made Active in Reports: 09/21/2009 Number of Days to Update: 19 Source: EPA Telephone: 703-412-9810 Last EDR Contact: 09/02/2010 Next Scheduled EDR Contact: 12/13/2010 Data Release Frequency: Quarterly

#### Federal RCRA CORRACTS facilities list

CORRACTS: Corrective Action Report

CORRACTS identifies hazardous waste handlers with RCRA corrective action activity.

Date of Government Version: 03/25/2010 Date Data Arrived at EDR: 03/31/2010 Date Made Active in Reports: 05/27/2010 Number of Days to Update: 57 Source: EPA Telephone: 800-424-9346 Last EDR Contact: 08/16/2010 Next Scheduled EDR Contact: 11/29/2010 Data Release Frequency: Quarterly

#### Federal RCRA non-CORRACTS TSD facilities list

RCRA-TSDF: RCRA - Treatment, Storage and Disposal

RCRAInfo is EPA's comprehensive information system, providing access to data supporting the Resource Conservation and Recovery Act (RCRA) of 1976 and the Hazardous and Solid Waste Amendments (HSWA) of 1984. The database includes selective information on sites which generate, transport, store, treat and/or dispose of hazardous waste as defined by the Resource Conservation and Recovery Act (RCRA). Transporters are individuals or entities that move hazardous waste from the generator offsite to a facility that can recycle, treat, store, or dispose of the waste. TSDFs treat, store, or dispose of the waste.

Date of Government Version: 02/17/2010 Date Data Arrived at EDR: 02/19/2010 Date Made Active in Reports: 05/17/2010 Number of Days to Update: 87 Source: Environmental Protection Agency Telephone: 913-551-7003 Last EDR Contact: 08/19/2010 Next Scheduled EDR Contact: 10/18/2010 Data Release Frequency: Quarterly

#### Federal RCRA generators list

### RCRA-LQG: RCRA - Large Quantity Generators

RCRAInfo is EPA's comprehensive information system, providing access to data supporting the Resource Conservation and Recovery Act (RCRA) of 1976 and the Hazardous and Solid Waste Amendments (HSWA) of 1984. The database includes selective information on sites which generate, transport, store, treat and/or dispose of hazardous waste as defined by the Resource Conservation and Recovery Act (RCRA). Large quantity generators (LQGs) generate over 1,000 kilograms (kg) of hazardous waste, or over 1 kg of acutely hazardous waste per month.

Date of Government Version: 02/17/2010 Date Data Arrived at EDR: 02/19/2010 Date Made Active in Reports: 05/17/2010 Number of Days to Update: 87 Source: Environmental Protection Agency Telephone: 913-551-7003 Last EDR Contact: 08/19/2010 Next Scheduled EDR Contact: 10/18/2010 Data Release Frequency: Quarterly

### RCRA-SQG: RCRA - Small Quantity Generators

RCRAInfo is EPA's comprehensive information system, providing access to data supporting the Resource Conservation and Recovery Act (RCRA) of 1976 and the Hazardous and Solid Waste Amendments (HSWA) of 1984. The database includes selective information on sites which generate, transport, store, treat and/or dispose of hazardous waste as defined by the Resource Conservation and Recovery Act (RCRA). Small quantity generators (SQGs) generate between 100 kg and 1,000 kg of hazardous waste per month.

Date of Government Version: 02/17/2010 Date Data Arrived at EDR: 02/19/2010 Date Made Active in Reports: 05/17/2010 Number of Days to Update: 87 Source: Environmental Protection Agency Telephone: 913-551-7003 Last EDR Contact: 08/19/2010 Next Scheduled EDR Contact: 10/18/2010 Data Release Frequency: Quarterly

#### RCRA-CESQG: RCRA - Conditionally Exempt Small Quantity Generators

RCRAInfo is EPA's comprehensive information system, providing access to data supporting the Resource Conservation and Recovery Act (RCRA) of 1976 and the Hazardous and Solid Waste Amendments (HSWA) of 1984. The database includes selective information on sites which generate, transport, store, treat and/or dispose of hazardous waste as defined by the Resource Conservation and Recovery Act (RCRA). Conditionally exempt small quantity generators (CESQGs) generate less than 100 kg of hazardous waste, or less than 1 kg of acutely hazardous waste per month.

Date of Government Version: 02/17/2010 Date Data Arrived at EDR: 02/19/2010 Date Made Active in Reports: 05/17/2010 Number of Days to Update: 87 Source: Environmental Protection Agency Telephone: 913-551-7003 Last EDR Contact: 08/19/2010 Next Scheduled EDR Contact: 10/18/2010 Data Release Frequency: Varies

#### Federal institutional controls / engineering controls registries

#### US ENG CONTROLS: Engineering Controls Sites List

A listing of sites with engineering controls in place. Engineering controls include various forms of caps, building foundations, liners, and treatment methods to create pathway elimination for regulated substances to enter environmental media or effect human health.

Date of Government Version: 12/20/2009	Source: Environmental Protection Agency
Date Data Arrived at EDR: 01/20/2010	Telephone: 703-603-0695
Date Made Active in Reports: 04/12/2010	Last EDR Contact: 09/13/2010
Number of Days to Update: 82	Next Scheduled EDR Contact: 12/27/2010
	Data Release Frequency: Varies

#### US INST CONTROL: Sites with Institutional Controls

A listing of sites with institutional controls in place. Institutional controls include administrative measures, such as groundwater use restrictions, construction restrictions, property use restrictions, and post remediation care requirements intended to prevent exposure to contaminants remaining on site. Deed restrictions are generally required as part of the institutional controls.

Date of Government Version: 12/20/2009 Date Data Arrived at EDR: 01/20/2010 Date Made Active in Reports: 04/12/2010 Number of Days to Update: 82 Source: Environmental Protection Agency Telephone: 703-603-0695 Last EDR Contact: 09/13/2010 Next Scheduled EDR Contact: 12/27/2010 Data Release Frequency: Varies

### Federal ERNS list

ERNS: Emergency Response Notification System

Emergency Response Notification System. ERNS records and stores information on reported releases of oil and hazardous substances.

Date of Government Version: 07/09/2010 Date Data Arrived at EDR: 07/09/2010 Date Made Active in Reports: 08/17/2010 Number of Days to Update: 39 Source: National Response Center, United States Coast Guard Telephone: 202-267-2180 Last EDR Contact: 07/09/2010 Next Scheduled EDR Contact: 10/18/2010 Data Release Frequency: Annually

#### State- and tribal - equivalent CERCLIS

SHWS: Registry of Confirmed Abandoned or Uncontrolled Hazardous Waste Disposal Sites State Hazardous Waste Sites. State hazardous waste site records are the states' equivalent to CERCLIS. These sites may or may not already be listed on the federal CERCLIS list. Priority sites planned for cleanup using state funds (state equivalent of Superfund) are identified along with sites where cleanup will be paid for by potentially responsible parties. Available information varies by state.

Date of Government Version: 07/08/2010 Date Data Arrived at EDR: 07/12/2010 Date Made Active in Reports: 08/17/2010 Number of Days to Update: 36 Source: Department of Natural Resources Telephone: 573-751-1990 Last EDR Contact: 09/07/2010 Next Scheduled EDR Contact: 12/20/2010 Data Release Frequency: Quarterly

#### HWS DETAIL: Registry Annual Report

Each site is described in detail in this annual report and includeds the following information: a general description of the site; a summary of any significant environmental problems at and near the site; a summary of any serious health problems in the immediate vicinity of the site; the status of any testing, monitoring or remedial actions in progress or recommended by the department.

Date of Government Version: 06/30/2009 Date Data Arrived at EDR: 03/24/2010 Date Made Active in Reports: 04/26/2010 Number of Days to Update: 33 Source: Department of Natural Resources Telephone: 573-751-3176 Last EDR Contact: 09/15/2010 Next Scheduled EDR Contact: 12/02/5007 Data Release Frequency: Annually

#### State and tribal landfill and/or solid waste disposal site lists

#### SWF/LF: Solid Waste Facility List

Solid Waste Facilities/Landfill Sites. SWF/LF type records typically contain an inventory of solid waste disposal facilities or landfills in a particular state. Depending on the state, these may be active or inactive facilities or open dumps that failed to meet RCRA Subtitle D Section 4004 criteria for solid waste landfills or disposal sites.

Date of Government Version: 08/03/2010	Source: Department of Natural Resources
Date Data Arrived at EDR: 08/03/2010	Telephone: 573-751-5401
Date Made Active in Reports: 08/12/2010	Last EDR Contact: 09/07/2010
Number of Days to Update: 9	Next Scheduled EDR Contact: 12/20/2010
	Data Release Frequency: Quarterly

#### State and tribal leaking storage tank lists

LUST: Leaking Underground Storage Tanks

Leaking Underground Storage Tank Incident Reports. LUST records contain an inventory of reported leaking underground storage tank incidents. Not all states maintain these records, and the information stored varies by state.

Date of Government Version: 06/17/2010	Source: Department of Natural Resources
Date Data Arrived at EDR: 06/18/2010	Telephone: 573-751-0135
Date Made Active in Reports: 06/29/2010	Last EDR Contact: 06/18/2010
Number of Days to Update: 11	Next Scheduled EDR Contact: 10/04/2010
	Data Release Frequency: Semi-Annually

#### LAST: Leaking Aboveground Storage Tanks A listing of leaking aboveground storage tanks.

Date of Government Version: 06/17/2010	Source: Department of Natural Resources
Date Data Arrived at EDR: 06/18/2010	Telephone: 573-751-6822
Date Made Active in Reports: 06/29/2010	Last EDR Contact: 06/18/2010
Number of Days to Update: 11	Next Scheduled EDR Contact: 10/04/2010
	Data Release Frequency: Quarterly

INDIAN LUST R9: Leaking Underground Storage Tanks on Indian Land LUSTs on Indian land in Arizona, California, New Mexico and Nevada

Date of Government Version: 05/27/2010	Source: Environmental Protection Agency
Date Data Arrived at EDR: 05/28/2010	Telephone: 415-972-3372
Date Made Active in Reports: 08/09/2010	Last EDR Contact: 08/02/2010
Number of Days to Update: 73	Next Scheduled EDR Contact: 11/15/2010
	Data Release Frequency: Quarterly

INDIAN LUST R4: Leaking Underground Storage Tanks on Indian Land LUSTs on Indian land in Florida, Mississippi and North Carolina.

Date of Government Version: 05/19/2010	Source: EPA Region 4
Date Data Arrived at EDR: 05/21/2010	Telephone: 404-562-8677
Date Made Active in Reports: 08/09/2010	Last EDR Contact: 08/02/2010
Number of Days to Update: 80	Next Scheduled EDR Contact: 11/15/2010
· ·	Data Release Frequency: Semi-Annually

INDIAN LUST R10: Leaking Underground Storage Tanks on Indian Land LUSTs on Indian land in Alaska, Idaho, Oregon and Washington.

Date of Government Version: 05/04/2010	Source: EPA Region 10
Date Data Arrived at EDR: 05/05/2010	Telephone: 206-553-2857
Date Made Active in Reports: 05/27/2010	Last EDR Contact: 08/02/2010
Number of Days to Update: 22	Next Scheduled EDR Contact: 11/15/2010
	Data Release Frequency: Quarterly

INDIAN LUST R1: Leaking Underground Storage Tanks on Indian Land A listing of leaking underground storage tank locations on Indian Land.		
Date of Government Version: 02/19/2009 Date Data Arrived at EDR: 02/19/2009 Date Made Active in Reports: 03/16/2009 Number of Days to Update: 25	Source: EPA Region 1 Telephone: 617-918-1313 Last EDR Contact: 08/02/2010 Next Scheduled EDR Contact: 11/15/2010 Data Release Frequency: Varies	
INDIAN LUST R6: Leaking Underground Storage Tanks on Indian Land LUSTs on Indian land in New Mexico and Oklahoma.		
Date of Government Version: 05/03/2010 Date Data Arrived at EDR: 05/05/2010 Date Made Active in Reports: 05/27/2010 Number of Days to Update: 22	Source: EPA Region 6 Telephone: 214-665-6597 Last EDR Contact: 08/02/2010 Next Scheduled EDR Contact: 11/15/2010 Data Release Frequency: Varies	
INDIAN LUST R7: Leaking Underground Storage Tanks on Indian Land LUSTs on Indian land in Iowa, Kansas, and Nebraska		
Date of Government Version: 11/04/2009 Date Data Arrived at EDR: 05/04/2010 Date Made Active in Reports: 07/07/2010 Number of Days to Update: 64	Source: EPA Region 7 Telephone: 913-551-7003 Last EDR Contact: 08/11/2010 Next Scheduled EDR Contact: 11/15/2010 Data Release Frequency: Varies	
INDIAN LUST R8: Leaking Underground Storage T LUSTs on Indian land in Colorado, Montana, N	anks on Indian Land North Dakota, South Dakota, Utah and Wyoming.	
Date of Government Version: 05/24/2010 Date Data Arrived at EDR: 05/27/2010 Date Made Active in Reports: 08/09/2010 Number of Days to Update: 74	Source: EPA Region 8 Telephone: 303-312-6271 Last EDR Contact: 08/02/2010 Next Scheduled EDR Contact: 11/15/2010 Data Release Frequency: Quarterly	
State and tribal registered storage tank lists		
	's are regulated under Subtitle I of the Resource Conservation and Recovery tate department responsible for administering the UST program. Available	
Date of Government Version: 06/17/2010 Date Data Arrived at EDR: 06/18/2010 Date Made Active in Reports: 06/23/2010 Number of Days to Update: 5	Source: Department of Natural Resources Telephone: 573-751-0135 Last EDR Contact: 06/18/2010 Next Scheduled EDR Contact: 10/04/2010 Data Release Frequency: Semi-Annually	
AST: Aboveground Petroleum Storage Tanks Registered Aboveground Storage Tanks.		
Date of Government Version: 12/31/2009 Date Data Arrived at EDR: 12/31/2009 Date Made Active in Reports: 01/28/2010 Number of Days to Update: 28	Source: Department of Agriculture Telephone: 573-751-7062 Last EDR Contact: 07/16/2010 Next Scheduled EDR Contact: 10/04/2010 Data Release Frequency: Semi-Annually	

INDIAN UST R8: Underground Storage Tanks on Indian Land The Indian Underground Storage Tank (UST) database provides information about underground storage tanks on Indian Iand in EPA Region 8 (Colorado, Montana, North Dakota, South Dakota, Utah, Wyoming and 27 Tribal Nations).

Date of Government Version: 05/24/2010 Date Data Arrived at EDR: 05/27/2010 Date Made Active in Reports: 08/09/2010 Number of Days to Update: 74	Source: EPA Region 8 Telephone: 303-312-6137 Last EDR Contact: 08/02/2010 Next Scheduled EDR Contact: 11/15/2010 Data Release Frequency: Quarterly
INDIAN UST R7: Underground Storage Tanks on Ir The Indian Underground Storage Tank (UST) Iand in EPA Region 7 (Iowa, Kansas, Missouri	database provides information about underground storage tanks on Indian
Date of Government Version: 04/01/2008 Date Data Arrived at EDR: 12/30/2008 Date Made Active in Reports: 03/16/2009 Number of Days to Update: 76	Source: EPA Region 7 Telephone: 913-551-7003 Last EDR Contact: 08/11/2010 Next Scheduled EDR Contact: 11/15/2010 Data Release Frequency: Varies
	ndian Land database provides information about underground storage tanks on Indian assachusetts, New Hampshire, Rhode Island, Vermont and ten Tribal
Date of Government Version: 02/19/2009 Date Data Arrived at EDR: 02/19/2009 Date Made Active in Reports: 03/16/2009 Number of Days to Update: 25	Source: EPA, Region 1 Telephone: 617-918-1313 Last EDR Contact: 08/02/2010 Next Scheduled EDR Contact: 11/15/2010 Data Release Frequency: Varies
	ndian Land database provides information about underground storage tanks on Indian waii, Nevada, the Pacific Islands, and Tribal Nations).
Date of Government Version: 05/27/2010 Date Data Arrived at EDR: 05/28/2010 Date Made Active in Reports: 08/09/2010 Number of Days to Update: 73	Source: EPA Region 9 Telephone: 415-972-3368 Last EDR Contact: 08/02/2010 Next Scheduled EDR Contact: 11/15/2010 Data Release Frequency: Quarterly
INDIAN UST R4: Underground Storage Tanks on Indian Land The Indian Underground Storage Tank (UST) database provides information about underground storage tanks on Indi land in EPA Region 4 (Alabama, Florida, Georgia, Kentucky, Mississippi, North Carolina, South Carolina, Tennessee and Tribal Nations)	
Date of Government Version: 05/19/2010 Date Data Arrived at EDR: 05/21/2010 Date Made Active in Reports: 08/09/2010 Number of Days to Update: 80	Source: EPA Region 4 Telephone: 404-562-9424 Last EDR Contact: 08/02/2010 Next Scheduled EDR Contact: 11/15/2010 Data Release Frequency: Semi-Annually
INDIAN UST R10: Underground Storage Tanks on The Indian Underground Storage Tank (UST) Iand in EPA Region 10 (Alaska, Idaho, Oregor	database provides information about underground storage tanks on Indian
Date of Government Version: 05/04/2010 Date Data Arrived at EDR: 05/05/2010 Date Made Active in Reports: 05/27/2010 Number of Days to Update: 22	Source: EPA Region 10 Telephone: 206-553-2857 Last EDR Contact: 08/02/2010 Next Scheduled EDR Contact: 11/15/2010 Data Release Frequency: Quarterly
INDIAN UST R6: Underground Storage Tanks on Ir The Indian Underground Storage Tank (UST) land in EPA Region 6 (Louisiana, Arkansas, O	database provides information about underground storage tanks on Indian

TC2870407.42s Page GR-7

Date of Government Version: 05/03/2010 Date Data Arrived at EDR: 05/05/2010 Date Made Active in Reports: 05/27/2010 Number of Days to Update: 22

Source: EPA Region 6 Telephone: 214-665-7591 Last EDR Contact: 08/02/2010 Next Scheduled EDR Contact: 11/15/2010 Data Release Frequency: Semi-Annually

### INDIAN UST R5: Underground Storage Tanks on Indian Land

The Indian Underground Storage Tank (UST) database provides information about underground storage tanks on Indian land in EPA Region 5 (Michigan, Minnesota and Wisconsin and Tribal Nations).

Date of Government Version: 02/11/2010 Date Data Arrived at EDR: 02/11/2010 Date Made Active in Reports: 04/12/2010 Number of Days to Update: 60

Source: EPA Region 5 Telephone: 312-886-6136 Last EDR Contact: 08/02/2010 Next Scheduled EDR Contact: 11/15/2010 Data Release Frequency: Varies

FEMA UST: Underground Storage Tank Listing A listing of all FEMA owned underground storage tanks.

Date of Government Version: 01/01/2010 Date Data Arrived at EDR: 02/16/2010 Date Made Active in Reports: 04/12/2010 Number of Days to Update: 55

Source: FEMA Telephone: 202-646-5797 Last EDR Contact: 07/19/2010 Next Scheduled EDR Contact: 11/01/2010 Data Release Frequency: Varies

#### State and tribal institutional control / engineering control registries

#### AUL: Sites with Controls

Activity and use limitations include both engineering controls and institutional controls.

Date of Government Version: 05/17/2010 Date Data Arrived at EDR: 06/23/2010 Date Made Active in Reports: 06/29/2010 Number of Days to Update: 6

Source: Department of Natural Resources Telephone: 573-751-3176 Last EDR Contact: 06/23/2010 Next Scheduled EDR Contact: 10/04/2010 Data Release Frequency: Varies

#### State and tribal voluntary cleanup sites

INDIAN VCP R1: Voluntary Cleanup Priority Listing

A listing of voluntary cleanup priority sites located on Indian Land located in Region 1.

Date of Government Version: 04/02/2008	Source: EPA, Region 1
Date Data Arrived at EDR: 04/22/2008	Telephone: 617-918-1102
Date Made Active in Reports: 05/19/2008	Last EDR Contact: 07/08/2010
Number of Days to Update: 27	Next Scheduled EDR Contact: 10/18/2010
	Data Release Frequency: Varies

INDIAN VCP R7: Voluntary Cleanup Priority Lisitng

A listing of voluntary cleanup priority sites located on Indian Land located in Region 7.

Date of Government Version: 03/20/2008 Date Data Arrived at EDR: 04/22/2008 Date Made Active in Reports: 05/19/2008 Number of Days to Update: 27

Source: EPA, Region 7 Telephone: 913-551-7365 Last EDR Contact: 04/20/2009 Next Scheduled EDR Contact: 07/20/2009 Data Release Frequency: Varies

VCP: Sites Participating in the Voluntary Cleanup Program Sites participating in the Voluntary Cleanup Program.

Date of Government Version: 05/17/2010 Date Data Arrived at EDR: 06/23/2010 Date Made Active in Reports: 06/29/2010 Number of Days to Update: 6 Source: Department of Natural Resources Telephone: 573-526-8913 Last EDR Contact: 06/23/2010 Next Scheduled EDR Contact: 10/04/2010 Data Release Frequency: Semi-Annually

#### State and tribal Brownfields sites

**BROWNFIELDS:** Brownfields Site List

Brownfields are sites where redevelopment and reuse is hampered by known or suspected contamination with hazardous substances. While many brownfield sites are minimally contaminated, potential environmental liability can be a problem for owners, operators, prospective buyers and financial institutions. Because of the large number of these sites, their economic impact especially in heavily industrial areas is substantial.

Date of Government Version: 05/17/2010 Date Data Arrived at EDR: 06/23/2010 Date Made Active in Reports: 06/29/2010 Number of Days to Update: 6 Source: Department of Natural Resources Telephone: 573-526-8913 Last EDR Contact: 06/23/2010 Next Scheduled EDR Contact: 10/04/2010 Data Release Frequency: Semi-Annually

#### ADDITIONAL ENVIRONMENTAL RECORDS

#### Local Brownfield lists

US BROWNFIELDS: A Listing of Brownfields Sites

Included in the listing are brownfields properties addresses by Cooperative Agreement Recipients and brownfields properties addressed by Targeted Brownfields Assessments. Targeted Brownfields Assessments-EPA's Targeted Brownfields Assessments (TBA) program is designed to help states, tribes, and municipalities--especially those without EPA Brownfields Assessment Demonstration Pilots--minimize the uncertainties of contamination often associated with brownfields. Under the TBA program, EPA provides funding and/or technical assistance for environmental assessments at brownfields sites throughout the country. Targeted Brownfields Assessments supplement and work with other efforts under EPA's Brownfields Initiative to promote cleanup and redevelopment of brownfields. Cooperative Agreement Recipients-States, political subdivisions, territories, and Indian tribes become Brownfields Cleanup Revolving Loan Fund (BCRLF) cooperative agreement recipients when they enter into BCRLF cooperative agreements with the U.S. EPA. EPA selects BCRLF cooperative agreement recipients based on a proposal and application process. BCRLF cooperative agreement recipients must use EPA funds provided through BCRLF cooperative agreement for specified brownfields-related cleanup activities.

Date of Government Version: 06/24/2010 Date Data Arrived at EDR: 06/25/2010 Date Made Active in Reports: 08/17/2010 Number of Days to Update: 53 Source: Environmental Protection Agency Telephone: 202-566-2777 Last EDR Contact: 06/25/2010 Next Scheduled EDR Contact: 10/11/2010 Data Release Frequency: Semi-Annually

#### Local Lists of Landfill / Solid Waste Disposal Sites

ODI: Open Dump Inventory

An open dump is defined as a disposal facility that does not comply with one or more of the Part 257 or Part 258 Subtitle D Criteria.

Date of Government Version: 06/30/1985 Date Data Arrived at EDR: 08/09/2004 Date Made Active in Reports: 09/17/2004 Number of Days to Update: 39 Source: Environmental Protection Agency Telephone: 800-424-9346 Last EDR Contact: 06/09/2004 Next Scheduled EDR Contact: N/A Data Release Frequency: No Update Planned

DEBRIS REGION 9: Torres Martinez Reservation Illegal Dump Site Locations

A listing of illegal dump sites location on the Torres Martinez Indian Reservation located in eastern Riverside County and northern Imperial County, California.

Date of Government Version: 01/12/2009	
Date Data Arrived at EDR: 05/07/2009	
Date Made Active in Reports: 09/21/2009	
Number of Days to Update: 137	

SWRCY: Solid Waste Recycling Facilities A listing of recycling center locations.

> Date of Government Version: 11/05/2009 Date Data Arrived at EDR: 12/23/2009 Date Made Active in Reports: 01/21/2010 Number of Days to Update: 29

Source: EPA, Region 9 Telephone: 415-947-4219 Last EDR Contact: 07/28/2010 Next Scheduled EDR Contact: 09/20/2010 Data Release Frequency: Varies

Source: Department of Natural Resources Telephone: 573-526-3944 Last EDR Contact: 09/07/2010 Next Scheduled EDR Contact: 12/20/2010 Data Release Frequency: Varies

HIST LF: Solid Waste Facility Database List

This database contains detailed information per site. It is no longer maintained by the Department of Natural Resources. For current information on solid waste facilities/landfills see the SWF/LF database.

Date of Government Version: 04/12/2005 Date Data Arrived at EDR: 07/19/2006 Date Made Active in Reports: 08/18/2006 Number of Days to Update: 30 Source: Department of Natural Resources Telephone: 573-751-5401 Last EDR Contact: 01/12/2009 Next Scheduled EDR Contact: 04/13/2009 Data Release Frequency: No Update Planned

INDIAN ODI: Report on the Status of Open Dumps on Indian Lands Location of open dumps on Indian land.

Date of Government Version: 12/31/1998 Date Data Arrived at EDR: 12/03/2007 Date Made Active in Reports: 01/24/2008 Number of Days to Update: 52 Source: Environmental Protection Agency Telephone: 703-308-8245 Last EDR Contact: 09/07/2010 Next Scheduled EDR Contact: 11/22/2010 Data Release Frequency: Varies

#### Local Lists of Hazardous waste / Contaminated Sites

US CDL: Clandestine Drug Labs

A listing of clandestine drug lab locations. The U.S. Department of Justice ("the Department") provides this web site as a public service. It contains addresses of some locations where law enforcement agencies reported they found chemicals or other items that indicated the presence of either clandestine drug laboratories or dumpsites. In most cases, the source of the entries is not the Department, and the Department has not verified the entry and does not guarantee its accuracy. Members of the public must verify the accuracy of all entries by, for example, contacting local law enforcement and local health departments.

Date of Government Version: 05/07/2010 Date Data Arrived at EDR: 06/18/2010 Date Made Active in Reports: 08/17/2010 Number of Days to Update: 60 Source: Drug Enforcement Administration Telephone: 202-307-1000 Last EDR Contact: 03/08/2010 Next Scheduled EDR Contact: 09/20/2010 Data Release Frequency: Quarterly

### DEL SHWS: Registry Sites Withdrawn or Deleted

A list of sites that were removed from the Registry or for which Registry action was suspended due to cleanup.

Date of Government Version: 07/08/2010 Date Data Arrived at EDR: 07/12/2010 Date Made Active in Reports: 08/17/2010 Number of Days to Update: 36

Source: Department of Natural Resources Telephone: 573-522-3710 Last EDR Contact: 09/07/2010 Next Scheduled EDR Contact: 12/20/2010 Data Release Frequency: Annually

### CDL: Environmental Emergency Response System

Incidents reported to the Department of Natural Resources where drug lab materials were involved.

Date of Government Version: 05/24/2010 Date Data Arrived at EDR: 06/23/2010 Date Made Active in Reports: 06/29/2010 Number of Days to Update: 6 Source: Department of Natural Resources Telephone: 573-751-3443 Last EDR Contact: 06/23/2010 Next Scheduled EDR Contact: 10/04/2010 Data Release Frequency: Varies

#### US HIST CDL: National Clandestine Laboratory Register

A listing of clandestine drug lab locations. The U.S. Department of Justice ("the Department") provides this web site as a public service. It contains addresses of some locations where law enforcement agencies reported they found chemicals or other items that indicated the presence of either clandestine drug laboratories or dumpsites. In most cases, the source of the entries is not the Department, and the Department has not verified the entry and does not guarantee its accuracy. Members of the public must verify the accuracy of all entries by, for example, contacting local law enforcement and local health departments.

Date of Government Version: 09/01/2007 Date Data Arrived at EDR: 11/19/2008 Date Made Active in Reports: 03/30/2009 Number of Days to Update: 131 Source: Drug Enforcement Administration Telephone: 202-307-1000 Last EDR Contact: 03/23/2009 Next Scheduled EDR Contact: 06/22/2009 Data Release Frequency: No Update Planned

#### Local Land Records

#### LIENS 2: CERCLA Lien Information

A Federal CERCLA ('Superfund') lien can exist by operation of law at any site or property at which EPA has spent Superfund monies. These monies are spent to investigate and address releases and threatened releases of contamination. CERCLIS provides information as to the identity of these sites and properties.

Date of Government Version: 05/06/2010 Date Data Arrived at EDR: 05/11/2010 Date Made Active in Reports: 08/09/2010 Number of Days to Update: 90 Source: Environmental Protection Agency Telephone: 202-564-6023 Last EDR Contact: 08/02/2010 Next Scheduled EDR Contact: 11/15/2010 Data Release Frequency: Varies

LUCIS: Land Use Control Information System

LUCIS contains records of land use control information pertaining to the former Navy Base Realignment and Closure properties.

Date of Government Version: 12/09/2005 Date Data Arrived at EDR: 12/11/2006 Date Made Active in Reports: 01/11/2007 Number of Days to Update: 31 Source: Department of the Navy Telephone: 843-820-7326 Last EDR Contact: 09/08/2010 Next Scheduled EDR Contact: 12/06/2010 Data Release Frequency: Varies

#### **Records of Emergency Release Reports**

HMIRS: Hazardous Materials Information Reporting System

Hazardous Materials Incident Report System. HMIRS contains hazardous material spill incidents reported to DOT.

Date of Government Version: 04/06/2010	
Date Data Arrived at EDR: 04/07/2010	
Date Made Active in Reports: 05/27/2010	
Number of Days to Update: 50	

Source: U.S. Department of Transportation Telephone: 202-366-4555 Last EDR Contact: 07/09/2010 Next Scheduled EDR Contact: 10/18/2010 Data Release Frequency: Annually

SPILLS: Environmental Response Tracking Database

Releases of hazardous substances reported to the department's Environmental Emergency Response (EER) section.

Date of Government Version: 05/24/2010 Date Data Arrived at EDR: 06/23/2010 Date Made Active in Reports: 06/29/2010 Number of Days to Update: 6 Source: Department of Natural Resources Telephone: 573-526-3349 Last EDR Contact: 06/23/2010 Next Scheduled EDR Contact: 10/04/2010 Data Release Frequency: Semi-Annually

### Other Ascertainable Records

#### RCRA-NonGen: RCRA - Non Generators

RCRAInfo is EPA's comprehensive information system, providing access to data supporting the Resource Conservation and Recovery Act (RCRA) of 1976 and the Hazardous and Solid Waste Amendments (HSWA) of 1984. The database includes selective information on sites which generate, transport, store, treat and/or dispose of hazardous waste as defined by the Resource Conservation and Recovery Act (RCRA). Non-Generators do not presently generate hazardous waste.

Date of Government Version: 02/17/2010	Source: Environmental Protection Agency
Date Data Arrived at EDR: 02/19/2010	Telephone: 913-551-7003
Date Made Active in Reports: 05/17/2010	Last EDR Contact: 08/19/2010
Number of Days to Update: 87	Next Scheduled EDR Contact: 10/18/2010
	Data Release Frequency: Varies

DOT OPS: Incident and Accident Data

Department of Transporation, Office of Pipeline Safety Incident and Accident data.

Date of Government Version: 01/12/2010	Source: Department of Transporation, Office of Pipeline Safety
Date Data Arrived at EDR: 02/09/2010	Telephone: 202-366-4595
Date Made Active in Reports: 04/12/2010	Last EDR Contact: 08/11/2010
Number of Days to Update: 62	Next Scheduled EDR Contact: 11/22/2010
	Data Release Frequency: Varies

#### DOD: Department of Defense Sites

This data set consists of federally owned or administered lands, administered by the Department of Defense, that have any area equal to or greater than 640 acres of the United States, Puerto Rico, and the U.S. Virgin Islands.

Date of Government Version: 12/31/2005 Date Data Arrived at EDR: 11/10/2006 Date Made Active in Reports: 01/11/2007 Number of Days to Update: 62 Source: USGS Telephone: 703-692-8801 Last EDR Contact: 07/22/2010 Next Scheduled EDR Contact: 11/01/2010 Data Release Frequency: Semi-Annually

#### FUDS: Formerly Used Defense Sites

The listing includes locations of Formerly Used Defense Sites properties where the US Army Corps of Engineers is actively working or will take necessary cleanup actions.

Date of Government Version: 12/31/2008 Date Data Arrived at EDR: 09/30/2009 Date Made Active in Reports: 12/01/2009 Number of Days to Update: 62 Source: U.S. Army Corps of Engineers Telephone: 202-528-4285 Last EDR Contact: 09/14/2010 Next Scheduled EDR Contact: 12/27/2010 Data Release Frequency: Varies

#### CONSENT: Superfund (CERCLA) Consent Decrees

Major legal settlements that establish responsibility and standards for cleanup at NPL (Superfund) sites. Released periodically by United States District Courts after settlement by parties to litigation matters.

Date of Government Version: 04/11/2010	Source: Department of Justice, Consent Decree Library
Date Data Arrived at EDR: 04/19/2010	Telephone: Varies
Date Made Active in Reports: 05/17/2010	Last EDR Contact: 07/08/2010
Number of Days to Update: 28	Next Scheduled EDR Contact: 10/18/2010
	Data Release Frequency: Varies

### ROD: Records Of Decision

Number of Days to Update: 25

Record of Decision. ROD documents mandate a permanent remedy at an NPL (Superfund) site containing technical and health information to aid in the cleanup.

	and health information to ald in the cleanup.	
	Date of Government Version: 06/01/2010 Date Data Arrived at EDR: 06/16/2010 Date Made Active in Reports: 08/17/2010 Number of Days to Update: 62	Source: EPA Telephone: 703-416-0223 Last EDR Contact: 09/15/2010 Next Scheduled EDR Contact: 12/27/2010 Data Release Frequency: Annually
UM	shut down, large piles of the sand-like material the ore. Levels of human exposure to radioact	for federal government use in national defense programs. When the mills (mill tailings) remain after uranium has been extracted from tive materials from the piles are low; however, in some cases tailings e potential health hazards of the tailings were recognized.
	Date of Government Version: 01/05/2009 Date Data Arrived at EDR: 05/07/2009 Date Made Active in Reports: 05/08/2009 Number of Days to Update: 1	Source: Department of Energy Telephone: 505-845-0011 Last EDR Contact: 09/01/2010 Next Scheduled EDR Contact: 12/13/2010 Data Release Frequency: Varies
MIN	ES: Mines Master Index File Contains all mine identification numbers issued violation information.	d for mines active or opened since 1971. The data also includes
	Date of Government Version: 05/07/2010 Date Data Arrived at EDR: 06/09/2010 Date Made Active in Reports: 08/30/2010 Number of Days to Update: 82	Source: Department of Labor, Mine Safety and Health Administration Telephone: 303-231-5959 Last EDR Contact: 09/09/2010 Next Scheduled EDR Contact: 12/20/2010 Data Release Frequency: Semi-Annually
TRI	S: Toxic Chemical Release Inventory System Toxic Release Inventory System. TRIS identifier land in reportable quantities under SARA Title	es facilities which release toxic chemicals to the air, water and III Section 313.
	Date of Government Version: 12/31/2008 Date Data Arrived at EDR: 01/13/2010 Date Made Active in Reports: 02/18/2010 Number of Days to Update: 36	Source: EPA Telephone: 202-566-0250 Last EDR Contact: 09/01/2010 Next Scheduled EDR Contact: 12/13/2010 Data Release Frequency: Annually
TSC		manufacturers and importers of chemical substances included on the cludes data on the production volume of these substances by plant
	Date of Government Version: 12/31/2002 Date Data Arrived at EDR: 04/14/2006 Date Made Active in Reports: 05/30/2006 Number of Days to Update: 46	Source: EPA Telephone: 202-260-5521 Last EDR Contact: 07/07/2010 Next Scheduled EDR Contact: 10/11/2010 Data Release Frequency: Every 4 Years
FTT	FTTS tracks administrative cases and pesticide	deral Insecticide, Fungicide, & Rodenticide Act)/TSCA (Toxic Substances Control Act) e enforcement actions and compliance activities related to FIFRA, Community Right-to-Know Act). To maintain currency, EDR contacts the
	Date of Government Version: 04/09/2009 Date Data Arrived at EDR: 04/16/2009 Date Made Active in Reports: 05/11/2009 Number of Days to Lindate: 25	Source: EPA/Office of Prevention, Pesticides and Toxic Substances Telephone: 202-566-1667 Last EDR Contact: 08/30/2010 Next Scheduled EDR Contact: 12/13/2010

Next Scheduled EDR Contact: 12/13/2010

Data Release Frequency: Quarterly

FTTS INSP: FIFRA/ TSCA Tracking System - FIFRA (Federal Insecticide, Fungicide, & Rodenticide Act)/TSCA (Toxic Substances Control Act) A listing of FIFRA/TSCA Tracking System (FTTS) inspections and enforcements.

Date of Government Version: 04/09/2009 Date Data Arrived at EDR: 04/16/2009 Date Made Active in Reports: 05/11/2009 Number of Days to Update: 25 Source: EPA Telephone: 202-566-1667 Last EDR Contact: 08/30/2010 Next Scheduled EDR Contact: 12/13/2010 Data Release Frequency: Quarterly

#### HIST FTTS: FIFRA/TSCA Tracking System Administrative Case Listing

A complete administrative case listing from the FIFRA/TSCA Tracking System (FTTS) for all ten EPA regions. The information was obtained from the National Compliance Database (NCDB). NCDB supports the implementation of FIFRA (Federal Insecticide, Fungicide, and Rodenticide Act) and TSCA (Toxic Substances Control Act). Some EPA regions are now closing out records. Because of that, and the fact that some EPA regions are not providing EPA Headquarters with updated records, it was decided to create a HIST FTTS database. It included records that may not be included in the newer FTTS database updates. This database is no longer updated.

Date of Government Version: 10/19/2006 Date Data Arrived at EDR: 03/01/2007 Date Made Active in Reports: 04/10/2007 Number of Days to Update: 40 Source: Environmental Protection Agency Telephone: 202-564-2501 Last EDR Contact: 12/17/2007 Next Scheduled EDR Contact: 03/17/2008 Data Release Frequency: No Update Planned

#### HIST FTTS INSP: FIFRA/TSCA Tracking System Inspection & Enforcement Case Listing

A complete inspection and enforcement case listing from the FIFRA/TSCA Tracking System (FTTS) for all ten EPA regions. The information was obtained from the National Compliance Database (NCDB). NCDB supports the implementation of FIFRA (Federal Insecticide, Fungicide, and Rodenticide Act) and TSCA (Toxic Substances Control Act). Some EPA regions are now closing out records. Because of that, and the fact that some EPA regions are not providing EPA Headquarters with updated records, it was decided to create a HIST FTTS database. It included records that may not be included in the newer FTTS database updates. This database is no longer updated.

Date of Government Version: 10/19/2006 Date Data Arrived at EDR: 03/01/2007 Date Made Active in Reports: 04/10/2007 Number of Days to Update: 40 Source: Environmental Protection Agency Telephone: 202-564-2501 Last EDR Contact: 12/17/2008 Next Scheduled EDR Contact: 03/17/2008 Data Release Frequency: No Update Planned

#### SSTS: Section 7 Tracking Systems

Section 7 of the Federal Insecticide, Fungicide and Rodenticide Act, as amended (92 Stat. 829) requires all registered pesticide-producing establishments to submit a report to the Environmental Protection Agency by March 1st each year. Each establishment must report the types and amounts of pesticides, active ingredients and devices being produced, and those having been produced and sold or distributed in the past year.

Date of Government Version: 12/31/2008Source: EPADate Data Arrived at EDR: 01/06/2010Telephone: 2Date Made Active in Reports: 02/10/2010Last EDR CorNumber of Days to Update: 35Next Schedule

Source: EPA Telephone: 202-564-4203 Last EDR Contact: 08/16/2010 Next Scheduled EDR Contact: 11/15/2010 Data Release Frequency: Annually

### ICIS: Integrated Compliance Information System

The Integrated Compliance Information System (ICIS) supports the information needs of the national enforcement and compliance program as well as the unique needs of the National Pollutant Discharge Elimination System (NPDES) program.

Date of Government Version: 04/24/2010 Date Data Arrived at EDR: 04/29/2010 Date Made Active in Reports: 05/17/2010 Number of Days to Update: 18 Source: Environmental Protection Agency Telephone: 202-564-5088 Last EDR Contact: 06/25/2010 Next Scheduled EDR Contact: 10/11/2010 Data Release Frequency: Quarterly

#### PADS: PCB Activity Database System

PCB Activity Database. PADS Identifies generators, transporters, commercial storers and/or brokers and disposers of PCB's who are required to notify the EPA of such activities.

Date of Government Version: 02/01/2010 Date Data Arrived at EDR: 04/22/2010 Date Made Active in Reports: 08/09/2010 Number of Days to Update: 109	Source: EPA Telephone: 202-566-0500 Last EDR Contact: 07/30/2010 Next Scheduled EDR Contact: 11/01/2010 Data Release Frequency: Annually
, , ,	y Commission and contains a list of approximately 8,100 sites which h are subject to NRC licensing requirements. To maintain currency,
Date of Government Version: 03/18/2010 Date Data Arrived at EDR: 04/06/2010 Date Made Active in Reports: 05/27/2010 Number of Days to Update: 51	Source: Nuclear Regulatory Commission Telephone: 301-415-7169 Last EDR Contact: 09/13/2010 Next Scheduled EDR Contact: 12/27/2010 Data Release Frequency: Quarterly
RADINFO: Radiation Information Database The Radiation Information Database (RADINFO) contains information about facilities that are regulated by U.S.	

The Radiation Information Database (RADINFO) contains information about facilities that are regulated by U.S. Environmental Protection Agency (EPA) regulations for radiation and radioactivity.

Date of Government Version: 07/13/2010	Source: Environmental Protection Agency
Date Data Arrived at EDR: 07/14/2010	Telephone: 202-343-9775
Date Made Active in Reports: 08/09/2010	Last EDR Contact: 07/14/2010
Number of Days to Update: 26	Next Scheduled EDR Contact: 10/25/2010
	Data Release Frequency: Quarterly

#### FINDS: Facility Index System/Facility Registry System

Facility Index System. FINDS contains both facility information and 'pointers' to other sources that contain more detail. EDR includes the following FINDS databases in this report: PCS (Permit Compliance System), AIRS (Aerometric Information Retrieval System), DOCKET (Enforcement Docket used to manage and track information on civil judicial enforcement cases for all environmental statutes), FURS (Federal Underground Injection Control), C-DOCKET (Criminal Docket System used to track criminal enforcement actions for all environmental statutes), FFIS (Federal Facilities Information System), STATE (State Environmental Laws and Statutes), and PADS (PCB Activity Data System).

Date of Government Version: 04/14/2010	Source: EPA
Date Data Arrived at EDR: 04/16/2010	Telephone: (913) 551-7003
Date Made Active in Reports: 05/27/2010	Last EDR Contact: 09/15/2010
Number of Days to Update: 41	Next Scheduled EDR Contact: 12/27/2010
	Data Release Frequency: Quarterly

#### RAATS: RCRA Administrative Action Tracking System

RCRA Administration Action Tracking System. RAATS contains records based on enforcement actions issued under RCRA pertaining to major violators and includes administrative and civil actions brought by the EPA. For administration actions after September 30, 1995, data entry in the RAATS database was discontinued. EPA will retain a copy of the database for historical records. It was necessary to terminate RAATS because a decrease in agency resources made it impossible to continue to update the information contained in the database.

Date of Government Version: 04/17/1995
Date Data Arrived at EDR: 07/03/1995
Date Made Active in Reports: 08/07/1995
Number of Days to Update: 35

Source: EPA Telephone: 202-564-4104 Last EDR Contact: 06/02/2008 Next Scheduled EDR Contact: 09/01/2008 Data Release Frequency: No Update Planned

#### BRS: Biennial Reporting System

The Biennial Reporting System is a national system administered by the EPA that collects data on the generation and management of hazardous waste. BRS captures detailed data from two groups: Large Quantity Generators (LQG) and Treatment, Storage, and Disposal Facilities.

Date of Government Version: 12/31/2007	
Date Data Arrived at EDR: 02/25/2010	
Date Made Active in Reports: 05/12/2010	
Number of Days to Update: 76	

Source: EPA/NTIS Telephone: 800-424-9346 Last EDR Contact: 08/24/2010 Next Scheduled EDR Contact: 12/06/2010 Data Release Frequency: Biennially

UIC: Underground Injection Wells Database

A listing of underground injection well locations. The UIC Program is responsible for regulating the construction, operation, permitting, and closure of injection wells that place fluids underground for storage or disposal.

Date of Government Version: 08/05/2010
Date Data Arrived at EDR: 08/06/2010
Date Made Active in Reports: 08/12/2010
Number of Days to Update: 6

Source: Department of Natural Resources Telephone: 573-368-2183 Last EDR Contact: 08/02/2010 Next Scheduled EDR Contact: 11/15/2010 Data Release Frequency: Varies

DRYCLEANERS: Drycleaners in Missouri Listing

A listing of drycleaner facilities that are potentially eligible for reimbursement of department approved cleanup costs under the Drycleaning Environmental Response Trust Fund.

Date of Government Version: 06/24/2010	Source: Department of Natural Resources
Date Data Arrived at EDR: 06/24/2010	Telephone: 573-526-8913
Date Made Active in Reports: 08/17/2010	Last EDR Contact: 06/21/2010
Number of Days to Update: 54	Next Scheduled EDR Contact: 10/04/2010
	Data Release Frequency: Varies

RRC: Certified Hazardous Waste Resource Recovery Facilities

Facilities that take hazardous waste material, either from on-site or off-site, and make it re-usable.

Date of Government Version: 06/11/2010 Date Data Arrived at EDR: 06/24/2010 Date Made Active in Reports: 08/17/2010 Number of Days to Update: 54 Source: Department of Natural Resources Telephone: 573-751-3176 Last EDR Contact: 09/14/2010 Next Scheduled EDR Contact: 12/06/2010 Data Release Frequency: Semi-Annually

NPDES: Permitted Facility Listing

A listing of permitted facilities from the Water Pollution Branch.

Date of Government Version: 10/13/2009	Source: Department of Natural Resources
Date Data Arrived at EDR: 10/15/2009	Telephone: 573-751-7023
Date Made Active in Reports: 10/23/2009	Last EDR Contact: 09/02/2010
Number of Days to Update: 8	Next Scheduled EDR Contact: 10/25/2010
	Data Release Frequency: Varies

#### AIRS: Permit Facility Listing

A listing of Air Pollution Control Program permits.

Date of Government Version: 06/21/2010	
Date Data Arrived at EDR: 06/22/2010	
Date Made Active in Reports: 08/17/2010	
Number of Days to Update: 56	

Source: Department of Natural Resources Telephone: 573-751-4817 Last EDR Contact: 06/21/2010 Next Scheduled EDR Contact: 10/04/2010 Data Release Frequency: Varies

#### INDIAN RESERV: Indian Reservations

This map layer portrays Indian administered lands of the United States that have any area equal to or greater than 640 acres.

Date of Government Version: 12/31/2005	Source: USGS
Date Data Arrived at EDR: 12/08/2006	Telephone: 202-208-3710
Date Made Active in Reports: 01/11/2007	Last EDR Contact: 07/22/2010
Number of Days to Update: 34	Next Scheduled EDR Contact: 11/01/2010
	Data Release Frequency: Semi-Annually

#### SCRD DRYCLEANERS: State Coalition for Remediation of Drycleaners Listing

The State Coalition for Remediation of Drycleaners was established in 1998, with support from the U.S. EPA Office of Superfund Remediation and Technology Innovation. It is comprised of representatives of states with established drycleaner remediation programs. Currently the member states are Alabama, Connecticut, Florida, Illinois, Kansas, Minnesota, Missouri, North Carolina, Oregon, South Carolina, Tennessee, Texas, and Wisconsin.

Date of Government Version: 05/12/2010	Source: Environmental Protection Agency
Date Data Arrived at EDR: 05/13/2010	Telephone: 615-532-8599
Date Made Active in Reports: 08/17/2010	Last EDR Contact: 08/23/2010
Number of Days to Update: 96	Next Scheduled EDR Contact: 11/08/2010
	Data Release Frequency: Varies

PCB TRANSFORMER: PCB Transformer Registration Database

The database of PCB transformer registrations that includes all PCB registration submittals.

Date of Government Version: 01/01/2008	Source: Environ
Date Data Arrived at EDR: 02/18/2009	Telephone: 202
Date Made Active in Reports: 05/29/2009	Last EDR Conta
Number of Days to Update: 100	Next Scheduled
	Data Dalaasa Er

nmental Protection Agency 2-566-0517 act: 08/10/2010 EDR Contact: 11/15/2010 Data Release Frequency: Varies

COAL ASH EPA: Coal Combustion Residues Surface Impoundments List

A listing of coal combustion residues surface impoundments with high hazard potential ratings.

Date of Government Version: 11/09/2009
Date Data Arrived at EDR: 12/18/2009
Date Made Active in Reports: 02/10/2010
Number of Days to Update: 54

Source: Environmental Protection Agency Telephone: N/A Last EDR Contact: 09/15/2010 Next Scheduled EDR Contact: 12/27/2010 Data Release Frequency: Varies

# COAL ASH DOE: Sleam-Electric Plan Operation Data

A listing of power plants that store ash in surface ponds.

Date of Government Version: 12/31/2005	Sourc
Date Data Arrived at EDR: 08/07/2009	Telep
Date Made Active in Reports: 10/22/2009	Last E
Number of Days to Update: 76	Next

ce: Department of Energy phone: 202-586-8719 EDR Contact: 07/21/2010 Scheduled EDR Contact: 11/01/2010 Data Release Frequency: Varies

FINANCIAL ASSURANCE: Financial Assurance Information Listing Financial Assurance information.

Date of Government Version: 06/14/2010	Source: Department of Natural Resources
Date Data Arrived at EDR: 06/16/2010	Telephone: 573-751-3553
Date Made Active in Reports: 06/29/2010	Last EDR Contact: 09/13/2010
Number of Days to Update: 13	Next Scheduled EDR Contact: 12/27/2010
	Data Release Frequency: Varies

### FINANCIAL ASSURANCE 2: Financial Assurance Information Listing

Financial assurance information for solid waste facilities. Financial assurance is intended to ensure that resources are available to pay for the cost of closure, post-closure care, and corrective measures if the owner or operator of a regulated facility is unable or unwilling to pay

Date of Government Version: 05/12/2010 Date Data Arrived at EDR: 06/15/2010 Date Made Active in Reports: 06/29/2010 Number of Days to Update: 14

Source: Department of Natural Resources Telephone: 573-751-5401 Last EDR Contact: 09/15/2010 Next Scheduled EDR Contact: 12/27/2010 Data Release Frequency: Varies

# COAL ASH: Coal Ash Disposal Sites

A listing of power plants with coal ash ponds.

Date of Government Version: 05/13/2010 Date Data Arrived at EDR: 06/03/2010 Date Made Active in Reports: 06/29/2010 Number of Days to Update: 26 Source: Department of Natural Resources Telephone: 573-526-1825 Last EDR Contact: 07/12/2010 Next Scheduled EDR Contact: 10/25/2010 Data Release Frequency: Varies

### FEDLAND: Federal and Indian Lands

Federally and Indian administrated lands of the United States. Lands included are administrated by: Army Corps of Engineers, Bureau of Reclamation, National Wild and Scenic River, National Wildlife Refuge, Public Domain Land, Wilderness, Wilderness Study Area, Wildlife Management Area, Bureau of Indian Affairs, Bureau of Land Management, Department of Justice, Forest Service, Fish and Wildlife Service, National Park Service.

Date of Government Version: 12/31/2005 Date Data Arrived at EDR: 02/06/2006 Date Made Active in Reports: 01/11/2007 Number of Days to Update: 339 Source: U.S. Geological Survey Telephone: 888-275-8747 Last EDR Contact: 07/22/2010 Next Scheduled EDR Contact: 11/01/2010 Data Release Frequency: N/A

#### EDR PROPRIETARY RECORDS

#### EDR Proprietary Records

Manufactured Gas Plants: EDR Proprietary Manufactured Gas Plants

The EDR Proprietary Manufactured Gas Plant Database includes records of coal gas plants (manufactured gas plants) compiled by EDR's researchers. Manufactured gas sites were used in the United States from the 1800's to 1950's to produce a gas that could be distributed and used as fuel. These plants used whale oil, rosin, coal, or a mixture of coal, oil, and water that also produced a significant amount of waste. Many of the byproducts of the gas production, such as coal tar (oily waste containing volatile and non-volatile chemicals), sludges, oils and other compounds are potentially hazardous to human health and the environment. The byproduct from this process was frequently disposed of directly at the plant site and can remain or spread slowly, serving as a continuous source of soil and groundwater contamination.

Date of Government Version: N/A Date Data Arrived at EDR: N/A Date Made Active in Reports: N/A Number of Days to Update: N/A Source: EDR, Inc. Telephone: N/A Last EDR Contact: N/A Next Scheduled EDR Contact: N/A Data Release Frequency: No Update Planned

#### **OTHER DATABASE(S)**

Depending on the geographic area covered by this report, the data provided in these specialty databases may or may not be complete. For example, the existence of wetlands information data in a specific report does not mean that all wetlands in the area covered by the report are included. Moreover, the absence of any reported wetlands information does not necessarily mean that wetlands do not exist in the area covered by the report.

CT MANIFEST: Hazardous Waste Manifest Data

Facility and manifest data. Manifest is a document that lists and tracks hazardous waste from the generator through transporters to a tsd facility.

Date of Government Version: 12/31/2007 Date Data Arrived at EDR: 08/26/2009 Date Made Active in Reports: 09/11/2009 Number of Days to Update: 16 Source: Department of Environmental Protection Telephone: 860-424-3375 Last EDR Contact: 08/25/2010 Next Scheduled EDR Contact: 12/06/2010 Data Release Frequency: Annually

#### NY MANIFEST: Facility and Manifest Data

Manifest is a document that lists and tracks hazardous waste from the generator through transporters to a TSD facility.

Date of Government Version: 04/30/2010 Date Data Arrived at EDR: 05/13/2010 Date Made Active in Reports: 06/21/2010 Number of Days to Update: 39

PA MANIFEST: Manifest Information Hazardous waste manifest information.

> Date of Government Version: 12/31/2008 Date Data Arrived at EDR: 12/01/2009 Date Made Active in Reports: 12/14/2009 Number of Days to Update: 13

RI MANIFEST: Manifest information Hazardous waste manifest information

> Date of Government Version: 12/31/2009 Date Data Arrived at EDR: 07/19/2010 Date Made Active in Reports: 08/26/2010 Number of Days to Update: 38

WI MANIFEST: Manifest Information Hazardous waste manifest information.

> Date of Government Version: 12/31/2009 Date Data Arrived at EDR: 07/06/2010 Date Made Active in Reports: 07/26/2010 Number of Days to Update: 20

Source: Department of Environmental Conservation Telephone: 518-402-8651 Last EDR Contact: 08/11/2010 Next Scheduled EDR Contact: 11/22/2010 Data Release Frequency: Annually

Source: Department of Environmental Protection Telephone: 717-783-8990 Last EDR Contact: 08/23/2010 Next Scheduled EDR Contact: 12/06/2010 Data Release Frequency: Annually

Source: Department of Environmental Management Telephone: 401-222-2797 Last EDR Contact: 08/30/2010 Next Scheduled EDR Contact: 12/13/2010 Data Release Frequency: Annually

Source: Department of Natural Resources Telephone: N/A Last EDR Contact: 06/21/2010 Next Scheduled EDR Contact: 10/04/2010 Data Release Frequency: Annually

Oil/Gas Pipelines: This data was obtained by EDR from the USGS in 1994. It is referred to by USGS as GeoData Digital Line Graphs from 1:100,000-Scale Maps. It was extracted from the transportation category including some oil, but primarily gas pipelines.

Electric Power Transmission Line Data
 Source: Rextag Strategies Corp.
 Telephone: (281) 769-2247
 U.S. Electric Transmission and Power Plants Systems Digital GIS Data

Sensitive Receptors: There are individuals deemed sensitive receptors due to their fragile immune systems and special sensitivity to environmental discharges. These sensitive receptors typically include the elderly, the sick, and children. While the location of all sensitive receptors cannot be determined, EDR indicates those buildings and facilities - schools, daycares, hospitals, medical centers, and nursing homes - where individuals who are sensitive receptors are likely to be located.

AHA Hospitals: Source: American Hospital Association, Inc. Telephone: 312-280-5991 The database includes a listing of hospitals based on the American Hospital Association's annual survey of hospitals. Medical Centers: Provider of Services Listing Source: Centers for Medicare & Medicaid Services Telephone: 410-786-3000 A listing of hospitals with Medicare provider number, produced by Centers of Medicare & Medicaid Services, a federal agency within the U.S. Department of Health and Human Services. Nursing Homes Source: National Institutes of Health Telephone: 301-594-6248 Information on Medicare and Medicaid certified nursing homes in the United States.

Public Schools
Source: National Center for Education Statistics
Telephone: 202-502-7300
The National Center for Education Statistics' primary database on elementary
and secondary public education in the United States. It is a comprehensive, annual, national statistical
database of all public elementary and secondary schools and school districts, which contains data that are
comparable across all states.
Private Schools
Source: National Center for Education Statistics' primary database on private school locations in the United States.
Daycare Centers: Licensed Child Care Facilities
Source: Department of Health & Senior Services
Telephone: 573-751-2450

Flood Zone Data: This data, available in select counties across the country, was obtained by EDR in 2003 & 2009 from the Federal Emergency Management Agency (FEMA). Data depicts 100-year and 500-year flood zones as defined by FEMA.

NWI: National Wetlands Inventory. This data, available in select counties across the country, was obtained by EDR in 2002 and 2005 from the U.S. Fish and Wildlife Service.

Scanned Digital USGS 7.5' Topographic Map (DRG)

Source: United States Geologic Survey

A digital raster graphic (DRG) is a scanned image of a U.S. Geological Survey topographic map. The map images are made by scanning published paper maps on high-resolution scanners. The raster image is georeferenced and fit to the Universal Transverse Mercator (UTM) projection.

#### STREET AND ADDRESS INFORMATION

© 2010 Tele Atlas North America, Inc. All rights reserved. This material is proprietary and the subject of copyright protection and other intellectual property rights owned by or licensed to Tele Atlas North America, Inc. The use of this material is subject to the terms of a license agreement. You will be held liable for any unauthorized copying or disclosure of this material.

# **GEOCHECK ®- PHYSICAL SETTING SOURCE ADDENDUM**

### TARGET PROPERTY ADDRESS

WESTPORT HIGH 315 E. 39TH STREET KANSAS CITY, MO 64111

# TARGET PROPERTY COORDINATES

Latitude (North):	39.05550 - 39° 3' 19.8"
Longitude (West):	94.5816 - 94° 34' 53.7"
Universal Tranverse Mercator:	Zone 15
UTM X (Meters):	363146.4
UTM Y (Meters):	4323917.5
Elevation:	917 ft. above sea level

#### USGS TOPOGRAPHIC MAP

Target Property Map:	39094-A5 KANSAS CITY, MO
Most Recent Revision:	1996

EDR's GeoCheck Physical Setting Source Addendum is provided to assist the environmental professional in forming an opinion about the impact of potential contaminant migration.

Assessment of the impact of contaminant migration generally has two principle investigative components:

- 1. Groundwater flow direction, and
- 2. Groundwater flow velocity.

Groundwater flow direction may be impacted by surface topography, hydrology, hydrogeology, characteristics of the soil, and nearby wells. Groundwater flow velocity is generally impacted by the nature of the geologic strata.

### **GROUNDWATER FLOW DIRECTION INFORMATION**

Groundwater flow direction for a particular site is best determined by a qualified environmental professional using site-specific well data. If such data is not reasonably ascertainable, it may be necessary to rely on other sources of information, such as surface topographic information, hydrologic information, hydrogeologic data collected on nearby properties, and regional groundwater flow information (from deep aquifers).

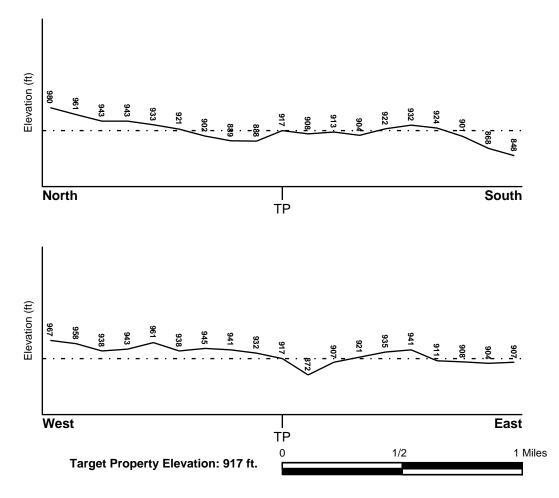
### **TOPOGRAPHIC INFORMATION**

Surface topography may be indicative of the direction of surficial groundwater flow. This information can be used to assist the environmental professional in forming an opinion about the impact of nearby contaminated properties or, should contamination exist on the target property, what downgradient sites might be impacted.

#### TARGET PROPERTY TOPOGRAPHY

General Topographic Gradient: General NE

### SURROUNDING TOPOGRAPHY: ELEVATION PROFILES



Source: Topography has been determined from the USGS 7.5' Digital Elevation Model and should be evaluated on a relative (not an absolute) basis. Relative elevation information between sites of close proximity should be field verified.

### HYDROLOGIC INFORMATION

Surface water can act as a hydrologic barrier to groundwater flow. Such hydrologic information can be used to assist the environmental professional in forming an opinion about the impact of nearby contaminated properties or, should contamination exist on the target property, what downgradient sites might be impacted.

Refer to the Physical Setting Source Map following this summary for hydrologic information (major waterways and bodies of water).

#### FEMA FLOOD ZONE

Target Property County JACKSON, MO	FEMA Flood <u>Electronic Data</u> YES - refer to the Overview Map and Detail Map
Flood Plain Panel at Target Property:	29095C - FEMA DFIRM Flood data
Additional Panels in search area:	Not Reported
NATIONAL WETLAND INVENTORY	NWI Electronic
NWI Quad at Target Property KANSAS CITY	<u>Data Coverage</u> YES - refer to the Overview Map and Detail Map

### HYDROGEOLOGIC INFORMATION

Hydrogeologic information obtained by installation of wells on a specific site can often be an indicator of groundwater flow direction in the immediate area. Such hydrogeologic information can be used to assist the environmental professional in forming an opinion about the impact of nearby contaminated properties or, should contamination exist on the target property, what downgradient sites might be impacted.

### **AQUIFLOW**®

Search Radius: 1.000 Mile.

EDR has developed the AQUIFLOW Information System to provide data on the general direction of groundwater flow at specific points. EDR has reviewed reports submitted by environmental professionals to regulatory authorities at select sites and has extracted the date of the report, groundwater flow direction as determined hydrogeologically, and the depth to water table.

MAP ID Not Reported LOCATION FROM TP GENERAL DIRECTION GROUNDWATER FLOW

## **GROUNDWATER FLOW VELOCITY INFORMATION**

Groundwater flow velocity information for a particular site is best determined by a qualified environmental professional using site specific geologic and soil strata data. If such data are not reasonably ascertainable, it may be necessary to rely on other sources of information, including geologic age identification, rock stratigraphic unit and soil characteristics data collected on nearby properties and regional soil information. In general, contaminant plumes move more quickly through sandy-gravelly types of soils than silty-clayey types of soils.

### **GEOLOGIC INFORMATION IN GENERAL AREA OF TARGET PROPERTY**

Geologic information can be used by the environmental professional in forming an opinion about the relative speed at which contaminant migration may be occurring.

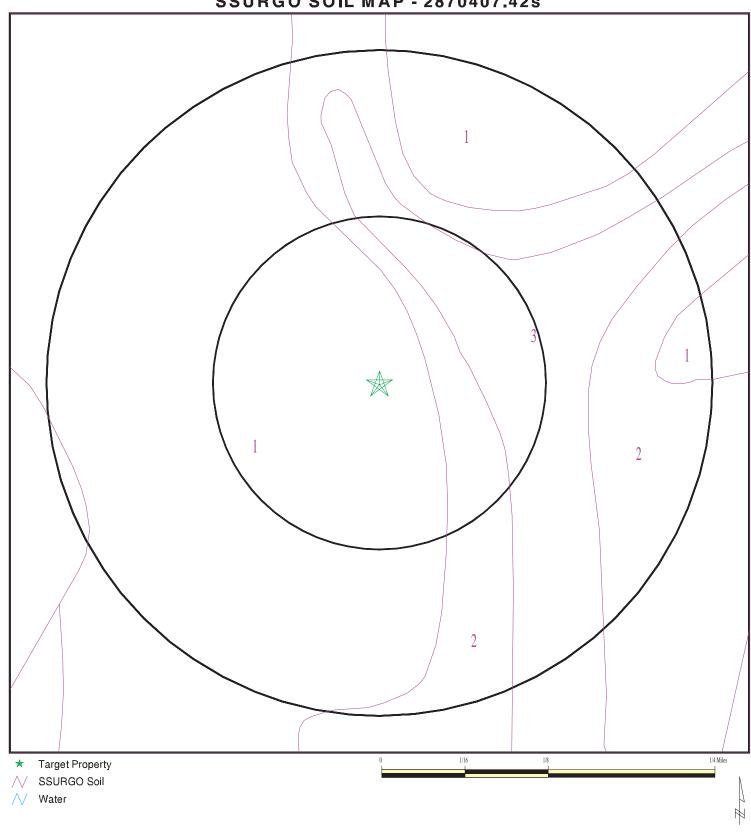
#### **ROCK STRATIGRAPHIC UNIT**

#### **GEOLOGIC AGE IDENTIFICATION**

Era:	Paleozoic	Category:	Stratifed Sequence
System:	Pennsylvanian		
Series:	Missourian Series		
Code:	PP3 (decoded above as Era, System & Se	eries)	

Geologic Age and Rock Stratigraphic Unit Source: P.G. Schruben, R.E. Arndt and W.J. Bawiec, Geology of the Conterminous U.S. at 1:2,500,000 Scale - a digital representation of the 1974 P.B. King and H.M. Beikman Map, USGS Digital Data Series DDS - 11 (1994).

SSURGO SOIL MAP - 2870407.42s



ADDRESS:	315 Ė. 39th Štreet Kansas City MO 64111	CONTACT: INQUIRY #: DATE:	Family ECS, Inc. Mike Dustman 2870407.42s September 15, 2010 4:
		Copyrigh	t © 2010 EDR, Inc. © 2010 Tele Atlas Rel.

## DOMINANT SOIL COMPOSITION IN GENERAL AREA OF TARGET PROPERTY

The U.S. Department of Agriculture's (USDA) Soil Conservation Service (SCS) leads the National Cooperative Soil Survey (NCSS) and is responsible for collecting, storing, maintaining and distributing soil survey information for privately owned lands in the United States. A soil map in a soil survey is a representation of soil patterns in a landscape. The following information is based on Soil Conservation Service SSURGO data.

Soil Map ID: 1	
Soil Component Name:	Urban land
Soil Surface Texture: Hydrologic Group:	Not reported
Soil Drainage Class: Hydric Status: Not hydric	
Corrosion Potential - Uncoated Steel:	Not Reported
Depth to Bedrock Min:	> 0 inches
Depth to Watertable Min:	> 0 inches

	Soil Layer Information						
Boundary Classification					Saturated hydraulic		
Layer	Upper	Lower	Soil Texture Class	AASHTO Group	Unified Soil		Soil Reaction (pH)
1	0 inches	5 inches		Not reported	Not reported	Max: Min:	Max: Min:

Soil Map ID: 2	
Soil Component Name:	Sibley
Soil Surface Texture:	silt loam
Hydrologic Group:	Class B - Moderate infiltration rates. Deep and moderately deep, moderately well and well drained soils with moderately coarse textures.
Soil Drainage Class:	Well drained
Hydric Status: Not hydric	
Corrosion Potential - Uncoated Steel:	Low
Depth to Bedrock Min:	> 0 inches
Depth to Watertable Min:	> 0 inches

	Soil Layer Information							
	Boundary			Classification		Saturated hydraulic		
Layer	Upper	Lower	Soil Texture Class	AASHTO Group	Unified Soil	conductivity micro m/sec	Soil Reaction (pH)	
1	0 inches	25 inches	silt loam	Silt-Clay Materials (more than 35 pct. passing No. 200), Clayey Soils.	FINE-GRAINED SOILS, Silts and Clays (liquid limit less than 50%), Lean Clay	Max: 14 Min: 4	Max: 7.3 Min: 5.6	
2	25 inches	64 inches	silty clay loam	Silt-Clay Materials (more than 35 pct. passing No. 200), Clayey Soils.	FINE-GRAINED SOILS, Silts and Clays (liquid limit less than 50%), Lean Clay	Max: 14 Min: 4	Max: 7.3 Min: 5.6	
3	64 inches	70 inches	silt loam	Silt-Clay Materials (more than 35 pct. passing No. 200), Clayey Soils.	FINE-GRAINED SOILS, Silts and Clays (liquid limit less than 50%), Lean Clay	Max: 14 Min: 4	Max: 7.3 Min: 5.6	

Soil Map ID: 3	
Soil Component Name:	Kennebec
Soil Surface Texture:	silt loam
Hydrologic Group:	Class B - Moderate infiltration rates. Deep and moderately deep, moderately well and well drained soils with moderately coarse textures.
Soil Drainage Class:	Moderately well drained
Hydric Status: Partially hydric	
Corrosion Potential - Uncoated Steel:	Moderate
Depth to Bedrock Min:	> 0 inches
Depth to Watertable Min:	> 122 inches

# **GEOCHECK<sup>®</sup> - PHYSICAL SETTING SOURCE SUMMARY**

			Soil Layer	Information			
	Βοι	indary		Classi	fication	Saturated hydraulic	
Layer	Upper	Lower	Soil Texture Class	AASHTO Group	Unified Soil	conductivity micro m/sec	
1	0 inches	18 inches	silt loam	Silt-Clay Materials (more than 35 pct. passing No. 200), Clayey Soils.	FINE-GRAINED SOILS, Silts and Clays (liquid limit less than 50%), Lean Clay	Max: 14 Min: 4	Max: 7.3 Min: 6.1
2	18 inches	59 inches	silty clay loam	Silt-Clay Materials (more than 35 pct. passing No. 200), Clayey Soils.	FINE-GRAINED SOILS, Silts and Clays (liquid limit less than 50%), Lean Clay	Max: 14 Min: 4	Max: 7.3 Min: 6.1

Soil Map ID: 4	
Soil Component Name:	Urban land
Soil Surface Texture: Hydrologic Group:	Class B - Moderate infiltration rates. Deep and moderately deep, moderately well and well drained soils with moderately coarse textures.
Soil Drainage Class: Hydric Status: Not hydric	
Corrosion Potential - Uncoated Steel:	Not Reported
Depth to Bedrock Min:	> 0 inches
Depth to Watertable Min:	> 0 inches

			Soil Layer	r Information			
	Bou	ndary		Classif	ication	Saturated hydraulic	
Layer	Upper	Lower	Soil Texture Class	AASHTO Group	Unified Soil		Soil Reaction (pH)
1	0 inches	5 inches		Not reported	Not reported	Max: Min:	Max: Min:

# **GEOCHECK<sup>®</sup> - PHYSICAL SETTING SOURCE SUMMARY**

## LOCAL / REGIONAL WATER AGENCY RECORDS

EDR Local/Regional Water Agency records provide water well information to assist the environmental professional in assessing sources that may impact ground water flow direction, and in forming an opinion about the impact of contaminant migration on nearby drinking water wells.

### WELL SEARCH DISTANCE INFORMATION

DATABASE SEARCH D	
Federal USGS1.000Federal FRDS PWSNearest PWState Database1.000	/S within 1 mile

## FEDERAL USGS WELL INFORMATION

		LOCATION
MAP ID	WELL ID	FROM TP
2	USGS2627105	1/2 - 1 Mile South

### FEDERAL FRDS PUBLIC WATER SUPPLY SYSTEM INFORMATION

		LOCATION
MAP ID	WELL ID	FROM TP
No DWS System Found		

No PWS System Found

Note: PWS System location is not always the same as well location.

## STATE DATABASE WELL INFORMATION

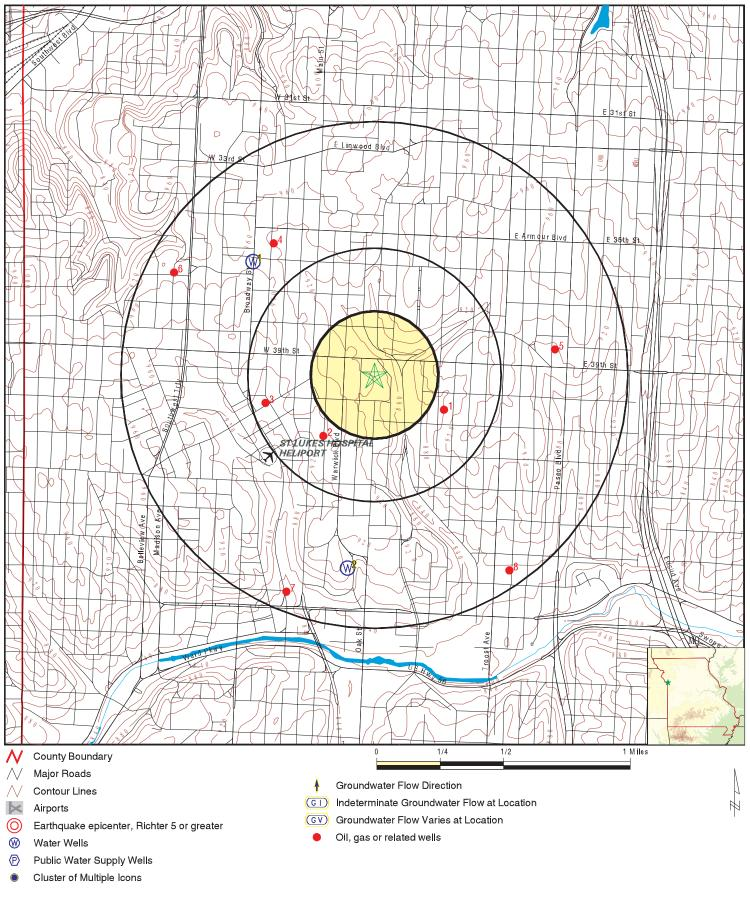
		LOCATION
MAP ID	WELL ID	FROM TP
1	MOLOG1000021876	1/2 - 1 Mile NW

## **OTHER STATE DATABASE INFORMATION**

#### STATE OIL/GAS WELL INFORMATION

MAP ID	WELL ID	LOCATION FROM TP
1	MOOG1000008345	1/4 - 1/2 Mile ESE
2	MOOG1000008338	1/4 - 1/2 Mile SW
3	MOOG1000008348	1/4 - 1/2 Mile WSW
4	MOOG1000008397	1/2 - 1 Mile NW
5	MOOG1000008366	1/2 - 1 Mile East
6	MOOG1000008385	1/2 - 1 Mile WNW
7	MOOG1000008303	1/2 - 1 Mile SSW
8	MOOG1000008312	1/2 - 1 Mile SE

## **PHYSICAL SETTING SOURCE MAP - 2870407.42s**



Kansas City MO 64111         INQUIRY #: 2870407.42s           LAT/LONG:         39.0555 / 94.5816         DATE:         September 15, 2010 4:49 pm	ADDRESS:	Kansas City MO 64111	INQUIRY #:	
--	----------	----------------------	------------	--

Map ID				
Map ID Direction				
Distance Elevation			Database	EDR ID Number
1 NW 1/2 - 1 Mile Higher			MO WELLS	MOLOG1000021876
ld:	000361	Located:	Not Poportod	
Notenough:	Not Reported	Scale:	Not Reported 100k	
Locator:	VBProgram	Stname:	MISSOURI	
Stabbrev:	MO	County:	JACKSON	
Utm x:	362389	2		
Utm y:	4324650			
Latitude:	39.06198			
Longitude:	-94.5905	_		
Qtr3:	NW	Qtr2:	NW	
Qtr1:	NW			
Section: Tnsp:	20 49			
Tnspdir:	Not Reported			
Rng:	33			
Rngdir:	W			
Plssx:	363089			
Plssy:	4324028			
Location p:	126			
Elev:	942			
ldnum: Swl:	361			
Quadrangle:	0 KANSAS CITY	Site id:	MOLOG1000021876	
Qualitangio.				
Header Information:				
ld:		Well type:	Unknown Well	
Agencyname:	GEOLOGICAL SURVEY (DGLS) 095	Stname:	JACKSON MISSOURI	
Fips: Stabbrev:	MO	Qtr3:	NW	
Qtr2:	NW	Qtr1:	NW	
Section:	20	Tnsp:	49	
Tnspdir:	Ν	Rng:	33	
Rngdir:	W			
Latitude:	39.06198			
Longitude:	-94.5905			
Utm x:	362389			
Utm y: Quadmap na:	4324650 KANSAS CITY	Ohio code:	39094A5	
Limeas:	KANSAS CITY D	Scale:	100k	
Locator:	VBProgram	Typelog1:	D	
Typelog2:	Not Reported	Typelog3:	Not Reported	
Ownerind:	0	Owner:	Mastin	
Leasenam:	Not Reported	Driller:	Not Reported	
Drldate:	Not Reported	Permit:	Not Reported	
Logdate:	Not Reported	Logger:	Not Reported	
Elev:	942	Deschuld	0	
Elevbase:	S Not Papartad	Prodyld:	0	
Gpmcfs: Depthbed:	Not Reported 30			
Sampsav:	0	Swla:	Not Reported	
Swlb:	Not Reported			
Water at:	Not Reported			
Totdepth:	1000	Formation :	Not Reported	
Formation1:	Not Reported			
Intcrdtp:	0			

Intcrdbt:	0		
Drawdown:	000	Aquclass:	Not Reported
Confind:	0	Reldate:	Not Reported
Probind1:	Not Reported	Probind2:	Not Reported
Probind3:	•	Additional:	
	Not Reported		Not Reported
Alagncy1:	Not Reported	Add databa:	Not Reported
Addition 1:	Not Reported	Add data 1:	Not Reported
Alnum2:	Not Reported	Add data 2:	Not Reported
Add data 3:	Not Reported	Rmkind:	Y
C total:	0	C plugind:	Not Reported
C remarks:	Not Reported		
Strata Information:			
ld:	000361	Stratordr:	4800
Fmtop:	300	offatorar.	4000
Fmbot:			
Formation :	PENNSYLVANIAN SYSTEM		
Primlith:	SANDSTONE		
Seclith:	LIMESTONE	Minlith:	COAL
Primmin:	Not Reported		
Primocc:	0		
Secmin:	Not Reported		
Secocc:	0		
Minrmin:	Not Reported		
Minrocc:	0		
Rmk20:	MUCH OF LOG IS BLANK		
Strata Information.			
Strata Information:			
	000261	Stratardri	15000
ld:	000361	Stratordr:	15000
ld: Fmtop:	30	Stratordr:	15000
ld: Fmtop: Fmbot:	30 216	Stratordr:	15000
ld: Fmtop: Fmbot: Formation :	30 216 KANSAS CITY GROUP	Stratordr:	15000
ld: Fmtop: Fmbot: Formation : Primlith:	30 216 KANSAS CITY GROUP LIMESTONE		
ld: Fmtop: Fmbot: Formation : Primlith: Seclith:	30 216 KANSAS CITY GROUP LIMESTONE Not Reported	Stratordr: Minlith:	15000 Not Reported
ld: Fmtop: Fmbot: Formation : Primlith: Seclith: Primmin:	30 216 KANSAS CITY GROUP LIMESTONE Not Reported Not Reported		
ld: Fmtop: Fmbot: Formation : Primlith: Seclith:	30 216 KANSAS CITY GROUP LIMESTONE Not Reported		
ld: Fmtop: Fmbot: Formation : Primlith: Seclith: Primmin: Primocc: Secmin:	30 216 KANSAS CITY GROUP LIMESTONE Not Reported Not Reported		
ld: Fmtop: Fmbot: Formation : Primlith: Seclith: Primmin: Primocc:	30 216 KANSAS CITY GROUP LIMESTONE Not Reported Not Reported 0		
ld: Fmtop: Fmbot: Formation : Primlith: Seclith: Primmin: Primocc: Secmin:	30 216 KANSAS CITY GROUP LIMESTONE Not Reported Not Reported 0 Not Reported		
ld: Fmtop: Fmbot: Formation : Primlith: Seclith: Primmin: Primocc: Secmin: Secocc:	30 216 KANSAS CITY GROUP LIMESTONE Not Reported 0 Not Reported 0		
ld: Fmtop: Fmbot: Formation : Primlith: Seclith: Primmin: Primocc: Secmin: Secocc: Minrmin:	30 216 KANSAS CITY GROUP LIMESTONE Not Reported 0 Not Reported 0 Not Reported 0		
ld: Fmtop: Fmbot: Formation : Primlith: Seclith: Primmin: Primocc: Secmin: Secocc: Minrmin: Minrocc: Rmk20:	30 216 KANSAS CITY GROUP LIMESTONE Not Reported 0 Not Reported 0 Not Reported 0		
ld: Fmtop: Fmbot: Formation : Primlith: Seclith: Primmin: Primocc: Secmin: Secocc: Minrmin: Minrocc: Rmk20: Strata Information:	30 216 KANSAS CITY GROUP LIMESTONE Not Reported 0 Not Reported 0 Not Reported 0 Not Reported	Minlith:	Not Reported
ld: Fmtop: Fmbot: Formation : Primlith: Seclith: Primmin: Primocc: Secmin: Secocc: Minrmin: Minrocc: Rmk20: Strata Information: Id:	30 216 KANSAS CITY GROUP LIMESTONE Not Reported 0 Not Reported 0 Not Reported 0 Not Reported 0 Not Reported		
ld: Fmtop: Fmbot: Formation : Primlith: Seclith: Primmin: Primocc: Secmin: Secocc: Minrmin: Minrocc: Rmk20: Strata Information: Id: Fmtop:	30 216 KANSAS CITY GROUP LIMESTONE Not Reported 0 Not Reported 0 Not Reported 0 Not Reported 0 Not Reported 0 000361 216	Minlith:	Not Reported
ld: Fmtop: Fmbot: Formation : Primlith: Seclith: Primmin: Primocc: Secmin: Secocc: Minrmin: Minrocc: Rmk20: Strata Information: Id: Fmtop: Fmbot:	30 216 KANSAS CITY GROUP LIMESTONE Not Reported 0 Not Reported 0 Not Reported 0 Not Reported 0 000361 216 300	Minlith:	Not Reported
ld: Fmtop: Fmbot: Formation : Primlith: Seclith: Primmin: Primocc: Secmin: Secocc: Minrmin: Minrocc: Rmk20: Strata Information: Id: Fmtop: Fmbot: Formation :	30 216 KANSAS CITY GROUP LIMESTONE Not Reported 0 Not Reported 0 Not Reported 0 Not Reported 0 000361 216 300 PLEASANTON GROUP	Minlith:	Not Reported
ld: Fmtop: Fmbot: Formation : Primlith: Seclith: Primmin: Primocc: Secmin: Secocc: Minrmin: Minrocc: Rmk20: Strata Information: Id: Fmtop: Fmbot: Formation : Primlith:	30 216 KANSAS CITY GROUP LIMESTONE Not Reported 0 Not Reported 0 Not Reported 0 Not Reported 0 000361 216 300 PLEASANTON GROUP CHERT	Minlith: Stratordr:	Not Reported
ld: Fmtop: Fmbot: Formation : Primlith: Seclith: Primmin: Primocc: Secmin: Secocc: Minrmin: Minrocc: Rmk20: Strata Information: Id: Fmtop: Fmbot: Formation : Primlith: Seclith:	30 216 KANSAS CITY GROUP LIMESTONE Not Reported 0 Not Reported 0 Not Reported 0 Not Reported 0 000361 216 300 PLEASANTON GROUP CHERT Not Reported	Minlith:	Not Reported
ld: Fmtop: Fmbot: Formation : Primlith: Seclith: Primmin: Primocc: Secmin: Secocc: Minrmin: Minrocc: Rmk20: Strata Information: Id: Fmtop: Fmbot: Formation : Primlith: Seclith: Primmin:	30 216 KANSAS CITY GROUP LIMESTONE Not Reported 0 Not Reported 0 Not Reported 0 Not Reported 0 000361 216 300 PLEASANTON GROUP CHERT Not Reported Not Reported	Minlith: Stratordr:	Not Reported
ld: Fmtop: Fmbot: Formation : Primlith: Seclith: Primmin: Primocc: Secmin: Secocc: Minrmin: Minrocc: Rmk20: Strata Information: Id: Fmtop: Fmbot: Formation : Primlith: Seclith: Primmin: Primocc:	30 216 KANSAS CITY GROUP LIMESTONE Not Reported 0 Not Reported 0 Not Reported 0 000361 216 300 PLEASANTON GROUP CHERT Not Reported Not Reported 0	Minlith: Stratordr:	Not Reported
ld: Fmtop: Fmbot: Formation : Primlith: Seclith: Primmin: Primocc: Secmin: Secocc: Minrmin: Minrocc: Rmk20: Strata Information: Id: Fmtop: Fmbot: Formation : Primlith: Seclith: Primmin: Primocc: Secmin:	30 216 KANSAS CITY GROUP LIMESTONE Not Reported 0 Not Reported 0 Not Reported 0 000361 216 300 PLEASANTON GROUP CHERT Not Reported Not Reported 0 Not Reported 0 Not Reported	Minlith: Stratordr:	Not Reported
ld: Fmtop: Fmbot: Formation : Primlith: Seclith: Primmin: Primocc: Secmin: Secocc: Minrmin: Minrocc: Rmk20: Strata Information: Id: Fmtop: Fmbot: Formation : Primlith: Seclith: Primmin: Primocc: Secmin: Secocc:	30 216 KANSAS CITY GROUP LIMESTONE Not Reported 0 Not Reported 0 Not Reported 0 000361 216 300 PLEASANTON GROUP CHERT Not Reported Not Reported 0 Not Reported 0 Not Reported 0	Minlith: Stratordr:	Not Reported
ld: Fmtop: Fmbot: Formation : Primlith: Seclith: Primmin: Primocc: Secmin: Secocc: Minrmin: Minrocc: Rmk20: Strata Information: Id: Fmtop: Fmbot: Formation : Primlith: Seclith: Primmin: Primocc: Secmin:	30 216 KANSAS CITY GROUP LIMESTONE Not Reported 0 Not Reported 0 Not Reported 0 000361 216 300 PLEASANTON GROUP CHERT Not Reported Not Reported 0 Not Reported 0 Not Reported	Minlith: Stratordr:	Not Reported

Minrocc: Rmk20:	0 LOG IS MAINLY BLANK			
Strata Information:				
ld:	000361	Stratordr:	28400	
Fmtop:	830			
Fmbot:	1000			
Formation :	MISSISSIPPIAN SYSTEM			
Primlith:	LIMESTONE			
Seclith:	Not Reported	Minlith:	Not Reported	
Primmin:	Not Reported		Not Reported	
Primocc:	0			
Secmin:	Not Reported			
Secocc:	0			
Minrmin:	Not Reported			
Minrocc:	0			
Rmk20:	Not Reported			
	not repende			
Remarks:				
ld:	000361	Feature:	WX	
Agency:	GS	Fileid:	Н	
Remarks:	COMPOSITE LOG			
uth			FED USGS	USGS26271
uth - 1 Mile			FED USGS	USGS26271
2 - 1 Mile wer				USGS26271
<b>- 1 Mile</b> wer Agency cd:	USGS	Site no:	FED USGS	USGS26271
<b>- 1 Mile wer</b> Agency cd: Site name:	T49N R23W 29		390240094350001	USGS26271
<b>- 1 Mile wer</b> Agency cd: Site name: Latitude:	T49N R23W 29 390240	EDR Site id:	390240094350001 USGS2627105	USGS26271
<b>- 1 Mile wer</b> Agency cd: Site name: Latitude: Longitude:	T49N R23W 29 390240 0943500	EDR Site id: Dec lat:	390240094350001 USGS2627105 39.04444967	USGS26271
<b>- 1 Mile</b> wer Agency cd: Site name: Latitude: Longitude: Dec lon:	T49N R23W 29 390240 0943500 -94.58356701	EDR Site id: Dec lat: Coor meth:	390240094350001 USGS2627105 39.04444967 M	USGS26271
<b>- 1 Mile</b> wer Agency cd: Site name: Latitude: Longitude: Dec Ion: Coor accr:	T49N R23W 29 390240 0943500 -94.58356701 M	EDR Site id: Dec lat: Coor meth: Latlong datum:	390240094350001 USGS2627105 39.04444967 M NAD27	USGS26271
e - 1 Mile wer Agency cd: Site name: Latitude: Longitude: Dec lon: Coor accr: Dec latlong datum:	T49N R23W 29 390240 0943500 -94.58356701 M NAD83	EDR Site id: Dec lat: Coor meth: Latlong datum: District:	390240094350001 USGS2627105 39.04444967 M NAD27 29	USGS26271
<b>- 1 Mile</b> wer Agency cd: Site name: Latitude: Longitude: Dec lon: Coor accr: Dec latlong datum: State:	T49N R23W 29 390240 0943500 -94.58356701 M NAD83 29	EDR Site id: Dec lat: Coor meth: Latlong datum: District: County:	390240094350001 USGS2627105 39.04444967 M NAD27 29 095	USGS26271
<b>- 1 Mile</b> wer Agency cd: Site name: Latitude: Longitude: Dec lon: Coor accr: Dec latlong datum: State: Country:	T49N R23W 29 390240 0943500 -94.58356701 M NAD83 29 US	EDR Site id: Dec lat: Coor meth: Latlong datum: District: County: Land net:	390240094350001 USGS2627105 39.04444967 M NAD27 29 095 S29 T49N R23W 5	USGS26271
<b>- 1 Mile</b> wer Agency cd: Site name: Latitude: Longitude: Dec lon: Coor accr: Dec latlong datum: State: Country: Location map:	T49N R23W 29 390240 0943500 -94.58356701 M NAD83 29 US KANSAS CITY	EDR Site id: Dec lat: Coor meth: Latlong datum: District: County:	390240094350001 USGS2627105 39.04444967 M NAD27 29 095	USGS26271
e - 1 Mile wer Agency cd: Site name: Latitude: Longitude: Dec lon: Coor accr: Dec latlong datum: State: Country: Location map: Altitude:	T49N R23W 29 390240 0943500 -94.58356701 M NAD83 29 US KANSAS CITY Not Reported	EDR Site id: Dec lat: Coor meth: Latlong datum: District: County: Land net:	390240094350001 USGS2627105 39.04444967 M NAD27 29 095 S29 T49N R23W 5	USGS26271
Agency cd: Site name: Latitude: Longitude: Dec lon: Coor accr: Dec latlong datum: State: Country: Location map: Altitude: Altitude method:	T49N R23W 29 390240 0943500 -94.58356701 M NAD83 29 US KANSAS CITY Not Reported Not Reported	EDR Site id: Dec lat: Coor meth: Latlong datum: District: County: Land net:	390240094350001 USGS2627105 39.04444967 M NAD27 29 095 S29 T49N R23W 5	USGS26271
Agency cd: Site name: Latitude: Longitude: Dec lon: Coor accr: Dec latlong datum: State: Country: Location map: Altitude: Altitude method: Altitude accuracy:	T49N R23W 29 390240 0943500 -94.58356701 M NAD83 29 US KANSAS CITY Not Reported Not Reported Not Reported Not Reported	EDR Site id: Dec lat: Coor meth: Latlong datum: District: County: Land net:	390240094350001 USGS2627105 39.04444967 M NAD27 29 095 S29 T49N R23W 5	USGS26271
Agency cd: Site name: Latitude: Longitude: Dec lon: Coor accr: Dec latlong datum: State: Country: Location map: Altitude: Altitude method: Altitude accuracy: Altitude datum:	T49N R23W 29 390240 0943500 -94.58356701 M NAD83 29 US KANSAS CITY Not Reported Not Reported Not Reported Not Reported Not Reported Not Reported	EDR Site id: Dec lat: Coor meth: Latlong datum: District: County: Land net: Map scale:	390240094350001 USGS2627105 39.04444967 M NAD27 29 095 S29 T49N R23W 5	USGS26271
Agency cd: Site name: Latitude: Longitude: Dec Ion: Coor accr: Dec latlong datum: State: Country: Location map: Altitude: Altitude method: Altitude accuracy: Altitude datum: Hydrologic:	T49N R23W 29 390240 0943500 -94.58356701 M NAD83 29 US KANSAS CITY Not Reported Not Reported Not Reported Not Reported Not Reported Lower MissouriCrooked. Kansas	EDR Site id: Dec lat: Coor meth: Latlong datum: District: County: Land net: Map scale:	390240094350001 USGS2627105 39.04444967 M NAD27 29 095 S29 T49N R23W 5	USGS26271
Agency cd: Site name: Latitude: Longitude: Dec Ion: Coor accr: Dec latlong datum: State: Country: Location map: Altitude: Altitude method: Altitude accuracy: Altitude datum: Hydrologic: Topographic:	T49N R23W 29 390240 0943500 -94.58356701 M NAD83 29 US KANSAS CITY Not Reported Not Reported Not Reported Not Reported Lower MissouriCrooked. Kansas, Not Reported	EDR Site id: Dec lat: Coor meth: Latlong datum: District: County: Land net: Map scale: Missouri. Area = 2650 sq.mi.	390240094350001 USGS2627105 39.04444967 M NAD27 29 095 S29 T49N R23W 5 24000	USGS26271
Agency cd: Site name: Latitude: Longitude: Doc Ion: Coor accr: Dec latlong datum: State: Country: Location map: Altitude: Altitude method: Altitude datum: Hydrologic: Topographic: Site type:	T49N R23W 293902400943500-94.58356701MNAD8329USKANSAS CITYNot ReportedNot ReportedNot ReportedNot ReportedNot ReportedLower MissouriCrooked. Kansas,Not ReportedGround-water other than Spring	EDR Site id: Dec lat: Coor meth: Latlong datum: District: County: Land net: Map scale: Missouri. Area = 2650 sq.mi. Date construction:	390240094350001 USGS2627105 39.04444967 M NAD27 29 095 S29 T49N R23W 5 24000	USGS26271
Agency cd: Site name: Latitude: Longitude: Doc Ion: Coor accr: Dec latlong datum: State: Country: Location map: Altitude: Altitude method: Altitude datum: Hydrologic: Topographic: Site type: Date inventoried:	T49N R23W 293902400943500-94.58356701MNAD8329USKANSAS CITYNot ReportedNot ReportedNot ReportedNot ReportedLower MissouriCrooked. KansasNot ReportedGround-water other than SpringNot Reported	EDR Site id: Dec lat: Coor meth: Latlong datum: District: County: Land net: Map scale: Missouri. Area = 2650 sq.mi.	390240094350001 USGS2627105 39.04444967 M NAD27 29 095 S29 T49N R23W 5 24000	USGS26271
Agency cd: Site name: Latitude: Longitude: Doc Ion: Coor accr: Dec latlong datum: State: Country: Location map: Altitude: Altitude method: Altitude datum: Hydrologic: Topographic: Site type: Date inventoried: Local standard time flag:	T49N R23W 29 390240 0943500 -94.58356701 M NAD83 29 US KANSAS CITY Not Reported Not Reported Not Reported Not Reported Lower MissouriCrooked. Kansas, Not Reported Ground-water other than Spring Not Reported Y	EDR Site id: Dec lat: Coor meth: Latlong datum: District: County: Land net: Map scale: Missouri. Area = 2650 sq.mi. Date construction: Mean greenwich time offset:	390240094350001 USGS2627105 39.04444967 M NAD27 29 095 S29 T49N R23W 5 24000	USGS26271
Agency cd: Site name: Latitude: Longitude: Doc Ion: Coor accr: Dec latlong datum: State: Country: Location map: Altitude: Altitude method: Altitude datum: Hydrologic: Topographic: Site type: Date inventoried: Local standard time flag: Type of ground water site:	T49N R23W 293902400943500-94.58356701MNAD8329USKANSAS CITYNot ReportedNot ReportedNot ReportedNot ReportedLower MissouriCrooked. Kansas,Not ReportedGround-water other than SpringNot ReportedYSingle well, other than collector of	EDR Site id: Dec lat: Coor meth: Latlong datum: District: County: Land net: Map scale: Missouri. Area = 2650 sq.mi. Date construction: Mean greenwich time offset:	390240094350001 USGS2627105 39.04444967 M NAD27 29 095 S29 T49N R23W 5 24000	USGS26271
Agency cd: Site name: Latitude: Longitude: Doc Ion: Coor accr: Dec latlong datum: State: Country: Location map: Altitude: Altitude method: Altitude datum: Hydrologic: Topographic: Site type: Date inventoried: Local standard time flag:	T49N R23W 29 390240 0943500 -94.58356701 M NAD83 29 US KANSAS CITY Not Reported Not Reported Not Reported Not Reported Lower MissouriCrooked. Kansas, Not Reported Ground-water other than Spring Not Reported Y	EDR Site id: Dec lat: Coor meth: Latlong datum: District: County: Land net: Map scale: Missouri. Area = 2650 sq.mi. Date construction: Mean greenwich time offset: r Ranney type	390240094350001 USGS2627105 39.04444967 M NAD27 29 095 S29 T49N R23W 5 24000	USGS26271

Hole depth: 360 vell deptr 360 Source of depth data: logs Project number: Not Reported Daily flow data begin date: Daily flow data count: Real time data flag: 0000-00-00 0 Daily flow data end date: 0000-00-00 0 Peak flow data begin date: 0000-00-00 Peak flow data end date: 0000-00-00

Peak flow data count: 0 Water quality data end date:1935-02-02 Ground water data begin date: 0000-00-00 Ground water data count: 0 Water quality data begin date:1935-02-02Water quality data count:1Ground water data end date:0000-00-00

Ground-water levels, Number of Measurements: 0

# Map ID Direction Distance

Database

EDR ID Number

SE /4 - 1/2 Mile			OIL_GAS	MOOG1000008345
County:	JACKSON	Countycode:	095	
Township:	49	Range:	33	
Rangedir:	W	Section:	20	
Surveyloc1:	SW NE SE	Surveyloc2:	Not Reported	
Ogcnumber:	01611	Quadname:	KANSAS CITY	
Coname:	DRUM	Leasename:	FEE	
Wellno:	1	Well type:	11	
Well stat:	NF	Status 1:	UNKNOWN	
Bonded y n:	Not Reported	Dateapprov:	Not Reported	
Can dt:	Not Reported	Spud date:	Not Reported	
Compl dt:	11575	Plug dt:	Not Reported	
Elevation:	898	Proposedtd:	0	
Actualtd:	609	Pbtd:	0	
Orig oper:	Not Reported	Latitude:	39 3 12	
Longitude:	-94 34 35	Latdec:	39.0535011291504	
Longdec:	-94.5764999389648	Log type:	Not Reported	
Perf int:	Not Reported	lp:	Not Reported	
Gravity:	Not Reported	Prod form:	Not Reported	
Mitcomment:	Not Reported			
Comment 1:	DRY, SHOWS OIL & GAS			
Spl log:	DR	Site id:	MOOG100000834	5

2 SW 1/4 - 1/2 Mile

County: Township: Rangedir: Surveyloc1: Ogcnumber: Coname: Wellno: Well stat: Bonded y n: Can dt: Compl dt: Elevation: Actualtd: Orig oper: Longitude: Longdec: Perf int: Gravity: Mitcomment: Comment 1:

JACKSON 49 W NW SE SW 01612 **KIRK & BECHTEL** 1 FU Not Reported Not Reported 11602 935 595 Not Reported -94 35 7 -94.5854034423828 Not Reported Not Reported Not Reported PRODUCED GAS

Range: Section: Surveyloc2: Quadname: Leasename: Well type: Status 1: Dateapprov: Spud date: Plug dt: Proposedtd: Pbtd: Latitude: Latdec: Log type: lp: Prod form:

Countycode:

095 33 20 Not Reported KANSAS CITY FEE 8 UNKNOWN Not Reported Not Reported Not Reported 0 0 39 3 7 39.0519981384277 Not Reported Not Reported Not Reported

OIL\_GAS

MOOG1000008338

Spl log:	DR	Site id:	MOOG1000008338	
3 WSW 1/4 - 1/2 Mile			OIL_GAS	MOOG1000008348
County:	JACKSON	Countycode:	095	
Township:	49	Range:	33	
Rangedir:	W	Section:	20	
Surveyloc1:	SW NW SW	Surveyloc2:	Not Reported	
Ogcnumber:	01613	Quadname:	KANSAS CITY	
Coname:	WESTPORT LAUNDRY CO.	Leasename:	FEE	
Wellno:	1	Well type:	11	
Well stat:	NF	Status 1:	UNKNOWN	
Bonded y n:	Not Reported	Dateapprov:	Not Reported	
Can dt:	Not Reported	Spud date:	Not Reported	
Compl dt:	Not Reported	Plug dt:	Not Reported	
Elevation:	936	Proposedtd:	0	
Actualtd:	675	Pbtd:	0	
Orig oper:	Not Reported	Latitude:	39 3 14	
Longitude:	-94 35 22	Latdec:	39.0539016723633	
Longdec:	-94.589599609375	Log type:	Not Reported	
Perf int:	Not Reported	lp:	Not Reported	
Gravity:	Not Reported	Prod form:	Not Reported	
Mitcomment:	Not Reported			
Comment 1:	DRY, SHOWS OIL & GAS			
Spl log:	DR	Site id:	MOOG1000008348	
4 NW I/2 - 1 Mile			OIL_GAS	MOOG100000839
County:	JACKSON	Countycode:	095	
Township	40	Pongo:	22	

County: Township: Rangedir: Surveyloc1: Ogcnumber: Coname: Wellno: Well stat: Bonded y n: Can dt: Compl dt: Elevation: Actualtd: Orig oper: Longitude: Longdec: Perf int: Gravity: Mitcomment: Comment 1:

JACKSON 49 W NW NW NW 00105 MASTIN Not Reported NF Not Reported Not Reported Not Reported 942 1002 Not Reported -94 35 20 -94.588996887207 Not Reported Not Reported Not Reported Not Reported

Range: Section: Surveyloc2: Quadname: Leasename: Well type: Status 1: Dateapprov: Spud date: Plug dt: Proposedtd: Pbtd: Latitude: Latdec: Log type: lp: Prod form:

095 33 20 Not Reported KANSAS CITY FEE 7 UNKNOWN Not Reported Not Reported Not Reported 0 0 39 3 46 39.0629997253418 Not Reported Not Reported MISSISSIPPI

Spl log:	361	Site id:	MOOG1000008397	
5 East 1/2 - 1 Mile			OIL_GAS	MOOG1000008366
County:	JACKSON	Countycode:	095	
Township:	49	Range:	33	
Rangedir:	W	Section:	21	
Surveyloc1:	SE SW NW	Surveyloc2:	Not Reported	
Ogcnumber:	01614	Quadname:	KANSAS CITY	
Coname:	RUF DRILLING CO.	Leasename:	FEE	
Wellno:	1	Well type:	11	
Well stat:	NF	Status 1:	UNKNOWN	
Bonded y n:	Not Reported	Dateapprov:	Not Reported	
Can dt:	Not Reported	Spud date:	Not Reported	
Compl dt:	12320	Plug dt:	Not Reported	
Elevation:	919	Proposedtd:	0	
Actualtd:	715	Pbtd:	0	
Orig oper:	Not Reported	Latitude:	39 3 25	
Longitude:	-94 34 6	Latdec:	39.056999206543	
Longdec:	-94.5683975219727	Log type:	Not Reported	
Perf int:	Not Reported	lp:	Not Reported	
Gravity:	Not Reported	Prod form:	Not Reported	
Mitcomment:	Not Reported			
Comment 1:	DRY, SHOWS OIL & GAS			
Spl log:	DR	Site id:	MOOG1000008366	
6				
WNW 1/2 - 1 Mile			OIL_GAS	MOOG100000838
County:	JACKSON	Countycode:	095	
Township	10	Pango:	22	

Township: Rangedir: Surveyloc1: Ogcnumber: Coname: Wellno: Well stat: Bonded y n: Can dt: Compl dt: Elevation: Actualtd: Orig oper: Longitude: Longdec: Perf int: Gravity: Mitcomment: Comment 1:

49 W SE NW NE 01610 GOAR Not Reported NF Not Reported Not Reported 11592 964 456 Not Reported -94 35 46 -94.5962982177734 Not Reported Not Reported Not Reported DRY, SHOWS GAS

Range: Section: Surveyloc2: Quadname: Leasename: Well type: Status 1: Dateapprov: Spud date: Plug dt: Proposedtd: Pbtd: Latitude: Latdec: Log type: lp: Prod form:

33 19 Not Reported KANSAS CITY FEE 11 UNKNOWN Not Reported Not Reported Not Reported 0 0 39 3 40 39.0614013671875 Not Reported 20 MCF Not Reported

Spl log:	DR	Site id:	MOOG1000008385
7 SSW 1/2 - 1 Mile			OIL_GAS MOOG1000008303
	JACKSON	Countroodo	095
County:		Countycode:	
Township:	49	Range:	33
Rangedir:	W OF OWANNA	Section:	29 Nat Demostral
Surveyloc1:	SE SW NW	Surveyloc2:	Not Reported
Ogcnumber:	01629	Quadname:	KANSAS CITY
Coname:	KELLY, J. G.	Leasename:	FEE
Wellno:	1	Well type:	8
Well stat:	NF	Status 1:	UNKNOWN
Bonded y n:	Not Reported	Dateapprov:	Not Reported
Can dt:	Not Reported	Spud date:	Not Reported
Compl dt:	Not Reported	Plug dt:	Not Reported
Elevation:	869	Proposedtd:	0
Actualtd:	635	Pbtd:	0
Orig oper:	Not Reported	Latitude:	39 2 35
Longitude:	-94 35 17	Latdec:	39.043098449707
Longdec:	-94.5880966186523	Log type:	Not Reported
Perf int:	Not Reported	lp:	Not Reported
Gravity:	Not Reported	Prod form:	Not Reported
Mitcomment:	Not Reported		
Comment 1:	PRODUCED GAS		
Spl log:	DR	Site id:	MOOG1000008303
3 SE //2 - 1 Mile			OIL_GAS MOOG1000008312
County:	JACKSON	Countycode:	095
Township:	49	Range:	33
Rangedir:	W	Section:	28
Surveyloc1:	NW SW NE	Surveyloc2:	Not Reported
Ogcnumber:	21317	Quadname:	KANSAS CITY
Coname:	UNKNOWN	Leasename:	CITY OF KANSAS CITY
Wellno:	1	Well type:	8
Well stat:	PA	Status 1:	PLUGGED
Bonded y n:	Not Reported	Dateapprov:	36262
Can dt:	Not Reported	Spud date:	Not Reported
Compl dt:	Not Reported	Plug dt:	36262
Compi ut.	Not Reported	Flug ut.	JUZUZ

Proposedtd:

Pbtd:

lp:

PLUGGED BY TOWN OIL FOR CITY OF KANSAS CITY, MO

Latitude:

Latdec:

Log type:

Prod form:

Elevation:

Actualtd:

Orig oper:

Longitude:

Longdec:

Perf int:

Gravity:

Mitcomment:

Comment 1:

780

250

UNKNOWN

Not Reported

Not Reported

Not Reported

-94.5717010498047

-94 34 18

Not Reported Not Reported 39 2 39

Not Reported

Not Reported

Not Reported

39.0443000793457

Spl log:

Not Reported

Site id:

MOOG1000008312

## AREA RADON INFORMATION

State Database: MO Radon

Radon Test Results

County	Average	Max Pci/L	Min Pci/L	Num Samples
JACKSON	3.9	29.9	<0.5	273

Federal EPA Radon Zone for JACKSON County: 1

Note: Zone 1 indoor average level > 4 pCi/L.

: Zone 2 indoor average level >= 2 pCi/L and <= 4 pCi/L.

: Zone 3 indoor average level < 2 pCi/L.

Federal Area Radon Information for Zip Code: 64111

Number of sites tested: 1

Area	Average Activity	% <4 pCi/L	% 4-20 pCi/L	% >20 pCi/L
Living Area - 1st Floor	Not Reported	Not Reported	Not Reported	Not Reported
Living Area - 2nd Floor	Not Reported	Not Reported	Not Reported	Not Reported
Basement	3.300 pCi/L	100%	0%	0%

#### **TOPOGRAPHIC INFORMATION**

USGS 7.5' Digital Elevation Model (DEM)

Source: United States Geologic Survey

EDR acquired the USGS 7.5' Digital Elevation Model in 2002 and updated it in 2006. The 7.5 minute DEM corresponds to the USGS 1:24,000- and 1:25,000-scale topographic quadrangle maps. The DEM provides elevation data with consistent elevation units and projection.

Scanned Digital USGS 7.5' Topographic Map (DRG)

Source: United States Geologic Survey

A digital raster graphic (DRG) is a scanned image of a U.S. Geological Survey topographic map. The map images are made by scanning published paper maps on high-resolution scanners. The raster image is georeferenced and fit to the Universal Transverse Mercator (UTM) projection.

#### HYDROLOGIC INFORMATION

Flood Zone Data: This data, available in select counties across the country, was obtained by EDR in 2003 & 2009 from the Federal Emergency Management Agency (FEMA). Data depicts 100-year and 500-year flood zones as defined by FEMA.

NWI: National Wetlands Inventory. This data, available in select counties across the country, was obtained by EDR in 2002 and 2005 from the U.S. Fish and Wildlife Service.

#### HYDROGEOLOGIC INFORMATION

AQUIFLOW<sup>R</sup> Information System

Source: EDR proprietary database of groundwater flow information

EDR has developed the AQUIFLOW Information System (AIS) to provide data on the general direction of groundwater flow at specific points. EDR has reviewed reports submitted to regulatory authorities at select sites and has extracted the date of the report, hydrogeologically determined groundwater flow direction and depth to water table information.

#### **GEOLOGIC INFORMATION**

Geologic Age and Rock Stratigraphic Unit

Source: P.G. Schruben, R.E. Arndt and W.J. Bawiec, Geology of the Conterminous U.S. at 1:2,500,000 Scale - A digital representation of the 1974 P.B. King and H.M. Beikman Map, USGS Digital Data Series DDS - 11 (1994).

#### STATSGO: State Soil Geographic Database

Source: Department of Agriculture, Natural Resources Conservation Services

The U.S. Department of Agriculture's (USDA) Natural Resources Conservation Service (NRCS) leads the national Conservation Soil Survey (NCSS) and is responsible for collecting, storing, maintaining and distributing soil survey information for privately owned lands in the United States. A soil map in a soil survey is a representation of soil patterns in a landscape. Soil maps for STATSGO are compiled by generalizing more detailed (SSURGO) soil survey maps.

SSURGO: Soil Survey Geographic Database

Source: Department of Agriculture, Natural Resources Conservation Services (NRCS) Telephone: 800-672-5559

SSURGO is the most detailed level of mapping done by the Natural Resources Conservation Services, mapping scales generally range from 1:12,000 to 1:63,360. Field mapping methods using national standards are used to construct the soil maps in the Soil Survey Geographic (SSURGO) database. SSURGO digitizing duplicates the original soil survey maps. This level of mapping is designed for use by landowners, townships and county natural resource planning and management.

# PHYSICAL SETTING SOURCE RECORDS SEARCHED

#### LOCAL / REGIONAL WATER AGENCY RECORDS

FEDERAL WATER WELLS

PWS: Public Water Systems

Source: EPA/Office of Drinking Water

Telephone: 202-564-3750

Public Water System data from the Federal Reporting Data System. A PWS is any water system which provides water to at least 25 people for at least 60 days annually. PWSs provide water from wells, rivers and other sources.

PWS ENF: Public Water Systems Violation and Enforcement Data

Source: EPA/Office of Drinking Water

Telephone: 202-564-3750

Violation and Enforcement data for Public Water Systems from the Safe Drinking Water Information System (SDWIS) after August 1995. Prior to August 1995, the data came from the Federal Reporting Data System (FRDS).

USGS Water Wells: USGS National Water Inventory System (NWIS) This database contains descriptive information on sites where the USGS collects or has collected data on surface water and/or groundwater. The groundwater data includes information on wells, springs, and other sources of groundwater.

STATE RECORDS

Missouri Public Drinking Water Wells Source: Department of Natural Resources Telephone: 573-526-5448

#### **OTHER STATE DATABASE INFORMATION**

Oil and Gas Well Database Source: Department of Natural Resources Telephone: 573-368-2195

#### RADON

Area Radon Information Source: USGS Telephone: 703-356-4020 The National Radon Database has been developed by the U.S. Environmental Protection Agency (USEPA) and is a compilation of the EPA/State Residential Radon Survey and the National Residential Radon Survey. The study covers the years 1986 - 1992. Where necessary data has been supplemented by information collected at private sources such as universities and research institutions.

EPA Radon Zones Source: EPA Telephone: 703-356-4020 Sections 307 & 309 of IRAA directed EPA to list and identify areas of U.S. with the potential for elevated indoor radon levels.

#### OTHER

Airport Landing Facilities: Private and public use landing facilities Source: Federal Aviation Administration, 800-457-6656

Epicenters: World earthquake epicenters, Richter 5 or greater Source: Department of Commerce, National Oceanic and Atmospheric Administration

# PHYSICAL SETTING SOURCE RECORDS SEARCHED

### STREET AND ADDRESS INFORMATION

© 2010 Tele Atlas North America, Inc. All rights reserved. This material is proprietary and the subject of copyright protection and other intellectual property rights owned by or licensed to Tele Atlas North America, Inc. The use of this material is subject to the terms of a license agreement. You will be held liable for any unauthorized copying or disclosure of this material.

# **APPENDIX C**

# HISTORICAL AERIAL PHOTOGRAPHS (16 PAGES)

# Westport High

315 E. 39th Street Kansas City, MO 64111

Inquiry Number: 2870407.45 September 16, 2010

# The EDR Aerial Photo Decade Package



440 Wheelers Farms Road Milford, CT 06461 800.352.0050 www.edrnet.com

# **EDR Aerial Photo Decade Package**

Environmental Data Resources, Inc. (EDR) Aerial Photo Decade Package is a screening tool designed to assist environmental professionals in evaluating potential liability on a target property resulting from past activities. EDR's professional researchers provide digitally reproduced historical aerial photographs, and when available, provide one photo per decade.

When delivered electronically by EDR, the aerial photo images included with this report are for ONE TIME USE ONLY. Further reproduction of these aerial photo images is prohibited without permission from EDR. For more information contact your EDR Account Executive.

*Thank you for your business.* Please contact EDR at 1-800-352-0050 with any questions or comments.

## **Disclaimer - Copyright and Trademark Notice**

This Report contains certain information obtained from a variety of public and other sources reasonably available to Environmental Data Resources, Inc. It cannot be concluded from this Report that coverage information for the target and surrounding properties does not exist from other sources. NO WARRANTY EXPRESSED OR IMPLIED, IS MADE WHATSOEVER IN CONNECTION WITH THIS REPORT. ENVIRONMENTAL DATA RESOURCES, INC. SPECIFICALLY DISCLAIMS THE MAKING OF ANY SUCH WARRANTIES, INCLUDING WITHOUT LIMITATION, MERCHANTABILITY OR FITNESS FOR A PARTICULAR USE OR PURPOSE. ALL RISK IS ASSUMED BY THE USER. IN NO EVENT SHALL ENVIRONMENTAL DATA RESOURCES, INC. BE LIABLE TO ANYONE, WHETHER ARISING OUT OF ERRORS OR OMISSIONS, NEGLIGENCE, ACCIDENT OR ANY OTHER CAUSE, FOR ANY LOSS OF DAMAGE, INCLUDING, WITHOUT LIMITATION, SPECIAL, INCIDENTAL, CONSEQUENTIAL, OR EXEMPLARY DAMAGES. ANY LIABILITY ON THE PART OF ENVIRONMENTAL DATA RESOURCES, INC. IS STRICTLY LIMITED TO A REFUND OF THE AMOUNT PAID FOR THIS REPORT. Purchaser accepts this Report AS IS. Any analyses, estimates, ratings, environmental risk levels or risk codes provided in this Report are provided for illustrative purposes only, and are not intended to provide, nor should they be interpreted as providing any facts regarding, or prediction or forecast of, any environmental risk for any property. Only a Phase I Environmental Site Assessment performed by an environmental professional can provide information regarding the environmental risk for any property. Additionally, the information provided in this Report is not to be construed as legal advice.

Copyright 2010 by Environmental Data Resources, Inc. All rights reserved. Reproduction in any media or format, in whole or in part, of any report or map of Environmental Data Resources, Inc., or its affiliates, is prohibited without prior written permission.

EDR and its logos (including Sanborn and Sanborn Map) are trademarks of Environmental Data Resources, Inc. or its affiliates. All other trademarks used herein are the property of their respective owners.

## **Date EDR Searched Historical Sources:**


Aerial Photography September 16, 2010

## **Target Property:**

315 E. 39th Street Kansas City, MO 64111

<u>Year</u>	Scale	<u>Details</u>	<u>Source</u>
1948	Aerial Photograph. Scale: 1"=1000'	Panel #: 39094-A5, Kansas City, MO;/Flight Date: September 01, 1948	erEDR
1950	Aerial Photograph. Scale: 1"=1000'	Panel #: 39094-A5, Kansas City, MO;/Flight Date: May 23, 1950	EDR
1957	Aerial Photograph. Scale: 1"=750'	Panel #: 39094-A5, Kansas City, MO;/Flight Date: June 10, 1957	EDR
1963	Aerial Photograph. Scale: 1"=500'	Panel #: 39094-A5, Kansas City, MO;/Flight Date: March 17 1963	, EDR
1969	Aerial Photograph. Scale: 1"=750'	Panel #: 39094-A5, Kansas City, MO;/Flight Date: September 10, 1969	erEDR
1975	Aerial Photograph. Scale: 1"=750'	Panel #: 39094-A5, Kansas City, MO;/Flight Date: May 15, 1975	EDR
1979	Aerial Photograph. Scale: 1"=750'	Panel #: 39094-A5, Kansas City, MO;/Flight Date: August 07, 1979	EDR
1983	Aerial Photograph. Scale: 1"=1000'	Panel #: 39094-A5, Kansas City, MO;/Flight Date: Novembe 20, 1983	er EDR
1986	Aerial Photograph. Scale: 1"=750'	Panel #: 39094-A5, Kansas City, MO;/Flight Date: Septembe 01, 1986	erEDR
1991	Aerial Photograph. Scale: 1"=750'	Panel #: 39094-A5, Kansas City, MO;/Flight Date: Septembe 23, 1991	erEDR
1996	Aerial Photograph. Scale: 1"=750'	Panel #: 39094-A5, Kansas City, MO;/Flight Date: March 07 1996	, EDR
2005	Aerial Photograph. Scale: 1"=604'	Panel #: 39094-A5, Kansas City, MO;/Flight Date: January 01, 2005	EDR
2006	Aerial Photograph. Scale: 1"=604'	Panel #: 39094-A5, Kansas City, MO;/Flight Date: January 01, 2006	EDR















NAME OF TAXABLE PARTY AND A DESCRIPTION OF TAXABLE PARTY.	CONTRACTOR STATES AND ADDRESS OF ADDRESS AND ADDRESS A
The statement of the light of the second	the second se
The second s	20.20月1日(Felding)(中国中世界)(10.000)
DRING TO THE DRIVE THE NUMBER OF THE PARTY	
Not the Party and the lite of the property of	1. STATE 1 - COLORE (2018) 100 HILLS
The state of the second state of the second state of the	and the second share and the second
the state of the state of the state of the	Contraction of the second second second
Martin Plant Ballin and Ballin and	「「「」」「「「「「「「」」」」」「「」」」」「「」」」」「「」」」」」」」」
The sub- strength of the second second second second	现1-2 1-1 在他们们会"福利的运行"
All of the second se	NOT A THE TO SHOP WITH THE ME MADE A
the state of the s	も (近日に)開始的に正規加強す
AS LONG IN CONTRACTOR AS A SAME	
· · · · · · · · · · · · · · · · · · ·	
the second se	and the second sec
Contraction of the second s	and the second s
10月1日に1日日日の1日の1日の	· 用"把一把人来得到"的时间上。2010年1月2日日
ALL CONTRACTOR AND	- Martin Martin, Bar, Bar, and L. Bar
A CONTRACT OF A CONTRACT OF A DESCRIPTION OF A DESCRIPTIO	·····································
The second se	ATTENT TO A LOW TO A
24 PRODUCT TO DE STATE OF A STATE OF	· · · · · · · · · · · · · · · · · · ·
AND CONTRACT OF THE OWNER OF THE PARTY OF	CARDING VICE MILE - I HILLING S
A PLANTER AT LODG AND IN THE REAL	17233 M2-117 H H 3 6 6 7 8
The ADVERTICAN POLY AND A PROVIDE AND A POLY AND A	
BAR AND CONTRACT AND	123日1月17日第1月15日1月18月11日日
11日 二日 御礼 あった 二日 二日 日本 日本 日本	1999年1999年1997年1月1日日本日本日本日本日本日本日本日本日本日本日本日本日本日本日本日本日本日本
The second s	and the second sec
The second se	
	1014-01/2018 06-4 310 2010 0
LI KERT - TELEVIER	Distanting the second states of the second s
The TRANSPORT BURGER INTER	四日 月月 日本
C. L. L. T. ALL BURGER MANNERS	AND
a provide the second of the second of	後期に1000月1日に、1000日、山口市には、1245
A LOUIS AND THE REAL PROPERTY OF	·····································
	THE REPORT OF THE PARTY OF THE REPORT OF THE REPORT OF THE PARTY OF TH
THE REPORT OF THE REPORT OF	TO BE AND THE TO PETER AND THE PARTY OF
	(1) 2012 (2012) [1] - [2] 2022 [2] 2023
「「「二」「「「「」」」」」」「「「」」」」」」「「「」」」」」」	G331 THE STORE TO BE 1978 1979
ALCONT AND ALL FROM THE REPORT	·····································
Part and a state of the second state	· [1] [1] [1] [1] [1] [1] [1] [1] [1] [1]
A COAL OF A COAL OF A REAL OF A	22.93月1日是是1967年1月1日日日日日日日日日日日日日日日日日日日日日日日日日日日日日日日日日日日
「「「「「「」」、「」、「」「」、「」、「」、「」、「」、「」、「」、「」、「」	行會4個個領域的文明 的现在分词
2.166時に、こちたとうには、単日120時の	SHEEK, PROVIDENT OF THE REAL
A CALLER DO MOLIES CONTROL	通過 國生活 短端化 电影子的影响
	國際 同時 运营 國際 电微型 常常
the second se	之間的自然相差的物理和目
A STATE OF THE STA	· · · · · · · · · · · · · · · · · · ·
REAL PROPERTY AND A REAL P	
1	在我们是没有出现。他们们在那儿。
STATE ISSNER TO A LARGE THE STATE	THURSDALL CONTRACTOR AND A STATE OF A STATE
The second se	AND THE CONTRACT OF A DECEMBER OF A
and the second and the second	AND STREET STREET STREET STREET
CALCULATION AND AND AND AND AND AND AND AND AND AN	
THE PROPERTY OF A REAL PROPERTY OF A REAL PROPERTY.	THE REAL PROPERTY AND A RE
COLDENE AL TOM SHALL BE THE COLDENE SHELL	CALLER FREE FLORE FLORE STORE
Continue of a Contract Party	ALL DESCRIPTION OF STREET STREET
or own the strength have a set that was not been been and	THE OF A DESCRIPTION OF
INQUIRY #: 2870407.45	THE ALL CONTRACTOR OF THE REAL PROPERTY OF THE
YEAR:     1983	A DE LE
	Northern Ralls Contral and Annual Annua
├────┤ = 1000'	MAN STATE OF THE STATE OF THE STATE OF
	and the second se











## **APPENDIX D**

HISTORICAL USE INFORMATION (HISTORICAL TOPOGRAPHIC MAP, CITY DIRECTORY, SANBORN MAPS) (158 PAGES)

## Westport High

315 E. 39th Street Kansas City, MO 64111

Inquiry Number: 2870407.46 September 15, 2010

# The EDR-City Directory Abstract



440 Wheelers Farms Road Milford, CT 06461 800.352.0050 www.edrnet.com

## **TABLE OF CONTENTS**

## **SECTION**

**Executive Summary** 

Findings

*Thank you for your business.* Please contact EDR at 1-800-352-0050 with any questions or comments.

## **Disclaimer - Copyright and Trademark Notice**

This Report contains certain information obtained from a variety of public and other sources reasonably available to Environmental Data Resources, Inc. It cannot be concluded from this Report that coverage information for the target and surrounding properties does not exist from other sources. NO WARRANTY EXPRESSED OR IMPLIED, IS MADE WHATSOEVER IN CONNECTION WITH THIS REPORT. ENVIRONMENTAL DATA RESOURCES, INC. SPECIFICALLY DISCLAIMS THE MAKING OF ANY SUCH WARRANTIES, INCLUDING WITHOUT LIMITATION, MERCHANTABILITY OR FITNESS FOR A PARTICULAR USE OR PURPOSE. ALL RISK IS ASSUMED BY THE USER. IN NO EVENT SHALL ENVIRONMENTAL DATA RESOURCES, INC. BE LIABLE TO ANYONE, WHETHER ARISING OUT OF ERRORS OR OMISSIONS, NEGLIGENCE, ACCIDENT OR ANY OTHER CAUSE, FOR ANY LOSS OR DAMAGE, INCLUDING, WITHOUT LIMITATION, SPECIAL, INCIDENTAL, CONSEQUENTIAL, OR EXEMPLARY DAMAGES. ANY LIABILITY ON THE PART OF ENVIRONMENTAL DATA RESOURCES, INC. IS STRICTLY LIMITED TO A REFUND OF THE AMOUNT PAID FOR THIS REPORT. Purchaser accepts this Report "AS IS". Any analyses, estimates, ratings, environmental risk levels or risk codes provided in this Report are provided for illustrative purposes only, and are not intended to provide, nor should they be interpreted as providing any facts regarding, or prediction orforecast of, any environmental risk for any property. Only a Phase I Environmental Site Assessment performed by an environmental professional can provide information regarding the environmental risk for any property. Additionally, the information provided in this Report is not to be construed as legal advice.

Copyright 2009 by Environmental Data Resources, Inc. All rights reserved. Reproduction in any media or format, in whole or in part, of any report or map of Environmental Data Resources, Inc. or its affiliates is prohibited without prior written permission.

EDR and its logos (including Sanborn and Sanborn Map) are trademarks of Environmental Data Resources, Inc. or its affiliates. All other trademarks used herein are the property of their respective owners.

## 2009 Enhancements to EDR City Directory Abstract

New for 2009, the EDR City Directory Abstract has been enhanced with additional information and features. These enhancements will make your city directory research process more efficient, flexible, and insightful than ever before. The enhancements will improve the options for selecting adjoining properties, and will speed up your review of the report.

**City Directory Report.** Three important enhancements have been made to the EDR City Directory Abstract:

1. *Executive Summary.* The report begins with an Executive Summary that lists the sources consulted in the preparation of the report. Where available, a parcel map is also provided within the report, showing the locations of properties researched.

2. *Page Images.* Where available, the actual page source images will be included in the Appendix, so that you can review them for information that may provide additional insight. EDR has copyright permission to include these images.

3. *Findings Listed by Location*. Another useful enhancement is that findings are now grouped by address. This will significantly reduce the time you need to review your abstracts. Findings are provided under each property address, listed in reverse chronological order and referencing the source for each entry.

**Options for Selecting Adjoining Properties.** Ensuring that the right adjoining property addresses are searched is one of the biggest challenges that environmental professionals face when conducting city directory historical research. EDR's new enhancements make it easier for you to meet this challenge. Now, when you place an order for the EDR City Directory Abstract, you have the following choices for determining which addresses should be researched.

1. You Select Addresses and EDR Selects Addresses. Use the "Add Another Address" feature to specify the addresses you want researched. Your selections will be supplemented by addresses selected by EDR researchers using our established research methods. Where available, a digital map will be shown, indicating property lines overlaid on a color aerial photo and their corresponding addresses. Simply use the address list below the map to check off which properties shown on the map you want to include. You may also select other addresses using the "Add Another Address" feature at the bottom of the list.

2. *EDR Selects Addresses.* Choose this method if you want EDR's researchers to select the addresses to be researched for you, using our established research methods.

3. You Select Addresses. Use this method for research based solely on the addresses you select or enter into the system.

4. *Hold City Directory Research Option.* If you choose to select your own adjoining addresses, you may pause production of your EDR City Directory Abstract report until you have had a chance to look

at your other EDR reports and sources. Sources for property addresses include: your Certified Sanborn Map Report may show you the location of property addresses; the new EDR Property Tax Map Report may show the location of property addresses; and your field research can supplement these sources with additional address information. To use this capability, simply click "Hold City Directory research" box under "Other Options" at the bottom of the page. Once you have determined what addresses you want researched, go to your EDR Order Status page, select the EDR City Directory Abstract, and enter the addresses and submit for production.

Questions? Contact your EDR representative at 800-352-0050. For more information about all of EDR's 2009 report and service enhancements, visit <u>www.edrnet.com/2009enhancements</u>

# **EXECUTIVE SUMMARY**

#### DESCRIPTION

Environmental Data Resources, Inc.'s (EDR) City Directory Abstract is a screening tool designed to assist environmental professionals in evaluating potential liability on a target property resulting from past activities. EDR's City Directory Abstract includes a search and abstract of available city directory data. For each address, the directory lists the name of the corresponding occupant at five year intervals.

Business directories including city, cross reference and telephone directories were reviewed, if available, at approximately five year intervals for the years spanning 1909 through 2006. This report compiles information gathered in this review by geocoding the latitude and longitude of properties identified and gathering information about properties within 660 feet of the target property.

A summary of the information obtained is provided in the text of this report.

#### **RESEARCH SUMMARY**

The following research sources were consulted in the preparation of this report. An "X" indicates where information was identified in the source and provided in this report.

<u>Year</u>	<u>Source</u>	<u>TP</u>	<u>Adjoining</u>	<u>Text Abstract</u>	<u>Source Image</u>
2006	Cole Information Services	Х	х	Х	-
2000	R. L. Polk Co. Publishers	-	х	Х	-
1995	Cole Publications	Х	х	Х	-
1990	R. L. Polk Co.	Х	Х	Х	-
1985	Jackson	Х	Х	Х	-
1980	R. L. Polk Co., Publishers	Х	Х	Х	-
1975	R. L. Polk Co.	Х	х	Х	-
1970	R. L. Polk Co.	Х	х	Х	-
1966	Jackson	Х	Х	Х	-
1961	R. L. Polk Co.	Х	Х	Х	-
1956	R. L. Polk Co.	Х	х	Х	-
1951	R. L. Polk Co.	Х	Х	Х	-
1945	Gate City Directory Co.	Х	Х	Х	-
1940	Gate City Directory Co.	Х	Х	Х	-
1935	Gate City Directory Co.	Х	х	Х	-
1930	Gate City Directory Co., Publishers	Х	Х	Х	-
1925	Gate City Directory Co.	-	Х	Х	-
1920	Gate City Directory Co.	-	х	Х	-
1909	Gould Directory Co.	-	-	-	-

#### TARGET PROPERTY INFORMATION

#### ADDRESS

315 E. 39th Street Kansas City, MO 64111

# **FINDINGS DETAIL**

Target Property research detail.

<u>Year</u>	<u>Uses</u>	Source
2006	Westport Senior Academy	Cole Information Services
1995	MHS Cmmnc & Wrtng	Cole Publications
	MHS Wstprt Bns Tch	Cole Publications
	Westport Bus Schl	Cole Publications
	Wstprt Commu & Writ	Cole Publications
1990	Westport Senior High School	R. L. Polk Co.
1985	Westport Senior High School	Jackson
1980	Westport High School	R. L. Polk Co., Publishers
1975	Westport High School	R. L. Polk Co.
1970	WESTPORT HIGH SCHOOL	R. L. Polk Co.
1966	WESTPORT HIGH SCHOOL	Jackson
1961	Westport High Sch	R. L. Polk Co.
1956	Westport High Sch	R. L. Polk Co.
1951	Westport High Sch	R. L. Polk Co.
1945	Westport High Sch	Gate City Directory Co.
1940	Westport High School	Gate City Directory Co.
1935	Westport High School	Gate City Directory Co.
1930	Westport High School	Gate City Directory Co., Publishers

#### ADJOINING PROPERTY DETAIL

The following Adjoining Property addresses were researched for this report. Detailed findings are provided for each address.

#### <u>39TH E</u>

131 39TH E				
<u>Year</u>	<u>Uses</u>	<u>Source</u>		
1995	Fast Stop Food Str	Cole Publications		
203 39TH	E			
<u>Year</u>	<u>Uses</u>	<u>Source</u>		
1956	Culp Printing Co	R. L. Polk Co.		
	Investment Co	R. L. Polk Co.		
	Martin Ken Realty	R. L. Polk Co.		
205 39TH	E			
<u>Year</u>	<u>Uses</u>	<u>Source</u>		
1951	Culp Printing Co	R. L. Polk Co.		
207 39TH	E			
<u>Year</u>	<u>Uses</u>	<u>Source</u>		
1956	Nash Alma Studios	R. L. Polk Co.		
	Music Co	R. L. Polk Co.		
	Nash Alma M	R. L. Polk Co.		
1951	Nash Alma School of	R. L. Polk Co.		
	Music	R. L. Polk Co.		
1945	Vacant	Gate City Directory Co.		
1940	Mc Cabe Anna C Mrs	Gate City Directory Co.		
1935	Mc Cabe Anna C Mrs	Gate City Directory Co.		
1930	McCabe Anna C Mrs	Gate City Directory Co., Publishers		
1920	Anna Mc Cabe	Gate City Directory Co.		
209 39TH E				

# YearUses1956Klee Kenneth C1951Klee Kenneth C1945Klee Kenneth C1940Klee Kenneth C1935Klee Kenneth C

# <u>Source</u>

R. L. Polk Co. R. L. Polk Co. Gate City Directory Co. Gate City Directory Co. Gate City Directory Co.

<u>Year</u>	<u>Uses</u>
1930	Hutchison Clark A

O Wm Klee

#### 210 39TH E

1920

<u>Year</u>	<u>Uses</u>	<u>Source</u>
1956	South Side Book	R. L. Polk Co.
	Supply Store	R. L. Polk Co.
1951	South Side Book	R. L. Polk Co.
	Supply Store	R. L. Polk Co.
1945	Glovers Dog Accessory Shop	Gate City Directory Co.
	Glovers Book Store	Gate City Directory Co.
1940	Glovers Dog Accessory	Gate City Directory Co.
	Glovers Book Store	Gate City Directory Co.
1935	Glovers Book Store	Gate City Directory Co.
1930	Glover J B school supplies	Gate City Directory Co., Pu

#### 211 39TH E

<u>Year</u>	<u>Uses</u>
1956	Little Gem Cafe
1951	Little Gem Cafe
1945	Coons Emily G restr
1940	Clark Glenn restr
1935	Schenk Albert restr
1930	Als Sandwich Shop

#### 212 39TH E

<u>Year</u>	<u>Uses</u>
1956	Brewer Printing Co
1951	Bre er Printing Co
1945	Brewer Printing Co
1940	212 14 Vacant
1935	Vacant
1930	Vacant

#### 214 39TH E

<u>Year</u>	<u>Uses</u>	<u>Source</u>
1956	Zopf Engineering Co	R. L. Polk Co.
1951	Vacant	R. L. Polk Co.
1940	212 14 Vacant	Gate City Directory Co.
1935	Vacant	Gate City Directory Co.

#### Source

Gate City Directory Co., Publishers Gate City Directory Co.

ublishers

#### Source

R. L. Polk Co. R. L. Polk Co. Gate City Directory Co. Gate City Directory Co. Gate City Directory Co. Gate City Directory Co., Publishers

#### Source

R. L. Polk Co. R. L. Polk Co. Gate City Directory Co. Gate City Directory Co. Gate City Directory Co. Gate City Directory Co., Publishers

#### <u>Year</u> <u>Uses</u>

1930 Vacant

#### 215 39TH E

<u>Year</u> <u>Uses</u>

1956 Ernest Chas E

#### 217 39TH E

<u>Year</u>	<u>Uses</u>	<u>Source</u>
1956	Klee 0 Wm	R. L. Polk C
1951	Silverman Bros Amusement Co	R. L. Polk C
	Klee 0 Wm	R. L. Polk C
1945	Silverman Bros Amusement Co	Gate City Di
	Klee Frank E	Gate City Di
	Klee O Wm	Gate City Di
1940	Klee Frank E dentist	Gate City Di
	Klee 0 Wm	Gate City Di
1935	Kleen 0 Wm	Gate City Di

#### 219 39TH E

<u>Year</u>	<u>Uses</u>	<u>Source</u>
1956	Silverman Bros Music	R. L. Polk
	Co vending machs	R. L. Polk
1940	Book Store	Gate City
	Vacant	Gate City
	Westport Drug	Gate City
1935	Laundry Co	Gate City
	Safeway Cleaning	Gate City
	Shifflett Edwin C gro	Gate City
1930	Vacant	Gate City
	Nichols Clnrs & Dyers	Gate City

#### 221 39TH E

<u>Year</u>	<u>Uses</u>	<u>Source</u>
1956	lees Drug & Book Store	R. L. Polk Co.
1951	Klee 0 Wm drugs	R. L. Polk Co.
1945	Klee O Wm drugs	Gate City Directory Co.
1935	Westport Drug & Book	Gate City Directory Co.
	Store	Gate City Directory Co.
1930	Klee O Wm	Gate City Directory Co., Publishers
	Westport Drug & Book Store	Gate City Directory Co., Publishers

## Source

Gate City Directory Co., Publishers

## <u>Source</u>

R. L. Polk Co.

Co. Co. Co. irectory Co. irectory Co. irectory Co. irectory Co. irectory Co. Directory Co.

Co. Co. Directory Co., Publishers Directory Co., Publishers

2870407-46

#### 300 39TH E

<u>Year</u>	<u>Uses</u>	<u>Source</u>
1995	Wstprt Cammu & Writ	Cole Publications

## <u>39TH ST E</u>

#### 131 39TH ST E

-	<u>Year</u>	<u>Uses</u>	<u>Source</u>
	1990	Quik Trip retail grocery	R. L. Polk Co.
	1985	Quik Trip	Jackson
	1980	Quik Trip Store No	R. L. Polk Co., Publishers
	1975	Quik Trip Store No	R. L. Polk Co.
	1970	UNDER CONSTN	R. L. Polk Co.

#### 133 39TH ST E

<u>Year</u>	<u>Uses</u>	<u>Source</u>
1975	Charlies Back Room mens clothing	R. L. Polk Co.

#### 200 39TH ST E

<u>Year</u>	<u>Uses</u>	<u>Source</u>
1990	Midtown Medical Center	R. L. Polk Co.
	Davis Alfred phys	R. L. Polk Co.
1980	Vacant	R. L. Polk Co., Publishers

#### 201 39TH ST E

<u>Year</u>	<u>Uses</u>	<u>Source</u>
1990	No Return	R. L. Polk Co.
1980	Vacant	R. L. Polk Co., Publishers
1975	Vacant	R. L. Polk Co.
1970	VACANT	R. L. Polk Co.
1966	SOUTH SIDE BOOK & SUPPLY	Jackson
	STORE	Jackson
1961	South Side Book & Supply Store	R. L. Polk Co.

#### 203 39TH ST E

<u>Year</u>	<u>Uses</u>	<u>Source</u>
1990	Vacant	R. L. Polk Co.
1980	Culp Printing Co Stge	R. L. Polk Co., Publishers
1975	Culp Printing Co	R. L. Polk Co.
1970	CULP PRINTING CO	R. L. Polk Co.
1966	PRNTR	Jackson

<u>Year</u>	<u>Uses</u>	<u>Source</u>
1966	CULP PRINTING CO COML	Jackson
1961	Culp Printing Co	R. L. Polk Co.

#### 205 39TH ST E

<u>Year</u>	<u>Uses</u>	<u>Source</u>
1980	Vacant	R. L. Polk Co., Publishers
1975	Vacant	R. L. Polk Co.
1970	VACANT	R. L. Polk Co.
1966	RONS BARBER SHOP	Jackson
1961	Varsity Barber Shop	R. L. Polk Co.

#### 207 39TH ST E

<u>Year</u>	<u>Uses</u>	<u>Source</u>
1985	Maune Roger	Jackson
1980	No Return	R. L. Polk Co., Publishers
1975	Bloomingdale John	R. L. Polk Co.
1970	CULP PRINTING CO STG	R. L. Polk Co.
1966	VACANT	Jackson
1961	Nash Alma Music Co & Studios	R. L. Polk Co.
	Nash Alma M B	R. L. Polk Co.
1925	Mrs Anna McCabe	Gate City Directory Co.

#### 209 39TH ST E

<u>Year</u>	<u>Uses</u>	<u>Source</u>
1985	No Return	Jackson
1980	Vacant	R. L. Polk Co., Publishers
1975	Shelton Kenny	R. L. Polk Co.
1970	MITCHELL STEVEN	R. L. Polk Co.
1966	KLEE KENNETH C	Jackson
1961	Klee Kenneth C	R. L. Polk Co.
1925	Fred L Rose	Gate City Directory Co.

#### 211 39TH ST E

<u>Year</u>	<u>Uses</u>	<u>Source</u>
1985	Vacant	Jackson
1975	Vacant	R. L. Polk Co.
1970	PICCADILLY FISH & CHIPS	R. L. Polk Co.
1966	TWO ELEVEN CAFE RESTR	Jackson
1961	Cottage Inn resir	R. L. Polk Co.
1925	Westport High School	Gate City Directory Co.

<u>Year</u>	<u>Uses</u>
1925	Chas Moskovitz restr

# 215 39TH ST E

<u>Year</u>	<u>Uses</u>	Sour
1975	Vacant	R. L. I
1970	VACANT	R. L. I
1966	MID TOWN BARBER SHOP	Jacks
1961	Mid Town Barber Shop	R. L. I

#### 217 39TH ST E

<u>Year</u>	<u>Uses</u>	<u>Source</u>
1975	No Return	R. L. Polk Co.
1970	NO RETURN	R. L. Polk Co.
1966	NO RETURN	Jackson
	LARKIN MARTHA W MRS	Jackson
1961	Klee 0 Wrn B	R. L. Polk Co.
	Smith lobt	R. L. Polk Co.

#### 219 39TH ST E

<u>Year</u>	<u>Uses</u>	<u>Source</u>
1970	VACANT	R. L. Polk Co.
1966	COLLEGE OFFICES	Jackson
	METROPOLITAN JUNIOR	Jackson
1961	Vacant	R. L. Polk Co.

#### 221 39TH ST E

<u>Year</u>	<u>Uses</u>	<u>Source</u>
1975	Vacant	R. L. Polk Co.
1970	VACANT	R. L. Polk Co.
1966	BALL RICHD A PRIN	Jackson
	KLEES DRUG & BOOK STORE	Jackson
1961	Klees Drug & Book Store	R. L. Polk Co.

#### <u>E 39TH ST</u>

#### 131 E 39TH ST

<u>Year</u>	<u>Uses</u>	<u>Source</u>
2006	Building	Cole Information Services
	Fast Stop Food Store	Cole Information Services
2000	FAST STO P grocery stores	R. L. Polk Co. Publishers

Gate City Directory Co.

#### rce

Polk Co. Polk Co. son Polk Co.

<u>Year</u>	<u>Uses</u>	<u>Source</u>
2000	FAST TO	R. L. Polk Co. Publishers
	E 39TH ST K C	R. L. Polk Co. Publishers
300 E 3	9TH ST	
<u>Year</u>	<u>Uses</u>	<u>Source</u>
2006	Westport Middle School	Cole Information Services
	School District Kansas Ct M	Cole Information Services
2000	elmntry sendry sch	R. L. Polk Co. Publishers
	WESTPORT MIDDLE SCHOOL	R. L. Polk Co. Publishers
330 E 3	9TH ST	
<u>Year</u>	<u>Uses</u>	<u>Source</u>
2000	Not Verified	R. L. Polk Co. Publishers
384 E 3	9TH ST	
<u>Year</u>	<u>Uses</u>	<u>Source</u>
2006	T Watson Sr	Cole Information Services
<u>GILLHA</u>	AM RD	
3800 GI	LLHAM RD	
Year	Uses	Source
<u>1 cui</u>	0000	<u>Source</u>
1925	Edw H Hart	Gate City Directory Co.
1925		
1925	Edw H Hart	
1925 3801 GI	Edw H Hart	Gate City Directory Co.
1925 3801 GI <u>Year</u>	Edw H Hart LLHAM RD <u>Uses</u>	Gate City Directory Co.
1925 3801 GI <u>Year</u> 2006	Edw H Hart LLHAM RD <u>Uses</u> Pilgrim Chapel	Gate City Directory Co. <u>Source</u> Cole Information Services
1925 3801 GI <u>Year</u> 2006	Edw H Hart LLHAM RD <u>Uses</u> Pilgrim Chapel Not Verified	Gate City Directory Co. Source Cole Information Services R. L. Polk Co. Publishers
1925 3801 GI <u>Year</u> 2006	Edw H Hart LLHAM RD <u>Uses</u> Pilgrim Chapel Not Verified Coleman Rev Elizabeth C	Gate City Directory Co. Source Cole Information Services R. L. Polk Co. Publishers R. L. Polk Co. Publishers
1925 3801 GI <u>Year</u> 2006 2000	Edw H Hart <b>LLHAM RD</b> <u>Uses</u> Pilgrim Chapel Not Verified Coleman Rev Elizabeth C PILGRIM CHAPEL religious	Gate City Directory Co. Source Cole Information Services R. L. Polk Co. Publishers R. L. Polk Co. Publishers R. L. Polk Co. Publishers
1925 3801 GI <u>Year</u> 2006 2000 1990	Edw H Hart LLHAM RD <u>Uses</u> Pilgrim Chapel Not Verified Coleman Rev Elizabeth C PILGRIM CHAPEL religious Pilgrim Lutheran Church For The Deaf	Gate City Directory Co. Source Cole Information Services R. L. Polk Co. Publishers R. L. Polk Co. Publishers R. L. Polk Co. Publishers R. L. Polk Co.
1925 <b>3801 GI</b> <u>Year</u> 2006 2000 1990 1985	Edw H Hart LLHAM RD Uses Pilgrim Chapel Not Verified Coleman Rev Elizabeth C PILGRIM CHAPEL religious Pilgrim Lutheran Church For The Deaf Pilgrim Lutheran Church For The	Gate City Directory Co. <b>Source</b> Cole Information Services R. L. Polk Co. Publishers R. L. Polk Co. Publishers R. L. Polk Co. Publishers R. L. Polk Co. Jackson
1925 <b>3801 GI</b> <u>Year</u> 2006 2000 1990 1985 1980	Edw H Hart LLHAM RD Uses Pilgrim Chapel Not Verified Coleman Rev Elizabeth C PILGRIM CHAPEL religious Pilgrim Lutheran Church For The Deaf Pilgrim Lutheran Church For The Pilgrim Lutheran Church For The	Gate City Directory Co. <b>Source</b> Cole Information Services R. L. Polk Co. Publishers R. L. Polk Co. Publishers R. L. Polk Co. Publishers R. L. Polk Co. Jackson R. L. Polk Co., Publishers
1925 <b>3801 GI</b> <u>Year</u> 2006 2000 1990 1985 1980 1975	Edw H Hart LLHAM RD Uses Pilgrim Chapel Not Verified Coleman Rev Elizabeth C PILGRIM CHAPEL religious Pilgrim Lutheran Church For The Deaf Pilgrim Lutheran Church For The Pilgrim Lutheran Church For The Pilgrim Lutheran Church For The	Gate City Directory Co. <b>Source</b> Cole Information Services R. L. Polk Co. Publishers R. L. Polk Co. Publishers R. L. Polk Co. Publishers R. L. Polk Co. Jackson R. L. Polk Co., Publishers R. L. Polk Co.
1925 <b>3801 GI</b> <u>Year</u> 2006 2000 1990 1985 1980 1975	Edw H Hart LLHAM RD Uses Pilgrim Chapel Not Verified Coleman Rev Elizabeth C PILGRIM CHAPEL religious Pilgrim Lutheran Church For The Deaf Pilgrim Lutheran Church For The Pilgrim Lutheran Church For The Pilgrim Lutheran Church For The Pilgrim Lutheran Church For The Pilgrim Lutheran Church For The	Gate City Directory Co. <b>Source</b> Cole Information Services R. L. Polk Co. Publishers R. L. Polk Co. Publishers R. L. Polk Co. Publishers R. L. Polk Co. Jackson R. L. Polk Co., Publishers R. L. Polk Co. R. L. Polk Co.
1925 <b>3801 GI</b> <u>Year</u> 2006 2000 1990 1985 1980 1975 1970	Edw H Hart LLHAM RD Uses Pilgrim Chapel Not Verified Coleman Rev Elizabeth C PILGRIM CHAPEL religious Pilgrim Lutheran Church For The Deaf Pilgrim Lutheran Church For The Pilgrim Lutheran Church For The	Gate City Directory Co. Source Cole Information Services R. L. Polk Co. Publishers R. L. Polk Co. Publishers R. L. Polk Co. Publishers R. L. Polk Co. Jackson R. L. Polk Co., Publishers R. L. Polk Co. R. L. Polk Co. R. L. Polk Co. R. L. Polk Co.
1925 <b>3801 GI</b> <u>Year</u> 2006 2000 1990 1985 1980 1975 1970	Edw H Hart LLHAM RD Uses Pilgrim Chapel Not Verified Coleman Rev Elizabeth C PILGRIM CHAPEL religious Pilgrim Lutheran Church For The Deaf Pilgrim Lutheran Church For The Pilgrim LUTHERAN CHURCH	Gate City Directory Co. Source Cole Information Services R. L. Polk Co. Publishers R. L. Polk Co. Publishers R. L. Polk Co. Publishers R. L. Polk Co. Jackson R. L. Polk Co., Publishers R. L. Polk Co. R. L. Polk Co. R. L. Polk Co. Jackson

<u>Year</u>	<u>Uses</u>	•
1956	for the Deaf	
1951	Pilgrim Lutheran Ch	
	for the Deaf	
1945	Pilgrim Lutheran Ch for the Deaf	,
3804 GILI	HAM RD	
<u>Year</u>	<u>Uses</u>	•
1925	Frank H Moore	
3807 GILI	HAM RD	
<u>Year</u>	<u>Uses</u>	,
2006	Patrick Hail	,
2000	Coleman Rev Roger L A	
	Coleman Rev Elizabeth C	
1995	Pilgrim Luth Chrch	,
1990	Vacant	
	Corcoran June J	
1985	Pilgrim Lutheran Church For The	,
	Deaf pastors study	,
1980	Pilgrim Lutheran Church For The	
	Deaf pastors study	
1975	Uhlig Walter D Rev	
1970	FERBER ALVIN E REV	
1966	FERBER ALVIN E REV e	,
1961	Ferber Alvin E Rev	
1956	Ferber Alvin E Rev	
1951	Ferber Alvin E Rev	
1945	Ferber Alvin E Rev	,

#### 3808 GILLHAM RD

<u>Year</u>	<u>Uses</u>
1925	Chas C Mill

#### 3816 GILLHAM RD

<u>Year</u>	<u>Uses</u>	<u>Source</u>
1925	Emanuel A Bondeson	Gate City Directory Co.
	Sarah Pettit	Gate City Directory Co.
1920	Clay H Alexander	Gate City Directory Co.

## <u>Source</u>

R. L. Polk Co.R. L. Polk Co.R. L. Polk Co.Gate City Directory Co.

#### <u>Source</u>

Gate City Directory Co.

#### <u>Source</u>

**Cole Information Services** R. L. Polk Co. Publishers R. L. Polk Co. Publishers **Cole Publications** R. L. Polk Co. R. L. Polk Co. Jackson Jackson R. L. Polk Co., Publishers R. L. Polk Co., Publishers R. L. Polk Co. R. L. Polk Co. Jackson R. L. Polk Co. R. L. Polk Co. R. L. Polk Co. Gate City Directory Co.

#### <u>Source</u>

Gate City Directory Co.

#### 3820 GILLHAM RD

<u>Year</u>	<u>Uses</u>	<u>Source</u>
1925	Mrs Sarah Eagle	Gate City Directory Co.
3821 GIL	LHAM RD	
<u>Year</u>	<u>Uses</u>	<u>Source</u>
2006	Nick Cave	Cole Information Services
2000	Millin Delia A	R. L. Polk Co. Publishers
	Millin Franklin R 8 + A	R. L. Polk Co. Publishers
	Lambert Thomas D	R. L. Polk Co. Publishers
	Angerermillin Delia Y	R. L. Polk Co. Publishers
	Angerer Dell	R. L. Polk Co. Publishers
1995	S J Reynolds	Cole Publications
	F Russell Millin	Cole Publications
	Dell Angerer	Cole Publications
1990	Corpenny Mym	R. L. Polk Co.
	Mi Uin Russell F	R. L. Polk Co.
1985	r Love Jimmy Dale mgmt consultant	Jackson
	Millin Russell F	Jackson
1980	Millim F Russell	R. L. Polk Co., Publishers
1975	No Return	R. L. Polk Co.
1970	VACANT	R. L. Polk Co.
	RIEDERER HENRY A HON	R. L. Polk Co.
1966	VACANT	Jackson
	RIEDERER HENRY H S	Jackson
1961	Vacant	R. L. Polk Co.
	Riederer Henry A Hon 0 L	R. L. Polk Co.
1956	Vacant	R. L. Polk Co.
	Riederer Henry A Hon	R. L. Polk Co.
1951	Wray Robt H	R. L. Polk Co.
	Riederer Henry A	R. L. Polk Co.
1945	Riederer Henry A	Gate City Directory Co.
1940	Russell Marie S Mrs	Gate City Directory Co.
1935	Crabbs Leo B	Gate City Directory Co.
1930	McPherson J J	Gate City Directory Co., Publishers
1925	John J McPherson	Gate City Directory Co.
1920	John J Mc Pherson	Gate City Directory Co.

#### 3826 GILLHAM RD

<u>Year</u>	<u>Uses</u>	<u>Source</u>
1980	No Return	R. L. Polk Co., Publishers
1925	Edw T Orear	Gate City Directory Co.
	Paul Glasse	Gate City Directory Co.
	Fred L Van Degrift	Gate City Directory Co.
	Calvin Stuart	Gate City Directory Co.
	Adolph A Heyendecker	Gate City Directory Co.
	Winthrop Apts	Gate City Directory Co.
	John Orear	Gate City Directory Co.

#### HARRISON BLVD

#### 3 HARRISON BLVD

<u>Year</u>	<u>Uses</u>	<u>Source</u>
1980	d FI Graves L	R. L. Polk Co., Publishers
	Peterson Robt W	R. L. Polk Co., Publishers
	Robinson N	R. L. Polk Co., Publishers
	Mc Dougal R	R. L. Polk Co., Publishers
	Morris W	R. L. Polk Co., Publishers
	Portlance Robt W	R. L. Polk Co., Publishers

#### LOCUST

#### 3900 LOCUST

<u>Year</u>	<u>Uses</u>	<u>Source</u>
1995	Larry W Smith	Cole Publication

#### 3909 LOCUST

<u>Year</u>	<u>Uses</u>
1995	William R Cory

#### 3914 LOCUST

<u>Year</u>	<u>Uses</u>	<u>Source</u>
1945	Mercer Clarence J	Gate City Directory Co.
	Carples Chas H	Gate City Directory Co.
1940	Vacant	Gate City Directory Co.
	Masters Bert H	Gate City Directory Co.
1935	Payne Walter E	Gate City Directory Co.
1930	Lewis Harry W	Gate City Directory Co., Publishers
	Payne Walter E	Gate City Directory Co., Publishers

ons

<u>Source</u> **Cole Publications** 

2870407-46

<u>Year</u>	<u>Uses</u>
1920	Arthur R Nelson
	Thos W Mc Clelland

#### 3916 LOCUST

<u>Year</u>	<u>Uses</u>
1945	Emerson Ruel F
	Vacant
1940	Stolberg Edwin C
	Blumberg Marie Mrs
1935	Johnson Ray
1930	Todd F B
	Johnson Andrew W
1920	Leo F Brady
	Maria L Thurber

#### 3920 LOCUST

<u>Year</u>	<u>Uses</u>
1945	Farley Jeanette H Mrs
	Vacant
	Dennington Jewell R
1940	Mc Farland Mary A
	Williamson Elmer C
1935	Erlandson C Albert
1930	Robinson Geo A
	Lundberg Oscar O
1920	Carl E Rouse contr
	Willis K Bramwell

#### 3922 LOCUST

<u>Year</u>	<u>Uses</u>
1945	Gibson Max P
1940	Kiser Martha Mrs
	Kennedy John R
1935	Settle Geo E
1930	Watson Wm A
	Richards Walter H
1920	Geo A Robinson
	Arthur F Wagner

#### <u>Source</u>

Gate City Directory Co. Gate City Directory Co.

#### <u>Source</u>

Gate City Directory Co. Gate City Directory Co. Gate City Directory Co. Gate City Directory Co. Gate City Directory Co., Publishers Gate City Directory Co., Publishers Gate City Directory Co. Gate City Directory Co.

#### <u>Source</u>

Gate City Directory Co. Gate City Directory Co., Publishers Gate City Directory Co., Publishers Gate City Directory Co. Gate City Directory Co.

#### <u>Source</u>

Gate City Directory Co. Gate City Directory Co. Gate City Directory Co. Gate City Directory Co. Gate City Directory Co., Publishers Gate City Directory Co., Publishers Gate City Directory Co. Gate City Directory Co.

#### 3924 LOCUST

<u>Year</u>	<u>Uses</u>	<u>Source</u>
1945	Engel Walter O	Gate City Directory Co.
	Rattes Bess M	Gate City Directory Co.
1940	rear Percy E	Gate City Directory Co.
	Starry Susie E Mrs	Gate City Directory Co.
	AStipe Wm D phys	Gate City Directory Co.
1935	Farley Frank W	Gate City Directory Co.
	Stipe W D phys	Gate City Directory Co.
	Orear Percey E	Gate City Directory Co.
1930	Stipe W D phys	Gate City Directory Co., Publishers
	Williams P A	Gate City Directory Co., Publishers
	Bjorklund J R	Gate City Directory Co., Publishers

#### 3928 LOCUST

<u>Year</u>	<u>Uses</u>
1945	Luckett Everett R
	Guffin Helen E
	John L Leroy
1940	AFones Chas A
	bsmt Bulkeley Martin L janitor
	AOHoyt Raymond A
	Bernauer Robt E
1935	bsmt Drake L P janitor
	Edwards Frank
	Phelps Richd K
1930	Maupin Roy C
	Maupin Harry W
	Jones Ada R Mrs
	Turner T J

## 3930 LOCUST

<u>Year</u>	<u>Uses</u>
1945	Minnick Octavius H
	Sweetin Arth G
1940	Turner Beverly S
	Gregory Jack A
1935	Lewis Cora Mrs
	Jones Jas L
	Burton Carl A

#### <u>Source</u>

Gate City Directory Co.
Gate City Directory Co.
Gate City Directory Co., Publishers

#### <u>Source</u>

Gate City Directory Co. Gate City Directory Co.

#### <u>Year</u> <u>Uses</u>

1930	Curran Arth L
	Emery G F
	Waddell R W

#### 3936 LOCUST

<u>Year</u>	<u>Uses</u>
1945	Saucke Lester H
	Cooke Lawrence S
	Taylor Elsie Mrs
1940	LOrear Richd H
	Edelbrock Cornelius E
	AShapiro Saml S
1935	Middlekauff Trent R
	Nail Wm H
1930	Holtzclaw Rudolph
	Milner Susan C Mrs

#### 3938 LOCUST

<u>Year</u>	<u>Uses</u>
1945	Landes Lester W
	Nedblake Gordon D
	Stacey John
1940	Hennessy Francis A
	Landes Lester W
	Tichenor Adaline B Mrs
1935	Adams J M
	Hamilton Earle J
	Thompson Emma Mrs
1930	Ware Martin
	Taylor Wm J

#### 3940 LOCUST

<u>Year</u>	<u>Uses</u>	<u>Source</u>
1945	Parker Chas W	Gate City Directory Co.
1940	Vacant	Gate City Directory Co.
1935	Vacant	Gate City Directory Co.
1930	Booth J N	Gate City Directory Co., Publishers

#### Source

Gate City Directory Co., Publishers Gate City Directory Co., Publishers Gate City Directory Co., Publishers

#### Source

Gate City Directory Co. Gate City Directory Co., Publishers Gate City Directory Co., Publishers

#### Source

Gate City Directory Co. Gate City Directory Co., Publishers Gate City Directory Co., Publishers

#### ~

2870407-46

# LOCUST ST

#### 3914 LOCUST ST

<u>Year</u>	<u>Uses</u>	<u>Source</u>
1985	Apartments	Jackson
	InGateley Patricia A	Jackson
	nLadd Larry T	Jackson
	nFarina R	Jackson
	BsmtBuchann Joe	Jackson
1975	Vacant	R. L. Polk Co.
	Young Harold W	R. L. Polk Co.
1970	VACANT	R. L. Polk Co.
	BSMT VACANT	R. L. Polk Co.
1966	BSMT MILLER DESSIE MRS	Jackson
	LAWERENCE HARRIET MRS	Jackson
	NO RETURN	Jackson
1961	Caldwell Robin D	R. L. Polk Co.
	bsmt Hathaway Martha J Mrs	R. L. Polk Co.
1956	Caldwell Lottie	R. L. Polk Co.
	Steel Ernest A	R. L. Polk Co.
	hsmt Carnpbell Harry J	R. L. Polk Co.
1951	Stockbridge Chas D	R. L. Polk Co.
	Hicks Aughtie	R. L. Polk Co.
1925	J J Lescher	Gate City Directory Co.
	Melvin J Shearer	Gate City Directory Co.

<u>Year</u>	<u>Uses</u>	<u>Source</u>
1985	Apartments	Jackson
	IsPainter Jeffery	Jackson
	s Streeter Richd	Jackson
	s Baier	Jackson
1980	Avila Gerardo	R. L. Polk Co., Publishers
	Ramirez Theresa C	R. L. Polk Co., Publishers
	Reed Stewart	R. L. Polk Co., Publishers
1975	Heschmeyer J Dane	R. L. Polk Co.
1970	WARD CHARLES E	R. L. Polk Co.
	GILBERT WM H	R. L. Polk Co.
1966	COZAD DAVIO J L 01 24e	Jackson
	BOYD JOANNE 7 MRS	Jackson

<u> </u>	<u>′ear</u>	<u>Uses</u>	<u>Source</u>
1	961	Mc Keown B Arline Mrs	R. L. Polk Co.
		Gerlit Betty Mrs	R. L. Polk Co.
1	956	Keyton f Henry Y	R. L. Polk Co.
		Koontz Genevieve	R. L. Polk Co.
1	951	Fincher Herman	R. L. Polk Co.
		Pack Kenneth V	R. L. Polk Co.
1	925	Louis S Higginbotham	Gate City Directory Co.
		W Kurt Miller	Gate City Directory Co.

<u>Year</u>	<u>Uses</u>	<u>Source</u>
1985	Apartments	Jackson
	nJarvis Steven	Jackson
	BsmtStepp Allan	Jackson
	InKlootwyk Neal	Jackson
	nFalta Barbara	Jackson
1980	Bsmt Vacant	R. L. Polk Co., Publishers
	May Jeffrey	R. L. Polk Co., Publishers
	Rumsey Francis A	R. L. Polk Co., Publishers
1975	Bsmt Vacant	R. L. Polk Co.
	Rumsey Francis A	R. L. Polk Co.
1970	FARLEY JEANNETTE	R. L. Polk Co.
	RUMSEY FRANCIS A	R. L. Polk Co.
	BSMT MURDOCK EDNA MRS	R. L. Polk Co.
1966	BSMT MURDOCK EDNA MRS	Jackson
	RUMSEY FRANCIS A	Jackson
	FARLEY JEANNETTE	Jackson
1961	bsmt Vacant	R. L. Polk Co.
	Ru sey Francis A	R. L. Polk Co.
	Farley Jeannetta	R. L. Polk Co.
1956	bsitnl Holloway Wm H	R. L. Polk Co.
	Rumsey Francis A	R. L. Polk Co.
	Farley Jeannette	R. L. Polk Co.
1951	Farley Jas L	R. L. Polk Co.
1925	Geo A Robinson	Gate City Directory Co.
	Lewis B Pringle	Gate City Directory Co.

#### 3922 LOCUST ST

<u>Year</u>	<u>Uses</u>	<u>Source</u>
1990	Apartments	R. L. Polk Co.
	Vacant	R. L. Polk Co.
	Turner Thos E	R. L. Polk Co.
1985	Apartments	Jackson
	I Jackson Ruth B Mrs	Jackson
	Turner Thos E	Jackson
	Potter D	Jackson
1980	Jackson Ruth B Mrs	R. L. Polk Co., Publishers
	Turner Thos E	R. L. Polk Co., Publishers
1975	Jackson Ruth B Mrs	R. L. Polk Co.
	Turner Thos E	R. L. Polk Co.
	Anderson Mabel	R. L. Polk Co.
1970	JACKSON RUTH B MRS	R. L. Polk Co.
	BSMT VACANT	R. L. Polk Co.
1966	JACKSON EUG J S	Jackson
	TURNER THOS E	Jackson
	BSMT VACANT	Jackson
1961	Jackson Eug J B	R. L. Polk Co.
	bsmt Vacant	R. L. Polk Co.
1956	Jackson Eutg J	R. L. Polk Co.
	Albriglit Delina Mrs	R. L. Polk Co.
	hsmt Vacant	R. L. Polk Co.
1951	Jackson Eug JO	R. L. Polk Co.
1925	Ralph H Bradshaw	Gate City Directory Co.
	C B Watson	Gate City Directory Co.
	Wm A Watson	Gate City Directory Co.
2024 1 00		

<u>Year</u>	<u>Uses</u>	<u>Source</u>
1985	Seburn Margaret A	Jackson
	Looghofer Jeff	Jackson
	Apartments	Jackson
	Disney Eric R	Jackson
1980	s Coffey Marjorie	R. L. Polk Co., Publishers
	s Jones	R. L. Polk Co., Publishers
	s Mc Luskie Steve	R. L. Polk Co., Publishers
	s Bahr Nell M	R. L. Polk Co., Publishers
	n Hayes S R	R. L. Polk Co., Publishers

<u>Year</u>	<u>Uses</u>	<u>Source</u>
1980	n Hodges J R	R. L. Polk Co., Publishers
	n Fournet James	R. L. Polk Co., Publishers
	Corcoran Tomas	R. L. Polk Co., Publishers
	Corcoran Ann E	R. L. Polk Co., Publishers
	Stoll Ed	R. L. Polk Co., Publishers
	Vacant	R. L. Polk Co., Publishers
1975	Rattes Bess M Mrs	R. L. Polk Co.
	Engel Vicky K	R. L. Polk Co.
	Corcoran A E	R. L. Polk Co.
1970	FLEISCHAKER ALBERT A	R. L. Polk Co.
	RATTES BESS M MRS o	R. L. Polk Co.
	HIXON MICHL	R. L. Polk Co.
1966	PRENGER HARRY J	Jackson
	RATTES BESS M MRS	Jackson
	SMITH SALLIE E	Jackson
1961	Geer Blanche	R. L. Polk Co.
	Prenger Harry J	R. L. Polk Co.
	Rattas Bess M Mrs B	R. L. Polk Co.
1956	Rattes Bess M Mrs a	R. L. Polk Co.
	Engel Walter	R. L. Polk Co.
	Merz Richd	R. L. Polk Co.
1951	Engel Walter	R. L. Polk Co.
	Dalton Grace E	R. L. Polk Co.
1925	Wm D Stipe phys	Gate City Directory Co.
	Mrs Pattie Gates	Gate City Directory Co.

<u>Year</u>	<u>Uses</u>	<u>Source</u>
1985	Apartments	Jackson
	in Fournet Inez M Mrs	Jackson
	n Hodges John R	Jackson
	nWietharn Max E	Jackson
1975	Richert Boe Paul	R. L. Polk Co.
	Wheeland Wilma H	R. L. Polk Co.
	Vacant	R. L. Polk Co.
1970	BROWN WM H	R. L. Polk Co.
	WHEELAND WILMA H	R. L. Polk Co.
	KOLB RUSSELL A	R. L. Polk Co.
1966	WHEELAND WILMA H	Jackson

<u>Year</u>	<u>Uses</u>	<u>Source</u>
1966	KOLB RUSSELL A	Jackson
	BROWN MM H	Jackson
1961	Griffin Helen E	R. L. Polk Co.
	Brown Wm H	R. L. Polk Co.
	Kolb Russell A	R. L. Polk Co.
1956	Guffin Helen E	R. L. Polk Co.
	Gay Wilbur M	R. L. Polk Co.
	Clark Sara F Mrs	R. L. Polk Co.
1951	Guffin Helen E	R. L. Polk Co.
	John Leroy	R. L. Polk Co.
	Luckett Everett R	R. L. Polk Co.
1925	Geo E Simpson	Gate City Directory Co.
	Bert B Bell	Gate City Directory Co.

<u>Year</u>	<u>Uses</u>	<u>Source</u>
1985	IsLamanna Juan Le	Jackson
	sHayes Steph R	Jackson
	s Coffey Marjorie	Jackson
	Apartments	Jackson
1975	Coffey James	R. L. Polk Co.
	Devore Edw L	R. L. Polk Co.
	Bahr Nell M	R. L. Polk Co.
1970	HAYNES RICHO	R. L. Polk Co.
	BAHR NELL M	R. L. Polk Co.
1966	EVANS NELLIE R	Jackson
	GREGORY JACK A	Jackson
1961	Wheeland Wilma H	R. L. Polk Co.
	Gregory Jack A	R. L. Polk Co.
	Evans Nellie R	R. L. Polk Co.
1956	Wheeland Wilma H	R. L. Polk Co.
	Gregory Jack A	R. L. Polk Co.
	Sweetin Arth G	R. L. Polk Co.
1951	Gregory Jack A	R. L. Polk Co.
	Sweetin Arth G	R. L. Polk Co.
1925	Robt W Waddell	Gate City Directory Co.
	Geo F Emery	Gate City Directory Co.

#### 3936 LOCUST ST

<u>Year</u>	<u>Uses</u>	<u>Source</u>
1985	Apartments	Jackson
	Is No Return	Jackson
	InJohnson Carl D	Jackson
1980	Crouch Robt M	R. L. Polk Co., Publishers
	Vacant	R. L. Polk Co., Publishers
1975	Hults K	R. L. Polk Co.
	Gibbon Richd	R. L. Polk Co.
1970	MATTER MARIE	R. L. Polk Co.
	WALSH B	R. L. Polk Co.
1966	BANKSTON DOUGLAS MRS	Jackson
	KUEHL GERTRUDE	Jackson
1961	Campbell Caltha	R. L. Polk Co.
	Bankstone Douglas Mrs	R. L. Polk Co.
1956	Campbell Caltha	R. L. Polk Co.
1951	Shelley Velma E	R. L. Polk Co.
	Bellew Ethel C Mrs	R. L. Polk Co.
	Davis Roy H	R. L. Polk Co.
1925	John W Creasey	Gate City Directory Co.
	D W Bishop	Gate City Directory Co.
	Mrs Minnette B Arnold	Gate City Directory Co.

<u>Year</u>	<u>Uses</u>	<u>Source</u>
1975	Wood L W	R. L. Polk Co.
	Berry Charles	R. L. Polk Co.
1970	TURNER WINIFRED A	R. L. Polk Co.
1966	MC CARTY ANN	Jackson
	MAGEE C	Jackson
	CUTLER THOS H MUSIC TCHR	Jackson
	HARTWELL HELEN	Jackson
1961	Magee Ada C	R. L. Polk Co.
	Crawford Tom R	R. L. Polk Co.
	Richter Carl E	R. L. Polk Co.
	Mc Carty Ann	R. L. Polk Co.
1956	Medlin Dorothy E	R. L. Polk Co.
	Richler Carl E	R. L. Polk Co.
1951	Trabue Donald B	R. L. Polk Co.
	Fleming Marie	R. L. Polk Co.

<u>Year</u>	<u>Uses</u>	<u>Source</u>
1951	Engwall Dean	R. L. Polk Co.
1925	Mrs Ella L Tracy	Gate City Directory Co.
	C P Hucke contr	Gate City Directory Co.
	Robt N Starkweather	Gate City Directory Co.
3940 LOC	CUST ST	
<u>Year</u>	<u>Uses</u>	<u>Source</u>
1985	Coutellier Connie Upstairs Generaux Shari	Jackson
1980	Coutellier Connie	R. L. Polk Co., Publishers
	d Fl Vacant	R. L. Polk Co., Publishers
	d Fl Vacant	R. L. Polk Co., Publishers
	Upper Guerra Arnold	R. L. Polk Co., Publishers
1975	Frey John R	R. L. Polk Co.
	Rickman Thos	R. L. Polk Co.
1970	VACANT	R. L. Polk Co.
1966	BRATTON CHARLES T	Jackson
1961	Bratton Chas T B	R. L. Polk Co.
1956	Bratlon Cnas T	R. L. Polk Co.
1951	Bratton Chas T o	R. L. Polk Co.
1925	Rev Henry B Jefferson	Gate City Directory Co.
	John M Booth	Gate City Directory Co.

## **MCGEE**

#### 3800 MCGEE

<u>Year</u>	<u>Uses</u>	<u>Source</u>
1995	No Current Listing	Cole Publications
1945	Halbert L H	Gate City Directory Co.
	Newhard Herbert Mrs	Gate City Directory Co.
	Richey Ben L	Gate City Directory Co.
1940	Moreland Thos L	Gate City Directory Co.
1935	Linton Walter R	Gate City Directory Co.
	Cates Geo D	Gate City Directory Co.

#### 3804 MCGEE

<u>Year</u>	<u>Uses</u>	<u>Source</u>
1995	No Current Listing	Cole Publications
1945	Barnes Edw D	Gate City Directory Co.
1940	Taylor M Virginia Mrs	Gate City Directory Co.
1935	Ricker Betty M Mrs	Gate City Directory Co.

#### 3808 MCGEE

<u>Year</u>	<u>Uses</u>
1995	No Current Listing
1945	Talge Henry J
1940	Talge Henry J
1935	Talge Henry J

#### 3812 MCGEE

<u>Year</u>	<u>Uses</u>
1995	No Current Listing
1945	Stair Edgar H
1940	Stair Edgar H
1935	Stair Edgar H

#### 3816 MCGEE

<u>Year</u>	<u>Uses</u>
1995	No Current Listing
1945	Waltner Wilfred R
1940	Waltner Wilfred R
1935	Alexander Alice C Mrs
	Alexander Clem

#### 3820 MCGEE

<u>Year</u>	<u>Uses</u>
1995	No Current Listing
1945	Ethridge Avery
1940	Ethridge Avery
1935	Alexander Alice C Mrs
	Ethridge Avery

#### 3826 MCGEE

<u>Year</u>	<u>Uses</u>
1995	No Current Listing
1945	Apartments
	Whitney Sewell F
	McCoy Lawrence
	Wormhaudt Keith
	Connell John
	Schadler Francis G
	Harris Jas H
	Leake Sarah N

#### <u>Source</u>

Cole Publications Gate City Directory Co. Gate City Directory Co. Gate City Directory Co.

#### <u>Source</u>

Cole Publications
Gate City Directory Co.
Gate City Directory Co.
Gate City Directory Co.

#### <u>Source</u>

Cole Publications Gate City Directory Co. Gate City Directory Co. Gate City Directory Co.

#### <u>Source</u>

Cole Publications Gate City Directory Co. Gate City Directory Co. Gate City Directory Co. Gate City Directory Co.

#### <u>Source</u>

Cole Publications Gate City Directory Co. Gate City Directory Co.

<u>Year</u>	<u>Uses</u>	<u>Source</u>
1945	Vacant	Gate City Director
	Quinn Gertrude J Mrs	Gate City Director
	Mitchell Sylvia M	Gate City Director
	Vacant	Gate City Director
	Coyle Mary K	Gate City Director
	Vacant	Gate City Director
1940	Sanders Ellmore F	Gate City Director
	Butcher Clara M nurse	Gate City Director
	Zieke Mary Mrs	Gate City Director
	Williams John L	Gate City Director
	Faeth Wm H	Gate City Director
	West Wm E	Gate City Director
1935	Hanley Wallace	Gate City Director
	Ridgway Mary T Mrs	Gate City Director
	Keene Guy A	Gate City Director
	West Wm E	Gate City Director
	Rothschild Morton I	Gate City Director
	Ultch Ada Mrs	Gate City Director

#### **3838 MCGEE**

<u>Year</u>	<u>Uses</u>
1945	Montrose Jack
1940	Wingate Emma J Mrs
1935	Reed Mabel A Mrs

#### 3840 MCGEE

<u>Year</u>	<u>Uses</u>
1945	Martinek Kline
	Bethmann Paul H
1940	Martinek Kline
	Bethmann Paul H
1935	Vacant

#### 3844 MCGEE

<u>Year</u>	<u>Uses</u>
1945	Waltner Minnie L Mrs
1940	Waltner Harry G
1935	Waltner Harry G

ory Co. ory Co.

#### Source

Gate City Directory Co. Gate City Directory Co. Gate City Directory Co.

#### <u>Source</u>

Gate City Directory Co. Gate City Directory Co. Gate City Directory Co. Gate City Directory Co. Gate City Directory Co.

#### <u>Source</u>

Gate City Directory Co. Gate City Directory Co. Gate City Directory Co.

#### 3845 MCGEE

<u>Uses</u>
Ms Wstprt Cmmn & Wt
Junior College
Westport Jr High School
Westport Jr High School

#### 3904 MCGEE

<u>Year</u>	<u>Uses</u>
1995	No Current Listing
1945	Reed Frances A Mrs
1940	Reed Frances A Mrs
1935	Pedersen Hans

#### 3908 MCGEE

<u>Year</u>	<u>Uses</u>
1995	No Current Listing
1945	Morgan Cecil L
1940	Bowman Wiley J
1935	Stanley Jesse R

#### 3912 MCGEE

<u>Uses</u>
No Current Listing
Brennan Anna C Mrs
Brennan Wallace E
Brennan Wallace E

#### 3916 MCGEE

<u>Year</u>	<u>Uses</u>	
1995	No Current Listing	
1945	Rupe Chas W	
	Richardson Jos A	
1940	Richardson Jos A	
	Cramm Elmer L	
	Rupe Chas W	
1935	Hayes Clarence W	
	Rupe Chas W	

#### <u>Source</u>

Cole Publications Gate City Directory Co. Gate City Directory Co. Gate City Directory Co.

#### <u>Source</u>

Cole Publications		
Gate City Directory Co.		
Gate City Directory Co.		
Gate City Directory Co.		

#### <u>Source</u>

Cole Publications Gate City Directory Co. Gate City Directory Co. Gate City Directory Co.

#### <u>Source</u>

Cole Publications Gate City Directory Co. Gate City Directory Co. Gate City Directory Co.

#### <u>Source</u>

Cole Publications Gate City Directory Co. Gate City Directory Co.

#### 3918 MCGEE

<u>Year</u>	<u>Uses</u>	<u>Source</u>
1995	K Klobnak	Cole Publications
1945	Harden J janitor	Gate City Directory Co
	Boutross Eskeya	Gate City Directory Co
	Unruh C Ross	Gate City Directory Co
	Ryder Wendell M	Gate City Directory Co
	Hyde Park Apts	Gate City Directory Co
1940	bsmt Ha rden J janitor	Gate City Directory Co
	Oppenheim Dorothy Mrs	Gate City Directory Co
	Boutross Elias	Gate City Directory Co
	Asmus Hugo C	Gate City Directory Co
	3918 20 Hyde Park Apts	Gate City Directory Co
1935	3918 20 Hyde Park Apts	Gate City Directory Co

#### 3920 MCGEE

<u>Year</u>	<u>Uses</u>	<u>Source</u>
1995	Apartments	Cole Publications
	Gib Shell	Cole Publications
	S Matthew D Taylor	Cole Publications
1945	Hyde Park Apts	Gate City Directory Co.
	Ferrell Helen M	Gate City Directory Co.
	Moffatt W W	Gate City Directory Co.
	Beverforden Marguerite L	Gate City Directory Co.
1940	3918 20 Hyde Park Apts	Gate City Directory Co.
	Thompson Alberta K Mrs	Gate City Directory Co.
	Clark Lon M	Gate City Directory Co.
	Moffatt W W	Gate City Directory Co.
1935	3918 20 Hyde Park Apts	Gate City Directory Co.
	Parker Edwin F	Gate City Directory Co.
	Munn Murdock C	Gate City Directory Co.
	Deffenbaugh Wayne S	Gate City Directory Co.
	Kirks Merritt F	Gate City Directory Co.
	Boyer Lucy	Gate City Directory Co.
	Parrott Lucy mus tchr	Gate City Directory Co.
	Mc Candless Wm L	Gate City Directory Co.
	Chisholm Harry R	Gate City Directory Co.
	Hindman Albert H	Gate City Directory Co.
	Lackland Harold B	Gate City Directory Co.
	Robinson Mary A Mrs	Gate City Directory Co.

Co. Co.

# Source

<u>Year</u>	<u>Uses</u>	<u>Source</u>
1935	Morphy Herbert L	Gate City Directory C
	Rolf Jessie H Mrs	Gate City Directory C
	Williams E L	Gate City Directory C
	Baker Ruth M Mrs	Gate City Directory C
	Peeler C Warren	Gate City Directory C
	Fisher Richd B	Gate City Directory C
	Guinn Lewis J	Gate City Directory C
	Dods Thos	Gate City Directory C
	Summerville J F	Gate City Directory C
	Means Geo J	Gate City Directory C
	Morgan Eunice A Mrs	Gate City Directory C
	Hackett Sami	Gate City Directory C
	Vacant	Gate City Directory C
	Carlson Aug	Gate City Directory C
	Rice Hallie F Mrs	Gate City Directory C

#### 3924 MCGEE

<u>Year</u>	<u>Uses</u>	<u>Source</u>
1995	Apartments	Cole Publication
	J L Hartley	Cole Publication
1945	Boyer Lucy	Gate City Direct
	Parrott Lucy mus tchr	Gate City Direct
1940	Boyer Lucy t	Gate City Direct
	Parrott Lucy mus tcnr	Gate City Direct

#### 3928 MCGEE

<u>Year</u>	<u>Uses</u>
1995	No Current Listing
1945	Isaak Arth C
1940	Dods Arth W

#### 3932 MCGEE

<u>Year</u>	<u>Uses</u>
1995	B Schulz
1945	Hindman Albert H
1940	Hindman Albert H

#### 3933 MCGEE

<u>Year</u>	<u>Uses</u>
1995	No Current Listing

Co. Co.

ns ns tory Co. tory Co. tory Co. tory Co.

#### <u>Source</u>

Cole Publications Gate City Directory Co. Gate City Directory Co.

#### <u>Source</u>

**Cole Publications** Gate City Directory Co. Gate City Directory Co.

<u>Source</u> **Cole Publications** 

<u>Year</u>	<u>Uses</u>
1945	Greiveldinger Agatha
1940	Vacant

#### 3936 MCGEE

<u>Year</u>	<u>Uses</u>
1995	No Current Listing
1945	Robinson Eug C
1940	Robinson Mary A Mrs

#### 3937 MCGEE

<u>Year</u>	<u>Uses</u>
1995	No Current Listing
1945	Morphy Herbert L
1940	Morphy Herbert L

#### 3938 MCGEE

<u>Year</u>	<u>Uses</u>
1995	No Current Listing
1945	Rolf Jessie H Mrs
1940	Rolf Jessie H Mrs

#### 3939 MCGEE

<u>Year</u>	<u>Uses</u>
1995	No Current Listing
1945	Ashford Robt A
1940	Stone Geo

#### 3940 MCGEE

<u>Year</u>	<u>Uses</u>
1945	Chaney Nora M
1940	Brewer Daphine
	Davis Mariam F Mrs
	Wyrick John

#### 3941 MCGEE

<u>Year</u>	<u>Uses</u>
1995	No Current Listing
1945	Halley Saml H
1940	Todd David H

#### <u>Source</u>

Gate City Directory Co. Gate City Directory Co.

## <u>Source</u>

Cole Publications Gate City Directory Co. Gate City Directory Co.

#### <u>Source</u>

Cole Publications Gate City Directory Co. Gate City Directory Co.

#### <u>Source</u>

Cole Publications Gate City Directory Co. Gate City Directory Co.

#### <u>Source</u>

Cole Publications Gate City Directory Co. Gate City Directory Co.

#### Source

Gate City Directory Co. Gate City Directory Co. Gate City Directory Co. Gate City Directory Co.

#### <u>Source</u>

Cole Publications Gate City Directory Co. Gate City Directory Co.

#### 3944 MCGEE

<u>Year</u>	<u>Uses</u>
1995	Ted Flowers
	Apartments
	Richard McConnell
	Jonathan L Gloor
1945	Norris F Howard contr
1940	Hedden Clyde
	Brashears Wm J
	Fenton W Richd

#### 3945 MCGEE

<u>Year</u>	<u>Uses</u>
1995	No Current Listing
1945	Steele Mary I Mrs
1940	Dods Lucinda Mrs

#### 3947 MCGEE

<u>Year</u>	<u>Uses</u>
1995	No Current Listing
1945	Summerville Jay F
1940	Summerville Jay F

#### 3948 MCGEE

<u>Year</u>	<u>Uses</u>
1995	Evalyn Lee
1945	Alley Jas O
1940	Alley Jas

#### 3949 MCGEE

isting
Evan B
nald S

#### 3950 MCGEE

<u>Year</u>	<u>Uses</u>
1995	No Current Listing
1945	Hedding Eunice
1940	Jay Leslie N jr
	Edwards Vernon H

#### <u>Source</u>

Cole Publications Cole Publications Cole Publications Cole Publications Gate City Directory Co. Gate City Directory Co. Gate City Directory Co.

#### <u>Source</u>

Cole Publications Gate City Directory Co. Gate City Directory Co.

#### <u>Source</u>

Cole Publications Gate City Directory Co. Gate City Directory Co.

#### <u>Source</u>

Cole Publications Gate City Directory Co. Gate City Directory Co.

#### <u>Source</u>

Cole Publications Gate City Directory Co. Gate City Directory Co.

# <u>Source</u>

Cole Publications Gate City Directory Co. Gate City Directory Co. Gate City Directory Co.

<u>Year</u>	<u>Uses</u>
1940	Scott Cora Mrs
	Hackett Sami S

#### 3951 MCGEE

<u>Year</u>	<u>Uses</u>
1995	No Current Listing
1945	Stuart Stanley W
1940	Stuart Stanley W

#### 3953 MCGEE

<u>Year</u>	<u>Uses</u>
1995	No Current Listing
1945	Everard Richd T
1940	Harrell Marie C Mrs

#### 3954 MCGEE

<u>Year</u>	<u>Uses</u>	<u>Source</u>
1945	Rice Wallace H real est	Gate City Dire
1940	Rice Wallace H real est	Gate City Dire

#### MCGEE ST

#### 3800 MCGEE ST

<u>Year</u>	<u>Uses</u>
1990	Batchman Kathy
1985	Snyder L L
1980	Snyder L L
1975	Vacant
1970	VACANT
1966	BERRY RUTH MRS
1961	Thompson Amy E
	Berry Naomi R Mrs
1956	De Witt Robt L

#### 3804 MCGEE ST

<u>Year</u>	<u>Uses</u>	<u>Source</u>
1990	Bums Jeff A	R. L. Polk Co.
1985	Scott Donna K	Jackson
1980	Cowden Wm	R. L. Polk Co., Publishers
1975	Vacant	R. L. Polk Co.

## Source

Gate City Directory Co. Gate City Directory Co.

## Source

**Cole Publications** Gate City Directory Co. Gate City Directory Co.

#### <u>Source</u>

**Cole Publications** Gate City Directory Co. Gate City Directory Co.

rectory Co. rectory Co.

# <u>Source</u> R. L. Polk Co. Jackson R. L. Polk Co., Publishers R. L. Polk Co. R. L. Polk Co. Jackson R. L. Polk Co. R. L. Polk Co. R. L. Polk Co.

2870407-46

<u>Year</u>	<u>Uses</u>
1970	BARNES DORA MRS
1966	BARNES DORA MRS
1961	Barnes Dora Mrs
1956	Barnes Edw D

#### 3808 MCGEE ST

<u>Year</u>	<u>Uses</u>	<u>So</u>
1990	Vacant	R. L
1985	Scott Carl A	Jac
1980	No Return 2 Hses	R. I
1975	Scott Carl W	R. I
1970	TALGE HENRY J	R. I
1966	TALGE HENRY J	Jac
1961	Talge Henry J	R. I
1956	Talge Henry J	R. I

#### 3812 MCGEE ST

<u>Year</u>	<u>Uses</u>	<u>Sourc</u>
1990	Franklin Ronald K	R. L. P
1985	Franklin Ronald K	Jackso
1975	Barton Barbara	R. L. P
1970	FLOMERFELT LA VORA MRS	R. L. P
1966	FLOMERFELT LA VORA MRS	Jackso
1961	Flomerfelt Glenn	R. L. P
1956	Flomerfelt Glenn	R. L. P

#### 3816 MCGEE ST

<u>Year</u>	<u>Uses</u>	<u>Source</u>
1990	Building	R. L. Polk Co.
	Front Ritter K	R. L. Polk Co.
	Rear Greene Marion E	R. L. Polk Co.
	d Fi Bruce Robt	R. L. Polk Co.
	d FI Vacant	R. L. Polk Co.
1985	Apartments	Jackson
	st FIPryor C	Jackson
	d FIO Heson Clovis	Jackson
	th FIBeach Maxine E	Jackson
	Thomson M E	Jackson
	eHammond M	Jackson

## <u>Source</u>

R. L. Polk Co. Jackson R. L. Polk Co. R. L. Polk Co.

#### <u>ource</u>

L. Polk Co. ckson L. Polk Co., Publishers L. Polk Co. L. Polk Co. ckson L. Polk Co. L. Polk Co.

#### <u>ce</u>

R. L. Polk Co.			
Jackson			
R. L. Polk Co.			
R. L. Polk Co.			
Jackson			
R. L. Polk Co.			
R. L. Polk Co.			

<u>Uses</u>	<u>Source</u>
Miller Wilson	R. L. Polk Co., Publishers
Gawle Valerie Mrs	R. L. Polk Co.
Vacant	R. L. Polk Co.
LAKE GERALD	R. L. Polk Co.
VACANT	Jackson
Bender Cora R	R. L. Polk Co.
Gordan Amanda F	R. L. Polk Co.
Wacek Luree C mus	R. L. Polk Co.
	Miller Wilson Gawle Valerie Mrs Vacant LAKE GERALD VACANT Bender Cora R Gordan Amanda F

#### 3820 MCGEE ST

<u>Year</u>	<u>Uses</u>	<u>Source</u>
1990	Apartments	R. L. Polk Co.
	Budiani Gary L	R. L. Polk Co.
	Ceve Ulos	R. L. Polk Co.
	Vacant	R. L. Polk Co.
1985	White R	Jackson
	wMock W Phillip	Jackson
	MainSommers S R	Jackson
	Johnson Virginia	Jackson
1980	Yuelling Ellen	R. L. Polk Co., Publishers
	Cole Terry	R. L. Polk Co., Publishers
1975	Wenninghoff Harold G	R. L. Polk Co.
1970	WENNINGHOFF HAROLD G	R. L. Polk Co.
1966	VACANT	Jackson
1961	Ethridge Vesta L Mrs	R. L. Polk Co.
	Highley Ronald E	R. L. Polk Co.
1956	Ethridge Vesta Mrs	R. L. Polk Co.

#### 3826 MCGEE ST

<u>Year</u>	<u>Uses</u>	<u>Source</u>
1990	Apartments	R. L. Polk Co.
	Vacant	R. L. Polk Co.
	Vacant	R. L. Polk Co.
	England Wm S	R. L. Polk Co.
	Williams Marie E	R. L. Polk Co.
	Vacant	R. L. Polk Co.
	Meyers Greg	R. L. Polk Co.
	White T D	R. L. Polk Co.
	Vacant	R. L. Polk Co.

1990VacantR. L. Polk Co.Sullivan KR. L. Polk Co.VacantR. L. Polk Co.1985ApartmentsJacksonNo ReturnJacksonJankovich D MJacksonMosley Josephas EJacksonBrandt Jonathan CJacksonRagen MJacksonCummins C DJacksonNo ReturnJacksonFudemberg Mark AJacksonMadden KJacksonEdder DeJacksonParker J CR. L. Polk Co., PublishersVacantR. L. Polk Co., PublishersGaynor MarkR. L. Polk Co., PublishersGander MarkR. L. Polk Co., PublishersGander MarkR. L. Polk Co., PublishersIndia David RR. L. Polk Co., PublishersGander MarkR. L. Polk Co., PublishersIndires D DR. L. Polk Co., PublishersDurfee D DR. L. Polk Co., PublishersI'ully MikeR. L. Polk Co., PublishersI'ully MikeR. L. Polk Co., PublishersYacantR. L. Polk Co.YacantR. L. Polk Co.YacantR. L. Polk Co. </th <th><u>Year</u></th> <th><u>Uses</u></th> <th><u>Source</u></th>	<u>Year</u>	<u>Uses</u>	<u>Source</u>
VacantR. L. Polk Co.1985ApartmentsJacksonNo ReturnJacksonJankovich D MJacksonMosley Josephas EJacksonBrandt Jonathan CJacksonRagen MJacksonCummins C DJacksonNo ReturnJacksonNo ReturnJacksonModen KJacksonEdder DeeJackson1980ApartmentsParker J CR. L. Polk Co., PublishersVacantR. L. Polk Co., PublishersVacantR. L. Polk Co., PublishersVacantR. L. Polk Co., PublishersGaynor MarkR. L. Polk Co., PublishersVacantR. L. Polk Co., PublishersVacantR. L. Polk Co., PublishersHonas M AR. L. Polk Co., PublishersAnderson PhilR. L. Polk Co., PublishersPart RR. L. Polk Co., PublishersPart RR. L. Polk Co., PublishersVacantR. L. Polk Co., PublishersPart RR. L. Polk Co., PublishersPart RR. L. Polk Co., PublishersVacantR. L. Polk Co.Vacant <td< td=""><td>1990</td><td>Vacant</td><td>R. L. Polk Co.</td></td<>	1990	Vacant	R. L. Polk Co.
1985ApartmentsJacksonNo ReturnJacksonJankovich D MJacksonMosley Josephas EJacksonBrandt Jonathan CJacksonRagen MJacksonCurmins C DJacksonNo ReturnJacksonFudemberg Mark AJacksonMontagnino GJacksonMadden KJacksonEdder DeeJackson1980ApartmentsParker J CR. L. Polk Co., PublishersGaynor MarkR. L. Polk Co., PublishersVacantR. L. Polk Co., PublishersGander MarkR. L. Polk Co., PublishersHonas M AR. L. Polk Co., PublishersDurfee D DR. L. Polk Co., PublishersPartt RR. L. Polk Co., PublishersTully MikeR. L. Polk Co., PublishersVacantR. L. Polk Co., PublishersVartt RR. L. Polk Co., PublishersVartt RR. L. Polk Co., PublishersVacantR. L. Polk Co., PublishersVartt RR. L. Polk Co.Cockrell GeraldR. L. Polk Co. <td></td> <td>Sullivan K</td> <td>R. L. Polk Co.</td>		Sullivan K	R. L. Polk Co.
No ReturnJacksonJankovich D MJacksonMosley Josephas EJacksonBrandt Jonathan CJacksonRagen MJacksonCurmins C DJacksonNo ReturnJacksonFudemberg Mark AJacksonMotagnino GJacksonMadden KJacksonEdder DeeJackson1980ApartmentsParker J CR. L. Polk Co., PublishersVacantR. L. Polk Co., PublishersGandor MarkR. L. Polk Co., PublishersGander MarkR. L. Polk Co., PublishersVacantR. L. Polk Co., PublishersHonas M AR. L. Polk Co., PublishersDurfee D DR. L. Polk Co., PublishersPart RR. L. Polk Co., PublishersTully MikeR. L. Polk Co., PublishersVacantR. L. Polk Co.Cackrell GeraldR. L. Polk Co.Mil		Vacant	R. L. Polk Co.
Jankovich D M Jackson Mosley Josephas E Jackson Brandt Jonathan C Jackson Ragen M Jackson Cummins C D Jackson No Return Jackson Fudemberg Mark A Jackson Montagnino G Jackson Montagnino G Jackson Madden K Jackson Edder Dee Jackson 1980 Apartments R. L. Polk Co., Publishers Parker J C R. L. Polk Co., Publishers Vacant R. L. Polk Co., Publishers Gaynor Mark R. L. Polk Co., Publishers Vacant R. L. Polk Co., Publishers Gander Mark R. L. Polk Co., Publishers Vacant R. L. Polk Co., Publishers Jurfee D D R. L. Polk Co., Publishers Part R R. L. Polk Co., Publishers Part R R. L. Polk Co., Publishers Vacant R. L. Polk Co. Milor M R. L. Polk Co. Shaffer Larry R. L. Polk Co. Halbert Paul R. L. Polk Co.	1985	Apartments	Jackson
Mosley Josephas EJacksonBrandt Jonathan CJacksonRagen MJacksonCummins C DJacksonNo ReturnJacksonFudemberg Mark AJacksonModden KJacksonEdder DeeJackson1980ApartmentsR. L. Polk Co., PublishersParker J CR. L. Polk Co., PublishersVacantR. L. Polk Co., PublishersGanger MarkR. L. Polk Co., PublishersVacantR. L. Polk Co., PublishersHonas M AR. L. Polk Co., PublishersDurfee D DR. L. Polk Co., PublishersPartt RR. L. Polk Co., PublishersPartt RR. L. Polk Co., PublishersVacantR. L. Polk Co.Cockrell GeraldR. L. Polk Co.Milor MR. L. Polk Co.Kiffer LarryR. L. Polk Co.Harms PatriciaR. L. Polk Co.Halbert PaulR. L. Polk Co.Dott HermanR. L. Polk Co.		No Return	Jackson
Brandt Jonathan CJacksonRagen MJacksonCummins C DJacksonNo ReturnJacksonFudemberg Mark AJacksonMontagnino GJacksonMadden KJacksonEdder DeeJackson1980ApartmentsR. L. Polk Co., PublishersVacantR. L. Polk Co., PublishersGaynor MarkR. L. Polk Co., PublishersVacantR. L. Polk Co., PublishersGander MarkR. L. Polk Co., PublishersHonas M AR. L. Polk Co., PublishersAnderson PhilR. L. Polk Co., PublishersDurfee D DR. L. Polk Co., PublishersPratt RR. L. Polk Co., PublishersTully MikeR. L. Polk Co., PublishersVacantR. L. Polk Co., Publishers1975ApartmentsCockrell GeraldR. L. Polk Co.Milor MR. L. Polk Co.Calvalary GeorgeannR. L. Polk Co.Harms PatriciaR. L. Polk Co.Harms PatriciaR. L. Polk Co.Habert PaulR. L. Polk Co.Dott HermanR. L. Polk Co.		Jankovich D M	Jackson
Ragen MJacksonCummins C DJacksonNo ReturnJacksonFudemberg Mark AJacksonMontagnino GJacksonMadden KJacksonEdder DeeJackson1980ApartmentsR. L. Polk Co., PublishersParker J CR. L. Polk Co., PublishersVacantR. L. Polk Co., PublishersGanger MarkR. L. Polk Co., PublishersGanger MarkR. L. Polk Co., PublishersVacantR. L. Polk Co., PublishersGander MarkR. L. Polk Co., PublishersJorfee D DR. L. Polk Co., PublishersPratt RR. L. Polk Co., PublishersPratt RR. L. Polk Co., PublishersVacantR. L. Polk Co., PublishersVacantR. L. Polk Co., PublishersVarifies D DR. L. Polk Co., PublishersPratt RR. L. Polk Co., PublishersPratt RR. L. Polk Co., PublishersVacantR. L. Polk Co., PublishersVacantR. L. Polk Co., PublishersVacantR. L. Polk Co., PublishersVacantR. L. Polk Co., Publishers1975ApartmentsVacantR. L. Polk Co.Valary GeorgeannR. L. Polk Co.Shaffer LarryR. L. Polk Co.Harres PatriciaR. L. Polk Co.Harres PatriciaR. L. Polk Co.Halbert PaulR. L. Polk Co.Dott HermanR. L. Polk Co.		Mosley Josephas E	Jackson
LagentinJacksonCummins C DJacksonNo ReturnJacksonFudemberg Mark AJacksonMontagnino GJacksonMadden KJacksonEdder DeeJackson1980ApartmentsR. L. Polk Co., PublishersParker J CR. L. Polk Co., PublishersVacantR. L. Polk Co., PublishersGaynor MarkR. L. Polk Co., PublishersVacantR. L. Polk Co., PublishersGander MarkR. L. Polk Co., PublishersVacantR. L. Polk Co., PublishersGander MarkR. L. Polk Co., PublishersHonas M AR. L. Polk Co., PublishersAnderson PhilR. L. Polk Co., PublishersDurfee D DR. L. Polk Co., PublishersPratt RR. L. Polk Co., PublishersTully MikeR. L. Polk Co., PublishersVacantR. L. Polk Co., PublishersVacantR. L. Polk Co., PublishersYacantR. L. Polk Co.Cockreil GeraldR. L. Polk Co.Milor MR. L. Polk Co.Calvalary GeorgeannR. L. Polk Co.Shaffer LarryR. L. Polk Co.Harms PatriciaR. L. Polk Co.Halbert PaulR. L. Polk Co.Dolt HermanR. L. Polk Co.		Brandt Jonathan C	Jackson
No ReturnJacksonFudemberg Mark AJacksonMontagnino GJacksonMadden KJacksonEdder DeeJackson1980ApartmentsR. L. Polk Co., PublishersParker J CR. L. Polk Co., PublishersVacantR. L. Polk Co., PublishersGaynor MarkR. L. Polk Co., PublishersVacantR. L. Polk Co., PublishersGander MarkR. L. Polk Co., PublishersGander MarkR. L. Polk Co., PublishersHonas M AR. L. Polk Co., PublishersAnderson PhilR. L. Polk Co., PublishersDurfee D DR. L. Polk Co., PublishersPratt RR. L. Polk Co., PublishersTully MikeR. L. Polk Co., PublishersVacantR. L. Polk Co., PublishersYacantR. L. Polk Co., PublishersPratt RR. L. Polk Co., PublishersTully MikeR. L. Polk Co., PublishersVacantR. L. Polk Co., PublishersYacantR. L. Polk Co., PublishersYacantR. L. Polk Co., PublishersVacantR. L. Polk Co., PublishersVacantR. L. Polk Co., PublishersVacantR. L. Polk Co., PublishersYacantR. L. Polk Co.Cockrell GeraldR. L. Polk Co.Milor MR. L. Polk Co.Calvalary GeorgeannR. L. Polk Co.Shaffer LarryR. L. Polk Co.Harms PatriciaR. L. Polk Co.Halbert PaulR. L. Polk Co.Do't HermanR. L. Polk Co.		Ragen M	Jackson
Fudemberg Mark AJacksonMontagnino GJacksonMadden KJacksonEdder DeeJackson1980ApartmentsR. L. Polk Co., PublishersParker J CR. L. Polk Co., PublishersVacantR. L. Polk Co., PublishersGaynor MarkR. L. Polk Co., PublishersVacantR. L. Polk Co., PublishersGander MarkR. L. Polk Co., PublishersGander MarkR. L. Polk Co., PublishersHonas M AR. L. Polk Co., PublishersAnderson PhilR. L. Polk Co., PublishersDurfee D DR. L. Polk Co., PublishersPratt RR. L. Polk Co., PublishersTully MikeR. L. Polk Co., PublishersVacantR. L. Polk Co.Cockrell GeraldR. L. Polk Co.Milor MR. L. Polk Co.Calvalary GeorgeannR. L. Polk Co.Harms PatriciaR. L. Polk Co.Harms PatriciaR. L. Polk Co.Harms PatriciaR. L. Polk Co.Dot HermanR. L. Polk Co.		Cummins C D	Jackson
Montagnino GJacksonMadden KJacksonEdder DeeJackson1980ApartmentsR. L. Polk Co., PublishersParker J CR. L. Polk Co., PublishersVacantR. L. Polk Co., PublishersGaynor MarkR. L. Polk Co., PublishersVacantR. L. Polk Co., PublishersGander MarkR. L. Polk Co., PublishersHonas M AR. L. Polk Co., PublishersAnderson PhilR. L. Polk Co., PublishersDurfee D DR. L. Polk Co., PublishersPratt RR. L. Polk Co., PublishersTully MikeR. L. Polk Co., PublishersVacantR. L. Polk Co., PublishersVacantR. L. Polk Co., PublishersPratt RR. L. Polk Co., PublishersVacantR. L. Polk Co., Publishers1975ApartmentsCalvalary GeorgeannR. L. Polk Co.Galvalary GeorgeannR. L. Polk Co.Harms PatriciaR. L. Polk Co.Halbert PaulR. L. Polk Co.Dolt HermanR. L. Polk Co.		No Return	Jackson
Madden KJacksonEdder DeeJackson1980ApartmentsR. L. Polk Co., PublishersParker J CR. L. Polk Co., PublishersVacantR. L. Polk Co., PublishersGaynor MarkR. L. Polk Co., PublishersVacantR. L. Polk Co., PublishersGander MarkR. L. Polk Co., PublishersHonas M AR. L. Polk Co., PublishersAnderson PhilR. L. Polk Co., PublishersDurfee D DR. L. Polk Co., PublishersPratt RR. L. Polk Co., PublishersTully MikeR. L. Polk Co., PublishersVacantR. L. Polk Co., Publishers1975ApartmentsKartherR. L. Polk Co.Cockrell GeraldR. L. Polk Co.Milor MR. L. Polk Co.Calvalary GeorgeannR. L. Polk Co.Shaffer LarryR. L. Polk Co.Harms PatriciaR. L. Polk Co.Halbert PaulR. L. Polk Co.Dolt HermanR. L. Polk Co.		Fudemberg Mark A	Jackson
Edder NeJackson1980ApartmentsR. L. Polk Co., PublishersParker J CR. L. Polk Co., PublishersVacantR. L. Polk Co., PublishersGaynor MarkR. L. Polk Co., PublishersVacantR. L. Polk Co., PublishersGander MarkR. L. Polk Co., PublishersVacantR. L. Polk Co., PublishersGander MarkR. L. Polk Co., PublishersHonas M AR. L. Polk Co., PublishersAnderson PhilR. L. Polk Co., PublishersDurfee D DR. L. Polk Co., PublishersPratt RR. L. Polk Co., PublishersTully MikeR. L. Polk Co., PublishersVacantR. L. Polk Co., Publishers1975ApartmentsApartmentsR. L. Polk Co.Cockrell GeraldR. L. Polk Co.Milor MR. L. Polk Co.Shaffer LarryR. L. Polk Co.Harms PatriciaR. L. Polk Co.Halbert PaulR. L. Polk Co.Dolt HermanR. L. Polk Co.		Montagnino G	Jackson
1980ApartmentsR. L. Polk Co., Publishers1980ApartmentsR. L. Polk Co., PublishersParker J CR. L. Polk Co., PublishersVacantR. L. Polk Co., PublishersGaynor MarkR. L. Polk Co., PublishersVacantR. L. Polk Co., PublishersVacantR. L. Polk Co., PublishersGander MarkR. L. Polk Co., PublishersHonas M AR. L. Polk Co., PublishersAnderson PhilR. L. Polk Co., PublishersDurfee D DR. L. Polk Co., PublishersPratt RR. L. Polk Co., PublishersTully MikeR. L. Polk Co., PublishersAndrus David RR. L. Polk Co., PublishersVacantR. L. Polk Co., PublishersVacantR. L. Polk Co., PublishersVacantR. L. Polk Co., Publishers1975ApartmentsRotter GeorgeannR. L. Polk Co.Milor MR. L. Polk Co.Calvalary GeorgeannR. L. Polk Co.Harms PatriciaR. L. Polk Co.Halbert PaulR. L. Polk Co.Dolt HermanR. L. Polk Co.		Madden K	Jackson
Parker J CR. L. Polk Co., PublishersVacantR. L. Polk Co., PublishersGaynor MarkR. L. Polk Co., PublishersVacantR. L. Polk Co., PublishersVacantR. L. Polk Co., PublishersGander MarkR. L. Polk Co., PublishersHonas M AR. L. Polk Co., PublishersAnderson PhilR. L. Polk Co., PublishersDurfee D DR. L. Polk Co., PublishersPratt RR. L. Polk Co., PublishersTully MikeR. L. Polk Co., PublishersVacantR. L. Polk Co., Publishers1975ApartmentsCockrell GeraldR. L. Polk Co.Milor MR. L. Polk Co.Calvalary GeorgeannR. L. Polk Co.Shaffer LarryR. L. Polk Co.Harms PatriciaR. L. Polk Co.Halbert PaulR. L. Polk Co.Dolt HermanR. L. Polk Co.		Edder Dee	Jackson
VacantR. L. Polk Co., PublishersGaynor MarkR. L. Polk Co., PublishersVacantR. L. Polk Co., PublishersGander MarkR. L. Polk Co., PublishersHonas M AR. L. Polk Co., PublishersAnderson PhilR. L. Polk Co., PublishersDurfee D DR. L. Polk Co., PublishersPratt RR. L. Polk Co., PublishersTully MikeR. L. Polk Co., PublishersVacantR. L. Polk Co., Publishers1975ApartmentsCockrell GeraldR. L. Polk Co.Milor MR. L. Polk Co.Calvalary GeorgeannR. L. Polk Co.Shaffer LarryR. L. Polk Co.Harms PatriciaR. L. Polk Co.Halbert PaulR. L. Polk Co.Dolt HermanR. L. Polk Co.	1980	Apartments	R. L. Polk Co., Publishers
Gaynor MarkR. L. Polk Co., PublishersVacantR. L. Polk Co., PublishersGander MarkR. L. Polk Co., PublishersHonas M AR. L. Polk Co., PublishersAnderson PhilR. L. Polk Co., PublishersDurfee D DR. L. Polk Co., PublishersPratt RR. L. Polk Co., PublishersTully MikeR. L. Polk Co., PublishersVacantR. L. Polk Co., PublishersInformR. L. Polk Co., PublishersShaffer LarryR. L. Polk Co.Harms PatriciaR. L. Polk Co.Halbert PaulR. L. Polk Co.Dolt HermanR. L. Polk Co.		Parker J C	R. L. Polk Co., Publishers
VacantR. L. Polk Co., PublishersGander MarkR. L. Polk Co., PublishersHonas M AR. L. Polk Co., PublishersAnderson PhilR. L. Polk Co., PublishersDurfee D DR. L. Polk Co., PublishersPratt RR. L. Polk Co., PublishersTully MikeR. L. Polk Co., PublishersAndrus David RR. L. Polk Co., PublishersVacantR. L. Polk Co., PublishersVacantR. L. Polk Co., PublishersVacantR. L. Polk Co., PublishersVacantR. L. Polk Co., Publishers1975ApartmentsCockrell GeraldR. L. Polk Co.Milor MR. L. Polk Co.Calvalary GeorgeannR. L. Polk Co.Harms PatriciaR. L. Polk Co.Halbert PaulR. L. Polk Co.Dolt HermanR. L. Polk Co.		Vacant	R. L. Polk Co., Publishers
Gander MarkR. L. Polk Co., PublishersHonas M AR. L. Polk Co., PublishersAnderson PhilR. L. Polk Co., PublishersDurfee D DR. L. Polk Co., PublishersPratt RR. L. Polk Co., PublishersTully MikeR. L. Polk Co., PublishersAndrus David RR. L. Polk Co., PublishersVacantR. L. Polk Co., PublishersVacantR. L. Polk Co., PublishersVacantR. L. Polk Co., PublishersInformR. L. Polk Co., PublishersNation MR. L. Polk Co., PublishersKilor MR. L. Polk Co.Calvalary GeorgeannR. L. Polk Co.Shaffer LarryR. L. Polk Co.Halbert PaulR. L. Polk Co.Dit HermanR. L. Polk Co.Not HermanR. L. Polk Co.Halbert PaulR. L. Polk Co.Not HermanR. L. Polk Co.Harms PatriciaR. L. Polk Co.		Gaynor Mark	R. L. Polk Co., Publishers
<ul> <li>Honas M A</li> <li>R. L. Polk Co., Publishers</li> <li>Anderson Phil</li> <li>Durfee D D</li> <li>R. L. Polk Co., Publishers</li> <li>Durfee D D</li> <li>R. L. Polk Co., Publishers</li> <li>Pratt R</li> <li>Tully Mike</li> <li>R. L. Polk Co., Publishers</li> <li>Tully Mike</li> <li>R. L. Polk Co., Publishers</li> <li>Vacant</li> <li>R. L. Polk Co., Publishers</li> <li>Vacant</li> <li>Vacant</li> <li>R. L. Polk Co., Publishers</li> <li>Prattrian</li> <li>R. L. Polk Co., Publishers</li> <li>R. L. Polk Co., Publishers</li> <li>R. L. Polk Co., Publishers</li> <li>Prattrian</li> <li>R. L. Polk Co.</li> <li>Shaffer Larry</li> <li>R. L. Polk Co.</li> <li>Harms Patricia</li> <li>R. L. Polk Co.</li> <li>Polk Co.<td></td><td>Vacant</td><td>R. L. Polk Co., Publishers</td></li></ul>		Vacant	R. L. Polk Co., Publishers
<ul> <li>Anderson Phil</li> <li>R. L. Polk Co., Publishers</li> <li>Durfee D D</li> <li>R. L. Polk Co., Publishers</li> <li>Pratt R</li> <li>R. L. Polk Co., Publishers</li> <li>Tully Mike</li> <li>R. L. Polk Co., Publishers</li> <li>Andrus David R</li> <li>R. L. Polk Co., Publishers</li> <li>Vacant</li> <li>R. L. Polk Co., Publishers</li> <li>R. L. Polk Co.</li> <li>Cockrell Gerald</li> <li>R. L. Polk Co.</li> <li>Calvalary Georgeann</li> <li>R. L. Polk Co.</li> <li>Shaffer Larry</li> <li>R. L. Polk Co.</li> <li>Harms Patricia</li> <li>Halbert Paul</li> <li>Dolt Herman</li> <li>R. L. Polk Co.</li> </ul>		Gander Mark	R. L. Polk Co., Publishers
Durfee D DR. L. Polk Co., PublishersPratt RR. L. Polk Co., PublishersTully MikeR. L. Polk Co., PublishersAndrus David RR. L. Polk Co., PublishersVacantR. L. Polk Co., PublishersVacantR. L. Polk Co., PublishersVacantR. L. Polk Co., PublishersVacantR. L. Polk Co., Publishers1975ApartmentsCockrell GeraldR. L. Polk Co.Milor MR. L. Polk Co.Calvalary GeorgeannR. L. Polk Co.Shaffer LarryR. L. Polk Co.Harms PatriciaR. L. Polk Co.Halbert PaulR. L. Polk Co.Dolt HermanR. L. Polk Co.		Honas M A	R. L. Polk Co., Publishers
Pratt RR. L. Polk Co., PublishersTully MikeR. L. Polk Co., PublishersAndrus David RR. L. Polk Co., PublishersVacantR. L. Polk Co., PublishersVacantR. L. Polk Co., PublishersVacantR. L. Polk Co., Publishers1975ApartmentsCockrell GeraldR. L. Polk Co.Milor MR. L. Polk Co.Calvalary GeorgeannR. L. Polk Co.Shaffer LarryR. L. Polk Co.Harms PatriciaR. L. Polk Co.Halbert PaulR. L. Polk Co.Dolt HermanR. L. Polk Co.		Anderson Phil	R. L. Polk Co., Publishers
Tully MikeR. L. Polk Co., PublishersAndrus David RR. L. Polk Co., PublishersVacantR. L. Polk Co., PublishersVacantR. L. Polk Co., Publishers1975ApartmentsR. L. Polk Co.Cockrell GeraldR. L. Polk Co.Milor MR. L. Polk Co.Calvalary GeorgeannR. L. Polk Co.Shaffer LarryR. L. Polk Co.Harms PatriciaR. L. Polk Co.Halbert PaulR. L. Polk Co.Dolt HermanR. L. Polk Co.		Durfee D D	R. L. Polk Co., Publishers
Andrus David RR. L. Polk Co., PublishersVacantR. L. Polk Co., PublishersVacantR. L. Polk Co., Publishers1975ApartmentsR. L. Polk Co.Cockrell GeraldR. L. Polk Co.Milor MR. L. Polk Co.Calvalary GeorgeannR. L. Polk Co.Shaffer LarryR. L. Polk Co.Harms PatriciaR. L. Polk Co.Halbert PaulR. L. Polk Co.Dolt HermanR. L. Polk Co.		Pratt R	R. L. Polk Co., Publishers
VacantR. L. Polk Co., PublishersVacantR. L. Polk Co., Publishers1975ApartmentsR. L. Polk Co.Cockrell GeraldR. L. Polk Co.Milor MR. L. Polk Co.Calvalary GeorgeannR. L. Polk Co.Shaffer LarryR. L. Polk Co.Harms PatriciaR. L. Polk Co.Halbert PaulR. L. Polk Co.Dolt HermanR. L. Polk Co.		Tully Mike	R. L. Polk Co., Publishers
VacantR. L. Polk Co., Publishers1975ApartmentsR. L. Polk Co.Cockrell GeraldR. L. Polk Co.Milor MR. L. Polk Co.Calvalary GeorgeannR. L. Polk Co.Shaffer LarryR. L. Polk Co.Harms PatriciaR. L. Polk Co.Halbert PaulR. L. Polk Co.Dolt HermanR. L. Polk Co.		Andrus David R	R. L. Polk Co., Publishers
1975ApartmentsR. L. Polk Co.Cockrell GeraldR. L. Polk Co.Milor MR. L. Polk Co.Calvalary GeorgeannR. L. Polk Co.Shaffer LarryR. L. Polk Co.Harms PatriciaR. L. Polk Co.Halbert PaulR. L. Polk Co.Dolt HermanR. L. Polk Co.		Vacant	R. L. Polk Co., Publishers
Cockrell GeraldR. L. Polk Co.Milor MR. L. Polk Co.Calvalary GeorgeannR. L. Polk Co.Shaffer LarryR. L. Polk Co.Harms PatriciaR. L. Polk Co.Halbert PaulR. L. Polk Co.Dolt HermanR. L. Polk Co.		Vacant	R. L. Polk Co., Publishers
Milor MR. L. Polk Co.Calvalary GeorgeannR. L. Polk Co.Shaffer LarryR. L. Polk Co.Harms PatriciaR. L. Polk Co.Halbert PaulR. L. Polk Co.Dolt HermanR. L. Polk Co.	1975	Apartments	R. L. Polk Co.
Calvalary GeorgeannR. L. Polk Co.Shaffer LarryR. L. Polk Co.Harms PatriciaR. L. Polk Co.Halbert PaulR. L. Polk Co.Dolt HermanR. L. Polk Co.		Cockrell Gerald	R. L. Polk Co.
Shaffer LarryR. L. Polk Co.Harms PatriciaR. L. Polk Co.Halbert PaulR. L. Polk Co.Dolt HermanR. L. Polk Co.		Milor M	R. L. Polk Co.
Harms PatriciaR. L. Polk Co.Halbert PaulR. L. Polk Co.Dolt HermanR. L. Polk Co.		Calvalary Georgeann	R. L. Polk Co.
Halbert PaulR. L. Polk Co.Dolt HermanR. L. Polk Co.		Shaffer Larry	R. L. Polk Co.
Dolt Herman R. L. Polk Co.		Harms Patricia	R. L. Polk Co.
		Halbert Paul	R. L. Polk Co.
Homan Steve R. L. Polk Co.		Dolt Herman	R. L. Polk Co.
		Homan Steve	R. L. Polk Co.

<u>Year</u>	<u>Uses</u>	<u>Source</u>
1975	Vacant	R. L. Polk Co.
	Kitchen Mike	R. L. Polk Co.
	Davison Stewart	R. L. Polk Co.
	Kester Jim	R. L. Polk Co.
1970	VACANT	R. L. Polk Co.
	SORENSEN K L	R. L. Polk Co.
	ERVIN JOHN E	R. L. Polk Co.
	VACANT	R. L. Polk Co.
	BLACKMAN WM R	R. L. Polk Co.
	HARMS PATRICIA A	R. L. Polk Co.
	EDWARDS SHARRON	R. L. Polk Co.
	VACANT	R. L. Polk Co.
	MC GUIRK S T	R. L. Polk Co.
	CLOSTERMAN C	R. L. Polk Co.
	MALONE ROGAN	R. L. Polk Co.
	MUEAKS PETER	R. L. Polk Co.
	FORTHUN AUDELLE	R. L. Polk Co.
	APARTMENTS	R. L. Polk Co.
1966	APARTMENTS	Jackson
	RIEGEL ETHEL MRS	Jackson
	DICKERSON JOHN F	Jackson
	NO RETURN	Jackson
	SANDERS EUG	Jackson
	CHEZEM OPAL R MRS	Jackson
	PATEJDL MICHL	Jackson
	VACANT	Jackson
	VACANT	Jackson
	ALBRIGHT A KIRK JR	Jackson
	VACANT	Jackson
	NO RETURN	Jackson
	VACANT	Jackson
	BSMT VACANT	Jackson
1961	Apartments	R. L. Polk Co.
	Bailey Wallace R	R. L. Polk Co.
	Vacant	R. L. Polk Co.
	Wilson Carrol H	R. L. Polk Co.
	Duran Gladys Mrs	R. L. Polk Co.
	Hood Cary	R. L. Polk Co.

<u>Year</u>	<u>Uses</u>	<u>Source</u>	
1961	Cowley Helene N	R. L. Polk Co.	
	Bennett Howard L	R. L. Polk Co.	
	Caufield Lillie Mrs	R. L. Polk Co.	
	Katekaro Kenneth K	R. L. Polk Co.	
	Scott Virgil	R. L. Polk Co.	
	Vacant	R. L. Polk Co.	
	Miller Mary M	R. L. Polk Co.	
	Miller Fred N	R. L. Polk Co.	
	bsmt Vacant	R. L. Polk Co.	
1956	Apartments	R. L. Polk Co.	
	bsmt Vacant	R. L. Polk Co.	
	Vacant	R. L. Polk Co.	
	Carleton Chas	R. L. Polk Co.	
	Duran Gladys	R. L. Polk Co.	
	Menninger Edw J	R. L. Polk Co.	
	Vacant	R. L. Polk Co.	
	Morgan Harry L	R. L. Polk Co.	
	Driscoll Edw L	R. L. Polk Co.	
	Claxton Donald L	R. L. Polk Co.	
	Miller Ferd N	R. L. Polk Co.	
	Bresleara Willis	R. L. Polk Co.	
	Eggert David	R. L. Polk Co.	
	Vandeventer Thos C	R. L. Polk Co.	
	Between E 36th and E 8th changed to Gillham rd	R. L. Polk Co.	
3838 MCG	EE ST		
<u>Year</u>	<u>Uses</u>	<u>Source</u>	
1956	Montrose Jack H	R. L. Polk Co.	
3840 MCGEE ST			
<u>Year</u>	<u>Uses</u>	<u>Source</u>	
1956	dentist	R. L. Polk Co.	
	Stroeter Geo W	R. L. Polk Co.	
3844 MCGEE ST			
<u>Year</u>	<u>Uses</u>	<u>Source</u>	
1956	Waltner Minnie L Mrs 6g	R. L. Polk Co.	

# 3845 MCGEE ST

<u>Year</u>	<u>Uses</u>	<u>Source</u>
1990	Westport Middle School	R. L. Polk Co.
1985	Westport Junior High School	Jackson
1980	Westport Junior High School	R. L. Polk Co., Publishers
1975	Manual High School	R. L. Polk Co.
1970	MANUEL HIGH SCHOOL	R. L. Polk Co.
1966	METROPOLITAN JUNIOR	Jackson
	COLLEGE	Jackson
1961	Junior College of Kansas City	R. L. Polk Co.
1956	Junior College	R. L. Polk Co.

# 3904 MCGEE ST

<u>Year</u>	<u>Uses</u>	<u>Source</u>
1990	d Fl Vacant	R. L. Polk Co.
	d Fl Vacant	R. L. Polk Co.
	st FI Barretto Al	R. L. Polk Co.
	Apartments	R. L. Polk Co.
1985	Saenz Mario	Jackson
	Hipolito	Jackson
1980	Saenz Enrique	R. L. Polk Co., Publishers
1975	Saenz Enrique	R. L. Polk Co.
1970	CHRANE WM H	R. L. Polk Co.
1966	CRANE WALTER H a	Jackson
1961	Bush Allen C	R. L. Polk Co.
	Barenberg Maurice	R. L. Polk Co.
	Beck Alvin	R. L. Polk Co.
1956	Wheeler Ted R	R. L. Polk Co.

# 3908 MCGEE ST

<u>Year</u>	<u>Uses</u>	<u>Source</u>
1990	Apartments	R. L. Polk Co.
	Vacant	R. L. Polk Co.
	Vacant	R. L. Polk Co.
	Soils Gilberto	R. L. Polk Co.
	Vacant	R. L. Polk Co.
	Vacant	R. L. Polk Co.
1985	Apartments	Jackson
	Lopez Henry G	Jackson
	Mucia Beatriz	Jackson

<u>Year</u>	<u>Uses</u>	<u>Source</u>
1985	Lerma	Jackson
	Solis Gilberto	Jackson
	Solis Jose	Jackson
1980	Apartments	R. L. Polk Co., Publishers
	Murcia Beatrice	R. L. Polk Co., Publishers
	Lopez Enrique	R. L. Polk Co., Publishers
	Cole Terry	R. L. Polk Co., Publishers
	Munoz Juan	R. L. Polk Co., Publishers
	Vacant	R. L. Polk Co., Publishers
	Ramos Ramundo	R. L. Polk Co., Publishers
1975	Apartments	R. L. Polk Co.
	Anderson Wm	R. L. Polk Co.
	Murcia Beatrix	R. L. Polk Co.
	Valasquez Pedro	R. L. Polk Co.
	Vacant	R. L. Polk Co.
1970	LIVINGSTON DANL B	R. L. Polk Co.
	ROBERTS MIKE	R. L. Polk Co.
	ANDERSON WM	R. L. Polk Co.
1966	WILSON ANNA M B	Jackson
	STAKLEY JOHN R	Jackson
	HEIM JOHN	Jackson
	ANDERSON WM	Jackson
	YOUNG JIM	Jackson
1961	Wilson Anna M	R. L. Polk Co.
	Hess Bonnie Mrs	R. L. Polk Co.
1956	Wilson Anna M	R. L. Polk Co.
3912 MCC	GEE ST	
<u>Year</u>	<u>Uses</u>	<u>Source</u>
1990	Vacant	R. L. Polk Co.
1985	Vacant	Jackson
1980	Peak Clarence	R. L. Polk Co., Publishers
1975	Peak David	R. L. Polk Co.
1970	STUART LEROY	R. L. Polk Co.
	ANDERSON WM	R. L. Polk Co.
1966	JAHANGIR AZMA	Jackson
	KEENY CHARLES	Jackson
	SAEGER MAYBELLE C	Jackson

1961

Rector Sue F

R. L. Polk Co.

### <u>Year</u> <u>Uses</u>

1956 Rector Glenn A

# <u>Source</u>

R. L. Polk Co.

# 3915 MCGEE ST

<u>Year</u>	<u>Uses</u>	<u>Source</u>
1990	Entrance	R. L. Polk Co.
	Westport High School Side	R. L. Polk Co.
1985	Entrance	Jackson
	Westport High School Side	Jackson

# 3916 MCGEE ST

<u>Year</u>	<u>Uses</u>
1975	Vacant
	Vacant
	No Return
	Apartments
1970	BERNAL LYDIA
	LIPOSCHAK MARLENE
	BENSON JANET MRS
1966	BENSON JANET MRS
	MC GRAW GRACE
1961	Sherry Edith H Mrs
	Wyland Arlene
	Harley G Leon
	Clou hley John P
1956	Harley G Leon

### 3918 MCGEE ST

<u>Year</u>	<u>Uses</u>	<u>Source</u>
2006	Lazarus Earvin	Cole Information Services
	JI Maintenance & Mechanical	Cole Information Services
	Chigh L Kaim	Cole Information Services
	Sally Vanidestine	Cole Information Services
2000	Seawood S	R. L. Polk Co. Publishers
	N Not Verified	R. L. Polk Co. Publishers
	N Braun Christopher J	R. L. Polk Co. Publishers
1990	Hyde Park Apartments	R. L. Polk Co.
	n Mertz J S	R. L. Polk Co.
	n Vacant	R. L. Polk Co.
	n Draper Lester	R. L. Polk Co.

# Polk Co.

# <u>Source</u>

R. L. Polk Co.
R. L. Polk Co.
Jackson
Jackson
R. L. Polk Co.

<u>Year</u>	<u>Uses</u>	<u>Source</u>
1985	Hyde Park Apartments	Jackson
	In Draper Delores	Jackson
	IsWilson Pearl E	Jackson
	n Swopes Florence L	Jackson
	nAldis Roby	Jackson
	Volle Doug	Jackson
	s Wohtert L M	Jackson
	s Moore Evin pntr	Jackson
1980	Hyde Park Apartments	R. L. Polk Co., Publishers
	n Draper Lester	R. L. Polk Co., Publishers
	s Vacant	R. L. Polk Co., Publishers
	n Habermehl R	R. L. Polk Co., Publishers
	n Vacant	R. L. Polk Co., Publishers
	s Ellsworth Y C	R. L. Polk Co., Publishers
	s Wohlert Linda M	R. L. Polk Co., Publishers
	a Vacant	R. L. Polk Co., Publishers
1975	Hyde Park Apartments	R. L. Polk Co.
	n Draper Lester	R. L. Polk Co.
	s No Return	R. L. Polk Co.
	n Kennedy Rose M Mrs	R. L. Polk Co.
	n Boutross Eskeya	R. L. Polk Co.
1970	HYDE PARK APARTMENTS	R. L. Polk Co.
	DRAPER LESTER	R. L. Polk Co.
	KENNEDY ROSE M MRS	R. L. Polk Co.
	BOUTROSS ESKEYA	R. L. Polk Co.
	STEINIG M W	R. L. Polk Co.
1966	HYDE PARK APARTMENTS	Jackson
	DRAPER LESTER	Jackson
	KENNEDY ROSE M MRS	Jackson
	BOUTROSS ESKEYA	Jackson
	KIRCHER JAMES G	Jackson
1961	3918 20 Yfyde Park Apts	R. L. Polk Co.
	Boutross Eskeya	R. L. Polk Co.
	Draper Lester	R. L. Polk Co.
	Ramsey Wanda	R. L. Polk Co.
	Lee Baxter L	R. L. Polk Co.
1956	3918 20 Hyde Park Apts	R. L. Polk Co.
	Boutross Eskye	R. L. Polk Co.

<u>Year</u>	<u>Uses</u>	<u>Source</u>
1956	Timmons Mary J Mrs	R. L. Polk Co.
	Cohen Maynard	R. L. Polk Co.
3920 MCG	GEE ST	
<u>Year</u>	<u>Uses</u>	<u>Source</u>
2006	Mary Brown	Cole Information Services
2000	S Williams Royale M o	R. L. Polk Co. Publishers
	S 2 S Not Verified 2 Apts	R. L. Polk Co. Publishers
	Zajicek Daniel J	R. L. Polk Co. Publishers
1990	Apartments	R. L. Polk Co.
	s Vacant	R. L. Polk Co.
	s Carr Cheryl	R. L. Polk Co.
	s Vacant	R. L. Polk Co.
1966	NO RETURN	Jackson
1961	Asjes Hugh D	R. L. Polk Co.
	Rowlett Donald E	R. L. Polk Co.
	3918 20 Yfyde Park Apts	R. L. Polk Co.
	Kircher Jas G	R. L. Polk Co.
1956	Maxwell John L	R. L. Polk Co.
	Ferrell Hellen M	R. L. Polk Co.
	Kircher Jas G	R. L. Polk Co.
	3918 20 Hyde Park Apts	R. L. Polk Co.
3924 MCG	SEE ST	

### 3924 MCGEE ST

<u>Year</u>	<u>Uses</u>	<u>Source</u>
2006	Larry J Klobnak	Cole Information Services
	Joan L Klobnak	Cole Information Services
2000	Harley J L	R. L. Polk Co. Publishers
	INTERIORS BY PHOEBE	R. L. Polk Co. Publishers
	busn svcs	R. L. Polk Co. Publishers
	Klobnak Larry J 0+ A	R. L. Polk Co. Publishers
1990	Klobnak Larry J O	R. L. Polk Co.
	Interiors By Phobe interior decorating	R. L. Polk Co.
1985	Klobnak Larry	Jackson
1980	Broskow Bruce	R. L. Polk Co., Publishers
1975	Parrott Lucy mus tchr	R. L. Polk Co.
1970	PARROTT LUCY MUS TCHR	R. L. Polk Co.
1966	PARROTT LUCY MUS TCHR	Jackson
1961	bsmt Vacant	R. L. Polk Co.

<u>Year</u>	<u>Uses</u>
1961	Parrott Lucy 8 mus tchr
1956	bsmt Adair Laura L Mrs
	Parrott Lucy mus tchr

### 3928 MCGEE ST

<u>Year</u>	<u>Uses</u>
2006	No Current Listing
2000	Koop Johnnie E
1990	Childrass Veronic
1985	Duggan Peter
1980	Hayden Robt L
1975	Hayden Robt L
1970	FOSHEE CHARLES W
1966	FOSHEE CHARLES W
1961	Foshee Chas W
1956	Foshee Chas W

### 3932 MCGEE ST

<u>Year</u>	<u>Uses</u>
2006	Sweeden Construction Lic
	Renee L Sweeden
2000	Schulz Brent
1990	Hindman Albert H
1985	Hindman Albert H
1980	Hindman Albert H
1975	Hindman Albert H
1970	HINDMAN ALBERT H
1966	HINOMAN ALBERT H
1961	Hindman Albert H
1956	Hindman Albert H

### 3933 MCGEE ST

<u>Year</u>	<u>Uses</u>	<u>Source</u>
1990	Abnos Oliver	R. L. Pol
1985	Vacant	Jackson
1980	Greiveldinger Agatha	R. L. Pol
1975	White Agatha E Mrs	R. L. Pol
1970	GREIVELDINGER AGATHA E MRS	R. L. Pol
1966	GREIVELDINGER AGATHA E	Jackson

# <u>Source</u>

R. L. Polk Co. R. L. Polk Co. R. L. Polk Co.

# <u>Source</u>

Cole Information Services
R. L. Polk Co. Publishers
R. L. Polk Co.
Jackson
R. L. Polk Co., Publishers
R. L. Polk Co.
R. L. Polk Co.
Jackson
R. L. Polk Co.
R. L. Polk Co.

# <u>Source</u>

Cole Information Services
Cole Information Services
R. L. Polk Co. Publishers
R. L. Polk Co.
Jackson
R. L. Polk Co., Publishers
R. L. Polk Co.
R. L. Polk Co.
Jackson
R. L. Polk Co.
R. L. Polk Co.

# <u>Source</u>

olk Co. n olk Co., Publishers olk Co. olk Co. n

<u>Year</u>	<u>Uses</u>	<u>Source</u>
1966	MRS B	Jackson
1961	Greiveldinger Agatha Mrs	R. L. Polk Co.
1956	Greiveldinger Agatha Mrs	R. L. Polk Co.
3936 MC	GEE ST	
<u>Year</u>	<u>Uses</u>	<u>Source</u>
2006	Sam Leroy Howell Jr	Cole Information Services
2000	Mi+ a	R. L. Polk Co. Publishers
	Young Sean T & Elizabeth	R. L. Polk Co. Publishers
1990	No Return	R. L. Polk Co.
1985	Wagner	Jackson
1980	Apartments	R. L. Polk Co., Publishers
	Vacant	R. L. Polk Co., Publishers
	Winston	R. L. Polk Co., Publishers
	Merkle	R. L. Polk Co., Publishers
	Carter Phyllis	R. L. Polk Co., Publishers
	Smith Mickey L	R. L. Polk Co., Publishers
1975	Smith Mickey	R. L. Polk Co.
1970	WILLIAMS J P	R. L. Polk Co.
1966	BICKNER GLEN E	Jackson
	FUNK CONLEY	Jackson
1961	Bickner Glen E 8 JE	R. L. Polk Co.
	Hookham Robt	R. L. Polk Co.
	Raney David	R. L. Polk Co.
1956	Bickner Glen E	R. L. Polk Co.

# 3937 MCGEE ST

<u>Uses</u>	<u>Source</u>
Building	R. L. Polk Co.
st Fi Smith Haywood	R. L. Polk Co.
d Fl OSullivan	R. L. Polk Co.
d Fl Abnos Damon	R. L. Polk Co.
Findley Ron	Jackson
Lane Edw G	Jackson
nd Flinnes Ann	Jackson
d FlWallace Dennis	Jackson
Vacant	R. L. Polk Co., Publishers
No Return	R. L. Polk Co.
WUNNICKE OTTO H	R. L. Polk Co.
	Building st Fi Smith Haywood d FI OSullivan d FI Abnos Damon Findley Ron Lane Edw G nd FIInnes Ann d FIWallace Dennis Vacant No Return

<u>Year</u>	<u>Uses</u>	<u>Source</u>
1966	WUNNICKS OTTC H B	Jackson
1961	Wright Sally H	R. L. Polk Co.
	Stafford Jesse L	R. L. Polk Co.
	Hauschel Jim J	R. L. Polk Co.
	Sloan R G	R. L. Polk Co.
	Darby Eug M	R. L. Polk Co.
	Westport Nursing Home	R. L. Polk Co.
	Hull Faye	R. L. Polk Co.
	Furber Josephine A Mrs	R. L. Polk Co.
	Brown Wmi	R. L. Polk Co.
	Preuett Harold D	R. L. Polk Co.
	Wunnicke Otto	R. L. Polk Co.
	Thompson Ronald	R. L. Polk Co.
	Hollingsworth Mae Mrs	R. L. Polk Co.
1956	Morphy Herbert L	R. L. Polk Co.

# 3938 MCGEE ST

<u>Year</u>	<u>Uses</u>	<u>Source</u>
2006	No Current Listing	Cole Information Services
2000	Williams Christopher A	R. L. Polk Co. Publishers
	Laurie E + A	R. L. Polk Co. Publishers
1990	Williams Christopher	R. L. Polk Co.
1985	Atterborry Vernon L	Jackson
	Ducrunt Charles D	Jackson
1980	Jones Scott	R. L. Polk Co., Publishers
	Vacant	R. L. Polk Co., Publishers
	Montana David	R. L. Polk Co., Publishers
	Apartments	R. L. Polk Co., Publishers
1975	Suggs Darlene	R. L. Polk Co.
1970	EHLERS VIRGINIA	R. L. Polk Co.
	WHITE PAUL A	R. L. Polk Co.
1966	NO RETURN	Jackson
1956	Lightfoot Park B	R. L. Polk Co.
	Weber Derral W	R. L. Polk Co.
3939 MCGEE ST		

# YearUsesSource1990Mc Kenna LeighR. L. Polk Co.1985VacantJackson

### <u>Year</u> <u>Uses</u>

1980	Phillips M L
1975	Furber Josephine A Mrs
1970	FURBER JOSEPHINE A MRS
1966	FURBER JOSEPHINE A MRS B
1956	Hoover Robt L

# 3940 MCGEE ST

<u>Year</u>	<u>Uses</u>
2000	Wiehe Debra G EM
1990	Vacant
1985	Westport Nursing Home
1980	Westport Nursing Home
1975	Westport Nursing Home
1970	WESTPORT NURSING HOME
1966	WESTPORT NURSING HOME
1956	Westport Rest Home

# 3941 MCGEE ST

<u>Year</u>	<u>Uses</u>
1990	Darby Mancene Mrs
1985	Darby Eug
1980	Darby Eug
1975	Darby Eug M
1970	DARBY EUG M
1966	DARBY EUG M 0 L
1956	Gibbons Wm S

# 3944 MCGEE ST

<u>Year</u>	<u>Uses</u>	<u>Source</u>
2000	1 Not Verified	R. L. Polk Co. Publishers
1990	Apartments	R. L. Polk Co.
	Mc Connell Medlin	R. L. Polk Co.
	Vacant	R. L. Polk Co.
	Gloor Jon L	R. L. Polk Co.
	Buck Don	R. L. Polk Co.
	Kinder L	R. L. Polk Co.
1985	Apartments	Jackson
	Welch Harry S Jr	Jackson
	Faust	Jackson

# <u>Source</u>

R. L. Polk Co., Publishers
R. L. Polk Co.
R. L. Polk Co.
Jackson
R. L. Polk Co.

# <u>Source</u>

R. L. Polk Co. Publishers
R. L. Polk Co.
Jackson
R. L. Polk Co., Publishers
R. L. Polk Co.
R. L. Polk Co.
Jackson
R. L. Polk Co.

# <u>Source</u>

R. L. Polk Co.
Jackson
R. L. Polk Co., Publishers
R. L. Polk Co.
R. L. Polk Co.
Jackson
R. L. Polk Co.

R. L. Polk Co. Publishers
R. L. Polk Co.
Jackson
Jackson
Jackson

<u>Year</u>	<u>Uses</u>	<u>Source</u>
1985	Gloor Jon L	Jackson
	Mc Connell Medlin	Jackson
	Hull Greg G	Jackson
1980	Apartments	R. L. Polk Co., Publishers
	Vacant	R. L. Polk Co., Publishers
1975	Apartments	R. L. Polk Co.
	No Return	R. L. Polk Co.
	No Return	R. L. Polk Co.
	Sellman Mike	R. L. Polk Co.
	Lunday Cora	R. L. Polk Co.
	Carrillo Carlos	R. L. Polk Co.
1970	APARTMENTS	R. L. Polk Co.
	SLOAN RICHO G	R. L. Polk Co.
	ZALANKA JOHN	R. L. Polk Co.
	STEWART VIRGINIA W MRS	R. L. Polk Co.
	YOUNG VANECIA	R. L. Polk Co.
1966	APARTMENTS	Jackson
	SLOAN RICHD G	Jackson
	WEBER LINDA	Jackson
	RAY JAMES	Jackson
	BIRD KENNETH H	Jackson
	COOK BETTE A	Jackson
1956	Norris Virginia R Mrs	R. L. Polk Co.
3945 MC	GEE ST	
<u>Year</u>	<u>Uses</u>	<u>Source</u>

<u>Year</u>	<u>Uses</u>	<u>Source</u>
1990	Bernal Richd E	R. L. Polk Co.
1985	Bemal Richd E	Jackson
1980	No Return	R. L. Polk Co., Publishers
1975	Steele Mary I Mrs	R. L. Polk Co.
1970	STEELE MARY I MRS	R. L. Polk Co.
1966	5 TEELE MARY I MRS	Jackson
1961	Steele Mary I Mrs	R. L. Polk Co.
	Dominik Rose A Mrs nurse	R. L. Polk Co.
1956	Steele Mary I Mrs s	R. L. Polk Co.
3947 MCGEE ST		

<u>Year</u>	<u>Uses</u>	<u>Source</u>
1990	Hemandez Felix V	R. L. Polk Co.

<u>Year</u>	<u>Uses</u>
1985	Hemendez Felix
1980	Hecnandez Felix V
1975	Hernandez Felix V
1970	HERNANDEZ FELIX G
1966	VACANT
1961	Summerville Maude R Mrs
1956	Sumnimerville Maude R

# 3948 MCGEE ST

<u>Year</u>	<u>Uses</u>
2006	Rita L Price Kalmus
	Shawn M Kalmus
2000	3948 3950 Not Verified 2 Hses
1990	Allen Gary
1985	Lee Gary
1980	Faly Cecil F Mrs
1975	Ealy Cecil F Mrs
1970	EALY CECIL F MRS
1966	EALY CECIL F MRS B
	YOUNG BURT
1961	Ealy Cecil Mrs
1956	Ealy Cecil Mrs

# 3949 MCGEE ST

<u>Year</u>	<u>Uses</u>
1990	Vacant
1985	Hernandez Felix S
1980	Hernandez Felix Jr
1975	Procter Nina
1970	PROCTOR NOAH L
1966	PROCTOR NOAH L B
1961	Proctor Noah L
1956	Proctor Noah L

# 3950 MCGEE ST

<u>Uses</u>

<u>Year</u>

# <u>Source</u>

Jackson
R. L. Polk Co., Publishers
R. L. Polk Co.
R. L. Polk Co.
Jackson
R. L. Polk Co.
R. L. Polk Co.

### Source

Cole Information Services Cole Information Services R. L. Polk Co. Publishers R. L. Polk Co. Jackson R. L. Polk Co., Publishers R. L. Polk Co. Jackson Jackson R. L. Polk Co. R. L. Polk Co. R. L. Polk Co.

# <u>Source</u>

R. L. Polk Co.
Jackson
R. L. Polk Co., Publishers
R. L. Polk Co.
R. L. Polk Co.
Jackson
R. L. Polk Co.
R. L. Polk Co.

# <u>Source</u>

2006	Jackie F Ulivarri	Cole Information Services
2000	3948 3950 Not Verified 2 Hses	R. L. Polk Co. Publishers
1990	No Return	R. L. Polk Co.

<u>Source</u>

<u>Year</u>	<u>Uses</u>	<u>Source</u>
1985	ilivarri Jock F	Jackson
1980	Vacant	R. L. Polk Co., Publishers
1975	No Return	R. L. Polk Co.
1970	COLLINS MICHL L	R. L. Polk Co.
1966	BSMT VACANT	Jackson
	NIEHUES RAYMOND J	Jackson
1961	Rainey Gayle	R. L. Polk Co.
	Niehues Raymond J	R. L. Polk Co.
	bsmt Vacant	R. L. Polk Co.
1956	Airheart Eunice G Mrs	R. L. Polk Co.

### 3951 MCGEE ST

# <u>Year</u><u>Uses</u>

1990	Roby Pius B	R. L. Polk Co.
1985	Roby Pius B	Jackson
1980	Rogers Stanley	R. L. Polk Co., Publishers
1975	No Return	R. L. Polk Co.
1970	HAMMOND MOLLIE MRS	R. L. Polk Co.
1966	HAMMOND TWAIN	Jackson
	CHIROPRACTOR	Jackson
1961	White Evelyn D Mrs	R. L. Polk Co.
1956	Wedding Herbert C	R. L. Polk Co.
	White Wm A	R. L. Polk Co.

# 3953 MCGEE ST

<u>Year</u>	<u>Uses</u>	<u>Source</u>
1990	Vacant	R. L. Polk Co.
1985	No Return	Jackson
1980	Barnes Richd L	R. L. Polk Co., Publishers
1975	0De U P K	R. L. Polk Co.
1970	NO RETURN	R. L. Polk Co.
1966	MOORE GENE	Jackson
1961	Combs Ann E Mrs	R. L. Polk Co.
	Striegel Anita	R. L. Polk Co.
1956	Cross Ada L Mrs	R. L. Polk Co.

# 3954 MCGEE ST

<u>Year</u>	<u>Uses</u>	<u>Source</u>
1966	UNDER CONSTN	Jackson

<u>Year</u>	<u>Uses</u>
1961	Vacant
1956	Vacant

# <u>OAK</u>

# 3911 OAK

<u>Year</u>	<u>Uses</u>
1951	a Hines Marjorie
	Ready Inez D
1945	Ready Inez D
	Jones Jas E
1935	A Roberts Kath Mrs
	Hagood Sally Mrs
1930	Wetzell Blanch M Mrs
1920	Geo J Reardon
	Alfred J Simpson

# 3915 OAK

<u>Year</u>	<u>Uses</u>
1951	a Flood Beni E
	Larkin Martha W
1945	Young Martha W Mrs
	Thompson Chas E
1935	A Wilson Jas T
	Moffatt Wm W
1930	Ecclefield Francis G
	Linn Chester E
1920	Finlay D Hubbell
	James E Harris

# 3917 OAK

<u>Year</u>	<u>Uses</u>	<u>Source</u>
1951	Ogletree Claude Po	R. L. Polk Co.
	a Taylor Cath Mrs O	R. L. Polk Co.
1945	ONeill Mary C Mrs	Gate City Direc
	Cowger Wm H	Gate City Direc
1935	Reed Wm E	Gate City Direc
	A Cowger Wm H	Gate City Direc
1930	Johnson E L	Gate City Direc
	Calvert Edw D	Gate City Direc

# Source

R. L. Polk Co. R. L. Polk Co.

# Source

R. L. Polk Co. R. L. Polk Co. Gate City Directory Co., Publishers Gate City Directory Co. Gate City Directory Co.

# Source

R. L. Polk Co. R. L. Polk Co. Gate City Directory Co., Publishers Gate City Directory Co., Publishers Gate City Directory Co. Gate City Directory Co.

ectory Co. ectory Co. ectory Co. ectory Co. ectory Co., Publishers ectory Co., Publishers

<u>Year</u>	<u>Uses</u>	
1920	Elizabeth Hurt	
	Wm F Jackson	
3919 OAK		
<u>Year</u>	<u>Uses</u>	
1951	a Newland Allen C	
	Shierk Danl Q	
1945	Grubb Walter	
	Batchelor Byron H	
1935	A Seiglar Tillie	
	Andreasen Della Mrs	
1930	Davis Ruth Mrs	
	Martin Frank	
1920	John Pieschl	
	Frances V Powell	
3921 OAK		
<u>Year</u>	<u>Uses</u>	
1951	Bullis Anna M Mrs	

# Simons Mervin Kahmann Henry A Simon Mervin

	Israel Ray
1930	Vacant
1920	Harlan L Everett dentist

### 3923 OAK

1945

1935

<u>Year</u>	<u>Uses</u>
1951	a Carter Oscar L
	Shadley Eliz F
1945	Rider Ruth H Mrs
	Moore Sidney
1935	A Farkuer Russell H
	Vacant
1930	Peck Geo L
	Johnston Wm S
1920	Marie Thomes
	Helen Thomes
	Otis W Green

# Source

Gate City Directory Co. Gate City Directory Co.

# Source

R. L. Polk Co. R. L. Polk Co. Gate City Directory Co., Publishers Gate City Directory Co., Publishers Gate City Directory Co. Gate City Directory Co.

# Source

R. L. Polk Co. Gate City Directory Co., Publishers Gate City Directory Co.

# <u>Source</u>

R. L. Polk Co. R. L. Polk Co. Gate City Directory Co., Publishers Gate City Directory Co., Publishers Gate City Directory Co. Gate City Directory Co. Gate City Directory Co.

### 3929 OAK

<u>Year</u>	<u>Uses</u>
1951	Cooper Lassie M Mrs
1945	Cooper Jesse D
1935	Cooper Jesse D
1930	Hertwick Chas D
1920	Marvin H Creager

### 3931 OAK

1951

1945

1935

1930

# <u>Year</u> <u>Uses</u> Source Whatley Hardie B jr bsmt Musick John Bledsoe Russell Treasure Dorothy Mrs Cooper Robt F Alexander Thos janitor Hinkle Leon C Whatley Hardie B Moore Penelope F Mrs Elliott Otis D Cohen Henry W Hinkle Leon C Young Roy Todd Floyd B Jones Hal A Lingley Artley Young Edwin S Martin Burl H

### 3932 OAK

<u>Year</u>	<u>Uses</u>
1951	Broyles Virgil R
1945	Hary Clem M
1935	Wells Walter B
1930	Larson Danl E
1920	John N Ballentine

### 3933 OAK

<u>Year</u>	<u>Uses</u>
1951	Kuntz Otto W

### Source

R. L. Polk Co. Gate City Directory Co. Gate City Directory Co. Gate City Directory Co., Publishers Gate City Directory Co.

R. L. Polk Co. R. L. Polk Co. R. L. Polk Co. R. L. Polk Co. R. L. Polk Co. Gate City Directory Co., Publishers Gate City Directory Co., Publishers Gate City Directory Co., Publishers Gate City Directory Co., Publishers

### Source

R. L. Polk Co. Gate City Directory Co. Gate City Directory Co. Gate City Directory Co., Publishers Gate City Directory Co.

# Source

R. L. Polk Co.

<u>Year</u>	<u>Uses</u>	<u>Source</u>
1951	Gillespie Wiles L	R. L. Polk Co.
	Rogers Edna M	R. L. Polk Co.
	bsmt Garrett Wm H	R. L. Polk Co.
	Weil Clarence A	R. L. Polk Co.
	Garrett Roy HO	R. L. Polk Co.
1945	Johnson Ethel W Mrs	Gate City Directory Co.
	Gillespie Wiles L	Gate City Directory Co.
	Kuntz Otto W	Gate City Directory Co.
1935	Fisher Grace W Mrs	Gate City Directory Co.
	Phillips Frank L	Gate City Directory Co.
	Johnson Louis A	Gate City Directory Co.
	Maupin Harry W	Gate City Directory Co.
1930	Waltner W R Mrs	Gate City Directory Co., Publi
	Stevens John	Gate City Directory Co., Publi
	Adams H Leslie	Gate City Directory Co., Publi
	Hail Geo W	Gate City Directory Co., Publi

# 3934 OAK

<u>Year</u>	<u>Uses</u>
1951	Schley Robt L
1945	McDowell Chas S contr
	Schowengerdt Fredk L
1935	Hammons Jos R
1930	McCandless Wm L
1920	Amelia J Mann

### 3937 OAK

<u>Year</u>	<u>Uses</u>
1951	Estes Edith
1945	Lawes Mary E Mrs
1935	Rowland Carl A
1930	Welch C O
1920	Gerald W Albert

# 3938 OAK

<u>Year</u>	<u>Uses</u>	
1951	Jones Leo	
1945	Shipp J C	
	Pokash Golda	

lishers lishers lishers lishers

# <u>Source</u>

R. L. Polk Co.
Gate City Directory Co.
Gate City Directory Co.
Gate City Directory Co.
Gate City Directory Co., Publishers
Gate City Directory Co.

# <u>Source</u>

R. L. Polk Co. Gate City Directory Co. Gate City Directory Co. Gate City Directory Co., Publishers Gate City Directory Co.

# Source

R. L. Polk Co. Gate City Directory Co. Gate City Directory Co.

<u>Year</u>	<u>Uses</u>
1935	Brashears Wm J
1930	Alter Elwyn L
1920	Edw M Jolley

### 3939 OAK

<u>Year</u>	<u>Uses</u>
1951	Whelan Alla L Mrs
1945	Whelan AllaLee Mrs
1935	Whelan Marion
1930	Whelan Marion O pntr
	Willock Stanton C
1920	Stanton Willock
	Allison T Farmer

### 3940 OAK

...

<u>Year</u>	<u>Uses</u>
1951	Hopper J Forrest
1945	Hopper J Forrest
1935	Lang Albert E
1930	Miller H G
1920	Horace G Miller

..

# 3942 OAK

<u>Year</u>	<u>Uses</u>
1951	Hayward Madeline
1945	Stroud Harry B
1935	Bretto Louis
1930	Ahlstrom A P
1920	Andrew P Ahlstrom

### 3943 OAK

<u>Year</u>	<u>Uses</u>
1951	Sevier Chas D
1945	Sevier Chas D
1935	Hartman Chas P
1930	Vacant
1920	Lloyd R Gates

# <u>Source</u>

Gate City Directory Co. Gate City Directory Co., Publishers Gate City Directory Co.

# <u>Source</u>

R. L. Polk Co. Gate City Directory Co. Gate City Directory Co. Gate City Directory Co., Publishers Gate City Directory Co., Publishers Gate City Directory Co. Gate City Directory Co.

# <u>Source</u>

R. L. Polk Co. Gate City Directory Co. Gate City Directory Co. Gate City Directory Co., Publishers Gate City Directory Co.

# <u>Source</u>

R. L. Polk Co. Gate City Directory Co. Gate City Directory Co. Gate City Directory Co., Publishers Gate City Directory Co.

# <u>Source</u>

R. L. Polk Co.Gate City Directory Co.Gate City Directory Co.Gate City Directory Co., PublishersGate City Directory Co.

# 3944 OAK

<u>Year</u>	<u>Uses</u>
1951	Waddell Richd A
1945	Waddell Richd A
1935	Turner Alf F
1930	Davis Delbert L
1920	Wm Bugg

### 3948 OAK

<u>Year</u>	<u>Uses</u>
1951	Durborow Newton G
1945	Durborow Newton G
1935	Vinson Hyra R
1930	Tuel Gilba H
1920	Effie L Vinson

### 3949 OAK

<u>Year</u>	<u>Uses</u>
1951	Miner Dewey H
1945	Miner Dewey H
	Clyce Harold F
1935	Clyce Harold F
	Reed R J
1930	McConaughey Jas C

### 3950 OAK

<u>Year</u>	<u>Uses</u>
1951	Hoagland Donald R
1945	Vacant
1935	Fletcher Forrest R
1930	Keller Everett
1920	Cyrus D Cantrell phys

# 3954 OAK

<u>Year</u>	<u>Uses</u>
1951	Czarlinskl Chas K
1945	Czarlinsky Chas K
1935	Czarlinsky Chas K
1930	Dimond Merrill R
1920	J H Long

# <u>Source</u>

R. L. Polk Co. Gate City Directory Co. Gate City Directory Co. Gate City Directory Co., Publishers Gate City Directory Co.

# <u>Source</u>

R. L. Polk Co.Gate City Directory Co.Gate City Directory Co.Gate City Directory Co., PublishersGate City Directory Co.

# <u>Source</u>

R. L. Polk Co.
Gate City Directory Co., Publishers

### Source

R. L. Polk Co. Gate City Directory Co. Gate City Directory Co. Gate City Directory Co., Publishers Gate City Directory Co.

# <u>Source</u>

R. L. Polk Co.Gate City Directory Co.Gate City Directory Co.Gate City Directory Co., PublishersGate City Directory Co.

# 3956 OAK

<u>Year</u>	<u>Uses</u>	Source
1951	Tague John WO	R. L. Polk Co.
1945	Crowe Jesse J	Gate City Directory Co.
1935	Fields Thos T	Gate City Directory Co.
1930	Rankin A T	Gate City Directory Co., Publishers
1920	Arthur W Sharpsteen	Gate City Directory Co.

# OAK ST

# 3911 OAK ST

<u>Year</u>	<u>Uses</u>	<u>Source</u>
1985	aZakovich Geo	Jackson
	bMyers Michi	Jackson
1980	a Barr Barbara	R. L. Polk Co., Publishers
	Bond	R. L. Polk Co., Publishers
	b Bond	R. L. Polk Co., Publishers
	Mc Gill Vincent	R. L. Polk Co., Publishers
1975	Ross Elmer W Mrs	R. L. Polk Co.
	a Mc Cord Thos G	R. L. Polk Co.
1970	ROSS ELMER W MRS	R. L. Polk Co.
	OXFORD WILLIAM	R. L. Polk Co.
1966	NO RETURN	Jackson
	VACANT	Jackson
1961	Serwon Geo E	R. L. Polk Co.
	Meeham Mary G	R. L. Polk Co.
	Hedrick Marietta	R. L. Polk Co.
	Carter Harry R	R. L. Polk Co.
1956	a Lieber Herbert A	R. L. Polk Co.
	Smith Ralph C	R. L. Polk Co.
1940	Stubbs Mildred E Mrs	Gate City Directory Co.
	Bermond Harry	Gate City Directory Co.
1925	Horace H Duffield	Gate City Directory Co.
	John G Cruise	Gate City Directory Co.

# 3915 OAK ST

# YearUsesSource1985a Garnmeister EJacksonb Weaver MichiJacksond FICole Peter CJackson

<u>Year</u>	<u>Uses</u>	<u>Source</u>
1980	Ackmann Richd	R. L. Polk Co., Publishers
	a Weiner Sandra	R. L. Polk Co., Publishers
1975	a Schollars Fred	R. L. Polk Co.
	Reeves Larry	R. L. Polk Co.
1970	SIRVAN JULIA	R. L. Polk Co.
	VACANT	R. L. Polk Co.
1966	REPAIR	Jackson
	VACAN	Jackson
	VACANT	Jackson
1961	Rivers M Jean	R. L. Polk Co.
	Neff Kenneth W JE	R. L. Polk Co.
1956	a Hudson Virginia	R. L. Polk Co.
	Larkin Martha W Mrs	R. L. Polk Co.
1940	Olsen Chas C	Gate City Directory Co.
	Jones Jas E	Gate City Directory Co.
1925	Ollie R Grant	Gate City Directory Co.
	Laura Lane	Gate City Directory Co.

# 3917 OAK ST

<u>Year</u>	<u>Uses</u>	<u>Source</u>
1980	Howell Ken	R. L. Polk Co., Publishers
	a No Return	R. L. Polk Co., Publishers
1975	Whitener T S	R. L. Polk Co.
	a Baumer Joe	R. L. Polk Co.
1970	TAYLOR CATH B MRS	R. L. Polk Co.
	VACANT	R. L. Polk Co.
1966	SHANKS ALINE MRS	Jackson
	TAYLOR CATH B MRS	Jackson
1961	Taylor Cath B Mrs	R. L. Polk Co.
	Shanks Aline Mrs VA	R. L. Polk Co.
1956	Shanks Aline Mrs	R. L. Polk Co.
	a Taylor Cath B Mrs	R. L. Polk Co.
1940	Cowger Wm H	Gate City Directory Co.
	Young Opal	Gate City Directory Co.
1925	Cecil R Penrod	Gate City Directory Co.
	Vacant	Gate City Directory Co.

# 3919 OAK ST

<u>Year</u>	<u>Uses</u>	<u>Source</u>
1985	a Holderby Omer	Jackson
	d FIBaker John	Jackson
	In Bell John	Jackson
	n Vacant	Jackson
1980	Holderby Omer	R. L. Polk Co., Publishers
1975	Jones Diane B	R. L. Polk Co.
1970	GRUPS LULA	R. L. Polk Co.
	NORMAN B H	R. L. Polk Co.
1966	VACANT	Jackson
	NORMAN HOPE MRS	Jackson
1961	Feike Wilhelmina B	R. L. Polk Co.
	Vacant	R. L. Polk Co.
1956	Feike Wilhelmina	R. L. Polk Co.
	a Davis Nell M Mrs	R. L. Polk Co.
	nurse	R. L. Polk Co.
1940	Mc Cray W D	Gate City Directory Co.
	Batchelor Byron H	Gate City Directory Co.
1925	Vacant	Gate City Directory Co.
	Wm Morgan	Gate City Directory Co.
	Mrs Frances Sullivan	Gate City Directory Co.
	Batchelor Byron H Vacant Wm Morgan	Gate City Directory Co. Gate City Directory Co. Gate City Directory Co.

<u>Year</u>	<u>Uses</u>	<u>Source</u>
1980	a Bell John	R. L. Polk Co., Publishers
	Crawford F	R. L. Polk Co., Publishers
1975	Tracy Harold T	R. L. Polk Co.
	a Vacant	R. L. Polk Co.
1970	RANDLE JAMES	R. L. Polk Co.
	GARDNER ROST L	R. L. Polk Co.
1966	NO RETURN	Jackson
	TOWNE LAURA A MRS	Jackson
1961	Mc Cann John R	R. L. Polk Co.
	Morton Martha M Mrs	R. L. Polk Co.
1956	Claxton James	R. L. Polk Co.
	Morton Albert R	R. L. Polk Co.
1940	Simons Mervin	Gate City Directory Co.
	Kahmann Henry	Gate City Directory Co.
1925	Vacant	Gate City Directory Co.

<u>Source</u> Jackson

# 3923 OAK ST

<u>Year</u>	<u>Uses</u>	<u>Source</u>
1985	b Smith R H	Jackson
	a Harms Lois A	Jackson
1980	Hestand Gary	R. L. Polk Co., Publishers
	a Harms Lois A	R. L. Polk Co., Publishers
1975	No Return	R. L. Polk Co.
	a Gibbs Dorothy J Mrs	R. L. Polk Co.
1970	HAYWOOD FRANK A	R. L. Polk Co.
	VACANT	R. L. Polk Co.
1966	VACANT	Jackson
	NO RETURN	Jackson
1961	Flanagan Melvin L	R. L. Polk Co.
	Gore Dani B	R. L. Polk Co.
1956	Gore Dani B	R. L. Polk Co.
1940	Moore Sidney	Gate City Directory Co.
	Vacant	Gate City Directory Co.
1925	N L Whipple	Gate City Directory Co.
	Mrs Dora Waterman	Gate City Directory Co.

3927 OAK ST

<u>Year</u>	<u>Uses</u>
1966	ESTES EDITH

<u>Year</u>	<u>Uses</u>	<u>Source</u>
1985	Helvey Carl	Jackson
1980	Hall Dale B	R. L. Polk Co., Publishers
1975	Hall Dale B	R. L. Polk Co.
1970	HALL DALE B	R. L. Polk Co.
1966	COOPER LASSIE M MRS	Jackson
1961	Bartell Mary C Mrs	R. L. Polk Co.
	Cooper Lassie M Mrs	R. L. Polk Co.
1956	Spengler Nora H Ms	R. L. Polk Co.
	Cooper Lassie Mrs	R. L. Polk Co.
1940	Cooper Jesse D	Gate City Directory Co.
1925	Geo H Farrell	Gate City Directory Co.

<u>Year</u>	<u>Uses</u>	<u>Source</u>
2000	Hahn Paula R M	R. L. Polk Co. Publishers
1990	s Layson Rod	R. L. Polk Co.
	n Beeson Helen L	R. L. Polk Co.
	n Duester Mary	R. L. Polk Co.
	s Myers Dorothy G	R. L. Polk Co.
	Apartments	R. L. Polk Co.
1985	n Beeson Helen L	Jackson
	N Duester Mary A	Jackson
	S Myers Dorothy G Mrs	Jackson
	Apartments	Jackson
1980	Bsmnt Fabac Helen	R. L. Polk Co., Publishers
	Vacant Beeson Helen L	R. L. Polk Co., Publishers
	Myers Dorothy Mrs	R. L. Polk Co., Publishers
1975	Bsmt Fabac Helen	R. L. Polk Co.
	Beeson Helen L	R. L. Polk Co.
	Keen Wm	R. L. Polk Co.
	Myers Dorothy Mrs	R. L. Polk Co.
1970	MYERS PALMER	R. L. Polk Co.
	KEEN WILLIAM	R. L. Polk Co.
	BSMT VACANT	R. L. Polk Co.
1966	BSMT FABAC HELEN	Jackson
	SMITH GRANT C	Jackson
	KEEN WILLIAM	Jackson
	HENDRIX JERRY	Jackson
	MYERS PALMER	Jackson
1961	Miller Jas F	R. L. Polk Co.
	Monahan Leo A	R. L. Polk Co.
1956	Smith Hiram R	R. L. Polk Co.
	Kearns Gladys Mrs	R. L. Polk Co.
	Smith Hiram R	R. L. Polk Co.
	Close Edwin R	R. L. Polk Co.
	bsmt Morgan Richd	R. L. Polk Co.
	Hock Dorothy Mrs	R. L. Polk Co.
1940	Young Roy	Gate City Directory Co.
	Hinkle Leon	Gate City Directory Co.
	Whatley Hardie B	Gate City Directory Co.
	Opitz Geo W	Gate City Directory Co.

# 3932 OAK ST

<u>Year</u>	<u>Uses</u>	<u>Source</u>
1961	Vacant	R. L. Polk Co.
	bsmt Vacant	R. L. Polk Co.
1956	Thompson Howard	R. L. Polk Co.
1940	Howk Blanche Mrs	Gate City Directory Co.
1925	John H Colvin	Gate City Directory Co.

<u>Year</u>	<u>Uses</u>	<u>Source</u>
1985	Apartments	Jackson
	In Weir Elaine M Mrs	Jackson
	Is Worley Thos R	Jackson
	sRowe Carolyn S	Jackson
	nMiller Bernice	Jackson
1980	Miller Bernice	R. L. Polk Co., Publishers
	Miller Bernice	R. L. Polk Co., Publishers
	Smith Rose	R. L. Polk Co., Publishers
	Carey Phil E	R. L. Polk Co., Publishers
	South Griffin Terrance	R. L. Polk Co., Publishers
	Gray Don	R. L. Polk Co., Publishers
	Weir Elaine Mrs	R. L. Polk Co., Publishers
1975	Mi Uler Bernice	R. L. Polk Co.
	Crawford M	R. L. Polk Co.
	Weir Elaine Mrs	R. L. Polk Co.
1970	WEIR ELAINE MRS	R. L. Polk Co.
	SLEPAH PAUL	R. L. Polk Co.
	BLASSINGAMO K	R. L. Polk Co.
	RICHARDSON A E	R. L. Polk Co.
1966	BSMT WILKEN WAYNE	Jackson
	LEMONS EMMA	Jackson
	VACANT	Jackson
	HUDSON JAMES H	Jackson
	WEIR ELAINE MRS	Jackson
1961	Richardson Aubrey E	R. L. Polk Co.
	Weir J W	R. L. Polk Co.
	Mc Masters Bess Mrs	R. L. Polk Co.
	Elliott Clell L	R. L. Polk Co.
	bsmt Grauer Geraldine Mrs	R. L. Polk Co.
1956	Bolt C E	R. L. Polk Co.

<u>Year</u>	<u>Uses</u>
1956	Mc Masters J A Mrs
	Weir J W
	Bradford Robt W
	bsmt Haworth Joseph
1940	Kluntz Otto W
	Phillips Frank L
	Ulery C Kenneth
	Johnson Louis A

# 3934 OAK ST

<u>Year</u>	<u>Uses</u>
1961	Crow Alva B i
1956	Schley Robt L
1940	Spring Harling A
1925	Mrs Amelia J Mann

# 3937 OAK ST

<u>Year</u>	<u>Uses</u>
1985	Estes Edith
1980	Vacant
	Estes Edith
1975	Linton David W
	Estes Edith
1970	HOMANE ELAINE
	ESTES EDITH
1966	NO RETURN
1961	Estes Edith M B
1956	Estes Edith M
1940	Lawes Mary Mrs
1925	Chas E Welsh

# 3938 OAK ST

# <u>Year</u><u>Uses</u>

Source

1985	Vacant	Jackson
	d FI Amos Jas B	Jackson
	st FI Hochstedler Dean R	Jackson
1980	May Jon E	R. L. Polk Co., Publishers
	Crane Charles	R. L. Polk Co., Publishers
	Rasmussen Wayne	R. L. Polk Co., Publishers

# <u>Source</u>

R. L. Polk Co.
R. L. Polk Co.
R. L. Polk Co.
R. L. Polk Co.
Gate City Directory Co.
Gate City Directory Co.
Gate City Directory Co.
Gate City Directory Co.

# <u>Source</u>

R. L. Polk Co.
R. L. Polk Co.
Gate City Directory Co.
Gate City Directory Co.

# <u>Source</u>

Jackson
R. L. Polk Co., Publishers
R. L. Polk Co., Publishers
R. L. Polk Co.
Jackson
R. L. Polk Co.
R. L. Polk Co.
Gate City Directory Co.
Gate City Directory Co.

<u>Year</u>	<u>Uses</u>	<u>Source</u>
1975	Vacant	R. L. Polk Co.
	Brewer Mary B	R. L. Polk Co.
1970	KUROK SYBILLE	R. L. Polk Co.
	BREWER MARY B	R. L. Polk Co.
1966	SIMMONS J W	Jackson
	BREWER MARY B	Jackson
	JASPERING GRACE M	Jackson
1961	Seay Ivy H Mrs	R. L. Polk Co.
	Brock Marie S	R. L. Polk Co.
	Schoonover Donald	R. L. Polk Co.
1956	Thompson Robt L	R. L. Polk Co.
1940	Brewer I Ed Wt	Gate City Directory
1925	Richd Learmonth	Gate City Directory

### 3939 OAK ST

<u>Year</u>	<u>Uses</u>
1980	Hockstedler Dean R
	Gift Jerry
1975	Crawford Lucille
1970	BREWER MARY B
	KNEWELL JIM D
1966	VACANT
1961	Williams Lottie
	Hochstedler Dean R i
1956	bsmt Griffin Elmer
	Goforth Fred W
	Whelan Allalee Mrs Q
1940	Whelan Alla L Mrs
1925	Marion O Whelan

# 3940 OAK ST

<u>Year</u>	<u>Uses</u>
1985	Hopper Lois M Mrs
1980	Hopper Lois M Mrs
1975	Hopper Lois M Mrs
1970	HOPPER JOHN F
1966	HOPPER JOHN F
1961	Hooper J Forrest
1956	Hopper J Forrest

R. L. Polk Co.
R. L. Polk Co.
R. L. Polk Co.
R. L. Polk Co.
Jackson
Jackson
Jackson
R. L. Polk Co.
Gate City Directory Co.
Gate City Directory Co.

# <u>Source</u>

R. L. Polk Co., Publishers
R. L. Polk Co., Publishers
R. L. Polk Co.
R. L. Polk Co.
R. L. Polk Co.
Jackson
R. L. Polk Co.
Gate City Directory Co.
Gate City Directory Co.

# <u>Source</u>

Jackson R. L. Polk Co., Publishers R. L. Polk Co. R. L. Polk Co. Jackson R. L. Polk Co. R. L. Polk Co.

<u>Year</u>	<u>Uses</u>
1940	Spicer Wm S phys
1925	Horace G Miller
3942 OAK	ST
<u>Year</u>	<u>Uses</u>
1990	Vacant
1985	Mc Donald Marlan H
1980	Blake Darlene M
1975	Mc Quiston Donald
1970	VACANT
1966	HOPKINS STEPHEN
1961	Castor Bernard L i
	Walton Barbara J
1956	Hayward Madelynne
1940	Stroud Harry
1925	Andrew P Ahlstrom contr

# 3943 OAK ST

<u>Year</u>	<u>Uses</u>
1990	Vacant
1985	Pritchard Jas S
1980	Remer Bob
1975	Henry Melvin J
1970	HENRY MELVIN J
1966	HENRY MELVIN F
1961	Sevier Chas D i
1956	Sevier Chas D
1940	Young Martha W Mrs
1925	Walter W Robinson contr

# 3944 OAK ST

<u>Year</u>	<u>Uses</u>	<u>Source</u>
1985	Wiedower Marty	Jackson
1980	Acosta Pedro M	R. L. Polk Co., Publ
1975	Waddell Richd A	R. L. Polk Co.
1970	WADDELL RICHD A	R. L. Polk Co.
1966	WADDELL RICHD A	Jackson
1961	Waddell Richd A i	R. L. Polk Co.
1956	Waddell Richd A	R. L. Polk Co.

# <u>Source</u>

Gate City Directory Co. Gate City Directory Co.

# <u>Source</u>

R. L. Polk Co.
Jackson
R. L. Polk Co., Publishers
R. L. Polk Co.
R. L. Polk Co.
Jackson
R. L. Polk Co.
R. L. Polk Co.
R. L. Polk Co.
Gate City Directory Co.
Gate City Directory Co.

# <u>Source</u>

R. L. Polk Co.
Jackson
R. L. Polk Co., Publishers
R. L. Polk Co.
R. L. Polk Co.
Jackson
R. L. Polk Co.
R. L. Polk Co.
Gate City Directory Co.
Gate City Directory Co.

olishers

<u>Year</u>	<u>Uses</u>		
1940	Penrod David R		
1925	Chas S Walden		
3948 OAK ST			
<u>Year</u>	<u>Uses</u>		

1990	Murphy John W
1985	Murphy John W
1980	Murphy John W
1975	Murphy John W
1970	VACANT
1966	DURBORAW KATH A MRS
1961	Durbcraw Kath A Mrs i
1956	Durboraw Kath A Mrs
1940	Vinson Harry R
1925	Warren L Wilson

# 3949 OAK ST

<u>Year</u>	<u>Uses</u>	<u>Source</u>
1990	Apartments	R. L. Polk Co.
	st FI Hochstedler Michi D	R. L. Polk Co.
1985	Apartments	Jackson
	lst Fl Petrechko Paula L	Jackson
	d FI Hochstedler Michi D	Jackson
1980	Hoel Brian J	R. L. Polk Co., Publis
	Drinan Robt L	R. L. Polk Co., Publis
1975	Putnam Nathl D	R. L. Polk Co.
	Mc Connell Bob	R. L. Polk Co.
1970	BUGG WM	R. L. Polk Co.
	MINER DEWEY H a	R. L. Polk Co.
1966	BAKER FAY	Jackson
	MINER DEWEY H	Jackson
1961	Miner Dewey H	R. L. Polk Co.
	Baker Fay	R. L. Polk Co.
1956	Miner Dewey H	R. L. Polk Co.
	Bugg Wm K	R. L. Polk Co.
1940	Miner Dewey H	Gate City Directory Co
	Clyce Harold F	Gate City Directory Co
1925	Wm Bugg	Gate City Directory Co
	Frank H Betton	Gate City Directory Co

# <u>Source</u>

Gate City Directory Co. Gate City Directory Co.

# <u>Source</u>

R. L. Polk Co.
Jackson
R. L. Polk Co., Publishers
R. L. Polk Co.
R. L. Polk Co.
Jackson
R. L. Polk Co.
R. L. Polk Co.
R. L. Polk Co. Gate City Directory Co.

# \$

shers shers ю. ю. ю. ю.

<u>Source</u> Jackson

R. L. Polk Co. R. L. Polk Co. Jackson R. L. Polk Co. R. L. Polk Co.

R. L. Polk Co., Publishers

Gate City Directory Co. Gate City Directory Co.

### 3950 OAK ST

<u>Year</u>	<u>Uses</u>	<u>Source</u>
1985	Self E	Jackson
1980	Self E	R. L. Polk Co., Publishers
1975	Rivera E	R. L. Polk Co.
1970	VACANT	R. L. Polk Co.
1966	SELF ELINORE MRS	Jackson
1961	Earhart Ora L Mrs i	R. L. Polk Co.
1956	Hougland Donald R	R. L. Polk Co.
1940	Ballew Chas E	Gate City Directory Co.
1925	Cyrus D Cantrell phys	Gate City Directory Co.

# 3954 OAK ST

<u>Year</u>	<u>Uses</u>
1985	No Return
1980	Walkley Jim A
1975	Sherwood Myrtle 0 Mrs
1970	SHERWOOD MYRTLE 0 MRS
1966	SHERWOOD ALVIN J
1961	Czarlinsky Geneva W Mrs i
1956	CzarlInsky Genevra W Mrs
1940	Czarlinsky Chas K
1925	L C Kline

### 3956 OAK ST

<u>Year</u>	<u>Uses</u>	<u>Source</u>
1980	Smith Judy	R. L. Polk Co., Publishers
1975	Patton Mary E Mrs	R. L. Polk Co.
1970	PATTON CHARLES E	R. L. Polk Co.
1966	TAGUE JOHN W	Jackson
1961	Tague John W i	R. L. Polk Co.
1956	Tague John W	R. L. Polk Co.
1940	Ploesser John H	Gate City Directory Co.
1925	Edw A Schockey	Gate City Directory Co.

# **WARWICK**

<u>Year</u>

1995

# 3809 WARWICK

<u>Uses</u>

No Current Listing

**Cole Publications** 

### 3810 WARWICK

<u>Uses</u>

<u>Year</u>

1995	Jas L Alverson	
3811 WARWICK		
<u>Year</u>	<u>Uses</u>	
1995	No Current Listing	
3814 WARWICK		
<u>Year</u>	<u>Uses</u>	
1995	Noe Pecina	
	Apartments	

# 3817 WARWICK

<u>Year</u>	<u>Uses</u>
1995	No Current Listing

### 3818 WARWICK

<u>Year</u>	<u>Uses</u>	<u>S</u> (
1995	V Sirithssack	Co
	Nouth Thammabongsa	Co

### 3819 WARWICK

YearUses1995No Current Listing

### 3820 WARWICK

YearUses1995Kamran Tehrani

# 3821 WARWICK

YearUses1995No Current Listing

### 3823 WARWICK

YearUses1995No Current Listing

### 3824 WARWICK

Year Uses 1995 Apartments Julio Perez <u>Source</u> Cole Publications

<u>Source</u> Cole Publications

<u>Source</u> Cole Publications Cole Publications

Source Cole Publications

<u>Source</u> Cole Publications Cole Publications

Source Cole Publications

<u>Source</u> Cole Publications

<u>Source</u> Cole Publications

<u>Source</u> Cole Publications

<u>Source</u> Cole Publications Cole Publications

<u>Year</u>	<u>Uses</u>	Source
1995	S Washington	Cole Publications
	Michael D Sherman	Cole Publications
	Antonia R Sheller	Cole Publications
3825 WA	ARWICK	
<u>Year</u>	<u>Uses</u>	<u>Source</u>
1995	No Current Listing	Cole Publications
3826 WA	-	
Year	<u>Uses</u>	Source
1995	Darren Blair	Cole Publications
	Joelle Biederman	Cole Publications
	Thomas Krowas	Cole Publications
3828 WA	ARWICK	
Year	Uses	<u>Source</u>
1995	Richard A Nichols	Cole Publications
1990		Cole Publications
	No Current Listing R A Nichols	Cole Publications
	A E Rome	Cole Publications
	Actors Craft Stdio	Cole Publications
3829 WA	ARWICK	
<u>Year</u>	<u>Uses</u>	<u>Source</u>
1995	No Current Listing	Cole Publications
3830 WA	ARWICK	
<u>Year</u>	<u>Uses</u>	<u>Source</u>
1995	Apartments	Cole Publications
	J S Baker	Cole Publications
	S M Kinnison	Cole Publications
	Carlos O Contreras	Cole Publications
3901 WA	ARWICK	
<u>Year</u>	<u>Uses</u>	Source
1995	No Current Listing	Cole Publications
3903 WA	ARWICK	
<u>Year</u>	<u>Uses</u>	Source
1995	No Current Listing	Cole Publications

3905 WA	RWICK	
<u>Year</u>	<u>Uses</u>	<u>Source</u>
1995	No Current Listing	Cole Publications
3906 WA	RWICK	
<u>Year</u>	<u>Uses</u>	<u>Source</u>
1995	No Current Listing	Cole Publications
3910 WA	RWICK	
<u>Year</u>	<u>Uses</u>	<u>Source</u>
1995	No Current Listing	Cole Publications
3912 WA	RWICK	
<u>Year</u>	<u>Uses</u>	<u>Source</u>
1995	No Current Listing	Cole Publications
3914 WA	RWICK	
<u>Year</u>	<u>Uses</u>	<u>Source</u>
1995	No Current Listing	Cole Publications
3916 WA	RWICK	
<u>Year</u>	Uses	<u>Source</u>
1995	No Current Listing	Cole Publications
3917 WARWICK		
<u>Year</u>	<u>Uses</u>	<u>Source</u>
1995	No Current Listing	Cole Publications
3918 WARWICK		
<u>Year</u>	<u>Uses</u>	<u>Source</u>
1995	No Current Listing	Cole Publications
3919 WARWICK		
<u>Year</u>	<u>Uses</u>	<u>Source</u>
1995	No Current Listing	Cole Publications
3920 WARWICK		
<u>Year</u>	<u>Uses</u>	<u>Source</u>
1995	No Current Listing	Cole Publications
3921 WARWICK		
<u>Year</u>	<u>Uses</u>	<u>Source</u>
1995	No Current Listing	Cole Publications

### 3923 WARWICK

<u>Year</u> <u>Uses</u> 1995 No Current Listing

# 3924 WARWICK

<u>Year</u>	<u>Uses</u>
1995	Rainbow House

### 3926 WARWICK

<u>Uses</u> <u>Year</u> 1995 **Becky Williams** 

# 3927 WARWICK

<u>Year</u>	<u>Uses</u>
1995	Sandra Potts
	Mark Kramer

### 3930 WARWICK

<u>Year</u>	<u>Uses</u>	<u>Source</u>
1995	Douglas Davis	Cole Publ
	E Brown	Cole Publ

### 3932 WARWICK

<u>Year</u>	<u>Uses</u>
1995	Regina Ricks

### 3933 WARWICK

<u>Year</u>	<u>Uses</u>
1995	Apartments
	Brian G McAfee
	Clint Blew

### 3934 WARWICK

<u>Year</u>	<u>Uses</u>
1995	Marvin Wilson

# 3936 WARWICK

<u>Year</u>	<u>Uses</u>
1995	No Current Listing

# <u>Source</u> **Cole Publications**

<u>Source</u> **Cole Publications** 

Source **Cole Publications** 

# Source **Cole Publications**

**Cole Publications** 

# olications olications

<u>Source</u>

**Cole Publications** 

# Source **Cole Publications Cole Publications Cole Publications**

Source Cole Publications

<u>Source</u> **Cole Publications** 

# 3939 WARWICK

<u>Year</u>	<u>Uses</u>	<u>Source</u>	
1995	Condominium	Cole Publications	
	Randall W Penn	Cole Publications	
	Scott Misialek	Cole Publications	
	Harold Barackman	Cole Publications	
3940 WA	RWICK		
<u>Year</u>	<u>Uses</u>	<u>Source</u>	
1995	No Current Listing	Cole Publications	
3949 WA	RWICK		
<u>Year</u>	<u>Uses</u>	<u>Source</u>	
1995	No Current Listing	Cole Publications	
3950 WA	RWICK		
<u>Year</u>	<u>Uses</u>	<u>Source</u>	
1995	Robert S Wood	Cole Publications	
3952 WA	3952 WARWICK		
<u>Year</u>	<u>Uses</u>	<u>Source</u>	
1995	No Current Listing	Cole Publications	
3953 WA	RWICK		
<u>Year</u>	<u>Uses</u>	<u>Source</u>	
1995	No Current Listing	Cole Publications	
3954 WA	RWICK		
<u>Year</u>	<u>Uses</u>	<u>Source</u>	
1995	S Antonopoulos	Cole Publications	
3955 WARWICK			
<u>Year</u>	<u>Uses</u>	<u>Source</u>	
1995	T Rolf	Cole Publications	
3957 WARWICK			
<u>Year</u>	Uses	<u>Source</u>	
1995	Robert Walker	Cole Publications	
	Ladonna Tate	Cole Publications	
	Apartments	Cole Publications	

### 3958 WARWICK

<u>Year</u>	<u>Uses</u>
1995	No Current Listing

# 3962 WARWICK

<u>Year</u>	<u>Uses</u>
1995	No Current Listing

### 3964 WARWICK

<u>Year</u>	<u>Uses</u>
1995	No Current Listing

# 3966 WARWICK

<u>Year</u>	<u>Uses</u>	<u>Source</u>
1995	Paul Gutierrez II	Cole Publications
	Rodney Araiza	Cole Publications

# WARWICK BLVD

### 3809 WARWICK BLVD

<u>Year</u>	<u>Uses</u>	<u>Source</u>
1990	Apartments	R. L. Polk Co.
	n Bogle Lynn	R. L. Polk Co.
	n Chandler D	R. L. Polk Co.
	n Vacant	R. L. Polk Co.
1985	Apartments	Jackson
	Carpenter Chrystee	Jackson
	Gajewski Pat	Jackson
1980	Apartments	R. L. Polk Co., Publishers
	st Fl Sullivan Mark	R. L. Polk Co., Publishers
	d FI Van Buskirk J	R. L. Polk Co., Publishers
1975	Bedell Colleen	R. L. Polk Co.
	Shontz Imogene	R. L. Polk Co.
1970	CAMPO MARY M	R. L. Polk Co.
	SHONTZ IMOGENE	R. L. Polk Co.
1966	CROWLEY EDNA M MRS	Jackson
	LESCHIN BERNICE MRS	Jackson
1961	Leschin Bernice Mrs	R. L. Polk Co.
	Crowley Edna Mi	R. L. Polk Co.
1956	Richter Versa	R. L. Polk Co.
	Smith Denta G Mrs	R. L. Polk Co.

# <u>Source</u>

Cole Publications

# Source Cole Publications

Source Cole Publications

<u>Year</u>	<u>Uses</u>
1951	Miller Robt B
	Hoch Ivan T
1945	Miller Roy S
1940	Foley Jas
1935	OCallaghan Thos
1930	OCallaghan Thos
	Miller Betty Eliz
1925	Tracy L Cockle
	Thos OCallaghan
1920	Henry A Herndon
	Justin E Ross

# <u>Source</u>

R. L. Polk Co.
R. L. Polk Co.
Gate City Directory Co.
Gate City Directory Co.
Gate City Directory Co., Publishers
Gate City Directory Co., Publishers
Gate City Directory Co.

### 3810 WARWICK BLVD

<u>Year</u>	<u>Uses</u>
2006	M B Shirk
	Mary Jo Shirk
	Michael B Shirk
2000	Alvarson James L
1980	La Porte Charles
1975	Wheat Jack
1970	LA PORTE CHARLES C
1966	OLENDORY JACK
1961	Gover Anna E Mrs
1956	Relger Effie Mrs
1951	Wornall Frank C
1945	Wornall Frank C
1940	Wornall Frank C
1935	Wornall Frank C
1930	Wornall F C
1925	Frank C Wornall
1920	Frank C Wornall
	Louis Hood

# 3811 WARWICK BLVD

<u>Year</u>	<u>Uses</u>	<u>Source</u>
1990	Apartments	R. L. Polk Co.
	s Lyon Larry	R. L. Polk Co.
	s Rosenblath Michi Stanton	R. L. Polk Co.
	Vacant	R. L. Polk Co.

<u>Sou</u>	<u>rce</u>
Cole	Inform

Cole Information Services
Cole Information Services
Cole Information Services
R. L. Polk Co. Publishers
R. L. Polk Co., Publishers
R. L. Polk Co.
R. L. Polk Co.
Jackson
R. L. Polk Co.
R. L. Polk Co.
R. L. Polk Co.
Gate City Directory Co.
Gate City Directory Co.
Gate City Directory Co.
Gate City Directory Co., Publishers
Gate City Directory Co.
Gate City Directory Co.
Gate City Directory Co.

2870407-46

<u>Year</u>	<u>Uses</u>	<u>Source</u>
1990	Bsmt Vacant	R. L. Polk Co.
1985	Apartments	Jackson
	ITripp Karl	Jackson
	Lyon L K	Jackson
	BsmtWissman Debra	Jackson
1980	Apartments	R. L. Polk Co., Publishers
	d Fl Thomas Helen	R. L. Polk Co., Publishers
	Wood Robt H	R. L. Polk Co., Publishers
	Bsmt Wheeler Joseph A	R. L. Polk Co., Publishers
1975	Pohlman A	R. L. Polk Co.
	Wood Robt H	R. L. Polk Co.
	Bsmt Thomas Helen	R. L. Polk Co.
1970	GITZEN EDW H	R. L. Polk Co.
	WHEELER JOSEPH A	R. L. Polk Co.
	BSMT VAN ENGEN JOHN C	R. L. Polk Co.
	BSMT VAN ENGEN JOHN C	R. L. Polk Co.
1966	WOOD ROBT H	Jackson
	BSMT CARPENTER RICHD	Jackson
	GITZEN EDW H	Jackson
1961	Gitzen Edw H	R. L. Polk Co.
	Wood Robt H	R. L. Polk Co.
	bsmt Divine Lawrence L	R. L. Polk Co.
1956	KIng L Robinson	R. L. Polk Co.
	bsmt Hemme Burdett	R. L. Polk Co.
1951	Kopelman Oscar	R. L. Polk Co.
	Moon Jack	R. L. Polk Co.
1945	Galitzky Boris	Gate City Directory Co.
	Hudler Mary E	Gate City Directory Co.
1940	OCallaghan Anne Mrs	Gate City Directory Co.
	Hudler Mary E	Gate City Directory Co.
1935	Urie John S	Gate City Directory Co.
	Mc Kissick Martha J Mrs	Gate City Directory Co.
1930	Harper Floyd W	Gate City Directory Co., Publishers
	Kitner Wilbur	Gate City Directory Co., Publishers
1925	Mary C Firth	Gate City Directory Co.
	Joseph C Liefetz	Gate City Directory Co.
1920	Lulu G Jones	Gate City Directory Co.

#### 3814 WARWICK BLVD

<u>Year</u>	<u>Uses</u>	<u>Source</u>
2006	Angela J Zarger	Cole Information Services
	Angela J Zarger	Cole Information Services
2000	Kester Kurt F M	R. L. Polk Co. Publishers
	Pecina Cruz I+ A	R. L. Polk Co. Publishers
	Pecina Noe	R. L. Polk Co. Publishers
1990	Pecina Ricardo J	R. L. Polk Co.
	Pecina Noe	R. L. Polk Co.
	Pecinia Crus	R. L. Polk Co.
	Apartments	R. L. Polk Co.
1985	Apartments	Jackson
	Pecina Cruz	Jackson
	Bradley Dennis	Jackson
	Pecina Ricardo J	Jackson
1980	Apartments	R. L. Polk Co., Publishers
	st FI Pecina Y	R. L. Polk Co., Publishers
1975	Olendorff Betty R Mrs	R. L. Polk Co.
1970	OLENDORFF BETTY R MRS	R. L. Polk Co.
1966	OLENDORFF BETTY R MRS S	Jackson
1961	Olendorff Betty R Mrs Si	R. L. Polk Co.
1956	Durham Ida J Mrs	R. L. Polk Co.
1951	Durham Ida J Mrs	R. L. Polk Co.
1945	Durham Ida J Mrs	Gate City Directory Co.
1940	Durham Ida J Mrs	Gate City Directory Co.
1935	Durham Ida J Mrs	Gate City Directory Co.
1930	Durham Ida J Mrs	Gate City Directory Co., Publi
1925	Frank C Wornall	Gate City Directory Co.
1920	Wm A Durham	Gate City Directory Co.
3816 WA	RWICK BLVD	
<u>Year</u>	<u>Uses</u>	<u>Source</u>

1925 Wm A Durham

## 3817 WARWICK BLVD

<u>Year</u>	<u>Uses</u>
1985	Collings Howard L
1980	Ellis R
1975	Vogt Arth C
1970	HOWELL LINDA

lishers

Gate City Directory Co.

## <u>Source</u>

Jackson R. L. Polk Co., Publishers R. L. Polk Co. R. L. Polk Co.

<u>Year</u>	<u>Uses</u>	Source
1966	BRATCHER HERSHELL V	Jackson
1961	Kordes Ernestine Mrs A	R. L. Polk Co.
1956	Kordes Ernestine	R. L. Polk Co.
1951	Fields Hilda R Mrs	R. L. Polk Co.
1945	Groves Hannah W Mrs	Gate City Directory Co.
1940	Jenkins Mialcolm G	Gate City Directory Co.
	Hamilton Gussie Mrs nurse	Gate City Directory Co.
1935	Wheeler Robt W	Gate City Directory Co.
1930	Graham Harry V	Gate City Directory Co., Publishers
1925	Elam C Hersh	Gate City Directory Co.
1920	Robt S Coffman	Gate City Directory Co.

<u>Year</u>	<u>Uses</u>	<u>Source</u>
2006	Elizabeth Hale	Cole Information Services
	SAI Sinthusy	Cole Information Services
	Anthony Strozier	Cole Information Services
2000	1 3 Not Verified 3 Apts	R. L. Polk Co. Publishers
1990	Apartments	R. L. Polk Co.
	Qandil Frank	R. L. Polk Co.
	Qualla Mustefha	R. L. Polk Co.
	Nithsinthousy Vieng	R. L. Polk Co.
	Clark	R. L. Polk Co.
	Vacant	R. L. Polk Co.
	Vacant	R. L. Polk Co.
1985	Apartments	Jackson
	lWilbern Kip	Jackson
	Somdy Somluck	Jackson
	Gandil Farhrl	Jackson
	Lewis M	Jackson
	Stockton Wm K	Jackson
	Freitag Trudy	Jackson
	Harper C J	Jackson
	Ellis R	Jackson
	Stockton Della	Jackson
	Hanebuth Sandy D	Jackson
1980	Apartments	R. L. Polk Co., Publishers
	Smith Pam M	R. L. Polk Co., Publishers
	Walker Jim	R. L. Polk Co., Publishers

<u>Year</u>	<u>Uses</u>	<u>Source</u>
1980	Smith C I M	R. L. Polk Co., Publishers
	Hayden Jim	R. L. Polk Co., Publishers
1975	Vacant	R. L. Polk Co.
	Smith R	R. L. Polk Co.
	Main K	R. L. Polk Co.
	Vacant	R. L. Polk Co.
	Apartments	R. L. Polk Co.
1970	APARTMENTS	R. L. Polk Co.
	CALHOUN JOHN	R. L. Polk Co.
	TOMASYZAK W	R. L. Polk Co.
	MANHART DON	R. L. Polk Co.
	TAFT WM H	R. L. Polk Co.
1966	NO RETURN	Jackson
1961	Brown Marion	R. L. Polk Co.
	Wilson Ervil L S	R. L. Polk Co.
1956	Wilson Ervll L	R. L. Polk Co.
1951	No return	R. L. Polk Co.
1945	Pollard Mary F Mrs	Gate City Directory Co.
1940	Pollard Mary F Mrs	Gate City Directory Co.
1935	Pollard Mary F Mrs a	Gate City Directory Co.
	Slade Kemmie B Mrs	Gate City Directory Co.
1930	Pollard Mary F Mrs	Gate City Directory Co., Publishers
	Tillery Dora nurse	Gate City Directory Co., Publishers
	Edmonds Anna Mrs	Gate City Directory Co., Publishers
	Summerfield Chas jan	Gate City Directory Co., Publishers
1925	Joseph E Martin	Gate City Directory Co.
	Mary F Pollard	Gate City Directory Co.
	Geo F MacGregor	Gate City Directory Co.
1920	John M Pollard	Gate City Directory Co.

<u>Year</u>	<u>Uses</u>	<u>Source</u>
1990	Apartments	R. L. Polk Co.
	Berry G	R. L. Polk Co.
	Vacant	R. L. Polk Co.
	Pauley	R. L. Polk Co.
	Edwards	R. L. Polk Co.
	Sims P	R. L. Polk Co.
	Vacant	R. L. Polk Co.

<u>Year</u>	<u>Uses</u>	<u>Source</u>
1975	Parker Larry	R. L. Polk Co.
1970	STOVER JUDY	R. L. Polk Co.
1966	NO RETURN	Jackson
	SMISHEK JAMES A	Jackson
1961	Schaefer Irene E Mrs	R. L. Polk Co.
	Owens Mary E Mrs	R. L. Polk Co.
	Terrell Kenneth R	R. L. Polk Co.
	Schaefer Irene E	R. L. Polk Co.
1956	Johnson Eug G	R. L. Polk Co.
	Gllchrist Louis P	R. L. Polk Co.
	Kordes Myron G	R. L. Polk Co.
	Stephens Jas A	R. L. Polk Co.
1951	Kerns H D	R. L. Polk Co.
	Pudih Carl	R. L. Polk Co.
	Horstman Cordes	R. L. Polk Co.
	Finders E W	R. L. Polk Co.
1945	Burke John J	Gate City Directory Co.
	Morehead A Harold	Gate City Directory Co.
	Groves Frank Mrs	Gate City Directory Co.
	Austin Jas janitor	Gate City Directory Co.
1940	Burke John J	Gate City Directory Co.
	Morehead A Harold	Gate City Directory Co.
	bsmt Austin Jas janitor	Gate City Directory Co.
	Golden John H	Gate City Directory Co.
1935	Moss Nora L Mrs mus	Gate City Directory Co.
	Morehead Ashburn H	Gate City Directory Co.
1930	Davey Floyd D	Gate City Directory Co., Publishers
1925	John L Harrington	Gate City Directory Co.

<u>Year</u>	<u>Uses</u>	Source
2000	Tehrani Kamran	R. L. Polk Co. Publishers
1990	Vacant	R. L. Polk Co.
	Vacant	R. L. Polk Co.
	Vacant	R. L. Polk Co.
	Vacant	R. L. Polk Co.
	Vacant	R. L. Polk Co.
	Vacant	R. L. Polk Co.
	Apartments	R. L. Polk Co.

<u>Year</u>	<u>Uses</u>	<u>Source</u>
1985	Apartments	Jackson
1980	No Return	R. L. Polk Co., Publishers
1975	Swayne Marlyn	R. L. Polk Co.
	Anderson Eva Mrs	R. L. Polk Co.
1970	ANDERSON EVA MRS	R. L. Polk Co.
1966	ANDERSON EVA MRS	Jackson
1961	King Hazel	R. L. Polk Co.
1956	Minnick Ray B	R. L. Polk Co.
	Ravell Earl C	R. L. Polk Co.
1951	Harrison J K	R. L. Polk Co.
1945	McCarty Mary L Mrs	Gate City Directory Co.
1940	Mc Carty Mary L Mrs	Gate City Directory Co.
1935	Mc Carty Mary A Mrs	Gate City Directory Co.
1930	McCarty R J	Gate City Directory Co., Put
1925	Richd J McCarty	Gate City Directory Co.
1920	Richard J Mc Carty	Gate City Directory Co.

#### 3821 WARWICK BLVD

<u>Year</u>	<u>Uses</u>	<u>Source</u>
1990	Apartments	R. L. Polk Co.
	Kuchenmeister Karl E	R. L. Polk Co.
	Balsly Geo	R. L. Polk Co.
	Acton R	R. L. Polk Co.
	Kuchenmeister Carla K	R. L. Polk Co.
	Eckert Wm B Jr	R. L. Polk Co.
1985	Apartments	Jackson
	st FITehrani Massoud	Jackson
	d FIDehghani Hamid K	Jackson
	Kuchenmeister Karl E	Jackson
	Jones Jas C	Jackson
	Kuchenmeister Karla K	Jackson
	Beckley Herb	Jackson
	Eckert Wm B Jr	Jackson
1980	Personal Financial Services	R. L. Polk Co., Publishers
	Kuchenmeister Karl E	R. L. Polk Co., Publishers
	Kuchenmeister Karla K	R. L. Polk Co., Publishers
1975	Kuchenmeister Karl E	R. L. Polk Co.
	Kuchenmeister Karla K	R. L. Polk Co.
	Bsmt Eckert Wm	R. L. Polk Co.

## <u>Source</u>

R. L. Polk Co. R. L. Polk Co. Jackson R. L. Polk Co. R. L. Polk Co. R. L. Polk Co. R. L. Polk Co. Gate City Directory Co. Gate City Directory Co. Gate City Directory Co. Gate City Directory Co., Publishers Gate City Directory Co. Gate City Directory Co.

<u>Year</u>	<u>Uses</u>	<u>Source</u>
1975	2d fl Utz Anna	R. L. Polk Co.
1970	KARLS TOWEL SUPPLY	R. L. Polk Co.
	KUCHENMEISTER KARL E	R. L. Polk Co.
	KUCHENMEISTER KARLA K	R. L. Polk Co.
	BSMT VACANT	R. L. Polk Co.
1966	KUCHENMEISTER KARL E	Jackson
	MC DONALD MICHAEL P	Jackson
	WOODWARD MARVIN	Jackson
	HOPE LAWRENCE	Jackson
	BSMT VACANT	Jackson
1961	Kuchenmeister Karl E	R. L. Polk Co.
	Fowler W H	R. L. Polk Co.
	Vargo Ronald G	R. L. Polk Co.
	bsmt Hinrichs Minnie A Mrs VA!	R. L. Polk Co.
1956	Kuchenmeister Karl E a	R. L. Polk Co.
	Barrett Harold D	R. L. Polk Co.
	Fowler Jas E	R. L. Polk Co.
	bsmt Markley Stella	R. L. Polk Co.
1951	Kuchenmeister Karl E	R. L. Polk Co.
	Mosbacher Doris Mrs	R. L. Polk Co.
1945	Mosbacher Frank	Gate City Directory Co.
	Ellis Edna J Mrs	Gate City Directory Co.
	Hine Ethel J	Gate City Directory Co.
1940	Hine Ethel J Mrs	Gate City Directory Co.
	Fischbein Julius	Gate City Directory Co.
	Fischbein Charlotte E	Gate City Directory Co.
	bsmt Holloway Namon janitor	Gate City Directory Co.
1935	Hine Ethel Mrs	Gate City Directory Co.
	Mc Kay Wm H	Gate City Directory Co.
	Mc Kay Wm H	Gate City Directory Co.
1930	Williams Frank jan	Gate City Directory Co., Publishers
	Callaway Ralph D	Gate City Directory Co., Publishers
	Hockaday Grace Mrs	Gate City Directory Co., Publishers
1925	Walton H Holmes jr	Gate City Directory Co.
	Harold D Copeland	Gate City Directory Co.
	Chester Newman	Gate City Directory Co.
1920	Clinton D Cockrill	Gate City Directory Co.
	George B Langan	Gate City Directory Co.

## <u>Year</u><u>Uses</u>

1920 Mary S Blue

## 3823 WARWICK BLVD

<u>Year</u>	<u>Uses</u>
1980	Vacant
1961	Holt Lelia A
	Foster LJoy
1956	Holt Lelia A
1951	Reichart Fred
1945	Vacant
1940	Hazard Roderick K
	King Howard M
	Killick Arth F

#### 3824 WARWICK BLVD

<u>Year</u>	<u>Uses</u>	
2006	Apartments	
	C Allen	
	Neal Allen	
	G Billings	
	H Farr	
	Dewayne K Isaiah	
	Elijah Murray	
	Nina Porsch	
	Cathy Sandy	
	L Singleton	
	Phillip Smee	
	Edward Venable	
	Ronald Lee Wilson	
2000	Coleman Joyce	
	Drew Stanley	
	Forbush Herbert	
	Gross Michael	
	Harrell Geraldine	
	Hughey R M	
	Neely Rachel	
	1 5 Not Verified 3 Apts	
	1 5 Not Verified 3 Apts	
	Holmes Patrick K M	

## <u>Source</u>

Gate City Directory Co.

## <u>Source</u>

R. L. Polk Co., Publishers
R. L. Polk Co.
R. L. Polk Co.
R. L. Polk Co.
Gate City Directory Co.
Gate City Directory Co.
Gate City Directory Co.
Gate City Directory Co.

#### <u>Source</u>

Cole Information Services
Cole Information Services
R. L. Polk Co. Publishers

2870407-46

<u>Year</u>	<u>Uses</u>	<u>Source</u>
2000	Not Verified	R. L. Polk Co. Publishers
1990	Apartments	R. L. Polk Co.
	Gray Robt	R. L. Polk Co.
	Pratt Georgia	R. L. Polk Co.
	Rich Jas	R. L. Polk Co.
	West Richd	R. L. Polk Co.
	Roble Mark	R. L. Polk Co.
	Pickett Vio	R. L. Polk Co.
	Price S K	R. L. Polk Co.
	Harp Jas	R. L. Polk Co.
	Judy L S	R. L. Polk Co.
	Kenagy Jerilyn	R. L. Polk Co.
	Suzuki	R. L. Polk Co.
	Black Stephanie	R. L. Polk Co.
	Bsmt Mgmt Ofc	R. L. Polk Co.
1985	Apartments	Jackson
	Howard Eileen	Jackson
	Byrd Charles	Jackson
	Bondoc Nicole	Jackson
	Devore Ann	Jackson
	Davenport Claralene	Jackson
	Greyer R	Jackson
	Schleicher Robt	Jackson
	Vacant	Jackson
	Joice Richd P	Jackson
	Jones L D	Jackson
	Vacant	Jackson
	Vacant	Jackson
	Mc Carthy Kimberly J	Jackson
	Jackson David	Jackson
	Hupperts M C	Jackson
	Clow Robt E	Jackson
1980	Apartments	R. L. Polk Co., Publishers
	Green Kenneth M	R. L. Polk Co., Publishers
	Holker Gertrude N	R. L. Polk Co., Publishers
	Troia K J	R. L. Polk Co., Publishers
	Lara J	R. L. Polk Co., Publishers
	Hassett Patk F	R. L. Polk Co., Publishers

<u>Year</u>	<u>Uses</u>	Source
1980	Hurd Kevin P	R. L. Polk Co., Publishers
	Barton Richd	R. L. Polk Co., Publishers
	Noble Karen S	R. L. Polk Co., Publishers
	Reese L C	R. L. Polk Co., Publishers
	Weir John W	R. L. Polk Co., Publishers
	Campbell M	R. L. Polk Co., Publishers
	Hellen M	R. L. Polk Co., Publishers
	Hirschbiegel D L	R. L. Polk Co., Publishers
	Mc Donald Jane L	R. L. Polk Co., Publishers
	Lichti Loren L	R. L. Polk Co., Publishers
1975	Apartments	R. L. Polk Co.
	Adler James R	R. L. Polk Co.
	Holker Gertrude N	R. L. Polk Co.
	Farber A C	R. L. Polk Co.
	Beckman Edw	R. L. Polk Co.
	Frogge Wm	R. L. Polk Co.
	Bowen Julie G	R. L. Polk Co.
	Varce N	R. L. Polk Co.
	King J	R. L. Polk Co.
	Reese Louise C Mrs	R. L. Polk Co.
	Ansley Y	R. L. Polk Co.
	Adams K	R. L. Polk Co.
	Vacant	R. L. Polk Co.
1970	APARTMENTS	R. L. Polk Co.
	ANDERSON B J	R. L. Polk Co.
	HOLKER GERTRUDE N	R. L. Polk Co.
	MC CARTHY K	R. L. Polk Co.
	SCHMIDT RICHO	R. L. Polk Co.
	LLOYD ALICE	R. L. Polk Co.
	HOMACAHER HERBERT H	R. L. Polk Co.
	NAEGELE RUTH M	R. L. Polk Co.
	MANN FLORENCE B	R. L. Polk Co.
	REESEL	R. L. Polk Co.
	FOWKES CONSTANCE M	R. L. Polk Co.
	CROUTHEIR	R. L. Polk Co.
4004	RUSSEL EVA A MRS	R. L. Polk Co.
1961	Apartments	R. L. Polk Co.
	A Schuler Carl it HAI A	R. L. Polk Co.

<u>Year</u>	<u>Uses</u>	<u>Source</u>
1961	Elwell Ed:th IR Airs	R. L. Polk Co.
	Holker Gertrude N	R. L. Polk Co.
	Mc Dowell Ada	R. L. Polk Co.
	Land Linda L	R. L. Polk Co.
	Ward Florita	R. L. Polk Co.
	Henning Anna	R. L. Polk Co.
	Mc Glothlin Betty	R. L. Polk Co.
	Mann Florence	R. L. Polk Co.
	Taylor Lulu	R. L. Polk Co.
	Dickcrson Alice J	R. L. Polk Co.
	Burton Edith	R. L. Polk Co.
	lilo Dorothy	R. L. Polk Co.
1956	Apartments	R. L. Polk Co.
	Howard G P Mrs	R. L. Polk Co.
	Jullen Berry	R. L. Polk Co.
	Norcroff Richd Q	R. L. Polk Co.
	Martin Gese R	R. L. Polk Co.
	Buehanan Robt	R. L. Polk Co.
	Hennlg Anna M Mrs	R. L. Polk Co.
	Mc 1 Gothlin Betty	R. L. Polk Co.
	Vacant	R. L. Polk Co.
	Johnson Andrew	R. L. Polk Co.
	Holthaus Robt J	R. L. Polk Co.
	Hays Barbara Mrs	R. L. Polk Co.
	Botteron Lawrence U	R. L. Polk Co.
	bsmt Simpson Lois	R. L. Polk Co.
	Fowler Jas E	R. L. Polk Co.
1951	Dodson Thelma	R. L. Polk Co.
	Maher Edna	R. L. Polk Co.
	bsmt Hood Wm jan	R. L. Polk Co.
	Mosbacher Doris Mrs	R. L. Polk Co.
	Apartments	R. L. Polk Co.
	Vaughn Edw B	R. L. Polk Co.
	Shelton Myrtle Mrs	R. L. Polk Co.
	No return	R. L. Polk Co.
	Connor Leo M	R. L. Polk Co.
	Kappelman H Martin	R. L. Polk Co.
	Hennig Anna M	R. L. Polk Co.

<u>Year</u>	<u>Uses</u>	<u>Source</u>
1951	Mc Glothlin Betty	R. L. Polk Co.
	Swing David	R. L. Polk Co.
	No return	R. L. Polk Co.
	Maloney Mae S Mrs	R. L. Polk Co.
1945	Apartments	Gate City Directory Co.
	Rees Marjorie	Gate City Directory Co.
	Young Lyle	Gate City Directory Co.
	Vaughn Edw B	Gate City Directory Co.
	Thomason Gertrude Mrs	Gate City Directory Co.
	Maher Edna	Gate City Directory Co.
	Wyckoff Clyde R	Gate City Directory Co.
	McGothlin Betty	Gate City Directory Co.
	Cooper Ray C	Gate City Directory Co.
	Gates Eldon F	Gate City Directory Co.
	Maloney Mae Mrs	Gate City Directory Co.
	Hankins E H	Gate City Directory Co.
	Merritt H Jos	Gate City Directory Co.
	Wimberly Geo	Gate City Directory Co.
	Wimberly Geo	Gate City Directory Co.
1940	Apartments	Gate City Directory Co.
	Greenamyer Glen T	Gate City Directory Co.
	Greenamyer Cary Jo Mrs	Gate City Directory Co.
	Threlkeld Berenice F Mrs	Gate City Directory Co.
	Hoyt Chas A	Gate City Directory Co.
	Mc Cutchan Perry A	Gate City Directory Co.
	Little C M	Gate City Directory Co.
	Simpson W R	Gate City Directory Co.
	Mc Gothlin Betty	Gate City Directory Co.
	Reed Danl	Gate City Directory Co.
	Jackson Teresa	Gate City Directory Co.
	Gotshall Lillian N	Gate City Directory Co.
	Taylor Clarence	Gate City Directory Co.
	ODell Gregory	Gate City Directory Co.
	bsmt Sneed Alf janitor	Gate City Directory Co.
	Greenamyer Cary Jo Mrs	Gate City Directory Co.
1930	Apartments	Gate City Directory Co., Publishers
	Fitzmaurice Edmond J	Gate City Directory Co., Publishers
	Hillix W C	Gate City Directory Co., Publishers

<u>Year</u>	<u>Uses</u>	<u>Source</u>
1930	Rusk Glen W	Gate City Directory Co., Publishers
	Hunter Roma	Gate City Directory Co., Publishers
	Price Bernard A	Gate City Directory Co., Publishers
	Owen Robt S	Gate City Directory Co., Publishers
	Fraser John A jr	Gate City Directory Co., Publishers
	Phillips Frank L	Gate City Directory Co., Publishers
	Carlson Oscar	Gate City Directory Co., Publishers
	Vacant	Gate City Directory Co., Publishers
	Meek Harold A	Gate City Directory Co., Publishers
	Thornton Henry C	Gate City Directory Co., Publishers
1925	Frank L Kemerling	Gate City Directory Co.
	Louis E Niehouse	Gate City Directory Co.
	Flora Crowell	Gate City Directory Co.
	Abe Polskey	Gate City Directory Co.
	Harvey Hess contr	Gate City Directory Co.
	Walter D Johnson	Gate City Directory Co.
	Ralph E Hoyt	Gate City Directory Co.
	Fred Fisby	Gate City Directory Co.
	Hugh Wallace	Gate City Directory Co.
	Jennie Perkins	Gate City Directory Co.
	Wm Cannon	Gate City Directory Co.
	Bessie Hoyt	Gate City Directory Co.
	M A Molitor	Gate City Directory Co.
	Bess McDaniel	Gate City Directory Co.

#### 3825 WARWICK BLVD

<u>Year</u>	<u>Uses</u>	<u>Source</u>
1990	Apartments	R. L. Polk Co.
	Vacant	R. L. Polk Co.
	Johnson John	R. L. Polk Co.
	Gillham Kyle	R. L. Polk Co.
	Wilson Nid	R. L. Polk Co.
1970	VACANT	R. L. Polk Co.
1966	CERVANTES JOSE WEI II O	Jackson
1961	Lockwood Finan B S	R. L. Polk Co.
1956	Lockwood Einar B t	R. L. Polk Co.
1951	Lockwood Einar B	R. L. Polk Co.
1945	Lockwood Einar	Gate City Directory Co.
1940	Vacant	Gate City Directory Co.

2870407-46

<u>Year</u>	<u>Uses</u>
1935	Burke John J
1930	Burke J J
1925	John J Burke
	Edw P Heller
1920	John J Burke
	Alice Hastings

## 3826 WARWICK BLVD

<u>Year</u>	<u>Uses</u>	<u>Source</u>
2006	Apartments	Cole Information Services
	Katherine E Evans	Cole Information Services
	Nick Evans	Cole Information Services
	Sara Messina	Cole Information Services
	Vinnie M Webber	Cole Information Services
	N Teachey	Cole Information Services
	Callie Nguyen	Cole Information Services
2000	Horman Brian	R. L. Polk Co. Publishers
	Not Verified	R. L. Polk Co. Publishers
	Nicola! Katherine M	R. L. Polk Co. Publishers
1990	Apartments	R. L. Polk Co.
	st Fl Vacant	R. L. Polk Co.
	d FI Vacant	R. L. Polk Co.
	d FI Vacant	R. L. Polk Co.
1985	Apartments	Jackson
	st FIPaulson Richd	Jackson
	d FITomek Pat	Jackson
	d FIStitt Adul	Jackson
1980	Apartments	R. L. Polk Co., Publishers
	st Fl Burt Dudley	R. L. Polk Co., Publishers
	Vacant	R. L. Polk Co., Publishers
	d FI Vacant	R. L. Polk Co., Publishers
1975	Fines Dave	R. L. Polk Co.
1970	MILTON GILBERT	R. L. Polk Co.
1961	Milton Gilbert	R. L. Polk Co.
1956	Banta Maude M Mrs	R. L. Polk Co.
1951	Milton Gilbert A a	R. L. Polk Co.
1945	Milton Gilbert A	Gate City Directory Co.
1940	Milton Gilbert A	Gate City Directory Co.
1930	Milton T A	Gate City Directory Co., Pu

### <u>Source</u>

Gate City Directory Co. Gate City Directory Co., Publishers Gate City Directory Co. Gate City Directory Co. Gate City Directory Co. Gate City Directory Co.

## c

s s s s ublishers

<u>Year</u>	<u>Uses</u>	<u>Source</u>
1925	Turner A Milton	Gate City Directory C
1920	Simon M Barnet	Gate City Directory C
3828 WA	ARWICK BLVD	
<u>Year</u>	<u>Uses</u>	<u>Source</u>
2006	Duke Howze Jr	Cole Information Serv
	William Duke Howze Jr	Cole Information Serv
2000	Rome Eugene M	R. L. Polk Co. Publis
	ACTORS CRAFT STUDIO	R. L. Polk Co. Publis
	schs edcti svcs	R. L. Polk Co. Publis
	Nichols Richard A	R. L. Polk Co. Publis
1990	Aprtments	R. L. Polk Co.
	1st FI May Raefel	R. L. Polk Co.
	2nd FI Nichols Richd A	R. L. Polk Co.
	3d Vacant	R. L. Polk Co.
1985	Apartments	Jackson
	st Fl May Raefel	Jackson
	d FI Troxel Allen L	Jackson
	st FI Brooks	Jackson
	d FIKinnison S M	Jackson
	d FPHiggins	Jackson
1975	Hale Phillip	R. L. Polk Co.
1970	HAYS SAML P	R. L. Polk Co.
1961	Neet Janice L	R. L. Polk Co.
1956	Warriner Robt L pntr	R. L. Polk Co.
1951	Hofmann Ottokar	R. L. Polk Co.
1945	Pitzer Jas L	Gate City Directory C
1940	Crump R Traevelin	Gate City Directory C
	Herrmann Chas R	Gate City Directory C
1935	Dunn Louise M Mrs	Gate City Directory C
1930	Reamer Arth M	Gate City Directory C
	Dunn Louise M	Gate City Directory C
1925	Gus F Werner	Gate City Directory C
1920	James S Lapsley	Gate City Directory C

## 3830 WARWICK BLVD

<u>Year</u> Us	es
----------------	----

2006	Apartments	
	Irene Cardena	

Co. Co.

rvices rvices shers shers shers shers Co. Co. Co. Co. Co., Publishers Co., Publishers Co. Co.

## <u>Source</u>

**Cole Information Services Cole Information Services** 

<u>Year</u>	<u>Uses</u>	<u>Source</u>
2006	Irene Cardenaslopez	Cole Information Services
	L Frank	Cole Information Services
	Joseph Hammers	Cole Information Services
	Marilyn Johnson	Cole Information Services
	Francisco S Meri	Cole Information Services
	S Meri	Cole Information Services
	G Opal Mustion	Cole Information Services
2000	iz Alejandria	R. L. Polk Co. Publishers
	Soto Carmello B 2 M	R. L. Polk Co. Publishers
	Soto Tomas A	R. L. Polk Co. Publishers
	Not Verified	R. L. Polk Co. Publishers
	Valdez Alexander & Nora	R. L. Polk Co. Publishers
	Not Verified	R. L. Polk Co. Publishers
1990	Apartments	R. L. Polk Co.
	st FI Brooks Don C	R. L. Polk Co.
	d FI Costa Robert	R. L. Polk Co.
	d Fl Baker Judie	R. L. Polk Co.
	Bsmt Stephens	R. L. Polk Co.
1975	Syvinski Dave	R. L. Polk Co.
	Puscheck John	R. L. Polk Co.
1970	BROWNING VICKI	R. L. Polk Co.
	DAU BRESSE HENRY	R. L. Polk Co.
1961	Hohman Stan Ft	R. L. Polk Co.
1956	Houser Eddie R	R. L. Polk Co.
1951	Houser Eddie	R. L. Polk Co.
1945	Crotty Wm	Gate City Directory Co.
1940	Estes Shirley C chiropractor	Gate City Directory Co.
1935	Hahn Gus W	Gate City Directory Co.
1930	Fink Leroy W	Gate City Directory Co., Publishers
1925	Gus W Hahn	Gate City Directory Co.
1920	Tracy L Cockle	Gate City Directory Co.

#### 3832 WARWICK BLVD

<u>Year</u>	<u>Uses</u>	<u>Source</u>
2006	Car Detailing	Cole Information Services
	Midtown Signs	Cole Information Services
1980	Adkins Service Center auto repr	R. L. Polk Co., Publishers
1961	Roller Tire & Brake Service gas sta	R. L. Polk Co.
1956	Roller Tire & Brake	R. L. Polk Co.

<u>Year</u>	<u>Uses</u>
1956	Service gas sta
1951	Roller Tire & Brake
	Service
1945	Rollis Gaylord G fill sta
1940	Skelly Oil Co fill sta
1935	Skelly Oil Co fill sta
1930	Thompson A J
1925	Augutus J Thompson
1920	Augustus J Thompson
3833 WARWICK BLVD	

# <u>Year</u>

<u>Uses</u>

1930	Longan Geo B School

#### 3836 WARWICK BLVD

<u>Year</u>	<u>Uses</u>
1925	Kausas City Telephone Co
1920	Kansas City Home Telephone
	and 39th Geo B Langan School

#### 3840 WARWICK BLVD

<u>Year</u>	<u>Uses</u>
2006	Tikis Car Detailing
3900 WARWICK BLVD	
<u>Year</u>	<u>Uses</u>
1920	Bernard Hamilton

#### 3901 WARWICK BLVD

<u>Year</u>	<u>Uses</u>
1990	Culp Anna L Mrs
1985	Culp Raymond S
1980	Culp Raymond S
1975	Culp Raymond S
1970	CVLP RAYMOND S
1966	CULP RAYMOND S S
1961	Cu Ip Raymond S
1951	Culp Raymond S
	printer
1945	Brewer Isaac E

## Source

R. L. Polk Co.
R. L. Polk Co.
R. L. Polk Co.
Gate City Directory Co.
Gate City Directory Co.
Gate City Directory Co.
Gate City Directory Co., Publishers
Gate City Directory Co.
Gate City Directory Co.

## <u>Source</u>

Gate City Directory Co., Publishers

#### <u>Source</u>

Gate City Directory Co. Gate City Directory Co. Gate City Directory Co.

## Source

**Cole Information Services** 

## <u>Source</u>

Gate City Directory Co.

#### Source

R. L. Polk Co. Jackson R. L. Polk Co., Publishers R. L. Polk Co. R. L. Polk Co. Jackson R. L. Polk Co. R. L. Polk Co. R. L. Polk Co. Gate City Directory Co.

<u>Year</u>	<u>Uses</u>
1940	Moran Billy School of
	Commercial Art
	Moran Billy
1935	Litchfield Lena Mrs
	chiropractor
1930	Gove Louis C
1925	Chas P Bryant
1920	Henry T Brace
	Chas P Bryant

#### 3903 WARWICK BLVD

Hene

Voar

<u>Year</u>	<u>Uses</u>
1990	Yost Donna Mrs
1985	Barrett Mich M
1980	Vacant
1975	Ussaly Antonio
1970	VACANT
1966	FINLEY MARJORIE
1961	Fnley Alarjorie
1956	Hennen Lynn
1951	Maze Maurice E
1945	Rownd Greta C Mrs
1940	Keith Robt S
1935	Mc Clain Bryson L
1930	McClain B L
1925	Helen M Ferrell
	Bryson L McClain
1920	Mary Nolan

#### 3904 WARWICK BLVD

**V**----

.....

<u>Year</u>	<u>Uses</u>
1945	Tompkins Clude S
1940	Gorham Floyd L
1935	Braun Carl L
1930	Highnote Minnie Mrs
1925	John P Prescott
1920	John P Prescott

#### <u>Source</u>

Gate City Directory Co. Gate City Directory Co. Gate City Directory Co. Gate City Directory Co. Gate City Directory Co., Publishers Gate City Directory Co. Gate City Directory Co. Gate City Directory Co.

#### <u>Source</u>

R. L. Polk Co. Jackson R. L. Polk Co., Publishers R. L. Polk Co. R. L. Polk Co. Jackson R. L. Polk Co. R. L. Polk Co. R. L. Polk Co. Gate City Directory Co. Gate City Directory Co. Gate City Directory Co. Gate City Directory Co., Publishers Gate City Directory Co. Gate City Directory Co. Gate City Directory Co.

#### Source

Gate City Directory Co. Gate City Directory Co. Gate City Directory Co., Publishers Gate City Directory Co. Gate City Directory Co.

## 3905 WARWICK BLVD

<u>Year</u>	<u>Uses</u>	<u>Source</u>
1990	Floors	R. L. Polk Co.
	st FI Humphrey Dorothy	R. L. Polk Co.
	nd FI Bolin Walter	R. L. Polk Co.
1985	Humphrey Dorothy	Jackson
	ISchmitz Guy T	Jackson
1980	Rathlisberger Emma	R. L. Polk Co., Publishers
	Hiumphrey Dorothy	R. L. Polk Co., Publishers
	Barber Ernest	R. L. Polk Co., Publishers
	Mc Daniel Thos	R. L. Polk Co., Publishers
1975	Humphrey Dorothy	R. L. Polk Co.
	Larson Elaine	R. L. Polk Co.
1970	ROTHLISBERGER EMMA MRS	R. L. Polk Co.
1966	ROTHLISBERGER EMMA MRS	Jackson
1961	Rothlisberger Emma Alrs	R. L. Polk Co.
1956	Rothllsberger Emma Mrs	R. L. Polk Co.
1951	Rothlisberger Emma Mrs	R. L. Polk Co.
1945	Hays Carl W	Gate City Directory Co.
1940	Hale Calvin L	Gate City Directory Co.
1935	Pendergrass Atticus A	Gate City Directory Co.
1930	Brown Albert C	Gate City Directory Co., Publishers
1925	Nathaniel Leonard	Gate City Directory Co.
1920	Leo Gallagher	Gate City Directory Co.

<u>Year</u>	<u>Uses</u>	<u>Source</u>
1990	Apartments	R. L. Polk Co.
	Luckey Kimberly	R. L. Polk Co.
	Humphrey S	R. L. Polk Co.
	Vacant	R. L. Polk Co.
	Sanders	R. L. Polk Co.
1980	Vacant	R. L. Polk Co., Publishers
1975	Bolen Merlin	R. L. Polk Co.
1970	WINFREY JOHN P	R. L. Polk Co.
1966	WINFREY JOHN P S LO 9199	Jackson
1961	irif rev John P	R. L. Polk Co.
1956	Winfrey John P	R. L. Polk Co.
1951	Winfrey John P D	R. L. Polk Co.
1945	Harvey Nannie V Mrs	Gate City Directory Co.

<u>Year</u>	<u>Uses</u>
1940	Harvey Nannie V Mrs
1935	Harvey Nannie V Mrs
1930	Harvey Nannie V Mrs
	Middaugh Trean Mrs
1925	Mrs Nannie V Harvey
1920	Sherman Noggle

## 3910 WARWICK BLVD

<u>Year</u>	<u>Uses</u>	<u>Source</u>
1975	Kester Denny J	R. L. Polk Co.
	Cornett Judy	R. L. Polk Co.
1970	ZIMMER W L	R. L. Polk Co.
	WOODS JAMES H	R. L. Polk Co.
1966	MC LAUGHLIN L H	Jackson
	WOODS JAMES H	Jackson
	LEE LILLIAN F MRS	Jackson
	BASORE ONIE P	Jackson
1961	3910 12 Apartments	R. L. Polk Co.
	Brown Maarie PL	R. L. Polk Co.
	Hoban John	R. L. Polk Co.
	Musich Dollie	R. L. Polk Co.
	L e Lillian F Mrs PL	R. L. Polk Co.
	Woods James H	R. L. Polk Co.
1956	3910 12 Apartments	R. L. Polk Co.
	Stover Donald A	R. L. Polk Co.
	Williams Guy	R. L. Polk Co.
	Van Dyke G W	R. L. Polk Co.
	Meier Richd	R. L. Polk Co.
	Jones Chas R	R. L. Polk Co.
	Hiockaday Roy F	R. L. Polk Co.
1951	3910 12 Doris Apartments	R. L. Polk Co.
	Higgins Walter J	R. L. Polk Co.
	Albright Delina B Mrs	R. L. Polk Co.
	Morgan Isaac C	R. L. Polk Co.
	Gearhart Beulah Mrs	R. L. Polk Co.
1945	Doris Apartments	Gate City Directory Co.
	Higgins Walter J	Gate City Directory Co.
	Albright Delina B Mrs	Gate City Directory Co.
	Gearhart Beulah Mrs	Gate City Directory Co.

### <u>Source</u>

Gate City Directory Co. Gate City Directory Co. Gate City Directory Co., Publishers Gate City Directory Co., Publishers Gate City Directory Co. Gate City Directory Co.

<u>Year</u>	<u>Uses</u>	<u>Source</u>
1940	3910 12 Dioris Apts	Gate City Directory Co.
	Gearhart Beulah C Mrs	Gate City Directory Co.
	Holt Arle C	Gate City Directory Co.
	Higgins Walter J	Gate City Directory Co.
1935	3910 12 Doris Apts	Gate City Directory Co.
1930	Doris Apts	Gate City Directory Co., Publi
	Pierce Geo H	Gate City Directory Co., Publi
	Magill Ethel R	Gate City Directory Co., Publi
	King Harry A	Gate City Directory Co., Publi
1925	Doris Apts	Gate City Directory Co.
	David H Webber	Gate City Directory Co.
	Harry A King	Gate City Directory Co.
	J Shirley Conner	Gate City Directory Co.
1920	3910 12 Doris Apartments	Gate City Directory Co.
	Mattle E Bowers	Gate City Directory Co.
	Virgil L Kerns	Gate City Directory Co.
	H L Stubbs dentist	Gate City Directory Co.

#### 3912 WARWICK BLVD

<u>Year</u>	<u>Uses</u>	<u>Source</u>
1975	Brotemarkle Mabel Mrs	R. L. Polk Co.
	Muirhead Debye	R. L. Polk Co.
	Karpinski Gary	R. L. Polk Co.
	No Return	R. L. Polk Co.
	No Return	R. L. Polk Co.
	Vacant	R. L. Polk Co.
	Vacant	R. L. Polk Co.
	No Return	R. L. Polk Co.
1970	BROTEMARKLE MABEL MRS	R. L. Polk Co.
	COOK BETTY MRS 753 27 S	R. L. Polk Co.
	HAMMES J W	R. L. Polk Co.
	GOODRICH CATH A	R. L. Polk Co.
	ZORN C IRENE MRS	R. L. Polk Co.
1966	BROTEMARKLE MABEL MRS	Jackson
	ROGERS LAURA E MRS	Jackson
	ZORN C IRENE	Jackson
1961	3910 12 Apartments	R. L. Polk Co.
	Zorn C Irene	R. L. Polk Co.
	Siman Mary PL	R. L. Polk Co.

lishers lishers lishers lishers

<u>Year</u>	<u>Uses</u>	<u>Source</u>
1961	Brotemarkle Mabel Mrs	R. L. Polk Co.
	Rogers Chris	R. L. Polk Co.
	bsmt Richardson Geraldine Mrs	R. L. Polk Co.
1956	3910 12 Apartments	R. L. Polk Co.
	Zorn C Irene	R. L. Polk Co.
	Dotson Hubert L	R. L. Polk Co.
	Collins Edwn	R. L. Polk Co.
	Losey James E	R. L. Polk Co.
	bsmt Phillips Burell	R. L. Polk Co.
1951	3910 12 Doris Apartments	R. L. Polk Co.
	Shaw David H	R. L. Polk Co.
	Pierce Laura H Mrs	R. L. Polk Co.
	Stoll Victor E	R. L. Polk Co.
1945	Doris Apartments	Gate City Directory Co.
	Pierce Laura H Mrs	Gate City Directory Co.
	Morgan Isaac C	Gate City Directory Co.
1940	3910 12 Dioris Apts	Gate City Directory Co.
	Woods Louise Mrs	Gate City Directory Co.
	Pierce Laura H Mrs CSP	Gate City Directory Co.
	Morgan Isaac C	Gate City Directory Co.
	bsmt Abernathy Chas janitor	Gate City Directory Co.
1935	3910 12 Doris Apts	Gate City Directory Co.
	King Dollie T Mrs	Gate City Directory Co.
	Herron Mark W jr	Gate City Directory Co.
1930	Higinbotham Cath M Mrs	Gate City Directory Co., Publishers
	Miller Louis	Gate City Directory Co., Publishers
	Miller Robt H	Gate City Directory Co., Publishers
	Doris Apts	Gate City Directory Co., Publishers
	Pierce Laura H Mrs	Gate City Directory Co., Publishers
1925	Doris Apts	Gate City Directory Co.
	W C West phys	Gate City Directory Co.
	John J Higinbotham	Gate City Directory Co.
	Mrs Laura Pierce	Gate City Directory Co.
1920	3910 12 Doris Apartments	Gate City Directory Co.
	Robt Hyndman	Gate City Directory Co.
	Georgia Griffith	Gate City Directory Co.
	Rose Burkhead	Gate City Directory Co.

<u>Year</u>	<u>Uses</u>	<u>Source</u>	
2006	R L Johnson	Cole Information Services	
	Michael A Shanaburg	Cole Information Services	
2000	Johnson R L	R. L. Polk Co. Publishers	
	Moore M	R. L. Polk Co. Publishers	
1990	Vacant	R. L. Polk Co.	
1985	Delgado Mary M	Jackson	
1980	Steward Jesse	R. L. Polk Co., Publishers	
	Johnson R C	R. L. Polk Co., Publishers	
1975	Ivie J	R. L. Polk Co.	
	Bottoms Earl	R. L. Polk Co.	
1970	POWELL HLEN L MRS	R. L. Polk Co.	
	EATON HOWARD E	R. L. Polk Co.	
1966	POWELL HELEN L MRS	Jackson	
	PARKINSON JAMES T	Jackson	
1961	Powell Helen L Mrs	R. L. Polk Co.	
1956	Park Robt E	R. L. Polk Co.	
	Park Jas E	R. L. Polk Co.	
1951	Park Robt E	R. L. Polk Co.	
1945	Brazelton Jas A	Gate City Directory Co.	
	Hagan Clifton C	Gate City Directory Co.	
1940	Halley Myrtle E Mrs	Gate City Directory Co.	
1935	Halley John H	Gate City Directory Co.	
1930	Halley J H	Gate City Directory Co., Publishers	
	Kuemmin Alf J	Gate City Directory Co., Publishers	
1925	Lee E Clark	Gate City Directory Co.	
	Arthur A Shafer	Gate City Directory Co.	
1920	Arthur A Shafer	Gate City Directory Co.	
3916 WARWICK BLVD			

<u>Year</u>	<u>Uses</u>	<u>Source</u>
2006	Jerry F Cipolla	Cole Information Services
2000	1 Sherwin Judah M	R. L. Polk Co. Publishers
	Horn Wade E	R. L. Polk Co. Publishers
1990	Apartments	R. L. Polk Co.
	st FI No Return	R. L. Polk Co.
	nd FI Vacant	R. L. Polk Co.
1985	Lacey Jeff	Jackson
1980	Vonhausen Jan M	R. L. Polk Co., Publishers

<u>Year</u>	<u>Uses</u>	<u>s</u>
1975	Teener David	R
	Mc Kinis Edw	R
	Taylor P	R
1970	VACANT	R
1966	MARFISE PATK	Ja
1961	Richcreek T S B	R
1956	Kane Jennie	R
1951	No return	R
1945	Hoy Chas T	G
1940	Vacant	G
1935	Vacant	G
1930	Farnum Henry R	G
1925	Henry A Farnum	G
1920	Wm W Adams	G

<u>Year</u>	<u>Uses</u>	<u>Source</u>
1990	Bsmt Rutledge Mich	R. L. Polk Co.
	d Fl Summerfield Paul	R. L. Polk Co.
	d FI Senior Lora	R. L. Polk Co.
	st FI Rice W Sam	R. L. Polk Co.
	Apartments	R. L. Polk Co.
1985	BsmtDavis Donald	Jackson
	d FI Hanks Donna K	Jackson
	Rice W S	Jackson
1980	Rice W S	R. L. Polk Co., Publishers
1975	Bsmt Phillips Fred	R. L. Polk Co.
	Klingle John	R. L. Polk Co.
	Rice Sam	R. L. Polk Co.
	No Return	R. L. Polk Co.
1970	RICE SAM W	R. L. Polk Co.
	SNEDDEN WAYNE	R. L. Polk Co.
	BSMT KELLER ROBT	R. L. Polk Co.
1966	BSMT BARB EARL D	Jackson
	RICE SAM W	Jackson
1961	bsmt Barb Earl D	R. L. Polk Co.
	Ward Jerry	R. L. Polk Co.
	Thompson Bernice Mrs	R. L. Polk Co.
	Rice Wm S	R. L. Polk Co.

R. L. Polk Co.
R. L. Polk Co.
R. L. Polk Co.
R. L. Polk Co.
lackson
R. L. Polk Co.
R. L. Polk Co.
R. L. Polk Co.
Gate City Directory Co.
Gate City Directory Co.
Gate City Directory Co.
Gate City Directory Co., Publishers
Gate City Directory Co.
Gate City Directory Co.

<u>Year</u>	<u>Uses</u>
1961	Shepard David
1956	bsmt Johnson Darrell
	Gentry Peel K carp
1951	Harris Frank P
	Barr Jerry C
1945	Harris Frank P
	Barnes Orval W
1940	Duncan Wm A
1935	Noonan Kate Mrs
1930	Strode J C
1925	James C Strode
	Mrs Belva Dormer
1920	Hugh J Curran

### 3918 WARWICK BLVD

<u>Year</u>	<u>Uses</u>
2000	Christman A J
1990	Banks Patrick J
1985	Kline K A
1980	Monroe Robt
1975	Merchant Kathy
1970	FROGLEY ETHEL
1966	FROGLEY ETHEL
1961	Frogley Ethel B
1956	Frogley Anna
1951	Frogley Anna
1945	Frogley Anna
1940	Round Greta C Mrs
	Guhne Isabelle CSP
1935	White Emma Mrs
1930	Noonen Kate G Mrs
1925	James S Reber

## 3919 WARWICK BLVD

<u>Year</u>	<u>Uses</u>	<u>Source</u>
1990	2nd FI Vacant	R. L. Polk Co.
	1st Fl Vacant	R. L. Polk Co.
	Vacant	R. L. Polk Co.
1985	Dewell	Jackson

R. L. Polk Co.
R. L. Polk Co.
Gate City Directory Co.
Gate City Directory Co.
Gate City Directory Co.
Gate City Directory Co.
Gate City Directory Co., Publishers
Gate City Directory Co.
Gate City Directory Co.
Gate City Directory Co.

## <u>Source</u>

R. L. Polk Co. Publishers
R. L. Polk Co.
Jackson
R. L. Polk Co., Publishers
R. L. Polk Co.
R. L. Polk Co.
Jackson
R. L. Polk Co.
R. L. Polk Co.
R. L. Polk Co.
Gate City Directory Co.
Gate City Directory Co.
Gate City Directory Co.
Gate City Directory Co.
Gate City Directory Co., Publishers
Gate City Directory Co.

## \$

R. L. Polk Co.
R. L. Polk Co.
R. L. Polk Co.
Jackson

<u>Uses</u>
Greathouse A W
Mestdagh Brian
Shepard Sherry
SWQGER THOS J
JEWELL TOM E
Walton Vincent C B
Rains John C
Walton Vincent C
Clark Jos F
Clark Jos
Grant Charlotte Mrs
Clark Jos
Diemer Peter
Croysdale Fannie S
Effie M Wright
Chas F Connor

## 3920 WARWICK BLVD

<u>Year</u>	<u>Uses</u>
2006	Jessica Stone
2000	Not Verified
1985	Moore K R
1980	Vacant
1975	Mcanany Kevin G
1970	CHAMBERS T R
1966	BUCKLEY BRYANT S
1961	Vacant
1956	Vacant
1951	Vacant
1945	DeHaven Geo
1940	De Haven Geo
1930	Vacant
1925	Chas F Curry

## 3921 WARWICK BLVD

<u>Year</u>	<u>Uses</u>	<u>Sou</u>
2006	Richard Coward	Cole
	Maura Coward	Cole
2000	Ohison Michael G Sr 0+ A	R. L.

## <u>Source</u>

R. L. Polk Co., Publishers
R. L. Polk Co.
R. L. Polk Co.
R. L. Polk Co.
Jackson
R. L. Polk Co.
Gate City Directory Co.
Gate City Directory Co.
Gate City Directory Co.
Gate City Directory Co.
Gate City Directory Co., Publishers
Gate City Directory Co.
Gate City Directory Co.

#### <u>Source</u>

Cole Information Services
R. L. Polk Co. Publishers
Jackson
R. L. Polk Co., Publishers
R. L. Polk Co.
R. L. Polk Co.
Jackson
R. L. Polk Co.
R. L. Polk Co.
R. L. Polk Co.
Gate City Directory Co.
Gate City Directory Co.
Gate City Directory Co., Publishers
Gate City Directory Co.

## <u>Source</u>

Cole Information Services Cole Information Services R. L. Polk Co. Publishers

<u>Year</u>	<u>Uses</u>
2000	Not Verified
	Dicus Kent T
1990	Townley James P III
1985	Wood Michael C contractor
1980	Henderson Rae
1975	Henderson Roy C
1970	HENDERSON ROY C
1966	HENDERSON ROY C S
1961	Henderson Roy C B
1956	Alexander Robt W
1951	Proffit D MO chiro
1945	Bayliss John H
1940	Bayliss John H
1935	Bayliss John H
	Diemer Peter G
1930	Primo Mary A Mrs
1925	Wm McMaster
1920	William W Ford

#### 3923 WARWICK BLVD

<u>Year</u>	<u>Uses</u>	<u>Source</u>
2006	Aaron G Hoyt	Cole Information Services
2000	Jansen J	R. L. Polk Co. Publishers
	Kleier Paul E	R. L. Polk Co. Publishers
	Kieler Jana J	R. L. Polk Co. Publishers
	WARWICK BLVD	R. L. Polk Co. Publishers
	Walton Clint M	R. L. Polk Co. Publishers
	Not Verified	R. L. Polk Co. Publishers
1990	Apartments	R. L. Polk Co.
	Stone Steven	R. L. Polk Co.
	Vacant	R. L. Polk Co.
	No Return	R. L. Polk Co.
1985	Apartments	Jackson
	l0Bryan P	Jackson
	Snyder Nicolay J	Jackson
	Jenkins Martha E	Jackson
	Vacant	Jackson
1980	Davison Kathy	R. L. Polk Co., Publishers
	Jenkins Martha E	R. L. Polk Co., Publishers

## <u>Source</u>

R. L. Polk Co. Publishers R. L. Polk Co. Publishers R. L. Polk Co. Jackson R. L. Polk Co., Publishers R. L. Polk Co. R. L. Polk Co. Jackson R. L. Polk Co. R. L. Polk Co. R. L. Polk Co. Gate City Directory Co., Publishers Gate City Directory Co. Gate City Directory Co.

<u>Year</u>	<u>Uses</u>	<u>Source</u>
1980	Vacant	R. L. Polk Co., Publishers
	Apartments	R. L. Polk Co., Publishers
	Vacant	R. L. Polk Co., Publishers
1975	Apartments	R. L. Polk Co.
	Vacant	R. L. Polk Co.
	Alexander Ruthanne	R. L. Polk Co.
	Hammad Ahmad	R. L. Polk Co.
	Kaufmann Paul	R. L. Polk Co.
	Jenkins Martha Mrs	R. L. Polk Co.
1970	APARTMENTS	R. L. Polk Co.
	VACANT	R. L. Polk Co.
	ALEXANDER RUTHANNE	R. L. Polk Co.
	VACANT	R. L. Polk Co.
	VACANT	R. L. Polk Co.
	JEN BINS RAYMOND L	R. L. Polk Co.
1966	APARTMENTS	Jackson
	CHURCH JOSEPHINE B MRS	Jackson
	ALEXANDER RUTHANNE	Jackson
	SEXTON FLOSSIE M MRS	Jackson
	TENNEY MILDRED M	Jackson
	WALK ER OLLIE M	Jackson
	VACANT	Jackson
1961	Apartments	R. L. Polk Co.
	Church Estill C	R. L. Polk Co.
	Schauffler Alfred T	R. L. Polk Co.
	Co ffman Berthol L	R. L. Polk Co.
	Achenhach Mary J	R. L. Polk Co.
	Hader Herbert E	R. L. Polk Co.
1956	Apartments	R. L. Polk Co.
	Church Estill C	R. L. Polk Co.
	Dawson Marguerite B	R. L. Polk Co.
	Parsons Muriel C Mrs	R. L. Polk Co.
	Anderson Betty L	R. L. Polk Co.
	Cady John J	R. L. Polk Co.
1951	Hinden Earl L	R. L. Polk Co.
	Wright Ruth W Mrs	R. L. Polk Co.
	Coffman Berthol L	R. L. Polk Co.
1945	Coffman Berthol L	Gate City Directory Co.

<u>Year</u>	<u>Uses</u>
1945	Poe Lillie M
	Dewitt Georgia A
	Parsons Muriel C Mrs
	Dimmock Viola L Mrs
	Bristol Nina Mrs
1940	Sapp Mary S Mrs
1935	Vacant
1930	McGill Earl D phys
1925	Margaret S Cockle
1920	Frank Huntoori

#### 3924 WARWICK BLVD

<u>Year</u>	<u>Uses</u>
2006	Model Cities Health Kans Cy
2000	Baker Craig A
	MODEL CITIES HEALTH
	CORP residential care
1990	Vacant
1985	Berger Kevin
1980	Koontz Bruce A
1975	Crowe Brenda G
1970	DUNN NANCY MRS
1966	DUNN CHARLES L
1961	Dunn Chas L
1956	Dunn Chas L
1951	Dunn Chas Lo
1945	Bhear Mary
1940	Harrison Quarton W
1935	Cockle Margt S
1930	Cockle Tracy L
	Cockle Margt S
1920	Wm B Finney

#### 3926 WARWICK BLVD

<u>Year</u>	<u>Uses</u>
rear	0363

2006	Apartments
	Kawanna Combs
	Denise E Dixon
	Anita Downy

## <u>Source</u>

Gate City Directory Co.
Gate City Directory Co.
Gate City Directory Co., Publishers
Gate City Directory Co.
Gate City Directory Co.

## <u>Source</u>

Cole Information Services
R. L. Polk Co. Publishers
R. L. Polk Co. Publishers
R. L. Polk Co. Publishers
R. L. Polk Co.
Jackson
R. L. Polk Co., Publishers
R. L. Polk Co.
R. L. Polk Co.
Jackson
R. L. Polk Co.
R. L. Polk Co.
R. L. Polk Co.
Gate City Directory Co.
Gate City Directory Co.
Gate City Directory Co.
Gate City Directory Co., Publishers
Gate City Directory Co., Publishers
Gate City Directory Co.

## <u>Source</u>

Cole Information Services Cole Information Services Cole Information Services Cole Information Services

<u>Year</u>	<u>Uses</u>	<u>Source</u>
2006	Barbara Garner	Cole Information Services
	Mark Haliburton	Cole Information Services
	T Harrision	Cole Information Services
	Rachael Jude	Cole Information Services
	Laura Lutz	Cole Information Services
	Tina McCane	Cole Information Services
	Robert Nelson	Cole Information Services
	Fawn Y Roden	Cole Information Services
	A Williams	Cole Information Services
2000	Collier Daiele	R. L. Polk Co. Publishers
	Cooper Taquela	R. L. Polk Co. Publishers
	Roland Tyra L	R. L. Polk Co. Publishers
	Williams Marond	R. L. Polk Co. Publishers
	Wilson Lachon D	R. L. Polk Co. Publishers
	7 10 Not Verified 4 Apts	R. L. Polk Co. Publishers
	7 10 Not Verified 4 Apts	R. L. Polk Co. Publishers
1990	Villa Terrace Apts	R. L. Polk Co.
	Owens Sheila J	R. L. Polk Co.
	Johnson	R. L. Polk Co.
	Lucas P	R. L. Polk Co.
	Vacant	R. L. Polk Co.
	Moore Tammy	R. L. Polk Co.
	Petrovsky Adam	R. L. Polk Co.
1985	Carlos Don Apartments	Jackson
	Reznicek	Jackson
	Charles Jack	Jackson
	Mc Cormack C	Jackson
	Weitz Angin C	Jackson
	Ross J	Jackson
	IIAbu Hasna Blanca	Jackson
	Vacant	Jackson
1980	Carlos Don Apartments	R. L. Polk Co., Publishers
	Hodges Leigh T	R. L. Polk Co., Publishers
	Springer Ruby	R. L. Polk Co., Publishers
	Killet Marly	R. L. Polk Co., Publishers
	Wells Lee	R. L. Polk Co., Publishers
	Vacant	R. L. Polk Co., Publishers
	Shirley Janice	R. L. Polk Co., Publishers

<u>Year</u>	<u>Uses</u>	Source
1975	Apartments	R. L. Polk Co.
	Hering Edna	R. L. Polk Co.
	Law Fred	R. L. Polk Co.
	Killip M	R. L. Polk Co.
	Love Don	R. L. Polk Co.
	Brown Geo	R. L. Polk Co.
	Hawkins John	R. L. Polk Co.
1970	APARTMENTS	R. L. Polk Co.
	HOLLIDAY JOHN	R. L. Polk Co.
	POLLARD LINDA	R. L. Polk Co.
	CAIN PRESTON	R. L. Polk Co.
	REYNOLDS ELLEN	R. L. Polk Co.
	REED BUTCH	R. L. Polk Co.
1966	VACANT	Jackson
1961	Branham Catli	R. L. Polk Co.
1956	Ware Nannie R Mrs	R. L. Polk Co.
1951	Ware Nannie R Mrs	R. L. Polk Co.
1945	Ware Nannie R Mrs	Gate City Directory Co.
1940	Ware Nannie R Mrs	Gate City Directory Co.
1935	Ware Thos	Gate City Directory Co.
1930	Ware Thos	Gate City Directory Co., Publishers
1925	Thos Ware	Gate City Directory Co.
1920	Thos Ware	Gate City Directory Co.

<u>Year</u>	<u>Uses</u>	<u>Source</u>
2006	Thor Ludeman	Cole Information Services
	Apartments	Cole Information Services
	L Rev Dwight D Frizzell	Cole Information Services
	L Rhonda Marie Frizzell	Cole Information Services
	Christine Frueh	Cole Information Services
	Daniel T Frueh	Cole Information Services
2000	Frizzell Rev Dwight Bl	R. L. Polk Co. Publishers
	FRUEH DAN PHOTOGRAPHY	R. L. Polk Co. Publishers
	photo stdios prtrt	R. L. Polk Co. Publishers
	Not Verified	R. L. Polk Co. Publishers
	Francis Rhonda M E	R. L. Polk Co. Publishers
1985	Wheeler Grahan W contractor	Jackson
	nd PI Clark Linda	Jackson

<u>Year</u>	<u>Uses</u>
1980	Wheeler Grahan W
1975	Harvey Robt E
	Rear Morales Joe
1970	HARVEY ROBT E
	REAR BENNETT LARRY
1966	HARVEY ROBT E
	REAR TOMLINSON JANICE K
1961	Harvey Robt E N
	Harvey Ida Mr
1956	Vacant
1951	Wheeler Emma G Mrs antiques
1945	Wheeler Emma S Mrs antiques
1940	Wheeler Emma G Mrs
	antiques
1935	Wheeler Emma G Mrs
1930	Wheeler Emma G Mrs
1925	Mrs Emma G Wheeler
	Arthur E Hertzler phys
1920	Emma G Wheeler

#### 3928 WARWICK BLVD

<u>Year</u>	<u>Uses</u>	<u>Source</u>
2006	Tim Ellis	Cole Information Services
	Rebecca Hernandez	Cole Information Services
	Stacy Jackson	Cole Information Services
	John J Mihale	Cole Information Services
2000	1 4 Not Verified 3 Apts	R. L. Polk Co. Publishers
	1 4 Not Verified 3 Apts	R. L. Polk Co. Publishers
	Hartzler Frances M El	R. L. Polk Co. Publishers
	Johnson Tina	R. L. Polk Co. Publishers
	Mason June L	R. L. Polk Co. Publishers
	Shaw Billie	R. L. Polk Co. Publishers
1990	Apartments	R. L. Polk Co.
	Vacant	R. L. Polk Co.
	Vacant	R. L. Polk Co.
	Owens	R. L. Polk Co.
	Jackson	R. L. Polk Co.
1985	Apartments	Jackson
	Evans Donald J	Jackson

#### <u>Source</u>

R. L. Polk Co., Publishers R. L. Polk Co. R. L. Polk Co. R. L. Polk Co. R. L. Polk Co. Jackson Jackson R. L. Polk Co. R. L. Polk Co. R. L. Polk Co. R. L. Polk Co. Gate City Directory Co., Publishers Gate City Directory Co. Gate City Directory Co. Gate City Directory Co.

## Sourco

<u>Year</u>	<u>Uses</u>	<u>Source</u>
1985	Weaver Michl	Jackson
	Angelica Nelson Y	Jackson
	Soerries Scott R	Jackson
	Roach S	Jackson
	Griffin Steve A	Jackson
1980	Apartments	R. L. Polk Co., Publishers
	Mc Bride Dan	R. L. Polk Co., Publishers
	Vacant	R. L. Polk Co., Publishers
	Mc Clintock Chris	R. L. Polk Co., Publishers
	Kinerk James	R. L. Polk Co., Publishers
	Vacant	R. L. Polk Co., Publishers
	Hinojosa Mark	R. L. Polk Co., Publishers
1975	Coble S	R. L. Polk Co.
	Apartments	R. L. Polk Co.
	Tucker Douglas E	R. L. Polk Co.
	Dutton Theodore	R. L. Polk Co.
	Durham Morgan	R. L. Polk Co.
	Allen Andrew N	R. L. Polk Co.
	Popko James M	R. L. Polk Co.
1970	APARTMENTS	R. L. Polk Co.
	BRITT JOHN	R. L. Polk Co.
	BROWN GARY	R. L. Polk Co.
	STOVAL CHARLES	R. L. Polk Co.
	KANTOR HARRIET	R. L. Polk Co.
	VACANT	R. L. Polk Co.
1966	KREITLER JACQUELINE	Jackson
	MC THOMPSON LARRY A	Jackson
1961	Fellows Donna	R. L. Polk Co.
	Pitts r Wilma I Mrs	R. L. Polk Co.
	Rogers Lillian C Mrs	R. L. Polk Co.
	Rtoberts Virgil	R. L. Polk Co.
1956	Woodward Donald	R. L. Polk Co.
1951	Aldrich Helen Mrs	R. L. Polk Co.
1945	Young Eddie	Gate City Directory Co.
1940	Forster Peter T	Gate City Directory Co.
1935	Forester Peter T	Gate City Directory Co.
1930	Laybourne John A	Gate City Directory Co., Publishers
1925	John Laybourne	Gate City Directory Co.

#### <u>Year</u> <u>Uses</u>

1920 Fredk W Fratt

## 3930 WARWICK BLVD

<u>Year</u>	<u>Uses</u>	<u>Source</u>
2006	Apartments	Cole Information Services
	Dwayne Eddie Howard	Cole Information Services
	Phillip Hudson	Cole Information Services
	Markos L Jones	Cole Information Services
	Marsha J Kirkendoll	Cole Information Services
	Martha J Rivers	Cole Information Services
	David Spencer	Cole Information Services
	Samoretta Stoops	Cole Information Services
	Terrance Orlando Taylor	Cole Information Services
	Irma C Veal	Cole Information Services
	L C Wilson	Cole Information Services
2000	Davis Douglas	R. L. Polk Co. Publishers
	Rivers Martha S	R. L. Polk Co. Publishers
	Veal Robert E	R. L. Polk Co. Publishers
	Veal Irma C	R. L. Polk Co. Publishers
	3 4 Not Verified 2 Apts	R. L. Polk Co. Publishers
	3 4 Not Verified 2 Apts	R. L. Polk Co. Publishers
1990	Apartments	R. L. Polk Co.
	Barrett Ceclia	R. L. Polk Co.
	Prince Wm Jr	R. L. Polk Co.
	Brown	R. L. Polk Co.
	Charay L E	R. L. Polk Co.
	Newman Angela R	R. L. Polk Co.
1985	Apartments	Jackson
	iMartinez Michael	Jackson
	Smith J F	Jackson
	Mitchell Herman R Jr	Jackson
	Harris M Augilan	Jackson
	Sikora Stephen J	Jackson
1980	Apartments	R. L. Polk Co., Publishers
	Widener Randy	R. L. Polk Co., Publishers
	Putman Mary	R. L. Polk Co., Publishers
	Roberts Geo	R. L. Polk Co., Publishers
	Brown Charles R	R. L. Polk Co., Publishers
	Barchus Robt	R. L. Polk Co., Publishers

## <u>Source</u>

Gate City Directory Co.

## Source

<u>Year</u>	<u>Uses</u>	Source
1975	Mc Donald Bobby J	R. L. Polk Co.
	Rezayani Hassan	R. L. Polk Co.
	Schaumberg R M	R. L. Polk Co.
	Abernathy Gary L	R. L. Polk Co.
	Apartments	R. L. Polk Co.
1970	APARTMENTS	R. L. Polk Co.
	MAC DONALD JOHN	R. L. Polk Co.
	NORRIS THOS	R. L. Polk Co.
	SLAVISH JIM A	R. L. Polk Co.
	RAEHL TERRY	R. L. Polk Co.
1966	JOHNSON ROBERTA MRS	Jackson
1961	Jones Gail P Mrs	R. L. Polk Co.
	Phillips B J	R. L. Polk Co.
	Golkoski Gene	R. L. Polk Co.
1956	Dillinger John	R. L. Polk Co.
1951	Hanrahan Madaline J	R. L. Polk Co.
1945	Hanrahan Madaline Mrs	Gate City Directory Co.
	Grandestaff Jas L	Gate City Directory Co.
	Cherry Amy U drsmkr	Gate City Directory Co.
1940	Phillips Irving A	Gate City Directory Co.
1935	Phillips Irving A	Gate City Directory Co.
1930	Phillips Irving A	Gate City Directory Co., Publishers
1925	Joseph Lorie	Gate City Directory Co.
1920	Joseph Lorie	Gate City Directory Co.

<u>Year</u>	<u>Uses</u>	<u>Source</u>	
2006	Nicole Moland	Cole Information Services	
	Craig Pace	Cole Information Services	
	Latanya Smith	Cole Information Services	
	John Stevens	Cole Information Services	
	Derrick Watson	Cole Information Services	
	Silvie Wilson	Cole Information Services	
	Apartments	Cole Information Services	
	Michelle Gibson	Cole Information Services	
	Rachel Gibson	Cole Information Services	
	Buie Lakendra	Cole Information Services	
	Eduardo Mendez	Cole Information Services	
	Javier Mendez	Cole Information Services	

<u>Year</u>	<u>Uses</u>	<u>Source</u>
2000	Alcorn A	R. L. Polk Co. Publishers
	Words Tonia	R. L. Polk Co. Publishers
	1 3 Not Verified 2 Apts	R. L. Polk Co. Publishers
	1 3 Not Verified 2 Apts	R. L. Polk Co. Publishers
	Morrow Francis L	R. L. Polk Co. Publishers
	5 6 Not Verified 2 Apts	R. L. Polk Co. Publishers
	5 6 Not Verified 2 Apts	R. L. Polk Co. Publishers
1990	Apartments	R. L. Polk Co.
	Vacant	R. L. Polk Co.
	Vacant	R. L. Polk Co.
	Vacant	R. L. Polk Co.
	Keller Lois	R. L. Polk Co.
	Maxwell M L	R. L. Polk Co.
	Alisma Elius	R. L. Polk Co.
1985	Apartments	Jackson
	Gorden C	Jackson
	Judson Brett	Jackson
	Albert John D	Jackson
	Hackney C L	Jackson
	son P	Jackson
	Meyer Richd K	Jackson
1980	Apartments	R. L. Polk Co., Publishers
	Deithcman Allen	R. L. Polk Co., Publishers
	Smith James Jr	R. L. Polk Co., Publishers
	Mc Cormack Craig	R. L. Polk Co., Publishers
	Vacant	R. L. Polk Co., Publishers
	Henderson Robt	R. L. Polk Co., Publishers
	Davis Greg	R. L. Polk Co., Publishers
1975	Apartments	R. L. Polk Co.
	Kodner Gary	R. L. Polk Co.
	Hoke Phyllis	R. L. Polk Co.
	Vacant	R. L. Polk Co.
	Hall E M	R. L. Polk Co.
	Vacant	R. L. Polk Co.
	Davis Larry A	R. L. Polk Co.
1970	APARTMENTS	R. L. Polk Co.
	NELSON MIKE	R. L. Polk Co.
	WILLIAMS DIANNA	R. L. Polk Co.

## Source

<u>Uses</u>	<u>Source</u>
MARTINDALE JAMES K	R. L. Polk Co.
HULL DENNIS	R. L. Polk Co.
CEFELA BOB	R. L. Polk Co.
VACANT	R. L. Polk Co.
	MARTINDALE JAMES K HULL DENNIS CEFELA BOB

### 3933 WARWICK BLVD

<u>Year</u>	<u>Uses</u>	<u>Source</u>
2006	Apartments	Cole Information Services
	Harold Earle Barackman	Cole Information Services
	Hunter Knaack	Cole Information Services
	Julie Gaye Porter	Cole Information Services
	Rex Buell Porter	Cole Information Services
	Corrie Vansice	Cole Information Services
	Jeremiah D Zentz	Cole Information Services
2000	Kelly Sean	R. L. Polk Co. Publishers
	2 4 Not Verifiod 2 Apts	R. L. Polk Co. Publishers
	2 4 Not Verifiod 2 Apts	R. L. Polk Co. Publishers
	Schneider Scott J	R. L. Polk Co. Publishers
1990	Apartments	R. L. Polk Co.
	Vacant	R. L. Polk Co.
	Vacant	R. L. Polk Co.
	Vacant	R. L. Polk Co.
	Vacant	R. L. Polk Co.
	Vacant	R. L. Polk Co.
	Vacant	R. L. Polk Co.
	Vacant	R. L. Polk Co.
	Vacant	R. L. Polk Co.
	Vacant	R. L. Polk Co.
	Vacant	R. L. Polk Co.
1985	Apartments	Jackson
	I Huffman E L	Jackson
	Davis Gardenia	Jackson
	Hopkins Lee A	Jackson
	Findling Allan	Jackson
	Sachau I	Jackson
	Phillips W	Jackson
	Todd Harold C	Jackson
	Smith Eug	Jackson
	Gardner V	Jackson

<u>Year</u>	<u>Uses</u>	<u>Source</u>
1985	Davis Wm	Jackson
1980	Palmer Tracy	R. L. Polk Co., Publishers
	Jacks James P	R. L. Polk Co., Publishers
	Huffman E L	R. L. Polk Co., Publishers
	Apartments	R. L. Polk Co., Publishers
	Huffman	R. L. Polk Co., Publishers
	Mandelbaum Jeffrey	R. L. Polk Co., Publishers
	Middleton David	R. L. Polk Co., Publishers
	Hainke Dani	R. L. Polk Co., Publishers
	Sachau Ida M	R. L. Polk Co., Publishers
	Burchett Gary W	R. L. Polk Co., Publishers
	Mooney J D	R. L. Polk Co., Publishers
1975	Apartments	R. L. Polk Co.
	Skidmore Ted	R. L. Polk Co.
	Riseman Odelia	R. L. Polk Co.
	Brokeshoulder Sue	R. L. Polk Co.
	No Return	R. L. Polk Co.
	Sachau Ida M	R. L. Polk Co.
	Meyers Eliz	R. L. Polk Co.
	Delaney Joe	R. L. Polk Co.
	No Return	R. L. Polk Co.
	No Return	R. L. Polk Co.
	Vacant	R. L. Polk Co.
1970	APARTMENTS	R. L. Polk Co.
	VACANT	R. L. Polk Co.
	DYSART FRANKIE M	R. L. Polk Co.
	VACANT	R. L. Polk Co.
	VACANT	R. L. Polk Co.
	SACHAU IDA M	R. L. Polk Co.
	BROCK PATRICIA	R. L. Polk Co.
	DOOLEY ROBT	R. L. Polk Co.
	WARD JERRY L	R. L. Polk Co.
	VACANT	R. L. Polk Co.
	VACANT	R. L. Polk Co.
1966	APARTMENTS	Jackson
	REED RICK	Jackson
	DYSART FRANKIE M	Jackson
	HUMPHREY CHARLES	Jackson

<u>Year</u>	<u>Uses</u>	<u>Source</u>
1966	CLOE LARK A	Jackson
	BRATCHER JON P	Jackson
	SACHAU IDA M	Jackson
	RICKETTS ALICE M	Jackson
	PAFUNDI JOSEPH	Jackson
	WARD JERRY L	Jackson
	CHRISTY JOYCE	Jackson
	VACANT	Jackson
	STREET CONTI INUED	Jackson
1961	Apartments	R. L. Polk Co.
	Watkins Miary F Mrs	R. L. Polk Co.
	Dysart Frankie M	R. L. Polk Co.
	Clo Lark A	R. L. Polk Co.
	Amos Gary Al	R. L. Polk Co.
	Palmer Lee	R. L. Polk Co.
	Ricketts Alice M	R. L. Polk Co.
	Tucker Pauline I	R. L. Polk Co.
	Gott Patricia	R. L. Polk Co.
	Shepherd Jane B	R. L. Polk Co.
	Vacant	R. L. Polk Co.
1956	Apartments	R. L. Polk Co.
	Boehmer Robt L	R. L. Polk Co.
	Dysart Frankie M	R. L. Polk Co.
	Hayner Marshall B	R. L. Polk Co.
	bldg contr	R. L. Polk Co.
	Jones Eliz B	R. L. Polk Co.
	WatkIns Mary F Mrs	R. L. Polk Co.
	Ricketts Alice M	R. L. Polk Co.
	Drunert Ella	R. L. Polk Co.
	Gott Patricia	R. L. Polk Co.
	Jackson Marjorie	R. L. Polk Co.
	Brown EL	R. L. Polk Co.
	bldg contr	R. L. Polk Co.
1951	Apartments	R. L. Polk Co.
	Marten Mae Mrs	R. L. Polk Co.
	Vacant	R. L. Polk Co.
	Hayner Marshall B	R. L. Polk Co.
	Hess Otto	R. L. Polk Co.

<u>Year</u>	<u>Uses</u>	
1951	Willert Joan Mrs	
	Ricketts Alice M	
	Thomas Le Roy G	
	Shannon John	
	Puckett Resol B	
	White Jewell Mrs	
	Wright Ruth W Mrs	
1940	Hayner Marshall B	
	contr	
1935	Morton J E	
1930	Morton J E	
1925	James E Morton	
1920	James E Morton	

### 3934 WARWICK BLVD

<u>Year</u>	<u>Uses</u>
2006	Apartments
	Kiesha Buie
	Anthony T Fields
	Laketria D Fields
	Barry Hamilton
	James Herriford
	Rick Herriford
	Lenny Morrison
	Cynthia Nelson
	Mattie M Reese
	Chardae Roby
	Cornelius Sexton
	Sarah Williams
	Pam Wood
	Diana Wooden
	Karen D Young
2000	Rease Mattie
	Young Loretta
	Summers Cherisase
	8 10 Not Verified 3 Apts
	8 10 Not Verified 3 Apts
	Bradley Babe & Erica
	Not Verified

### <u>Source</u>

R. L. Polk Co.
R. L. Polk Co.
Gate City Directory Co.
Gate City Directory Co.
Gate City Directory Co.
Gate City Directory Co., Publishers
Gate City Directory Co.
Gate City Directory Co.

### <u>Source</u>

**Cole Information Services Cole Information Services** R. L. Polk Co. Publishers R. L. Polk Co. Publishers

<u>Year</u>	<u>Uses</u>	<u>Source</u>
1990	Apartments	R. L. Polk Co.
	Howard Nathan	R. L. Polk Co.
	Rice Rodney	R. L. Polk Co.
	Davis Edw	R. L. Polk Co.
	Vacant	R. L. Polk Co.
	Bates Roy	R. L. Polk Co.
	Vacant	R. L. Polk Co.
1985	Apartments	Jackson
	Davis Eddie	Jackson
	Vacant	Jackson
	Jones	Jackson
	Bryan Mike	Jackson
	Davidson David	Jackson
	Brostrom Mark W	Jackson
1980	Apartments	R. L. Polk Co., Publishers
	Harvey Evelyn	R. L. Polk Co., Publishers
	Smith Michi	R. L. Polk Co., Publishers
	Hayes Deborah	R. L. Polk Co., Publishers
	Light Mary	R. L. Polk Co., Publishers
	Harris Wm G	R. L. Polk Co., Publishers
	Shipp Joe	R. L. Polk Co., Publishers
1975	Apartments	R. L. Polk Co.
	No Return	R. L. Polk Co.
	Mc Cutchen Susan	R. L. Polk Co.
	Banks Christina	R. L. Polk Co.
	Vacant	R. L. Polk Co.
	Johnson Frank	R. L. Polk Co.
	Vacant	R. L. Polk Co.
1970	APARTMENTS	R. L. Polk Co.
	HAL GERRY	R. L. Polk Co.
	HEFLIN SHARON	R. L. Polk Co.
	LILLIS ANN	R. L. Polk Co.
	MITCHEM CARL	R. L. Polk Co.
	VAN JOHNSON FRANK	R. L. Polk Co.
	CHANOWSKI JOE	R. L. Polk Co.
3936 WARWICK BLVD		

<u>Year</u>	<u>Uses</u>	<u>Source</u>
2006	Henry Williams	Cole Information Services

<u>Year</u>	<u>Uses</u>
1985	Combs A
1970	RADER CLAUDE MUS TCHR
1966	RADER CLAUDE MUS TCHR
1961	Radar Claude B mus tchr
1956	Rader Claude mus tchr
1951	Rader Claude
1945	Rader Claude
1940	Rader Claude
1935	Rader Claude
1930	Rader Claude mus tchr
1925	Claude Rader
1920	Claude Rader

### 3938 WARWICK BLVD

<u>Year</u>	<u>Uses</u>	<u>Source</u>
1985	Rear Trost Wolfgang	Jackson
	Vacant	Jackson
1980	Vacant	R. L. Polk Co., Publishers

### 3939 WARWICK BLVD

Vaar	11000	Course
<u>Year</u>	<u>Uses</u>	<u>Source</u>
2006	Barry L Porter	Cole Information Servic
	Reparovox	Cole Information Servic
2000	Barackman Harold	R. L. Polk Co. Publishe
	Cunnius S	R. L. Polk Co. Publishe
	Mc Tier David	R. L. Polk Co. Publishe
	Nadeau Joe B	R. L. Polk Co. Publishe
	Penn Randall W	R. L. Polk Co. Publishe
1990	Rear No Return	R. L. Polk Co.
	Hoffman	R. L. Polk Co.
	Muckerman	R. L. Polk Co.
	Lederer P	R. L. Polk Co.
	Crews Brad	R. L. Polk Co.
	No Return	R. L. Polk Co.
	Trost Wolfgang	R. L. Polk Co.
	Apartments	R. L. Polk Co.
1985	Campbell	Jackson
	Lofton Roy	Jackson
	Eramer Charles	Jackson

### Source

Jackson R. L. Polk Co. Jackson R. L. Polk Co. R. L. Polk Co. R. L. Polk Co. Gate City Directory Co. Gate City Directory Co. Gate City Directory Co. Gate City Directory Co., Publishers Gate City Directory Co. Gate City Directory Co.

ices ices ners ners ners ners iers

<u>Year</u>	<u>Uses</u>	<u>Source</u>
1980	Trost Wolfgang	R. L. Polk Co., Publishers
	Mehler Edw A	R. L. Polk Co., Publishers
	Hoffman J S	R. L. Polk Co., Publishers
	Lofton Roy	R. L. Polk Co., Publishers
1975	Swoger Eliz A Mrs	R. L. Polk Co.
1970	BERUBE VALMORE	R. L. Polk Co.
	LOFTON R J	R. L. Polk Co.
1966	BERUBE VALMORE	Jackson
	OWENS JOSEPH M	Jackson
	SCHWEIGER PAUL L	Jackson
	TURNER HELEN	Jackson
	WOLF JOAN	Jackson
1961	Berube Valmore C B	R. L. Polk Co.
	Dorsett Lyle	R. L. Polk Co.
	Vogel Walter jr	R. L. Polk Co.
1956	Berube Valmore C	R. L. Polk Co.
	Wenger Eldon G	R. L. Polk Co.
	Mainard Ory A	R. L. Polk Co.
1951	Berube Valmore Co	R. L. Polk Co.
1945	Terry Gifford V	Gate City Directory Co.
1940	Mead Chas L Rev	Gate City Directory Co.
1935	Mead Chas L Rev	Gate City Directory Co.
1930	Waldorf E L Rev	Gate City Directory Co., Publishers
1925	Timothy Mulford	Gate City Directory Co.
	Rev Ernest L Waldorf	Gate City Directory Co.
1920	Gettie Cottingham	Gate City Directory Co.
3940 WARWICK BLVD		

### <u>Source</u>

<u>Year</u>	<u>Uses</u>	<u>Source</u>
2006	Connie Vigil Johnson	Cole Information Services
	Kevin L Johnson	Cole Information Services
2000	Johnson Connie V	R. L. Polk Co. Publishers
	Johneo Kevin L	R. L. Polk Co. Publishers
1990	Vacant	R. L. Polk Co.
	Fair D L	R. L. Polk Co.
	Vacant	R. L. Polk Co.
	Apartments	R. L. Polk Co.
1985	Golembiewski Anthony A	Jackson
	Cooper Cathy	Jackson

<u>Year</u>	<u>Uses</u>	<u>Source</u>
1985	Babgielivari Mohammadali	Jackson
	Everchal Jek	Jackson
	Damary Hannah Al	Jackson
	Kongphan Jupa	Jackson
	Mavai A	Jackson
1980	Coquillard J N	R. L. Polk Co., Publishers
1975	Horton Larrie	R. L. Polk Co.
	Phillips Harvey	R. L. Polk Co.
1970	CLAYBROOK BILL	R. L. Polk Co.
	DENNIS RODGER	R. L. Polk Co.
	MC CARNEY GENE	R. L. Polk Co.
1966	CLAYBROOK DEWEY S	Jackson
	PEARSON RUTH	Jackson
1961	Claybrook J Dewey	R. L. Polk Co.
1956	Davis Carl E	R. L. Polk Co.
1951	Stokes Jas	R. L. Polk Co.
	Davis Carl E	R. L. Polk Co.
1945	Hansen Roy W	Gate City Directory Co.
	Truskey Betty M Mrs	Gate City Directory Co.
1940	Hansen Roy W	Gate City Directory Co.
	Truskey Edw G	Gate City Directory Co.
1935	Trusky Edw G	Gate City Directory Co.
	Bignall Roy E	Gate City Directory Co.
1930	Truskey E G	Gate City Directory Co., Publishers
	Bignall Roy E	Gate City Directory Co., Publishers
1925	Edw G Truskey	Gate City Directory Co.
1920	Edw G Truskey	Gate City Directory Co.
3941 WARWICK BLVD		
<u>Year</u>	<u>Uses</u>	<u>Source</u>
1961	Delep Eliz P Mrs	R. L. Polk Co.

### 3949 WARWICK BLVD

Chroninger Caroline

Blankenship Viola M Mrs

<u>Year</u>	<u>Uses</u>	<u>Source</u>
2006	No Current Listing	Cole Information Services
1990	Apartments	R. L. Polk Co.
	Vacant	R. L. Polk Co.

R. L. Polk Co.

R. L. Polk Co.

<u>Year</u>	<u>Uses</u>	<u>Source</u>
1990	Vacant	R. L. Polk Co.
	Vacant	R. L. Polk Co.
1980	Vacant	R. L. Polk Co., Publishers
1975	Wallach Dan	R. L. Polk Co.
1970	BLANKENSHIP VIOLA M MRS	R. L. Polk Co.
	DELAP ELIZ P MRS	R. L. Polk Co.
1966	BLANKENSHIP VIOLA M MRS S	Jackson
	BUMGARDNER WRETHA L	Jackson
	DELAP ELIZ P MRS	Jackson
1956	De Looze Gerald S	R. L. Polk Co.
	Blankenshlp Roy E	R. L. Polk Co.
	Chroninger Carloline	R. L. Polk Co.
1951	Blankenshlp Roy E	R. L. Polk Co.
1945	Segler Max W	Gate City Directory Co.
	Childers Wm M	Gate City Directory Co.
1940	Heim Warren	Gate City Directory Co.
	Childers Wm	Gate City Directory Co.
	Palmer Besse K Mrs	Gate City Directory Co.
	Ormsbee Gladys Mrs	Gate City Directory Co.
1935	Mulford Harriet L	Gate City Directory Co.
1930	Mulford Harriet L	Gate City Directory Co., Publishers
	Monroe Warren E	Gate City Directory Co., Publishers
1920	Timothy Mulford	Gate City Directory Co.

### 3950 WARWICK BLVD

<u>Year</u>	<u>Uses</u>
2006	Sheldon Kallevig
2000	8 2 Not Verified 2 Apts
1990	Vacant
1985	Vacant
	Fuller N M
	ilLamy Joseph
	Vacant
	Martin C A
1980	Vacant
1975	No Return
	Matsuoka Paul
1970	VACANT
1966	BOOTH JAMES

# <u>Source</u> Cole Information Services

R. L. Polk Co. Publishers
R. L. Polk Co.
Jackson
R. L. Polk Co., Publishers
R. L. Polk Co.
R. L. Polk Co.
R. L. Polk Co.
Jackson

<u>Year</u>	<u>Uses</u>	<u>Source</u>
1966	BROWNBECK LAUREL	Jackson
	JACOBS LOIS	Jackson
	ROWLAND LINDA LOI 50 S	Jackson
1961	Lillibnidge Harold H	R. L. Polk Co.
	Crowley Kate F Mrs	R. L. Polk Co.
1956	AManker Harley A	R. L. Polk Co.
	Crowley Kate F Mrs	R. L. Polk Co.
1951	Zivell Wm L	R. L. Polk Co.
	Milburn Thelma E	R. L. Polk Co.
1945	Crowley Kate Mrs	Gate City Directory Co.
	Stade Fred	Gate City Directory Co.
1940	Henry Howard B	Gate City Directory Co.
1935	Henry Howard B	Gate City Directory Co.
1930	Henry Howard	Gate City Directory Co., Publishers
1925	Mrs Louise J Page	Gate City Directory Co.
1920	James Reid	Gate City Directory Co.

### 3951 WARWICK BLVD

<u>Year</u>	<u>Uses</u>	<u>Source</u>
2006	Regina Darby	Cole Information Services
	Jeanna Darby	Cole Information Services
	Ryan McIntosh	Cole Information Services
2000	Beckar Joe	R. L. Polk Co. Publishers
1990	Apartments	R. L. Polk Co.
	Fuentes Octavian V	R. L. Polk Co.
1980	Howard John C	R. L. Polk Co., Publishers
	Rogers Susan	R. L. Polk Co., Publishers
	Bsmaint Fuller N M	R. L. Polk Co., Publishers
1975	Vacant	R. L. Polk Co.
1970	LUNDY C B	R. L. Polk Co.
1966	LUNDY C B	Jackson
1961	Lundy C B B	R. L. Polk Co.
1956	HastIngs Harry L o	R. L. Polk Co.
1951	Hastings Harry LO	R. L. Polk Co.
1945	Hastings Harry L	Gate City Directory Co.
1940	Hastings Alice C	Gate City Directory Co.
	Reynolds Anna B Mrs nurse	Gate City Directory Co.
1935	Hastings Alice C	Gate City Directory Co.
	Ferguson Kate Mrs	Gate City Directory Co.

<u>Year</u>	<u>Uses</u>		
1930	Ferguson Kate H Mrs		
1925	Mrs Kate H Ferguson		
3952 WAR	3952 WARWICK BLVD		
<u>Year</u>	<u>Uses</u>		
2006	No Current Listing		
2000	3953 2 1 Not Verified		
	Ap Is		
	Williams John E & Barbara		
	Not Verified		
	Barnhart Mary J		
	Not Verified		
	Douglas Sandra M		
1990	No Return		
1985	No Return		
1975	Henderson Robt M		
1970	VACANT		
1966	SMITH GEO A S		
1961	Smith Geo A B		
1956	Jackson Laura M Mrs		
1951	Walker Gertrude Mrs		
1945	Walker Gertrude		
1940	Henry Wm B		
1935	Henry W B		
1930	Henry W B		
1925	Wm B Henry		
1920	Wm B Henry		

### 3953 WARWICK BLVD <u>Year</u> <u>Uses</u>

<u>1001</u>	0000
2006	Apartments
	B Barner
	Tommie Helton
	Carol A Kolz
	Christopher R Kolz
	Joan F Lonchar
	John M Lonchar
	Jessica Nealon
	Barbara G Williams

### <u>Source</u>

Gate City Directory Co., Publishers Gate City Directory Co.

### <u>Source</u>

**Cole Information Services** R. L. Polk Co. Publishers R. L. Polk Co. Jackson R. L. Polk Co. R. L. Polk Co. Jackson R. L. Polk Co. R. L. Polk Co. R. L. Polk Co. Gate City Directory Co. Gate City Directory Co. Gate City Directory Co. Gate City Directory Co., Publishers Gate City Directory Co. Gate City Directory Co.

### <u>Source</u>

Cole Information Services Cole Information Services

<u>Year</u>	<u>Uses</u>	<u>Source</u>
2006	John E Williams	Cole Information Services
1990	Apartments	R. L. Polk Co.
	Criswell Anthony	R. L. Polk Co.
	Baker	R. L. Polk Co.
	Richey	R. L. Polk Co.
	Anwaegbu Florence	R. L. Polk Co.
	Frazier	R. L. Polk Co.
	Kimber	R. L. Polk Co.
1985	Ramin Anita F	Jackson
	Mezger Dee Ann	Jackson
	Maeda	Jackson
	Vacant	Jackson
	Jesmore Curnow	Jackson
	Moore Eaton	Jackson
1975	Warwick House apts	R. L. Polk Co.
	Matsuoka Paul	R. L. Polk Co.
	n Turner Roma	R. L. Polk Co.
	Williams Walter	R. L. Polk Co.
	Binford Robt	R. L. Polk Co.
	Perkins Don	R. L. Polk Co.
	Hardrick Helen	R. L. Polk Co.
	n Glass D	R. L. Polk Co.
	n Waltemath Doug	R. L. Polk Co.
1970	WARWICK HOUSE APTS	R. L. Polk Co.
	N MORGAN CAPOL J	R. L. Polk Co.
	KLEMENZ CHARLES A	R. L. Polk Co.
	BUDIN ELLIS J	R. L. Polk Co.
	N VACANT	R. L. Polk Co.
	TURMAN MARIANNE W	R. L. Polk Co.
	N COKER GARY C	R. L. Polk Co.
	S VACANT	R. L. Polk Co.
	N PHIPPS W	R. L. Polk Co.
1966	WARWICK HOUSE APTS	Jackson
	N SMITH FRANK E	Jackson
	JACKSON NETTILOU	Jackson
	TAPP MARY L	Jackson
	SCOTT SHARON K	Jackson
	BROOKS BARBARA H	Jackson

<u>Year</u>	<u>Uses</u>
1966	SMITH SALLY S
	N PATTERSON LANA K MRS
	SUTTON JACK
	N NO RETURN
	N JOHNSON KAREN

### 3954 WARWICK BLVD

<u>Year</u>	<u>Uses</u>
2006	Stephan J Antonopoulos
2000	Antonopoulos Stephanie C
1990	Hilton Thos W
1985	Childers Randy
1980	Vacant
1975	Robinson Robt Rev
1970	COLWELL VIRGIL R JR
1966	VACANT
1961	Walker Vilena
1956	Hamlin Ida M Mrs
1951	Hamlin Ida M Mrs
1945	Spencer Lotus L Mrs
1940	Hamlin Ida M Mrs
1935	Hamlin Ida M Mrs
1930	Hamlin Ida M Mrs
1925	Mrs Ida N Hamlin
1920	Ida M Hamlin

### 3955 WARWICK BLVD

<u>Year</u>	<u>Uses</u>	<u>s</u>
2006	K Angelo	С
	Jesus Arevalo	С
	Martin B Gomez	С
	D Price	С
	Geory Summerow	С
	Carlos Veneroso	С
	Apartments	С
2000	West Dayna	R
	Nordack Ian T	R
	St 1001 Kimbarly M	R
	Hammer Molly B	R

### <u>Source</u>

Jackson
Jackson
Jackson
Jackson
Jackson

### Source

**Cole Information Services** R. L. Polk Co. Publishers R. L. Polk Co. Jackson R. L. Polk Co., Publishers R. L. Polk Co. R. L. Polk Co. Jackson R. L. Polk Co. R. L. Polk Co. R. L. Polk Co. Gate City Directory Co. Gate City Directory Co. Gate City Directory Co. Gate City Directory Co., Publishers Gate City Directory Co. Gate City Directory Co.

### <u>Source</u>

Cole Information Services
Cole Information Services
R. L. Polk Co. Publishers

<u>Year</u>	<u>Uses</u>	Source
2000	Shank Darin N	R. L. Polk Co. Publishers
1990	Apartments	R. L. Polk Co.
	Smith	R. L. Polk Co.
	Myles Jeanette E	R. L. Polk Co.
	Babick	R. L. Polk Co.
	Short Richard	R. L. Polk Co.
	Williams	R. L. Polk Co.
	White	R. L. Polk Co.
1985	Apartments	Jackson
	Garcia John	Jackson
	Yazdani	Jackson
	Saleh Mustafa A	Jackson
	Hastings Barry	Jackson
	Saxer	Jackson
	Votruba Ladene J	Jackson
1980	Apartments	R. L. Polk Co., Publishers
	Vacant	R. L. Polk Co., Publishers
1975	Apartments	R. L. Polk Co.
	Hitchye Arnold	R. L. Polk Co.
	Lofton B R	R. L. Polk Co.
	Gurss John	R. L. Polk Co.
	Herzog J Mrs	R. L. Polk Co.
	Perry Floyd	R. L. Polk Co.
	Votruba L J	R. L. Polk Co.
1970	APARTMENTS	R. L. Polk Co.
	KARY FRANK R	R. L. Polk Co.
	JUSTUS HERSCHEL C	R. L. Polk Co.
	SOKKOLOVE HOWARD	R. L. Polk Co.
	SWOVELAN EDW	R. L. Polk Co.
	SANDAHL JOAN	R. L. Polk Co.
	JACKSON J	R. L. Polk Co.
1966	GRIGG BARTON K	Jackson
	INKS SAUNDRA	Jackson
	PARRIS EDDIE L	Jackson
1961	Saundiers Gordon T	R. L. Polk Co.
	Elliott Roy L	R. L. Polk Co.
	Cousins J R contr	R. L. Polk Co.
1956	Rieders Robt R	R. L. Polk Co.

<u>Year</u>	<u>Uses</u>
1956	Campfield Joseph E
	Robinson Venita Mrs
	Elliott Roy L
1951	No return
1945	Hoyt Raymond A
1940	Connelly Chas H
1935	Horan Chas F
1930	Cutlip Taylor
1925	Mrs Margaret Ingraham

### 3957 WARWICK BLVD

<u>Uses</u>

<u>Year</u>

### <u>Source</u>

R. L. Polk Co.
R. L. Polk Co.
R. L. Polk Co.
R. L. Polk Co.
Gate City Directory Co.
Gate City Directory Co.
Gate City Directory Co.
Gate City Directory Co., Publishers
Gate City Directory Co.

### <u>Source</u>

2006	Apartments	Cole Information Services
	George R Bateman Jr	Cole Information Services
	Valerie Hull	Cole Information Services
	Debbie I Deaver	Cole Information Services
	Jorge Calvo	Cole Information Services
2000	2 Jackson John A	R. L. Polk Co. Publishers
	3 4 Not Verified 2 Apts	R. L. Polk Co. Publishers
	3 4 Not Verified 2 Apts	R. L. Polk Co. Publishers
	Hodes Sue A	R. L. Polk Co. Publishers
1990	Apartments	R. L. Polk Co.
	Hadley R G	R. L. Polk Co.
	Roberts Michl	R. L. Polk Co.
	Vacant	R. L. Polk Co.
	Jenkins Todd	R. L. Polk Co.
	Murphy	R. L. Polk Co.
	Battenfield Wyatt	R. L. Polk Co.
1985	Pierce Willa M Mrs	Jackson
	Mansour	Jackson
	Chamberlain Louise	Jackson
	Apartments	Jackson
	Albers Fredrick J	Jackson
	Benson Ross	Jackson
	Snodgrass Alan L	Jackson
1980	Apartments	R. L. Polk Co., Publishers
	Palmerken L	R. L. Polk Co., Publishers
	Vacant	R. L. Polk Co., Publishers
	Beneccio Ray A	R. L. Polk Co., Publishers

<u>Year</u>	<u>Uses</u>
1980	Luper Larry
	Vacant
1975	Apartments
	Boley Wendey
	0defey Jerry D
	Howard Wm
	Edwards Frank
	Hatcher B

### 3958 WARWICK BLVD

<u>Year</u>	<u>Uses</u>
2006	Apartments
	Elbert M Henderson
	Randall J Paske
2000	2 R Not Veritfid
1990	No Return
1985	Huse K
1980	Depasquale P
	Schulze Robin
1975	Beeson Dillard
1970	BEESON DILLARD
1966	BESSON DILLARD
1961	Beeson Dillard B
1956	Beeson Dillard
1951	Stewart Nell G Mrs
	Knight Daye L
1945	Teeters J Edw
1940	Teeters J Edw
1935	Mc Collough Bolin P
1930	Hendron E Harold
1925	Arthur W Sharpsteen
1920	Sami E Harburger

### 3959 WARWICK BLVD

# YearUses1975New Warwick House1970VACANT1966MULLIN D A aBROWN WM J

### <u>Source</u>

R. L. Polk Co., Publishers
R. L. Polk Co., Publishers
R. L. Polk Co.

### <u>Source</u>

Cole Information Services
Cole Information Services
Cole Information Services
R. L. Polk Co. Publishers
R. L. Polk Co.
Jackson
R. L. Polk Co., Publishers
R. L. Polk Co., Publishers
R. L. Polk Co.
R. L. Polk Co.
Jackson
R. L. Polk Co.
Gate City Directory Co.
Gate City Directory Co.
Gate City Directory Co.
Gate City Directory Co., Publishers
Gate City Directory Co.
Gate City Directory Co.

### <u>Source</u>

R. L. Polk Co. R. L. Polk Co. Jackson Jackson

<u>Year</u>	<u>Uses</u>
1966	ROBINETTE RONALD A
	ROHRE ADELE M
	SANDERS DALE
	SHELLEY JANE D MRS
1961	Mullin 1D A
	Sachan Ida M
1956	Mullin D A
1951	Mullin D A
1945	Nichols Wm M
1940	Littleton Emma G Mrs
1935	add Sanford B
1930	Ladd S B
1925	Sanford B Ladd
1920	Sanford B Ladd

### 3964 WARWICK BLVD

<u>Year</u>	<u>Uses</u>	<u>Source</u>
2006	Eric Canseco	Cole Information Services
	Nicholas Foster	Cole Information Services
	Rose Gall	Cole Information Services
2000	Ashby Jonathan	R. L. Polk Co. Publishers
	Wilson David C	R. L. Polk Co. Publishers
	Not Verified	R. L. Polk Co. Publishers
	Rios Gloria A	R. L. Polk Co. Publishers
	Gates Harvey D H	R. L. Polk Co. Publishers
1990	Apartments	R. L. Polk Co.
	Vacant	R. L. Polk Co.
	Timmons D	R. L. Polk Co.
	Greiner J	R. L. Polk Co.
	Redburn Dennis J	R. L. Polk Co.
1985	Apartments	Jackson
	Bowman	Jackson
	Gilbreath	Jackson
	Ripke Ursula	Jackson
1980	Apartments	R. L. Polk Co., Publishers
	Vacant	R. L. Polk Co., Publishers
	No Return	R. L. Polk Co., Publishers
	Vacant	R. L. Polk Co., Publishers
	Rowan Becca A	R. L. Polk Co., Publishers

,	<u>S</u>	0	u	r	ce	

Jackson
Jackson
Jackson
Jackson
R. L. Polk Co.
Gate City Directory Co.
Gate City Directory Co.
Gate City Directory Co.
Gate City Directory Co., Publishers
Gate City Directory Co.
Gate City Directory Co.

<u>Year</u>	<u>Uses</u>
1980	Bonds Ted
	Swearingen Lon
1975	No Return
1970	DAVIS LYNN T
1966	DAVIS LYNN T e
1961	Davis Lynn T B
1956	Heatlh Chester V
1951	Crawford Velma Mrs
1945	Crawford Foster
	Caudle Agnes Mrs
1940	Lovell Carrie Mrs
1935	Newton Wm H
	chiropodist
1930	Cooper Esther E Mrs
1925	Mrs Flora Strawn
1920	John B Bostic

### 3966 WARWICK BLVD

<u>Year</u>	<u>Uses</u>	<u>Soi</u>
2006	Apartments	Cole
	Byron H Bremer	Cole
	Henry Bremer	Cole
	Jennifer Cook	Cole
	Justin Copling	Cole
	Marquita Hair	Cole
	Jerry Knaack	Cole
	Eddy Lammons	Cole
	Jason Lowe	Cole
	Rosie A Martin	Cole
	Allsa Phillips	Cole
	Amy R Phillips	Cole
	Matthew Ricks	Cole
2000	Detwiller Kristna	R. L
	Winger D	R. L
	1 3 Not Verified 3 AA ts	R. L
	1 3 Not Verified 3 AA ts	R. L
1990	Apartments	R. L
	Vacant	R. L
1985	Apartments	Jac

### <u>Source</u>

R. L. Polk Co., Publishers
R. L. Polk Co., Publishers
R. L. Polk Co.
R. L. Polk Co.
Jackson
R. L. Polk Co.
R. L. Polk Co.
R. L. Polk Co.
Gate City Directory Co.
Gate City Directory Co.
Gate City Directory Co.
Gate City Directory Co.
Gate City Directory Co.
Gate City Directory Co., Publishers
Gate City Directory Co.
Gate City Directory Co.

### <u>Source</u>

le Information Services L. Polk Co. Publishers L. Polk Co. Publishers L. Polk Co. Publishers L. Polk Co. Publishers L. Polk Co. L. Polk Co. ckson

1985Martin P ScottJacksonWhittaker KayJacksonChapin JasJackson1980ApartmentsR. L. Polk Co., PublishersDolan DavidR. L. Polk Co., PublishersBriggs LeonR. L. Polk Co., PublishersRister DR. L. Polk Co., PublishersFerguson NickR. L. Polk Co., Publishers1975Hoh PeterR. L. Polk Co.1976BERNATIS CHRISR. L. Polk Co.1977BERNATIS CHRISR. L. Polk Co.1978BURKE JOHN FJackson1966BURKE JOHN FJacksonMANN GARY LJacksonSAUNDERS DAVIDJackson1961Bartlett Betty LR. L. Polk Co.1953Griffith Powell CR. L. Polk Co.1954Gartlett Betty LR. L. Polk Co.1955Javis Lewis AGate City Directory Co.1940Davis Lewis AGate City Directory Co.1930OReilly Frank LGate City Directory Co.1932Frank N GReillyGate City Directory Co.	<u>Year</u>	<u>Uses</u>	<u>Source</u>
Chapin JasJackson1980ApartmentsR. L. Polk Co., PublishersDolan DavidR. L. Polk Co., PublishersBriggs LeonR. L. Polk Co., PublishersRister DR. L. Polk Co., PublishersRister DR. L. Polk Co., PublishersFerguson NickR. L. Polk Co., Publishers1975Hoh PeterR. L. Polk Co., Publishers1976BERNATIS CHRISR. L. Polk Co.1970BERNATIS CHRISR. L. Polk Co.1976BURKE JOHN FJackson1966BURKE JOHN FJacksonANN GARY LJacksonSAUNDERS DAVIDJacksonHARDER RAYMOND AJackson1961Bartlett Betty LR. L. Polk Co.1956Griffith Powell CR. L. Polk Co.1951Harris Alvin TR. L. Polk Co.1945Davis Lewis AGate City Directory Co.1940Davis Lewis AGate City Directory Co.1930OReilly Frank LGate City Directory Co.1932Frank L OReillyGate City Directory Co.	1985	Martin P Scott	Jackson
1980ApartmentsR. L. Polk Co., Publishers1980ApartmentsR. L. Polk Co., PublishersDolan DavidR. L. Polk Co., PublishersBriggs LeonR. L. Polk Co., PublishersRister DR. L. Polk Co., PublishersFerguson NickR. L. Polk Co., Publishers1975Hoh PeterR. L. Polk Co.1970BERNATIS CHRISR. L. Polk Co.1970BERNATIS CHRISR. L. Polk Co.1970BURKE JOHN FJacksonMANN GARY LJacksonSAUNDERS DAVIDJacksonHARDER RAYMOND AJackson1961Bartlett Betty LR. L. Polk Co.1956Griffith Powell CR. L. Polk Co.1951Harris Alvin TR. L. Polk Co.1945Davis Lewis AGate City Directory Co.1930OReilly Frank LGate City Directory Co.1932Frank L OReillyGate City Directory Co.		Whittaker Kay	Jackson
Dolan DavidR. L. Polk Co., PublishersBriggs LeonR. L. Polk Co., PublishersRister DR. L. Polk Co., PublishersFerguson NickR. L. Polk Co., Publishers1975Hoh PeterR. L. Polk Co.1970BERNATIS CHRISR. L. Polk Co.1970BERNATIS CHRISR. L. Polk Co.1976BURKE JOHN FJackson1966BURKE JOHN FJacksonMANN GARY LJacksonAUNDERS DAVIDJackson1961Bartlett Betty LR. L. Polk Co.1953Griffith Powell CR. L. Polk Co.1954Griffith Powell CR. L. Polk Co.1955Davis Lewis AGate City Directory Co.1940Davis Lewis AGate City Directory Co.1930OReilly Frank LGate City Directory Co.1925Frank L OReillyGate City Directory Co.		Chapin Jas	Jackson
Briggs LeonR. L. Polk Co., PublishersRister DR. L. Polk Co., PublishersFerguson NickR. L. Polk Co., Publishers1975Hoh PeterR. L. Polk Co.1970BERNATIS CHRISR. L. Polk Co.1970BERNATIS CHRISR. L. Polk Co.1970BURKE JOHN FJackson1966BURKE JOHN FJacksonMANN GARY LJacksonSAUNDERS DAVIDJacksonHARDER RAYMOND AJackson1961Bartlett Betty LR. L. Polk Co.1956Griffith Powell CR. L. Polk Co.1951Harris Alvin TR. L. Polk Co.1945Davis Lewis AGate City Directory Co.1935OReilly Frank LGate City Directory Co.1935Frank L OReillyGate City Directory Co.	1980	Apartments	R. L. Polk Co., Publishers
Rister DR. L. Polk Co., PublishersFerguson NickR. L. Polk Co., Publishers1975Hoh PeterR. L. Polk Co.1970BERNATIS CHRISR. L. Polk Co.1970BERNATIS CHRISR. L. Polk Co.1976BURKE JOHN FJacksonMANN GARY LJacksonSAUNDERS DAVIDJacksonHARDER RAYMOND AJackson1961Bartlett Betty LR. L. Polk Co.1956Griffith Powell CR. L. Polk Co.1951Harris Alvin TR. L. Polk Co.1945Davis Lewis AGate City Directory Co.1935OReilly Frank LGate City Directory Co.1935Frank L OReillyGate City Directory Co.		Dolan David	R. L. Polk Co., Publishers
Ferguson NickR. L. Polk Co., Publishers1975Hoh PeterR. L. Polk Co.1970BERNATIS CHRISR. L. Polk Co.1970BERNATI JOSEPHR. L. Polk Co.1966BURKE JOHN FJacksonMANN GARY LJacksonSAUNDERS DAVIDJacksonHARDER RAYMOND AJackson1961Bartlett Betty LR. L. Polk Co.1956Griffith Powell CR. L. Polk Co.1951Harris Alvin TR. L. Polk Co.1940Davis Lewis AGate City Directory Co.1935OReilly Frank LGate City Directory Co., Publishers1925Frank L OReillyGate City Directory Co.		Briggs Leon	R. L. Polk Co., Publishers
1975Hoh PeterR. L. Polk Co.1970BERNATIS CHRISR. L. Polk Co.1970BERNATIS CHRISR. L. Polk Co.1966BURKE JOHN FJacksonMANN GARY LJacksonSAUNDERS DAVIDJacksonHARDER RAYMOND AJackson1961Bartlett Betty LR. L. Polk Co.Trader RobtR. L. Polk Co.1956Griffith Powell CR. L. Polk Co.1951Harris Alvin TR. L. Polk Co.1940Davis Lewis AGate City Directory Co.1930OReilly Frank LGate City Directory Co., Publishers1925Frank L OReillyGate City Directory Co.		Rister D	R. L. Polk Co., Publishers
1970BERNATIS CHRISR. L. Polk Co.1970BERNATIS CHRISR. L. Polk Co.1966BURKE JOHN FJackson1966BURKE JOHN FJacksonMANN GARY LJacksonSAUNDERS DAVIDJacksonHARDER RAYMOND AJackson1961Bartlett Betty LR. L. Polk Co.Trader RobtR. L. Polk Co.1956Griffith Powell CR. L. Polk Co.1951Harris Alvin TR. L. Polk Co.1945Davis Lewis AGate City Directory Co.1935OReilly Frank LGate City Directory Co.1930OReilly Frank LGate City Directory Co.1925Frank L OReillyGate City Directory Co.		Ferguson Nick	R. L. Polk Co., Publishers
THWEATT JOSEPHR. L. Polk Co.1966BURKE JOHN FJacksonMANN GARY LJacksonSAUNDERS DAVIDJacksonHARDER RAYMOND AJackson1961Bartlett Betty LR. L. Polk Co.Trader RobtR. L. Polk Co.1956Griffith Powell CR. L. Polk Co.1951Harris Alvin TR. L. Polk Co.1945Davis Lewis AGate City Directory Co.1935OReilly Frank LGate City Directory Co.1930OReilly Frank LGate City Directory Co.1925Frank L OReillyGate City Directory Co.	1975	Hoh Peter	R. L. Polk Co.
<ul> <li>1966 BURKE JOHN F Jackson</li> <li>MANN GARY L Jackson</li> <li>SAUNDERS DAVID Jackson</li> <li>HARDER RAYMOND A Jackson</li> <li>1961 Bartlett Betty L R. L. Polk Co.</li> <li>Trader Robt R. L. Polk Co.</li> <li>1956 Griffith Powell C R. L. Polk Co.</li> <li>1951 Harris Alvin T R. L. Polk Co.</li> <li>1945 Davis Lewis A Gate City Directory Co.</li> <li>1940 Davis Lewis A Gate City Directory Co.</li> <li>1935 OReilly Frank L Gate City Directory Co., Publishers</li> <li>1925 Frank L OReilly Gate City Directory Co.</li> </ul>	1970	BERNATIS CHRIS	R. L. Polk Co.
MANN GARY L Jackson SAUNDERS DAVID Jackson HARDER RAYMOND A Jackson 1961 Bartlett Betty L R. L. Polk Co. Trader Robt R. L. Polk Co. 1956 Griffith Powell C R. L. Polk Co. 1951 Harris Alvin T R. L. Polk Co. 1945 Davis Lewis A Gate City Directory Co. 1940 Davis Lewis A Gate City Directory Co. 1935 OReilly Frank L Gate City Directory Co. 1930 OReilly Frank L Gate City Directory Co., Publishers 1925 Frank L OReilly Gate City Directory Co.		THWEATT JOSEPH	R. L. Polk Co.
SAUNDERS DAVIDJacksonHARDER RAYMOND AJackson1961Bartlett Betty LR. L. Polk Co.Trader RobtR. L. Polk Co.1956Griffith Powell CR. L. Polk Co.1951Harris Alvin TR. L. Polk Co.1945Davis Lewis AGate City Directory Co.1935OReilly Frank LGate City Directory Co., Publishers1925Frank L OReillyGate City Directory Co.	1966	BURKE JOHN F	Jackson
<ul> <li>HARDER RAYMOND A</li> <li>Jackson</li> <li>Bartlett Betty L</li> <li>Trader Robt</li> <li>R. L. Polk Co.</li> <li>Trader Robt</li> <li>R. L. Polk Co.</li> <li>Griffith Powell C</li> <li>R. L. Polk Co.</li> <li>Harris Alvin T</li> <li>R. L. Polk Co.</li> <li>Davis Lewis A</li> <li>Gate City Directory Co.</li> <li>Davis Lewis A</li> <li>Gate City Directory Co.</li> <li>OReilly Frank L</li> <li>Gate City Directory Co., Publishers</li> <li>Frank L OReilly</li> <li>Gate City Directory Co.</li> </ul>		MANN GARY L	Jackson
1961Bartlett Betty LR. L. Polk Co.1961Bartlett Betty LR. L. Polk Co.1956Griffith Powell CR. L. Polk Co.1951Harris Alvin TR. L. Polk Co.1945Davis Lewis AGate City Directory Co.1940Davis Lewis AGate City Directory Co.1935OReilly Frank LGate City Directory Co.1930OReilly Frank LGate City Directory Co., Publishers1925Frank L OReillyGate City Directory Co.		SAUNDERS DAVID	Jackson
Trader RobtR. L. Polk Co.1956Griffith Powell CR. L. Polk Co.1951Harris Alvin TR. L. Polk Co.1945Davis Lewis AGate City Directory Co.1940Davis Lewis AGate City Directory Co.1935OReilly Frank LGate City Directory Co.1930OReilly Frank LGate City Directory Co., Publishers1925Frank L OReillyGate City Directory Co.		HARDER RAYMOND A	Jackson
1956Griffith Powell CR. L. Polk Co.1951Harris Alvin TR. L. Polk Co.1945Davis Lewis AGate City Directory Co.1940Davis Lewis AGate City Directory Co.1935OReilly Frank LGate City Directory Co.1930OReilly Frank LGate City Directory Co., Publishers1925Frank L OReillyGate City Directory Co.	1961	Bartlett Betty L	R. L. Polk Co.
1951Harris Alvin TR. L. Polk Co.1945Davis Lewis AGate City Directory Co.1940Davis Lewis AGate City Directory Co.1935OReilly Frank LGate City Directory Co.1930OReilly Frank LGate City Directory Co., Publishers1925Frank L OReillyGate City Directory Co.		Trader Robt	R. L. Polk Co.
1945Davis Lewis AGate City Directory Co.1940Davis Lewis AGate City Directory Co.1935OReilly Frank LGate City Directory Co.1930OReilly Frank LGate City Directory Co., Publishers1925Frank L OReillyGate City Directory Co.	1956	Griffith Powell C	R. L. Polk Co.
1940Davis Lewis AGate City Directory Co.1935OReilly Frank LGate City Directory Co.1930OReilly Frank LGate City Directory Co., Publishers1925Frank L OReillyGate City Directory Co.	1951	Harris Alvin T	R. L. Polk Co.
1935OReilly Frank LGate City Directory Co.1930OReilly Frank LGate City Directory Co., Publishers1925Frank L OReillyGate City Directory Co.	1945	Davis Lewis A	Gate City Directory Co.
1930OReilly Frank LGate City Directory Co., Publishers1925Frank L OReillyGate City Directory Co.	1940	Davis Lewis A	Gate City Directory Co.
1925   Frank L OReilly   Gate City Directory Co.	1935	OReilly Frank L	Gate City Directory Co.
	1930	OReilly Frank L	Gate City Directory Co., Publishers
1920Frank OReillyGate City Directory Co.	1925	Frank L OReilly	Gate City Directory Co.
	1920	Frank OReilly	Gate City Directory Co.

# WARWICK CT

### 3838 WARWICK CT

<u>Year</u>	<u>Uses</u>	<u>Source</u>
1956	Glenn John B	R. L. Polk Co.

### TARGET PROPERTY: ADDRESS NOT IDENTIFIED IN RESEARCH SOURCE

The following Target Property addresses were researched for this report, and the addresses were not identified in the research source.

Address Researched	Address Not Identified in Research Source

315 E. 39th Street 2000, 1925, 1920, 1909

### ADJOINING PROPERTY: ADDRESSES NOT IDENTIFIED IN RESEARCH SOURCE

The following Adjoining Property addresses were researched for this report, and the addresses were not identified in research source.

Address Researched	Address Not Identified in Research Source
131 39TH E	2006, 2000, 1990, 1985, 1980, 1975, 1970, 1966, 1961, 1956, 1951, 1945, 1940, 1935, 1930, 1925, 1920, 1909
131 39TH ST E	2006, 2000, 1995, 1966, 1961, 1956, 1951, 1945, 1940, 1935, 1930, 1925, 1920, 1909
131 E 39TH ST	1995, 1990, 1985, 1980, 1975, 1970, 1966, 1961, 1956, 1951, 1945, 1940, 1935, 1930, 1925, 1920, 1909
133 39TH ST E	2006, 2000, 1995, 1990, 1985, 1980, 1970, 1966, 1961, 1956, 1951, 1945, 1940, 1935, 1930, 1925, 1920, 1909
200 39TH ST E	2006, 2000, 1995, 1985, 1975, 1970, 1966, 1961, 1956, 1951, 1945, 1940, 1935, 1930, 1925, 1920, 1909
201 39TH ST E	2006, 2000, 1995, 1985, 1956, 1951, 1945, 1940, 1935, 1930, 1925, 1920, 1909
203 39TH E	2006, 2000, 1995, 1990, 1985, 1980, 1975, 1970, 1966, 1961, 1951, 1945, 1940, 1935, 1930, 1925, 1920, 1909
203 39TH ST E	2006, 2000, 1995, 1985, 1956, 1951, 1945, 1940, 1935, 1930, 1925, 1920, 1909
205 39TH E	2006, 2000, 1995, 1990, 1985, 1980, 1975, 1970, 1966, 1961, 1956, 1945, 1940, 1935, 1930, 1925, 1920, 1909
205 39TH ST E	2006, 2000, 1995, 1990, 1985, 1956, 1951, 1945, 1940, 1935, 1930, 1925, 1920, 1909
207 39TH E	2006, 2000, 1995, 1990, 1985, 1980, 1975, 1970, 1966, 1961, 1925, 1909
207 39TH ST E	2006, 2000, 1995, 1990, 1956, 1951, 1945, 1940, 1935, 1930, 1920, 1909
209 39TH E	2006, 2000, 1995, 1990, 1985, 1980, 1975, 1970, 1966, 1961, 1925, 1909
209 39TH ST E	2006, 2000, 1995, 1990, 1956, 1951, 1945, 1940, 1935, 1930, 1920, 1909
210 39TH E	2006, 2000, 1995, 1990, 1985, 1980, 1975, 1970, 1966, 1961, 1925, 1920, 1909
211 39TH E	2006, 2000, 1995, 1990, 1985, 1980, 1975, 1970, 1966, 1961, 1925, 1920, 1909
211 39TH ST E	2006, 2000, 1995, 1990, 1980, 1956, 1951, 1945, 1940, 1935, 1930, 1920, 1909
212 39TH E	2006, 2000, 1995, 1990, 1985, 1980, 1975, 1970, 1966, 1961, 1925, 1920, 1909
214 39TH E	2006, 2000, 1995, 1990, 1985, 1980, 1975, 1970, 1966, 1961, 1945, 1925, 1920, 1909

Address Researched	Address Not Identified in Research Source
215 39TH E	2006, 2000, 1995, 1990, 1985, 1980, 1975, 1970, 1966, 1961, 1951, 1945, 1940, 1935, 1930, 1925, 1920, 1909
215 39TH ST E	2006, 2000, 1995, 1990, 1985, 1980, 1956, 1951, 1945, 1940, 1935, 1930, 1925, 1920, 1909
217 39TH E	2006, 2000, 1995, 1990, 1985, 1980, 1975, 1970, 1966, 1961, 1930, 1925, 1920, 1909
217 39TH ST E	2006, 2000, 1995, 1990, 1985, 1980, 1956, 1951, 1945, 1940, 1935, 1930, 1925, 1920, 1909
219 39TH E	2006, 2000, 1995, 1990, 1985, 1980, 1975, 1970, 1966, 1961, 1951, 1945, 1925, 1920, 1909
219 39TH ST E	2006, 2000, 1995, 1990, 1985, 1980, 1975, 1956, 1951, 1945, 1940, 1935, 1930, 1925, 1920, 1909
221 39TH E	2006, 2000, 1995, 1990, 1985, 1980, 1975, 1970, 1966, 1961, 1940, 1925, 1920, 1909
221 39TH ST E	2006, 2000, 1995, 1990, 1985, 1980, 1956, 1951, 1945, 1940, 1935, 1930, 1925, 1920, 1909
3 HARRISON BLVD	2006, 2000, 1995, 1990, 1985, 1975, 1970, 1966, 1961, 1956, 1951, 1945, 1940, 1935, 1930, 1925, 1920, 1909
300 39TH E	2006, 2000, 1990, 1985, 1980, 1975, 1970, 1966, 1961, 1956, 1951, 1945, 1940, 1935, 1930, 1925, 1920, 1909
300 E 39TH ST	1995, 1990, 1985, 1980, 1975, 1970, 1966, 1961, 1956, 1951, 1945, 1940, 1935, 1930, 1925, 1920, 1909
330 E 39TH ST	2006, 1995, 1990, 1985, 1980, 1975, 1970, 1966, 1961, 1956, 1951, 1945, 1940, 1935, 1930, 1925, 1920, 1909
3800 GILLHAM RD	2006, 2000, 1995, 1990, 1985, 1980, 1975, 1970, 1966, 1961, 1956, 1951, 1945, 1940, 1935, 1930, 1920, 1909
3800 MCGEE	2006, 2000, 1990, 1985, 1980, 1975, 1970, 1966, 1961, 1956, 1951, 1930, 1925, 1920, 1909
3800 MCGEE ST	2006, 2000, 1995, 1951, 1945, 1940, 1935, 1930, 1925, 1920, 1909
3801 GILLHAM RD	1995, 1940, 1935, 1930, 1925, 1920, 1909
3804 GILLHAM RD	2006, 2000, 1995, 1990, 1985, 1980, 1975, 1970, 1966, 1961, 1956, 1951, 1945, 1940, 1935, 1930, 1920, 1909
3804 MCGEE	2006, 2000, 1990, 1985, 1980, 1975, 1970, 1966, 1961, 1956, 1951, 1930, 1925, 1920, 1909
3804 MCGEE ST	2006, 2000, 1995, 1951, 1945, 1940, 1935, 1930, 1925, 1920, 1909
3807 GILLHAM RD	1940, 1935, 1930, 1925, 1920, 1909
3808 GILLHAM RD	2006, 2000, 1995, 1990, 1985, 1980, 1975, 1970, 1966, 1961, 1956, 1951, 1945, 1940, 1935, 1930, 1920, 1909
3808 MCGEE	2006, 2000, 1990, 1985, 1980, 1975, 1970, 1966, 1961, 1956, 1951, 1930, 1925, 1920, 1909
3808 MCGEE ST	2006, 2000, 1995, 1951, 1945, 1940, 1935, 1930, 1925, 1920, 1909
3809 WARWICK	2006, 2000, 1990, 1985, 1980, 1975, 1970, 1966, 1961, 1956, 1951, 1945, 1940, 1935, 1930, 1925, 1920, 1909
3809 WARWICK BLVD	2006, 2000, 1995, 1909
3810 WARWICK	2006, 2000, 1990, 1985, 1980, 1975, 1970, 1966, 1961, 1956, 1951, 1945, 1940, 1935, 1930, 1925, 1920, 1909

Address Researched	Address Not Identified in Research Source
3810 WARWICK BLVD	1995, 1990, 1985, 1909
3811 WARWICK	2006, 2000, 1990, 1985, 1980, 1975, 1970, 1966, 1961, 1956, 1951, 1945, 1940, 1935, 1930, 1925, 1920, 1909
3811 WARWICK BLVD	2006, 2000, 1995, 1909
3812 MCGEE	2006, 2000, 1990, 1985, 1980, 1975, 1970, 1966, 1961, 1956, 1951, 1930, 1925, 1920, 1909
3812 MCGEE ST	2006, 2000, 1995, 1980, 1951, 1945, 1940, 1935, 1930, 1925, 1920, 1909
3814 WARWICK	2006, 2000, 1990, 1985, 1980, 1975, 1970, 1966, 1961, 1956, 1951, 1945, 1940, 1935, 1930, 1925, 1920, 1909
3814 WARWICK BLVD	1995, 1909
3816 GILLHAM RD	2006, 2000, 1995, 1990, 1985, 1980, 1975, 1970, 1966, 1961, 1956, 1951, 1945, 1940, 1935, 1930, 1909
3816 MCGEE	2006, 2000, 1990, 1985, 1980, 1975, 1970, 1966, 1961, 1956, 1951, 1930, 1925, 1920, 1909
3816 MCGEE ST	2006, 2000, 1995, 1951, 1945, 1940, 1935, 1930, 1925, 1920, 1909
3816 WARWICK BLVD	2006, 2000, 1995, 1990, 1985, 1980, 1975, 1970, 1966, 1961, 1956, 1951, 1945, 1940, 1935, 1930, 1920, 1909
3817 WARWICK	2006, 2000, 1990, 1985, 1980, 1975, 1970, 1966, 1961, 1956, 1951, 1945, 1940, 1935, 1930, 1925, 1920, 1909
3817 WARWICK BLVD	2006, 2000, 1995, 1990, 1909
3818 WARWICK	2006, 2000, 1990, 1985, 1980, 1975, 1970, 1966, 1961, 1956, 1951, 1945, 1940, 1935, 1930, 1925, 1920, 1909
3818 WARWICK BLVD	1995, 1909
3819 WARWICK	2006, 2000, 1990, 1985, 1980, 1975, 1970, 1966, 1961, 1956, 1951, 1945, 1940, 1935, 1930, 1925, 1920, 1909
3819 WARWICK BLVD	2006, 2000, 1995, 1985, 1980, 1920, 1909
3820 GILLHAM RD	2006, 2000, 1995, 1990, 1985, 1980, 1975, 1970, 1966, 1961, 1956, 1951, 1945, 1940, 1935, 1930, 1920, 1909
3820 MCGEE	2006, 2000, 1990, 1985, 1980, 1975, 1970, 1966, 1961, 1956, 1951, 1930, 1925, 1920, 1909
3820 MCGEE ST	2006, 2000, 1995, 1951, 1945, 1940, 1935, 1930, 1925, 1920, 1909
3820 WARWICK	2006, 2000, 1990, 1985, 1980, 1975, 1970, 1966, 1961, 1956, 1951, 1945, 1940, 1935, 1930, 1925, 1920, 1909
3820 WARWICK BLVD	2006, 1995, 1909
3821 GILLHAM RD	1909
3821 WARWICK	2006, 2000, 1990, 1985, 1980, 1975, 1970, 1966, 1961, 1956, 1951, 1945, 1940, 1935, 1930, 1925, 1920, 1909
3821 WARWICK BLVD	2006, 2000, 1995, 1909
3823 WARWICK	2006, 2000, 1990, 1985, 1980, 1975, 1970, 1966, 1961, 1956, 1951, 1945, 1940, 1935, 1930, 1925, 1920, 1909
3823 WARWICK BLVD	2006, 2000, 1995, 1990, 1985, 1975, 1970, 1966, 1935, 1930, 1925, 1920, 1909

Address Researched	Address Not Identified in Research Source
3824 WARWICK	2006, 2000, 1990, 1985, 1980, 1975, 1970, 1966, 1961, 1956, 1951, 1945, 1940, 1935, 1930, 1925, 1920, 1909
3824 WARWICK BLVD	1995, 1966, 1935, 1920, 1909
3825 WARWICK	2006, 2000, 1990, 1985, 1980, 1975, 1970, 1966, 1961, 1956, 1951, 1945, 1940, 1935, 1930, 1925, 1920, 1909
3825 WARWICK BLVD	2006, 2000, 1995, 1985, 1980, 1975, 1909
3826 GILLHAM RD	2006, 2000, 1995, 1990, 1985, 1975, 1970, 1966, 1961, 1956, 1951, 1945, 1940, 1935, 1930, 1920, 1909
3826 MCGEE	2006, 2000, 1990, 1985, 1980, 1975, 1970, 1966, 1961, 1956, 1951, 1930, 1925, 1920, 1909
3826 MCGEE ST	2006, 2000, 1995, 1951, 1945, 1940, 1935, 1930, 1925, 1920, 1909
3826 WARWICK	2006, 2000, 1990, 1985, 1980, 1975, 1970, 1966, 1961, 1956, 1951, 1945, 1940, 1935, 1930, 1925, 1920, 1909
3826 WARWICK BLVD	1995, 1966, 1935, 1909
3828 WARWICK	2006, 2000, 1990, 1985, 1980, 1975, 1970, 1966, 1961, 1956, 1951, 1945, 1940, 1935, 1930, 1925, 1920, 1909
3828 WARWICK BLVD	1995, 1980, 1966, 1909
3829 WARWICK	2006, 2000, 1990, 1985, 1980, 1975, 1970, 1966, 1961, 1956, 1951, 1945, 1940, 1935, 1930, 1925, 1920, 1909
3830 WARWICK	2006, 2000, 1990, 1985, 1980, 1975, 1970, 1966, 1961, 1956, 1951, 1945, 1940, 1935, 1930, 1925, 1920, 1909
3830 WARWICK BLVD	1995, 1985, 1980, 1966, 1909
3832 WARWICK BLVD	2000, 1995, 1990, 1985, 1975, 1970, 1966, 1909
3833 WARWICK BLVD	2006, 2000, 1995, 1990, 1985, 1980, 1975, 1970, 1966, 1961, 1956, 1951, 1945, 1940, 1935, 1925, 1920, 1909
3836 WARWICK BLVD	2006, 2000, 1995, 1990, 1985, 1980, 1975, 1970, 1966, 1961, 1956, 1951, 1945, 1940, 1935, 1930, 1909
3838 MCGEE	2006, 2000, 1995, 1990, 1985, 1980, 1975, 1970, 1966, 1961, 1956, 1951, 1930, 1925, 1920, 1909
3838 MCGEE ST	2006, 2000, 1995, 1990, 1985, 1980, 1975, 1970, 1966, 1961, 1951, 1945, 1940, 1935, 1930, 1925, 1920, 1909
3838 WARWICK CT	2006, 2000, 1995, 1990, 1985, 1980, 1975, 1970, 1966, 1961, 1951, 1945, 1940, 1935, 1930, 1925, 1920, 1909
384 E 39TH ST	2000, 1995, 1990, 1985, 1980, 1975, 1970, 1966, 1961, 1956, 1951, 1945, 1940, 1935, 1930, 1925, 1920, 1909
3840 MCGEE	2006, 2000, 1995, 1990, 1985, 1980, 1975, 1970, 1966, 1961, 1956, 1951, 1930, 1925, 1920, 1909
3840 MCGEE ST	2006, 2000, 1995, 1990, 1985, 1980, 1975, 1970, 1966, 1961, 1951, 1945, 1940, 1935, 1930, 1925, 1920, 1909
3840 WARWICK BLVD	2000, 1995, 1990, 1985, 1980, 1975, 1970, 1966, 1961, 1956, 1951, 1945, 1940, 1935, 1930, 1925, 1920, 1909
3844 MCGEE	2006, 2000, 1995, 1990, 1985, 1980, 1975, 1970, 1966, 1961, 1956, 1951, 1930, 1925, 1920, 1909
3844 MCGEE ST	2006, 2000, 1995, 1990, 1985, 1980, 1975, 1970, 1966, 1961, 1951, 1945, 1940, 1935, 1930, 1925, 1920, 1909

Address Researched	Address Not Identified in Research Source
3845 MCGEE	2006, 2000, 1990, 1985, 1980, 1975, 1970, 1966, 1961, 1956, 1951, 1930, 1925, 1920, 1909
3845 MCGEE ST	2006, 2000, 1995, 1951, 1945, 1940, 1935, 1930, 1925, 1920, 1909
3900 LOCUST	2006, 2000, 1990, 1985, 1980, 1975, 1970, 1966, 1961, 1956, 1951, 1945, 1940, 1935, 1930, 1925, 1920, 1909
3900 WARWICK BLVD	2006, 2000, 1995, 1990, 1985, 1980, 1975, 1970, 1966, 1961, 1956, 1951, 1945, 1940, 1935, 1930, 1925, 1909
3901 WARWICK	2006, 2000, 1990, 1985, 1980, 1975, 1970, 1966, 1961, 1956, 1951, 1945, 1940, 1935, 1930, 1925, 1920, 1909
3901 WARWICK BLVD	2006, 2000, 1995, 1956, 1909
3903 WARWICK	2006, 2000, 1990, 1985, 1980, 1975, 1970, 1966, 1961, 1956, 1951, 1945, 1940, 1935, 1930, 1925, 1920, 1909
3903 WARWICK BLVD	2006, 2000, 1995, 1909
3904 MCGEE	2006, 2000, 1990, 1985, 1980, 1975, 1970, 1966, 1961, 1956, 1951, 1930, 1925, 1920, 1909
3904 MCGEE ST	2006, 2000, 1995, 1951, 1945, 1940, 1935, 1930, 1925, 1920, 1909
3904 WARWICK BLVD	2006, 2000, 1995, 1990, 1985, 1980, 1975, 1970, 1966, 1961, 1956, 1951, 1909
3905 WARWICK	2006, 2000, 1990, 1985, 1980, 1975, 1970, 1966, 1961, 1956, 1951, 1945, 1940, 1935, 1930, 1925, 1920, 1909
3905 WARWICK BLVD	2006, 2000, 1995, 1909
3906 WARWICK	2006, 2000, 1990, 1985, 1980, 1975, 1970, 1966, 1961, 1956, 1951, 1945, 1940, 1935, 1930, 1925, 1920, 1909
3906 WARWICK BLVD	2006, 2000, 1995, 1985, 1909
3908 MCGEE	2006, 2000, 1990, 1985, 1980, 1975, 1970, 1966, 1961, 1956, 1951, 1930, 1925, 1920, 1909
3908 MCGEE ST	2006, 2000, 1995, 1951, 1945, 1940, 1935, 1930, 1925, 1920, 1909
3909 LOCUST	2006, 2000, 1990, 1985, 1980, 1975, 1970, 1966, 1961, 1956, 1951, 1945, 1940, 1935, 1930, 1925, 1920, 1909
3910 WARWICK	2006, 2000, 1990, 1985, 1980, 1975, 1970, 1966, 1961, 1956, 1951, 1945, 1940, 1935, 1930, 1925, 1920, 1909
3910 WARWICK BLVD	2006, 2000, 1995, 1990, 1985, 1980, 1909
3911 OAK	2006, 2000, 1995, 1990, 1985, 1980, 1975, 1970, 1966, 1961, 1956, 1940, 1925, 1909
3911 OAK ST	2006, 2000, 1995, 1990, 1951, 1945, 1935, 1930, 1920, 1909
3912 MCGEE	2006, 2000, 1990, 1985, 1980, 1975, 1970, 1966, 1961, 1956, 1951, 1930, 1925, 1920, 1909
3912 MCGEE ST	2006, 2000, 1995, 1951, 1945, 1940, 1935, 1930, 1925, 1920, 1909
3912 WARWICK	2006, 2000, 1990, 1985, 1980, 1975, 1970, 1966, 1961, 1956, 1951, 1945, 1940, 1935, 1930, 1925, 1920, 1909
3912 WARWICK BLVD	2006, 2000, 1995, 1990, 1985, 1980, 1909
3914 LOCUST	2006, 2000, 1995, 1990, 1985, 1980, 1975, 1970, 1966, 1961, 1956, 1951, 1925, 1909

Address Researched	Address Not Identified in Research Source
3914 LOCUST ST	2006, 2000, 1995, 1990, 1980, 1945, 1940, 1935, 1930, 1920, 1909
3914 WARWICK	2006, 2000, 1990, 1985, 1980, 1975, 1970, 1966, 1961, 1956, 1951, 1945, 1940, 1935, 1930, 1925, 1920, 1909
3914 WARWICK BLVD	1995, 1909
3915 MCGEE ST	2006, 2000, 1995, 1980, 1975, 1970, 1966, 1961, 1956, 1951, 1945, 1940, 1935, 1930, 1925, 1920, 1909
3915 OAK	2006, 2000, 1995, 1990, 1985, 1980, 1975, 1970, 1966, 1961, 1956, 1940, 1925, 1909
3915 OAK ST	2006, 2000, 1995, 1990, 1951, 1945, 1935, 1930, 1920, 1909
3916 LOCUST	2006, 2000, 1995, 1990, 1985, 1980, 1975, 1970, 1966, 1961, 1956, 1951, 1925, 1909
3916 LOCUST ST	2006, 2000, 1995, 1990, 1945, 1940, 1935, 1930, 1920, 1909
3916 MCGEE	2006, 2000, 1990, 1985, 1980, 1975, 1970, 1966, 1961, 1956, 1951, 1930, 1925, 1920, 1909
3916 MCGEE ST	2006, 2000, 1995, 1990, 1985, 1980, 1951, 1945, 1940, 1935, 1930, 1925, 1920, 1909
3916 WARWICK	2006, 2000, 1990, 1985, 1980, 1975, 1970, 1966, 1961, 1956, 1951, 1945, 1940, 1935, 1930, 1925, 1920, 1909
3916 WARWICK BLVD	1995, 1909
3917 OAK	2006, 2000, 1995, 1990, 1985, 1980, 1975, 1970, 1966, 1961, 1956, 1940, 1925, 1909
3917 OAK ST	2006, 2000, 1995, 1990, 1985, 1951, 1945, 1935, 1930, 1920, 1909
3917 WARWICK	2006, 2000, 1990, 1985, 1980, 1975, 1970, 1966, 1961, 1956, 1951, 1945, 1940, 1935, 1930, 1925, 1920, 1909
3917 WARWICK BLVD	2006, 2000, 1995, 1909
3918 MCGEE	2006, 2000, 1990, 1985, 1980, 1975, 1970, 1966, 1961, 1956, 1951, 1930, 1925, 1920, 1909
3918 MCGEE ST	1995, 1951, 1945, 1940, 1935, 1930, 1925, 1920, 1909
3918 WARWICK	2006, 2000, 1990, 1985, 1980, 1975, 1970, 1966, 1961, 1956, 1951, 1945, 1940, 1935, 1930, 1925, 1920, 1909
3918 WARWICK BLVD	2006, 1995, 1920, 1909
3919 OAK	2006, 2000, 1995, 1990, 1985, 1980, 1975, 1970, 1966, 1961, 1956, 1940, 1925, 1909
3919 OAK ST	2006, 2000, 1995, 1990, 1951, 1945, 1935, 1930, 1920, 1909
3919 WARWICK	2006, 2000, 1990, 1985, 1980, 1975, 1970, 1966, 1961, 1956, 1951, 1945, 1940, 1935, 1930, 1925, 1920, 1909
3919 WARWICK BLVD	2006, 2000, 1995, 1909
3920 LOCUST	2006, 2000, 1995, 1990, 1985, 1980, 1975, 1970, 1966, 1961, 1956, 1951, 1925, 1909
3920 LOCUST ST	2006, 2000, 1995, 1990, 1945, 1940, 1935, 1930, 1920, 1909
3920 MCGEE	2006, 2000, 1990, 1985, 1980, 1975, 1970, 1966, 1961, 1956, 1951, 1930, 1925, 1920, 1909

Address Researched	Address Not Identified in Research Source
3920 MCGEE ST	1995, 1985, 1980, 1975, 1970, 1951, 1945, 1940, 1935, 1930, 1925, 1920, 1909
3920 WARWICK	2006, 2000, 1990, 1985, 1980, 1975, 1970, 1966, 1961, 1956, 1951, 1945, 1940, 1935, 1930, 1925, 1920, 1909
3920 WARWICK BLVD	1995, 1990, 1935, 1920, 1909
3921 OAK	2006, 2000, 1995, 1990, 1985, 1980, 1975, 1970, 1966, 1961, 1956, 1940, 1925, 1909
3921 OAK ST	2006, 2000, 1995, 1990, 1985, 1951, 1945, 1935, 1930, 1920, 1909
3921 WARWICK	2006, 2000, 1990, 1985, 1980, 1975, 1970, 1966, 1961, 1956, 1951, 1945, 1940, 1935, 1930, 1925, 1920, 1909
3921 WARWICK BLVD	1995, 1909
3922 LOCUST	2006, 2000, 1995, 1990, 1985, 1980, 1975, 1970, 1966, 1961, 1956, 1951, 1925, 1909
3922 LOCUST ST	2006, 2000, 1995, 1945, 1940, 1935, 1930, 1920, 1909
3923 OAK	2006, 2000, 1995, 1990, 1985, 1980, 1975, 1970, 1966, 1961, 1956, 1940, 1925, 1909
3923 OAK ST	2006, 2000, 1995, 1990, 1951, 1945, 1935, 1930, 1920, 1909
3923 WARWICK	2006, 2000, 1990, 1985, 1980, 1975, 1970, 1966, 1961, 1956, 1951, 1945, 1940, 1935, 1930, 1925, 1920, 1909
3923 WARWICK BLVD	1995, 1909
3924 LOCUST	2006, 2000, 1995, 1990, 1985, 1980, 1975, 1970, 1966, 1961, 1956, 1951, 1925, 1920, 1909
3924 LOCUST ST	2006, 2000, 1995, 1990, 1945, 1940, 1935, 1930, 1920, 1909
3924 MCGEE	2006, 2000, 1990, 1985, 1980, 1975, 1970, 1966, 1961, 1956, 1951, 1935, 1930, 1925, 1920, 1909
3924 MCGEE ST	1995, 1951, 1945, 1940, 1935, 1930, 1925, 1920, 1909
3924 WARWICK	2006, 2000, 1990, 1985, 1980, 1975, 1970, 1966, 1961, 1956, 1951, 1945, 1940, 1935, 1930, 1925, 1920, 1909
3924 WARWICK BLVD	1995, 1925, 1909
3926 WARWICK	2006, 2000, 1990, 1985, 1980, 1975, 1970, 1966, 1961, 1956, 1951, 1945, 1940, 1935, 1930, 1925, 1920, 1909
3926 WARWICK BLVD	1995, 1909
3927 OAK ST	2006, 2000, 1995, 1990, 1985, 1980, 1975, 1970, 1961, 1956, 1951, 1945, 1940, 1935, 1930, 1925, 1920, 1909
3927 WARWICK	2006, 2000, 1990, 1985, 1980, 1975, 1970, 1966, 1961, 1956, 1951, 1945, 1940, 1935, 1930, 1925, 1920, 1909
3927 WARWICK BLVD	1995, 1990, 1909
3928 LOCUST	2006, 2000, 1995, 1990, 1985, 1980, 1975, 1970, 1966, 1961, 1956, 1951, 1925, 1920, 1909
3928 LOCUST ST	2006, 2000, 1995, 1990, 1980, 1945, 1940, 1935, 1930, 1920, 1909
3928 MCGEE	2006, 2000, 1990, 1985, 1980, 1975, 1970, 1966, 1961, 1956, 1951, 1935, 1930, 1925, 1920, 1909
3928 MCGEE ST	1995, 1951, 1945, 1940, 1935, 1930, 1925, 1920, 1909

Address Researched	Address Not Identified in Research Source
3928 WARWICK BLVD	1995, 1909
3929 OAK	2006, 2000, 1995, 1990, 1985, 1980, 1975, 1970, 1966, 1961, 1956, 1940, 1925, 1909
3929 OAK ST	2006, 2000, 1995, 1990, 1951, 1945, 1935, 1930, 1920, 1909
3930 LOCUST	2006, 2000, 1995, 1990, 1985, 1980, 1975, 1970, 1966, 1961, 1956, 1951, 1925, 1920, 1909
3930 LOCUST ST	2006, 2000, 1995, 1990, 1980, 1945, 1940, 1935, 1930, 1920, 1909
3930 WARWICK	2006, 2000, 1990, 1985, 1980, 1975, 1970, 1966, 1961, 1956, 1951, 1945, 1940, 1935, 1930, 1925, 1920, 1909
3930 WARWICK BLVD	1995, 1909
3931 OAK	2006, 2000, 1995, 1990, 1985, 1980, 1975, 1970, 1966, 1961, 1956, 1940, 1925, 1920, 1909
3931 OAK ST	2006, 1995, 1951, 1945, 1935, 1930, 1925, 1920, 1909
3932 MCGEE	2006, 2000, 1990, 1985, 1980, 1975, 1970, 1966, 1961, 1956, 1951, 1935, 1930, 1925, 1920, 1909
3932 MCGEE ST	1995, 1951, 1945, 1940, 1935, 1930, 1925, 1920, 1909
3932 OAK	2006, 2000, 1995, 1990, 1985, 1980, 1975, 1970, 1966, 1961, 1956, 1940, 1925, 1909
3932 OAK ST	2006, 2000, 1995, 1990, 1985, 1980, 1975, 1970, 1966, 1951, 1945, 1935, 1930, 1920, 1909
3932 WARWICK	2006, 2000, 1990, 1985, 1980, 1975, 1970, 1966, 1961, 1956, 1951, 1945, 1940, 1935, 1930, 1925, 1920, 1909
3932 WARWICK BLVD	1995, 1966, 1961, 1956, 1951, 1945, 1940, 1935, 1930, 1925, 1920, 1909
3933 MCGEE	2006, 2000, 1990, 1985, 1980, 1975, 1970, 1966, 1961, 1956, 1951, 1935, 1930, 1925, 1920, 1909
3933 MCGEE ST	2006, 2000, 1995, 1951, 1945, 1940, 1935, 1930, 1925, 1920, 1909
3933 OAK	2006, 2000, 1995, 1990, 1985, 1980, 1975, 1970, 1966, 1961, 1956, 1940, 1925, 1920, 1909
3933 OAK ST	2006, 2000, 1995, 1990, 1951, 1945, 1935, 1930, 1925, 1920, 1909
3933 WARWICK	2006, 2000, 1990, 1985, 1980, 1975, 1970, 1966, 1961, 1956, 1951, 1945, 1940, 1935, 1930, 1925, 1920, 1909
3933 WARWICK BLVD	1995, 1945, 1909
3934 OAK	2006, 2000, 1995, 1990, 1985, 1980, 1975, 1970, 1966, 1961, 1956, 1940, 1925, 1909
3934 OAK ST	2006, 2000, 1995, 1990, 1985, 1980, 1975, 1970, 1966, 1951, 1945, 1935, 1930, 1920, 1909
3934 WARWICK	2006, 2000, 1990, 1985, 1980, 1975, 1970, 1966, 1961, 1956, 1951, 1945, 1940, 1935, 1930, 1925, 1920, 1909
3934 WARWICK BLVD	1995, 1966, 1961, 1956, 1951, 1945, 1940, 1935, 1930, 1925, 1920, 1909
3936 LOCUST	2006, 2000, 1995, 1990, 1985, 1980, 1975, 1970, 1966, 1961, 1956, 1951, 1925, 1920, 1909
3936 LOCUST ST	2006, 2000, 1995, 1990, 1945, 1940, 1935, 1930, 1920, 1909

Address Researched	Address Not Identified in Research Source
3936 MCGEE	2006, 2000, 1990, 1985, 1980, 1975, 1970, 1966, 1961, 1956, 1951, 1935, 1930, 1925, 1920, 1909
3936 MCGEE ST	1995, 1951, 1945, 1940, 1935, 1930, 1925, 1920, 1909
3936 WARWICK	2006, 2000, 1990, 1985, 1980, 1975, 1970, 1966, 1961, 1956, 1951, 1945, 1940, 1935, 1930, 1925, 1920, 1909
3936 WARWICK BLVD	2000, 1995, 1990, 1980, 1975, 1909
3937 MCGEE	2006, 2000, 1990, 1985, 1980, 1975, 1970, 1966, 1961, 1956, 1951, 1935, 1930, 1925, 1920, 1909
3937 MCGEE ST	2006, 2000, 1995, 1951, 1945, 1940, 1935, 1930, 1925, 1920, 1909
3937 OAK	2006, 2000, 1995, 1990, 1985, 1980, 1975, 1970, 1966, 1961, 1956, 1940, 1925, 1909
3937 OAK ST	2006, 2000, 1995, 1990, 1951, 1945, 1935, 1930, 1920, 1909
3938 LOCUST	2006, 2000, 1995, 1990, 1985, 1980, 1975, 1970, 1966, 1961, 1956, 1951, 1925, 1920, 1909
3938 LOCUST ST	2006, 2000, 1995, 1990, 1985, 1980, 1945, 1940, 1935, 1930, 1920, 1909
3938 MCGEE	2006, 2000, 1990, 1985, 1980, 1975, 1970, 1966, 1961, 1956, 1951, 1935, 1930, 1925, 1920, 1909
3938 MCGEE ST	1995, 1961, 1951, 1945, 1940, 1935, 1930, 1925, 1920, 1909
3938 OAK	2006, 2000, 1995, 1990, 1985, 1980, 1975, 1970, 1966, 1961, 1956, 1940, 1925, 1909
3938 OAK ST	2006, 2000, 1995, 1990, 1951, 1945, 1935, 1930, 1920, 1909
3938 WARWICK BLVD	2006, 2000, 1995, 1990, 1975, 1970, 1966, 1961, 1956, 1951, 1945, 1940, 1935, 1930, 1925, 1920, 1909
3939 MCGEE	2006, 2000, 1990, 1985, 1980, 1975, 1970, 1966, 1961, 1956, 1951, 1935, 1930, 1925, 1920, 1909
3939 MCGEE ST	2006, 2000, 1995, 1961, 1951, 1945, 1940, 1935, 1930, 1925, 1920, 1909
3939 OAK	2006, 2000, 1995, 1990, 1985, 1980, 1975, 1970, 1966, 1961, 1956, 1940, 1925, 1909
3939 OAK ST	2006, 2000, 1995, 1990, 1985, 1951, 1945, 1935, 1930, 1920, 1909
3939 WARWICK	2006, 2000, 1990, 1985, 1980, 1975, 1970, 1966, 1961, 1956, 1951, 1945, 1940, 1935, 1930, 1925, 1920, 1909
3939 WARWICK BLVD	1995, 1909
3940 LOCUST	2006, 2000, 1995, 1990, 1985, 1980, 1975, 1970, 1966, 1961, 1956, 1951, 1925, 1920, 1909
3940 LOCUST ST	2006, 2000, 1995, 1990, 1945, 1940, 1935, 1930, 1920, 1909
3940 MCGEE	2006, 2000, 1995, 1990, 1985, 1980, 1975, 1970, 1966, 1961, 1956, 1951, 1935, 1930, 1925, 1920, 1909
3940 MCGEE ST	2006, 1995, 1961, 1951, 1945, 1940, 1935, 1930, 1925, 1920, 1909
3940 OAK	2006, 2000, 1995, 1990, 1985, 1980, 1975, 1970, 1966, 1961, 1956, 1940, 1925, 1909
3940 OAK ST	2006, 2000, 1995, 1990, 1951, 1945, 1935, 1930, 1920, 1909

Address Researched	Address Not Identified in Research Source
3940 WARWICK	2006, 2000, 1990, 1985, 1980, 1975, 1970, 1966, 1961, 1956, 1951, 1945, 1940, 1935, 1930, 1925, 1920, 1909
3940 WARWICK BLVD	1995, 1909
3941 MCGEE	2006, 2000, 1990, 1985, 1980, 1975, 1970, 1966, 1961, 1956, 1951, 1935, 1930, 1925, 1920, 1909
3941 MCGEE ST	2006, 2000, 1995, 1961, 1951, 1945, 1940, 1935, 1930, 1925, 1920, 1909
3941 WARWICK BLVD	2006, 2000, 1995, 1990, 1985, 1980, 1975, 1970, 1966, 1956, 1951, 1945, 1940, 1935, 1930, 1925, 1920, 1909
3942 OAK	2006, 2000, 1995, 1990, 1985, 1980, 1975, 1970, 1966, 1961, 1956, 1940, 1925, 1909
3942 OAK ST	2006, 2000, 1995, 1951, 1945, 1935, 1930, 1920, 1909
3943 OAK	2006, 2000, 1995, 1990, 1985, 1980, 1975, 1970, 1966, 1961, 1956, 1940, 1925, 1909
3943 OAK ST	2006, 2000, 1995, 1951, 1945, 1935, 1930, 1920, 1909
3944 MCGEE	2006, 2000, 1990, 1985, 1980, 1975, 1970, 1966, 1961, 1956, 1951, 1935, 1930, 1925, 1920, 1909
3944 MCGEE ST	2006, 1995, 1961, 1951, 1945, 1940, 1935, 1930, 1925, 1920, 1909
3944 OAK	2006, 2000, 1995, 1990, 1985, 1980, 1975, 1970, 1966, 1961, 1956, 1940, 1925, 1909
3944 OAK ST	2006, 2000, 1995, 1990, 1951, 1945, 1935, 1930, 1920, 1909
3945 MCGEE	2006, 2000, 1990, 1985, 1980, 1975, 1970, 1966, 1961, 1956, 1951, 1935, 1930, 1925, 1920, 1909
3945 MCGEE ST	2006, 2000, 1995, 1951, 1945, 1940, 1935, 1930, 1925, 1920, 1909
3947 MCGEE	2006, 2000, 1990, 1985, 1980, 1975, 1970, 1966, 1961, 1956, 1951, 1935, 1930, 1925, 1920, 1909
3947 MCGEE ST	2006, 2000, 1995, 1951, 1945, 1940, 1935, 1930, 1925, 1920, 1909
3948 MCGEE	2006, 2000, 1990, 1985, 1980, 1975, 1970, 1966, 1961, 1956, 1951, 1935, 1930, 1925, 1920, 1909
3948 MCGEE ST	1995, 1951, 1945, 1940, 1935, 1930, 1925, 1920, 1909
3948 OAK	2006, 2000, 1995, 1990, 1985, 1980, 1975, 1970, 1966, 1961, 1956, 1940, 1925, 1909
3948 OAK ST	2006, 2000, 1995, 1951, 1945, 1935, 1930, 1920, 1909
3949 MCGEE	2006, 2000, 1990, 1985, 1980, 1975, 1970, 1966, 1961, 1956, 1951, 1935, 1930, 1925, 1920, 1909
3949 MCGEE ST	2006, 2000, 1995, 1951, 1945, 1940, 1935, 1930, 1925, 1920, 1909
3949 OAK	2006, 2000, 1995, 1990, 1985, 1980, 1975, 1970, 1966, 1961, 1956, 1940, 1925, 1920, 1909
3949 OAK ST	2006, 2000, 1995, 1951, 1945, 1935, 1930, 1920, 1909
3949 WARWICK	2006, 2000, 1990, 1985, 1980, 1975, 1970, 1966, 1961, 1956, 1951, 1945, 1940, 1935, 1930, 1925, 1920, 1909
3949 WARWICK BLVD	2000, 1995, 1985, 1961, 1925, 1909

Address Researched	Address Not Identified in Research Source
3950 MCGEE	2006, 2000, 1990, 1985, 1980, 1975, 1970, 1966, 1961, 1956, 1951, 1935, 1930, 1925, 1920, 1909
3950 MCGEE ST	1995, 1951, 1945, 1940, 1935, 1930, 1925, 1920, 1909
3950 OAK	2006, 2000, 1995, 1990, 1985, 1980, 1975, 1970, 1966, 1961, 1956, 1940, 1925, 1909
3950 OAK ST	2006, 2000, 1995, 1990, 1951, 1945, 1935, 1930, 1920, 1909
3950 WARWICK	2006, 2000, 1990, 1985, 1980, 1975, 1970, 1966, 1961, 1956, 1951, 1945, 1940, 1935, 1930, 1925, 1920, 1909
3950 WARWICK BLVD	1995, 1909
3951 MCGEE	2006, 2000, 1990, 1985, 1980, 1975, 1970, 1966, 1961, 1956, 1951, 1935, 1930, 1925, 1920, 1909
3951 MCGEE ST	2006, 2000, 1995, 1951, 1945, 1940, 1935, 1930, 1925, 1920, 1909
3951 WARWICK BLVD	1995, 1985, 1920, 1909
3952 WARWICK	2006, 2000, 1990, 1985, 1980, 1975, 1970, 1966, 1961, 1956, 1951, 1945, 1940, 1935, 1930, 1925, 1920, 1909
3952 WARWICK BLVD	1995, 1980, 1909
3953 MCGEE	2006, 2000, 1990, 1985, 1980, 1975, 1970, 1966, 1961, 1956, 1951, 1935, 1930, 1925, 1920, 1909
3953 MCGEE ST	2006, 2000, 1995, 1951, 1945, 1940, 1935, 1930, 1925, 1920, 1909
3953 WARWICK	2006, 2000, 1990, 1985, 1980, 1975, 1970, 1966, 1961, 1956, 1951, 1945, 1940, 1935, 1930, 1925, 1920, 1909
3953 WARWICK BLVD	2000, 1995, 1980, 1961, 1956, 1951, 1945, 1940, 1935, 1930, 1925, 1920, 1909
3954 MCGEE	2006, 2000, 1995, 1990, 1985, 1980, 1975, 1970, 1966, 1961, 1956, 1951, 1935, 1930, 1925, 1920, 1909
3954 MCGEE ST	2006, 2000, 1995, 1990, 1985, 1980, 1975, 1970, 1951, 1945, 1940, 1935, 1930, 1925, 1920, 1909
3954 OAK	2006, 2000, 1995, 1990, 1985, 1980, 1975, 1970, 1966, 1961, 1956, 1940, 1925, 1909
3954 OAK ST	2006, 2000, 1995, 1990, 1951, 1945, 1935, 1930, 1920, 1909
3954 WARWICK	2006, 2000, 1990, 1985, 1980, 1975, 1970, 1966, 1961, 1956, 1951, 1945, 1940, 1935, 1930, 1925, 1920, 1909
3954 WARWICK BLVD	1995, 1909
3955 WARWICK	2006, 2000, 1990, 1985, 1980, 1975, 1970, 1966, 1961, 1956, 1951, 1945, 1940, 1935, 1930, 1925, 1920, 1909
3955 WARWICK BLVD	1995, 1920, 1909
3956 OAK	2006, 2000, 1995, 1990, 1985, 1980, 1975, 1970, 1966, 1961, 1956, 1940, 1925, 1909
3956 OAK ST	2006, 2000, 1995, 1990, 1985, 1951, 1945, 1935, 1930, 1920, 1909
3957 WARWICK	2006, 2000, 1990, 1985, 1980, 1975, 1970, 1966, 1961, 1956, 1951, 1945, 1940, 1935, 1930, 1925, 1920, 1909
3957 WARWICK BLVD	1995, 1970, 1966, 1961, 1956, 1951, 1945, 1940, 1935, 1930, 1925, 1920, 1909

Address Researched	Address Not Identified in Research Source
3958 WARWICK	2006, 2000, 1990, 1985, 1980, 1975, 1970, 1966, 1961, 1956, 1951, 1945, 1940, 1935, 1930, 1925, 1920, 1909
3958 WARWICK BLVD	1995, 1909
3959 WARWICK BLVD	2006, 2000, 1995, 1990, 1985, 1980, 1909
3962 WARWICK	2006, 2000, 1990, 1985, 1980, 1975, 1970, 1966, 1961, 1956, 1951, 1945, 1940, 1935, 1930, 1925, 1920, 1909
3964 WARWICK	2006, 2000, 1990, 1985, 1980, 1975, 1970, 1966, 1961, 1956, 1951, 1945, 1940, 1935, 1930, 1925, 1920, 1909
3964 WARWICK BLVD	1995, 1909
3966 WARWICK	2006, 2000, 1990, 1985, 1980, 1975, 1970, 1966, 1961, 1956, 1951, 1945, 1940, 1935, 1930, 1925, 1920, 1909
3966 WARWICK BLVD	1995, 1909

# Westport High

315 E. 39th Street Kansas City, MO 64111

Inquiry Number: 2870407.44 September 16, 2010

# **EDR Historical Topographic Map Report**



440 Wheelers Farms Road Milford, CT 06461 800.352.0050 www.edrnet.com

# **EDR Historical Topographic Map Report**

Environmental Data Resources, Inc.s (EDR) Historical Topographic Map Report is designed to assist professionals in evaluating potential liability on a target property resulting from past activities. EDRs Historical Topographic Map Report includes a search of a collection of public and private color historical topographic maps, dating back to the early 1900s.

*Thank you for your business.* Please contact EDR at 1-800-352-0050 with any questions or comments.

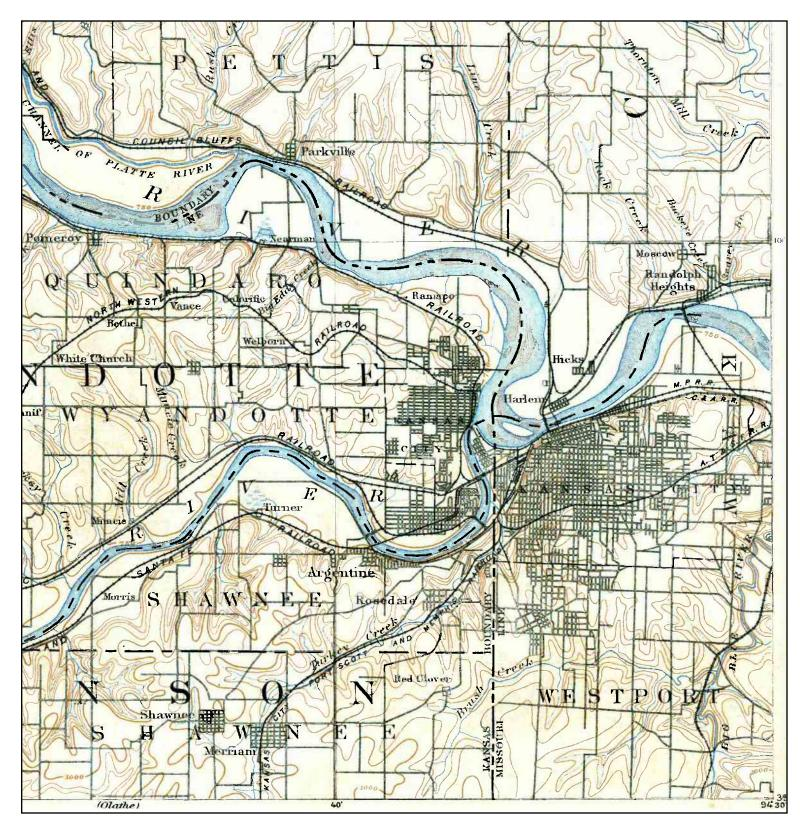
### **Disclaimer - Copyright and Trademark Notice**

This Report contains certain information obtained from a variety of public and other sources reasonably available to Environmental Data Resources, Inc. It cannot be concluded from this Report that coverage information for the target and surrounding properties does not exist from other sources. **NO WARRANTY EXPRESSED OR IMPLIED, IS MADE WHATSOEVER IN CONNECTION WITH THIS REPORT. ENVIRONMENTAL DATA RESOURCES, INC. SPECIFICALLY DISCLAIMS THE MAKING OF ANY SUCH WARRANTIES, INCLUDING WITHOUT LIMITATION, MERCHANTABILITY OR FITNESS FOR A PARTICULAR USE OR PURPOSE. ALL RISK IS ASSUMED BY THE USER. IN NO EVENT SHALL ENVIRONMENTAL DATA RESOURCES, INC. BE LIABLE TO ANYONE, WHETHER ARISING OUT OF ERRORS OR OMISSIONS, NEGLIGENCE, ACCIDENT OR ANY OTHER CAUSE, FOR ANY LOSS OF DAMAGE, INCLUDING, WITHOUT LIMITATION, SPECIAL, INCIDENTAL, CONSEQUENTIAL, OR EXEMPLARY DAMAGES. ANY LIABILITY ON THE PART OF ENVIRONMENTAL DATA RESOURCES, INC. IS STRICTLY LIMITED TO A REFUND OF THE AMOUNT PAID FOR THIS REPORT.** Purchaser accepts this Report AS IS. Any analyses, estimates, ratings, environmental risk levels or risk codes provided in this Report are provided for illustrative purposes only, and are not intended to provide, nor should they be interpreted as providing any facts regarding, or prediction or forecast of, any environmental risk for any property. Only a Phase I Environmental Site Assessment performed by an environmental professional can provide information regarding the environmental risk for any property. Additionally, the information provided in this Report is not to be construed as legal advice.

Copyright 2010 by Environmental Data Resources, Inc. All rights reserved. Reproduction in any media or format, in whole or in part, of any report or map of Environmental Data Resources, Inc., or its affiliates, is prohibited without prior written permission.

EDR and its logos (including Sanborn and Sanborn Map) are trademarks of Environmental Data Resources, Inc. or its affiliates. All other trademarks used herein are the property of their respective owners.

# **Historical Topographic Map**

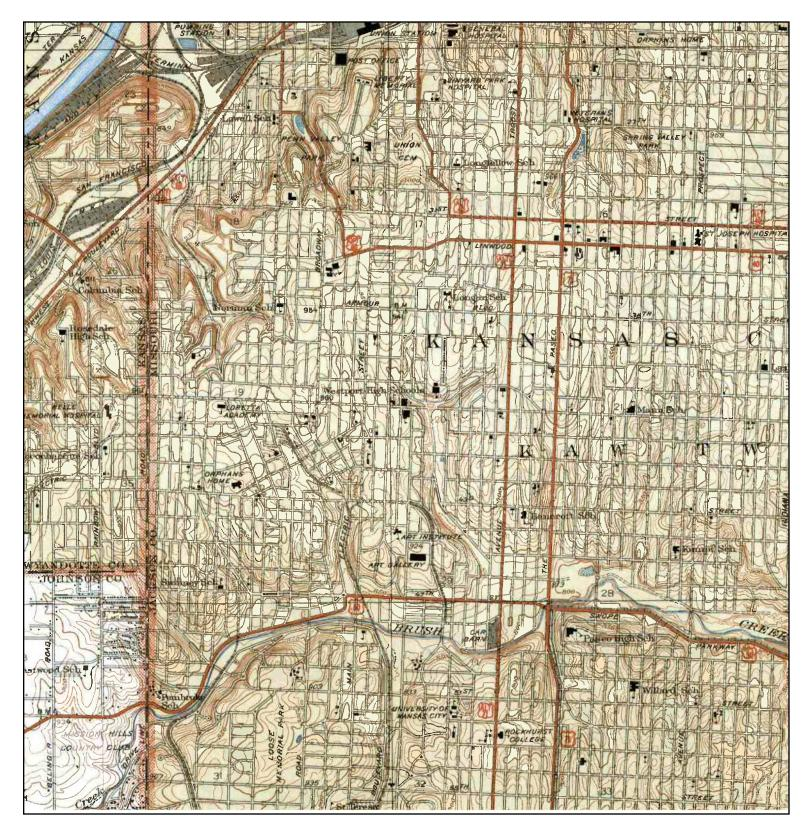


TARGET QUAD SITE NAME: Westport High CLIENT: Family ECS, Inc. Ν NAME: KANSAS CITY ADDRESS: 315 E. 39th Street CONTACT: Mike Dustman MAP YEAR: 1894 Kansas City, MO 64111 INQUIRY#: 2870407.44 LAT/LONG: 39.0555 / -94.5816 RESEARCH DATE: 09/16/2010 SERIES: 30

SCALE:

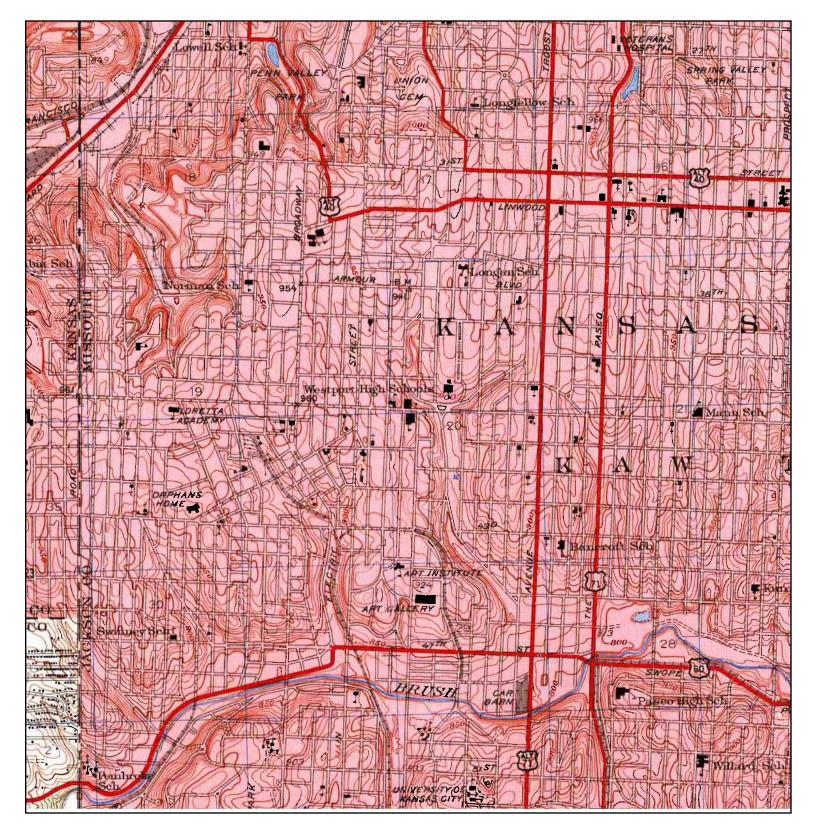
1:125000

# **Historical Topographic Map**



TARGET QUAD SITE NAME: Westport High CLIENT: Family ECS, Inc. Ν NAME: KANSAS CITY ADDRESS: 315 E. 39th Street CONTACT: Mike Dustman MAP YEAR: 1940 Kansas City, MO 64111 INQUIRY#: 2870407.44 LAT/LONG: 39.0555 / -94.5816 RESEARCH DATE: 09/16/2010 SERIES: 7.5 SCALE: 1:31680

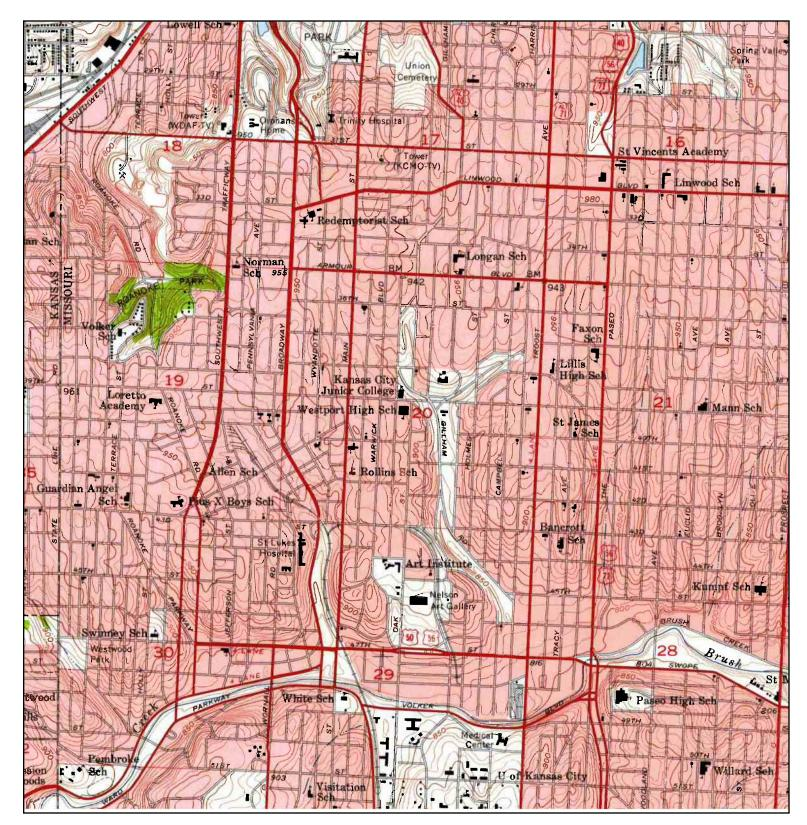
# **Historical Topographic Map**



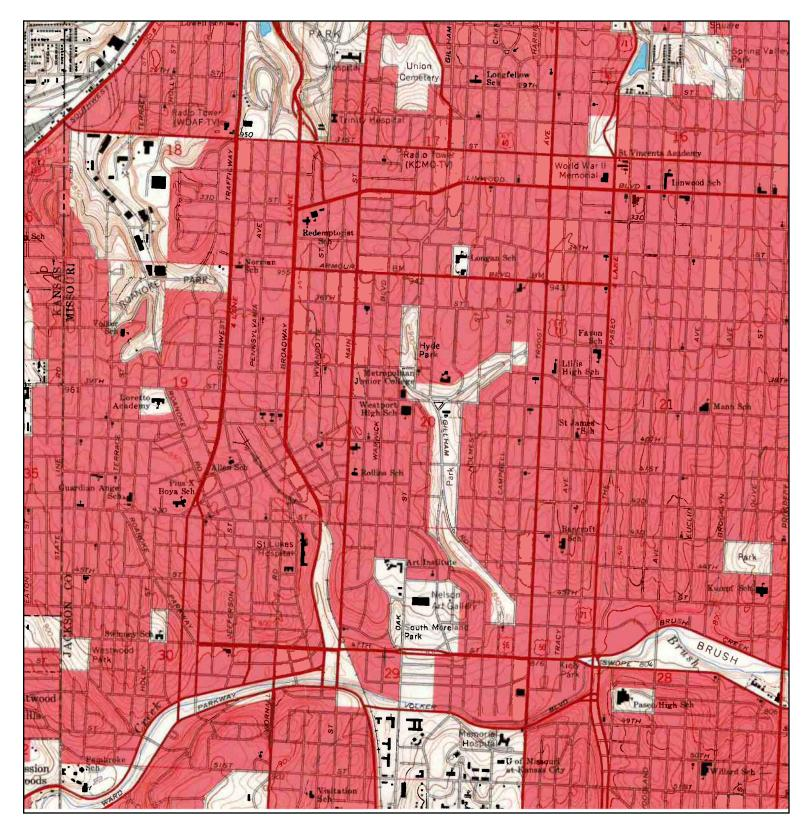
NAME: KANSAS CITY MAP YEAR: 1948

> SERIES: 7.5 SCALE: 1:25

7.5 1:25000 SITE NAME: Westport High ADDRESS: 315 E. 39th Street Kansas City, MO 64111 LAT/LONG: 39.0555 / -94.5816 CLIENT:Family ECS, Inc.CONTACT:Mike DustmanINQUIRY#:2870407.44RESEARCH DATE:09/16/2010

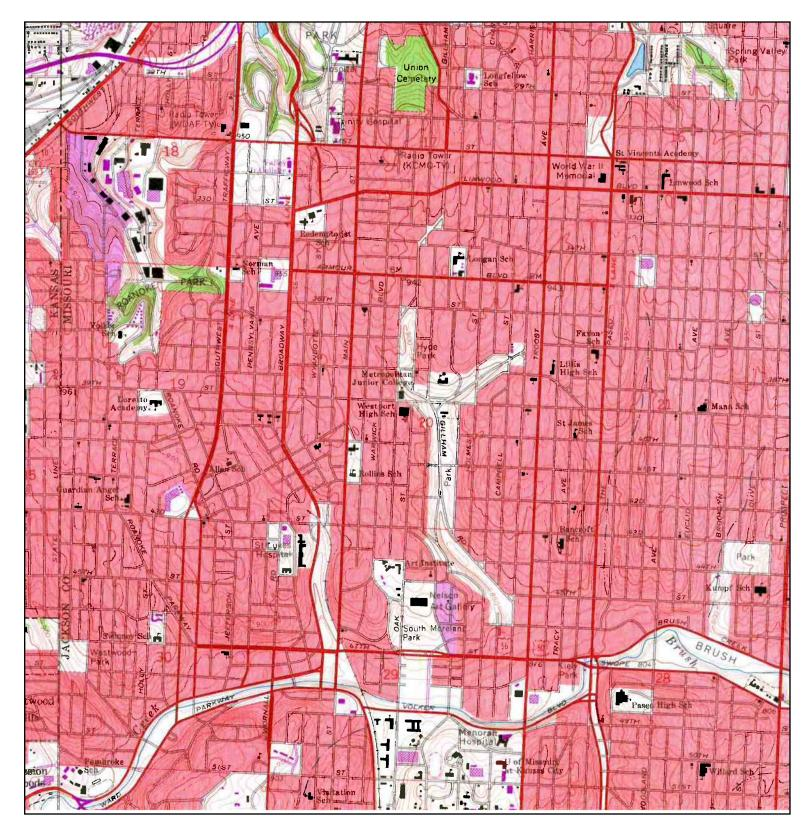


TARGET QUAD SITE NAME: Westport High CLIENT: Family ECS, Inc. Ν NAME: KANSAS CITY ADDRESS: 315 E. 39th Street CONTACT: Mike Dustman MAP YEAR: 1957 Kansas City, MO 64111 INQUIRY#: 2870407.44 LAT/LONG: 39.0555 / -94.5816 RESEARCH DATE: 09/16/2010 SERIES: 7.5 SCALE: 1:24000



TARGET QUAD SITE NAME: Westport High CLIENT: Ν NAME: KANSAS CITY ADDRESS: 315 E. 39th Street CONTACT: MAP YEAR: 1964 Kansas City, MO 64111 INQUIRY#: LAT/LONG: 39.0555 / -94.5816 SERIES: 7.5 SCALE: 1:24000

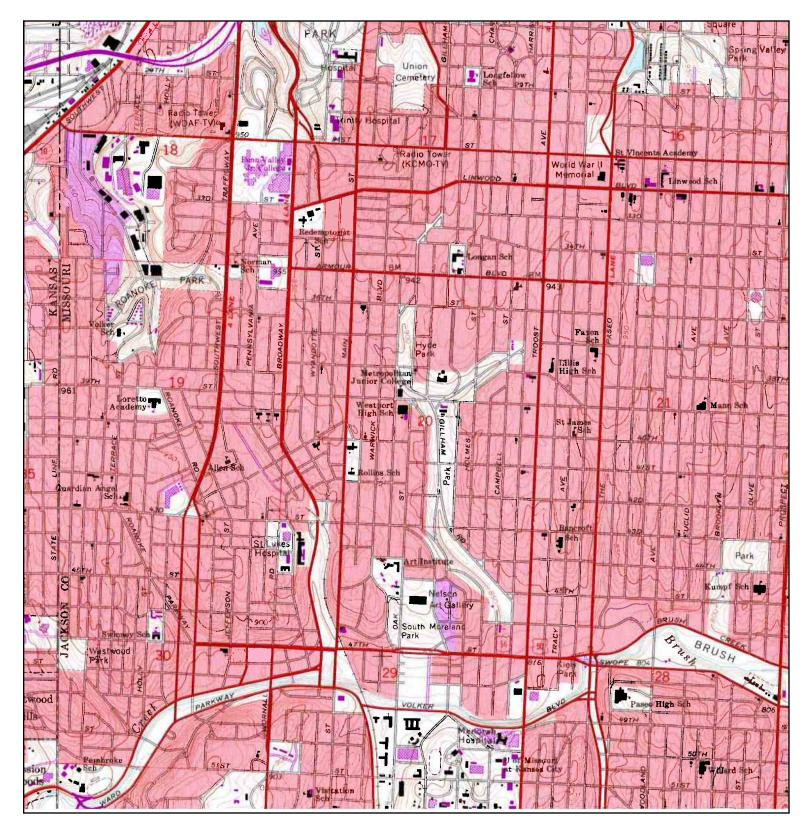
CLIENT: Family ECS, Inc. CONTACT: Mike Dustman INQUIRY#: 2870407.44 RESEARCH DATE: 09/16/2010



TARGET QUADNAME:KANSAS CITYMAP YEAR:1970PHOTOREVISED:1964SERIES:7.5SCALE:1:24000

Ν

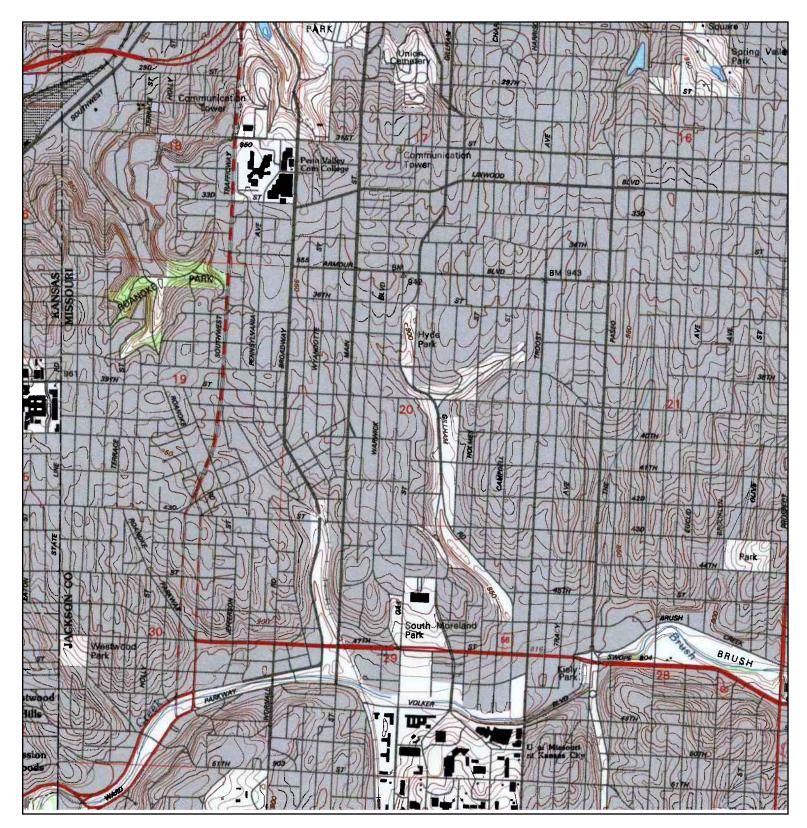
SITE NAME: Westport High ADDRESS: 315 E. 39th Street Kansas City, MO 64111 LAT/LONG: 39.0555 / -94.5816 CLIENT:Family ECS, Inc.CONTACT:Mike DustmanINQUIRY#:2870407.44RESEARCH DATE:09/16/2010



TARGET QUADNAME:KANSAS CITYMAP YEAR:1975PHOTOREVISED:1964SERIES:7.5SCALE:1:24000

Ν

SITE NAME: Westport High ADDRESS: 315 E. 39th Street Kansas City, MO 64111 LAT/LONG: 39.0555 / -94.5816 CLIENT: Family ECS, Inc. CONTACT: Mike Dustman INQUIRY#: 2870407.44 RESEARCH DATE: 09/16/2010

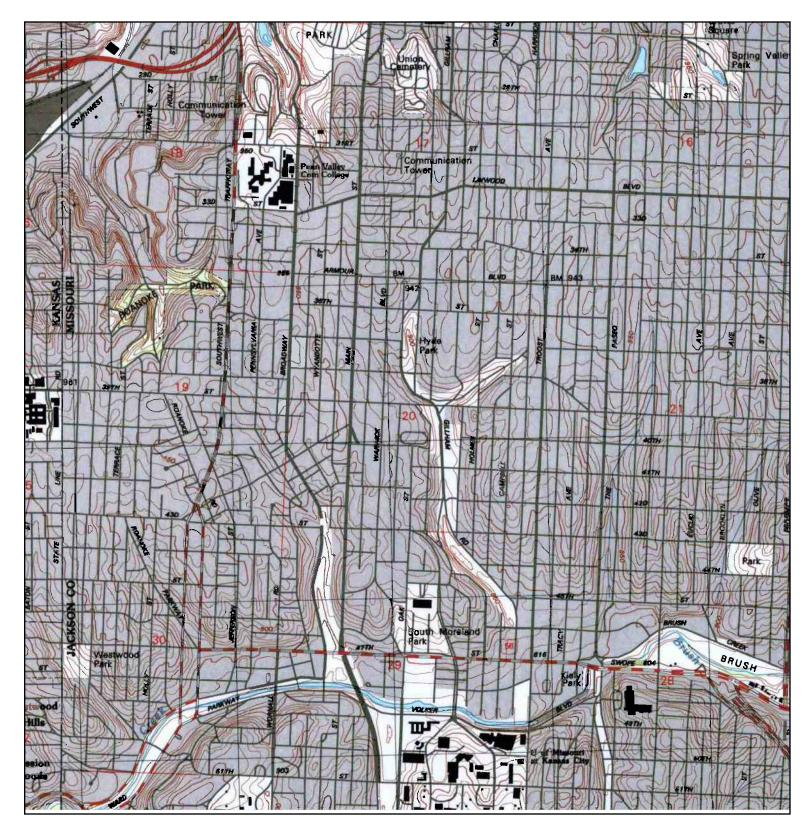


TARGET QUAD NAME: KANSAS CITY MAP YEAR: 1991

Ν

SERIES: 7.5 SCALE: 1:240

7.5 1:24000 SITE NAME: Westport High ADDRESS: 315 E. 39th Street Kansas City, MO 64111 LAT/LONG: 39.0555 / -94.5816 CLIENT:Family ECS, Inc.CONTACT:Mike DustmanINQUIRY#:2870407.44RESEARCH DATE:09/16/2010



TARGET QUAD NAME: KANSAS CITY MAP YEAR: 1996

Ν

SERIES: 7.5 SCALE: 1:240

7.5 1:24000 SITE NAME: Westport High ADDRESS: 315 E. 39th Street Kansas City, MO 64111 LAT/LONG: 39.0555 / -94.5816 CLIENT:Family ECS, Inc.CONTACT:Mike DustmanINQUIRY#:2870407.44RESEARCH DATE:09/16/2010

# Westport High

315 E. 39th Street Kansas City, MO 64111

Inquiry Number: 2870407.43 September 16, 2010

# **Certified Sanborn® Map Report**



440 Wheelers Farms Road Milford, CT 06461 800.352.0050 www.edrnet.com

# **Certified Sanborn® Map Report**

<b>Site Name:</b> Westport High 315 E. 39th Street Kansas City, MO 64111	<b>Client Name:</b> Family ECS, Inc. 600 East 8th St Kansas City, MO 64106	<b>EDR</b> <sup>®</sup> Environmental Data Resources Inc
EDR Inquiry # 2870407.43	Contact: Mike Dustman	

The complete Sanborn Library collection has been searched by EDR, and fire insurance maps covering the target property location provided by Family ECS, Inc. were identified for the years listed below. The certified Sanborn Library search results in this report can be authenticated by visiting www.edrnet.com/sanborn and entering the certification number. Only Environmental Data Resources Inc. (EDR) is authorized to grant rights for commercial reproduction of maps by Sanborn Library LLC, the copyright holder for the collection.

## Certified Sanborn Results:

Site Name:	Westport High
Address:	315 E. 39th Street
City, State, Zip:	Kansas City, MO 64111
Cross Street:	
P.O. #	NA
Project:	NA
Certification #	65CB-46F6-B65F

## Maps Provided:

1963 1951 1909



9/16/10

Sanborn® Library search results Certification # 65CB-46F6-B65F

The Sanborn Library includes more than 1.2 million Sanborn fire insurance maps, which track historical property usage in approximately 12,000 American cities and towns. Collections searched:

Library of Congress
 University Publications of America
 EDR Private Collection

The Sanborn Library LLC Since 1866™

## Limited Permission To Make Copies

Family ECS, Inc. (the client) is permitted to make up to THREE photocopies of this Sanborn Map transmittal and each fire insurance map accompanying this report solely for the limited use of its customer. No one other than the client is authorized to make copies. Upon request made directly to an EDR Account Executive, the client may be permitted to make a limited number of additional photocopies. This permission is conditioned upon compliance by the client, its customer and their agents with EDR's copyright policy; a copy of which is available upon request.

#### **Disclaimer - Copyright and Trademark notice**

This Report contains certain information obtained from a variety of public and other sources reasonably available to Environmental Data Resources, Inc. It cannot be concluded from this Report that coverage information for the target and surrounding properties does not exist from other sources. NO WARRANTY EXPRESSED OR IMPLIED, IS MADE WHATSOEVER IN CONNECTION WITH THIS REPORT. ENVIRONMENTAL DATA RESOURCES, INC. SPECIFICALLY DISCLAIMS THE MAKING OF ANY SUCH WARRANTIES, INCLUDING WITHOUT LIMITATION, MERCHANTABILITY OR FITNESS FOR A PARTICULAR USE OR PURPOSE. ALL RISK IS ASSUMED BY THE USER. IN NO EVENT SHALL ENVIRONMENTAL DATA RESOURCES, INC. BE LIABLE TO ANYONE, WHETHER ARISING OUT OF ERRORS OR OMISSIONS, NEGLIGENCE, ACCIDENT OR ANY OTHER CAUSE, FOR ANY LOSS OF DAMAGE, INCLUDING, WITHOUT LIMITATION, SPECIAL, INCIDENTAL CONSEQUENTIAL, OR EXEMPLARY DAMAGES. ANY LIABILITY ON THE PART OF ENVIRONMENTAL DATA RESOURCES, INC. IS STRICTLY LIMITED TO A REFUND OF THE AMOUNT PAID FOR THIS REPORT. Purchaser accepts this Report "AS IS". Any analyses, estimates, ratings, environmental risk levels or risk codes provided in this Report are provided for illustrative purposes only, and are not intended to provide, nor should they be interpreted as providing any facts regarding, or prediction or forecast of, any environmental risk for any property. Only a Phase I Environmental Site Assessment performed by an environmental professional can provide information regarding the environmental risk for any property. Additionally, the information provided in this Report is not to be construed as legal advice.

Copyright 2010 by Environmental Data Resources, Inc. All rights reserved. Reproduction in any media or format, in whole or in part, of any report or map of Environmental Data Resources, Inc., or its affiliates, is prohibited without prior written permission.

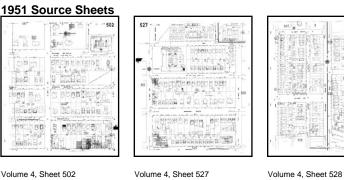
EDR and its logos (including Sanborn and Sanborn Map) are trademarks of Environmental Data Resources, Inc. or its affiliates. All other trademarks used herein are the property of their respective owners.

## Sanborn Sheet Thumbnails

This Certified Sanborn Map Report is based upon the following Sanborn Fire Insurance map sheets.




# **1963 Source Sheets** 527 502 11 西月 1 Volume 4, Sheet 502 Volume 4, Sheet 527 Volume 4, Sheet 528



Volume 4, Sheet 502

## **1909 Source Sheets**



Volume 4, Sheet 527



Volume 4, Sheet 528

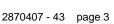
528

528

1

淵

Volume 4, Sheet 502





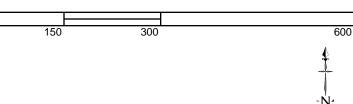
0 Feet

## Outlined areas indicate map sheets within the collection.



502 527 528





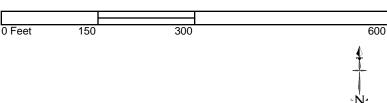


## Outlined areas indicate map sheets within the collection.





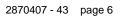








528



۰N

# **APPENDIX E**

# ENVIRONMENTAL LIEN AND TITLE INFORMATION (14 PAGES)

## WESTPORT HIGH

315 E. 39<sup>TH</sup> STREET KANSAS CITY, MO 64111

Inquiry Number: 2870407.47 SEPTEMBER 29, 2010

# The EDR Environmental LienSearch™ Report



EDR<sup>®</sup> Environmental Data Resources Inc

440 Wheelers Farms Road Milford, CT 06461 800.352.0050 www.edrnet.com

## EDR Environmental LienSearch™ Report

The EDR Environmental LienSearch Report provides results from a search of available current land title records for environmental cleanup liens and other activity and use limitations, such as engineering controls and institutional controls.

A network of professional, trained researchers, following established procedures, uses client supplied address information to:

- search for parcel information and/or legal description;
- search for ownership information;
- research official land title documents recorded at jurisdictional agencies such as recorders' offices, registries of deeds, county clerks' offices, etc.;
- access a copy of the deed;
- search for environmental encumbering instrument(s) associated with the deed;
- provide a copy of any environmental encumbrance(s) based upon a review of key words in the instrument(s) (title, parties involved, and description); and
- provide a copy of the deed or cite documents reviewed.

*Thank you for your business.* Please contact EDR at 1-800-352-0050 with any questions or comments.

#### **Disclaimer - Copyright and Trademark Notice**

This report was prepared for the use of Environmental Data Resources, Inc., and National Real Estate Information Services, exclusively. This report is neither a guarantee of title, a commitment to insure, or a policy of title insurance. **NO WARRANTY**, **EXPRESSED OR IMPLIED**, **IS MADE WHATSOEVER IN CONNECTION WTH THIS REPORT**. Environmental Data Resources, Inc. (EDR) and INSERT LIENSEARCH COMPANY NAME specifically disclaim the making of any such warranties, including without limitation, merchantability or fitness for a particular use or purpose. The information contained in this report is retrieved as it is recorded from the various agencies that make it available. The total liability is limited to the fee paid for this report.

Copyright 2010 by Environmental Data Resources, Inc. All rights reserved. Reproduction in any media or format, in whole or in part, of any report or map of Environmental Data Resources, Inc., or its affiliates, is prohibited without prior written permission.

EDR and its logos are trademarks of Environmental Data Resources, Inc. or its affiliates. All other trademarks used herein are the property of their respective owners.

## EDR Environmental LienSearch™ Report

## TARGET PROPERTY INFORMATION

### ADDRESS

WESTPORT H IGH 315 E. 39<sup>TH</sup> STREET KANSAS CITY, MO 64111

### RESEARCH SOURCE

Source 1: JACKSON COUNTY RECORDER OF DEEDS JACKSON COUNTY, MO

## PROPERTY INFORMATION

### Deed 1:

Type of Deed:	WARRANTY DEED
Title is vested in:	SCHOOL DISTRICT OF KANSAS CITY, MISSOURI, BUILDING CORPORATION
Deed Dated:	10/01/1990
Deed Recorded:	12/05/1990
Book: 2080	
Page: 881	

Legal Description: SEE ATTACHED DEED EXHIBIT

Legal Current Owner: SCHOOL DISTRICT OF KANSAS CITY, MISSOURI, BUILDING CORPORATION

Property Identifiers: 30-230-01-26-00-0-000

Comments: PER ABSTR: THE CURRENT LEGAL FOR THIS ADDRESS IS LISTED ON THE TAX PRINTOUT: WESTPORT PLAT LOT 3; WESTPORT PLAT WAS FILED 3/5/1992 IN BOOK 38 PAGE 75. THE LEGALS COMBINED FOR THE CURRENT PARCEL NUMBER ARE CIRCLED ON THE ATTACHED PAGES. THESE LEGALS WERE PULLED OUT OF THE TWO DEEDS LISTED ON THIS REPORT.

#### Deed 1:

Type of Deed:	WARRANTY DEED
Title is vested in:	SCHOOL DISTRICT OF KANSAS CITY, MISSOURI, BUILDING CORPORATION
Deed Dated:	06/01/1991
Deed Recorded:	06/17/1991
Book: 2134	
Page: 1000	
Legal Description:	SEE ATTACHED DEED EXHIBIT
Legal Description.	
Legal Current Owner	r: SCHOOL DISTRICT OF KANSAS CITY, MISSOURI, BUILDING CORPORATION

Property Identifiers: 30-230-01-26-00-00-000

# EDR Environmental LienSearch™ Report

ENVIRONMENTAL LIEN		
Environmental Lien:	Found	Not Found 🔀
If found:		
1 <sup>st</sup> Party:		
2 <sup>nd</sup> Party:		
Dated:		
Recorded:		
Book:		
Page:		
Docket:		
Volume:		
Instrument:		
Comments:		
Miscellaneous:		

## OTHER ACTIVITY AND USE LIMITATIONS (AULs)

Other AUL's:	Found	Not Found
If found:		
1 <sup>st</sup> Party:		
2 <sup>nd</sup> Party:		
Dated:		
Recorded:		
Book:		
Page:		
Docket:		
Volume:		
Instrument:		
Comments:		
Miscellaneous:		

Property Summary

	Jackson County Missouri
--	----------------------------

Home Other Property Data Help

Printable Version

Page 1 of 2

. . . . . .

Property Search > Search Results > Property Summary

Prope	rty A	ccount Si	цттагу		WI	<u>tere are my tax do</u>	<u>ilars going</u>
arcel Numb	per l	30-230-01-26-00-	0-00-000	Property Address	315 E 39TH ST ,	KANSAS CITY, MO 641	11
General In	formatic						
Property De	escription			WESTPORT PLA	T LOT 3		
Property Ca	ategory			Land and Impro			
Status				Active, Locally A	Assessed		_
Tax Code A	rea	<b>.</b>		001		<b>_</b>	
Property C		ristics	·			·	
Property Cla	ass					2010	
Parties							
Role		tName		Address			
Тахрауег			C BUILDING CORP			10 64106 UNITED STAT	
Owner	100	SCHOOL DIST-K	C BUILDING CORP	1211 MCGEE	ST, KANSAS CITY, M	40 64106 UNITED STAT	ES
Property V	alues						
value Type			Tax Year 2010	⊤ax Year 2009	Tax Year 2008	Tax Year 2007	Tax Ye 20
Market Valu	e Total		7,200,000	7,200,800	7,200,600	7,200,800	5,934,20
Taxable Val	lue Total		0	0	0	0	
Assessed V	alue Tota	1	2,304,256	2,304,256	2,304,256	2,304,256	1,898,94
EO7 School:			<u></u>				· · · ·
	e Amour	urrently due. Its are currently di	Je for this property.	If you believe this	is incorrect, please i	contact the Taxpayer Se	ervices Unit a
	n of Cur	rent Taxes		· · · · · · · · · · · · · · · · · · ·			Amou
*:							Ainou
District							
District Receipts					alled Amou	Int Due Tendere	
District Receipts Date		Rece	lpt No.	Amount App			d Chan
l <b>ecelpts</b> Date	3 10:54	Rece	lpt No.			633.68 633.60	
leceipts			288	63:	3.68		3 0.0

## Printable Version

**REMINDER:** Occasionally, the parcel number for a real estate parcel changes, due to a split, merger or re-blocking. In such a case, the new parcel number may not reflect tax delinquency or other tax history concerning the prior parcel number, and you will need to contact us to obtain that information.

ATTENTION: This website will close at 7:00 p.m. on December 31.

JOB . DUID 114744 DATE OF SEARCH: 9,24,10 CURRENT AS OF: 9,21,10 NOTES:
LAST DEED OF RECORD OR HOW PRESENT OWNERS OBTAINED TITLE
GRANTOR: The School District of Kansas City
Dissouri
GRANTEE: School District of Kansas City Missouri
Brilding Corporation
GRANTEE
DATED: 101 1, 90 RECORDED: 12, 5,90 VOLUME: 2080 PAGE 881
CONSIDERATION: 3
TOWNSHIP:BOROUGH:CITY:_Lansas City
BRIEF LEGAL DESCRIPTION: In 10.5 tort Plat
TAXES
ASSESSED VALUE: LAND: \$ BUILDING: \$
TOTAL: \$ PARCEL I.D. 8: 30-330-01-36 -0000000
TAX TYPE: YEAR: AMOUNT \$:
MORTGAGES OR SECURITY INSTRUMENTS SATISFIED PMM INFORMATION: NOTE: IF NO PURCHASE MONEY MORTGAGE LENDERS NAME:
IS LISTED BELOW SHOW SATISIFIED PUR- CHASE MONEY MORTGAGE INFORMATION. DATE MTGE. DATE RECORDED: SAT.:
HOW MANY TOTAL OPEN MORTGAGES/DEEDS OF TRUST FOUND?
BORROWER'S SIGNATURE:
DATED: // RECORDED: ////// VOLUME: PAGE:
AMQUNT: \$ 0/E7: YES NO IF YES, AMOUNT \$:
LAST ASSIGNED TO: ARECORDED: /
VOLUME: PAGE:
BORROWER'S SIGNATURE:
HOLDER:
DATED: RECORDED:/ / VOLUME: PAGE:
LAST ASSIGNED TO: U/E/: YESNO IF TES, AMOUNT: *
VOLUME: PAGE:
JUDGMENTS/LIENS
HOW MANY TOTAL OPEN JUDGMENTS/LIENS FOUND?:
TYPE OF LIEN: FILED:

4

	JOB DO10 114 DATE OF SEARCH: 9,24,10 CURRENT AS OF: 9,21,10 NOTES:
	LAST DEED OF RECORD OR HOW PRESENT OWNERS OBTAINED TITLE
	DEED [""] OTHER TYPE OF INSTRUMENT (DESCRIBE):
	SRANTOR: The School District of
	Vansus City Missouri
(	SRANTEE: School District of
-	Kansas City Missouri Building Corporation
×.,	MARITAL STATUS GRANTOR: GRANTEE:
(	DATED: (01 1 191 RECORDED: (01 17191 VOLUME: 2134 PAGE) 1000
(	CONSIDERATION: 3O
	rownship:BOROUGH:CITY:CARCASCAN
i	ARIEF LEGAL DESCRIPTION: In IL STREET PLAT
	TAXES
-	ASSESSED VALUE: LAND: \$ BUILDING: \$
	TOTAL: \$ PARCEL I.D. 8: 30-230-01-20-00000
	TAX TYPE: YEAR: AMOUNT \$:
	PAID [ UNPAID [ COMMENTS: FERR AMOUNT \$,
ī	MORTGAGES OR SECURITY INSTRUMENTS
Г	SATISFIED PMM INFORMATION:
	NOTE: IF NO PURCHASE MONEY MORTGAGE LENDERS NAME: IS LISTED BELOW SHOW SATISIFIED PUR- CHASE MONEY MORTGAGE INFORMATION. DATE MTGE. DATE
L -	RECORDED: SAT.:
ł	IOW MANY TOTAL OPEN MORTGAGES/DEEDS OF TRUST FOUND?:
£	BORROWER'S SIGNATURE:
	IOLDER:
£	DATED: PAGE: PAGE:
ļ	MOUNT: \$ 0/E7: YES NO IF YES, AMOUNT \$:
	AST ASSIGNED TO: RECORDED: /
\	/OLUME: PAGE:
-	
E	IORROWER'S SIGNATURE:
t	IOLDÉR:
Ľ	DATED:/ RECORDED:/ / VOLUME: PAGE:
	MOUNT: 8 0/E7: YES NO I IF YES, AMOUNT \$:
L	AST ASSIGNED TO:RECORDED:/
١	OLUME: PAGE:
2	UDGMENTS/LIENS
ł	IOW MANY TOTAL OPEN JUDGMENTS/LIENS FOUND?:
T	YPE OF LIEN: FILED:

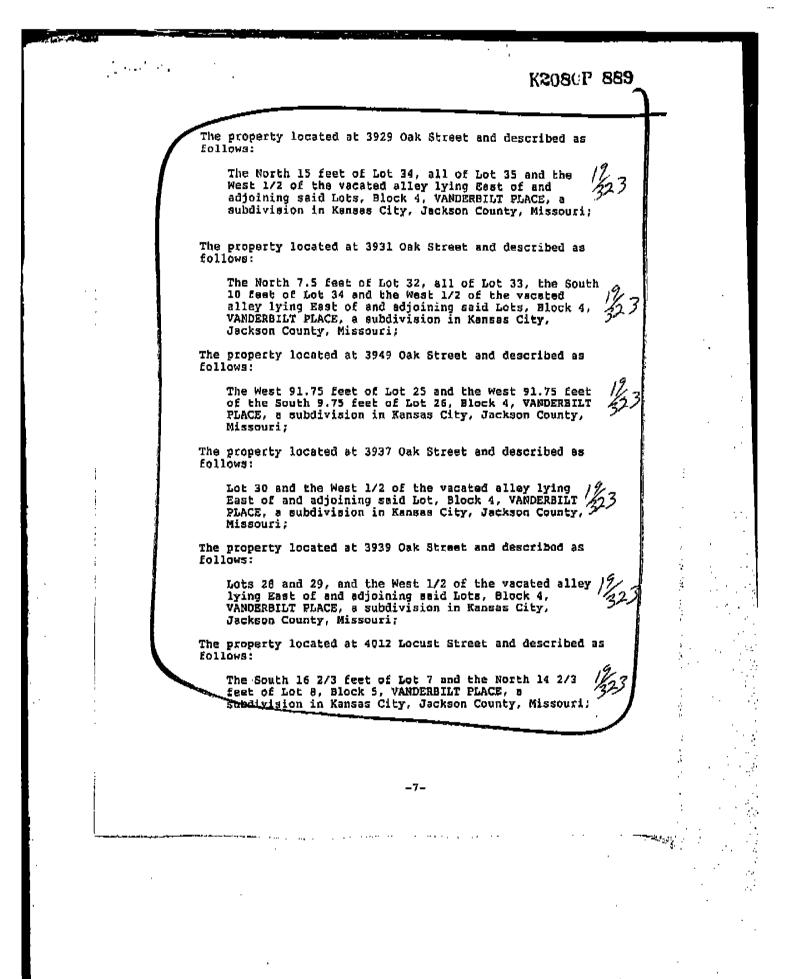
		•	
		K2080P 887	
	The property located at 3942 Oak Street and descri follows:	bed as	
	The South 35 feet of the North 40 feet of Lot Block 25, HYDE PARK, a subdivision in Kansas C Jackson County, Missouri;	11. × 44	
	The property located at 3944 Oak Street and descri follows:	bed as	
1	The South 10 fest of Lot 11 and the North 25 F Lot 12, Block 25, HYDE PARK, a subdivision in P City, Jackson County, Missouri;	eet of XY Kansas	
	The property located at 3950 Oak Street and descrip follows:	bed as	,
	The South 33 feet of the North 41 feet of Lot 3 Block 25, HYDE PARK, a subdivision in Kansas Ci Jackson County, Missouri,	13, 24 ity,	
х ;	The property located at 3954 Oak Street and describ follows:	bed as	
	The South 9 feet of Lot 13 and the North 24 fee Lot 14, Block 25, HYDE PARK, a subdivision in P City, Jackson County, Missouri;	et of 5/4 Canses 3/4	
	The property located at 3956 Oak Street and describ follows:	bed as	,
	The South 26 feet of Lot 14 and the North 7 fee the Lot 15, Block 25, HYDE PARK, a subdivision Kansas City, Jackson County, Missouri;	in 1	• .
	The property located at 4003 Oak Street and describ follows:	bed as	
	The North 14 feet of Lot 45 and the South 20 fe Lot 47, Block 5, VANDERBILT Place, a subdivisio Kansas City, Jackson County, Missouri;	n in 323	
	The property located at 314 East 40th Street and de follows:	coulded as	
	The East 33 feet of the West 56 feet of Lot 16 East 33 feet of the West 66 feet of the South 4 of Lot 15, Block 25, HYDE PARK, a subdivision 1 Kansas City, Jackson County, Missouri;	3 feet 4.0	
• •			
: 	-5-		
<u>لى مەركە يەركە ئەركە يەركە يەركە</u>	an a	an a	
		,	
		. '	

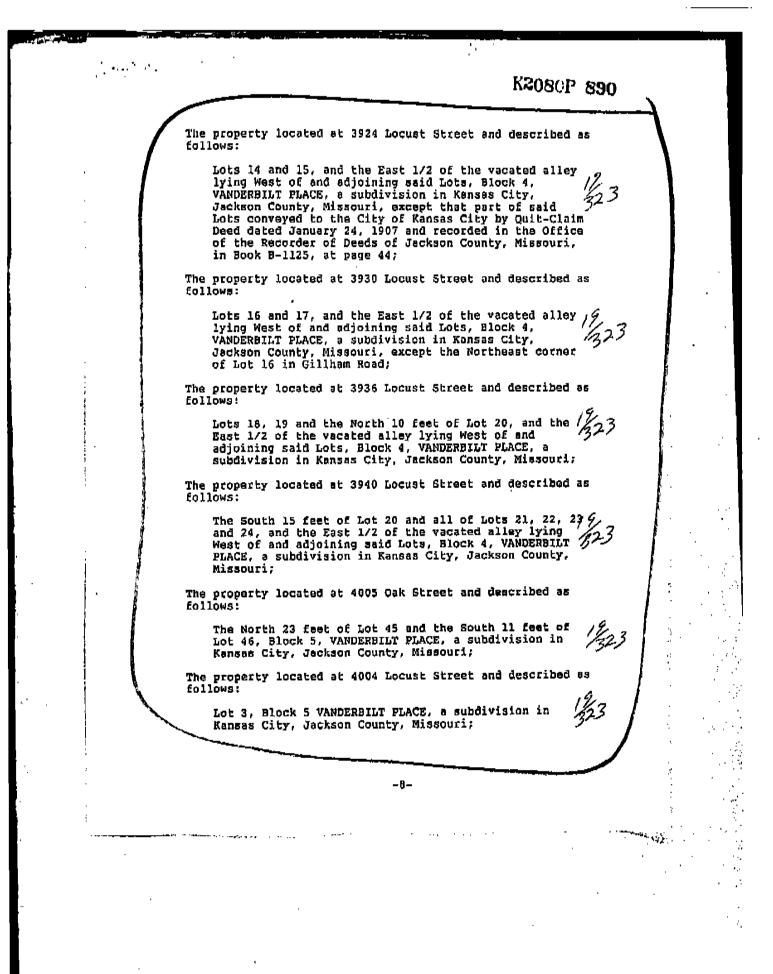
09/28/2010 22:16 FAX 9132399901 KC COURT RESEARCH → NRE

. . .

**2**007/030

	K2080P 888	
	The property located at 322 East 40th Street and described as	
	follows:	
	The East 36 feet of the South 43 feet of Lot 15 and 57,000 the East 36 feet of Lot 16, Block 25, Hyde PARK, a 50,000 subdivision in Kansas City, Jackson County, Missouri;	
۱.	The property located at 3915 Oak Street and described as follows:	
	The West 1/2 of the North 23 feet of Lot 40 and the West 1/2 of Lot 41, Block 4, VANDERBILT place, a $19$ , subdivision in Kanses City, Jackson County, Missouri; $323$	
1	The property located at 3917 Oak Street and described as follows:	
	The West 1/2 of the North 23 feet of Lot 38, the West 1/2 3 1/2 of Lot 39 and the West 1/2 of the South 2 feet of 1323 Lot 40, Block 4, VANDERBILT PLACE, a subdivision in Kansas City, Jackson County, Missouri;	
	The property located at 3921 Oak Street and described as follows:	
	The West 1/2 of Lots 36 and 37, and the West 1/2 of $\frac{19}{32}$ the South 2 feet of Lot 30, Block 4, VANDERBILT PLACE, $\frac{19}{32}$ a subdivision in Kansas City, Jackson County, Missouri;	
	The property located at 3914 Locust Street and described as follows:	
	The East 1/2 of Lots 39, 40 and 41, and the West 1/2 of the vacated alley lying East of and adjoining said Lots, Block 4, VANDERBILT PLACE, a subdivision in Kansas City, Jackson County, Missouri, except that part of said Lots heretofore deeded to the City of Kansas City for parkway use and except that part thereof in Locust Street;	
	The property located at 3922 Locust Street and described as follows:	
	The East 1/2 of Lots 36, 37 and 38, and the West 1/2 of the vacated alley lying East of and adjoining said Lots, Block 4, VANDERBILT PLACE, a subdivision in Kansas City, Jackson County, Missouri;	
!		
	-6-	
<u>.</u>	nandar an	

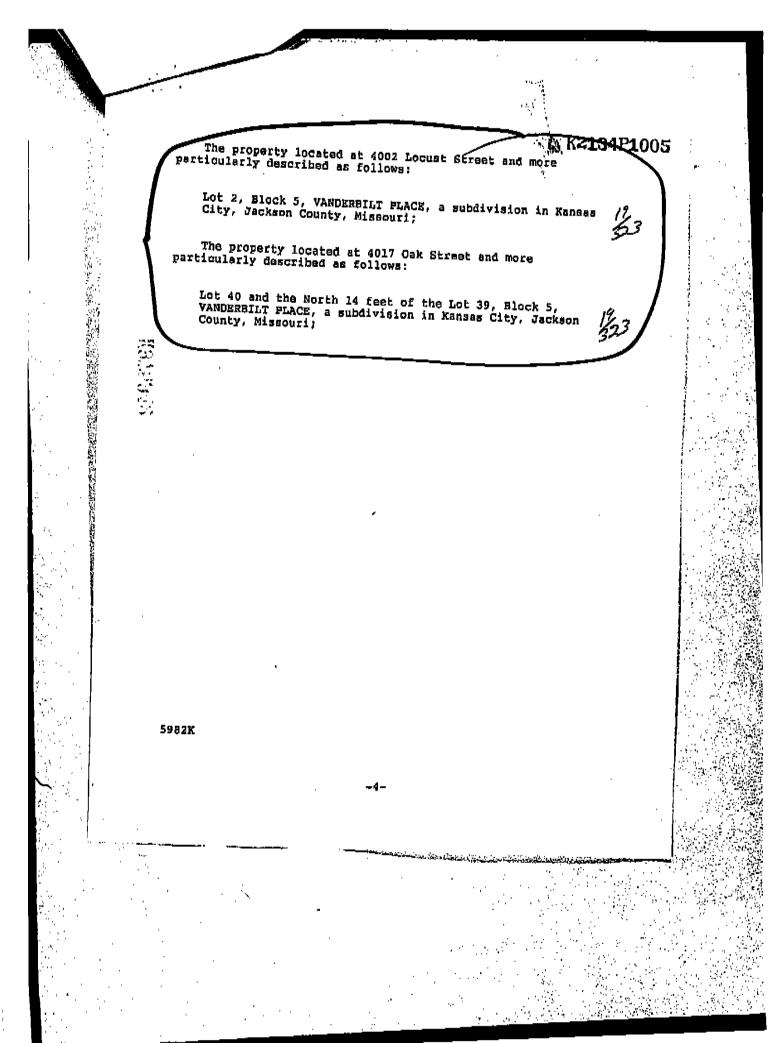




→ NRE 🖉 010/030 <u>\_</u>\_\_\_\_\_ K2080P 891 The property located at 4011 Oak Street and described as follows: The North 16 feet of Lot 42 and the South 18 feet of Lot 43, Block 5, VANDERBILT PLACE, a subdivision in Kansas City, Jackson County, Missouri; The property located at 4009 Oak Street and described as Follows: The North 7 feet of Lot 43, all of Lot 44 and the South 2 feet of Lot 43, Block 5, VANDERBILT PLACE, a subdivision in Kansas City, Jackson County, Missouri; The property located at 4015 Oak Street and described as follows: Lot 41 and the South 9 feet of Lot 42, Block 5, VANDERBILT PLACE, a subdivision in Kansas City, Jackson County, Missouri; The property located at 4000 Locust Street and described as Collows: 17/323 Lot 1, Block 5, VANDERBILT PLACE, a subdivision in Kansas City, Jackson County, Missouri; The property located at 4006 Locust Street and described as follows: Lots 4 and 5, Block 5, VANDERBILT PLACE, a subdivision 323 in Kansas City, Jackson County, Missouri; The property located at 4010 Locust Street and described as follows Lot 6 and the North 8 1/3 feet of Lot 7, Block 5, VANDERBILT PLACE, a subdivision in Kansas City, Jackson County, Missouri; The property located at 4016 Locust Street and described as follows: The South 10 1/3 feet of Lot 8 and all of Lot 9, Block 5, VANDERBILT PLACE, a subdivision in Kansas City, Jackson County, Missouri; The property located at 4018 Locust Street and described as follows: subdivision in Kansas City, Jackson County, Missouri; 323 -9-a sea compressione and ويبدر والجرور والمتكار للفار سنتم ويتؤفيه وترا 10 A

« K**213**4P1004 The property located at 320 East 40th Street and more particularly described as follows: The West 31.4 feet of the East 67.4 feet of the South 43 feet of Lot 15 and the West 31.4 feet of the East 67.4 feet of Lot 16, Block 25, HYDE PARK, a subdivision in Xansas いたかないのでのでも City, Jackson County, Missouriz The property located at 3933 Oak Street and more particularly described as follows: Lot 31, the South 17 1/2 feet of Lot 32 and the West 1/2 of the vacated alley lying East of and adjoining said Lots, Block 4, VANDERBILT PLACE, a subdivision in Kansas City, 423 Jackson County, Missouri; The property located at 3943 Oak Street and more particularly described as follows: The West 91.75 feet of the North 15.25 feet of Lot 26 and the West 91.75 feet of Lot 27, Block 4, VANDERBILT PLACE, a 523 subdivision in Kansas City, Jackson County, Missouri; The property located at 410 East 40th Street and more particularly described as follows: The East 39 feet of Lots 25, 26 and 27, and the West 1/2 of the vecsted alley lying East of and adjoining said Lots, Block 4, VANDERBILT PLACE, a subdivision in Kansas City, 1/233 Jackson County, Missouri; The property located at 4001 Oak Street and more particularly described as follows: The North 5 feet of Lot 47 and all of Lot 48, Block 5,  $\frac{19}{323}$  VANDERBILT PLACE, a subdivision in Kansas City, Jackson  $\frac{19}{323}$ County, Missouri; والمتحاصين والمتحدث والمتحد والمتحد والمتحد والمتحد والمتحد والمتحد والمتحد والمحافظ

KC COURT RESEARCH



# **APPENDIX F**

# PROPERTY TAX MAP REPORT (7 PAGES)

## Westport High

315 E. 39th Street Kansas City, MO 64111

Inquiry Number: 2870407.48 September 15, 2010

# The EDR Property Tax Map Report



440 Wheelers Farms Road Milford, CT 06461 800.352.0050 www.edrnet.com

## **EDR Property Tax Map Report**

Environmental Data Resources, Inc.'s EDR Property Tax Map Report is designed to assist environmental professionals in evaluating potential environmental conditions on a target property by understanding property boundaries and other characteristics. The report includes a search of available property tax maps, which include information on boundaries for the target property and neighboring properties, addresses, parcel identification numbers, as well as other data typically used in property location and identification.

*Thank you for your business.* Please contact EDR at 1-800-352-0050 with any questions or comments.

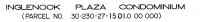
## **Disclaimer - Copyright and Trademark Notice**

This Report contains certain information obtained from a variety of public and other sources reasonably available to Environmental Data Resources, Inc. It cannot be concluded from this Report that coverage information for the target and surrounding properties does not exist from other sources. NO WARRANTY EXPRESSED OR IMPLIED, IS MADE WHATSOEVER IN CONNECTION WITH THIS REPORT. ENVIRONMENTAL DATA RESOURCES, INC. SPECIFICALLY DISCLAIMS THE MAKING OF ANY SUCH WARRANTIES, INCLUDING WITHOUT LIMITATION, MERCHANTABILITY OR FITNESS FOR A PARTICULAR USE OR PURPOSE. ALL RISK IS ASSUMED BY THE USER. IN NO EVENT SHALL ENVIRONMENTAL DATA RESOURCES, INC. BE LIABLE TO ANYONE, WHETHER ARISING OUT OF ERRORS OR OMISSIONS, NEGLIGENCE, ACCIDENT OR ANY OTHER CAUSE, FOR ANY LOSS OR DAMAGE, INCLUDING, WITHOUT LIMITATION, SPECIAL, INCIDENTAL, CONSEQUENTIAL, OR EXEMPLARY DAMAGES. ANY LIABILITY ON THE PART OF ENVIRONMENTAL DATA RESOURCES, INC. IS STRICTLY LIMITED TO A REFUND OF THE AMOUNT PAID FOR THIS REPORT. Purchaser accepts this Report "AS IS". Any analyses, estimates, ratings, environmental risk levels or risk codes provided in this Report are provided for illustrative purposes only, and are not intended to provide, nor should they be interpreted as providing any facts regarding, or prediction orforecast of, any environmental risk for any property. Only a Phase I Environmental Site Assessment performed by an environmental professional can provide information regarding the environmental risk for any property. Additionally, the information provided in this Report is not to be construed as legal advice.

Copyright 2008 by Environmental Data Resources, Inc. All rights reserved. Reproduction in any media or format, in whole or in part, of any report or map of Environmental Data Resources, Inc. or its affiliates is prohibited without prior written permission.

EDR and its logos (including Sanborn and Sanborn Map) are trademarks of Environmental Data Resources, Inc. or its affiliates. All other trademarks used herein are the property of their respective owners.







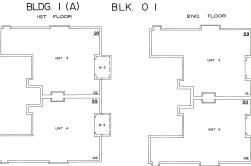
99

UNIT

P-8

P-7

[





SUBDIVISION INDEX INGLENCOK PLAZA CONDO. 8-BLDGE. 3-FLOORS 49-UNITE PB-35 PG-59 05-0719





(804.02) BLDG. 3 (C) IST. FLOOR

LINE S

LEGEND 

BLDG. 2 (B)

IST FLOOR







.48 Page 2



PREPARED UNDER DIRECTION OF JACKSON COUNTY, MISSOURI PROPERTY TAX DIVISION

EUGENE P CLEMANS, MANAGER, PROPERTY TAX DIVISION

DALE BAUMGARDNER, COUNTY EXECUTIVE





 QE
 PARCEL
 NI

 06
 RETIRED PARCEL
 NI

 1
 PARCEL
 MORINAL
 NI

 1
 PARCEL
 MORINAL
 NI

 1
 PARCEL
 MORINAL
 NI

 29
 SUBBY/SION
 LOT
 NI

 29
 SUBBY/SION
 LOT
 NI





BLOCK NR RIGHT OF WAY ROAD (ROW, UNA CEMETERY CHURCH SCHOOL SUBDIVISION INI

[··]

E

ाँ जन्म



8-9



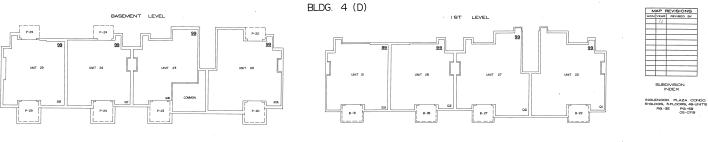








#### INGLENOOK PLAZA CONDOMINIUM (PARCEL NO. 30-230-27-15.01.0 00 000)





BASEMENT LEVEL EQUIP P-32

99

UNIT 35

<u>99</u>

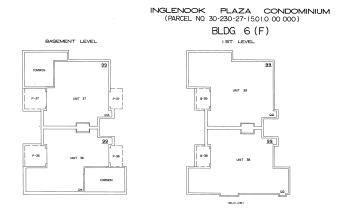




Γ

COPYRIGHT

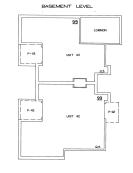








BLDG. 7 (G)



BASEMENT LEVEL

UNIT 48

COMMON

99

 OE
 PARCEL NI

 06
 RETIRED PARCEL NI

 06
 RETIRED PARCEL NI

 07
 PARCEL HOOK

 08
 PARCEL LOOK

 09
 SUBDIVISION LOT NI

 29
 SUBDIVISION LOT NI

 29
 PROPERTY LINE

P-46





COPYRIGHT





[\*3

-----

1 1 100

BLOCK NI RIGHT OF WAY ROAD (R.O.W. UNA CEMETERY CHURCH SCHOOL SUBDIVISION INC







ABBESSMENT MAP OF JACKSON COUNTY, MISSOURI DATE OF PHOTOGRAPHY 30 - 230 SUPPLEMENT SHEET NO.3

.48 Page 4





Γ









99 10 <u>99</u> .... 12 IST. FLOOR






CHEQUER8 CONDOMIN 3-BLDGS 29-UNITE P8-38 PG-29 02-0442



PREPARED UNDER DIRECTION OF JACKSON COUNTY, MISSOURI PROPERTY TAX DIVISION DALE BAUMGARDNER, COUNTY EXECUTIVE

EUGENE P CLEMANS, MANAGER, PROPERTY TAX DIVISION




<u>06</u> 06

29

F

LEGEND 

EXT BLOOK NI -R/W- RIGHT OF WAY -R/W- RIGHT OF WAY -ROAD IROW UNWALL -ROAD IROAD IROAD IROW UNWALL -ROAD IROM UNALL -ROAD IROAD IROW UNALL



Loos -

COPYRIGHT



.48 Page 5



L

# APPENDIX G

# ASTM TRANSACTION SCREEN QUESTIONNAIRE (6 PAGES)

Site	Location: Westport High School	Lan	d Ov	vne	r: Ka	ansas	s Cit	y So	cho	ol Di	strict						
DA	FE: October 17, 2010	How	/ Loi	ng (	Dwne	ed?											
PRO	DJECT NUMBER:	Prev	/ious	s La	and L	Jse?	Sch	ool									
SIT	E ADDRESS: 315 E. 39th Street	Previous Land Use? School KEY SITE MANAGER: Teresa Pacheco						;o									
Kar	Kansas City, Missouri 64111																
PRE	PREPARED BY: Keith Slider				OCCUPANT: Unoccupied Building												
CO	MPANY: Expert Environmental																
		0	wne	r	Oc	cupa	ints	0	bse	rved							
	QUESTION	Υ	N	U	Y	N	U	Y	N	U	COMMENTS						
1a	Is the property used for an industrial use?		x						x								
1b	Is any adjoining property used for an industrial use?		x						X								
2a	Did you observe evidence or do you have any prior knowledge that the property has had industrial use in the past?		x						x								
2b	Did you observe evidence or do you have any prior knowledge that the adjoining property has had industrial use in the past?			x					x								
3a	Is the property used as a gasoline station, motor repair facility, commercial printing facility, dry cleaners, photo developing laboratory, junkyard or landfill, or as a waste treatment, storage, disposal, processing, or recycling facility?(If applicable, identify which.)		x						x								
3b	Is the adjoining property used as a gasoline station, motor repair facility, commercial printing facility, dry cleaners, photo developing laboratory, junkyard or landfill, or as a waste treatment, storage, disposal, processing, or recycling facility?(If applicable, identify which.)		x						x								

		0	)wne	r	Oc	cupa	Ints	Ob	oser	rved	
	QUESTION	Y	Ν	U	Y	Ν	U	Y	Ν	U	COMMENTS
4a	Did you observe evidence or do you have any prior knowledge that the property has been used as a gasoline station, motor repair facility, commercial printing facility, dry cleaners, photo developing laboratory, junkyard or landfill, or as a waste treatment storage, disposal, processing, or recycling facility?(If applicable, identify which.)		x						x		
4b	Did you observe evidence or do you have any prior knowledge that the adjoining property has been used as a gasoline station, motor repair facility, commercial printing facility, dry cleaners, photo developing laboratory, junkyard or landfill, or as a waste treatment storage, disposal, processing, or recycling facility ?(If applicable, identify which.)			x				x			
5a	Are there currently any damaged or discarded automotive or industrial batteries, pesticides, paints or other chemicals in individual containers of > 5 gal (19 L) in volume or 50 gal (190 L) in the aggregate currently stored on or used at the property or at the facility?		x						x		
5b	Did you observe evidence or do you have any prior knowledge that there have been previously any damaged or discarded automotive or industrial batteries, pesticides, paints or other chemicals in individual containers of > 5 gal (19 L) in volume or 50 gal (190 L) in the aggregate, stored on or used at the property or at the facility?		x						x		

			)wne	r	Oc	cupa	nts	Ot	ser	ved		
	QUESTION	Y	Ν	U	Y	N	U	Y	Ν	U	COMMENTS	
	Are there currently any industrial drums (typically 55 gal(208 L)) or sacks of chemicals located on the property or at the facility?		x						x			
6b	Did you observe evidence or do you have any prior knowledge that there have been previously any industrial drums (typically 55 gal(208 L)) or sacks of chemicals located on the property or at the facility?	x						x			Quanities of cleaning supplies, water paints, glues, etc. incidental to school operations were present and observable on the subject property. Additionally, large quantities of chemicals used for school operations were present and observable.	
	Did you observe evidence or do you have any prior knowledge that fill dirt from a contaminated site has been brought onto the property?		x						x			
7b	Did you observe evidence or do you have any prior knowledge that fill dirt of unknown origin has been brought onto the property?		x						x			
8a	Are any pits, ponds, or lagoons currently in connection with waste treatment or waste disposal located on the property?	x						x			A retention pond on the subject property was observed.	
8b	Did you observe evidence or do you have any prior knowledge that there have been previously any pits, ponds or lagoons in connection with waste treatment or waste disposal located on the property?		x						x			
9a	Is any stained soil currently on the property?		х						х			
	Did you observe evidence or do you have any prior knowledge that there has been previously any stained soil on the property?		x						x			
10a	Are any registered or unregistered storage tanks (above or underground) currently located on the property?		x						x			
10b	Did you observe evidence or do you have any prior knowledge that there have been previously any registered or unregistered storage tanks (above or underground) on the property?		x						x			

		0	)wne	r	Oc	cupa	nts	Ok	oser	ved	
	QUESTION	Y	Ν	U	Υ	Ν	U	Y	Ν	U	COMMENTS
11a	Are there currently any vent pipes, fill pipes, or access ways indicating a fill pipe protruding from the ground on the property or adjacent to any structure on the property?		x						x		
	Did you observe evidence or do you have any prior knowledge that there have been previously any vent pipes, fill pipes, or access ways indicating a fill pipe protruding from the ground on the property or adjacent to any structure located on the property?		x						x		
12a	Are flooring , drains, or walls currently within the facility that are stained by substances other than water or are emitting foul odors?		x						x		
12b	Did you observe evidence or do you have any prior knowledge that there have been previously any flooring, drains, or walls within the facility that are stained by substances other than water or were emitting foul odors?		x						x		
13a	If the property is served by a private well or non-public water system, is there evidence or do you have prior knowledge of contaminants identified in the well or system that exceed guidelines applicable to the water system?		x						x		
	If the property is served by a private well or non-public water system, is there evidence or do you have prior knowledge that the well has been designated as contaminated by any government environmental/health agency?		x						x		
14	Does the owner or occupant of the property have any knowledge of environmental liens or governmental notification relating to past or recurrent violations of environmental laws with respect to the property or any facility located on the property?		x						x		
15a	Has the owner or occupant of the property been informed of the past existence of hazardous substances or petroleum products with respect to the property or any facility located on the property?		x						x		

		0	)wne	r	Oc	cupa	nts	Ok	oser	ved	
	QUESTION	Υ	Ν	U	Υ	Ν	U	Υ	Ν	U	COMMENTS
	Has the owner or occupant of the property been informed of the current existence of hazardous substances or petroleum products with respect to the property or any facility located on the property?		x					x			
	Has the owner or occupant of the property been informed of the past existence of environmental violations with respect to the property or any facility located on the property?		x					x			
	Has the owner or occupant of the property been informed of the current existence of environmental violations with respect to the property or any facility located on the property?		x						x		
	Does the owner or occupant of the property have any knowledge of any environmental site assessment of the property or facility that indicated the presence of hazardous substances or petroleum products on, or contamination of, the property or recommended further assessment of the property?		x						x		
17	Does the owner or occupant of the property know of any past, threatened, or pending lawsuits or administrative proceedings concerning a release or threatened release of any hazardous substance or petroleum products involving the property by any owner or occupant of the property?		x						x		
	Does the property discharge waste water on or adjacent to the property (other than storm water) into a storm water sewer system?		x						x		
	Does the property discharge waste water on or adjacent to the property (other than storm water) into a sanitary sewer system?		x						x		
19	Did you observe evidence or do you have any prior knowledge that any hazardous substances or petroleum products, unidentified waste materials, tires, automotive or industrial batteries, or any other waste materials have been dumped above grade, buried, and/or burned on the property?			x					x		

		C	wne	r	Oc	cupa	nts	Ot	oser	ved	
	QUESTION	Y	Ν	U	Y	N	U	Y	Ν	U	COMMENTS
20	Is there a transformer, capacitor, or any hydraulic										Elevators powered by hydraulic equipment exist on the
	equipment for which any records indicate the presence of			х					х		property.
	PCBs?										
	GOVERNMENT						AL :	sol	JRC	ES I	NQUIRY
21	Do any of the following Federal government record systems	list th	ne pro	oper	ty or	any			v		COMMENTO
	property within the circumference of the area noted below:								Y	Ν	COMMENTS
	National Priorities List – within 1.0 mile									х	
	CERCLIS List – within 0.5 mile									x	
	RCRA CORRACTS Facilities – within 1.0 mile									X	
	RCRA non-CORRACTS TSD Facilities – within 0.5 mile								X		
22	Do any of the following state record systems list the property circumference of the area noted below:	or a	ny pr	ope	rty w	ithin	the		Y		COMMENTS
	List maintained by state environmental agency of hazardous	wast	e sit	es ic	lentif	ied fo	or				
	investigation or remediation that is the state equivalent to Na	tiona	l Pri	oritie	es Lis	st – w	vithin			x	
	1.0 mile										
	List maintained by state environmental agency of sites identi	fied f	or in	vest	igatio	on or					
	remediation that is the state equivalent to CERCLIS List - wi	thin (	).5 m	nile						x	
	Leaking Underground Storage Tank (LUST) List - within 0.5	mile									
									x		
	Solid Waste/Landfill Facilities – within 0.5 mile									х	
23	Based upon a review of fire insurance maps or consultation							Υ	Ν	N/A	COMMENTS
	department serving the property, all as specified in the guide						ther				
	improvements on the property or on an adjoining property ide			th p	revio	us					
	industrial use or uses likely to lead to contamination of the pl	oper	ty?						х		
									,	7	with I Stepic 10/17/2010
Pre	pared by: Keith Slider	Sigr	natur	е &	Date	<b>:</b>					
	•	- 3-									

### **APPENDIX H**

SITE PHOTOGRAPHS (8 PAGES)

		Westport High School Building	
Direction:	Description:	This photograph shows the main entrance of the subject property.	Photo No. 1
South	Client: Photographer:	City of Kansas City Missouri Keith Slider	<b>Date</b> 10/05/2010
Direction:	Description:	This photograph shows vent pipe with HVAC vents in the background.	Photo No.
<b>Direction:</b> Southwest	Description: Client:	Image: Constraint of the sector of the se	Photo No. 2 Date

		Westport High School Building	
Direction:	Description:	This photograph shows the east entrance of the building with a chemical hazard placard on the wall.	Photo No. 3
East	Client:	City of Kansas City Missouri	Date
	Photographer:	Keith Slider	10/10/2010
	_ <b>_</b>	This photograph shows one of two athletic garages near	Photo No.
Direction:	Description:	the track field.	4
<b>Direction:</b> Northwest	Description: Client:		

	_	Westport High School Building	
Direction:	Description:	This photograph shows chemicals found in the mechanical room.	Photo No. 5
North	Client:	City of Kansas City Missouri	Date
	Photographer:	Keith Slider	10/05/2010
Dimention	Description:	This photograph shows 1 gallon paints in the mechanical room.	<b>Photo No.</b> 6
Direction:			0
North	Client:	City of Kansas City Missouri Keith Slider	<b>Date</b> 10/05/2010

DSIVE		INOIT IIIIIIIIIIIIIIIIIIIIIIIIIIIIIIIIII	
		10/05/2010	
Direction: De	escription:	This photograph shows water treatment chemicals used in the mechanical room.	<b>Photo No.</b> 7
Southeast Cli	lient:	City of Kansas City Missouri	<b>Date</b> 10/05/2010
Direction: De	escription:	This photograph shows chemical staining on the concrete floor in the mechanical room.	Photo No. 8
	lient: notographer:	City of Kansas City Keith Slider	<b>Date</b> 10/10/2010

		Westport High School Building	
Direction:	Description:	This photograph shows coal bin access in the mechanical room.	<b>Photo No.</b> 9
East	Client: Photographer:	City of Kansas City Missouri Keith Slider	<b>Date</b> 10/10/2010
Direction:	Description:	This photograph shows 2 <sup>nd</sup> floor hallway with lockers.	<b>Photo No.</b> 10
Direction.	<b>r</b>		
South	Client:	City of Kansas City Missouri	<b>Date</b> 10/10/2010

### Westport High School Building 09/22/2010 This photograph shows a box of Freon 22 and 4 gallons Photo No. **Direction: Description:** of antifreeze stored in the mechanical room. 11 Date Down **Client:** City of Kansas City Missouri 10/10/2010 **Photographer:** Keith Slider 09/21/2010 This photograph shows three gas cylinder tanks. Photo No. **Direction: Description:** 12 Northeast Date **Client:** City of Kansas City Missouri 10/10/2010 Keith Slider **Photographer:**

		Westport High School Building	
Direction:	Description:	This photograph shows manhole on the groundfloor of subject property.	Photo No. 13
	Client:	City of Kansas City Missouri	Date
	Photographer:		10/10/2010
		09/22/2010	
Direction:	Description:	09/22/2010 This photograph shows water tank in the mechanical room of the subject property.	<b>Photo No.</b> 14

Westport High School Building					
Direction:	Description:	This photograph shows the Chemistry Prep Room on the 2 <sup>nd</sup> Floor with chemicals in the background.	<b>Photo No.</b> 15		
North	Client:	City of Kansas City Missouri	<b>Date</b> 10/10/2010		
	Photographer:	Keith Slider			
Direction:	Description:	This photograph shows the Chemistry Prep Room on the $2^{nd}$ Floor with chemicals in the background.	<b>Photo No.</b> 16		
		City of Kansas City Missouri	Date		
	Photographer:	Keith Slider	10/10/2010		

### **APPENDIX I**

WEB SOIL SURVEY (15 PAGES)



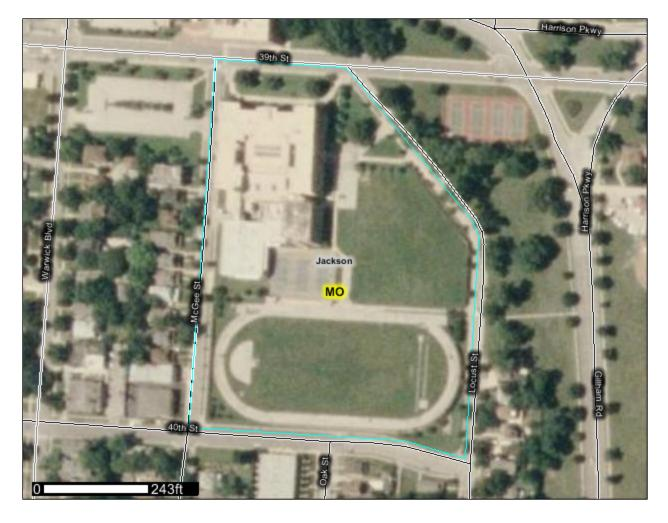
United States Department of Agriculture



Natural Resources Conservation Service A product of the National Cooperative Soil Survey, a joint effort of the United States Department of Agriculture and other Federal agencies, State agencies including the Agricultural Experiment Stations, and local participants

# Custom Soil Resource Report for Jackson County, Missouri

**Westport High** 



## Preface

Soil surveys contain information that affects land use planning in survey areas. They highlight soil limitations that affect various land uses and provide information about the properties of the soils in the survey areas. Soil surveys are designed for many different users, including farmers, ranchers, foresters, agronomists, urban planners, community officials, engineers, developers, builders, and home buyers. Also, conservationists, teachers, students, and specialists in recreation, waste disposal, and pollution control can use the surveys to help them understand, protect, or enhance the environment.

Various land use regulations of Federal, State, and local governments may impose special restrictions on land use or land treatment. Soil surveys identify soil properties that are used in making various land use or land treatment decisions. The information is intended to help the land users identify and reduce the effects of soil limitations on various land uses. The landowner or user is responsible for identifying and complying with existing laws and regulations.

Although soil survey information can be used for general farm, local, and wider area planning, onsite investigation is needed to supplement this information in some cases. Examples include soil quality assessments (http://soils.usda.gov/sqi/) and certain conservation and engineering applications. For more detailed information, contact your local USDA Service Center (http://offices.sc.egov.usda.gov/locator/app? agency=nrcs) or your NRCS State Soil Scientist (http://soils.usda.gov/contact/ state\_offices/).

Great differences in soil properties can occur within short distances. Some soils are seasonally wet or subject to flooding. Some are too unstable to be used as a foundation for buildings or roads. Clayey or wet soils are poorly suited to use as septic tank absorption fields. A high water table makes a soil poorly suited to basements or underground installations.

The National Cooperative Soil Survey is a joint effort of the United States Department of Agriculture and other Federal agencies, State agencies including the Agricultural Experiment Stations, and local agencies. The Natural Resources Conservation Service (NRCS) has leadership for the Federal part of the National Cooperative Soil Survey.

Information about soils is updated periodically. Updated information is available through the NRCS Soil Data Mart Web site or the NRCS Web Soil Survey. The Soil Data Mart is the data storage site for the official soil survey information.

The U.S. Department of Agriculture (USDA) prohibits discrimination in all its programs and activities on the basis of race, color, national origin, age, disability, and where applicable, sex, marital status, familial status, parental status, religion, sexual orientation, genetic information, political beliefs, reprisal, or because all or a part of an individual's income is derived from any public assistance program. (Not all prohibited bases apply to all programs.) Persons with disabilities who require alternative means for communication of program information (Braille, large print, audiotape, etc.) should contact USDA's TARGET Center at (202) 720-2600 (voice and TDD). To file a complaint of discrimination, write to USDA, Director, Office of Civil Rights, 1400 Independence Avenue, S.W., Washington, D.C. 20250-9410 or call (800) 795-3272 (voice) or (202) 720-6382 (TDD). USDA is an equal opportunity provider and employer.

# Contents

Preface	2
How Soil Surveys Are Made	5
Soil Map	
Soil Map	
Legend	
Map Unit Legend	10
Map Unit Descriptions	
Jackson County, Missouri	12
10137—Sibley-Urban land complex, 5 to 9 percent slopes	12
60025—Urban land-Harvester complex, 2 to 9 percent slopes	13
References	14

## **How Soil Surveys Are Made**

Soil surveys are made to provide information about the soils and miscellaneous areas in a specific area. They include a description of the soils and miscellaneous areas and their location on the landscape and tables that show soil properties and limitations affecting various uses. Soil scientists observed the steepness, length, and shape of the slopes; the general pattern of drainage; the kinds of crops and native plants; and the kinds of bedrock. They observed and described many soil profiles. A soil profile is the sequence of natural layers, or horizons, in a soil. The profile extends from the surface down into the unconsolidated material in which the soil formed or from the surface down to bedrock. The unconsolidated material is devoid of roots and other living organisms and has not been changed by other biological activity.

Currently, soils are mapped according to the boundaries of major land resource areas (MLRAs). MLRAs are geographically associated land resource units that share common characteristics related to physiography, geology, climate, water resources, soils, biological resources, and land uses (USDA, 2006). Soil survey areas typically consist of parts of one or more MLRA.

The soils and miscellaneous areas in a survey area occur in an orderly pattern that is related to the geology, landforms, relief, climate, and natural vegetation of the area. Each kind of soil and miscellaneous area is associated with a particular kind of landform or with a segment of the landform. By observing the soils and miscellaneous areas in the survey area and relating their position to specific segments of the landform, a soil scientist develops a concept, or model, of how they were formed. Thus, during mapping, this model enables the soil scientist to predict with a considerable degree of accuracy the kind of soil or miscellaneous area at a specific location on the landscape.

Commonly, individual soils on the landscape merge into one another as their characteristics gradually change. To construct an accurate soil map, however, soil scientists must determine the boundaries between the soils. They can observe only a limited number of soil profiles. Nevertheless, these observations, supplemented by an understanding of the soil-vegetation-landscape relationship, are sufficient to verify predictions of the kinds of soil in an area and to determine the boundaries.

Soil scientists recorded the characteristics of the soil profiles that they studied. They noted soil color, texture, size and shape of soil aggregates, kind and amount of rock fragments, distribution of plant roots, reaction, and other features that enable them to identify soils. After describing the soils in the survey area and determining their properties, the soil scientists assigned the soils to taxonomic classes (units). Taxonomic classes are concepts. Each taxonomic class has a set of soil characteristics with precisely defined limits. The classes are used as a basis for comparison to classify soils systematically. Soil taxonomy, the system of taxonomic classification used in the United States, is based mainly on the kind and character of soil properties and the arrangement of horizons within the profile. After the soil scientists classified and named the soils in the survey area, they compared the

individual soils with similar soils in the same taxonomic class in other areas so that they could confirm data and assemble additional data based on experience and research.

The objective of soil mapping is not to delineate pure map unit components; the objective is to separate the landscape into landforms or landform segments that have similar use and management requirements. Each map unit is defined by a unique combination of soil components and/or miscellaneous areas in predictable proportions. Some components may be highly contrasting to the other components of the map unit. The presence of minor components in a map unit in no way diminishes the usefulness or accuracy of the data. The delineation of such landforms and landform segments on the map provides sufficient information for the development of resource plans. If intensive use of small areas is planned, onsite investigation is needed to define and locate the soils and miscellaneous areas.

Soil scientists make many field observations in the process of producing a soil map. The frequency of observation is dependent upon several factors, including scale of mapping, intensity of mapping, design of map units, complexity of the landscape, and experience of the soil scientist. Observations are made to test and refine the soillandscape model and predictions and to verify the classification of the soils at specific locations. Once the soil-landscape model is refined, a significantly smaller number of measurements of individual soil properties are made and recorded. These measurements may include field measurements, such as those for color, depth to bedrock, and texture, and laboratory measurements, such as those for content of sand, silt, clay, salt, and other components. Properties of each soil typically vary from one point to another across the landscape.

Observations for map unit components are aggregated to develop ranges of characteristics for the components. The aggregated values are presented. Direct measurements do not exist for every property presented for every map unit component. Values for some properties are estimated from combinations of other properties.

While a soil survey is in progress, samples of some of the soils in the area generally are collected for laboratory analyses and for engineering tests. Soil scientists interpret the data from these analyses and tests as well as the field-observed characteristics and the soil properties to determine the expected behavior of the soils under different uses. Interpretations for all of the soils are field tested through observation of the soils in different uses and under different levels of management. Some interpretations are modified to fit local conditions, and some new interpretations are developed to meet local needs. Data are assembled from other sources, such as research information, production records, and field experience of specialists. For example, data on crop yields under defined levels of management are assembled from farm records and from field or plot experiments on the same kinds of soil.

Predictions about soil behavior are based not only on soil properties but also on such variables as climate and biological activity. Soil conditions are predictable over long periods of time, but they are not predictable from year to year. For example, soil scientists can predict with a fairly high degree of accuracy that a given soil will have a high water table within certain depths in most years, but they cannot predict that a high water table will always be at a specific level in the soil on a specific date.

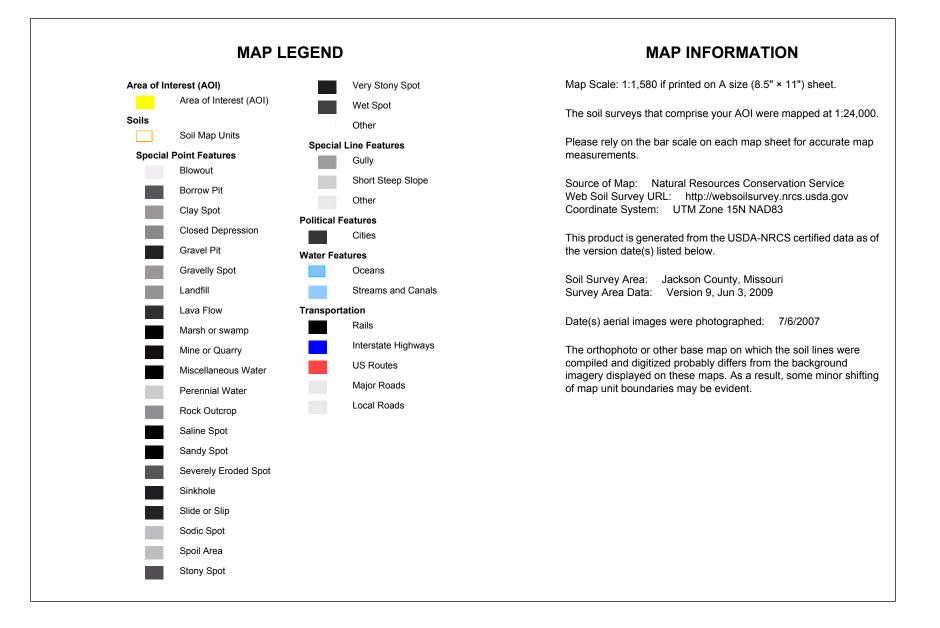
After soil scientists located and identified the significant natural bodies of soil in the survey area, they drew the boundaries of these bodies on aerial photographs and identified each as a specific map unit. Aerial photographs show trees, buildings, fields, roads, and rivers, all of which help in locating boundaries accurately.

# Soil Map

The soil map section includes the soil map for the defined area of interest, a list of soil map units on the map and extent of each map unit, and cartographic symbols displayed on the map. Also presented are various metadata about data used to produce the map, and a description of each soil map unit.

#### Custom Soil Resource Report Soil Map





### **Map Unit Legend**

Jackson County, Missouri (MO095)					
Map Unit Symbol	Map Unit Name	Acres in AOI	Percent of AOI		
10137	Sibley-Urban land complex, 5 to 9 percent slopes	1.3	11.4%		
60025	Urban land-Harvester complex, 2 to 9 percent slopes	9.8	88.6%		
Totals for Area of Interest		11.1	100.0%		

### Map Unit Descriptions

The map units delineated on the detailed soil maps in a soil survey represent the soils or miscellaneous areas in the survey area. The map unit descriptions, along with the maps, can be used to determine the composition and properties of a unit.

A map unit delineation on a soil map represents an area dominated by one or more major kinds of soil or miscellaneous areas. A map unit is identified and named according to the taxonomic classification of the dominant soils. Within a taxonomic class there are precisely defined limits for the properties of the soils. On the landscape, however, the soils are natural phenomena, and they have the characteristic variability of all natural phenomena. Thus, the range of some observed properties may extend beyond the limits defined for a taxonomic class. Areas of soils of a single taxonomic classes. Consequently, every map unit is made up of the soils or miscellaneous areas for which it is named and some minor components that belong to taxonomic classes other than those of the major soils.

Most minor soils have properties similar to those of the dominant soil or soils in the map unit, and thus they do not affect use and management. These are called noncontrasting, or similar, components. They may or may not be mentioned in a particular map unit description. Other minor components, however, have properties and behavioral characteristics divergent enough to affect use or to require different management. These are called contrasting, or dissimilar, components. They generally are in small areas and could not be mapped separately because of the scale used. Some small areas of strongly contrasting soils or miscellaneous areas are identified by a special symbol on the maps. If included in the database for a given area, the contrasting minor components are identified in the map unit descriptions along with some characteristics of each. A few areas of minor components may not have been observed, and consequently they are not mentioned in the descriptions, especially where the pattern was so complex that it was impractical to make enough observations to identify all the soils and miscellaneous areas on the landscape.

The presence of minor components in a map unit in no way diminishes the usefulness or accuracy of the data. The objective of mapping is not to delineate pure taxonomic classes but rather to separate the landscape into landforms or landform segments that have similar use and management requirements. The delineation of such segments on the map provides sufficient information for the development of resource plans. If intensive use of small areas is planned, however, onsite investigation is needed to define and locate the soils and miscellaneous areas.

An identifying symbol precedes the map unit name in the map unit descriptions. Each description includes general facts about the unit and gives important soil properties and qualities.

Soils that have profiles that are almost alike make up a *soil series*. Except for differences in texture of the surface layer, all the soils of a series have major horizons that are similar in composition, thickness, and arrangement.

Soils of one series can differ in texture of the surface layer, slope, stoniness, salinity, degree of erosion, and other characteristics that affect their use. On the basis of such differences, a soil series is divided into *soil phases*. Most of the areas shown on the detailed soil maps are phases of soil series. The name of a soil phase commonly indicates a feature that affects use or management. For example, Alpha silt loam, 0 to 2 percent slopes, is a phase of the Alpha series.

Some map units are made up of two or more major soils or miscellaneous areas. These map units are complexes, associations, or undifferentiated groups.

A *complex* consists of two or more soils or miscellaneous areas in such an intricate pattern or in such small areas that they cannot be shown separately on the maps. The pattern and proportion of the soils or miscellaneous areas are somewhat similar in all areas. Alpha-Beta complex, 0 to 6 percent slopes, is an example.

An association is made up of two or more geographically associated soils or miscellaneous areas that are shown as one unit on the maps. Because of present or anticipated uses of the map units in the survey area, it was not considered practical or necessary to map the soils or miscellaneous areas separately. The pattern and relative proportion of the soils or miscellaneous areas are somewhat similar. Alpha-Beta association, 0 to 2 percent slopes, is an example.

An *undifferentiated group* is made up of two or more soils or miscellaneous areas that could be mapped individually but are mapped as one unit because similar interpretations can be made for use and management. The pattern and proportion of the soils or miscellaneous areas in a mapped area are not uniform. An area can be made up of only one of the major soils or miscellaneous areas, or it can be made up of all of them. Alpha and Beta soils, 0 to 2 percent slopes, is an example.

Some surveys include *miscellaneous areas*. Such areas have little or no soil material and support little or no vegetation. Rock outcrop is an example.

### Jackson County, Missouri

#### 10137—Sibley-Urban land complex, 5 to 9 percent slopes

#### **Map Unit Setting**

*Mean annual precipitation:* 33 to 41 inches *Mean annual air temperature:* 50 to 55 degrees F *Frost-free period:* 177 to 220 days

#### **Map Unit Composition**

Sibley and similar soils: 60 percent Urban land: 35 percent

#### **Description of Sibley**

#### Setting

Landform: Ridges Landform position (two-dimensional): Summit Landform position (three-dimensional): Crest Down-slope shape: Convex Across-slope shape: Convex Parent material: Loess

#### **Properties and qualities**

Slope: 5 to 9 percent
Depth to restrictive feature: More than 80 inches
Drainage class: Well drained
Capacity of the most limiting layer to transmit water (Ksat): Moderately high (0.20 to 0.57 in/hr)
Depth to water table: More than 80 inches
Frequency of flooding: None
Frequency of ponding: None
Maximum salinity: Nonsaline (0.0 to 2.0 mmhos/cm)
Available water capacity: High (about 12.0 inches)

#### Interpretive groups

Land capability (nonirrigated): 3e Other vegetative classification: Grass/Prairie (Herbaceous Vegetation)

#### **Typical profile**

0 to 26 inches: Silt loam 26 to 65 inches: Silty clay loam 65 to 80 inches: Silt loam

#### **Description of Urban Land**

#### Setting

Landform: Ridges Landform position (two-dimensional): Summit Landform position (three-dimensional): Crest

#### 60025—Urban land-Harvester complex, 2 to 9 percent slopes

#### Map Unit Setting

Mean annual precipitation: 37 to 47 inches Mean annual air temperature: 52 to 57 degrees F Frost-free period: 184 to 228 days

#### Map Unit Composition

*Urban land:* 50 percent *Harvester and similar soils:* 40 percent

#### **Description of Urban Land**

Interpretive groups Land capability (nonirrigated): 8s

#### **Description of Harvester**

#### Setting

Landform: Interfluves, hillslopes Landform position (two-dimensional): Summit, shoulder Landform position (three-dimensional): Interfluve, side slope Down-slope shape: Linear, convex Across-slope shape: Linear, convex Parent material: Loess

#### **Properties and qualities**

Slope: 2 to 9 percent
Depth to restrictive feature: More than 80 inches
Drainage class: Moderately well drained
Capacity of the most limiting layer to transmit water (Ksat): Moderately high (0.20 to 0.57 in/hr)
Depth to water table: About 30 to 36 inches
Frequency of flooding: None
Frequency of ponding: None
Maximum salinity: Nonsaline (0.0 to 2.0 mmhos/cm)
Available water capacity: Moderate (about 8.7 inches)

#### Interpretive groups

Land capability (nonirrigated): 3e Other vegetative classification: Trees/Timber (Woody Vegetation)

#### **Typical profile**

0 to 7 inches: Silt loam 7 to 31 inches: Silty clay loam 31 to 80 inches: Clay loam

## References

American Association of State Highway and Transportation Officials (AASHTO). 2004. Standard specifications for transportation materials and methods of sampling and testing. 24th edition.

American Society for Testing and Materials (ASTM). 2005. Standard classification of soils for engineering purposes. ASTM Standard D2487-00.

Cowardin, L.M., V. Carter, F.C. Golet, and E.T. LaRoe. 1979. Classification of wetlands and deep-water habitats of the United States. U.S. Fish and Wildlife Service FWS/OBS-79/31.

Federal Register. July 13, 1994. Changes in hydric soils of the United States.

Federal Register. September 18, 2002. Hydric soils of the United States.

Hurt, G.W., and L.M. Vasilas, editors. Version 6.0, 2006. Field indicators of hydric soils in the United States.

National Research Council. 1995. Wetlands: Characteristics and boundaries.

Soil Survey Division Staff. 1993. Soil survey manual. Soil Conservation Service. U.S. Department of Agriculture Handbook 18. http://soils.usda.gov/

Soil Survey Staff. 1999. Soil taxonomy: A basic system of soil classification for making and interpreting soil surveys. 2nd edition. Natural Resources Conservation Service, U.S. Department of Agriculture Handbook 436. http://soils.usda.gov/

Soil Survey Staff. 2006. Keys to soil taxonomy. 10th edition. U.S. Department of Agriculture, Natural Resources Conservation Service. http://soils.usda.gov/

Tiner, R.W., Jr. 1985. Wetlands of Delaware. U.S. Fish and Wildlife Service and Delaware Department of Natural Resources and Environmental Control, Wetlands Section.

United States Army Corps of Engineers, Environmental Laboratory. 1987. Corps of Engineers wetlands delineation manual. Waterways Experiment Station Technical Report Y-87-1.

United States Department of Agriculture, Natural Resources Conservation Service. National forestry manual. http://soils.usda.gov/

United States Department of Agriculture, Natural Resources Conservation Service. National range and pasture handbook. http://www.glti.nrcs.usda.gov/

United States Department of Agriculture, Natural Resources Conservation Service. National soil survey handbook, title 430-VI. http://soils.usda.gov/

United States Department of Agriculture, Natural Resources Conservation Service. 2006. Land resource regions and major land resource areas of the United States, the Caribbean, and the Pacific Basin. U.S. Department of Agriculture Handbook 296. http://soils.usda.gov/ United States Department of Agriculture, Soil Conservation Service. 1961. Land capability classification. U.S. Department of Agriculture Handbook 210.