

November 23, 2009

Mr. Roy Crossland START Project Officer U.S. Environmental Protection Agency, Region 7 901 North 5<sup>th</sup> Street Kansas City, Kansas 66101

Subject:

Phase I Targeted Brownfields Assessment

Recovery-West High Complex, 1810 and 1829 Madison Avenue, Kansas City, Missouri

U.S. EPA Region 7, START 3, Contract No. EP-S7-06-01, Task Order No. 0163

Task Monitor, Ron King, EPA Site Assessment Team Leader

Dear Mr. Crossland:

Tetra Tech EM Inc. is submitting the attached Phase I Targeted Brownfields Assessment (TBA) report for the Recovery-West High School Complex, also known as the Switzer School Complex, located at 1810 and 1829 Madison Avenue in Kansas City, Missouri. This TBA was completed in accordance with industry standard practice for Phase I Environmental Site Assessments.

If you have any questions or comments regarding this submittal, please call Jeffrey Mitchell at (816) 412-1773.

Sincerely,

Jeffrey Mitchell

Jeffing Mitchell

START Project Manager

Ted Faile, PG, CHMM START Program Manager

Enclosure

# PHASE I TARGETED BROWNFIELDS ASSESSMENT

# RECOVERY-WEST HIGH COMPLEX 1810 AND 1829 MADISON AVENUE, KANSAS CITY, MISSOURI

# SUPERFUND TECHNICAL ASSESSMENT AND RESPONSE TEAM (START) 3 CONTRACT NO. EP-S7-06-01, TASK ORDER NO. 0163

# Prepared For:

U.S. Environmental Protection Agency Region 7 901 North 5<sup>th</sup> Street Kansas City, Kansas 66101

November 23, 2009

Prepared By:

Tetra Tech EM Inc. 415 Oak Street Kansas City, Missouri 64106 (816) 412-1741

# **CONTENTS**

| Secti | <u>on</u> |   | <b>Page</b> |
|-------|-----------|---|-------------|
| EXE   | CUTIVE    | E SUMMARY   | iii         |
| 1.0   | INTE      | RODUCTION   | 1           |
|       | 1.1       | PURPOSE   | 1           |
|       | 1.2       | SCOPE OF WORK   | 2           |
|       | 1.3       | SIGNIFICANT ASSUMPTIONS   |             |
|       | 1.4       | DEVIATIONS  |             |
|       | 1.5       | LIMITATIONS AND EXCEPTIONS                                      | 3           |
|       | 1.6       | SPECIAL TERMS AND CONDITIONS                                    | 3           |
|       | 1.7       | STATEMENT OF USER RELIANCE                                      | 4           |
| 2.0   | SITE      | DESCRIPTION   | 5           |
|       | 2.1       | SUBJECT PROPERTY LOCATION AND LEGAL DESCRIPTION                 |             |
|       | 2.2       | SITE AND VICINITY GENERAL CHARACTERISTICS                       |             |
|       | 2.3       | CURRENT AND PAST USES OF THE SUBJECT PROPERTY                   | 6           |
|       | 2.4       | DESCRIPTIONS OF STRUCTURES, ROADS, OTHER IMPROVEMENTS           |             |
|       |           | ON THE SITE   | 6           |
|       | 2.5       | CURRENT AND PAST USES OF ADJOINING/SURROUNDING                  |             |
|       |           | PROPERTIES  | 6           |
|       | 2.6       | GEOLOGIC, HYDROGEOLOGIC, HYDROLOGIC, AND TOPOGRAPHIC CONDITIONS | 7           |
| 3.0   | USEI      | R-PROVIDED INFORMATION  | 9           |
|       | 3.1       | SUMMARY OF TITLE INFORMATION                                    | 9           |
|       | 3.2       | ENVIRONMENTAL LIENS OR ACTIVITY AND USE LIMITATIONS             | 9           |
|       | 3.3       | SPECIALIZED KNOWLEDGE   | 9           |
|       | 3.4       | OWNER, SUBJECT PROPERTY MANAGER, AND OCCUPANT                   |             |
|       |           | INFORMATION   | 9           |
|       | 3.5       | REASON FOR PERFORMING PHASE I ESA                               | 9           |
| 4.0   | SITE      | RECONNAISSANCE  | 10          |
|       | 4.1       | METHODOLOGY AND LIMITING CONDITIONS                             | 10          |
|       | 4.2       | GENERAL SITE SETTING  |             |
|       | 4.3       | SPECIFIC RECONNAISSANCE ITEMS                                   | 12          |
|       | 4.4       | VICINITY RECONNAISSANCE   | 16          |
| 5.0   | INTE      | ERVIEWS   | 17          |
|       | 5.1       | INTERVIEW WITH OWNER  |             |
|       | 5.2       | INTERVIEW WITH KEY SITE MANAGER                                 |             |
|       | 5.3       | INTERVIEW WITH CURRENT OCCUPANTS                                |             |
|       | 5.4       | INTERVIEW WITH PAST SUBJECT PROPERTY OWNERS/OCCUPANTS           |             |
|       | 5.5       | INTERVIEW WITH OCCUPANTS OF NEIGHBORING PROPERTIES              |             |
|       | 5.6       | INTERVIEW WITH LOCAL GOVERNMENT OFFICIALS                       | 18          |

# **CONTENTS**

| Sect       | <u>tion</u>  | <u>Page</u> |
|------------|--|-------------|
| 6.0        | RECORDS REVIEW                                       | 19          |
|            | <ul> <li>6.1 ENVIRONMENTAL RECORDS SOURCES</li></ul> | 23          |
| 7.0        | FINDINGS   | 27          |
| 8.0        | OPINIONS   | 28          |
| 9.0        | CONCLUSION AND RECOMMENDATIONS                       | 29          |
| 10.0       | CERTIFICATION STATEMENT                              | 30          |
| 11.0       | REFERENCES   | 31          |
|            | APPENDICES   |             |
| Apr        | <u>pendix</u>  |             |
| A          | FIGURES  |             |
| В          | PREVIOUS ENVIRONMENTAL REPORT                        |             |
| C          | HISTORICAL USE DOCUMENTATION                         |             |
| D          | ASSESSOR AND ENVIRONMENTAL PROFESSIONAL RESUME       |             |
| E          | SITE PHOTOGRAPH                                      |             |
| F          | INTERVIEW DOCUMENTATION                              |             |
| G          | EDR RADIUS MAP WITH GEOCHECK® REPORT                 |             |
|            | TABLES   |             |
| <u>Tab</u> | <u>ole</u>   | <u>Page</u> |
| 1          | SITES NOT POSING RECS TO THE SUBJECT PROPERTY        | 20          |
| 2          | SUMMARY OF AERIAL PHOTOGRAPHS                        | 24          |
| 3          | SUMMARY OF HISTORICAL TOPOGRAPHIC MAPS               | 25          |
|            |  |             |

#### **EXECUTIVE SUMMARY**

The Tetra Tech EM Inc. (Tetra Tech) Region 7 Superfund Technical Assessment and Response Team (START) was tasked by the U.S. Environmental Protection Agency (EPA) Region 7 Superfund Division to conduct a Phase I Targeted Brownfields Assessment (TBA) on the Recovery-West High Complex and Annex (former West High School and West High Annex) located at 1810 and 1829 Madison Avenue (aka, 1936 Summit), in Kansas City, Jackson County, Missouri (subject property). The City of Kansas City, Missouri, Department of City Planning and Development applied for the EPA Brownfields grant for the subject property under the name "West High Complex / Switzer School." START generally conducted this TBA in accordance with the *Standard Practice for Environmental Site Assessments: Phase I ESA Process*, ASTM International (ASTM) designation E 1527-05, and otherwise in compliance with EPA's "All Appropriate Inquiries" Rule (AAI Rule) (40 *Code of Federal Regulations* [CFR] Part 312).

The purpose of the TBA is to identify recognized environmental conditions (REC) associated with the subject property and to identify the nature of contamination and the risks posed by the contamination, if present. RECs include the presence or likely presence of any hazardous substances or petroleum products, even under conditions that comply with applicable laws, that present a material risk of harm to public health or the environment (ASTM 2005 [Section 1.1.1 E]).

The West High subject property is currently two unused school buildings surrounded by high-density residential and commercial development. The subject property includes the West High Annex area and the West High Complex area, which are contiguous properties opposite each other across Madison Avenue. The West High Annex area encompasses approximately 2.4 acres, and the West High Complex area encompasses approximately 2.24 acres. The subject property is roughly bounded by W. 18<sup>th</sup> Street on the north, Summit Street on the east, W. 20<sup>th</sup> Street on the south, and Belleview Avenue and West Pennway on the west. The subject property is currently owned by School District of Kansas City, Missouri, Building Corporation (MBC), a not-for-profit corporation. Through a specific part of the Missouri statutory framework, the MBC was established as an independent legal entity which owns the buildings used by the KCMSD. By using this structure, the Kansas City Missouri School District (KCMSD) could issue/obtain funding through school construction bonds. START worked with representatives from the Kansas KCMSD and the MBC to obtain access to interior areas of the building. A school operated on portions of the subject property from 1889 to 2005; Ms. Teresa C. Pacheco, Real Estate Specialist with the KCMSD, is considered the key site manager for the subject property.

This assessment has revealed evidence of three RECs in connection with the subject property based on site reconnaissance and a review of a previous Phase I ESA:

Due to the age of the subject property, fuel oil used for heating purposes was likely stored in at least one aboveground storage tank (AST) or underground storage tank (UST) in the West High Complex building. However, any such tank has since been removed, and was not visually observed during site reconnaissance. The condition of the floor in the basement, which had standing water and mold growth, prevented any assessment of fuel oil staining or a possible fuel oil release. START was unable to obtain any written documentation related to the removal or closure of an AST or UST. Given the lack of information obtained regarding tank removal or closure, a release from a former tank cannot be precluded. Probable storage of fuel oil and presence of an AST or UST pose a REC to the subject property.

According to a previous Phase I ESA conducted on the subject property, the lot was graded with unknown fill during its construction between 1889 and 1955 (Tetra Tech 2008). The age and unknown origin of this fill material poses a REC to the subject property.

All rooms in the West High Complex building were visually assessed for the presence of lead-based paint (LBP), asbestos-containing building materials (ACBM), and mold-impacted materials. Visual assessments found suspected LBP in poor condition, suspected ACBM in severely damaged condition, and visible heavy mold growth in areas throughout the West High Complex building. The presence of suspected LBP in poor condition, suspected ACBM in severely damaged condition, and visible heavy mold growth poses a REC to the subject property. A full survey for LBP, ACBM, and mold-impacted materials, including sampling to definitively identify any suspected hazardous materials and to determine the genus and species of observed mold growths, will be submitted to the EPA in a separate report. In addition to the hazardous materials listed above, the survey will address possible polychlorinated biphenyl (PCB) in caulking associated with windows, doors and masonry columns. Based on recent EPA guidance, caulking containing PCBs is a concern in buildings constructed or renovated between 1950 and 1978.

Based on the identification of the RECs, START recommends the following:

• A limited Phase II ESA TBA at the subject property to verify the presence or absence of (1) any fuel tanks or areas impacted by releases from such tanks, or (2) contamination associated with unidentified fill materials.

A full survey for LBP, ACBM, PCB (in caulking), and mold-impacted materials, including sampling to definitively identify any suspected hazardous materials and to determine the genus and species of observed mold growths. Results of the full survey for LBP, ACBM, PCB, and mold-impacted materials will be submitted to the EPA in a separate report.

#### 1.0 INTRODUCTION

The Tetra Tech EM Inc. (Tetra Tech) Region 7 Superfund Technical Assessment and Response Team (START) was tasked by the U.S. Environmental Protection Agency (EPA) Region 7 Superfund Division to conduct a Phase I Targeted Brownfields Assessment (TBA) on the Recovery-West High Complex and Annex (former West High School and West High Annex) located at 1810 and 1829 Madison Avenue (aka, 1936 Summit), in Kansas City, Jackson County, Missouri. The City of Kansas City, Missouri, Department of City Planning and Development applied for the EPA Brownfields grant for the subject property under the name "West High Complex / Switzer School." The subject property consists of two unused school buildings surrounded by high-density residential and commercial development.

START conducted this TBA of the property in accordance with the Standard Practice for Environmental Site Assessments: Phase I ESA Process, ASTM International (ASTM) designation E 1527-05, and otherwise in compliance with EPA's "All Appropriate Inquiries" Rule (AAI Rule) (40 *Code of Federal Regulations* [CFR] Part 312), for the subject property located at 1810 and 1829 Madison Avenue (aka, 1936 Summit), in Kansas City, Jackson County, Missouri (see Figure 1, Appendix A). For the purpose of this TBA, the users are identified as EPA; the school District of Kansas City, Missouri, Building Corporation (MBC); and the Kansas City Missouri School District (KCMSD). EPA tasked START to conduct a TBA on the subject property to identify recognized environmental conditions (REC) associated with the property and to identify the nature of contamination and the risks posed by the contamination, if present.

For the purpose of this TBA, the subject property is defined as the approximately 2.4-acre West High Annex area and the approximately 2.24-acre West High Complex area.

#### 1.1 PURPOSE

The goal of this TBA is to identify RECs to the subject property. RECs are the presence or likely presence of any hazardous substances or petroleum products on a subject property under conditions that indicate an existing release, a past release, or a material threat of release of any hazardous substances or petroleum products into structures on the subject property or into the ground, groundwater, or surface water of the subject property. The term includes hazardous substances or petroleum products, even under conditions in compliance with laws. The term is not intended to include de minimis conditions that generally do not present a material risk of harm to public health or the environment and that generally would not be the subject of an enforcement action if brought to the attention of appropriate governmental agencies (ASTM 2005 [Section 1.1.1]). Historical recognized environmental conditions (HREC) are

environmental conditions that in the past would have been considered RECs, but that may or may not be considered RECs currently (ASTM 2005 [Section 3.2.39]).

This TBA is intended to satisfy one of the requirements for the innocent landowner defense, the contiguous property exemption, and the bona fide prospective purchaser exemption to Comprehensive Environmental Response, Compensation, and Liability Act (CERCLA) liability: that is, the practices that constitute "all appropriate inquiry into the previous ownership and uses of the subject property consistent with good customary practice," as defined in 42 U.S. Code Section 9601 (35) (B).

#### 1.2 SCOPE OF WORK

EPA developed a Statement of Work (SOW) for TBA activities to be performed at the 1810 and 1829 Madison Avenue properties. The SOW, based on ASTM designation ASTM E 1527-05, was to identify RECs to the subject property. Phase I TBAs typically are conducted in a four-phase process, including: (1) records review; (2) site reconnaissance; (3) interviews with current owners and occupants of the subject property, and local government agencies; and (4) preparation of a report. Section 11.0 lists sources referenced during this TBA.

Any items listed in the ASTM standard that the report does not specifically identify as present can be assumed not present within the subject property or within such distance to the subject property as to be of potential concern to the subject property. Any item mentioned but not specifically identified as a REC can be assumed not a REC.

# 1.3 SIGNIFICANT ASSUMPTIONS

The following are beyond the scope of this evaluation: sampling and analysis for radon in indoor air and for lead in water, soil, and groundwater; evaluations of indoor and/or outdoor air quality, regulatory compliance, industrial hygiene, and noise impacts; and identification of geological or geotechnical hazards.

#### 1.4 **DEVIATIONS**

Deletions or deviations from ASTM E 1527-05 are as follows. For each deviation noted, the START Environmental Professional (EP) has conducted an analysis of the data gaps or failures, and impacts of these on START's ability to render an opinion regarding conditions indicative of releases or threatened releases of petroleum products or hazardous substances.

- No historical records were available for the period from 1889, year of the initial property transfer, to 1924. Beginning in 1924, the year of the earliest available historical record, a time gap of more than 5 years was noted in available historical information between 1940 and 1952. Based on the consistent, observed use of the subject property in all reviewed historical information, the presence of time gaps does not impact START's ability to render an opinion regarding RECs.
- Because of the age of the property, interviews with previous land owners, operators, or
  occupants were not possible. START was not provided access to or contact information for
  any previous facilities managers. The EP believes that information obtained from past
  owners, operators, or occupants of the subject property likely would not be additional to that
  obtained from other resources.
- START did not perform an environmental lien search for the completion of this report.

#### 1.5 LIMITATIONS AND EXCEPTIONS

This report was compiled based partially on information supplied to START from outside sources and other information in the public domain. The conclusions and opinions herein are based on the information START obtained in compiling the report. This information is on file at START's office in Kansas City, Missouri. START makes no warranty as to the accuracy of statements made by others which may be contained in the report, nor are any other warranties or guarantees, expressed or implied, included or intended by the report except that it has been prepared in accordance with the current generally accepted practices and standards consistent with the level of care and skill exercised under similar circumstances by other professional consultants or firms performing the same or similar services. Because the facts forming the basis for the report are subject to professional interpretation, differing conclusions could be reached. START does not assume responsibility for the discovery and elimination of hazards that could possibly cause accidents, injuries, or damage. Compliance with submitted recommendations or suggestions does not assure elimination of hazards or the fulfillment of client's obligations under local, state, or federal laws or any modifications or changes to such laws. None of the work performed hereunder shall constitute or be represented as a legal opinion of any kind or nature, but shall be a representation of findings of fact from records examined.

# 1.6 SPECIAL TERMS AND CONDITIONS

The terms and conditions set forth in START's contract with EPA shall govern this engagement.

# 1.7 STATEMENT OF USER RELIANCE

START is not required to verify independently the information provided to it by the user or gathered throughout the course of this TBA. For this TBA, EPA Region 7 may rely on information provided unless knowledge is acquired that certain information is incorrect based on additional data obtained during the TBA, or the person preparing this report knows otherwise.

#### 2.0 SITE DESCRIPTION

This section provides a brief description of the subject property and the physical setting based on information obtained from MBC, KCMSD, and a records review prior to the site reconnaissance. Observations during the site reconnaissance regarding current land use of the subject property and adjoining properties are described in Section 4.0.

#### 2.1 SUBJECT PROPERTY LOCATION AND LEGAL DESCRIPTION

For the purposes of the TBA, the subject property is currently two unused school buildings surrounded by high-density residential and commercial development (see Figure 1, Appendix A). The subject property includes the West High Annex area and the West High Complex area, which are contiguous properties opposite each other across Madison Avenue (see Figure 1 and Figure 2, Appendix A). The West High Annex area encompasses approximately 2.4 acres bounded by W. 18<sup>th</sup> Street on the north, Madison Avenue on the east, Lots 175 through 178 of Block 7 (an excavated area) on the south, and Belleview Avenue and West Pennway on the west. The West High Complex area encompasses approximately 2.24 acres bounded by Lots 219 and 201 of Block 8 on the north, Summit Street on the east, W. 20<sup>th</sup> Street on the south, and Madison Avenue on the west.

The title for the parent parcel is vested in the MBC, a not-for-profit corporation (Tracts I and II, which contain the main West High buildings), and KCMSD (Tracts III through XIV). The coordinates at the approximate center of the property are 39° 5' 24.5' north latitude and 94° 35' 39.4' west longitude.

The legal description of the West High Annex area is:

All of Lot 170, and all of Lots 185 through 192, inclusive, Block 7, except those parts in streets, Jarboe's Addition, a subdivision in Kansas City, Jackson County, Missouri, together with the vacated alley adjoining said Lots, plus Lots 165 through 169, inclusive, Block 7, Jarboe's Addition, a subdivision in Kansas City, Jackson County, Missouri, plus Lots 171 through 174, inclusive, Block 7, Jarboe's Addition, a subdivision in Kansas City, Jackson County, Missouri

The legal description of the West High Complex area is:

The South 13 feet of 1ot 201, and Lots 202 through 212, Block 8, Jarboe's Addition, a subdivision in Kansas City, Jackson County, Missouri, together with the vacated alley adjoining said Lots, and also together with Lots 213 through 217 and the South 10 feet of Lot 218, Block 8, Jarboe's Addition, a subdivision in Kansas City, Jackson County, Missouri, together with the vacated alley East of and adjoining said Lots

The description of the parent parcel is included in Appendix B.

#### 2.2 SITE AND VICINITY GENERAL CHARACTERISTICS

The subject property includes two unused school buildings, their outbuildings, and grounds, surrounded by high-density residential and commercial development, within 0.25 mile of the subject property.

#### 2.3 CURRENT AND PAST USES OF THE SUBJECT PROPERTY

The subject property includes two unused school buildings, their outbuildings, and grounds. Property valuation records reviewed show the West High Complex property was a school (Switzer School) as early as 1895 (Tetra Tech 2008). The West High Annex portion of the subject property was a public school from as early as 1955 until at least 2000.

# 2.4 DESCRIPTIONS OF STRUCTURES, ROADS, OTHER IMPROVEMENTS ON THE SITE

The subject property currently is two unused school buildings—the West High Complex and West High Annex—and their outbuildings and grounds. The West High Annex and the West High Complex buildings are connected by a tunnel under Madison Avenue.

The West High Annex building consists of two floors, an attic, and a basement below grade, with a total building area of 27,260 square feet (Tetra Tech 2008). The grounds north, south, and west of the building are an asphalt playground, with a portable outbuilding west of the main building. The area east of the West High Annex is Madison Street and the West High Complex beyond.

The West High Complex building consists of four separate buildings that include four floors, an attic, a basement, and subbasement, with a total building area of 111,042 square feet (Tetra Tech 2008). The original structure was constructed in 1889. Three additional structures were added to the original building, respectively, between 1889 and 1909, between 1909 and 1940, and between 1952 and 1955 (see Section 6.3 for additional discussion). All four buildings are connected by interior hallways and by basement and subbasement structures. The grounds south and east of the building are asphalt parking area,. The areas north of the subject property are residential. The area west of the West High Complex is Madison Street and the West High Annex beyond.

#### 2.5 CURRENT AND PAST USES OF ADJOINING/SURROUNDING PROPERTIES

The area surrounding the subject property is high-density residential and commercial development. Aerial photographs, fire insurance maps, and other records reviewed (see Appendix C), show that this land use has remained consistent since at least 1895.

# 2.6 GEOLOGIC, HYDROGEOLOGIC, HYDROLOGIC, AND TOPOGRAPHIC CONDITIONS

The following sections describe the environmental setting of the subject property and surrounding area.

# 2.6.1 Topography

The subject property is depicted on the United States Geological Survey (USGS) Kansas City, Missouri Topographic Quadrangle Map 7.5-minute series (USGS 1996). The subject property is approximately 845 feet above mean sea level (amsl) at its lowest point at the southwestern corner of the subject property and about 910 feet amsl at its highest point at the northeastern corner of the subject property. The overall topographic gradient slopes southwest. Based on site reconnaissance conducted by START personnel on November 9, 2009, the subject property drains into storm sewers at the southwest corner of the subject property.

# 2.6.2 Geologic Setting

The subject property is located in Jackson County in western Missouri. According to the Center for Applied Research and Environmental Systems (CARES), the bedrock geology at the subject property is the Kansas City Group of the Missourian series of the Pennsylvanian system (CARES 2008). The Kansas City Group consists of interbedded sandstones, limestones, and shales. The bedrock at the subject property is topped by a clayey-silt and silty-clay decomposition residuum (Tetra Tech 2008).

Soils on the subject property have been mapped as upland Urban Land, with slopes of 9 to 14 percent (United States Department of Agriculture 1984). The complex consists of strongly sloping areas where more than 85 percent of the surface is covered by asphalt, concrete, buildings, or other impervious material.

# 2.6.3 Hydrogeology

Based on information obtained from the USGS Groundwater Atlas of the United States (USGS 1997), the subject property is in an area in which the most important aquifer system is the surficial aquifer, an unconfined aquifer found in stream-valley sands and gravels. Recharge to the stream-valley aquifer is by infiltration of precipitation, seepage of water from the Missouri River to the aquifer during periods of high streamflow, and inflow from bedrock aquifers. Discharge from the aquifer is by evapotranspiration, withdrawals by wells, and seepage to the Missouri River during periods of low streamflow. The general direction of water movement in the stream-valley aquifer is downstream and toward the stream.

No surficial aquifer exists at the site. The site is located south of the more productive Missouri River alluvial aquifer and glacial drift aquifer. Medium plasticity silty clay, capable of producing only small amounts of water, is present at the site above bedrock. A deep aquifer, the Western Interior Plains Aquifer, is located in bedrock beneath the site. Based on the topography of the region, groundwater flow is controlled by the Kansas and Missouri River and flows toward the south and southwest.

Environmental Data Resources, Inc. (EDR), a START subcontractor, identified 45 registered USGS wells, but no registered state or public water supply wells, within a 1-mile radius of the subject property (EDR 2009). All but four of the USGS wells are in the Kansas River bottoms, at elevations approximately 100 feet below the subject property. None of the four wells at elevations comparable to that of the subject property had recorded water level measurements. Given the lack of reported static water levels for wells, no definitive, site-specific groundwater flow information could be determined. Based on a review of topographic maps, the regional topographic gradient in the area of the subject property is toward the south and southwest. In the absence of site-specific data or other indicators, the direction of shallow groundwater flow can be inferred from the regional topographic slope and is, therefore, inferred to the south and southwest. Definitive groundwater flow can be accurately determined only through collection of site-specific groundwater elevation data.

#### 2.6.4 Hydrology

Surface water in the site vicinity appears to follow surface topography and either infiltrates the ground or flows south and southwest toward the Kansas River.

#### 3.0 USER-PROVIDED INFORMATION

The following section summarizes information (if any) provided by EPA Region 7, MBC, and KCMSD with regard to the TBA.

#### 3.1 SUMMARY OF TITLE INFORMATION

Title information for the subject property was reviewed in a previous Phase I environmental site assessment (ESA) report dated October 13, 2008. A copy of the previous Phase I ESA is included in Appendix B. No RECs were indicated from a review of the title information.

#### 3.2 ENVIRONMENTAL LIENS OR ACTIVITY AND USE LIMITATIONS

MBC and KCMSD was unaware of any information regarding environmental liens or activity and use limitations for the subject property, and no indications of environmental liens or activity and use limitations were noted in the title information. No environmental liens or activity and use limitations were identified by EDR (EDR 2009).

#### 3.3 SPECIALIZED KNOWLEDGE

A previous Phase I ESA prepared by Tetra Tech in 2008 for the subject property was provided by the KCMSD and was reviewed to complete this report. A copy of this previous Phase I ESA is included in Appendix B.

# 3.4 OWNER, SUBJECT PROPERTY MANAGER, AND OCCUPANT INFORMATION

According to information obtained from on-site interviews with KCMSD personnel, and a previous Phase I ESA, the subject property is owned by MBC, a not-for-profit corporation. Ms. Teresa C. Pacheco is a Real Estate Specialist with the KCMSD with oversight of the West High West High property, and is considered the key site manager for the subject property. The subject property is currently two unused school buildings.

# 3.5 REASON FOR PERFORMING PHASE I ESA

This TBA was requested by EPA Region 7 for MBC and KCMSD to provide an environmental assessment of the West High Annex and the West High Complex properties. This TBA intends to satisfy one of the requirements for the innocent landowner defense to CERCLA liability: that is, the practices that constitute "all appropriate inquiry into the previous ownership and uses of the property consistent with good customary practice," as defined in 42 U. S. Code Section 9601 (35)(B).

#### 4.0 SITE RECONNAISSANCE

The site reconnaissance was conducted on November 9, 2009, by START team member Ms. Rachel Norton. A resume for Ms. Norton is included as Appendix D. Photographic documentation of the site reconnaissance is in Appendix E.

# 4.1 METHODOLOGY AND LIMITING CONDITIONS

The site reconnaissance consisted of a visual inspection of the subject property in accordance with the requirements set forth in 40 CFR Part 312. The purpose of the site reconnaissance of the subject property was to seek out "conditions indicative of releases or threatened releases" as required by ASTM 1527-05. Its purpose was also to gather information from the current owners or operators about any historical RECs regarding the subject property. START conducted the reconnaissance of the subject property for evidence of the following:

- Use, storage, treatment, disposal, or generation of hazardous substances, "controlled substances," or petroleum products
- Landfills, dumps, or evidence of burial activities or solid waste disposal
- Aboveground storage tanks (AST), underground storage tanks (UST), drums, or containers capable of storing hazardous substances or petroleum products
- Transformers or other electrical or mechanical equipment potentially containing polychlorinated biphenyls (PCB)
- Evidence of petroleum-based heating fuel sources
- Drains, pits, sumps, cisterns, cesspools, or similar receptacles where liquids drain, collect, or are stored
- Pits, ponds, lagoons, or open pools likely to contain hazardous substances or petroleum products or waste
- Staining on pavement or areas of dead, distressed, discolored, or stained vegetation that may indicate RECs
- Grading or fill material that may indicate contaminated soils or dumping
- Chemical smells, petroleum gases, foul odors, wells, and/or other site-specific environmental conditions.

START mobilized to the subject property to observe current conditions, interview the key site manager, and obtain additional information relevant to the TBA. START also observed the exteriors of adjacent and select nearby properties to assess the presence of environmental concerns. START performed the

reconnaissance with the key site manager, defined as the individual most familiar with the environmental history of the subject property. The key site manager for the West High Annex and the West High Complex properties is Ms. Teresa C. Pacheco, Real Estate Specialist with the KCMSD.

Any items listed in the ASTM method not identified in this section can be assumed not present. Likewise, any item mentioned but not identified as a REC can be assumed not a REC. General recommendations for the subject property are summarized in Section 9.0.

#### 4.2 GENERAL SITE SETTING

The following sections describe the subject property's current and past use and exterior and interior features.

# 4.2.1 Site Description

The subject property is located at 1810 and 1829 Madison Avenue, Kansas City, Jackson County, Missouri. The subject property includes two unused school buildings, their outbuildings, and grounds, and is surrounded by high-density residential and commercial properties.

#### 4.2.2 Current and Past Site Use

Property valuation records reviewed show the West High Complex property was a school as early as 1895. The West High Annex portion of the subject property appears to have been a public school from as early as 1955 until at least 2000. The subject property is currently vacant school buildings.

# 4.2.3 Exterior Observations

The West High Complex building consists of four separate buildings with four floors, an attic, a basement, and subbasement. All four buildings are connected by interior hallways and by basement and subbasement structures. The grounds south and east of the building are asphalt parking area,. The areas north of the subject property are residential. The area west of the West High Complex is Madison Street and the West High Annex beyond. The West High Complex building consists of four structures connected by interior hallways and by basement and subbasement structures.

The West High Annex building is surrounded to the north, south, and west by an asphalt playground, with a portable outbuilding west of the main building. The area east of the West High Annex is Madison Street and the West High Complex beyond. The subject property is surrounded on all sides by commercial and high-density residential development.

Windows at the West High Complex and the West High Annex are boarded with plywood. The doors are secured with chain locks.

#### 4.2.4 Interior Observations

During the site reconnaissance on November 9, 2009, START was able to access all interior areas of the West High buildings. Interior areas of the West High Complex building were consistent with a school building. Corridors provide access to individual classrooms on floors 1 and 2 of the building. The attic was accessed from the second floor. Concrete floors, plaster walls, drop ceilings and ceiling tiles, and some drywall were the interior building materials observed. A significant amount of the facility's overall footprint is located on the lower levels, on the ground level, in the basement. A complex series of corridors, restrooms, balconies, and storage areas are on the lower ground floor in proximity to the gymnasiums. In addition, a former dance studio and band room are on the lower gymnasium level. A swimming pool and associated locker and restrooms, storage, and tunnels are located on the basement level of the West High Complex building. Tunnels provide access and utility conduits from the West High Complex to the West High Annex.

The West High Annex is a newer building. Neither the attic nor the basement was accessible at the West High Annex. Corridors provide access to individual classrooms on floors 1 and 2 of the building. The floors are tiled, and drop ceiling tiles were observed. A cafeteria and restrooms were also observed.

# 4.3 SPECIFIC RECONNAISSANCE ITEMS

The following sections are related to items observed during reconnaissance.

# **4.3.1** Hazardous Substances and Petroleum Products

A 55-gallon plastic container of Polar RV antifreeze, several gallons of oil-based paint, and a small container of a polish stripping solution were observed on the first floor of the West High Annex. No other evidence of hazardous substances or petroleum products was noted on the subject property. A detailed inventory of additional chemical materials that were observed in the West High Complex and the West High Annex during site reconnaissance will be submitted to the EPA in a separate report. The presence of the antifreeze, paint, and stripping solution does not pose a REC to the subject property.

#### 4.3.2 Hazardous Waste

Old computer monitors were observed in rooms throughout the subject property. Given the condition of the monitors and the condition of the rooms in which they were stored, it is likely that the monitors are no longer useable and should be considered waste. Waste computer monitors may contain regulated amounts of lead and may be hazardous waste if disposed of. Waste-like cleaning chemicals and off-specification paint also were observed in rooms throughout the subject property. Waste-like cleaning chemicals and off-specification paint may be characteristically ignitable or toxic hazardous waste. Although monitors and waste-like cleaning chemicals and paint may be hazardous waste, their presence on the subject property does not constitute a release or material threat of release to the subject property; their presence is considered a de minimis condition and not a REC at this time.

# 4.3.3 Landfills, Dumps, Burials, or Solid Waste Disposal

No landfills, dumps, or evidence of burial activities was observed on the subject property. Significant amounts of waste-like educational supplies remain on the subject property from previous use. These materials may be reused or disposed. START did not observe any uncontrolled solid waste disposal on the subject property. The presence of the solid waste on the subject property does not pose a REC to the subject property.

# 4.3.4 Storage Tanks

# **Underground Storage Tanks**

No visual evidence of past or present on-site USTs—including pipes, pumps, or stains—was apparent during the site reconnaissance.

# **Aboveground Storage Tanks**

No visual evidence of past or present on-site ASTs—including pipes, pumps, or stains—was apparent during the site reconnaissance.

#### 4.3.5 Polychlorinated Biphenyls (PCB) -containing Equipment

START observed utility poles on the south side of the subject property that contained four electric transformers, all of which were labeled "non-PCB" (see Figure 2, Appendix A; and Photolog, Appendix E). A utility pole on the north boundary of the subject property on Madison Street had one pole-mounted transformer, which was not labeled "non-PCB." Although this transformer may contain PCBs, it was in good condition, with no evidence of leaks. The presence of these pole-mounted transformers does not pose a REC to the subject property.

# 4.3.6 Heating, Ventilation, and Air Conditioning System and Fuel Source

The West High Complex building is currently heated by natural-gas powered boilers. Access to the boilers is from the basement and ground floor levels. Evidence of historic coal usage was observed. A large metal hatch door was observed in the boiler room but was not opened. Given the age of the building, it is likely that the boilers were converted from coal to fuel oil before their ultimate conversion to natural gas.

Boilers were not observed in the West High Annex building. According to Ms. Pacheco, heating, ventilation, and air conditioning (HVAC) for the West High Annex is supplied by equipment located in the West High Complex building.

# 4.3.7 Drains, Sumps, Pools of Liquids, Standing Water, Cisterns, and Cesspools

The West High Complex Building has taken on a substantial amount of water on the lower floors as indicated by deteriorated plaster, stained building materials such as drywall and ceiling tiles, warped wood floors, and visible mold. Drains and some standing water were observed in the basement and throughout some hallways and classrooms on the lower ground level of the building. The standing water appeared to be related to windows that had been broken on the north side on the complex. The drains appeared to be connected to city sewer services. Sumps were not observed. No drains, sumps, pools of liquid, standing water, cisterns, or cesspools were observed outside the building. The West High Annex was in good condition during site reconnaissance, and no drains, sumps, pools of liquid, standing water, cisterns, or cesspools were observed at the West High Annex, however, a basement was not accessed at the West High Annex.

# 4.3.8 Pits, Ponds, and Lagoons

No pits, ponds, lagoons, or open pools likely to contain or to have been used in the disposal of hazardous substance or petroleum products, or for waste disposal or waste treatment, were observed on the subject property.

#### 4.3.9 Stains or Corrosion and Stained Soil or Pavement

No corrosion or stained soil was observed, and no stained pavement was observed outside the buildings on the subject property. Stained concrete flooring was observed in the basement of the West High Complex building, in an area of standing water. The stained concrete does not pose a REC to the subject property.

# 4.3.10 Areas of Dead, Distressed, Discolored, or Stained Vegetation

No areas of dead, distressed, discolored, or stained vegetation that indicate RECs were observed on the subject property.

#### 4.3.11 Possible Fill, Grading, or Solid Waste Disposal

According to a previous Phase I ESA conducted on the subject property, the lot was graded with unknown fill during its construction between 1889 and 1955 (Tetra Tech 2008). The age and unknown origin of this fill material pose a REC to the subject property. No solid waste disposal was observed during the site reconnaissance.

#### 4.3.12 Smells of Chemical Gases, Petroleum Products, or Noxious Odors

No smells of chemical gases, petroleum products, or noxious odors were noted at the time of the site reconnaissance.

# 4.3.13 Wastewater and Stormwater Systems and Discharges

No wastewater systems or discharges were observed on the subject property. Stormwater runoff is directed into street-level storm sewers.

#### 4.3.14 Wells and Potable Water Supply

No dry, irrigation, injection, abandoned, or other wells were observed on the subject property.

# 4.3.15 Utilities

Electrical power is supplied to the site by Kansas City Power and Light through overhead power lines and five pole-mounted electric transformers (see Figure 2, Appendix A and Photolog, Appendix E). Natural gas service is provided by Missouri Gas Energy. Water and wastewater services are provided by the City of Kansas City, Missouri.

#### **4.3.16** Other Site-specific Environmental Conditions

All rooms in the West High Complex and West High Annex buildings were visually assessed for the presence of lead-based paint (LBP), asbestos containing building materials (ACBM), and mold-impacted materials. Visual assessments found suspected LBP in poor condition, suspected ACBM in severely damaged condition, and visible heavy mold growth in multiple areas. A full survey for LBP, ACBM, and mold-impacted materials, including sampling to definitively identify any suspected hazardous materials

and to determine the genus and species of observed mold growths, will be submitted to the EPA in a separate report. No other site-specific environmental conditions were noted during the site reconnaissance.

#### 4.4 VICINITY RECONNAISSANCE

The subject property is in a residential neighborhood. The areas on north, east, and west of the subject property are residential. The southern boundary of the subject property is 20<sup>th</sup> Street and the West Side Library, with residences, commercial properties, and a community center beyond.

The southwestern corner of the subject property is bounded by an excavated pit. This pit is the former location of Edcor Safety Equipment (Tetra Tech 2008) (see Section 6.3.4). An interview with the key site manager revealed that the former Edcor Safety Equipment building located on the southwestern corner of the subject property was demolished and the building debris was left below grade. Hazardous materials such as asbestos and lead, which are commonly associated with building materials, could be present below grade in this excavated area. However, given the nature of the materials and the presumed direction of groundwater flow, it is unlikely that asbestos or lead would migrate onto the subject property. Reconnaissance of that vicinity of the subject property did not reveal any RECs.

#### 5.0 INTERVIEWS

The objective of conducting interviews is to obtain information concerning RECs in connection with the subject property. This information was obtained verbally, as indicated below. Interviewees were cooperative and forthcoming with information, unless otherwise specified. Contact information for all individuals interviewed is included as Appendix F.

#### 5.1 INTERVIEW WITH OWNER

Through a specific part of the Missouri statutory framework, the MBC was established as an independent legal entity which owns the buildings used by the KCMSD. By using this structure, the KCMSD could issue/obtain funding through school construction bonds. MBC, a not-for-profit corporation, is the subject property owner. Representatives of KCMSD accompanied START during site reconnaissance. START interviewed Mr. Leonard Brewer, the KCMSD security officer overseeing the West High Complex.

START interviewed Mr. Brewer in person in regards to the subject property. Mr. Brewer was not aware of: (1) any pending, threatened, or past litigation relevant to hazardous substances or petroleum products in, on, or from the subject property; (2) any pending, threatened, or past administrative proceedings relevant to hazardous substances or petroleum products in, on, or from the subject property, or (3) any notices from any government entity regarding any possible environmental violations relating to hazardous substances or petroleum products.

# 5.2 INTERVIEW WITH KEY SITE MANAGER

Ms. Teresa C. Pacheco, Real Estate Specialist with KCMSD, is the facilities manager with oversight of the West High property and is considered the key site manager for the subject property. START interviewed Ms. Pacheco in person to determine past and current uses of the subject property. In addition, START provided a Transaction Screen ESA questionnaire to Ms. Pacheco via email on November 9, 2009. To date, a copy of this ESA questionnaire has not been received from the key site manager at KCMSD.

The interview with the key site manager revealed that the former Edcor Safety Equipment building located on the southwestern corner of the subject property was demolished and the building debris was left below grade. Hazardous materials such as asbestos and lead, which are commonly associated with building materials, could be present below grade. However, given the nature of the materials and the presumed direction of groundwater flow, it is unlikely that asbestos or lead would migrate onto the subject property.

#### 5.3 INTERVIEW WITH CURRENT OCCUPANTS

The subject property is not currently occupied.

# 5.4 INTERVIEW WITH PAST SUBJECT PROPERTY OWNERS/OCCUPANTS

KCMSD assumed control of the West High Complex property in 1895 and the West High Annex property in 1955. No interview with past subject property owners or occupants was possible.

#### 5.5 INTERVIEW WITH OCCUPANTS OF NEIGHBORING PROPERTIES

Surrounding properties are developed as residential. Interviews with surrounding property owners or occupants were not likely to provide material information regarding potential contamination at the subject property that would not have been identified from interviews with the property owner or key site manager.

#### 5.6 INTERVIEW WITH LOCAL GOVERNMENT OFFICIALS

START reviewed an interview with the City of Kansas City, Missouri (KCMO), Office of Environmental Quality (OEQ) to determine if any illegal dumping or other environmental incidents had been reported to the City. Ms. Sherri Lewis consulted OEQ records for the subject property addresses (1810 and 1820 Madison Avenue) and for nearby blocks on Madison Avenue and Summit Street. Ms. Lewis did not find any reports of environmental incidents for the subject property or for nearby blocks on Madison Avenue and Summit Street. She did have a 1982 report of inadequate building conditions for the 1810 Madison Avenue building (for example, leaking roof and unsanitary bathrooms) (Tetra Tech 2008). The building condition report does not pose a REC to the subject property.

A review of an interview with the Kansas City Missouri Fire Department (KCMFD) was conducted (Tetra Tech 2008). This interview does not reveal any RECs to the subject property.

#### 6.0 RECORDS REVIEW

The purpose of the records review is to obtain and review records that will help identify RECs in connection with the subject property. Historical records reviewed are included in Appendix C.

#### 6.1 ENVIRONMENTAL RECORDS SOURCES

The following sources of environmental records were accessed and reviewed as part of this assessment.

#### 6.1.1 Environmental Database Search

Federal, state, regional, and local records were reviewed to assess whether the subject property or surrounding properties have undergone significant unauthorized releases of hazardous substances or other events with potentially adverse environmental effects. EDR performed a database search of the subject property in accordance with the ASTM E 1527-05 (EDR 2009). A copy of this report is included as Appendix G.

The databases searched have been developed and are updated by federal, state, and local agencies. While these databases generally are reliable and comprehensive, cases in which data are out of date and no longer reflect actual property conditions may occur. The Government Records Searched/Data Currency Tracking section of the environmental report identifies when each record was updated (see Appendix G).

The database search identifies properties with environmental records from numerous federal, state, tribal, and local regulatory agencies, and their distances from a specified geographic location (typically the perimeter of the subject property). The environmental databases searched and their recommended search radii are listed on the Map Findings Summary on pages 4 through 6 of Appendix G.

START reviewed the facilities listed within the EDR Report (EDR 2009), as summarized below. The center of the radius search was the outline of the subject property.

- The subject property at 1810 Madison (listed as "West High School") was listed in the database search by EDR as a non-generator of hazardous waste. Because the facility did not generate hazardous waste, this listing does not pose a REC to the subject property.
- Twenty eight sites were identified within the ASTM-recommended search distance from the subject property. Of these sites, all 28 were determined either hydrologically downgradient or crossgradient of the subject property, or classified in a regulatory status such that hazardous substance or petroleum product from these sites would not likely impact the subject property. Table 1 summarizes these 28 sites, none of which poses a REC to the subject property. Additional information is provided for one of the sites, the West Side Library brownfields.

- The West Side Library site is located directly across W. 20<sup>th</sup> Street from the subject property. According to the Phase I ESA commissioned by KCMO and conducted for its construction, the site of the library was formerly a building used to clean and spot-paint cars in preparation for sales at another location, and a lot used to park cars (Tetra Tech 2008). The Phase I ESA did not find any RECs to the West Side Library site. The West Side Library site does not pose a REC to the subject property.
- Twenty orphan sites (or non-geocoded sites) were listed as within Jackson County or the Kansas City area. According to a street map, on-line mapping resources, and information obtained during the site reconnaissance, all of the facilities were identified outside of the appropriate ASTM-recommended search distances from the subject property or were downgradient of the subject property.

TABLE 1
SITES NOT POSING RECS TO THE SUBJECT PROPERTY

| Site Name                     | Database                           | Distance (miles)/ Direction | Justification   |
|-------------------------------|------------------------------------|-----------------------------|---|
| West Side Library             | Brownfields                        | 0.134/SSW                   | Downgradient  |
| Dave Damon Property           | VCP                                | 0.153/N                     | Certified complete in 1996  |
| Kantex Corporation            | FINDS, CERCLIS-<br>NFRAP, RCRA-Non | 0.160/NNW                   | Crossgradient; NFRAP<br>status, removal completed in<br>1994, archived in 1999;<br>RCRA nongenerator  |
| Joseph Mangiaracina           | RCRA-Non                           | 0.184/NNE                   | Across drainage divide,<br>groundwater would be<br>expected to flow southeast,<br>away from the subject<br>property; RCRA<br>nongenerator                                 |
| Holly Street Drum Site        | CERCLIS-NFRAP                      | 0.188/WNW                   | Across drainage divide,<br>groundwater would be<br>expected to flow south of the<br>subject property; NFRAP<br>status, removal in 1984,<br>archived 2002                  |
| Testing Laboratory Inc.       | RCRA-Non                           | 0.230/NNE                   | Across drainage divide,<br>groundwater would be<br>expected to flow southeast,<br>away from the subject<br>property; RCRA<br>nongenerator                                 |
| Quality Hills Cleaners        | RCRA-SQG,<br>Drycleaners           | 0.234/NE                    | Across drainage divide,<br>groundwater would be<br>expected to flow southeast,<br>away from the subject<br>property; RCRA SQG;<br>inspected in 2007 with no<br>violations |
| Electrosatic Equipment Co Inc | RCRA-Non                           | 0.236/NNW                   | Crossgradient; RCRA nongenerator  |

# **TABLE 1 (Continued)**

# SITES NOT POSING RECS TO THE SUBJECT PROPERTY

|                                   |                 | Distance    |   |
|-----------------------------------|-----------------|-------------|---|
|                                   |                 | (miles)/    |   |
| Site Name                         | Database        | Direction   | Justification   |
| Office/Warehouse                  | UST, LUST       | 0.281/NE    | Across drainage divide,                               |
|                                   |                 |             | groundwater would be                                  |
|                                   |                 |             | expected to flow southeast,                           |
|                                   |                 |             | away from the subject property; two registered        |
|                                   |                 |             | USTs removed with NFA                                 |
|                                   |                 |             | certification in 1992                                 |
| JM Forrester Trustee, Boatmens    | RCRA-Non, UST,  | 0.281/SSE   | Downgradient; RCRA                                    |
| Trust Co                          | SPILLS, LUST    |             | nongenerator; one LUST                                |
|                                   | ,               |             | removed in 1994, closure                              |
|                                   |                 |             | approved in 1998                                      |
| Faultless Laundry Co              | UST, LUST       | 0.366/E     | Downgradient; four USTs                               |
|                                   |                 |             | removed and one UST closed                            |
|                                   |                 |             | in place; two USTs have                               |
|                                   |                 |             | NFA from 1986; still an                               |
|                                   |                 |             | active LUST site                                      |
| Sarran Auto Leasing (Frank Molle) | UST, LUST       | 0.374/ESE   | Downgradient; five USTs, all removed with NFA in 2002 |
| Cramer & Crumley                  | LUST            | 0.393/ENE   | Downgradient; still an active                         |
| Cramer & Crumey                   | LUSI            | 0.595/ENE   | LUST site   |
| H & S Service Co                  | UST, LUST       | 0.397/SSE   | Downgradient; four USTs,                              |
|                                   |                 | 0.007.1.2.2 | all removed 1991, but still an                        |
|                                   |                 |             | active LUST site                                      |
| Closed Business                   | UST, LUST       | 0.409/ENE   | Downgradient; one UST                                 |
|                                   |                 |             | removed with NFA in 1995                              |
| Independent Electric Machinery    | FINDS, CERCLIS- | 0.412/ESE   | Downgradient; NFRAP                                   |
|                                   | NFRAP, RCRA-Non |             | status, archived 1987; now a                          |
|                                   |                 |             | RCRA nongenerator but                                 |
|                                   |                 |             | previously a RCRA SQG;                                |
|                                   |                 |             | some hazardous waste                                  |
|                                   |                 |             | violations found in a 1989                            |
|                                   |                 |             | inspection, but all with informal enforcement         |
| West 23rd Corporation Property    | UST, LUST       | 0.434/SE    | Downgradient; four USTs,                              |
| West 23rd Corporation Property    | 051, L051       | 0.434/SE    | all removed with NFA in                               |
|                                   |                 |             | 1999  |
| Autobahn Motorworks               | UST, LUST       | 0.440/E     | Downgradient; two USTs                                |
|                                   | ,               |             | removed with NFA in 1995                              |
| Birch Telecom Styrene Odor        | CERCLIS         | 0.457/ESE   | Downgradient; removal                                 |
| •                                 |                 |             | completed in 2005                                     |
| Roto-Rooter Sewer Drain Service   | UST, LUST       | 0.403/ENE   | Downgradient; closed in                               |
|                                   |                 |             | place with NFA in 1991                                |
| Manley Inc.                       | CERCLIS-NFRAP,  | 0.464/E     | Downgradient; RCRA SQG                                |
|                                   | RCRA-SQG        |             | with no reported violations;                          |
|                                   |                 |             | NFRAP status, archived 1984                           |
| Associated Bearings Company       | UST, LUST       | 0.479/E     | Downgradient; one UST                                 |
| Associated Dearings Company       | USI, LUSI       | U.4/3/E     | removed with NFA in 1997                              |
|                                   |                 |             | Temoved with INFA III 1997                            |

# **TABLE 1 (Continued)**

# SITES NOT POSING RECS TO THE SUBJECT PROPERTY

| Site Name           | Database | Distance<br>(miles)/<br>Direction | Justification                            |
|---------------------|----------|-----------------------------------|--|
| PCB Inc. – Missouri | CERCLIS  | 0.492/ESE                         | Downgradient; referred for removal       |
| Wyandotte Investors | VCP      | 0.497/ESE                         | Downgradient; certified complete in 2005 |
| Kansas City FMGP #5 | EDR MGP  | 0.741/SW                          | Downgradient                             |

Notes:

NFA

| CED CL IC |                                       | D CD A   | D C : 1D                               |
|-----------|---------------------------------------|----------|--|
| CERCLIS   | Comprehensive Environmental Response, | RCRA     | Resource Conservation and Recovery Act |
|           | Compensation, and Liability           | RCRA Non | RCRA Non-Generator                     |
|           | Information System                    | RCRA SQG | RCRA Small Quantity Generator          |
| E         | East                                  | REC      | Recognized Environmental Condition     |
| ESE       | East-Southeast                        | S        | South                                  |
| EDR       | Environmental Data Resources, Inc.    | SW       | Southwest                              |
| FINDS     | Facility Index System                 | SPILLS   | State Spills List                      |
| LUST      | Leaking Underground Storage Tank      | UST      | Registered Underground Storage Tank    |
| MGP       | Manufactured gas plant                | VCP      | Voluntary Cleanup Program              |
| N         | North                                 |          |  |
| NNW       | North-Northwest                       |          |  |
| NFRAP     | No Further Remedial Action Planned    |          |  |

# **6.1.2** Valuation Reduction for Environmental Issues

No Further Action certification from Missouri

START reviewed an estimate of the current market value of the subject property (Tetra Tech 2008). This market value report explicitly stated that the estimate did not include any assessment of potential valuation reduction for environmental issues associated with the subject property. START has not reviewed any other information regarding potential valuation reduction associated with any known or suspected environmental conditions associated with the subject property. MBC and KCMSD were unaware of any information regarding environmental liens or activity use limitations for the subject property, and no indications of environmental liens or activity and use limitation were noted in the title information.

# 6.1.3 Local Jurisdiction Record

The subject property currently is zoned as R4, that is, as a residential-low apartment district (Tetra Tech 2008).

# **6.1.4** Engineering and Institutional Controls

As part of the environmental records search performed by EDR, federal and state databases for institutional and engineering controls were searched, including EPA's Engineering Controls Sites List and Sites with Institutional Controls, the Navy's Land Use Control Information System, and Missouri's Department of Natural Resources AUL – Sites with Controls. No institutional or engineering controls were reported (EDR 2009).

## 6.1.5 Title Records

Current title information for the subject property was included in a previous Phase I ESA conducted on the subject property. The title information was reviewed, and no RECs were identified (see Appendix B).

# 6.2 **DEVIATIONS**

Deviations from the ASTM E 1527-05 standard are listed in Section 1.4.

# 6.3 HISTORICAL USE INFORMATION FOR THE SUBJECT PROPERTY AND ADJOINING PROPERTIES

Historical data regarding the subject property and surrounding area were gathered to determine past uses and evaluate visible environmental issues that may pose RECs. The following sections describe the aerial photographs, Sanborn® maps, topographic maps, city directories, and past environmental reports that were available for the subject property. Historical use documentation referenced in the following sections is included as Appendix C.

# **6.3.1** Aerial Photographs

START reviewed aerial photographs of the subject property and surrounding area for the years 1940, 1952, 1955, 1957, 1963, 1970, 1976, 1979, 1983, 1991, 1996, 2003, and 2007 (Tetra Tech 2008). Table 2 presents a summary of information obtained from the aerial photographs.

# TABLE 2 SUMMARY OF AERIAL PHOTOGRAPHS

| YEAR                       | COMMENTS  |
|----------------------------|---|
|                            | <b>Subject Property:</b> The subject property appears to be in its current configuration as a school. The West High Complex consists of three structures. The West High Annex property is an open field.  |
| 1940, 1952                 | <b>Surrounding Area</b> : The surrounding property consists of single-family homes and small apartment buildings. Railyards are visible in the Kansas River bottoms, approximately 0.25 mile northwest of the subject property. A low structure, which appears to be a commercial property, is visible at the intersection of W. 20 <sup>th</sup> Street and West Pennway. A small lake is visible approximately 0.25 mile southwest of the subject property. |
| 1955                       | <b>Subject Property:</b> The fourth, southernmost structure has been constructed at the West High Complex.  |
| 1733                       | <b>Surrounding Area</b> : No changes appear to the area immediately surrounding the subject property. The small lake southwest of the subject property has been filled in.  |
| 1957                       | <b>Subject Property:</b> No changes appear to the West High Complex property. Ground clearing has begun at the West High Annex property.  |
|                            | Surrounding Area: No changes appear to the area immediately surrounding the subject property.   |
| 1963, 1970,<br>1976, 1979, | <b>Subject Property:</b> The West High Annex building has been constructed. No changes appear to the West High Complex property.  |
| 1983                       | <b>Surrounding Area</b> : The single-family and small-apartment residential area southwest of West Pennway has been replaced with multi-family apartment buildings.   |
| 1991                       | <b>Subject Property:</b> Two outbuildings are visible west of the West High Annex building. No changes appear to the West High Complex property.  |
|                            | Surrounding Area: No changes appear to the area immediately surrounding the subject property.   |
| 1996                       | Subject Property: No changes appear to the subject property.  |
|                            | Surrounding Area: The multi-family apartment buildings have been removed.   |
|                            | Subject Property: No changes appear to the subject property.  |
| 2003, 2007                 | <b>Surrounding Area</b> : The area previously occupied by multi-family apartment buildings has been developed into single-family homes and townhouses. The low commercial building south of the West High Annex has been demolished.  |

The review of the aerial photographs did not identify any past uses that would pose RECs to the subject property.

# 6.3.2 Sanborn® Map Report

START reviewed Sanborn<sup>®</sup> fire insurance maps of the subject property and the area surrounding the subject property for the years 1895 and 1909 (Tetra Tech 2008).

The Sanborn® fire insurance map from 1895 shows the oldest building on the West High Complex listed as Switzer School. This building does not include the current northernmost or two southernmost

structures at the West High Complex. A wood-frame annex building (no longer present) is visible north of the original West High Complex structure. According to the map, the West High Complex building was heated by a boiler. The surrounding area is low-density residential development. A metropolitan railroad car barn is visible at W. 17<sup>th</sup> and Madison Avenue, approximately 0.125 mile north of the subject property. The car barn is at a higher elevation, but crossgradient of the subject property. The waterworks reservoir is visible 0.25 mile southwest of the subject property at W. 21<sup>st</sup> and Jarboe Street (then W. Prospect). The reservoir is the small lake identified in the aerial photographs.

The 1909 Sanborn® fire insurance map shows the second structure constructed in the West High Complex, south of the original structure. The two buildings are not connected by any aboveground structures, but both buildings are heated by boilers located in the newer building. All surrounding structures are residences.

No RECs were identified from review of the Sanborn<sup>®</sup> fire insurance maps.

# **6.3.3** Historical Topographic Maps

Topographic maps can be used as indicators of land use and structural changes on the subject property, and thus can help determine historical land use that might pose an environmental issue to the subject property. START reviewed USGS Kansas City, Missouri quadrangle topographic maps of the subject property and surrounding area for the years 1940, 1957, 1964, and 1970 (Tetra Tech 2008). Table 3 presents a summary of information obtained from the historical topographic maps.

TABLE 3
SUMMARY OF HISTORICAL TOPOGRAPHIC MAPS

| YEAR                | COMMENTS  |
|---------------------|---|
|                     | Subject Property: The subject property is identified as Junior High School.   |
| 1940                | <b>Surrounding Area</b> : Other schools and highways are shown in the surrounding areas. The reservoir is visible 0.25 mile southwest of the subject property. Rail lines are visible approximately 0.25 mile northwest of the subject property, in the Kansas River bottoms. |
| 1957, 1964,<br>1970 | Subject Property: The subject property is identified as West Junior High School.  Surrounding Area: Other schools and highways are shown in the surrounding areas. The reservoir has been filled in.  |

The review of the topographic maps did not identify any past uses that would pose RECs to the subject property.

# **6.3.4** City Directories

START reviewed city directories for Madison Avenue, Summit Street, W. 18<sup>th</sup> Street, and W. 20<sup>th</sup> Street from 1924, 1934, 1939, 1959, 1968, 1974, 1977, 1981, 1986, 1989, 1992, 1997, and 2000 (Tetra Tech 2008). Directories from 1929 were also provided for Madison Avenue and Summit Street.

The subject property was identified in city directories for Madison and Summit Street in each of the city directories under a variety of names and a variety of addresses. Except for the following properties, all properties immediately surrounding and upgradient of the subject property were residential.

- The Cabot Westside Health Clinic (Cabot Clinic) was identified in all directories from 1924 to 2000 at 721 W. 18th Street, 1820 Summit Street, or 1800 Summit Street. The Cabot Westside Health Clinic relocated to 2121 Summit Street in 2004 (Tetra Tech 2008). That address now is occupied by an acupuncturist office. Neither the Cabot Clinic nor the acupuncturist poses a REC to the subject property.
- The excavated area south of the West High Annex was identified in 1924 as a furniture repair shop (904 W. 20<sup>th</sup> Street); in 1934 as a warehouse for unspecified goods (900 W. 20<sup>th</sup> Street); and from 1968 to 1992 as Edcor Safety Equipment Company (Edcor) (900 W. 20<sup>th</sup> Street). The property was listed as vacant in 1939 and not listed in 1959, 1997, and 2000. According to KCMO records, the building was demolished in 2003 ((Tetra Tech 2008). According to a Phase I ESA commissioned by KCMO and conducted for the construction of the West Side Library, Edcor was a distributor for protective equipment such as shoes, clothing, and helmets. The building was also used as storage space for the business (Tetra Tech 2008). None of the demolition permits indicated an environmental issue with the building. An interview with the key site manager revealed that when the former Edcor Safety Equipment building was demolished, the building debris was left below grade. Hazardous materials such as asbestos and lead, which are commonly associated with building materials, could be present below grade.
- The property formerly at 1837 Madison Avenue, now incorporated into the West High Complex property, was identified as a lamp manufacturer in 1924 and as a broom manufacturer in 1929 and 1934. Because the broom manufacturing was administered by the Kansas City Association for the Blind, it is unlikely that hazardous materials were in use during the period from 1929 to 1934. The lamp manufacturer may have generated plating waste or spent solvents. However, any surface soil contaminated by activities at the lamp manufacturer likely was removed during excavation of the basement and subbasement for the West High Complex building. The historical broom and lamp manufacturing at 1837 Madison does not pose a REC to the subject property.

# **6.3.5** Previous Reports

A previous Phase I ESA report prepared by Tetra Tech, dated October 13, 2008, was provided by the KCMSD and reviewed for the completion of this report. A copy of this report is included in Appendix B.

# 7.0 FINDINGS

Three significant findings were identified from review of the environmental database review, site reconnaissance, or interviews:

- Due to the age of the subject property, ASTs for heating fuel oil were likely installed during West High Complex's history. However, no visual evidence of past or present onsite ASTs or USTs—for example, pipes, pumps, or stains—was apparent during the site reconnaissance. Moreover, much of the concrete basement floor was stained from standing water and mold growth, and, given the elapsed time since the tank was likely removed from the basement, any staining that may have resulted from a release may no longer be visible. In addition, evidence of historic coal usage was observed. Given the age of the building, it is likely that the boilers were converted from coal to fuel oil before their ultimate conversion to natural gas. Because of the inability to locate documentation of any tank removal and any associated cleanup or removal activity, a release from a former fuel oil storage tank cannot be precluded.
- According to a previous Phase I ESA conducted on the subject property, the lot was graded with unknown fill during its construction between 1889 and 1955 (Tetra Tech 2008).
- All rooms in the West High Complex and West High Annex buildings were visually assessed for the presence of LBP, ACBM, and mold-impacted materials. Visual assessments found suspected LBP in poor condition, suspected ACBM in severely damaged condition, and visible heavy mold growth in multiple areas. In addition to the hazardous materials listed above, PCBs may be present in caulking associated with windows, doors and masonry columns. Based on recent EPA guidance, caulking containing PCBs is a concern in buildings constructed or renovated between 1950 and 1978.

# 8.0 OPINIONS

The START EP has determined that the inquiry has identified conditions indicative of releases or threatened releases of petroleum products or hazardous substances. Three RECs to the subject property were identified from review of historic records, review of environmental databases, site reconnaissance, or interviews—as described in Section 8:

- Probable previous storage of fuel oil and presence of an AST or UST pose a REC to the subject property.
- According to a previous Phase I ESA conducted on the subject property, the lot was graded with unknown fill during its construction between 1889 and 1955. The age and unknown origin of this fill material pose a REC to the subject property.
- The presence of suspected LBP in poor condition, suspected ACBM in severely damaged condition, visible heavy mold growth and possible PCBs in door, window and masonry columns poses a REC to the subject property.

# 9.0 CONCLUSION AND RECOMMENDATIONS

START has performed a Phase I ESA in conformance with the USEPA Task Order No. 0163 SOW for a TBA and limitations of ASTM E 1527-05 for the subject property at 1810 and 1829 Madison Avenue, Kansas City, Jackson County, Missouri. Any exceptions to, or deletions from, this practice are described in Section 1.4 of this report. This determination is based on site reconnaissance and interviews with EPA personnel.

START offers the following recommendations:

- A limited Phase II ESA TBA at the subject property to verify the presence or absence of (1) any fuel tanks or areas impacted by releases from such tanks, or (2) contamination associated with unidentified fill materials, at the subject property.
- A full survey for LBP, ACBM, PCBs (in caulking), and mold-impacted materials, including sampling to definitively identify any suspected hazardous materials and to determine the genus and species of observed mold growths. The full survey will be submitted to the EPA in a separate report.

10.0 CERTIFICATION STATEMENT

The resume of the environmental assessor who conducted the site reconnaissance and prepared the report,

and the resume of the environmental professional who oversaw completion of this work, are provided in

Appendix D. We declare that, to the best of our professional knowledge and belief, we meet the

definition of Environmental Professional as defined in 40 CFR 312.10 of this part. We have the specific

qualifications based on education, training, and experience to assess a subject property of the nature,

history, and setting of the subject property. We have developed and performed the appropriate inquiries

in conformance with the standards and practices set forth in 40 CFR Part 312, and attest to the

completeness and accuracy of the information contained in this report.

We appreciate the opportunity to work with you on this project. If you have any questions concerning the

findings and conclusions contained in this report, please call Project Manager Jeffrey Mitchell at

(816) 412-1773 or the environmental professional performing this assessment, Ms. Rachel Norton at

(816) 412-1783.

**Environmental Professional** 

Tachel TNorton

Rachel Norton

**Environmental Scientist** 

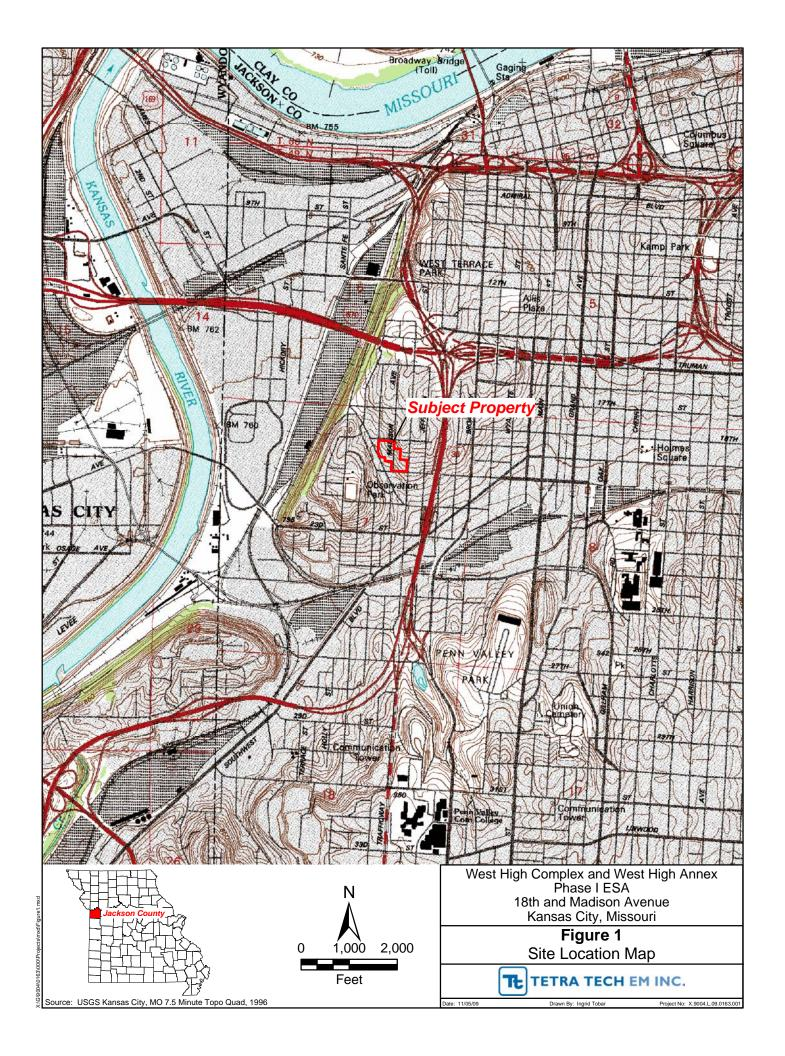
30

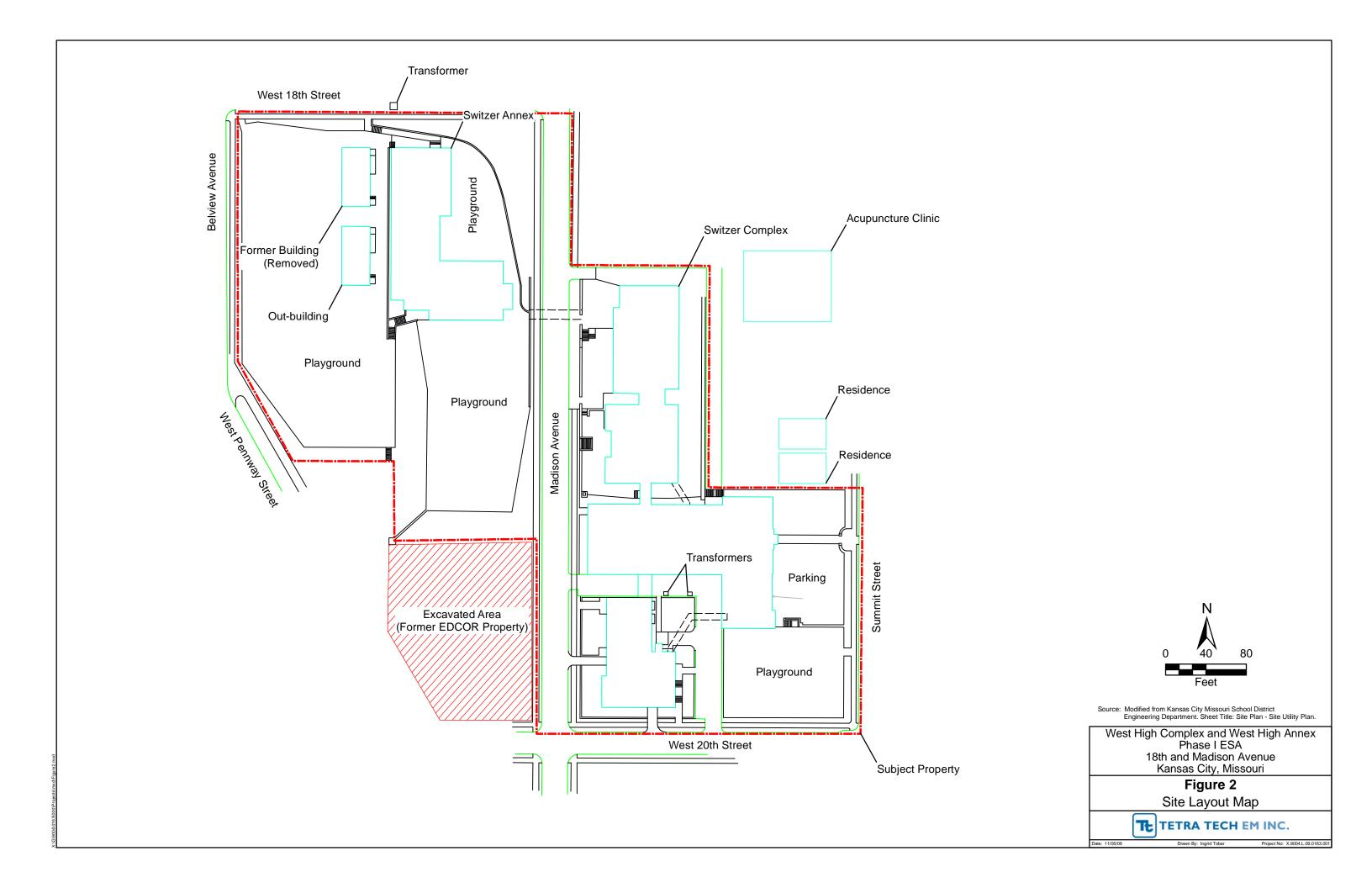
#### 11.0 REFERENCES

- ASTM International (ASTM). 2005. Standard Practice for Environmental Site Assessments: Phase I Environmental Site Assessment Process E 1527-05.
- Center for Applied Research and Environmental Systems (CARES). 2008. "Missouri Interactive Maps." Accessed October 5. On-line address: <a href="http://ims.missouri.edu/moims/step1.AOI/countylist.asp">http://ims.missouri.edu/moims/step1.AOI/countylist.asp</a>
- Environmental Data Resources, Inc. (EDR). 2009. EDR Radius Map with GeoCheck<sup>®</sup>. October 2.
- Tetra Tech EMI (Tetra Tech). 2008. "Phase I Environmental Site Assessment, 1810 and 1829 Madison Avenue." October 13.
- U.S. Department of Agriculture in cooperation with the Soil Conservation Service. 1984. *Soil Survey of Jackson County, Missouri*. September.
- U.S. Geological Survey (USGS). 1996. Kansas City, Missouri Quadrangle, USGS 7.5-minute topographic series.
- USGS. 1997. Groundwater Atlas of the United States: Kansas, Missouri, and Nebraska. Modified May 2002. Accessed November 2009. On-line address: <a href="http://pubs.usgs.gov/ha/ha730/gwa.html">http://pubs.usgs.gov/ha/ha730/gwa.html</a>

# APPENDIX A FIGURES

FIGURE 1 SITE VICINITY MAP FIGURE 2 SITE LAYOUT MAP





## APPENDIX B PREVIOUS ENVIRONMENTAL REPORT

## Phase I Environmental Site Assessment Switzer Annex and Switzer Complex

1810 and 1829 Madison Avenue Kansas City, Jackson County, Missouri





### Prepared for **The School District of Kansas City, Missouri** 1211 McGee Street Kansas City, Missouri 64106



Prepared by **Tetra Tech, Inc.**415 Oak Street
Kansas City, Missouri 64106

October 13, 2008



### Phase I Environmental Site Assessment **Switzer Complex and Switzer Annex** 1810 and 1829 Madison Avenue Kansas City, Jackson County, Missouri



Prepared for **The School District of Kansas City, Missouri** 1211 McGee Street Kansas City, Missouri 64106



Prepared by **Tetra Tech, Inc.** 415 Oak Street Kansas City, Missouri 64106

October 13, 2008



### **CONTENTS**

| <b>Section</b> |   | <b>Page</b> |
|----------------|---|-------------|
| EXECUTIVE      | SUMMARY   | 1           |
| Section 1 IN   | TRODUCTION  | 3           |
| 1.1            | PURPOSE   | 3           |
| 1.2            | SCOPE OF WORK   | 4           |
| 1.3            | SIGNIFICANT ASSUMPTIONS   | 4           |
| 1.4            | DEVIATIONS  | 4           |
| 1.5            | LIMITATIONS AND EXCEPTIONS  | 5           |
| 1.6            | SPECIAL TERMS AND CONDITIONS                                      | 5           |
| 1.7            | STATEMENT OF USER RELIANCE  | 5           |
| 1.8            | STATEMENT OF QUALIFICATIONS                                       | 6           |
| Section 2 SIT  | E DESCRIPTION   | 7           |
| 2.1            | SUBJECT PROPERTY LOCATION AND LEGAL DESCRIPTION                   | 7           |
| 2.2            | SITE AND VICINITY GENERAL CHARACTERISTICS                         | 8           |
| 2.3            | CURRENT AND PAST USES OF THE SUBJECT PROPERTY                     | 8           |
| 2.4            | DESCRIPTIONS OF STRUCTURES, ROADS, OTHER IMPROVEMENTS ON THE SITE | 8           |
| 2.5            | CURRENT AND PAST USES OF ADJOINING/SURROUNDING PROPERTIES         | 8           |
| 2.6            | GEOLOGIC, HYDROGEOLOGIC, HYDROLOGIC, AND TOPOGRAPHIC CONDITIONS   | 9           |
| Section 3 US   | ER-PROVIDED INFORMATION   |             |
| 3.1            | SUMMARY OF TITLE INFORMATION                                      | 11          |
| 3.2            | ENVIRONMENTAL LIENS OR ACTIVITY AND USE LIMITATIONS               |             |
| 3.3            | SPECIALIZED KNOWLEDGE   |             |
| 3.4            | OWNER, SUBJECT PROPERTY MANAGER, AND OCCUPANT                     |             |
|                | INFORMATION   |             |
| 3.5            | REASON FOR PERFORMING PHASE I ESA                                 |             |
| Section 4 SIT  | E RECONNAISSANCE  | 12          |
| 4.1            | METHODOLOGY AND LIMITING CONDITIONS                               | 12          |
| 4.2            | GENERAL SITE SETTING  | 12          |
| 4.3            | SPECIFIC RECONNAISSANCE ITEMS                                     |             |
| 4.4            | HAZARDOUS MATERIALS ASSESSMENT                                    | 16          |
| 4.5            | VICINITY RECONNAISSANCE   | 18          |
| Section 5 IN   | TERVIEWS  | 19          |
| 5.1            | INTERVIEW WITH OWNER  | 19          |
| 5.2            | INTERVIEW WITH KEY SITE MANAGER                                   | 19          |
| 5.3            | INTERVIEW WITH CURRENT OCCUPANTS                                  | 20          |
| 5.4            | INTERVIEW WITH PAST SUBJECT PROPERTY OWNERS/OCCUPANTS             | 20          |
| 5.5            | INTERVIEW WITH OCCUPANTS OF NEIGHBORING PROPERTIES                | 20          |
| 5.6            | INTERVIEW WITH LOCAL GOVERNMENT OFFICIALS                         | 20          |
|                |   |             |

### **CONTENTS** (Continued)

| <b>Section</b> |  | <u>Page</u> |
|----------------|--|-------------|
| Section 6      | RECORDS REVIEW   | 21          |
| 6.             | 1 ENVIRONMENTAL RECORDS SOURCES  | 21          |
| 6.             |  | 26          |
| 6.             | 3 HISTORICAL USE INFORMATION FOR THE SUBJECT PROPERTY AND ADJOINING PROPERTIES | 26          |
| Section 7      | FINDINGS   |             |
| Section 8      | OPINIONS   | 32          |
| Section 9      | CONCLUSION AND RECOMMENDATIONS   | 33          |
| Section 10     | CERTIFICATION STATEMENT  | 34          |
| Section 11     | REFERENCES   | 35          |
|                | APPENDICES   |             |
| APPENDI        | X A FIGURES  |             |
| APPENDI        | X B USER-PROVIDED INFORMATION  |             |
| APPENDI        | X C HISTORICAL USE DOCUMENTATION   |             |
| APPENDI        | X D ASSESSOR AND ENVIRONMENTAL PROFESSIONAL RESUMES                            |             |
| APPENDI        | X E SITE PHOTOGRAPHS   |             |
| APPENDI        | X F HAZARDOUS MATERIALS ASSESSMENT TABLES                                      |             |
| APPENDI        | X G INTERVIEW DOCUMENTATION  |             |
| APPENDI        | X H EDR RADIUS MAP WITH GEOCHECK® REPORT                                       |             |
|                |  |             |
|                | TABLES   |             |
| TABLE 1        | EDR DATABASE NON-RECS  | 22          |
| TABLE 2        | SUMMARY OF AERIAL PHOTOGRAPHS  | 27          |
| TABLE 3        | SUMMARY OF TOPOGRAPHIC MAPS  | 28          |

**EXECUTIVE SUMMARY** 

This Phase I Environmental Site Assessment (ESA) was conducted by Tetra Tech, Inc., (Tetra Tech) for the School District of Kansas City, Missouri (KCMSD), in accordance with the Standard Practice for Environmental Site Assessments: Phase I ESA Process, ASTM International (ASTM) designation E 1527-05 (ASTM 2005); the September 10, 2008, Scope of Work (SOW); and otherwise in compliance with the U.S. Environmental Protection Agency's (EPA) "All Appropriate Inquiries" Rule ("AAI Rule") (40 *Code of Federal Regulations* [CFR] Part 312) for the subject property located at 1810 and 1829 Madison Avenue, Kansas City, Jackson County, Missouri.

KCMSD is in the process of selling the subject property, site of the former Switzer Complex and Switzer Annex. The Switzer Complex and Switzer Annex are two unused school buildings surrounded by high-density residential and commercial development. The subject property is the Switzer Annex area and the Switzer Complex area, which are contiguous properties opposite each other across Madison Avenue. The Switzer Annex area is an approximately 2.4-acre area and the Switzer Complex area is an approximately 2.24-acre area. The subject property is roughly bounded by W. 18<sup>th</sup> Street on the north, Summit Street on the east, W. 20<sup>th</sup> Street on the south, and Belleview Avenue and West Pennway on the west. The subject property is owned by School District of Kansas City, Missouri, Building Corporation, a not-for-profit corporation. A school operated on portions of the subject property from 1889 to 2005. Mr. Gil Mont is considered the key site manager for the subject property.

The subject property currently includes two unused school buildings, their outbuildings, and grounds, surrounded by high-density residential and commercial development. The grounds include playgrounds and parking areas. The grounds south of the building include, from north to south, a brick-paved area, a circular drive, and an asphalt playground within the circular drive.

This assessment has revealed evidence of one recognized environmental condition (REC) in connection with the subject property based on available information. Fuel oil likely was stored in at least one aboveground storage tank (AST) or underground storage tank (UST) in the Switzer Complex building. Any tank has since been removed. The condition of the floor in the basement, which had standing water and mold growth, prevented any assessment of staining or possible release. Tetra Tech was unable to obtain any documentation related to the removal or closure of an AST or UST. Given the amount of time that has passed since any tank has been removed and lack of information obtained regarding closure, a release from a former tank cannot be precluded. The probable storage of fuel oil and the presence of an AST or UST poses a REC to the subject property.

In addition to the REC related to the former AST and UST, Tetra Tech identified an additional environmental concern. All rooms in the Switzer buildings were visually assessed for the presence of lead-based paint (LBP), asbestos-containing building materials (ACBM), and mold-impacted materials. Visual assessments found suspected LBP in poor condition, suspected ACBM in severely damaged condition, and visible heavy mold growth in areas throughout the Switzer building. The presence of suspected LBP in poor condition, suspected ACBM in severely damaged condition, and visible heavy mold growth pose an environmental concern for the subject property.

Tetra Tech offers the following recommendations:

- Tetra Tech recommends a further search for documentation related to the removal of any ASTs or USTs from the Switzer Complex building. If documentation cannot be located or if documentation cannot preclude a release from any AST or UST, Tetra Tech recommends limited sub-slab sampling for fuel-oil range petroleum hydrocarbons in the areas around basement floor drains.
- Tetra Tech recommends a full survey for LBP, ACBM, and mold-impacted materials, including sampling to definitively identify any suspected hazardous materials and to determine the genus and species of observed mold growths.

SECTION 1
INTRODUCTION

On September 10, 2008, Tetra Tech, Inc., (Tetra Tech) was authorized by Ms. Cheri Medina, Associate Superintendent of Operations of the School District of Kansas City, Missouri, (KCMSD) to conduct a Phase I Environmental Site Assessment (ESA) of the Switzer Annex and Switzer Complex (Switzer) property. KCMSD also requested a visual assessment of the presence of potential hazardous materials at the Switzer property—in particular, lead-based paint (LBP), asbestos-containing building material (ACBM), and mold-impacted materials. The approximately 4.6-acre Switzer property, herein referred to as the "subject property," is at 1810 and 1829 Madison Avenue, Kansas City, Missouri (see Figure 1 and Figure 2, Appendix A). The subject property consists of two unused school buildings surrounded by high-density residential and commercial development.

#### 1.1 PURPOSE

The goal of this ESA is to identify recognized environment conditions (REC) associated with the subject property. As defined by ASTM, RECs are the presence or likely presence of any hazardous substances or petroleum products on a subject property under conditions that indicate an existing release, a past release, or a material threat of release of any hazardous substances or petroleum products into structures on the subject property or into the ground, groundwater, or surface water of the subject property. The term includes hazardous substances or petroleum products, even under conditions in compliance with laws. The term is not intended to include de minimis conditions that generally do not present a material risk of harm to public health or the environment and that generally would not be the subject of an enforcement action if brought to the attention of appropriate governmental agencies (Section 1.1.1 E 1527-05, ASTM 2005). Historical recognized environmental conditions (HREC) are environmental conditions that in the past would have been considered RECs, but that may or may not be considered RECs currently (Section 3.2.39 E 1527-05, ASTM 2005).

This ESA is intended to satisfy one of the requirements for the innocent landowner defense, the contiguous property exemption, and the bona fide prospective purchaser exemption to Comprehensive Environmental Response, Compensation, and Liability Act (CERCLA) liability: that is, the practices that constitute "all appropriate inquiry into the previous ownership and uses of the subject property consistent with good customary practice," as defined in 42 U.S. Code Section 9601 (35)(B).

In addition to identifying RECs associated with the subject property, this report is also designed to identify the presence of potential hazardous materials at the subject property—in particular, LBP, ACBM,

and mold-impacted materials. This assessment is based on visual observation only. No samples of potential hazardous materials were collected or analyzed as part of this ESA.

1.2 SCOPE OF WORK

The scope of work (SOW), based on ASTM E 1527-05 Environmental Site Assessments: Phase I Environmental Site Assessment Process, and the SOW attached to the contract approved by Ms. Medina on September 10, 2008, is to identify RECs to the subject property and to visually assess for possible presence of potential hazardous materials (i.e., LBP, ACBM, and mold-impacted materials) at the subject property. Phase I ESAs typically are conducted in a four-phase process, including: records review; site reconnaissance; interviews with current owners and occupants of the subject property, and local government agencies; and preparation of a report. Section 11 lists sources referenced during this

investigation.

Any items listed in the ASTM standard that the report does not specifically identify as present can be assumed not present within the subject property or within such distance to the subject property as to be of potential concern to the subject property. Any item mentioned but not specifically identified as a REC

can be assumed not a REC to the subject property.

1.3 SIGNIFICANT ASSUMPTIONS

The following are beyond the scope of this evaluation: sampling and analysis for radon in indoor air and for lead in water, soil, and groundwater; evaluations of indoor and/or outdoor air quality, regulatory compliance, industrial hygiene, and noise impacts; and identification of geological or geotechnical

hazards.

1.4 **DEVIATIONS** 

Deletions or deviations from ASTM E 1527-05 are as follows. For each deviation noted, the Tetra Tech Environmental Professional (EP) has conducted an analysis of the data gaps or failures, and impacts of these on Tetra Tech's ability to render an opinion regarding conditions indicative of releases or threatened

releases of petroleum products or hazardous substances.

No historical records were available for the period from 1889, year of the initial property transfer, to 1924. Beginning in 1924, the year of the earliest available historical record, a time gap of more than 5 years was noted in available historical information between 1940 and 1952. Based on the consistent, observed use of the subject property in all reviewed historical information, the presence of time gaps does not impact Tetra Tech's ability to render an opinion regarding RECs.

• Because of the age of the property, interviews with previous land owners, operators, or occupants were not possible. The key site manager has been the facilities manager for 3 years and the employee of longest standing in his department has worked for KCMSD for approximately 10 years. Tetra Tech was not provided access to or contact information for any previous facilities managers. The EP believes that information likely to be obtained from past owners, operators, or occupants of the subject property likely would not be additional to that obtained from other resources.

#### 1.5 LIMITATIONS AND EXCEPTIONS

This report was compiled based partially on information supplied to Tetra Tech from outside sources and other information in the public domain. The conclusions and opinions herein are based on the information Tetra Tech obtained in compiling the report. This information is on file at Tetra Tech's office in Kansas City, Missouri. Tetra Tech makes no warranty as to the accuracy of statements made by others which may be contained in the report, nor are any other warranties or guarantees, expressed or implied, included or intended by the report except that it has been prepared in accordance with the current generally accepted practices and standards consistent with the level of care and skill exercised under similar circumstances by other professional consultants or firms performing the same or similar services. Because the facts forming the basis for the report are subject to professional interpretation, differing conclusions could be reached. Tetra Tech does not assume responsibility for the discovery and elimination of hazards that could possibly cause accidents, injuries, or damage. Compliance with submitted recommendations or suggestions does not assure elimination of hazards or the fulfillment of client's obligations under local, state, or federal laws or any modifications or changes to such laws. None of the work performed hereunder shall constitute or be represented as a legal opinion of any kind or nature, but shall be a representation of findings of fact from records examined.

#### 1.6 SPECIAL TERMS AND CONDITIONS

The terms and conditions set forth in Tetra Tech's contract with KCMSD shall govern this engagement.

#### 1.7 STATEMENT OF USER RELIANCE

Representatives of KCMSD and their representatives at Block and Co. (Block) are the only parties that have been involved in shaping the scope of services needed to satisfactorily manage risks from their points of view; therefore, KCMSD and Block, any subsidiaries, affiliates, and any lender of these aforementioned parties with respect to the subject property, are considered beneficiaries of this report. Reliance on this report by parties other than these may result in reliance on assumptions whose extent and nature could distort the meaning and impact of the estimates given in this report. This could result in misinterpretation of these estimates and unwise actions based on those misinterpretations. As such, no

The presentation of this information does not bind Tetra Tech EMI to any professional reliance by a reader or recipient other than the report beneficiaries.

parties except KCMSD and Block, any subsidiaries, affiliates, and any lender of these aforementioned

parties with respect to the subject property, should rely upon estimated potential of hazardous materials at

the subject property. With the consent of KCMSD and Block, Tetra Tech is available to work with other

parties in developing probability estimates, given other parties' unique risk management concerns.

1.8 STATEMENT OF QUALIFICATIONS

Tetra Tech is a leading provider of specialized management consulting and technical services in three

principal business areas: resource management, infrastructure, and communications. The Company's

clients include a diverse base of public and private sector organizations serviced through more than

150 offices located in the United States and internationally.

Tetra Tech's Kansas City, Missouri, office has a staff of approximately 55 environmental professionals.

The Company's technical staff has demonstrated competence and ability in preparing environmental

assessments through long-term working relationships with local commercial firms and government

agencies.

Tetra Tech has conducted environmental assessments at a wide variety of properties including industrial,

manufacturing, commercial, and residential sites. Tetra Tech has performed Phase I ESAs for banks,

private developers, county and city agencies, and commercial firms.

Tetra Tech personnel are well trained and have extensive experience acquiring and interpreting collected

data. Data gathering efforts focus on historical aspects of site activities that would contribute to spills,

leaks, or disposal of hazardous materials and petroleum products. Identifying contaminant issues that

could impede development of the site, through either high costs or remedial actions, is a goal of data

gathering and interpretation. Tetra Tech also identifies potential sources of contamination in the areas

adjacent to the site, such as leaking underground storage tanks (LUST) that could impact the site, and

therefore become a REC.

Tetra Tech. Inc.

415 Oak Street

SECTION 2 SITE DESCRIPTION

This section provides a brief description of the subject property and the physical setting based on information obtained from KCMSD and a records review prior to the site reconnaissance. Observations during the site reconnaissance regarding current land use of the subject property and adjoining facilities are described in Section 4. Site Reconnaissance.

2.1 SUBJECT PROPERTY LOCATION AND LEGAL DESCRIPTION

The subject property is currently two unused school buildings surrounded by high-density residential and commercial development (see Figure 1, Appendix A). The title for the parent parcel is vested in the School District of Kansas City, Missouri, Building Corporation, a not-for-profit corporation (Tracts I and II, which contain the main Switzer buildings) and KCMSD (Tracts III through XIV). The approximate latitude and longitude of the subject property are 39° 5' 24.5'' north and 94° 35' 39.4'' west, respectively. The legal description of the Switzer Annex area is:

All of Lot 170, and all of Lots 185 through 192, inclusive, Block 7, except those parts in streets, Jarboe's Addition, a subdivision in Kansas City, Jackson County, Missouri, together with the vacated alley adjoining said Lots, plus Lots 165 through 169, inclusive, Block 7, Jarboe's Addition, a subdivision in Kansas City, Jackson County, Missouri, plus Lots 171 through 174, inclusive, Block 7, Jarboe's Addition, a subdivision in Kansas City, Jackson County, Missouri

The legal description of the Switzer Complex area is:

The South 13 feet of 1ot 201, and Lots 202 through 212, Block 8, Jarboe's Addition, a subdivision in Kansas City, Jackson County, Missouri, together with the vacated alley adjoining said Lots, and also together with Lots 213 through 217 and the South 10 feet of Lot 218, Block 8, Jarboe's Addition, a subdivision in Kansas City, Jackson County, Missouri, together with the vacated alley East of and adjoining said Lots

The description of the parent parcel is included in Exhibit A of Appendix B.

The subject property is the Switzer Annex area and the Switzer Complex area, which are contiguous properties opposite each other across Madison Avenue (see Figure 1 and Figure 2, Appendix A). The Switzer Annex area is an approximately 2.4-acre area bounded by W. 18<sup>th</sup> Street on the north, Madison Avenue on the east, Lots 175 through 178 of Block 7 (an excavated area) on the south, and Belleview Avenue and West Pennway on the west. The Switzer Complex area is an approximately 2.24-acre area bounded by Lots 219 and 201 of Block 8 on the north, Summit Street on the east, W. 20<sup>th</sup> Street on the south, and Madison Avenue on the west.

Tetra Tech, Inc. 415 Oak Street Kansas City, Missouri 64106 2.2 SITE AND VICINITY GENERAL CHARACTERISTICS

The subject property includes two unused school buildings, their outbuildings, and grounds, surrounded

by high-density residential and commercial development, within 0.25 mile of the subject property.

2.3 CURRENT AND PAST USES OF THE SUBJECT PROPERTY

The subject property includes two unused school buildings, their outbuildings, and grounds. Property

valuation records reviewed show the Switzer Complex property was transferred for construction of a

school as early as 1889 and was used until 2006, and the Switzer Annex property was transferred for

construction as early as 1955 and used until at least 2000 (Bliss-Dibble Joint Venture [Bliss-Dibble]

2008a, 2008b).

2.4 DESCRIPTIONS OF STRUCTURES, ROADS, OTHER IMPROVEMENTS ON THE

SITE

The Switzer Complex portion of the subject property was a public school or educational facility from as

early as 1889 until 2006. The Switzer Annex portion of the subject property was a public school from as

early as 1955 until at least 2000. The subject property currently is two unused school buildings, their

outbuildings, and grounds. The Switzer Annex and Switzer Complex buildings are connected by a tunnel

under Madison Avenue.

The Switzer Annex building consists of two occupied floors, and an attic, and a basement below grade,

with a total building area of 27,260 square feet (Bliss-Dibble 2008a). The grounds north, west, and south

of the building are an asphalt playground, with a portable outbuilding west of the main building.

The Switzer Complex building consists of four occupied floors, an attic, a basement, and subbasement,

with a total building area of 111,042 square feet (Bliss-Dibble 2008b). The original structure was

constructed in 1889. Three additional structures were added to the original building between 1889 and

1909, between 1909 and 1940, and between 1952 and 1955 (see Section 6.3 for additional discussion).

All four buildings are connected by interior hallways and by basement and subbasement structures. The

grounds south and east of the building are asphalt parking areas.

2.5 CURRENT AND PAST USES OF ADJOINING/SURROUNDING PROPERTIES

The area surrounding the subject property is high-density residential and commercial development.

Aerial photographs, fire insurance maps, and other records reviewed (see Appendix C), show that this

land use has remained consistent since at least 1895.

Tetra Tech. Inc.

GEOLOGIC, HYDROGEOLOGIC, HYDROLOGIC, AND TOPOGRAPHIC 2.6 CONDITIONS

The following sections describe the environmental setting of the subject property and surrounding area.

2.6.1 **Topography** 

The subject property is depicted on the United States Geological Survey (USGS) Kansas City, Missouri

Topographic Quadrangle Map 7.5-minute series (USGS 1996). The subject property is approximately

845 feet above mean sea level (msl) at its lowest point at the southwestern corner of the subject property

and about 910 feet above msl at its highest point on the northeastern corner of the subject property. The

overall topographic gradient slopes southwest. Based on site reconnaissance conducted by Tetra Tech

personnel on October 2, 2008, the subject property drains into storm sewers on the southwest corner of

the subject property.

2.6.2 **Geologic Setting** 

The subject property is located in Jackson County in western Missouri. According to the Center for

Applied Research and Environmental Systems (CARES), the bedrock geology at the subject property is

the Kansas City Group of the Missourian series of the Pennsylvanian system (CARES 2008). The Kansas

City Group consists of interbedded sandstones, limestones, and shales. The bedrock at the subject

property is topped by a clayey-silt and silty-clay decomposition residuum (CARES 2008).

Soils on the subject property have been mapped as upland Urban Land, with slopes of 9 to 14 percent

(United States Department of Agriculture 1984). The complex consists of strongly sloping areas where

more than 85 percent of the surface is covered by asphalt, concrete, buildings, or other impervious

material.

2.6.3 Hydrogeology

Based on information obtained from the USGS Groundwater Atlas of the United States (USGS 1997), the

subject property is in an area in which the most important aquifer system is the surficial aquifer, an

unconfined aquifer found in stream-valley sands and gravels. Recharge to the stream-valley aquifer is by

infiltration of precipitation, seepage of water from the Missouri River to the aquifer during periods of

high streamflow, and inflow from bedrock aquifers. Discharge from the aquifer is by evapotranspiration,

withdrawals by wells, and seepage to the Missouri River during periods of low streamflow. The general

direction of water movement in the stream-valley aquifer is downstream and toward the stream.

The EDR database search found 42 registered USGS wells, and no registered state or public water supply wells, within a 1-mile radius of the subject property (EDR 2008). All but four of the USGS wells are in the Kansas River bottoms, at elevations approximately 100 feet below the subject property. None of the four wells at elevations comparable to that of the subject property had recorded water level measurements. Given the lack of reported static water levels for wells, no definitive, site-specific groundwater flow information could be determined. Based on a review of topographic maps, the regional topographic gradient in the area of the subject property is toward the west and northwest. In the absence of site-specific data or other indicators, the direction of shallow groundwater flow can be inferred from the regional topographic slope and is, therefore, inferred to the west and northwest. Definitive groundwater flow can be accurately determined only through collection of site-specific groundwater elevation data.

#### 2.6.4 Hydrology

Surface water in the site vicinity appears to follow surface topography and either infiltrates the ground or flows south and southwest toward the Kansas River.

**SECTION 3 USER-PROVIDED INFORMATION** 

The following section summarizes information (if any) provided by KCMSD with regard to the ESA.

Copies of user-provided information referenced in the following sections are included as Appendix B.

3.1 SUMMARY OF TITLE INFORMATION

KCMSD provided information related to the title for the subject property. A copy of this information is

in Appendix B. No RECs were indicated from a review of this information.

3.2 ENVIRONMENTAL LIENS OR ACTIVITY AND USE LIMITATIONS

KCMSD was not aware of any information regarding subject property environmental liens or activity and

use limitations, and no indications of environmental liens or activity and use limitations were noted in the

title information provided by KCMSD.

3.3 SPECIALIZED KNOWLEDGE

KCMSD provided the most recent Asbestos Hazard Emergency Response Act (AHERA) triennial report

for the subject property, dated April 2001. The triennial report confirmed the presence of damaged and

significantly damaged ACBM in the school building on the subject property. Damaged ACBM in the

school building does pose an environmental concern for the subject property. Section 4.4 provides

additional information about ACBM at the subject property. The AHERA report is not included as an

attachment, but can be requested through the KCMSD legal department.

3.4 OWNER, SUBJECT PROPERTY MANAGER, AND OCCUPANT INFORMATION

According to information provided by KCMSD, the subject property is owned by School District of

Kansas City, Missouri, Building Corporation, a not-for-profit corporation. Mr. Gil Mont is the facilities

manager with oversight of the Switzer property and is considered the key site manager for the subject

property.

3.5 REASON FOR PERFORMING PHASE I ESA

According to KCMSD, this Phase I ESA was requested to support the proposed sale of the Switzer Annex

and Switzer Complex properties.

11 Switzer Complex and Annex, Phase I Environmental Site Assessment

Kansas City, Missouri 64106

The presentation of this information does not bind Tetra Tech EMI to any professional reliance by a reader or recipient other than the report beneficiaries.

**SECTION 4** SITE RECONNAISSANCE

The Phase I ESA site reconnaissance was conducted on October 2, 2008, by Ms. Heather Wood, Tetra

Tech Environmental Professional. The visual hazardous materials assessment was conducted on

October 2 and 3, 2008, by Mr. Jeffrey Mitchell, Ms. Rachel Treanor, and Ms. Michelle Nicholson. All

are AHERA-certified asbestos inspectors, and Mr. Mitchell and Ms. Treanor are both Missouri-certified

lead inspectors. Resumes for Ms. Wood, Mr. Mitchell, Ms. Treanor, and Ms. Nicholson are included as

Appendix D.

4.1 METHODOLOGY AND LIMITING CONDITIONS

The site reconnaissance consisted of a visual inspection of the subject property in accordance with the

requirements set forth in 40 Code of Federal Regulations (CFR) Part 312, and observations of the

perimeter area of the subject property to determine the presence of objects of environmental concern.

Access was available to all areas of the subject property.

Photographic documentation of the site reconnaissance is in Appendix E.

4.2 **GENERAL SITE SETTING** 

The following sections describe the subject property's current and past use and exterior and interior

features.

4.2.1 **Site Description** 

The subject property is at 1810 and 1829 Madison Avenue, Kansas City, Jackson County, Missouri. The

subject property includes two unused school buildings, their outbuildings, and grounds, surrounded by

high-density residential and commercial. .

4.2.2 **Current and Past Site Use** 

Property valuation records reviewed show the Switzer Complex property was transferred for construction

of a school as early as 1889 and was used until 2006, and the Switzer Annex property was transferred for

construction as early as 1955 and used until at least 2000. The subject property currently is unused.

Kansas City, Missouri 64106

4.2.3 Exterior Observations

The Switzer Complex building consists of four structures connected by interior hallways and by basement

and subbasement structures. The grounds south and east of the building are asphalt parking areas

(Photographs 1 through 7, Appendix E). The Switzer Annex building is surrounded on all sides by an

asphalt playground, with a portable outbuilding west of the main building (Photographs 8 through 11,

Appendix E). The subject property is surrounded on all sides by commercial and high-density residential

development (see Photographs 12 through 18, Appendix E).

4.2.4 Interior Observations

Access to interior areas of the Switzer buildings was during the site reconnaissance of October 2 and 3,

2008. Interior areas of the Switzer Complex building were consistent with a school building. Corridors

provide access to individual classrooms on floors 1 and 2 of the facility. The attic was accessed form the

second floor. Concrete floors, plaster walls, drop ceilings and ceiling tiles, and some drywall were the

interior building materials observed. A significant amount of the facilities overall footprint is on the

lower levels, on the ground, basement, and gymnasium floors. A complex series of corridors, restrooms,

balconies, and storage areas are on the lower ground floor in proximity to the gymnasiums. In addition, a

former dance studio and band room are on the lower gymnasium level. A swimming pool and associated

locker and restrooms, storage, and tunnels are located on the basement level of the Switzer Complex

facility. Tunnels provide access and utility conduits from Switzer Complex to the Switzer Annex.

The Switzer Annex is a newer facility. Neither the attic nor the basement was accessible at the Switzer

Annex. Corridors provide access to individual classrooms on floors 1 and 2 of the facility. The floors are

tiled, and drop ceiling tiles were observed. A cafeteria and restrooms were observed.

4.3 SPECIFIC RECONNAISSANCE ITEMS

The following sections are related to items observed during reconnaissance.

4.3.1 Hazardous Substances and Petroleum Products

A 55-gallon plastic drum of Polar RV antifreeze was observed on the first floor of the Switzer Annex (see

Photograph 36, Appendix E). No other evidence of hazardous substances or petroleum products was

noted on the subject property.

.

Tetra Tech. Inc.

415 Oak Street

The presentation of this information does not bind Tetra Tech EMI to any professional reliance by a reader or recipient other than the report beneficiaries.

4.3.2 Hazardous Waste

Old computer monitors were observed in rooms throughout the facility (see Photographs 19 through 24,

Appendix E). Given the condition of the monitors and the condition of the rooms in which they were

stored, it is likely that the monitors are no longer useable and should be considered waste. Waste

computer monitors may contain regulated amounts of lead and be hazardous waste if disposed of. Waste-

like cleaning chemicals and off-specification paint also were observed in rooms throughout the facility

(see Photographs 25 through 38, Appendix E). Waste-like cleaning chemicals and off-specification paint

may be characteristically ignitable or toxic hazardous waste. Although monitors and waste-like cleaning

chemicals and paint may be hazardous waste, their presence on the subject property does not constitute a

release or material threat of release to the subject property is considered a de minimis condition.

4.3.3 Landfills, Dumps, Burials, or Solid Waste Disposal

No landfills, dumps, or evidence of burial activities was observed at the proposed lease property or

subject property. Significant amounts of waste-like educational supplies remain in the building from

when it was in use (see Photographs 39 through 45, Appendix E). Tetra Tech did not observe any

uncontrolled dumping at the property.

4.3.4 Storage Tanks

**Underground Storage Tanks** 

No visual evidence of past or present on-site underground storage tanks (UST)—including pipes, pumps,

or stains—was apparent during the site reconnaissance.

**Aboveground Storage Tanks** 

No visual evidence of past or present on-site aboveground storage tanks (AST)—including pipes, pumps,

or stains—was apparent during the site reconnaissance.

4.3.5 Polychlorinated Biphenyls (PCB)-containing Equipment

Utility poles on the south side of the building had four electric transformers, all of which were labeled

"non-PCB" (see Figure 2, Appendix A; Photographs 46 and 47, Appendix E). A utility pole on the north

boundary of the subject property had one pole-mounted transformer, which was not labeled non-PCB.

Tetra Tech, Inc. 415 Oak Street 14 Switzer Complex and Annex, Phase I Environmental Site Assessment 1810 and 1829 Madison Avenue Kansas City, Missouri

103S0684.02

Kansas City, Missouri 64106

The presentation of this information does not bind Tetra Tech EMI to any professional reliance by a reader or recipient other than the report beneficiaries.

Although this transformer may contain PCBs, it was all in good condition, with no evidence of leaks. The

presence of pole mounted transformers do not pose a REC to the subject property.

4.3.6 Heating, Ventilation, and Air Conditioning System and Fuel Source

The Switzer Complex building is heated by natural-gas powered boilers. Access to the boilers is from the

basement and ground floor levels. Evidence of historic coal usage was observed. A large metal hatch

door was observed in the boiler room but was not opened. Given the age of the building, it is likely that

the boilers were converted from coal to fuel oil before their ultimate conversion to natural gas.

Boilers were not observed in the Switzer Annex building. According to Mr. Mont, HVAC for the Switzer

Annex was provided by equipment in the Switzer Complex building.

4.3.7 Drains, Sumps, Pools of Liquids, Standing Water, Cisterns, and Cesspools

The Switzer Complex Building has taken on a substantial amount of water on the lower floors as

observed by the deteriorated plaster, stained building materials such as drywall and ceiling tiles, warped

wood floors, and visible mold. Drains and some standing water were observed in the basement and

throughout some hallways and classrooms on the lower ground level of the facility. The standing water

appeared to be related to windows that had been broken out on the north side on the complex. Drains and

sumps appeared to be connected to city sewer services. Sumps were not observed. No drains, pools of

liquid, standing water, cisterns, or cesspools were observed outside the building.

4.3.8 Pits, Ponds, and Lagoons

No pits, ponds, lagoons, or open pools likely to contain or to have been used in the disposal of hazardous

substance or petroleum products, or for waste disposal or waste treatment, were observed on the subject

property.

4.3.9 Stains or Corrosion and Stained Soil or Pavement

No corrosion or stained soil was observed, and no stained pavement was observed outside the building.

Stained concrete flooring was observed in the basement, in an area of standing water. Stained concrete

does not pose a REC to the subject property.

Kansas City, Missouri 64106

Tetra Tech. Inc.

415 Oak Street

4.3.10 Areas of Dead, Distressed, Discolored, or Stained Vegetation

No areas of dead, distressed, discolored, or stained vegetation that may indicate RECs were observed on

the subject property.

4.3.11 Possible Fill, Grading, or Solid Waste Disposal

The lot was graded with unknown fill during its construction between 1889 and 1955. No solid waste

disposal was observed during the site reconnaissance.

4.3.12 Smells of Chemical Gases, Petroleum Products, or Noxious Odors

No smells of chemical gases, petroleum products, or noxious odors were noted at the time of the site

reconnaissance.

4.3.13 Wastewater and Stormwater Systems and Discharges

No wastewater systems or discharges were observed on the subject property. Stormwater runoff is

directed into street-level storm sewers.

4.3.14 Wells and Potable Water Supply

No dry, irrigation, injection, abandoned, or other wells were observed on the subject property.

4.3.15 Utilities

Electrical power is supplied to the site by Kansas City Power and Electric through overhead power lines

and five pole-mounted electric transformers (see Figure 2, Appendix A and Photographs 46 through 48).

Natural gas service is provided by Missouri Gas Energy. Water and wastewater service is provided by the

City of Kansas City, Missouri.

**4.3.16** Other Site-specific Environmental Conditions

No other site-specific environmental conditions were noted during the site reconnaissance.

4.4 HAZARDOUS MATERIALS ASSESSMENT

All rooms in the Switzer Complex and Switzer Annex buildings were visually assessed for the presence

of LBP, ACBM, and mold-impacted materials. The results of that assessment are in Appendix F. Visual

assessments found suspect LBP in poor condition, suspect ACBM in damaged and severely damaged

Tetra Tech, Inc. 415 Oak Street Kansas City, Missouri 64106 16 Switzer Complex and Annex, Phase I Environmental Site Assessment 1810 and 1829 Madison Avenue

103S0684.02

condition, and visible moderate and heavy mold growth. The presence of these potentially hazardous materials poses a REC to the subject property.

This report was prepared in accordance with generally accepted industrial hygiene practice and procedures, the project Scope of Work, and the terms and conditions in the Agreement. This report does not cover or comment on structural areas not assessed. The data evaluation and assessment stated herein constitute a professional opinion; no other warranty is expressed or implied. These assessments are based on visual assessment and professional judgment only; no samples were collected. Samples of building materials must be collected and analyzed to make definitive judgments about the presence or absence of LBP, ACBM, or mold-impacted materials at the subject property or to determine the genus and species of molds at the subject property.

Tetra Tech personnel qualitatively assessed the presence and condition of LBP in the Switzer Annex and Switzer Complex buildings (see Table F-1A and Table F-1B, Appendix F). Because of the age of the building, all painted surfaces were assumed to contain LBP. LBP was determined to be in intact, fair, or poor condition. Intact condition is characterized by an intact surface and not more than 25 percent (%) damage. Fair condition is characterized by a moderately intact surface with more pronounced damage and not more than 50% damage. Poor condition is characterized by severe flaking and peeling observed and more than 50% damage. All rooms in the Switzer Annex building had no painted surfaces or paint in intact conditions. For the Switzer Complex building, of the rooms assessed, 260 had painted surfaces and were accessible for viewing. Of the 260 rooms with painted surfaces, 69 had suspect LBP that was in intact condition, 124 had LBP that was intact to fair condition or fair condition, and 67 had suspect LBP that was in fair to poor or poor condition.

Tetra Tech personnel qualitatively assessed the presence and condition of ACBM in the Switzer Annex and Switzer Complex buildings (see Table F-2A and Table F-2B, Appendix F). The presence of suspected ACBM was assessed independently by Tetra Tech personnel. However, the presence of known ACBM is confirmed by the 2001 AHERA reports. Because of the variety of materials assessed, quantitative assessments of degrees of damage were not possible. Materials were judged to be in good condition if they were without any visible damage. Materials were judged to be either damaged or severely damaged based on a qualitative assessment. For Switzer Annex, of the rooms assessed, 67 had suspected ACBM. Of the 67 rooms with suspected ACBM, none had any severely damaged suspected ACBM, 60 had some damaged suspected ACBM, and 3 had only suspected ACBM in good condition. Condition of ACBM was not recorded for the four remaining rooms (three rooms in the attic and Room 113). For Switzer Complex, of the rooms assessed, 282 had suspected ACBM. Of the 282 rooms with

17 Switzer Complex and Annex, Phase I Environmental Site Assessment

suspected ACBM, 226 had some severely damaged suspected ACBM, 49 had some damaged suspected ACBM, and 4 had only suspected ACBM in good condition.

Tetra Tech personnel qualitatively assessed the presence and condition of mold-impacted materials in the Switzer Annex and Switzer Complex buildings (see Table F-3A and Table-3B, Appendix F). Mold is naturally occurring, and levels of mold vary with testing locations and with time. Assessment of mold growth in a space represents conditions only at the time the assessment occurs. The assessor determined the degree of damage that molded building materials displayed based on the ratings of light, moderate and heavy growths observed. Light growth is characterized by approximately less than 25% of the substrate affected by presumed mold growth, light water damage and minimal mold odor. Moderate growth is characterized by approximately 50% of the substrate affected by presumed mold growth, moderate water damage, and increased mold odor. Heavy growth is characterized by approximately more than 75% of the substrate affected by presumed mold growth, severe water damage, and extreme mold odor. None of the rooms in the Switzer Annex building had visible mold growth. For the Switzer Complex building, of the rooms assessed, 112 had visible mold growth or rust staining (presumed water infiltration) and were accessible for viewing. Of the 112 rooms with visible mold or rust, 27 had light growth, 4 had moderate growth, and 81 had heavy growth.

#### 4.5 VICINITY RECONNAISSANCE

The subject property is in a high-density residential neighborhood. The areas on north, east, and west of the subject property are residential. The southern boundary of the subject property is the West Side Library, with residences, commercial properties, and a community center beyond. The southwestern corner of the subject property is bounded by a pit (see Photographs 49 and 50, Appendix E). This pit is the former location of Edcor Safety Equipment (see Section 6.3.4). Reconnaissance of the vicinity of the subject property did not reveal any RECs.

SECTION 5
INTERVIEWS

The objective of conducting interviews is to obtain information concerning RECs in connection with the subject property. This information was obtained verbally, as indicated below. Interviewees were cooperative and forthcoming with information, unless otherwise specified. Contact information for all individuals interviewed is included as Appendix G.

5.1 INTERVIEW WITH OWNER

School District of Kansas City, Missouri, Building Corporation, a not-for-profit corporation, is the subject property owner. Tetra Tech interviewed Mr. Jim Bowes, a lead project manager in the KCMSD engineering department, and Ms. Juliann Johnson, a staff attorney with the KCMSD legal department.

Tetra Tech interviewed Mr. Bowes by telephone in an attempt to determine the removal history of any fuel tanks at the subject property. Mr. Bowes said that, to the best of his knowledge, all but one fuel tank had been removed from KCMSD properties, and any fuel tank at the subject property had been removed. Mr. Bowes did not know the current location of the tank removal documentation.

Tetra Tech contacted the KCMSD legal department and spoke with Ms. Johnson in an attempt to locate tank removal documentation and to determine if the school had been the subject of any environmental legal or enforcement proceedings. Ms. Johnson was unable to locate any documentation related to removal of fuel ASTs or USTs at the subject property. Ms. Johnson was not aware of: (1) any pending, threatened, or past litigation relevant to hazardous substances or petroleum products in, on, or from the subject property; (2) any pending, threatened, or past administrative proceedings relevant to hazardous substances or petroleum products in, on, or from the subject property, or (3) any notices from any government entity regarding any possible environmental violations relating to hazardous substances or petroleum products.

5.2 INTERVIEW WITH KEY SITE MANAGER

Mr. Mont is the facilities manager with oversight of the Switzer property and is considered the key site manager for the subject property. Tetra Tech interviewed Mr. Mont via telephone to determine past and current uses of the subject property. Mr. Mont stated that he has been the facilities manager for 3 years. He said that the facilities manager who oversaw removal of any fuel tanks at the subject property had left the school district's employ at least 3 years earlier. Mr. Mont did not know the current location of the tank removal documentation or the approximate date on which the fuel AST was removed. Mr. Mont

Tetra Tech, Inc. 415 Oak Street Kansas City, Missouri 64106 said that neither he nor anyone in his department was aware of any releases or other environmental incidents at the subject property, and that the employee of longest standing in his department has worked for KCMSD for approximately 10 years.

#### 5.3 INTERVIEW WITH CURRENT OCCUPANTS

The subject property is not currently occupied.

#### 5.4 INTERVIEW WITH PAST SUBJECT PROPERTY OWNERS/OCCUPANTS

The Switzer Complex property was transferred to the control of KCMSD in 1889, and the Switzer Annex property, in 1955. No interview with past subject property owners or occupants was possible.

#### 5.5 INTERVIEW WITH OCCUPANTS OF NEIGHBORING PROPERTIES

Surrounding properties are developed residentially. Interviews with surrounding property owners or occupants were not likely to contain material information regarding potential contamination at the subject property that would not have been identified from interviews with the property owner or key site manager.

#### 5.6 INTERVIEW WITH LOCAL GOVERNMENT OFFICIALS

Tetra Tech contacted the City of Kansas City, Missouri (KCMO), Office of Environmental Quality (OEQ) to determine if any illegal dumping or other environmental incidents had been reported to the City. Ms. Sherri Lewis consulted OEQ records for the subject property addresses (1810 and 1820 Madison Avenue) and for nearby blocks on Madison Avenue and Summit Street. Ms. Lewis did not find any reports of environmental incidents for the subject property or for nearby blocks on Madison Avenue and Summit Street. She did have a 1982 report of inadequate building conditions for 1810 Madison Avenue (for example, leaking roof and unsanitary bathrooms). The building condition report does not pose a REC to the subject property.

On October 2, 2008, Tetra Tech contacted the City of Kansas City, KCMO Fire Department (KCFD) to determine if any hazardous materials responses at the subject property or other environmental incidents had been reported to the KCFD. To date, no response has been forthcoming. Because of other information available from KCMO and from EDR-available databases, the failure to interview representatives of KCFD does not pose a REC to the subject property.

20 Switzer Complex and Annex, Phase I Environmental Site Assessment
1810 and 1829 Madison Avenue

SECTION 6 RECORDS REVIEW

The purpose of the records review is to obtain and review records that will help identify RECs in connection with the subject property. Historical records reviewed are included in Appendix C.

#### 6.1 ENVIRONMENTAL RECORDS SOURCES

The following sources of environmental records were accessed and reviewed as part of this assessment.

#### 6.1.1 Environmental Database Search

Federal, state, regional, and local records were reviewed to assess whether the subject property or facilities within the approximate minimum search distance have undergone significant unauthorized releases of hazardous substances or other events with potentially adverse environmental effects. EDR performed a database search of the subject property in accordance with the ASTM E 1527-05. A copy of this report is included as Appendix H.

The databases searched have been developed and are updated by federal, state, and local agencies. While these databases are reliable and comprehensive, some out-of-date data may no longer reflect actual facility conditions. The Government Records Searched/Data Currency Tracking section of the EDR report in Appendix H identifies when each database was updated.

A review of the facilities listed within the EDR-Radius Map with GeoCheck® report was conducted (EDR 2008). The center of the radius search was outline of the subject property.

- The subject property at 1810 Madison (listed as "West High School") was listed in the database search by EDR as a non-generator of hazardous waste. Because the facility did not generate hazardous waste, this listing does not pose a REC to the subject property.
- Thirty-six sites were identified within the ASTM-recommended search distance from the subject property. Of these sites, all thirty-six were determined either hydrologically downgradient or crossgradient of the subject property, or classified in a regulatory status such that hazardous substance or petroleum product from these sites would not likely impact the subject property. These 36 sites are summarized in Table 1, none of which pose a REC to the subject property. Other than the West Side Library brownfields, the EDR sites will not be discussed further.

The West Side Library site is directly across W. 20<sup>th</sup> Street from the subject property. According to a Phase I ESA commissioned by KCMO and conducted for its construction, the site of the library was formerly a building used to clean and

- spot-paint cars in preparation for sales at another location and a lot used to park cars. The Phase I did not find any RECs to the subject property. The West Side Library property does not pose a REC to the subject property.
- Thirty orphan sites (or non-geocoded sites) were listed as within Jackson County or the Kansas City area. According to a street map, on-line mapping resources, and information obtained during the site reconnaissance, all of the facilities were identified outside of the appropriate ASTM-recommended search distances from the subject property or were downgradient.

## TABLE 1 EDR DATABASE NON-RECS

|                          |   | Distance<br>(miles)/ |      |   |
|--------------------------|---|----------------------|------|---|
| Site Name                | Database                                  | Direction            | REC? | Justification   |
| West Side Library        | Brownfields                               | 0.037/SSW            | N    | Downgradient  |
| Dave Damon Property      | VCP                                       | 0.147/N              | N    | Certified complete in 1996  |
| Kantex Corporation       | FINDS,<br>CERCLIS-<br>NFRAP, RCRA-<br>Non | 0.150/NNW            | N    | Crossgradient; NFRAP<br>status, removal completed<br>in 1994, archived in 1999;<br>RCRA nongenerator  |
| Holly Street Drum Site   | CERCLIS-<br>NFRAP                         | 0.155/WNW            | N    | Across drainage divide,<br>groundwater would be<br>expected to flow south of<br>the subject property;<br>NFRAP status, removal in<br>1984, archived 2002                  |
| Joseph Mangiaracina      | RCRA-Non                                  | 0.158/NNE            | N    | Across drainage divide,<br>groundwater would be<br>expected to flow southeast,<br>away from the subject<br>property; RCRA<br>nongenerator                                 |
| Billy J. Beaver / CSC 55 | UST                                       | 0.187/SE             | N    | Downgradient; three<br>registered gasoline USTs<br>removed with NFA<br>certification in 1993; three<br>new registered USTs<br>installed in 1993                           |
| Quality Hills Cleaners   | RCRA-SQG,<br>Drycleaners                  | 0.195/NE             | N    | Across drainage divide,<br>groundwater would be<br>expected to flow southeast,<br>away from the subject<br>property; RCRA SQG;<br>inspected in 2007 with no<br>violations |
| Testing Laboratory Inc.  | RCRA-Non                                  | 0.209/NNE            | N    | Across drainage divide,<br>groundwater would be<br>expected to flow southeast,<br>away from the subject<br>property; RCRA<br>nongenerator                                 |

# TABLE 1 EDR DATABASE NON-RECS

|                                      |                                   | Distance (miles)/ |      |   |
|--------------------------------------|-----------------------------------|-------------------|------|---|
| Site Name                            | Database                          | Direction         | REC? | Justification   |
| York International                   | FINDS, RCRA-<br>Non               | 0.213/SE          | N    | Downgradient; RCRA nongenerator   |
| Electrosatic Equipment Co Inc        | RCRA-Non                          | 0.221/NNW         | N    | Crossgradient; RCRA nongenerator  |
| Boatmens Trust Co                    | RCRA-Non,<br>UST, SPILLS,<br>LUST | 0.224/SSE         | N    | Downgradient; RCRA<br>nongenerator; one LUST<br>removed in 1994, closure<br>approved in 1998  |
| Smith Grieves Company                | FINDS, RCR-<br>Non                | 0.231/NE          | N    | Across drainage divide, groundwater would be expected to flow southeast, away from the subject property; now a RCRA nongenerator but previously a RCRA SQG; some hazardous waste violations found in a 2002 inspection, but all with informal enforcement |
| Office/Warehouse                     | UST, LUST                         | 0.235/NE          | N    | Across drainage divide,<br>groundwater would be<br>expected to flow southeast,<br>away from the subject<br>property; two registered<br>USTs removed with NFA<br>certification in 1992   |
| Boulevard Muffler & Brake            | UST                               | 0.246/SE          | N    | Downgradient; three USTs closed in place with NFA in 1994   |
| Sarran Auto Leasing (Frank<br>Molle) | UST, LUST                         | 0.275/ESE         | N    | Downgradient; five USTs, all removed with NFA in 2002   |
| H & S Service Co                     | UST, LUST                         | 0.285/SSE         | N    | Downgradient; four USTs,<br>all removed 1991, but still<br>an active LUST site  |
| Faultless Laundry Co                 | UST, LUST                         | 0.307/E           | N    | Downgradient; four USTs removed and one UST closed in place; two USTs have NFA from 1986; still an active LUST site   |
| West 23rd Corporation Property       | UST, LUST                         | 0.319/SE          | N    | Downgradient; four USTs,<br>all removed with NFA in<br>1999   |

# TABLE 1 EDR DATABASE NON-RECS

|   |               | Distance              |      |  |
|---|---------------|-----------------------|------|--|
| Site Name                                   | Database      | (miles)/<br>Direction | REC? | Justification                                  |
| Independent Electric Machinery              | FINDS,        | 0.331/ESE             | N N  | Downgradient; NFRAP                            |
|   | CERCLIS-      |                       |      | status, archived 1987; now                     |
|   | NFRAP, RCRA-  |                       |      | a RCRA nongenerator but                        |
|   | Non           |                       |      | previously a RCRA SQG;                         |
|   |               |                       |      | some hazardous waste                           |
|   |               |                       |      | violations found in a 1989                     |
|   |               |                       |      | inspection, but all with                       |
|   |               |                       |      | informal enforcement                           |
| Cramer & Crumley                            | LUST          | 0.341/ENE             | N    | Downgradient; still an                         |
|   | CTT CT 10     |                       |      | active LUST site                               |
| Birch Telecom Styrene Odor                  | CERCLIS       | 0.355/ESE             | N    | Downgradient; removal                          |
| Closed Business                             | UST, LUST     | 0.360/ENE             | N    | completed in 2005                              |
| Closed Busiliess                            | US1, LUS1     | 0.300/ENE             | IN . | Downgradient; one UST removed with NFA in 1995 |
| Autobahn Motorworks                         | UST, LUST     | 0.368/E               | N    | Downgradient; two USTs                         |
| Autobaini Wotorworks                        | 051, 2051     | 0.300/L               | 1    | removed with NFA in 1995                       |
| Roto-Rooter Sewer Drain                     | UST, LUST     | 0.403/ENE             | N    | Downgradient; closed in                        |
| Service                                     |               |                       |      | place with NFA in 1991                         |
| Lee Food & Vending Service,                 | UST, LUST     | 0.405/SSW             | N    | Downgradient; two USTs                         |
| Inc   |               |                       |      | removed with NFA in 1991                       |
| Six Fifteen Inc Property                    | UST, SPILLS,  | 0.406/S               | N    | Downgradient; three USTs                       |
|   | LUST          |                       |      | removed and one UST                            |
|   |               |                       |      | closed in place; NFA in                        |
|   |               |                       |      | 1999   |
| Associated Bearings Company                 | UST, LUST     | 0.406/E               | N    | Downgradient; one UST                          |
|   | GDD GT 16     | 0.40.47               |      | removed with NFA in 1997                       |
| Manley Inc                                  | CERCLIS-      | 0.406/E               | N    | Downgradient; RCRA                             |
|   | NFRAP, RCRA-  |                       |      | SQG with no reported                           |
|   | SQG           |                       |      | violations; NFRAP status, archived 1984        |
| PCB Inc - Missouri                          | CERCLIS       | 0.410/ESE             | N    | Downgradient; referred for                     |
| reb nie - Missouri                          | CERCLIS       | 0.410/LSE             | 1    | removal  |
| Wyandotte Investors                         | VCP           | 0.413/ESE             | N    | Downgradient; certified                        |
| w yandotte investors                        | VCI           | 0.413/LSL             | 11   | complete in 2005                               |
| Viacom Outdoor                              | FINDS, RCRA-  | 0.438/S               | N    | Downgradient; RCRA                             |
|   | SQG, LUST     |                       |      | SQG with violations from a                     |
|   |               |                       |      | 1990 inspection, all with                      |
|   |               |                       |      | only informal enforcement;                     |
|   |               |                       |      | LUST site with closed with                     |
|   |               |                       |      | NFA in 2006                                    |
| Carter-Waters (Jeffrey B. Hanes)            | LUST          | 0.457/S               | N    | Downgradient; LUST site                        |
|   |               |                       |      | closed with NFA in 2003                        |
| Carter-Waters Corporation –<br>West Pennway | VCP, CERCLIS- | 0.466/SSE             | N    | Downgradient; active VCP                       |
|   | NFRAP         |                       |      | site; NFRAP status                             |
| Dalkimana Davild's s                        | LUCT          | 0.472/E               | N    | archived in 1986                               |
| Baltimore Building                          | LUST          | 0.472/E               | N    | Downgradient; LUST site                        |
|   |               | 1                     |      | closed in 1995                                 |

#### TABLE 1

#### EDR DATABASE NON-RECS

| Site Name                | Database | Distance<br>(miles)/<br>Direction | REC? | Justification                          |
|--------------------------|----------|-----------------------------------|------|--|
| Former Rail Station Area | LUST     | 0.482/ESE                         | N    | Downgradient; LUST site closed in 1996 |
| Kansas City FMGP #5      | EDR MGP  | 0.741/SW                          | N    | Downgradient                           |

#### **Notes:**

CERCLIS Comprehensive Environmental Response, Compensation, and Liability Information System

EDR Environmental Data Resources, Inc.

FINDS Facility Index System

LUST Leaking Underground Storage Tank

MGP Manufactured gas plant

NFRAP No Further Remedial Action Planned
NFA No Further Action certification from Missouri
RCRA Resource Conservation and Recovery Act

RCRA Non RCRA Non-Generator

RCRA SQG RCRA Small Quantity Generator REC Recognized Environmental Condition

SPILLS State Spills List

UST Registered Underground Storage Tank

VCP Voluntary Cleanup Program

#### **6.1.2** Valuation Reduction for Environmental Issues

KCMSD provided an estimate of the current market value of the subject property (Bliss-Dibble 2008a, b). This market value report explicitly stated that the estimate did not include any assessment of potential valuation reduction for environmental issues associated with the subject property. KCMSD has not provided any other information regarding potential valuation reduction associated with any known or suspected environmental conditions associated with the subject property.

#### 6.1.3 Local Jurisdiction Record

The subject property currently is zoned as R4, that is, as a residential-low apartment district (KCMO, 2008a).

#### **6.1.4** Engineering and Institutional Controls

The subject property currently is zoned as R4 or R2a (KCMO 2008a). The northerly portion of the subject property is subject to R4 zoning (residential-low apartment district), while the predominance of the subject property is subject to R2a zoning (residential-two-family dwelling district, low density).

6.1.5 Title Records

Current title information for the subject property was supplied by KCMSD. The title information was

reviewed, and no RECs were identified (see Appendix B).

6.2 **DEVIATIONS** 

No deviations were noted from the ASTM E 1527-05 required review of environmental record sources.

6.3 HISTORICAL USE INFORMATION FOR THE SUBJECT PROPERTY AND ADJOINING PROPERTIES

Historical data regarding the subject property and surrounding area were gathered to determine past uses and evaluate visible environmental issues that may pose RECs. The following sections describe the aerial photographs, Sanborn® maps, topographic maps, and city directories available for the subject property.

Historical use documentation referenced in the following sections is included as Appendix C.

6.3.1 Aerial Photographs

A search for historical aerial photographs was conducted by Historical Information Gatherers [HIG] (2008); aerial photographs dated 1940, 1952, 1955, 1957, 1963, 1970, 1976, 1979, 1983, 1991, 1996,

2003, and 2007 were reviewed. The review of these photographs is summarized in Table 2.

TABLE 2
SUMMARY OF AERIAL PHOTOGRAPHS

| YEAR                                     | COMMENTS  |
|--|---|
| 1940,<br>1952                            | <b>Subject Property:</b> The subject property appears to be in its current configuration as a school. The Switzer Complex consists of three structures. The Switzer Annex property is an open field. <b>Surrounding Area:</b> The surrounding property consists of single-family homes and small apartment buildings. Railyards are visible in the Kansas River bottoms, approximately 0.25 mile northwest of the subject property. A low structure, which appears to be a commercial property, is visible at the intersection of W. 20 <sup>th</sup> Street and West Pennway. A small lake is visible approximately 0.25 mile southwest of the subject property. |
| 1955                                     | Subject Property: The fourth, southernmost structure has been constructed at the Switzer Complex property.  Surrounding Area: No changes appear to the area immediately surrounding the subject property. The small lake southwest of the subject property has been filled in.  |
| 1957                                     | <b>Subject Property:</b> No changes appear to the Switzer Complex property. Ground clearing has begun at the Switzer Annex property. <b>Surrounding Area:</b> No changes appear to the area immediately surrounding the subject property.   |
| 1963,<br>1970,<br>1976,<br>1979,<br>1983 | Subject Property: The Switzer Annex building has been constructed. No changes appear to the Switzer Complex property.  Surrounding Area: The single-family and small-apartment residential area southwest of West Pennway has been replaced with multi-family apartment buildings.  |
| 1991                                     | Subject Property: Two outbuildings are visible west of the Switzer Annex building. No changes appear to the Switzer Complex property.  Surrounding Area: No changes appear to the area immediately surrounding the subject property.  |
| 1996                                     | Subject Property: No changes appear to the subject property. Surrounding Area: The multi-family apartment buildings have been removed.  |
| 2003,<br>2007                            | Subject Property: No changes appear to the subject property. Surrounding Area: The area previously occupied by multi-family apartment buildings has been developed into single-family homes and townhouses. The low commercial building south of the Switzer Annex has been demolished.   |

The review of the aerial photographs did not identify any past uses that would pose RECs to the subject property.

#### 6.3.2 Sanborn® Map Report

A search of Sanborn® maps was conducted by HIG and found maps of the subject property from 1895 and 1909 (2008).

The Sanborn map from 1895 shows the oldest building on the Switzer Complex property. This building does not include the current northernmost or two southernmost structures. A wood-frame annex building (no longer present) is visible north of the original structure. According to the map, the building was heated by a boiler. The surrounding area is low-density residential development. A metropolitan railroad car barn is visible at W. 17<sup>th</sup> and Madison Avenue, approximately 0.125 mile north of the subject property. The car barn is at a higher elevation, but crossgradient from of the subject property. The waterworks reservoir is visible 0.25 mile southwest of the subject property at W. 21<sup>st</sup> and Jarboe Street (then W. Prospect). The reservoir is the small lake identified in the aerial photographs.

The 1909 Sanborn map shows the second structure constructed in the Switzer Complex, south of the original structure. The two buildings are not connected by any aboveground structures, but both buildings are heated by boilers in the newer building. All surrounding structures are residences.

No RECs were identified from review of the Sanborn map.

#### **6.3.3** Historical Topographic Maps

Tetra Tech reviewed 1940, 1957, 1964, and 1970 USGS Topographic Quadrangles (HIG 2008) for information regarding past uses of the subject property. The review of these topographic maps is summarized in Table 3

TABLE 3
SUMMARY OF TOPOGRAPHIC MAPS

| YEAR  | COMMENTS   |
|-------|--|
| 1940  | <b>Subject Property:</b> The subject property is identified as Junior High School. <b>Surrounding Area</b> : Other schools and highways are shown in the surrounding areas. The reservoir is visible 0.25 mile southwest of the subject property. Rail lines are visible approximately 0.25 mile northwest of the subject property, in the Kansas River bottoms. |
| 1957, | <b>Subject Property:</b> The subject property is identified as West Junior High School.  |
| 1964, | <b>Surrounding Area</b> : Other schools and highways are shown in the surrounding areas.   |
| 1970  | The reservoir has been filled in.  |

The review of the topographic maps did not identify any specific past uses that would pose RECs to the subject property.

#### **6.3.4** City Directories

Tetra Tech reviewed city directories for Madison Avenue, Summit Street, W. 18<sup>th</sup> Street, and W. 20<sup>th</sup> Street from 1924, 1934, 1939, 1959, 1968, 1974, 1977, 1981, 1986, 1989, 1992, 1997, and 2000. Directories from 1929 were also provided for Madison Avenue and Summit Street.

The subject property was identified in city directories for Madison or Summit Street from each these years under a variety of names and a variety of addresses. With the exception of the following properties, all properties immediately surrounding and upgradient of the subject property were residential.

- The Cabot Westside Health Clinic (Cabot Clinic) was identified in all directories from 1924 to 2000 at either 721 W. 18th Street, 1820 Summit Street, or 1800 Summit Street. The Cabot Westside Health Clinic relocated to 2121 Summit Street in 2004 (St. Luke's Health System 2008). The address now is occupied by an acupuncturist office. Neither the Cabot Clinic nor the acupuncturist pose a REC to the subject property.
- The excavated area south of the Switzer Annex was identified in 1924 as a furniture repair shop (904 W. 20<sup>th</sup> Street); in 1934 as a warehouse for unspecified goods (900 W. 20<sup>th</sup> Street); and from 1968 to 1992 as Edcor Safety Equipment Company (Edcor) (900 W. 20<sup>th</sup> Street). The property was listed as vacant in 1939 and not listed in 1959, 1997, and 2000. According to KCMO records, the building was demolished in 2003 (KCMO 2008b). According to a Phase I ESA commissioned by KCMO and conducted for the construction of the West Side Library, Edcor was a distributor for protective equipment such as shoes, clothing, and helmets. The building was also used as storage space for the business (Tetra Tech 1998). None of the demolition permits had any indication that the building had an environmental issue. The Edcor property does not pose a REC to the subject property.
- The property formerly at 1837 Madison Avenue, now incorporated into the Switzer Complex property, was identified as a lamp manufacturer in 1924 and as a broom manufacturer in 1929 and 1934. Because the broom manufacturing was administered by the Kansas City Association for the Blind, it is unlikely that hazardous materials were in use during the period from 1929 to 1934. The lamp manufacturer may have generated plating waste or spent solvents. However, any surface soil contaminated by activities at the lamp manufacturer likely was removed during excavation of the basement and subbasement for the Switzer Complex building. The historical broom and lamp manufacturing at 1837 Madison does not pose a REC to the subject property.

#### 6.3.5 Previous Reports

No previous Phase I or II environmental reports were provided by the client or identified during the interview with the subject property site manager. KCMSD provided the most recent AHERA triennial

The presentation of this information does not bind Tetra Tech EMI to any professional reliance by a reader or recipient other than the report beneficiaries. report for the subject property, dated November 2001. The triennial report identified the presence of damaged and significantly damaged ACBM in the school building on the subject property.

### SECTION 7 FINDINGS

Two findings were identified from review of the environmental database review, site reconnaissance, or interviews:

• ASTs for heating fuel likely were installed during Switzer Complex's history. No visual evidence of past or present on-site ASTs or USTs—for example, pipes, pumps, or stains—was apparent during the site reconnaissance. Moreover, much of the concrete basement floor was stained from standing water and mold growth, and, given the elapsed time since the tank was likely removed from the basement, any staining that may have resulted from a release may no longer be visible. However, evidence of historic coal usage was observed. Given the age of the building, it is likely that the boilers were converted from coal to fuel oil before their ultimate conversion to natural gas.

Tetra Tech requested copies of any documentation of any tank removal, but the reports could not be located during Phase I ESA.

Because of the inability to locate documentation of any tank removal and any associated cleanup or removal activity, a release from a former fuel oil storage tank cannot be precluded.

All rooms in the Switzer Complex and Switzer Annex buildings were visually assessed
for the presence of LBP, ACBM, and mold-impacted materials. Visual assessments
found suspected LBP in poor condition, suspected ACBM in severely damaged
condition, and visible heavy mold growth in multiple areas.

SECTION 8 OPINIONS

The Tetra Tech EP has determined that the inquiry has identified conditions indicative of releases or threatened releases of petroleum products or hazardous substances. One REC and one environmental concern were identified from review of historic records, review of environmental databases, site reconnaissance, or interviews.

This assessment has revealed evidence of one recognized environmental condition (REC) in connection with the subject property based on available information. Fuel oil likely was stored in at least one AST or UST in the Switzer Complex building. Any tank has since been removed. The condition of the floor in the basement, which had standing water and mold growth, prevented any assessment of staining or possible release. Tetra Tech was unable to obtain any documentation related to the removal or closure of an AST or UST. As a result, a release from a former fuel oil storage tank cannot be precluded. The likely presence of a fuel oil tank at the Switzer Complex building poses a REC to the subject property.

In addition to the REC related to probable storage of fuel oil, Tetra Tech identified an additional environmental concern. All rooms in the Switzer Complex and Switzer Annex buildings were visually assessed for the presence of LBP, ACBM, and mold-impacted materials. Visual assessments found suspected LBP in poor condition, suspected ACBM in severely damaged condition, and visible heavy mold growth in multiple areas. The presence of suspected LBP in poor condition, suspected ACBM in severely damaged condition, and visible heavy mold growth pose an environmental concern to the subject property

### SECTION 9 CONCLUSION AND RECOMMENDATIONS

Tetra Tech has performed a Phase I Environmental Site Assessment in conformance with the scope and limitations of ASTM E 1527-05 and the SOW for the subject property at 1810 and 1829 Madison Avenue, Kansas City, Jackson County, Missouri. Any exceptions to, or deletions from, this practice are described in Section 1.4 of this report. This determination is based on site reconnaissance and interviews with KCMSD personnel.

Tetra Tech offers the following recommendations:

- Tetra Tech recommends a search for documentation related to the removal of any ASTs or USTs from the Switzer Complex building. If documentation cannot be located or if documentation cannot preclude a release from any AST or UST, Tetra Tech recommends limited sub-slab sampling for fuel-oil range petroleum hydrocarbons in the areas around basement floor drains.
- Tetra Tech recommends a full survey for LBP, ACBM, and mold-impacted materials—including sampling—to definitively identify any suspected hazardous materials and to determine the genus and species of observed mold growths.

SECTION 10
CERTIFICATION STATEMENT

The resume of the environmental assessor who conducted the site reconnaissance and prepared the report, and the resume of the environmental professional who oversaw completion of this work, are provided in Appendix D. We declare that, to the best of our professional knowledge and belief, we meet the definition of Environmental Professional as defined in 40 CFR 312.10 of this part. We have the specific qualifications based on education, training, and experience to assess a subject property of the nature, history, and setting of the subject property. We have developed and performed the appropriate inquiries in conformance with the standards and practices set forth in 40 CFR Part 312, and attest to the completeness and accuracy of the information contained in this report.

We appreciate the opportunity to work with you on this project. If you have any questions concerning the findings and conclusions contained in this report, please call Project Manager Heather Wood at (816) 412-1787.

**Environmental Professional** 

Heather Wood

**Environmental Scientist** 

#### SECTION 11 REFERENCES

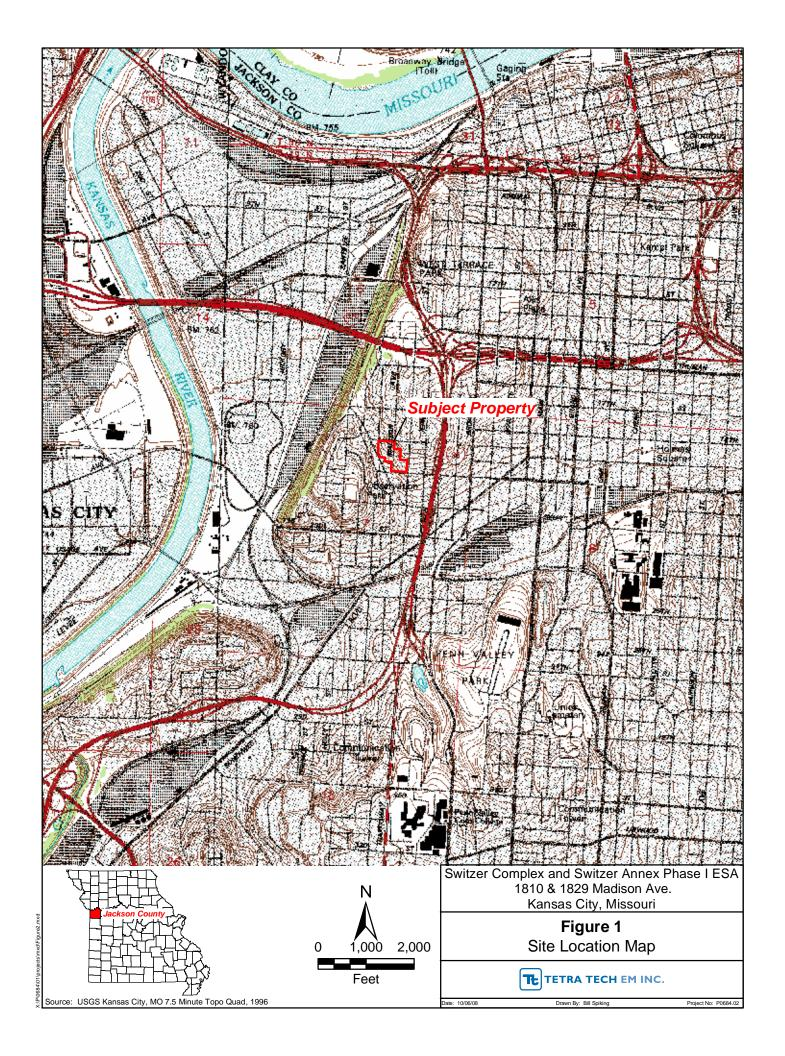
- ASTM International (ASTM). 2005. Standard Practice for Environmental Site Assessments: Phase I Environmental Site Assessment Process E 1527-05.
- Bliss-Dibble Joint Venture (Bliss-Dibble). 2008a. "Estimate of Market Value, Switzer Annex, 1810 Madison Avenue." June 5.
- Bliss-Dibble. 2008b. "Estimate of Market Value, Switzer/Old West, 1829 Madison Avenue." June 5.
- Center for Applied Research and Environmental Systems (CARES). 2008. "Missouri Interactive Maps." Accessed October 5. On-line address: <a href="http://ims.missouri.edu/moims/step1.AOI/countylist.asp">http://ims.missouri.edu/moims/step1.AOI/countylist.asp</a>
- Environmental Data Resources, Inc. (EDR). 2008. EDR Radius Map with GeoCheck<sup>®</sup>. September 15.
- Historical Information Gatherers (HIG). 2008. Summary of Historical Research. September 19.
- Kansas City, Missouri, City of (KCMO). 2008a. "City Planning and Development, Zoning Districts." Accessed October 5. On-line address: <a href="http://www.kcmo.org/planning.nsf/devmgt/dvmznds2?opendocument">http://www.kcmo.org/planning.nsf/devmgt/dvmznds2?opendocument</a>
- KCMO. 2008b. "Kansas City, Missouri, Internet Mapping Page." Accessed October 5. On-line address: <a href="http://gisweb.kcmo.org/egisnet/">http://gisweb.kcmo.org/egisnet/</a>
- St. Luke's Health System. 2008. "Cabot Westside Health Center History." Accessed October 5. On-line address:

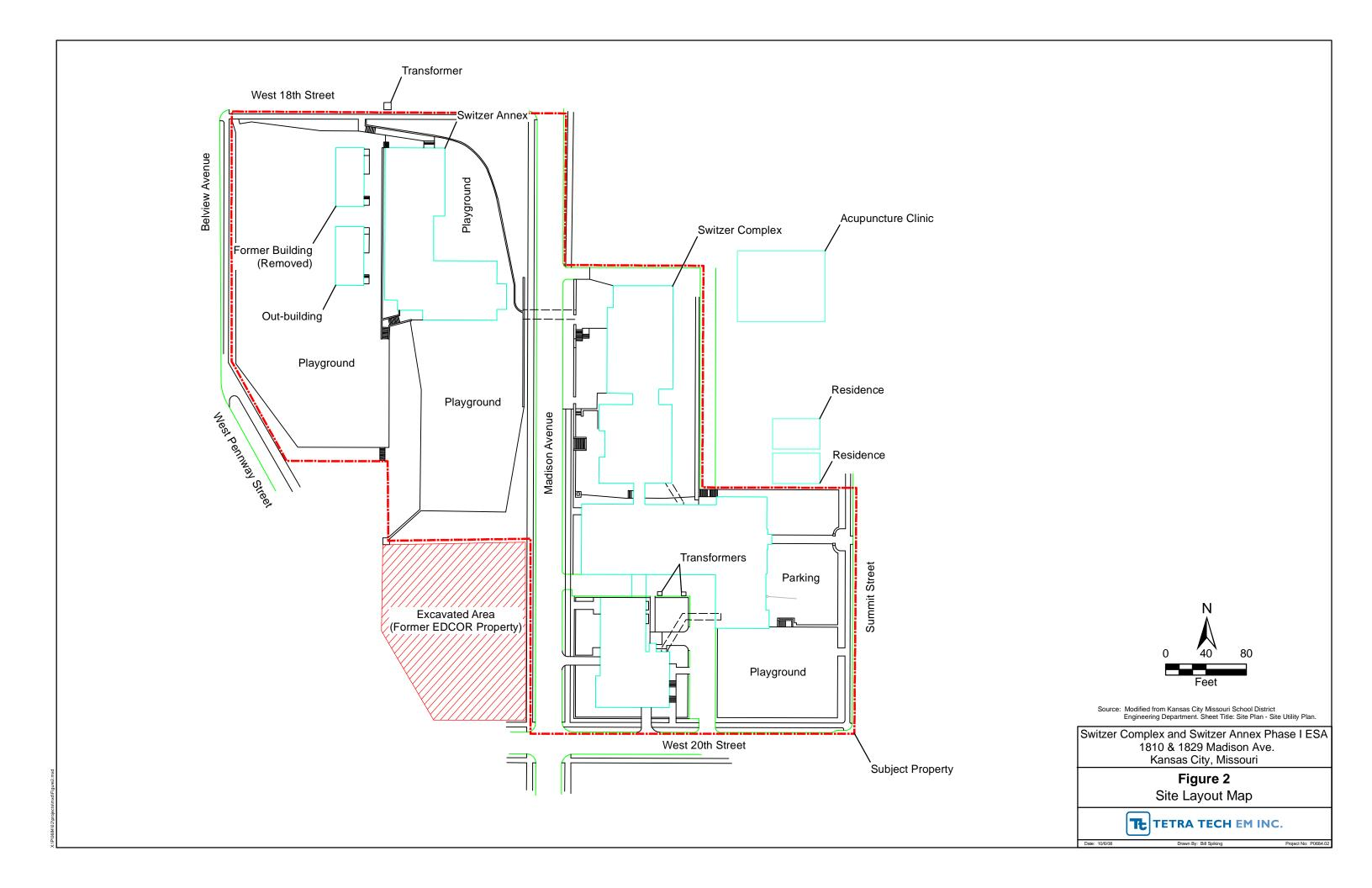
  <a href="http://www.saintlukeshealthsystem.org/slhs/Locations/Cabot\_Westside\_Health\_Center/History\_1">http://www.saintlukeshealthsystem.org/slhs/Locations/Cabot\_Westside\_Health\_Center/History\_1</a>
  <a href="http://www.saintlukeshealthsystem.org/slhs/Locations/Cabot\_Westside\_Health\_Center/History\_1">http://www.saintlukeshealthsystem.org/slhs/Locations/Cabot\_Westside\_Health\_Center/History\_1</a>
  <a href="https://www.saintlukeshealthsystem.org/slhs/Locations/Cabot\_Westside\_Health\_Center/History\_1">https://www.saintlukeshealthsystem.org/slhs/Locations/Cabot\_Westside\_Health\_Center/History\_1</a>
  <a href="https://www.saintlukeshealthsystem.org/slhs/Locations/Cabot\_Westside\_Health\_Center/History\_1">https://www.saintlukeshealthsystem.org/slhs/Locations/Cabot\_Westside\_Health\_Center/History\_1</a>
- Tetra Tech EMI (Tetra Tech). 1998. "Phase I Environmental Site Assessment, Building and Adjacent Vacant Lot at 2017 West Pennway Boulevard in Kansas City, Missouri." December 15.
- U.S. Department of Agriculture in cooperation with the Soil Conservation Service. 1984. *Soil Survey of Jackson County, Missouri*. September.
- U.S. Geological Survey (USGS). 1996. Kansas City, Missouri Quadrangle, USGS 7.5-minute topographic series.
- USGS. 1997. Groundwater Atlas of the United States: Kansas, Missouri, and Nebraska. Modified May 2002. Accessed September 2008. On-line address: <a href="http://pubs.usgs.gov/ha/ha730/gwa.html">http://pubs.usgs.gov/ha/ha730/gwa.html</a>.

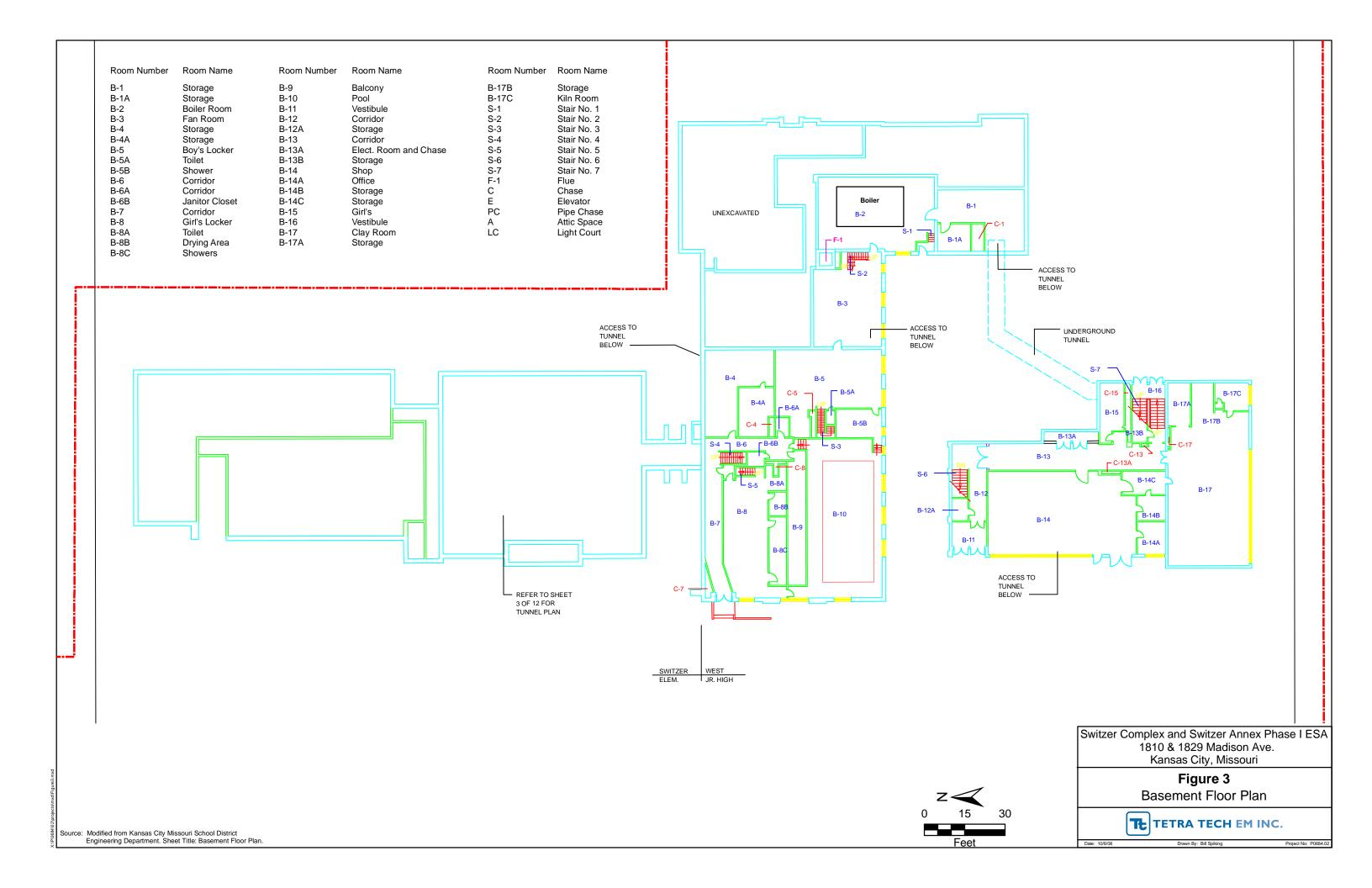


## APPENDIX A FIGURES











## APPENDIX B USER-PROVIDED INFORMATION



# ASSURED QUALITY TITLE COMPANY Agent for: FIRST AMERICAN TITLE INSURANCE COMPANY 1001 WALNUT KANSAS CITY, MO 64106 (816)221-2880

#### SCHEDULE A

1. Commitment Date: August 11, 2008 at 08:00 AM MJ84641

2. Policy or Policies to be issued:

Amount

T.B.D.

(X) ALTA Owner's Policy: (ALTA Own. Policy 06/17/06)

Proposed Insured:

To Be Determined

(X) ALTA Loan Policy: (ALTA Loan Policy 06/17/06)

Amount

T.B.D.

Proposed Insured:

**To Be Determined** 

- 3. The estate or interest in the land described or referred to in this Commitment and covered herein is: Fee Simple
- 4. Title to the estate or interest in said land is at the effective date hereof vested in:

The School District of Kansas City, Missouri, Building Corporation, a not-for-profit corporation, as to Tracts I and II

5. The land referred to in this Commitment is described as follows:

SEE ATTACHED EXHIBIT A

**MJ84641** 

#### SCHEDULE B 1 - REQUIREMENTS

The following are the requirements to be complied with:

- 1. (a) Pay the agreed amounts for the interest in the land or the mortgage to be insured.
  - (b) Pay us the premiums, fees and charges for the policy.
- 2. Instruments in insurable form which must be executed, delivered and duly filed for record:
  - a. Properly executed Corporation Warranty Deed from The School District of Kansas City, Missouri, Building Corporation, a not-for-profit corporation, to a Proposed Purchaser.
  - b. Properly executed Corporation Warranty Deed from The School District of Kansas City, a municipal corporation, to a Proposed Purchaser.
  - c. Furnish for our file a certified copy of the Resolution of the Board of Directors of The School District of Kansas City, Missouri, Building Corporation, a not-for-profit corporation, authorizing the proposed sale of said property.
  - d. Furnish certificate for our file executed by the Secretary of State of Missouri evidencing that The School District of Kansas City, Missouri, Building Corporation, a not-for-profit corporation is now in good standing in said state.
  - e. Furnish for our file a certified copy of the Resolution of the Board of Directors of The School District of Kansas City, a municipal corporation, authorizing the proposed sale of said property.
  - f. Furnish certificate for our file executed by the Secretary of State of its formation evidencing that The School District of Kansas City, a municipal corporation is now in good standing in said state.
  - g. Properly executed Deed of Trust from a Proposed Purchaser, to a Proposed Lender in an amount to be determined.
  - h. The application for our Title Insurance does not give the name of the prospective purchaser. When such name is ascertained, the records must be searched for possible judgments. If a Corporation or Partnership is to acquire title, certain additional requirements may be necessary.
    - We reserve the right to make additional requirements we deem necessary.
  - i. Partial Termination of the Lease Agreement by and between School District of Kansas City, Missouri, Building Corporation, and The School District of Kansas City, Missouri, filed November 29, 1984 as Document No. K639493

    Assured Quality Title Company

**MJ84641** 

in Book K1372 at Page 496.

Refiled in Independence November 29, 1984 as Document No. I600569 in Book I1372 at Page 1210.

- j. Partial Termination of the Lease Agreement by and between School District of Kansas City, Missouri, Building Corporation, and The School District of Kansas City, Missouri, filed September 5, 1985 as Document No. K678257 in Book K1458 at Page 904.
  - Refiled in Independence September 5, 1985 as Document No. I645751 in Book I1458 at Page 1603.
- k. Properly executed Partial Release, releasing the premises in question, from the Deed of Trust executed by School District of Kansas City, Missouri, Building Corporation, a Missouri not-for-profit corporation, to John R. Owen, Trustee for Commerce Bank of Kansas City, N.A., dated May 1, 1987 and filed May 29, 1987 in Kansas City as Document No. K776473 in Book K1683 at Page 916 and filed in Independence as Document No. I774770 in Book I1683 at Page 1592, securing an original amount of \$13,290,000.00, and all other obligations secured thereby. (As to Tract I) & (Includes other Property)

First Supplemental Deed of Trust filed in Kansas City March 2, 1992 as Document No. K1012367 in Book K2215 at Page 2308 and in Independence as Document No. I1091291 in Book I2216 at Page 785.

Amended by the instrument filed in Kansas City March 2, 1992 as Document No. K1012373 in Book K2215 at Page 2391 and in Independence as Document No. I1091297 in Book I2216 at Page 867.

Second Supplemental Deed of Trust filed in Kansas City May 25, 1993 as Document No. K1081863 in Book K2395 at Page 1099 and filed in Independence May 26, 1993 as Document No. I1188149 in Book I2395 at Page 2071.

Assigned to Boatmen's Trust Company filed December 15, 1993 in Kansas City as Document No. K1114805 in Book K2490 at Page 487 and filed in Independence as Document No. I1238230 in Book I2490 at Page 1841.

By instrument dated November 15, 1993 and filed December 15, 1993 in Kansas City as Document No. K1114805 in Book K2490 at Page 487 and filed in Independence as Document No. I1238230 in Book I2490 at Page 1841, E. Sid Douglas III was appointed Successor Trustee of the above Deed of Trust.

Third Supplemental Deed of Trust filed in Kansas City December 15, 1993 as Document No. K1114807 in Book K2490 at Page 527 and filed in Assured Quality Title Company

**MJ84641** 

Independence as Document No. I1238231 in Book I2490 at Page 1852.

Fourth Supplemental Deed of Trust filed in Kansas City October 2, 2003 as Document No. 2003K0077096 and filed in Independence as Document No. 2003I0121219.

1. Properly executed Partial Release, releasing the premises in question, from the Deed of Trust executed by School District of Kansas City, Missouri, Building Corporation, a Missouri not-for profit corporation, to Shirley W. Keeler, Trustee for The School District of Kansas City, Missouri, dated May 1, 1987 and filed May 29, 1987 in Kansas City as Document No. K776474 in Book K1683 at Page 930 and filed in Independence as Document No. 1774771 in Book 11683 at Page 1606, securing an original amount of \$60,000,000.00, and all other obligations secured thereby. (As to Tract I) & (Includes other Property)

Subordination Agreement filed February 24, 1988 in Kansas City as Document No. K816109 in Book K1773 at Page 1656 and filed in Independence as Document No. I828013 in Book I1773 at Page 2287.

Subordination Agreement filed August 6, 1991 in Kansas City as Document No. K983726 in Book K2151 at Page 188 and filed in Independence as Document No. I1055900 in Book I2151 at Page 857. Amended by the instrument filed in Kansas City March 2, 1992 as Document No. K1012376 in Book K2216 at Page 5 and filed in Independence as Document No. I1091300 in Book I2216 at Page 879.

First Supplemental Deed of Trust filed in Kansas City March 2, 1992 as Document No. K1012368 in Book K2215 at Page 2323 and filed in Independence as Document No. I1091292 in Book I2216 at Page 800.

Subordination Agreement filed in Kansas City March 2, 1992 as Document No. K1012369 in Book K2215 at Page 2337 and filed in Independence as Document No. I1091293 in Book I2216 at Page 814. Amended and Restated by the instrument filed in Kansas City May 26, 1993 as Document No. K1081865 in Book I2395 at Page 1125 and filed in Independence as Document No. I1188151 in Book I2395 at Page 2097.

Amended by the instrument filed in Kansas City March 2, 1992 as Document No. K1012374 in Book K2215 at Page 2395 and filed in Independence as Document No. I1091298 in Book I2216 at Page 871.

Subordination Agreement filed in Kansas City May 25, 1993 as Document No. K1081864 in Book K2395 at Page 1114 and filed in Independence as Document No. I1188150 in Book I2395 at Page 2088. Amended and Restated by the instrument filed in Kansas City December 15, 1993 as Document No. K1114808 in Book K2490 at Page 542 and filed in

**Assured Quality Title Company** 

**MJ84641** 

Independence as Document No. I1238233 in Book I2490 at Page 1896.

m. Partial Termination of the Lease Agreement by and between School District of Kansas City, Missouri, Building Corporation, and The School District of Kansas City, Missouri, filed in Kansas City May 29, 1987 as Document No. K776475 in Book K1683 at Page 948 and filed in Independence as Document No. I774772 in Book I1683 at Page 1624. (Includes other property)

First Supplemental Lease Agreement filed in Kansas City March 2, 1992 as Document No. K1012370 in Book K2215 at Page 2349 and filed in Independence as DocumentNo. I1091294 in Book I2216 at Page 826.

Second Supplemental Lease Agreement filed in Kansas City May 26, 1993 as Document No. K1081866 in Book K2395 at Page 1137 and filed in Independence as Document No. I1088152 in Book I2395 at Page 2109.

Third Supplemental Lease Agreement filed in Kansas City December 15, 1993 as Document No. K1114806 in Book K2490 at Page 498 and filed in Independence as Document No. I1238232 in Book I2490 at Page 1867.

Fifth Supplemental Lease Agreement filed in Kansas City October 2, 2003 as Document No. 2003K0077093 and filed in Independence as Document No. 2003I0121216.

- n. Partial Termination of the Lease Agreement by and between School District of Kansas City, Missouri, Building Corporation, and The School District of Kansas City, Missouri, filed in Kansas City February 24, 1988 as Document No. K816110 in Book K1773 at Page 1692 and filed in Independence as Document No. I828014 in Book I1773 at Page 2322. (Includes other property)
- o. Properly executed Partial Release, releasing the premises in question, from the Deed of Trust executed by School District of Kansas City, Missouri, Building Corporation, a not-for-profit corporation, to John R. Owen, Trustee for Commerce Bank of Kansas City, N.A., dated July 15, 1991 and filed in Kansas City August 6, 1991 as Document No. K983724 in Book K2151 at Page 94 and filed in Independence as Document No. I1055898 in Book I2151 at Page 763, securing an original amount of \$148,390,000.00, and all other obligations secured thereby. (Includes other Property)

Subordination Agreement filed in Kansas City March 2, 1992 as Document No. K1012369 in Book K2215 at Page 2337 and filed in Independence as Document No. I1091293 in Book I2216 at Page 814. Amended and Restated by the instrument filed May 26, 1993 as Document No. K1081865 in Book K2395 at Page 1125 and filed in Independence as Document No. I1188151 in Book I2395 at Page 2097.

Amended by the instrument filed in Kansas City March 2, 1992 as Document Assured Quality Title Company

**MJ84641** 

No. K1012375 in Book K2216 at Page 1 and filed in Independence as Document No. I1091299 in Book I2216 at Page 875.

Subordination Agreement filed in Kansas City December 15, 1993 as Document No. K1114809 in Book K2490 at Page 553 and filed in Independence as Document No. I1238234 in Book I2490 at Page 1907.

Assigned to Boatmen's Trust Company by the instrument filed in Kansas City December 15, 1993 as Document No. K1114810 in Book K2490 at Page 565 and filed in Independence as Document No. I1238235 in Book I2490 at Page 1919.

By instrument dated November 15, 1993 and filed December 15, 1993 in Kansas City as Document No. K1114810 in Book K2490 at Page 565 and filed in Independence as Document No. I1238235 in Book I2490 at Page 1919, E. Sid Douglas, III was appointed Successor Trustee of the above Deed of Trust.

First Supplemental Deed of Trust filed in Kansas City December 15, 1993 as Document No. K1114814 in Book K2490 at Page 626 and filed in Independence as Document No. I1238239 in Book I2490 at Page 1980.

Second Supplemental Deed of Trust filed in Kansas City June 12, 2002 as Document No. 2002K0036118 and filed in Independence as Document No. 2002I0049421.

Third Supplemental Deed of Trust filed in Kansas City June 12, 2002 as Document No. 2002K0036117 and filed in Independence as Document No. 2002I0049420.

Fourth Supplemental Deed of Trust filed in Kansas City October 2, 2003 as Document No. 2003K0077094 and filed in Independence as Document No. 2003I0121217.

Fifth Supplemental Deed of Trust filed in Kansas City October 2, 2003 as Document No. 2003K0077095 and filed in Independence as Document No. 2003I0121218.

Third Supplemental Deed of Trust filed in Kansas City October 2, 2003 as Document No. 2003K0077097 and filed in Independence as Document No. 2003I0121220.

Properly executed Partial Release, releasing the premises in question, from the Deed of Trust executed by School District of Kansas City, Missouri, Building Corporation, a not-for-profit corporation, to David A. Fenley, Trustee for The School District of Kansas City, Missouri, dated July 15, 1991 Assured Quality Title Company

MJ84641

and filed August 6, 1991 in Kansas City as Document No. K983725 in Book K2151 at Page 144 and filed in Independence as Document No. I1055899 in Book I2151 at Page 813, securing an original amount of \$216,955,833.50, and all other obligations secured thereby. (As to Tract II) & (Includes other Property)

Subordination Agreement filed in Kansas City December 15, 1993 as Document No. K1114816 in Book K2490 at Page 747 and filed in Independence as Document No. I1238241 in Book I2490 at Page 2101.

q. Partial Termination of the Lease Agreement by and between School District of Kansas City, Missouri, Building Corporation, a not-for-profit corporation, and The School District of Kansas City, Missouri, filed in Kansas City August 6, 1991 as Document No. K983727 in Book K2151 at Page 198 and filed in Independence as Document No. I1055901 in Book I2151 at Page 867. (Includes other property)

First Supplemental Lease Agreement filed in Kansas City December 15, 1993 as Document No. K1114815 in Book K2490 at Page 675 and filed in Independence as Document No. I1238240 in Book I2490 at Page 2029.

Third Supplemental Lease Agreement filed in Kansas City June 12, 2002 as Document No. 2002K0036116 and filed in Independence as Document No. 2002I0049419.

Fourth Supplemental Lease Agreement filed in Kansas City as Document No. October 2, 2003 as Document No. 2003K0077092 and filed in Independence as Document No. 2003I0121215.

r. We find many judgments and orders too numerous to set forth at this time against The School District of Kansas City, which is one of the applicant sellers. It must be established to the satisfaction of the Company and our Underwriters, that title, when transferred to the Proposed Insured during the proposed transaction, will be free of the possibility of any execution upon any judgment lien.

Further, we require to the satisfaction of the Company and its Underwriters, that there is no litigation of any kind that will disturb the vesting of title in the proposed insured.

s. eRecording is defined as the process by which a lender, bank, title operation or government agency works with the county recorders office to process electronic documents using the Internet. Our company is currently participating in eRecording for Clay, Cass and Jackson County in Missouri. If applicable, an additional electronic recording service fee of \$4.00 per document will be assessed by the county at the time of recording.

#### FOR YOUR INFORMATION:

Tract I:

**Assured Quality Title Company** 

**MJ84641** 

2007 and prior years State, County and City Taxes are exempt.

Tax I.D. No. 29-410-11-01-02

#### Tract I:

2007 and prior years State, County and City Taxes are paid.

2007 Amount - \$80.00, paid.

Tax I.D. No. 29-410-11-01-03

#### Tract I:

2007 and prior years State, County and City Taxes are exempt.

Tax I.D. No. 29-410-12-05-02

#### Tract II & Tract XIV:

2007 and prior years State, County and City Taxes are exempt.

Tax I.D. No. 29-410-12-05-01

#### Tracts III through XIII:

2007 and prior years State, County and City Taxes are paid.

2007 Amount - \$137.92, paid.

Tax I.D. No. 29-410-11-01-01

#### Commitment Prepared For:

Block & Company, Inc., Realtors - Matthew L. Levi, CCIM Anderson Survey Company - Bud R.

For questions regarding closings, please call Karen Siewert at Assured Quality Title Co.

(816) 221-2880 Fax: (816) 221-2884 E-Mail Address: KSiewert@AQTC.com 1001 Walnut, Kansas City, MO 64106

JKC/djl 08/29/2008

End of Schedule B1

<sup>\*\*</sup>Pursuant to 20 CSR 500-7.050 Disclosure of Premiums and Charges, the risk rate shown on Schedule A of this title commitment must be disclosed on line 1108 of the HUD-1 Settlement Statement and the title fee disclosed on a separate HUD-1 line.

**MJ84641** 

#### SCHEDULE B 2 - EXCEPTIONS

Schedule B of the Policy or Policies to be issued will contain exceptions to the following matters unless the same are disposed of to the satisfaction of the Company.

1. Defects, liens, encumbrances, adverse claims or other matters, if any, created, first appearing in the public records or attaching subsequent to the effective date hereof but prior to the date the proposed insured acquires for value of record the estate of interest or mortgage thereon covered by this Commitment.

#### STANDARD EXCEPTIONS:

- 2. Rights or claims of parties in possession not shown by the Public Record.
- 3. Easements, or claims of easements, not shown by the Public Record.
- 4. Any encroachment, encumbrance, violation, variation or adverse circumstances affecting Title that would be disclosed by an accurate and complete survey of the Land or that could be ascertained by an inspection of the Land.
- 5. Any lien, or right to a lien, for services, labor, or material heretofore or hereafter furnished, imposed by law and not shown by Public Records.
- 6. Taxes, or special assessments, if any, not shown as existing liens by the Public Records.

#### SPECIAL EXCEPTIONS:

- 7. All assessments and taxes for the year 2008 and all subsequent years.
- 8. Easements, if any, for public utilities installed in, under or upon the vacated alley in Block 8 prior to the vacation thereof, and for which no notice appears in the Office of the Recorder of Deeds.
- 9. Utility Easements reserved by Kansas City over that part of the premises in question in vacated alley as set forth in Ordinance filed January 22, 1957 as Document B221515 in Book B7028 at Page 54.
- 10. Liens, if any, arising from the general judgment of indebtedness of The School District of Kansas City or its predecessors in title.
- 11. Tenancy rights, either as month to month or by virtue of written leases, of persons now in possession of any part of the premises in question.
- 12. PLEASE READ THE EXCEPTIONS AND THE TERMS SHOWN OR REFERRED TO HEREIN CAREFULLY. THE EXCEPTIONS ARE MEANT TO PROVIDE YOU WITH NOTICE OF MATTERS WHICH ARE NOT COVERED UNDER THE TERMS OF THE TITLE INSURANCE POLICY AND SHOULD BE CAREFULLY CONSIDERED. End of Schedule B2

**MJ84641** 

#### **EXHIBIT A**

#### TRACT I:

All of lots 165 to 169, Both inclusive, and 171 to 174, both inclusive, of Block 7, and all of Lots 213 to 217, both inclusive, and the South 10 feet of Lot 218 of Block 8 in JARBOE'S ADDITION, a subdivision in Kansas City, Jackson County, Missouri, according to the recorded plat thereof.

Together with the East 1/2 of vacated alley lying West and adjoining Lots 165 to 169, both inclusive and Lots 171 to 174, both inclusive, Block 7, Jarboe's Addition.

#### TRACT II:

The South 13 feet of Lot 201 and all of Lots 202 thru 211 inclusive, Block 8, JARBOE'S ADDITION, a subdivision in Kansas City, Jackson County, Missouri, according to the recorded plat thereof. Together with that portion of the vacated alley as vacated by Ordinance No. 57625 and recorded March 8, 1926 as Document No. A274465 in Book B-2636 at Page 125.

#### **TRACT III:**

Lot 170 Block 7, JARBOE'S ADDITION, a subdivision in Kansas City, Jackson County, Missouri, according to the recorded plat thereof. Together with the East 1/2 of vacated alley lying West and adjoining.

#### TRACT IV:

The South 1/2 of LOT 190, BLOCK 7, JARBOE'S ADDITION, a subdivision in Kansas City, Jackson County, Missouri.

Together with the East 1/2 of vacated alley lying West and adjoining.

#### TRACT V:

The North 10 feet of LOT 187 and the South 10 feet of LOT 188, BLOCK 7, JARBOE'S ADDITION, a subdivision in Kansas City, Jackson County, Missouri. Together with the East 1/2 of vacated alley lying West and adjoining.

#### **TRACT VI:**

The North 10 feet of LOT 188 and the South 15 feet of LOT 189, BLOCK 7, JARBOE'S ADDITION, a subdivision in Kansas City, Jackson County, Missouri. Together with the East 1/2 of vacated alley lying West and adjoining.

#### TRACT VII:

The North 20 feet of the South 30 feet of Lot 187, except part taken for West Pennway, Block 7, JARBOE'S ADDITION, a subdivision in Kansas City, Jackson County, Missouri.

Together with the East 1/2 of vacated alley lying West and adjoining.

#### **TRACT VIII:**

The North 25 feet of LOT 189, Block 7, JARBOE'S ADDITION, a subdivision In

**Assured Quality Title Company** 

**MJ84641** 

Kansas City, Jackson County, Missouri.

Together with the East 1/2 of vacated alley lying west and adjoining.

#### TRACT IX:

Lot 186 and the South 10 feet of Lot 187, except that part of said premises taken for West Pennway, Block 7, JARBOE'S ADDITION, a subdivision In Kansas City, Jackson County, Missouri.

Together with the East 1/2 of vacated alley lying west and adjoining.

#### TRACT X:

The North 20 feet of the South 30 feet of Lot 188, Block 7, JARBOE'S ADDITION, a subdivision in Kansas City, Jackson County, Missouri.

Together with the East 1/2 of vacated alley lying West and adjoining.

#### TRACT XI:

Lot 185, except part in West Pennway, Block 7, JARBOE'S ADDITION, a subdivision in Kansas City, Jackson County, Missouri. Together with the East 1/2 of vacated alley lying West and adjoining.

#### TRACT XII:

The North 1/2 of Lot 190, all of Lot 191 and the North 32.25 feet of Lot 192, Block 7, JARBOE'S ADDITION, a subdivision in Kansas City, Jackson County, Missouri. Together with the East 1/2 of vacated alley lying West and adjoining.

#### TRACT XIII:

The South 1/2 of Lot 192, Block 7, JARBOE'S ADDITION, a subdivision in Kansas City, Jackson County, Missouri.

Together with the East 1/2 of vacated alley lying West and adjoining.

#### TRACT XIV:

Lot 212, Block 8, JARBOE'S ADDITION, a subdivision in Kansas City, Jackson County, Missouri, according to the recorded plat thereof. Together with that portion of the vacated alley as vacated by Ordinance No. 57625 and recorded March 8, 1926 as Document No. A274465 in Book B-2636 at Page 125.

125

# BOOK B 2636

dition, an e: Reginning n (11); runoint twelve e of beginning. however, that se the space over

and the right

ey so vacated d and character m said alley 1808 Of avery o in the reroute due to

and he is horeby , and tocause be filed for

with this

am for said of Karsas said ordinance of said City,

my official

son County.

103433

103434

COLUMNTEE REPORT.

Lower House.

TO THE HONORABLE THE LOWER HOUSE OF THE COLLLON COUNCIL OF KANSAS CITY, MISSOURI:

Gentlemen -- Your Conference Committee, to whom was referred the within document respectfully present our report:

We recommend that the Ordinance do pass.

Chas. H. Clark

Baehr

97294

97295

Filed for record and duly recorded in my office on this 8 day of March, A. D.

1926 at 8 o'clock A. M.

CHARLES H. MOORE

RECORDER

BY J. R. MORRISON

DEPUTY.

AN ORDINANCE To vacate the Alley between Summit Street and Medison Avenue. Kansas City, Missouri from a line 148.75 feet North of the North line of 20th Street to a line 237.50 feet North of the North line of 20th Street. BE IT ORDAINED BY THE COMMON COUNCIL OF KANSAS CITY:

Section 1. The Common Council of Kansas City does hereby ascertain and declare that heretofore, to-wit: On the 7th day of August, 1925, a petition was filed with the Clerk of Kansas City by The School District of Kansas City, for the vacation of the Alley between Summit Street and Madison Avenue, Korsas City, Missouri, from a line 148.75 feet North of the North line of 20th Street to a line 237.50 feet North of the North line of 20th Street , giving a distinct description of the Alley to be vacated, and also the names of the persons owning or claiming to own the property fronting thereon, and that due notice of the pendency of said petition has been given for twenty (20) days in the newspaper doing the city printing, and that the consent of the persons owning or claiming to own a three fourths majority of the front feet of the property immediately adjoining said Alley has been obtained therefor in writing, that esid consent has been acknowledged as deeds are acknowledged and was duly filed with the petition for such vacation in the City Clerk's office.

Section 2. That the Alley lying between Summit Street and Madison Avenue in Kansas City, Missouri, from a line 148.75 feet North of the North line of 20th Street to a line 237.50 feet North of the North line of 20th Street, be and the same is hereby vacated.

Section 3. That the City Clerk of Kansas City, Missouri, be and he is hereby authorized and directed to acknowledge this ordinance as deeds are soknowledged, and to cause this Ordinance and the consent of property owners hereinbefore referred to, to be filed for record in the Recorder's Office in Jackson County, Missouri.

Section 4. All Ordinances or parts of Ordinances in conflict with this Ordinance are, in so much as they conflict with this Ordinance, hereby repealed.

> PASSED Nov. 16, 1925 Wm. F. Fleming Speaker Lower, House of the Common Council

PASSED Nov. 23, 1925 David B. Childs President Upper House of the Common Council

ATTEST: Lillian L. Welle Lity Clark By Chae. W. Regan. Doputy.

Passed Nov 80, 1925 A. I. Beach May or .

(LS)

STATE OF MISSOURI 88 . County of Jackson .

On the let day of December, 1925, before me, a Notary public, in and for said County, personally appeared Lillian L. Wells, to me known to be the City Clerk of Kansas City, Mo., in the above and foregoing ordinance mentioned, and acknowledged the said ordinance to be the act and deed of said Kanzas City, duly ordained by the Common Council of said City, and duly approved by the Mayor of said City, as therein stuted.

IN TESTIMONY WHEREOF, I have hereunto set my hand and offixed my official seal at my office in Kansas City, Mo., the day and year first above written.

My term expires March 23, 1927.

(L.S.) Elmer W. Stark, Notary Public within and for Jackson County. Missour i.

COMMITTEE REPORT. Upper House.

TO THE HONORABLE THE UPPER HOUSE OF THE COMMON COUNCIL OF KANSAS CITY, MISSOURI:

Contlemen -- Your Stroets, Alleys & Grades Committee, to whom was referred the within document, respectfully, process our report:

We recommend that the Ordinance do pass.

W. L. Hutchison Frank Schibaby John V. Hill

102774

102775

COMMITTEE REPORT Hower House

TO THE HONORABLE THE LOWER HOUSE OF THE COLMON COUNCIL OF KANEAS CITY, MISSOURI:

Gontlamen -- Your Streets, Alleys & Grades Committee, to whom was referred the within dooument, respectfully present cur report:

We recommend that the Ordinance do pass.

Taylor Bashr Neibling 95467

95468

Filed for record and duly recorded in my office on this 8 day of March, A. D. 1926 at 8 o'clock, A. M. REC ORDER

CHARLES H. MOORE

BY J. R. MORRISON DE PUTT.

274467

AN ORDINANCE To vocate the Alley between Holmes Street and Charlotte Street and between a line the clongation of the North lines of lots Five, and Sixteen, in Block Ten Astor Place and the North line of 62nd Street, BE IT ORDAINED BY THE COLLION COUNCIL OF KANSAS CITY:

Section 1. The Common Council of Kansas City does hereby ascertain and declare that heretofore, to-wit: On the 25th day of August, 1925, a petition was filed with the Clerk of Kansas City by The Fletcher Cowherd Company (a corporation ) for the vacation of the Alley between Holmos Street and Charlotte Street and between a line the elongation of the North lines of Lots Five and Sixteen, in Block Ten, Astor Place and the North line of 62nd Street, giving a distinct description of the Alley to be vacated. and also the rames of the persons owning or claiming to own the property fronting thereon, and that due notice of the pendency of said petition has been given for twenty (20) days in the newspaper doing the city printing, and that the consent of the persons owning or claiming to own a three fourths majority of the front feet of the property immediately adjoining said

Alley are ac of 110

> batwe Astor

maint and s

> autho opuse

> > filed

are,

STATE Count

County Mo., bo th

at my

and d

TO TH

TO THE

withi

# B221515

# AN ORDINANCE

B7028PAGE 54
To vacate The Alley in Block 7, Jarboe's Addition being the block bounded by 18th Street, Madison Avenue and West Pennway from the south line of 18th Street to the south line of Lot 185, Block 7, Jarboe's Addition

Be it Ordained by the Council of Kansas City:

Section 1. The Council of Kansas City does hereby find and declare that heretofore, to-wit: On the 22nd day of October , 1956, a petition was filed with the City Clerk of Kansas City by School Dis rict of Kansas City, No.,

for the vacation of The Alley in Block 7, Jarboe's Addition being the block bounded by 18th Street, Madison Avenue and West Pennway from the south line of 18th Street to the south line of Lot 185, Block 7, Jarboe's Addition

The state of the s

giving a distinct description of the alley to be vacated, and also the names of the persons and corporations owning or claiming to own the property fronting thereon, and that due notice of the pendency of said petition has been given for twenty (20) days in the newspaper doing the city printing, and that the consent of the persons and corporations owning or claiming to own three-fourths of the front feet of the property immediately adjoining and alley has been obtained therefor in writing, that said consent has been acknowledged as deeds are acknowledged, and was duly filed with the petition for such vacation in the City Clerk's Office.

B7()28 PAGE

Section 2. That the Council finds that the City, Plan Commission has duly endorsed its approval of this Ordinance hereon,

Section 8. That The Alley in Block 7, Jarboe's Addition being the block bounded by 18th Street, Madison Avenue and West Pennway from the south line of 18th Street to the south line of Lot 185, Block 7, Jarboe's Addition

Reserving to Kansas City the license and right to locate, construct and maintain, or authorize the location, construction and maintenance of conduits, water, gas and sewer pipes, poles and wires, or any of them, over, under, along and across said vacated alley be and the same is hereby vacated.

Section 4. That the City Clerk of Kansas City, Missouri, be and he is hereby authorized and directed to acknowledge this ordinance as deeds are acknowledged, and to cause this ordinance and the consent of property owners hereinbefore referred to, to be filed for record in the Recorder's Office in Jackson County, Missouri. Section 5. All Ordinances or parts of Ordinances in conflict with this Ordinance are, in so quich as they conflict with this Ordinance, hereby repealed. City Enginees STATE OF MISSOURI. County of Jackson On the 14 1 day of January ...... , 19. 57, before me, a Notary Public in and for said County, personally appeared...... Margaret Strahm to me known to be the City Clerk of Kansas City, Mo., in the above and foregoing ordinance mentioned, and acknowledged the said ordinance to be the act and deed of said Kansas City, duly passed by the Council of said City, and became effective as therein stated. In Testimony Whereof, I have hereunto set my hand and affixed my official seal at my office in Kansus City, Mo., the day and year first above written. My term expires Peb. 28 19 59, Notary Public within and for Jackson County, Missouri. IN RECORDER'S OFFICE STATE OF MISSOURI, County of Jackson I, the undersigned, Recorder of Deeds within and for the County aforesaid, do hereby certify that

In Testimony Whereof, I hereunto set my hand and affix the soul of said office, at Kansas City,

acknowledgment thereon endorsed, is recorded in the records of this office in Book ...

Mo., this day and year last aforesaid.

# COMMITTEE REPORT

|                          | Gentlem<br>pectfully    | en:—Yo<br>present (                   | our report.   | Kansas City<br>improvement<br>inance do | ts Committee             | to whom                  | was referred the                      | he within ordinan               | ee<br>-      |
|--------------------------|-------------------------|---------------------------------------|---|---|--------------------------|--------------------------|---------------------------------------|---------------------------------|--------------|
|                          |                         | · · · · · · · · · · · · · · · · · · · |   |   |                          | 15                       |                                       |                                 | ·<br>        |
| <del></del>              |                         | <u> </u>                              | <del></del>   | · · ·                                   |                          | 1                        | · · · · · · · · · · · · · · · · · · · | <u> </u>                        | <del>-</del> |
|                          |                         | , ,                                   |   | - · · · · · · · · · · · · · · · · · · · |                          | ·                        |                                       | 1 *                             |              |
|                          | γ (= 3)                 |                                       |   |   | - <b>•</b>               | Saton                    | Sien and                              | 73117                           | ,            |
| •                        |                         |                                       |   |   |                          | APPROVED                 | NOV 1 9 1956                          | 73118                           | 3            |
| 251.50                   | ss this Ordinance.      | ANCE                                  | y in Bik. 7,<br>on being<br>St., Madison<br>way   | 18th Street<br>185, Blk. 7,             | 54                       | and the same             | 57<br>4 .257<br>80                    | Page 14/<br>Love City Clerk.    | •            |
| 12-17-56 M. J. S. C. 187 | dvertisedx votes necess | AN ORDINAN                            | To vacate The Alley in E  Jarboe's Addition bei bounded by 18th St., Ave., & W. Pennway | Fr: S/L of 18th<br>To: S/L Lot 185      | B702888                  | Introduced by Councilman | ve ve                                 | Book 142 Book 142 By Course 100 | 11/23        |
| EFFECTIVE<br>R PASSAGE   |                         |                                       | 30%7  | DEC 2 1 1956                            | EC 2 8 1955              | 4 1557                   | AECEIMED A                            | FCRI FECTORO                    |              |
| S ORDINANCE<br>DAYS AFTE |                         | -                                     |   | No                                      | No.<br>Second Reading DE | Third Reading JAN        | TATHAY! DECORDE                       | ECARRITA<br>RIOF DEPOS          | 2a           |

1.74

| B'7028PAGE                  | 58   |   | * ***  |
|-----------------------------|--|---|--|
| By Month Lee and Heresa Lee | By Man   | for the vacation of which a petition has been filed, do as such abutting owners may be vacated in manner and form, as set out in said petition.  We severally own the property set opposite our names signed below.  Witness our hands this | IN THE MATTER OF THE VACATION OF the alley in Block Addition, bein; the block bounded by 18th Street, Street, West Pennway and Belleview Avenue from the in said Block 7  Knum All Men By Ches Breards: That we the opposite our names respectively and immediately adjoining the alle |
|                             | All of Lots 165 to 175, inclusive, all of Lot 185, the north 30 feet of Lot 187, all of Lots 188, the north 30 and 191 and the north half of Lots 100 192, Block 3, Jarboe's Addition  Jour, one-balf of Lot 192, Block 3, Jarboe's Addition | ners hereby consent that said alley   | Hock 7, Jarboets  eet, adison, 20th  the south line of lat Street to the south line of Lot  the undersigned, being the owners of the real estate described below set  alley aforesaid  |

STATE OF MISSOURI) On this \_\_\_

the day and year last move written. affixed my notarial sea at my office in Kansas City, Missouri and said before mg, appeared personally known, who being that said instrument was signed and sealed in behalf instrument to be the fra said corporation by autbrit instrument is the corporate corporation, and that is the President IN WITNESS WHEREOF I have hereunto set my hand and W. R. Stanley ਜ਼ act and deed or day of seal affixed to the foregoing y of its Board of Directors, seal of said corporation and by me duly sworn, did say that of Sage Land Company, a acknowledged said October W. R. Stanley said corporation. . 195(, 5 ae

Notary Public within and for said County and State

September 27, 1957

My commission expires STATE OF MISSOURI, | 88. the day and year last above written. to me known to be the person. I described in and written. said instrument was signed and scaled in behalf of said corporation by authority of its Board of Directors, and said of Lansas City County of JACHEO! State of SSOUT 3. ewitt My commission expires In Testimony Whereof, I have hereunto set my hand and affixed my official seal at my office in said county, the day and year first IN WITNESS WHEREOF, I have hereunto set my hand and affixed my notarial seal at my office in Lagrance in Course On this On this free act and deed. Theresa Lee, Bert Lee and Howard C. . ..to me personally known, who being by me duly sworn, did say that he is the President of n Corporation, and that the seal affixed to the foregoing instrument is the corporate seal of said corporation and that 8-15 .....day of day of\_ who executed the foregoing instrument and acknowledged that acknowledged said instrument to be the free act and deed of said corporation. October, .... 195........ before me personally appeared ... , 195...., before me, appeared. Notary Public within and for said County and State. The delication light triet executed the same as above

60

Notary Public, Jackson County, Missouri

said Block 7 by 18th Street, adison, 20th Street Addition, being the block bounded the alley in Block 7, Jarboe's fro. The south line of 18th CONSENT OF PROPERTY OWNERS the south line of Lot Pennway and Bellwiew Avenue

4/197

80 3 E8

37, 76

FILED WITH CITY CLERK

MARGARET October 22 STRAHM , City Clerk. .., 19.56

Total Frontage

Requisite of 3% of Frontage Frontage Signed for

Majority--Minority

BY NUSSEE

NOV 1 9 1956 APFROVED

Charles II

TLED FOR RECORD AND DULY RECORDED IN MY OFFICE ON THIS TOP OF THAN SCARRITT RECORDER.



## APPENDIX C HISTORICAL USE DOCUMENTATION





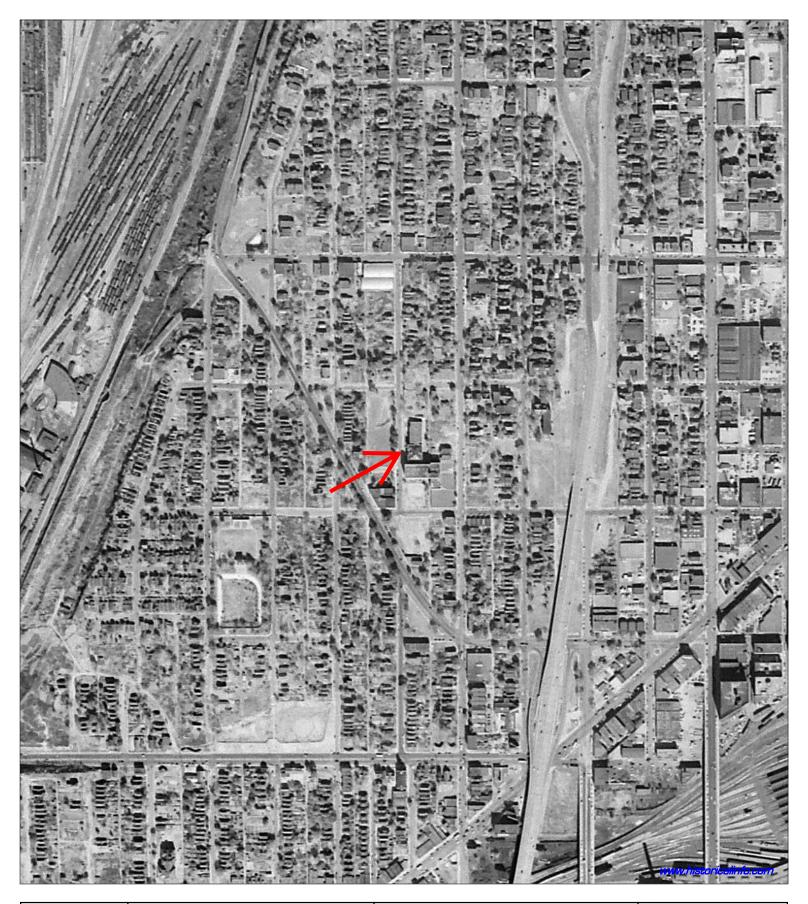


1940

HIG Project Number: MAI-3163

Client Project Number: 103S0684.01








### 1952

HIG Project Number: MAI-3163

Client Project Number: 103S0684.01





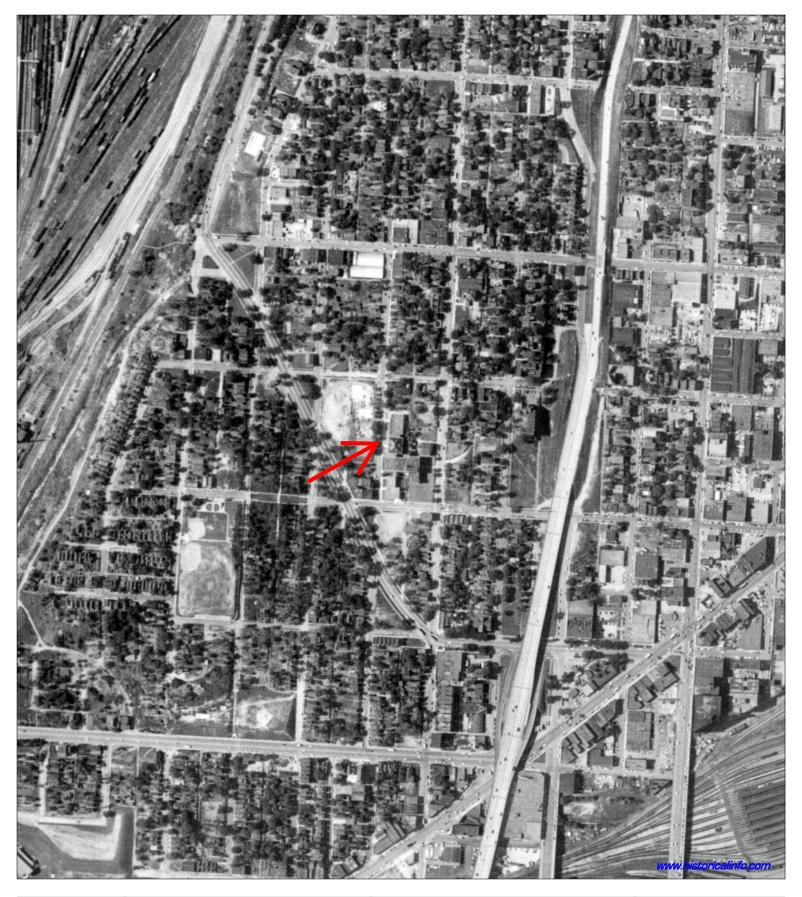


#### 1955

HIG Project Number: MAI-3163

Client Project Number: 103S0684.01 Approximate Scale 1:9600 (1"=800')







### 1957

HIG Project Number: MAI-3163

Client Project Number: 103S0684.01





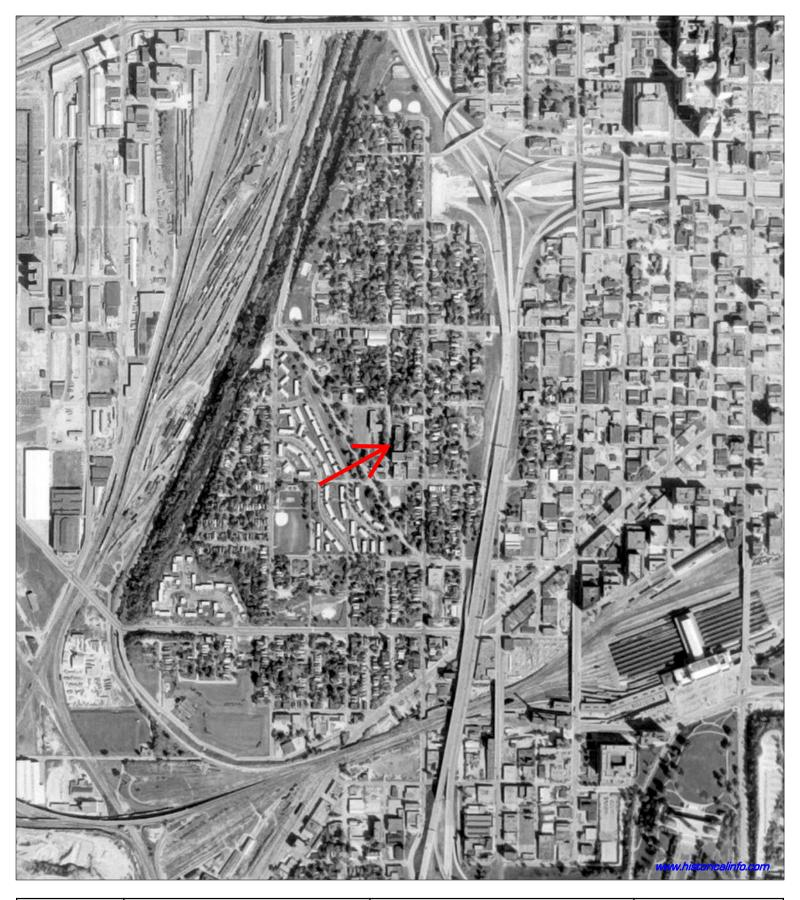


### 1963

HIG Project Number: MAI-3163

Client Project Number: 103S0684.01







1970

HIG Project Number: MAI-3163

Client Project Number: 103S0684.01







1976

HIG Project Number: MAI-3163

Client Project Number: 103S0684.01








1979

HIG Project Number: MAI-3163

Client Project Number: 103S0684.01







1983

HIG Project Number: MAI-3163

Client Project Number: 103S0684.01








#### 1991

HIG Project Number: MAI-3163

Client Project Number: 103S0684.01 Approximate Scale 1:6000 (1"=500')







#### 1996

HIG Project Number: MAI-3163

Client Project Number: 103S0684.01








#### 2003

HIG Project Number: MAI-3163

Client Project Number: 103S0684.01 Approximate Scale 1:6000 (1"=500') W S



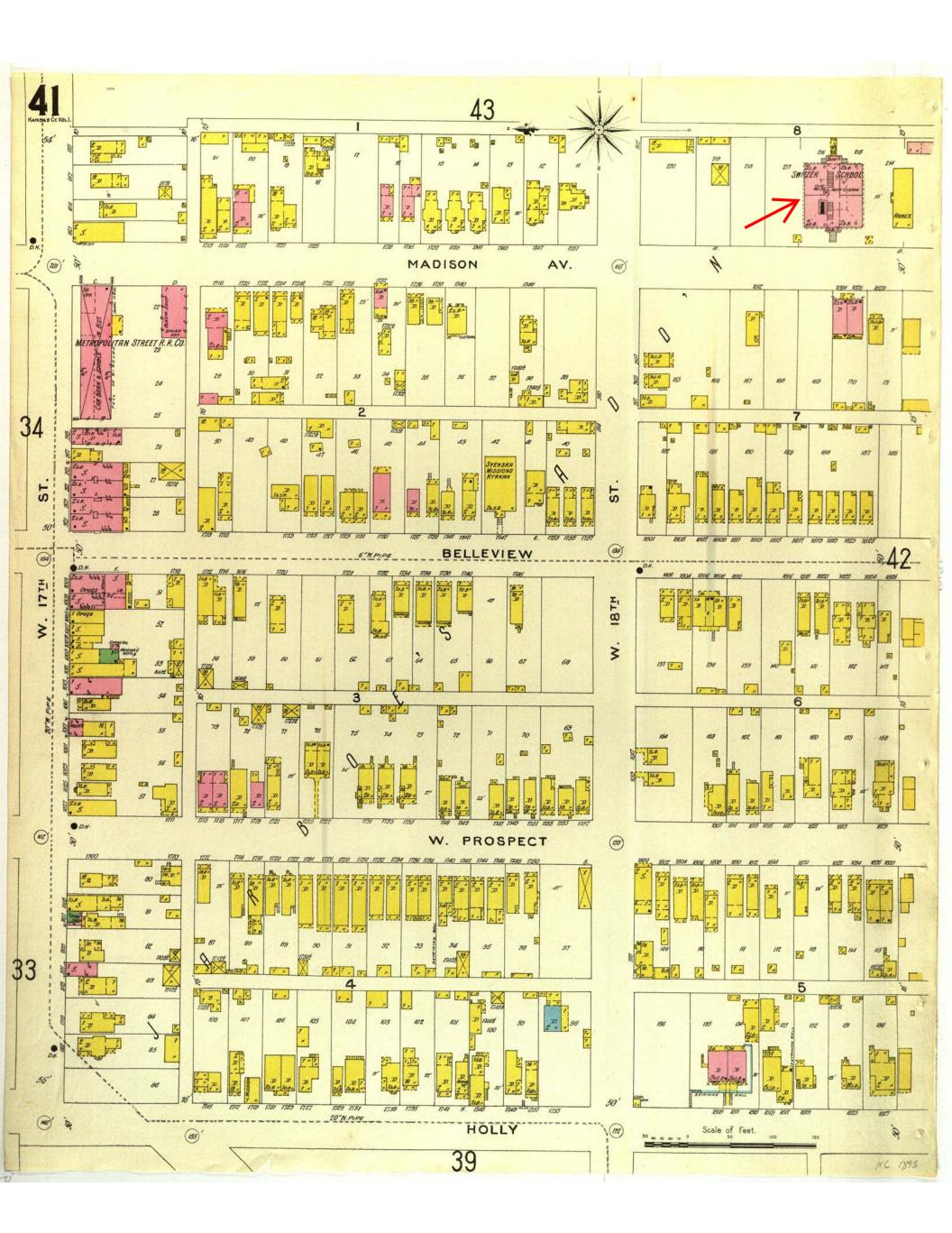


### 2007

HIG Project Number: MAI-3163

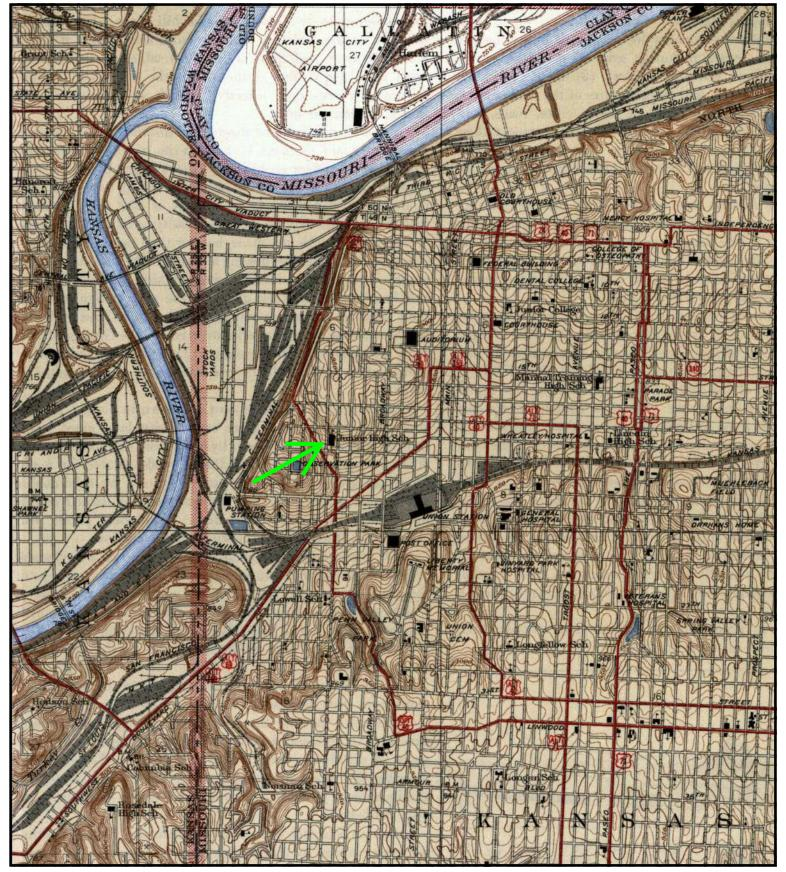
Client Project Number: 103S0684.01 Approximate Scale 1:6000 (1"=500')







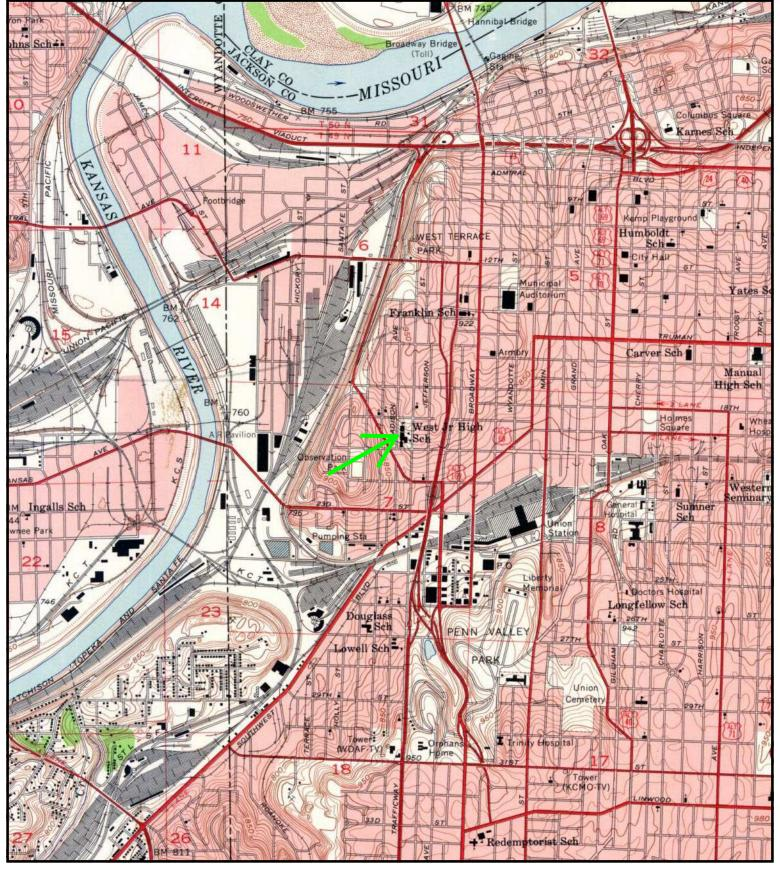




UNITED STATES GEOLOGICAL SURVEY 7.5 MINUTE SERIES TOPOGRAPHIC MAP 1:31,680 SCALE

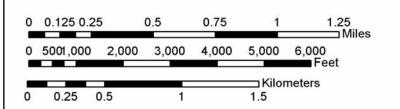


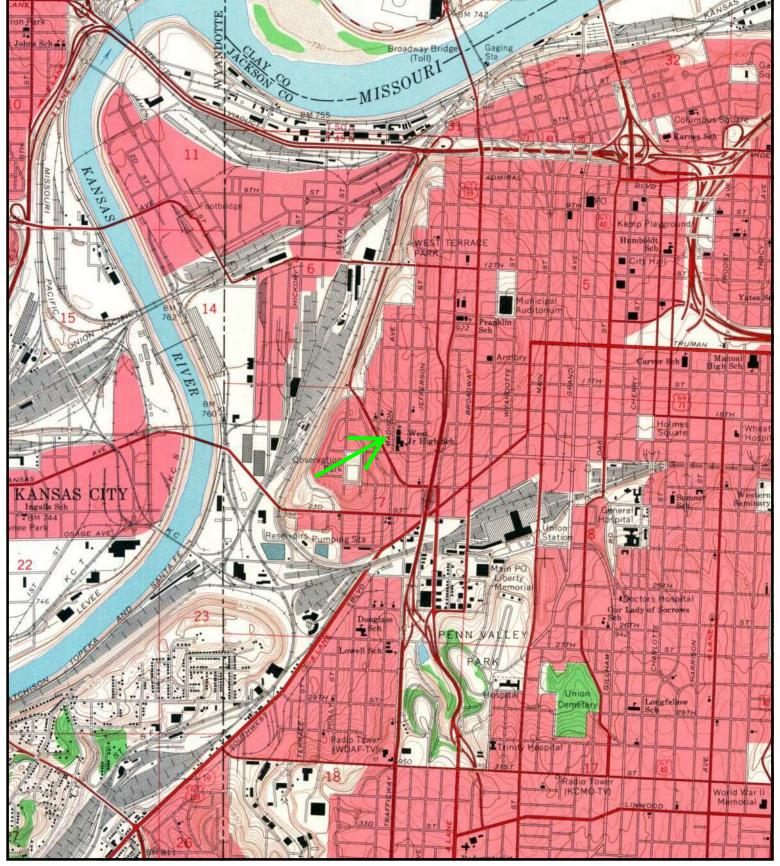
| 0 | 0.25     | 0.5    | 0.75 1   | 1 1.2 | 25 1.5        | 1.75<br>Miles |
|---|----------|--------|----------|-------|---------------|---------------|
| 0 | 7501,500 | 3,000  | 4,500    | 6,000 | 7,500<br>Feet | IVIIIes       |
| 0 | 0.25 0.5 | 0.75 1 | 1.25 1.5 |       |               |               |



UNITED STATES GEOLOGICAL SURVEY 7.5 MINUTE SERIES TOPOGRAPHIC MAP 1:24,000 SCALE



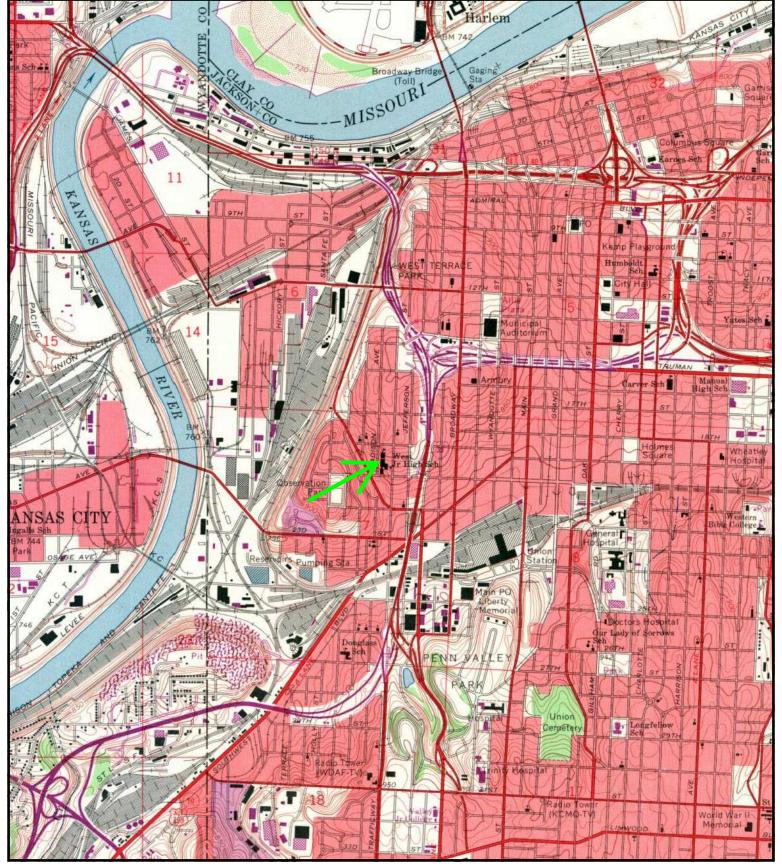




UNITED STATES GEOLOGICAL SURVEY 7.5 MINUTE SERIES TOPOGRAPHIC MAP 1:24,000 SCALE



| 0 | 0.125 0.2 | 25    | 0.5   | 0.75  | 1     | 1.25<br>Miles |
|---|-----------|-------|-------|-------|-------|---------------|
| 0 | 5001,000  | 2,000 | 3,000 | 4,000 | 5,000 | 6,000<br>Feet |
| • | 0.25      | 0.5   | 1     |       | Kilor | meters        |



UNITED STATES GEOLOGICAL SURVEY 7.5 MINUTE SERIES TOPOGRAPHIC MAP 1:24,000 SCALE



| 0 | 0.125 0.2 | 25    | 0.5   | 0.75  | 1            | 1.25<br>Miles |
|---|-----------|-------|-------|-------|--------------|---------------|
| 0 | 5001,000  | 2,000 | 3,000 | 4,000 | 5,000        | 6,000<br>Feet |
| 0 | 0.25      | 0.5   | 1     |       | Kilor<br>1.5 | meters        |

| inge<br>Gras                   | . 89<br>. 96 @                     | 816<br>816                      | -84<br>-84                      | 2 – 8<br>2 – 8  | 463<br>463                        |   |
|--------------------------------|------------------------------------|---------------------------------|---------------------------------|---|-----------------------------------|---|
| NTS                            | N<br>. 96<br>. 97<br>. 97          | 816<br>816                      | -47<br>-22<br>-42               | 1 - 3<br>1 - 7<br>1 - 8                                     | 738<br>756<br>3263                |   |
| tty .<br>ra .<br>oney          | .97<br>.98<br>.97<br>.98           | 816<br>816<br>816               | -42<br>-42                      | 1-7<br>1-1<br>1-5<br>1-1<br>2-8                             | 384<br>540<br>467                 |   |
|                                | .98<br>.11<br>.97                  | 816                             | -42                             | 2-6<br>1-7<br>1-7   | 967<br>1084<br>1152<br>1557       |   |
| on .<br>Idress<br>son          | 98<br>96<br>98                     | 816<br>816<br>816<br>816<br>816 | -22<br>-22<br>-84<br>-84<br>-42 | 1-7<br>1-6<br>2-3<br>2-0                                    | 363<br>813<br>8683<br>9626<br>954 | A |
| tosh                           | . 98<br>. 11<br>. 97               | 816<br>816<br>816               | -28<br>-22<br>-47               | 3-3<br>1-9<br>1-1   | 8427<br>865<br>386                | D |
| nson                           | . 96<br>. <del>-</del><br>. 98     | 816<br>816<br>816               | -42<br>-42<br>-42               | 11 – 0<br>11 – 5<br>11 – 6                                  | 258<br>822<br>243                 | R |
|                                | .96<br>.11<br>.98<br>.96<br>.97    | 816<br>816<br>816               | -42<br>-22<br>-47               | 2 - 8<br>1 - 6<br>2 - 9<br>1 - 6<br>1 - 1<br>1 - 8<br>2 - 0 | 683                               | S |
| lton<br>cott<br>ner            | .98 •<br>.98<br>.96<br>. NI        | 816<br>816<br>816               | -22<br>-42                      | 2-0<br>2-0<br>1-8<br>1-4                                    | 840                               |   |
| LR In<br>NTS<br>ply C<br>s Inc | c 91<br>c 97<br>c 87<br>o 66<br>95 | 816<br>816                      | -87<br>-48<br>-24<br>-24<br>-24 | 3-7<br>1-7<br>1-5<br>1-0                                    | 350<br>500<br>588<br>030<br>588   |   |
| s Inc<br>s .<br>ilk Co<br>L DR | . 98<br>79                         | 816<br>816                      | -23<br>-48                      | 1 – 6<br>3 – 5  | 585<br>767                        |   |
|                                |                                    |                                 |                                 |   |                                   |   |

| នា   | 2000 KANSAS CITY CC   | LE PAGE 29   |
|--|---|--|
| LY AVE INTS  | 175 185 195 NP<br><b>BUNKER AVE INTS</b>  | 215★ Film Row Pctrs Crp ロ 816-474-<br>★ Film Scty Grtr Ks ロ 816-474-   |
| Mark Angels MC 98 913-621-2123   | 199 KAW Valley Inn<br>Motel   | * Hess Newmark Owns 98 816-474-<br>* Hill Sidney W Atty 96 © 816-421-  |
| Conneth Jackson . A 913-321-5752   | * Eagle Inn 96 913 – 342 – 8592<br>* Eagle Inn Rsrvtns 94 913 – 342 – 5332  | * Madrigal M Jr Attn 11 816 - 471<br>* Magee L R Atty . 96 816 - 221   |
| NP  Sorge Byrd   | 1   | ★ Mangan Productions 97 816 - 421 -<br>★ The Mrtnz Frm Lic □ 816 - 221 - 9   |
| McCon  | 201 203   | I ★ Matthouse Atty 96 @ 916 _ 221 (  |
|  | ★ Ke City Trok Trond 72 913_321_7257  | * Morse M J Attny II 816-842-<br>* Morse M J Attny II 816-842-<br>* Nastasi Joe Atty 96 816-221-   |
| Amon Clay 73 913 – 321 – 1796<br>Bigune R Orth 84 913 – 321 – 0593<br>518 2519 2520 . NP   | * Ks City Trck Trmn 72 913-321-7076<br>218* Reeds Pish&At RPR II 913-342-7707<br>251 NP   | * Reagan J R Aty . □ 816 -221 -<br>* Regan EJ Aty . □ 0816 -221 -<br>A * Regan Firm The Lic □ 0816 -221 -  |
| 523 2525 NP<br>lay Peggy Anderson 98 913 –371 – 6511   | - HOMER AVE INTS  | A * Regan Firm The Lic II © 816 – 221 – 1<br>* Rigby Pictures Crp 95 © 816 – 474 –   |
| C Brooks 79 913 – 321 – 7862   | 840 Dennis S Margrave 96 913 –371 –7941<br>* Margrave Dennis 92 913 –371 –7941<br>1021* Ks City Hrdwd Crp 95 913 –621 –1975   | * Rigby V H Jr Atty 95 © 816 -421 -<br>* Scc & Associates 96 816 -283 - 3  |
| 522 2525 NP INP Pergy Anderson 98 913 - 371 - 6511 60 2602 2605 NP 1   | 1021 * Ks City Hrdwd Crp 95 913-621-1975  | A * Regan Him Ine Lic II ∘ 816 - 221 -<br>* Rigby Pictures Crp 95 ∘ 816 - 474 -<br>* Rigby V H Jr Atty 95 ∘ 816 - 421 -<br>* Scowles D K Atty 95 ∘ 816 - 421 -<br>* Thank You Wit Dsny 95 ∘ 816 - 474 -<br>* Unvrsl Music&Vid II 816 - 471 -<br>* Warren Simone Atty 96 ∘ 816 - 421 -<br>* Warther Cmpttn 97 * 816 - 283 -<br>* Wheeler B Atty 98 * 816 - 284 -<br>* Winterbern Office 96 * 816 - 421 -<br>* Wheeler B Atty 98 * 816 - 842 -<br>* Winterbern Office 96 * 816 - 421 -<br>* Winterbern Office 96 * 816 - 421 -<br>* Winterbern Office 96 * 816 - 481 - |
| Connell 80 913-281-4062  | - METROPOLITAN AVE INTS   | * Warren Simone Atty 96 ⊙ 816 – 421 – 2  * Weather County 97 816 – 283 – 3   |
| entia Piatt 87 913 – 321 – 4416  | 1509 1510 1512 ND   | * Wheeler B Atty .98 816 -842 - 6<br>* Winterberg Office 96 816 -421 - 5   |
| Wooderd 92 913 – 371 – 4405  | 1514 John J Merino 89 913 - 371 - 0354<br>1516 NP<br>1517 C D OHara 98 913 - 342 - 1363<br>1519 NP<br>1520 Oscar Herrera 97 913 - 342 - 1792<br>1521 Miriam K Devore II 913 - 342 - 0708  | 219★ Art Lithocraft Co 816 – 421 – 8<br>220★ American Vacuum 97 816 – 471 – 3  |
| 540 2641 NP  | 1519<br>1520 Oscar Herrera 97 913 –342 – 1792   | - CENTRAL ST INTS - MCGEE ST INTS  |
| Recodure Paschall .74 913 –321 – 0308  | - HODE AVE INTS   | - OAK ST INTS<br>- BROADWAY ST INTS  |
| 718 2714 NP<br>Edition Watson 95 913 -342 - 1558   | SHEARER RD INTS   2011    Joe Smith   | 400 402 404 406 NP<br>408 410 NP   |
| Temara Lamy , 91 913 – 621 – 4540  | 2012 D Moore 96 913 –677 – 1147<br>2018 NP<br>2019 Woodell J Clock 70 013 225 E003  | 1 /112 R Hornandon ir 17 🛎 916 221 2   |
| 440  | 2019 Wendell J Clark . 79 913 – 236 – 5093<br>2023 NP<br>2026 R Garcia 913 – 722 – 6692   | 414 Mary L Arreguin 73 • 816 - 221 - 416 A R Gonzales 73 • 816 - 221 - 422 J Hernandez 91 816 - 471 - 5451 NP  |
| Shord Logan  | 2027 NP<br>2031 Chas 0 Harney II 88 913-677-3710  | - WASHINGTON ST INTS   |
| NUMBER OF THE STATE OF THE STAT | Shawn Harney 95 913 -677 - 0343 2032 Juliet Moore   | - E 18TH ST INTS<br>- SUMMIT ST INTS   |
| NP 913 - 342 - 2849 NP 913 - 281 - 5262 NP 913 - 281 - 5262  | 2037 Elizabeth Gamino . 1 913-722-4995<br>2061 2063 2065 NP   | 811 Enrique Talavera . 96 • 816 - 421 - 5<br>814 Thomas Garcia . 94 • 816 - 842 - 8  |
| BE MCCAROS   | - STEELE RD INTS<br>2109 2111 2120 NP   | 13 RESIDENCE 44 BUSINE   |
| NP 913 -621 - 5994 NP NP NP NP   | - STEELE RU INTS<br>2109 2111 2120 . NP<br>2125 Anna Andrade . 86 913 -432 - 7932<br>2136 2139 2140 NP<br>- SHAWNEE DR INTS   | ■ E 18TH TER 64  |
| 37 MTS 36 NP 36 NP 36 NP 37 NP 38 NP   |   | 4800- 4999 CT 22 \$EI<br>6300- 6599 CT 21 \$EI   |
| Marison 80 913 –342 – 7255   | 2205 Vernon Hourke 96 913 - 262 08/3/<br>2209 2217 NP   | 4809 4816 4820 4822 NP<br>4832 NP  |
| 3074 3078 . NP   | 2220 Alfonso Reyes 93 913 – 236 – 9713<br>2221 Shawn King 98 913 – 831 – 3247<br>2305 S.C. Bustamente 88 913 – 236 – 7096   | 4832NP<br>4834 Royal McMillon . 94 816 –231 – 6<br>4842NP  |
| Marice E Brazeal 82 913-371-4794   | 2315 Toni Lovelace  | 6325 John P Barbarich . 95 816 – 241 – 1   |
|  | MATNEY AVE INTO   | = FREMONT AVE INTS   |
| REW AVE INTS<br>AND INTS<br>INTERNATION NP   | 2400 NP<br>2408 Ruby Hare 96 913 –362 – 3687  | 6401 Leon King Jr 93 816 -483 -5<br>6409 My Lam II 816 -231 - 6<br>6410 Larry D Dobson 87 • 816 -483 - 6<br>6411 NP  |
| NP   | 2409 Raymond Gochenour 88 913 – 262 – 1804 2417 NP  | I - FULLEK AVE IN 15   |
| RESIDENCE 62 BUSINESS  | 2418 A Shepherd 74 913 - 432 - 3346<br>2428 Edward Whiles 93 913 - 384 - 8968   | 6500   |
| TN ST 66102  | 1 7436 Frank Δ Brown 57 913 _ 263 _ 9542  | 6507 Lewis W Friedly . 66 • 816 -483 -4  |
| 1- 57 CT 416 \$E.C23<br>2- 298 CT 422 \$E.D23  | 2441 Jack Gipson 81 913 – 322 – 8127<br>2446 Paul E Rogers 98 913 – 236 – 7132<br>2447 NP<br>2455 Allan Blaskowski 92 913 – 384 – 6960  | 6511 NP<br>6517 William Mays 68 • 816 -483 - 3<br>6518 Bruno Wrzesien 71 • 816 -241 - 0  |
| 217- 215 CT 423 \$ED24<br>217- 399 CT 425.02 \$ED23  | 2447<br>2455 Allan Blaskowski .92 913 –384 – 6960   | 6521 NP<br>6525 Hoa B Tran 96 • 816 – 483 – 3  |
| 1695 CT 425,02 \$E.D23<br>169- 1595 CT 450 \$E.F24   | 2307 NF   | 6526 Randy Eidson 98 • 816 -241 - 6<br>22 RESIDENCE  |
| 209- 2099 CT 428 \$DD15<br>200- 3199 CT 434 \$ED15   | 2511 Benj F Lewis Jr . 56 913 – 262 – 9253<br>2514 Charles A Chase . 81 913 – 262 – 4404<br>2517 2523 NP  | ● E 19TH AVE 64  |
| Coo F&Sons 96 913 –621 – 6400<br>Coo F&Sons 96 9 913 –621 – 6400<br>Coo F&Sons 96 913 –371 – 3257  | 2525 D A Lacefield . 91 913 - 236 - 9348<br>2530 Bill Miller 84 913 - 262 - 8067  | From 1900 Burlington E<br>North Kansas City  |
| Mortuary 96 913-371-3257<br>Mortuary 96 913-371-3224<br>Mortuary 97 913-321-1429   | Gracie Miller 87 913 - 262 - 8053 - HAGEMANN ST INTS  | 400- 599 CT 200 \$EH   |
| Tate Amer Ks Cty II © 913 –321 –1429<br>Mas Armitr&Elec 913 –371 –9999   | 2601 NP<br>2604 Delbert Hilt 97 913 – 362 – 7443  | 405 ★ Kavanaugh C C Do 97 816 -471 - 2<br>★ Mullins B L MD . 98 © 816 -471 - 2   |
| Mas Sheiric 78 © 913 – 371 – 9999  | 1 2608 NP   | ★ Robinson A R DPM 98 816-471-0<br>★ Robinson Dvd A DPM 98 ⊙ 816-471-0   |
| Met Catchow . 97 913 - 371 - 4164<br>NP  | 2610 * Light Marvin   | * Robinson S C DPM 98 © 816 -471 - 0<br>* Cicero Steven M . 97 © 816 -471 - 2  |
|  | 2632 D M Hilt 90 913 – 722 – 0148<br>2633 2635 NP<br>2637 D A McKenzie  | * Haley Ted M MD 63 © 816 -471 -2<br>* Nrthtwn Medci Grp 69 © 816 -471 -2  |
| AME INTS   | ★ McKenzie Dbrh DC 98 913 - 262 - 8179<br>★ McKenzie Dbrh DC 98 913 - 722 - 2424<br>2646 Robert L Pendleton 69 913 - 362 - 2172   | * Nrthtwn Medci Grp 69 0 816 - 471 - 2  * Pileggi Felix A 90 0 816 - 471 - 2  * Roberts Procrupts 63 816 - 471 - 2  * Roberts Procrupts 63 816 - 471 - 0   |
| Scardo Bustamarte 11 913 – 321 – 4671<br>Scardon McKinney 98 913 – 371 – 6799  | - ALMA AVE INTS   | × nonsn uvu a urmis/ © 810 –4/1 – u  |
| Seven 98 913-342-6188  | 2700         2704         NP           2707         Harvey Smith         97         913 –671 –8022           2709         M Vanoy         84         913 –384 –1768           2718         Wesley Smith         87         913 –262 –7315           2721         Ada Roberts         56         913 –722 –3689           2735         Mokey Brashear         56         913 –722 –3689           4 Mokey Brashear         56         913 –724 –9689 | ★ Rbnsn S C DPM N97 © 816 –471 – 0<br>★ Smooth Silhouettes □ 816 –421 – 7<br>520★ Sanford-Brown Clg 97 816 –472 – 7  |
| Mendiola II 913-621-2181   | 2718 Wesley Smith 87 913 - 262 - 7315<br>2721 Ada Roberts 56 913 - 722 - 3689   | 522★ Access Svc Д 816-842-6<br>16 BUSINES  |
| Lates  | 2735 Weivin Diasiedis . 30 313-230-0332   | ● W 19TH AVE 64  |
| J Reynolds Jr . 21 913 – 342 – 6215<br>Bods E Winslow 81 913 – 321 – 7962  | 2745 Zetilla Mack 70 913 – 236 – 4254<br>William J Vanoy 70 913 – 236 – 4254<br>2747 Roy Williams 66 913 – 722 – 6378   | New Street-1998.<br>1- 299 CT 200 \$EH   |
| Transkino 80 913 – 281 – 3366<br>NP  | 2/33 NP   | 200 ★ ADM Soybean Prcsg 98 816 –221 – 2<br>1 BUSINES   |
| M Rodriguez II 913-321-4319<br>Ro Schulz 94 913-342-7045   |   | ● E 19TH ST 64   |
| Bory L. Morgan   | W 18TH ST 64108 From 1800 Main W  | From 1900 Main E   |
| 90 913-281-3168<br>NP  | 0 1- 199 CT 31 \$E.E27<br>E 2- 198 CT 28.02 \$E.D26   | 1- 1099 CT 31 \$E.E<br>1100- 1799 CT 32 \$E.E<br>1800- 2399 CT 32 \$E.E<br>3000- 3199 CT 23 \$E.E<br>3200- 3299 CT 33 \$E.E<br>3300- 3499 CT 23 \$E.E<br>3600- 3799 CT 33 \$E.E  |
| E Windoman .59 913 – 371 – 0228<br>NP<br>1000 J. Junez . II 913 – 321 – 7985   | 200- 299 CT 200 \$E.H 7<br>E 300- 398 CT 28.02 \$E.D26<br>O 301- 399 CT 31 \$E.E27  | 1800- 2399 CT 32 \$EE<br>3000- 3199 CT 23 \$EE   |
| Figure C Edwards 89 913 -621 - 2779 13 -621 - 3486   | 0 301- 399 CT 31 \$EE27<br>E 400- 498 CT 200 \$EH 7<br>401- 998 CT 29 \$ED26  | 3200 3299 CT 33 \$EE<br>3300 3499 CT 23 \$EE<br>3600 3799 CT 33 \$EE   |
| 913 – 281 – 4089<br>96 – 913 – 321 – 1104  | 110 * HrtInd Laser Mkg 98 816 -842 - 4894<br>112 * H & H Embroidery 97 816 - 474 - 7007   | 3880 4/33 CI 23 3EE  |
| 3 - 321 - 110/   | BALTIMORE AVE INTS     WYANDOTTE ST INTS  | 4800- 4999 CT 22 \$E.E<br>5800- 5899 CT 22 \$E.E   |
| 2 Richardson 80 913 – 321 – 0140<br>Real Richardson . 21 913 – 321 – 4717  | 113★ Promail Serv Inc . 87 816 - 283 - 3247 119★ Bay Leather Corp 816 - 421 - 7165  | 6600 6799 CT 21 \$ED<br>8500 8698 CT 109.02 \$ED<br>7* Jif Products Co .91 816-421-0   |
| NP 913-342-3779  | 128 * Y Js Snack Bar 96 816 - 472 - 5533<br>130 * Visds B&W Presq 81 816 - 421 - 1077   | * Mrrsy Jhn Indstrs 91 © 816 -421-0  * WALNUT ST INTS  |
| 93 913 - 321 - 6304 NP NP 1 1772   | * Visds Pht Std Ofc 80 ⊙ 816 – 421 – 1077<br>* Vieisides Pht Std 96 816 – 421 – 5019  | - GRAND BLVD INTS - MCGEE ST INTS  |
| 6 1 BehAfint Co 92 913 - 321 - 1772<br>1 1 1 1 1 1 1 1 1 1 1 1 1 1 1 1 1 1 1   | 214 ★ Alice MIIr Intrrs . 87 816 –472 –6474<br>★ Miller Interiors . 95 © 816 –472 –6474<br>215 Building   | - OAK ST INTS<br>- LOCUST ST INTS  |
| 84 913 - 371 - 8058<br>NP  | * Bonney S Atty 97 816 -221 - 2868<br>* Rigby Sue Atty 95 816 -421 - 2200   | CHERRY ST INTS 619 * Dairy&Creamery Co 98 816 -842 - 9   |
| Service 97 913 -342 - 4081   | ★ Williams Alan Aty 11 816 - 421 - 3400  <br>★ Bushy Group Inc. 96 816 - 283 - 3244   | - HOLMES ST INTS 804 NP  |
|  | * Connelly Firm Atty 97 816 - 471 - 4224<br>* Dill Susan L Atty 97 816 - 221 - 9199   | 814 x C&D Auto Sivg Inc 66 816 -421 - 3<br>* Carrs Inc 93 816 -421 - 3   |
| O Copyright information on this page   | e may not be reproduced or entered into any computer systematically   | CHARLOTTE ST INTS  on in any manner whatsoever except with the prior w   |
| M. Haw Lieti   | na To Directory Many Lieting To Street O  | E Of Eta . Vans Circo Lintard 1000 Of Eta  |

| LE PAGE 29   | E 19TH ST  |
|--|--|
| 215★ Film Row Pctrs Crp II 816 -474-7100<br>★ Film Scty Grtr Ks II ◎ 816 -474-7100   | 819 * Tension Env Corp 816 -471 - 3800<br>* Tension Env Corp 97 816 -471 - 1846  |
| * Hess Newmark Owns 98   | ■ CAMPBELL ST INTS ■ BALTIMORE AVE INTS 1014 * Western CE Inc 11 816 - 421 - 6699  |
| * Madrigal M Jr Attn II 816 - 471 - 7335<br>* Magee L R Atty .96 816 - 221 - 6333<br>* Mangan Productions 97 816 - 421 - 7575<br>* The Mrtnz Frm Llc II 816 - 221 - 9967 | - W 19TH ST INTS<br>- TROOST AVE INTS  |
| * Mangan Productions 97 816 - 421 - 7576  * The Mrinz Frm Lic II 816 - 221 - 9967  * Matthews Atty   | ■ FOREST AVE INTS 1212 Marsha Rajacich .98 816 -421 - 7937  ★ Ryder Stdnt Trans 98 816 -474 - 7787   |
| * Nastasi Joe Atty 96 816 -221 - 1896<br>* Reagan J R Aty . II 816 -221 - 5357   | * Ryder Inf&Rsrvtns - 816 -474 - 9004<br>* Ryder Stdnt Ctrl . 89 816 -842 - 8403<br>1320 * Maico Steel Inc . 93 816 - 221 - 6633   |
| * Regan EJ Aty □ © 816 -221 - 5357  A * Regan Firm The Lic □ © 816 -221 - 5357  * Rigby Pictures Crp 95 © 816 - 474 - 7100   | 1411 ★ K C Iron&Metal Co 75 816 -471 - 2854<br>★ Ks Iron&Metal Co ◎ 816 -471 - 2854  |
| * Rigby Pictures Crp 95 © 816 -474 - 7100<br>* Rigby V H Jr Atty 95 © 816 -421 - 2200<br>* Scc & Associates 96 816 -283 - 3222<br>* Sowles D K Atty 96 816 -472 - 6633   | *Expo Serv Grp Inc 94 816-474-1342<br>1419* Martin Mechl Corp 97 816-842-2900  |
| * Thank You WIt Dsny 95 © 816 -474-7100<br>* Unvrs! Music&Vid ☐ 816-471-1212<br>* Warren Simone Atty 96 © 816-421-2200   | PASEO BLVD INTS 1508 * Schfid Dsgns Inc 96 816-221-2011 1529 NP  |
| * Weather Cmpttn 97 816 -283 - 3442<br>* Wheeler B Atty 98 816 -842 - 6262<br>* Winterberg Office 96 816 - 421 - 5999  | ■ VINE ST INTS<br>1600 ★ Birdland Lounge .89 816 -842 - 8463<br>★ Club Mardi Gras .96 816 -842 - 8463  |
| 219 * Art Lithocraft Co 816 -421 - 8335<br>220 * American Vacuum 97 816 -471 - 3030  | 1625   |
| - CENTRAL ST INTS - MCGEE ST INTS - OAK ST INTS  | I - INGIDAD ALL MIS  |
| - BROADWAY ST INTS 400 402 404 406 NP 408 410 NP   | 1633 Apartments  B Salathia Beatty   |
| 400 402 404 406  | L C Jones  |
| 422 J Hernandez 91 816 –471 – 5478<br>451 NP   | 1 1635 Anartments  |
| E 18TH ST INTS SUMMIT ST INTS  | Joyce A Lee  |
| 811 Enrique Talavera   | A Jeanine Carson 98 816 - 221 - 7363<br>C Adrienne Childress 96 816 - 221 - 6813   |
| ● E 18TH TER 64127   | Alan D Johnson 98 816 -842 - 3683<br>S Johnson - 816 -842 - 0626<br>Cherrie Kemp II 816 - 421 - 7954   |
| 1 BI S of 3800 18th E<br>4800- 4999 CT 22 \$EE29<br>6300- 6599 CT 21 \$ED30  | 1639   Apartments   D   Tamika McIntosh   98   816 - 283 - 3427   J   Prim   II   816 - 221 - 9865   T   Roberts   97   816 - 471 - 1386   |
| 4809 4816 4820 4822 . NP<br>4832 NP<br>4834 Royal McMillon   | T Roberts 97 816 - 471 - 1386  1641 Apartments F R Dawson 96 816 - 421 - 0258  |
| 4842 NP  | Antonia Johnson . — 816 –421 – 5822<br>J Smith 98 816 –421 – 6243<br>1643 Apartments   |
| 6325 John P Barbrich 95 816-241-1183<br>- FREMONT AVE INTS<br>6401 Leon King Jr 93 816-483-5229  | Bertha Cade — 816-842-8401<br>C Y Davis 96 816-421-6325<br>Tina Harris — 816-842-9619<br>Cynthia Kemp II 816-421-6973  |
| 6409 My Lam  | M Mussell 98 816 - 221 - 1936  |
|  |  |
| — FULLER AVE INTS 6500 NP 6501 Minh Lam  | F L A Acklin   |
| 6511 NP 6517 William Mays 68 • 816 – 483 – 3733 6518 Bruno Wrzesien 71 • 816 – 241 – 0418  | 1707 Dianne Fletcher 816 - 221 - 8562  |
| 6521   | - HOODSHID AVE IN13  |
| 22 RESIDENCE <b>E 19TH AVE</b> 64116   | 1818 * Attucks Annex   |
| From 1900 Burlington E<br>North Kansas City  | 1919 * Auto Body CLR Inc 91 816 - 241 - 7588<br>* Auto Body CLR Inc 97 816 - 241 - 5030<br>* Auto Body CLR Inc 87 816 - 241 - 0588   |
| 400- 599 CT 200 \$E.H 7  FAYETTE ST INTS  405 * Kavanaugh C C Do 97 816 -471 - 2414  * Mullins B L MD 98 © 816 -471 - 2414   | ■ BROOKLYN AVE INTS  2007★ Western Supply Co 66 816 - 483 - 1939  2010★ Toblers Flwrs Inc 95 816 - 241 - 6150  |
| * Mullins B L MD .98 © 816 -471 -2414<br>* Robinson A R DPM 98 © 816 -471 -0077<br>* Robinson Dvd A DPM 98 © 816 -471 -0077<br>* Robinson S C DPM 98 © 816 -471 -0077    | * Toblers Flwrs Inc 73 816-231-6585<br>2016 * Coroca Press 98 816-483-5767<br>2020 * Walker-Ldmilk Co 79 816-483-8200  |
| ★ Cicero Steven M .97 © 816 –471 – 2414<br>★ Haley Ted M MD 63 © 816 –471 – 2414   | - PARK AVE INTS<br>- OLIVE ST INTS   |
| * Nrthtwn Medcl Grp 69 ⊙ 816 –471 –2414<br>* Pileggi Felix A 90 ⊙ 816 –471 –2414<br>* Roberts Prscrptns 63 816 –471 –4149  | - AGNES AVE INTS - BERNARD POWELL DR INTS - E 18TH ST INTS   |
| * Rbnsn A R DPM N 97 © 816 -471 -0077  * Rbnsn Dvd A DPM 97 © 816 -471 -0077  * Rbnsn S C DPM N 97 © 816 -471 -0077  | ■ WALROND AVE INTS<br>  3101 ★ Jackson M F W B 816-483-3726  |
| ★ Smooth Silhouettes ☐ 816 -421 - 7546<br>520★ Sanford-Brown Clg 97 816 -472 - 7400  | 3105 3113 NP<br>— COLLEGE AVE INTS<br>3210 3217 3219 3220 . NP<br>3221 Ola Saunders 56 ● 816 – 241 – 4583  |
| 522 ★ Access Svc 日 816 -842 - 6003<br>16 BUSINESS  | = E 19TH TER INTS<br>3301 P V Ashford 62 ● 816 - 241 - 1927  |
| ● W 19TH AVE 64116<br>New Street-1998.<br>1- 299 CT 200 \$EH 7   |  |
| 200 * ADM Soybean Press 98 816 -221 - 2117<br>1 BUSINESS   | ■ INDIANA AVE INTS ■ ASKEW AVE INTS 3601 ★ Galilee Baptist95 816 -231 -6894  |
| ● E 19TH ST 64108<br>From 1900 Main E  | 3608 NP<br>3612 Herbert Martin 93 ● 816 –231 – 7729<br>— MONROE AVE INTS   |
| Also See Indep<br>1- 1099 CT 31 \$EE27<br>1100- 1799 CT 32 \$EE28  | - CLEVELAND AVE INTS 3800 Robyn Reynolds . # 816-920-6434 3804 Louis Bell 96 816-483 05575   |
| 1800- 2399 CT 32 \$EE28<br>3000- 3199 CT 23 \$EE29   | Louis Bell 96 ● 816 –483 ♦7287<br>3808 J M Kelly 95 ● 816 –231 – 3703  |
| 3300- 3499 CT 23   | - MERSINGTON CT INTS   |
| 4800- 4999 CT 22 \$EE29<br>5800- 5899 CT 22 \$EE29   | 3900 Frederick Smith Sr 82 ● 816 – 231 – 8825<br>3904 R S Snead  |
| 7* Jif Products Co . 91 816 -421 - 0042  | ■ MYRTLE AVE INTS<br>4100 C Johnson 816 -483 - 1543<br>J Johnson 94 • 816 -241 - 1607  |
| * Mrrsy Jhn Indstrs 91 ⊙ 816 -421-0042<br>WALNUT ST INTS<br>GRAND BLVD INTS  | 4100 C Johnson — 816 –483 – 1543 J Johnson 94 • 816 –241 – 1607 4101 B Burgette 97 • 816 –520 – 5934 4104 Danny Jefferson 95 • 816 –231 – 4347 — JACKSON AVE INTS  |
|  | 4205 William Tuckness .95 • 816 -231 - 3896<br><b>SPRUCE AVE INTS</b><br>4301 Guadalupe Cuellar .II 816 -483 - 2379  |
| ■ CHERRY ST INTS<br>619 ★ Dairy&Creamery Co 98 816 -842 - 9090   | 4303 NP NP KENSINGTON AVE INTS   |
| ** HOLMES ST INTS<br>804 NP<br>814 * C&D Auto Sivy Inc 66 816 -421 -3802   | CYPRESS AVE INTS           4501         4505           NP         4507           Ata Savage         II           816 - 483 - 8732           4508         4509           NP         NP           4510         Juan Perez           - ∞ 816 - 483 - 1993 |
| * Carrs Inc  | 4508 4509 NP<br>4510 Juan Perez • 815 - 483 - 1993   |

| N 18TH ST   | PAGE 28 COI   | E'S 1997-1998 KANSAS CITY   | E 18TH TEA   |
|---|---|---|--|
| 211 * One Stop Video 93 621-1213  | 1201 Leon Jacques   | 2941 2961 NP<br>2963 Peggy Shields 92 281-5165  | 2428 Edward Whiles 93 384-8968 2429  |
| 211 * One Stop Video  | 1201   Leon Jacques   90   321 - 1005     Terrance Martin   | 2963 Peggy Shields 92 281-5165<br>2965 2967 3001 3005 . NP<br>3021 James Harrison 80 342-7255   | 2436 Frank A Brown . 57 262-8542<br>2441 Jack Gipson . 81 432-8127<br>2446 Jonnie L Walker . II 384-0587<br>2447 NP<br>2455 Allan Blaskowski . 92 384-6960                               |
| 223 NP<br>224 M Rodriguez 95 281-3718   | 1208 C Koftan   | 3021 James Harrison 80 342-7255<br>3029 3035 3042 3050 . NP<br>3054 3062 3074 3078 . NP   | 2446 Jonnie L Walker   |
| 227 Leo M Furr 86 342-6499  | Keith B Harrington  | 3084 NP<br>3094 Maurice E Brazeal 82 371 – 4794<br>3096 NP  |  |
| 235 Lacrisha Kellum   | V Smith - 342 - 2783 1211 Westheight Apts 304 Walter S Henry 90 342 - 0778 302 Bill White 88 • 281 - 0206   | 3223 * Mmrl Cmtry&Sunset76 321-5100<br>— PARKVIEW AVE INTS  | 7511 Pani E lauria le 56 767 9751  |
| 237 238 241 243 . NP<br>244 Carl Caldwell 321-9038  | ★ W Height Apt  | 3900 3902 3903 NP I   | 0517 0500 NO   |
| 249 NP<br>250 * Fritzs Union Sta 80 281–2777  | 1213 R Thompson — 321-4351<br>* Johnsons Hig Co II 281-4310<br>1214  1215 James Colwell 89 621-3240   | 3908 William R Renne 65 342 – 3982<br>3910 NP<br>246 RESIDENCE 59 BUSINESS  | 2530 Bill Miller 84 262-8067<br>Gracie Miller 87 262-8053  |
| 251 Katrina Groves  | 1214<br>1215 James Colwell 89 621 – 3206  |   | 2601 NP<br>2604 Delbert Hilt   |
| — GRANDVIEW BLVÖ INTS  307 NP  308★ Premier Petro Inc 74 371~1818   | 1216 NP   | S 18TH ST K 66102  10★ Allen Armtr&Elec 371 - 9999  ★ Allen Electric  | 2517 2523 NP 2525 D A Lacefield 91 236-9348 2530 Bill Miller 84 262-8063 2601 NP 2604 Delbert Hilt II 362-7443 2608 NP 2610 * Light Marvin 96 262-3876 2614 * Calvary Chapel 89 384-2416 |
| 309 Stephen Vallejo 88 321 – 4857<br>314 Mai Trinh 95 281 – 3567<br>315 G Lauritzen 11 342 – 2258<br>318 Lan N Lai 86 281 – 4328  | 1218 D Harris   | 17  | 2627 Wayne S Harvey 82 362-5508  |
| 315 G Lauritzen   | - WASHINGTON BLVD INTS<br>- INTS  | 22★ Butler Fnrl Homes 92 321-2222<br>★ Butlers Jsph A Sns ⊙ 321-2222  | ★ Watkins Farm&Home . 96 362-0931<br>2632 D.M. Hilt  |
| 319 Ron Curry   | = EVERETT AVE INTS  | 23 James P Riley 321-5177<br>25 Vernon Cahill   | 2633 Hollis H Smiley   |
| 327 Don McLaughlin 95 321–6448  | 1305 Cora Gilbert   | = HOMER AVE INTS  | 2637 NP<br>2646 Robert L Pendleton 69 362-2172<br>— ALMA AVE INTS  |
| 330 C Brooks  | 1319 ★ Fulton—Nckl Fnrl 371 – 5555<br>1404 NP<br>1413 ★ Petes Conoco Svc 72 371 – 9101  | 40★ Huckaby Answering80 371-1577<br>- WILSON BLVD INTS  | 2700 2704 NP   |
|   | - OAKLAND AVE INTS  | 50 NP<br>51 ★ J BS Auto Service 93 342-5356<br>52 Stephanie Goodrick 95 371-8037  | 2707   Harvey Smith  |
| 8 Richard Bloss   | 1503   Robert Norfort Jr  | 54 55 57 NP<br>58 Martha E Winslow 81 321-7962  | 2721 Ada Roberts   |
| Processed Copyer 06 621 2296  | 1505 Linda Shepard  | 59 T Tranckino 80 281-3366  | 2745 Zetilla Mack 70 236 – 4254<br>William J. Vanov 70 236 – 4254  |
| Aletha Wheeler II 342-4392  | 1513 Ann Bynum 90 371-3432  | 65 Tim Schultz  | 2747 Roy Williams 66 722-6378 2753   |
| 340 ★ Mane Impreshns 90 281 – 2209<br>★ Rogers Remodeling 95 371 – 3131   | 1555★ Prssnl Rhb Svcs   | 65 Tim Schultz 94 342-7045<br>66 James Bunce Jr 56 342-9232<br>69 Jerry L Morgan 74 321-3518<br>71 Howard Baker 90 281-3168<br>72 NP 97 371-0228                  | 120 11201221102 20 200111200   |
| — ORVILLE AVE INTS<br>400★ Prssnl Rhb Svcs □ 321-8765<br>401★ Eker Lawrence J 342-5987  | - NEW JERSEY AVE INTS   | 73 Lee E Wiedeman 59 371-0228<br>76 Thomas H Kemp 84 281-0879   | ● W 18TH ST M 64108  |
| 406★ Saras Florist 96 371-2117<br>413 James Driver 81 321-2158  | 1644 NP<br>1646 Tracy Miles 95 281-3987<br>1648 1649 NP   | 77 T Medrano  | From 1800 Main W<br>0 1- 399 CT 31 \$EE27  |
| 414 L Rassoull  | 1648 1649 NP<br>1650 Harold Boring 71 342-0209<br>1654 NP   | 79 Ernest E Edwards 89 621-2779<br>81 L L Cox   | 0 1- 399 CT 31 \$EE27<br>E 2- 398 CT 28.02 \$ED26<br>400- 1099 CT 29 \$ED26<br>112*H & H Embroidery 474-7007   |
| Carmelita M Fields  | 1650 Harold Boring  | 76 Thomas H Kemp 84 281-0879 77 T Medrano 96 281-1983 78 79 Ernest E Edwards 89 621-2779 81 L L Cox   | 112× H & H Embroidery . — 4/4-/00/<br>113 * Promail Serv Inc . 87 283-3247<br>115 * Dust Spprssn Div . 91 471-1530<br>* KCR Services . 91 421-3300                                       |
| Frank Kollman   | - WALKER AVE INTS   | 85 Hugo Frescas   | I ★N American Stillnc91 ⊙ 4/1-1538 ∜   |
| 420 Brian G Hellmer 96 321 – 2184<br>422 Billy D Sims 72 621 – 0807   | 1806 * Fast Freds Market 87 371-4124  | 87 Lavon Clemens  | 119★ Bay Leather Corp 421-7165<br>128★ Y Js Snack Bar 96 472-5533  |
| 423   | 1 1819★A Touch Ot Flair 89 281-0880   | 2 Larry Webb 93 321-6304  | 128 ★ Y Js Snack Bar 96 472-5533<br>130 ★ Visds B&W Presg 81 421-1077<br>★ Visds Pht Std Ofc 80 ○ 421-1077<br>★ Visds Pht Std Ofc 96 421-6019  |
| 2 C A Olveda 90 342 – 7322  | ★ Touch of Flair  | 107 × 1 0 Hitch&Rnt Co 92 321 – 1772<br>113 × Heartland Re-Appl 95 342 – 1283   | = WYANDUTTE ST INTS<br>214 ± Alice Mile Inters R7 472 = \$474  |
| 428 Apartments<br>201 M V Johnson   | - GARFIELD AVE INTS  1834 1836 NP  1844 E King  | 90  | * Miller Interiors 95 ○ 472 - 5474<br>215 ★ Magee L R Aty  |
| Erma Kendig   | I - WUUD AVE INIS   | 121 NP<br>139★ Larrys Service □ 342-4081  | * The Arena Mktg Grp . 95 4/4-3555<br>* Bonney S Aty   |
| 428 Apartments   30   371   -0381   | 1846 1848 1852 1856 . NP<br>1858 1862 NP<br>1863★Dodds Retail Lqr 87 621-4926   | - LOWELL AVE INTS   | ★ Connelly Law Firm . ☐ 471-4224<br>★ Co Star Corp 95 471-5355   |
|   | 1863 * Dodds Retail Lqr 87 621-4926<br>1866 NP<br>1870 E J Walker 94 621-0892<br>1872 1874 NP   | 155 18th St Med Bldg<br>See Building Drty   | ★ Bushy Group Inc 96 283 – 3232  ★ Connelly Law Firm 11 471 – 4224  ★ Co Star Corp 95 471 – 5355  ★ Diel Isaac L Atty 96 421 – 2099  ★ Expsr Model&Tint – 842 – 4484                     |
| Mahmoud Alomari   | 1921 * Foster Cathy Citha 85 621-6155   | 175 Gabriel Barcenas  | ★ Hill Sidney W Atty 96 421 2200   |
| 204         Bruce Campbell         .75         371-5927           H Hollstrom          621-0618           101         M L Ross          95         281-0884           102         H P Slaughter          331-5895                     | ★ J & M Fashions95 ○ 621 - 6155<br>1922★ Jim-Dar Entrprss92 321 - 1368<br>1925 NP   | 199 KAW Valley Inn  | ★ Hill Sidney W Aty □ ○ 474 - 9292<br>★ Johnson J The Ofc □ 471 - 5811<br>★ Lee Marcella Aty □ 221 - 9199  |
| 101 M L Ross  | I - SHORT AVE INTS  | ★ Eagle Inn   | ★ Magee L Atty 96 © 221 – 6333<br>★ Mangan Productions 耳 421 – 7575  |
| 435 B L Hall  | 1929 Nathan Shelby  | PACIFIC AVE INTS  | ★ Matthews Atty 96 ○ 221 – 6333<br>★ Nastasi Joe Atty 96 221 – 1896<br>★ Prmtnl Rsrcs Inc  |
| 449 Chris Parra   | 1934 * R B Trekng&Tr PLS 90 342-6300<br>- PARALLEL PKWY INTS  | 1 214 + Chrome Shop 91 281 2010   | I ★ Rigby Sue Atty 95 ⊙ 421 – 2200 `   |
| 456 Mildred M Clark   | TROUP AVE INTS 2019 * Family Dilr Stores 89 621 - 1472  | 215 ★ Dial-A-Truck Inc 90 321 - 0548<br>★ Jollys Tire Repair 11 321 - 6095<br>★ Ks City Trek Trunnl 72 321 - 7257<br>★ Ks Cty Trek Trunnl 72 321 - 7076<br>251 NP | ★ Rigby Pictures Crp 95 474-7180<br>★ Rigby V H Jr Atty 95° 421-2200<br>★ Scc & Associates 96 283-3222<br>★ Sowles D K Atty 96 472-6633  |
| 608 * Donnelly College 83 621 – 6070<br>* Dunlly Clg Health 91 621 – 0611   | 2046 * Firelight Lounge 86 371-8743<br>- STEWART AVE INTS   | *Ks Cty Trck Trmnl 72 321-7076  | * Sowles D K Atty 96 472-6633 * Thank You Wit Dsny 95 474-7100   |
| ★ Saint Mary Clg Ks83 621-1443<br>★ Saint Mary Clg 293 ○ 621-6070<br>609★ McDn Mssnry Bapt82 321-1790   | 2106 NP 2110 ★ James PI Hrstying71 371-3944 2116 ★ Roard Ed Ks City   | 515* Andran Wrckg Co  | * Thank You Wit Dsny .95 © 474-7100  * Undrgrud Advtsng .  |
| = BARNETT AVE INTS 701 703 705 NP   | 2116★ Board Ed Ks City  | 840 ★ Margrave Dnns Shp92 371 – 7941<br>1021 ★ Ks City Hrdwd Crp95 621 – 1975   | ★ Winterberg Office  |
| 707 P E Newell 71 342-4143<br>708★ Bishop Wrd Hgh Mn . 92 371-1201  | ★ Ks City Knss Pub 80 © 551-3500<br>— GREELEY AVE INTS  | 1508 Jennifer Hill 342-1741   | - CENTRAL ST INTS  |
| * Bishop Wrd Hgh Ofc . 79 371 – 2145<br>* Bishop Wrd Hgh Ofc . 79 371 – 6901  | - WAVERLY AVE INTS - HIAWATHA ST INTS   | 1508 Jennifer Hill  | ## 400   |
| — BARNETT AVE INTS 701 703 705 707 P E Newell 71 342 - 4143 708★ Bishop Wrd Hgh Mn 92 371 - 1201 ★ Bishop Wrd Hgh Ofc . 79 371 - 2145 ★ Bishop Wrd Hgh Ofc . 79 371 - 6901 ★ Schools Bp Wrd Hgh 79 371 - 1201 711 715 Shubert W Green | - CLEVELAND AVE INTS 2506 NP 2508 George Byrd   | 1519 C Christian  | 410 412 NP 414 Mary L Arreguin 73 221 ◆ 4758 416 A R Gonzales 73 221 − 2497 422 J Hernandez 91 471 − 5478 M Hernandez 96 842 − 2875 451 NP   |
| 717 NP<br>719 Mary E Bradish96 371-0968   | 2508 George Byrd .87 342-8737<br>2510 J McCon .92 321-7725<br>2512 .NP  | 1519 C Christian - 342-4919 Tyler Smith II 342-4919 1520 Oscar Herrera II 342-1792 1521 Eunice Fradine 93 342-0708  | 416 A R Gonzales   |
| 721 NP — ANN AVE INTS 900 + Sixter Sounts May 17 271 2422   | 2513 Roger A Anderson   | - RUBY AVE INTS   | M Hernandez  |
| 800 ★ Sisters Srynts Mry . ☐ 371-3423<br>801 803 . NP<br>805 Lois Drone . ☐ 371-2921<br>807 809 810 . NP  | 2515 Eugene R Orth 84 321 – 0593<br>2516 2518 2519 2520 . NP<br>2522 2523 2525 2527 . NP  | 2011 Joe Smith  | = E 18TH ST INTS<br>= JEFFERSON ST INTS  |
| 807 809 810 NP<br>811 Michael Estell - 321-0348<br>812 813 815 817 NP   | - ROWLAND AVE INTS  | 2019 Wendell J Clark 79 236-5093<br>2023 E M Bias 93 362-3290   | - SUMMIT ST INTS<br>811 Enrique Talavera   |
| 040 Dennis S Margrave 35 3/1-/941   | 2600 2602 2605 NP<br>2609 C C Brooks 79 321-7862<br>2610 2611 NP  | 2023 E M Bias   | 814 Thomas Garcia  |
| — ARMSTRONG AVE INTS<br>900★ Select Dry Clors □ 371-2804<br>901★ La Tss Creaty Hr 321-0265  | 2610 2611 NP 1 Sept. 1 1 1 1 1 1 1 1 1 1 1 1 1 1 1 1 1 1 1  |   | ● E 18TH TER M 64127<br>1 BI S of 3800 18th E  |
| 901 ★ La Tss Creaty Hr 321 - 0265<br>902 NP<br>903 Damian Guttierrez 単 371 - 6117   | 2612 Ruby Fears 86 342-1651<br>2613 2616 2617 NP<br>2620 Corrine McConnell 80 281-4062<br>2623 2625 2628 NP<br>2630 Lyndia Platt 87 321-4416<br>2631 Woodard NP<br>2633 J Woodard 92 371-4405<br>2636 Arresta I. Rev. 72 371-7517 | - STEELE RD INTS 2109 2111 2120 NP  | 1 BI S OT 3800 18th E<br>4800- 4999 CT 22 \$EE29<br>6300- 6599 CT 21 \$EE29  |
| Ana Venegas   | 2630 Lyndia Platt   | 2109 2111 2120 NP<br>2125 Anastacio Andrade 86 432-7932<br>2136 2139 NP   | 4800- 4999 CT 22 \$EE29<br>6300- 6599 CT 21 \$ED30<br>★ Porter Funeral Hm  |
| 905 Apartments 3 Charles E King   | 2633 J Woodard  | - SHAWNEE UN IN15   | * Reising Funeral 96 371 – 3257  * Werner Mortuary 96 371 – 3224   |
|   | I IONGWOOD AVE INTS   | 2205 Vernon Rourke  | 4815 4820 NP<br>4822 J Croft   |
| ½ Hong C Truong   | 2700 Theodore Paschall  | 2205 John W Singleton   | **Forter Gasons Uts  |
| ■ HOEL PKWY INTS<br>1008★ Smallwood Lcksmths .70 371-5678   | 2714  | - BARBEN LN INTS 2305 S C Bustamente  | ● M 64126  |
| = STATE AVE INTS<br>1110★ Christs Ch The Jss73 371-7853<br>★ Christs Ch The Jss87 371-5683  | 2718 Tamara Larry   | 2315 Toni Lovelace  | 6325 John P Barbarich 95 241-1183<br><b>FREMONT AVE INTS</b> 6401 Leon R King Jr 93 483-5229   |
| ★ Davis Russell W 82 © 371 - 7853<br>1112 NP<br>1114 Kelly Smith - 281 - 3981<br>1119★ Christs Ch The Jss □ 371 - 2930  | 2822  | MAINEY AVE IN15   | 8401 Leon R King Jr 93 483-5229<br>6409 Poonkeo Sysavati 88 231-2507<br>6410 Larry D Dobson 87 ◆ 483-6753<br>6411 NP   |
| 1114 Kelly Smith 281-3981<br>1119★ Christs Ch The Jss . □ 371-2930<br>- NEBRASKA AVE INTS   | QUINDARO BLVĎ INTS<br>2901 2903 2914 2924 . NP  | 2400 Ruby Hare  | 6411 NP - FULLER AVE INTS  |
| 1200 M W Whiters 321-3331   | GETTY ST INTS 2935 Elmer Fountain Jr 36 342-4740 MAY NOT BE KEY PUNCHED ENTERED INTO A COMPU  | 2417 2418 A Shepherd  | 6500 6501 6503 NP<br>6507 Lewis W Friedly 66 ● 483 – 4445  |
| CT — Census Tract SASB,Etc — Census Tract We  | may not be key posched entered into a computerable Rating * • Duplicate   | Phone Number At This Business Address •— No   | Phone Solicitation $\Diamond$ — No Phone/Mail Solicitation   |

666

•

#### Columbia Glass and Window Co.

22

1600 NORTH JACKSON • KANSAS CITY, MISSOURI 64120 (816) 241-5800 • Toll Free 1-800-892-8703 • FAX (816) 241-5809

#### MOMEOWNER

E 18TH ST-Contd
300 BLACK ECONOMIC UNION OF
GREAT KANSAS CITY (unit
ofc) 474-1080

315 BLACK PAGES publ 421-0400 340 STATE COMMISSION ON HUMAN RIGHTS 889-2491

350 Vacant 360 UNITED SERVICES OF

GREATER K C emp agcy 221-5023 UNITED SERVICES OF GREATER K C (GENL OFC) 221-5023 380 BLACK CHAMBER OF

380 BLACK CHAMBER OF
COMMERCE organ-busn civil &
pro 474-9901
1602-1604 Vacant (2 Businesses)
1606 EIGHTEENTH STREET SHINE
AND BILLARDS PARLOR game
room 471-8585
1610 EL CAPITAN RESTAURANT
421-7377
1613-1627 Vacant (5 Businesses)
HIGHLAND AV INTERSECTS
1701 Vacant

HIGHLAND AV INTERSECTS
1701 Vacant
1705 Vacant
1707-1709 Vacant (2 Businesses)
1715 KANSAS CITY CALL INC publishers 842-3804
1725 K C Call Inc (Addl Sp)

• WOODLAND AV INTERSECTS
• ZIP CODE 64127
• MICHIGAN AV INTERSECTS
• EUCLID AV INTERSECTS
• EUCLID AV INTERSECTS
• GARFIELD AV INTERSECTS
1900 Lucas Ernestine 9+ 842-8446
1902 Not Verified
1904 Thompson Marion & Lillie 3
471-6594
1906 Not Verified
1908 Mc Keithen Rose 9+ 474-7547
1910 Cox B E 8 474-5778
1911 TENSION ENVELOPE CORP mfrs
471-3800
1912 Vacant
1914 Coleman Mary M 9+ 474-3221
Coleman Tracy 474-3221
1916 Brodie 2
1918 Perkins Dennis 3

1916 Brodie 2

1918 Perkins Dennis 3

1920 Godley Vivian 9+ 474-3514
Roberson Sarah E 474-3514

1922 Sampson Delores K 9+

1951 SCHROEN MANUFACTURING CO
veterinary hosp 471-0488

2021 JETALUM CORP mfr doors &
windows 231-7011

2100 Vacant

2104 Vacant

2104 Vacant

2104 Vacant BROOKLYN AV INTERSECTS 2200 Not Verified 2202 Vacant 2204 KATHY'S TRAVEL AGENCY 241-0000

224 KATHY'S TRAVEL AGENCY
241-0000
2206 STUDIO EIGHTEEN beauty
consultants 231-1808
2207 Vacant
2208 WINGS 'N THINGS UNLIMITED
restr 241-2500
PARK AV INTERSECTS
2300 BOSSERT CO indus sup distr
241-0123
2307 CITY OF K C PUB WKS DEPT
(PARKING LOT)
2318 CITY OF K C PUB WKS DEPT
(PARKING LOT)
- OLIVE INTERSECTS
2409 City of K C Water Dept 274-2558
• WABASH AV INTERSECTS

PROSPECT AV INTERSECTS
 2601-2607 Vacant (4 Businesses)
 MONTGALL AV INTERSECTS

• BENTON BLVD INTERSECTS

2814 Vacant

• KANSAS AV INTERSECTS

• AGNES AV INTERSECTS

• WALROND AV INTERSECTS

COLLEGE AV INTERSECTS
 3208 CALDERON MANUEL CO
 blacksmith 483-6730
 3232 ALBERT TAMM LUMBER CO

231-7221
• INDIANA AV INTERSECTS
• BALES AV INTERSECTS

• ASKEW AV INTERSECTS
3601 A-J MANUFACTURING CO
231-5522
• MONROE AV INTERSECTS
3701 SHUR START BATTERY MFG CO 241-9400

3711 Vacant 3715 SHOW & TELL CUSTOM PAINT 483-1805

3722 Dynamic Porch & Patio Inc (whse

sp) 3723 Not Verified 3727 Not Verified

• CLEVELAND AV INTERSECTS
3806 MOTOR VAMP small eng repr sls &

3806 MOTOR VAMP small eng repr sls & serv 483-3707
3909 Vacant

• NORTON AV INTERSECTS
• JACKSON AV INTERSECTS
• JACKSON AV INTERSECTS
• JACKSON AV INTERSECTS
4209 Breen Mary E 7 @ 241-5779
• SPRUCE AV INTERSECTS
4300 BETHEL BAPTIST CHURCH
241-0160
• KENSINGTON AV INTERSECTS
4412 Not Verified
• CYPRESS AV INTERSECTS
4412 Not Verified
• CYPRESS AV INTERSECTS
4501-4509 Vacant (3 Hses)
4511 Morgan Ernie F & Evelyn M 9+ @
241-5693
• ELMWOOD AV INTERSECTS

4601 Vacant 4609★Busick Mark W @ 231-2155 4615 Walker Ruth L ⑨ + Ø 231-0538 - LAWN AV INTERSECTS 4705★Wilson Beverly 231-5598

• LAWN AV INTERSECTS
4705 ★Wilson Beverly 231-5598
4706 Vacant
4708 ★Kent Ed W 241-4376
4710 Not Verified
4714 ★Milford Robt J ② 231-4864
4715 Flavell David A ⑨+ ③ 483-5723
4716 Tinsley Hattie Y ② 231-4455
• LISTER AV INTERSECTS
4809 Ballou Donald L ⑨+ ③ 241-1976
4815 Wright Russel W ④ ③ 241-0040
4816 4819 Vacant (2 Hses)
4820 Wells Lorne L ⑨
4821 Anderson Jerome ⑨+
4822 Wymore Douglas J ④ ③
4823 Vacant
4828 Nelson I B ⑨+ ③ 483-5371
4831 Chism ℚ G ⑨+ 241-0633
4832 Not Verified
4835 Thomlin Marjorie ⑨+
4843 Rose Dan ③ 483-1560
4845 4847 Vacant (2 Hses)
4851 Gray Eddie A & Mary L ② ⑥
231-5521
4853 Purcell John ② 483-9511
4940 Trader Ethel L ⑨+ ⑥ 231-5141
4946 Vacant
4950 Mc Closkey D ②

4940 Trader Ethel L ( 19 + ② 231-5141 4946 Vacant 4950 Mc Closkey D ( 2 )

• HARDESTY AV INTERSECTS
• (NOT OPEN BET BRIGHTON AV • AND HARDESTY AV)

5502 Chavez John R ( 9 + ③ 241-1613 5508 Perryman Wilburn R ( 4 ) ⑤ 5512 Malone Irene ( 9 + ③ 231-7178 5514 Knutter David F ( 4 ) ⑤

6700 Apartments
1★Bazzell Cecilia 483-5688

161

241-7453 6717 Davidson Wm T & Verda 🗐 + 🕲 483-4484 • EWING AV INTERSECTS 6808 Not Verified • CAMBRIDGE AV INTERSECTS

6917 Szturo Barny & Marie 📵 + ⊚ 241-2364 Szturo Maria 241-2364 • WINCHESTER AV INTERSECTS

WINCHESTER AV INTERSECTS
 BRISTOL AV INTERSECTS
 CORRINGTON AV ENDS
 CRYSTAL AV INTERSECTS
 HOUSEHOLDS

55 BUSINESSES

18TH ST W -FROM 1800 MAIN WEST

• ZIP CODE 64108 • MAIN ST INTERSECTS

BALTIMORE AV INTERSECTS
 110 Hotz Company (Addl Sp) 842-4931
 112 Hotz Company Inc (whse)
 113 PROMAIL SERVICES direct mail 283-3247
 114 HOTZ COMPANY INC ofc sup 842-4931
 115 Vacant
 116 DOWNTOWN NEON sign mfg 472-1190

116 DOWNTOWN NEON sign mig 472-1190 118 Downtown Neon (Addl Sp) 119 BAY LEATHER CORP 421-7165 124 Vacant 128 Y J SNACK BAR restr 472-5533 130 VLEISIDES PHOTO STUDIO 421-1077

WYANDOTTE ST INTERSECTS
214 ROTO ROOTER SERVICES 924-0855
 MILLER ALICE INTERIORS int
 designer 472-6474
215-217 Vacant (2 Businesses)
219 ART LITHOCRAFT CO printing
 plates 421-8335
 CENTRAL ST INTERSECTS

400 Buckley Kenney L **2** 421-0924 402-412 Vacant (2 Hses) 414 Arrequin Mary L **4** © 221-4758 416 Gonzales Salvador & Antonia R **9**+

© 221-2497
2nd Fl Hernandez Robt J & Marie
roofer 472-6793
422 Hernandez Joachim & Josephine 9+
© 471-5478
Hernandez Michl 471-5478
• WASHINGTON ST INTERSECTS

• JEFFERSON ST INTERSECTS
• SUMMIT ST INTERSECTS

1101 Vacant

• (NOT OPEN BET THREE

• FOURTHS BLK WEST OF SUMMIT

• AND MADISON AV)

• MADISON AV INTERSECTS

• BELLEVIEW AV INTERSECTS

• W PENNWAY ST INTERSECTS

• JARBOE ST INTERSECTS

Not Verified

1102 Sipho Maxine 2

1103 Shockley Carol D 3

1104 Gordon Trina 2

1105 Vacant

1106 Long Florence 2

1107-1108 Not Verified (2 Hses)

1109 Brown Teresa 2

1110 Mayes Rhonda 2

1111 Vacant

1112 Not Verified

1112 Not Verified

• ZIP CODE 64102 • HOLLY ST INTERSECTS • MERCIER ST INTERSECTS 13 HOUSEHOLDS

10 BUSINESSES

#### 18TH TER E -FROM OPP 1814 CLEVELAND AV EAST

• ZIP CODE 64127 • MYRTLE AV INTERSECTS

• ZIP CODE 64126
6320 Wise Chas S III 9+ © 231-5684
6325 Vacant
6401 Not Verified
• E 50TH TER INTERSECTS
6409 Sysavath Toonkeo ② 231-2507
6410 Not Verified
6411 Archvieta Robt ⑤ ◎

6413 Buga Mike & Jane 🗓 + © 231-7942 6417 Cutler Loren L & Phyllis 🗓 + © 6500 ★De Atley Christine © Guard Roy 6501 Ewing Robt L & Martha 🗓 + © 6503 Altis Jeff & Marie 🗓 + © 6507 Friedly Lewis & Mildred I 🖲 © 483-4445 6508 Willis Pau F © 1-44 F 👼

483-4445 6508 Willis Ray E & Letha E ⑨ + ⊚ 6511 Oliver Mable E ⑨ + ⊚ 241-2423 6517 Mays Wm J & Genevieve L ⑨ + ⊚ 483-3733

19TH ST E -FROM 1900 MAIN EAST

40

50

56

106

• ZIP CODE 64108 • MAIN ST INTERSECTS

7 Vacant
• WALNUT ST INTERSECTS

114 Vacant
• GRAND AV INTERSECTS

· MC GEE ST TREWY INTERSECTS

• MC GEE ST INTERSECTS
• OAK ST INTERSECTS

• LOCUST ST INTERSECTS 525 Crane Supply (LOT) 604 Kansas City Power & Light Co

604 Kansas City Power & Light Co (Substation) • CHERRY ST INTERSECTS 619 KRAFT TOOL CO cement & drywall finish tools 474-4555 620 Kansas City Power & Light Co

(Substation)
• HOLMES ST INTERSECTS

707 BETCO SCAFFOLD 474-0000
KANSAS CITY TROLLEY CO
transportation 221-3399
720 Vacant
• CHARLOTTE ST INTERSECTS
814 C & D AUTO SALVAGE INC
421-3802
819 TENSION ENVELOPE BUILDING

93

101

192

471-3800

471-3800
Floors
3d Fl TENSION ENVELOPE CORP
mfrs 471-3800
5th Fl Tension Envelope Corp
(Personnel) 471-3800
9th Fl Tension Envelope Corp (Plant
Operations) 471-3800
• CAMPBELL ST INTERSECTS
901 Vacant 221-6292
906 Vacant
919 GLASCO ELECTRIC CO elec equip
421-7020
• HARRISON ST INTERSECTS
1014 SENTRY PROTECTIVE ALARMS
472-5868

• TROOST AV INTERSECTS

1114 Precision-Bilt Parts Co (Employee

Parking Lot)
FOREST AV INTERSECTS
1212 MID-AMERICA PARTS &
EQUIPMENT 471-2298
RYDER TRUCK &
TRANSPORTATION sch bus

TRANSPORTATION sch bus
842-8403
1219 BELGER CARTAGE SERVICE
472-0000
• TRACY AV INTERSECTS
• LYDIA AV INTERSECTS
1411 KANSAS CITY IRON & METAL
salvage yard 471-2854
• GROVE ST INTERSECTS
1414 WINDOW FACTORY THE custom
made repl windows 471-5558
1419 TIMBERLINE INC wholesale lbr &
bldg matis 421-0117

bldg matls 421-0117
• THE PASEO INTERSECTS

THE PASEO INTERSECTS
1510 Vacant
1512 Vacant
1516-1610 Vacant (4 Hses)
VINE ST INTERSECTS
HIGHLAND AV INTERSECTS
1707 Vacant
1711 Vacant
1713 Vacant
1717 Vacant

• WOODLAND AV INTERSECTS • ZIP CODE 64127 1818 ATTUCKS SCHOOL 421-8233

146

(816)

931-1000

101

192

224

221

801 Westport Rd.

Corporate

Complimentary Continental Bre

VARIETY

9

DELUXE

436-6062

Fins & Foliage
FULL LINE PET SHOP
Exotic Birds • Fish • Puppies • Small Animals • Reptiles

7022 N. Locust, Gladstone, Mo. 64118

nopke Brothers Contractors Supply Co (Addl Sp) nopke Brothers Contractors Supply INDEED FOR THE CONTRACTOR SU CO (AddI Sp)

IPBELL INTERSECTS
INDEED FOR CONTRACTOR SUPPLY
(Serv Dept) 221-7788

acant acant olden Gate Liquors 842-2275

TH ST-Contd

1653 Joiden Guer 221-88 o Return 221-88 RRISON INTERSECTS Mirror (Parkir Central Mirror (Parking Lot) Central Mirror & Glass Works 471-0582

Marshall Tool Co 474-3737
Seven-Eleven Stores (Service Dept)
The Dept Marshall Spring Mfg Co 842-1771 122

REST AV INTERSECTS
Uni Guard Security Co 842-9881
B-G Maintenance 421-8088
K C Area Trans Authority (garage exit gate)
E PASEO INTERSECTS
City Of Ks City Area Trans Authority City Of Ks City Area Trans Auth (Garage Ent Gate) 346-0200 vacant Pendleton Edw L lwyr 221-5980 Metro Energy Experts 471-2945 Newhouse Of Hits record shop 283-3398

Vacant Vacant Jones John A Billiard Parlor Jones Barber Shop 471-9784 NE INTERSECTS

Vacant Eblon's Tavern drinking establishment 221-6612 Building 100 Vacant

100 Vacant 116 Vacant 120 Vacant 140 Johnson W H & Associates architect 421-7482 150 Allen Charles H dentist 474-9975 Artline Agency modeling 472-4999 170 Share-A-Fare transportation 274,1803

274-1803

200 Univ Of Missouri (Extension) info 472-0227230 Black Chamber Of Commerce

474-9901

Naacp 421-1191
Minority
Kansas City publications 482-0118
New Horizon Assistance Corp 221-1860

200 Vacant 300 Black Economic Union Of Great Kansas City (unit ofc) 474-1080 310 Vacant

315 Black Pages publ 421-0400 340 State Commission On Human Rights 472-2491

rughts 472-2491 350 Supreme Life Ins 221-6732 360 United Services Of Greater K C emp agcy 221-5023 370 United Services Of Greater K C (Genl Ofc) 221-5023 Vacant

Vacant

Hickory Smoked Barbeque 471-8585 El Capitan Restaurant 471-8585 Vacant Eighteenth Street Electronics 421-0180

GHLAND AV INTERSECTS

Vacant

Kansas City Call Inc publishers 842-3804

OODLAND AV INTERSECTS TP CODE 64127
MICHIGAN AV INTERSECTS
ZUCLID AV INTERSECTS
GARFIELD AV INTERSECTS

AMPIELD AV INTERSECTS

J Lucas Ernestine Mrs 842-8446

Johnson Amos

#Thompson Martin 471-6594

Gordon Roberta 221-4958

Mc Keithen Rose 474-7547

Cox B E 474-5778

Tension Envelope Corp mfrs 471-3800

11 Tension Envelope Corp mfrs 471-3800
12 No Return
14 Coleman Mary M 474-3221
15 Gassoway Edna G Mrs
15 Gassoway Edna G Mrs
15 Gassoway Edna G Mrs
15 Godley Vivian 842-4840
25 Sampson Delores K
15 Schoer Cast Mfg metal stamping co
231-7136
11 Jetalum Corp mfr doors & windows
231-7011

231-7011 Valspar Corp chemical mfrs 471-3866

2104 Valspar Corp (Addl Sp) 471-3866 BROOKLYN AV INTERSECTS 2200 Famous Flavor Ice Cream Co

353-1348 2202 Boulevard Express Cleaners 231-5181 2204 Kathy's Travel Agency 241-0000 2206 Studio Eighteen beauty consultants 231-1808

231-1808
2207 Vacant
2208 Wings 'n Things Unlimited restr
241-2500
PARK AV INTERSECTS
2300 Bossert Co industrial sup distr
241-0123
2307 City Of K C Pub Wks Dept
(Parking Lot) 254-1625
2318 City Of K C Pub Wks Dept
(Parking Lot)
OLIVE INTERSECTS
2409 City Of K C Water Dept 274-2558

2409 City Of K C Water Dept 274-2558 WABASH AV INTERSECTS

PROSPECT AV INTERSECTS 2801 Nicholson Lounge tavern 231-9645 2605 Master Video-Master Tapes & Records 241-2030 MONTGALL AV INTERSECTS

BENTON BLVD INTERSECTS BENTON BLVD INTERSECTS
2814 Watkins Brothers Memorial Chapels
Inc 241-2300
Watkins Bros Burial Plan 241-2300
KANSAS AV INTERSECTS
AGNES AV INTERSECTS
WALROND AV INTERSECTS

COLLEGE AV INTERSECTS 3208 Vacant 3232 Albert Tamm Lumber Co 231-7221 INDIANA AV INTERSECTS BALES AV INTERSECTS

ASKEW AV INTERSECTS
3601 A-J Manufacturing Co 231-5522
MONROE AV INTERSECTS
3701 Shur Start Battery Mfg Co 241-9400
Battery Cable & Terminals Co
battery sup 241-9400
3711 Vacant
3715 Nick's Auto Body auto body repair
241-8002
3722 Dynamic Porch & Patio Inc (whee

3722 Dynamic Porch & Patio Inc (whse

sp)
3723 A & L Small Engine Clinic rprs & sls 231-9121

3727 Vacant

192 CLEVELAND AV INTERSECTS

CLEVELAND AV INTERSECTS
3806 Motro Vamp small eng repr sis & serv 483-3707
3909 Vacant
NORTON AV INTERSECTS
JACKSON AV INTERSECTS
4209 Breen Mary © 241-5779
SPRUCE AV INTERSECTS
4300 Bethel Baptist Church 241-0160
KENSINGTON AV INTERSECTS
4412 Copenhaver Charles © 231-6884
CYPRESS AV INTERSECTS
4501 Thompson Edie 483-2199
4505 No Return
4509 Ballew Harry A © 483-4058

4509 Ballew Harry A @ 483-4058 4511 Morgan Ernie F @ 241-5693 ELMWOOD AV INTERSECTS

4601 No Return 4609 Townsend De Etta ⊚ 4615 Walker Ruth ⊚ 231-0538 LAWN AV INTERSECTS 4705 ★Rogers Billey J 4706 Vacant 4708 ★Johnson Barbara N 231-6676

4710 Vacant

4710 Vacant 4714 Eversole Wm G ⊚ 241-2943 4715 Flavell David A ⊚ 483-5723 4716 Layman Steven 231-4455 LISTER AV INTERSECTS

LISTER AV INTERSECTS
4807 Vacant
4809 Ballou Donald L © 241-3486
4811 Cubbage Wm J © 241-1976
4815 Wright Russel W ©
4816 Gray Eddie A © 231-5521
4818 Nelson Eleanore M ©
4819 Hart
4820 Wells Lorne L

4820 Wells Lorne L
4821 Anderson Jerome
4822 Wymore Douglas J ⊚
4823 Stimmel A Margaret
4824 Peuster Lois N ⊚
4828 Nelson I B ⊚
4831 Chism Quay ⊚ 241-0633
4832 Wortman Sherry ⊚
4835 Thomlin Marjorie Mrs
4837 Holder Dorthy F

4837 Holder Dorthy F 4843⊅Rose Dan 483-1560 4845 Vacant 4847 Turner Sandra E 231-2028 4851 Mc Laughlin Etta M @ 483-4179

4940 Trader Ethel L © 231-5141
4946 Landes Paul J © 231-1347
4950 No Return
HARDESTY AV INTERSECTS
(NOT OPEN BET BRIGHTON AV
AND HARDESTY AV)
5502 Chavez John R © 241-1613
5508 Perryman Wilburn R ©
5512 Malone Irene Mrs © 231-7178
5514 Knutter David F ⊚

TOPPING AV INTERSECTS
ZIP CODE 64126
BELLAIRE AV INTERSECTS
5900 Moore J L ®
5904 Jacobs Chris ® 231-4957
5906 Benett Raynard W ® 231-6337
WHITE AV INTERSECTS
6500 Repezyk Mike ® 241-4281
6501 Caldarella Anthony S ®
6506 Kelly Angelina ® 483-2067
6507 Gardner Wayne ® 483-0743
6508★Cathlina Joe 231-3157
6513 Falco Joe M ® 483-6959
6519 Dec Tad J ® 241-3505
BENNINGTON AV INTERSECTS
6603 Hodges Douglas P ® 483-5688
6607 Hodges Marvin P ® 231-7967
6609 Brandon Anna Mrs ® 241-6498
6611 Harvision Jas E 241-7313
6617 Storms John K ®
6621 Wilson Chas ® 241-1117
NEWTON AV INTERSECTS
6700 Apartments
1 No Return
2★Odle Barbara K
6701 Braden Jas M ® 483-0853
6703★Driller Timothy C Jr 241-2729
6705 Davidson's Automatic Washer Repair
241-0388
Davidson Le Roy ® 241-5949
6715 Turner Wm ® 241-7453
6717 Davidson Wm T ® 483-4484
EWING AV INTERSECTS
6808 Saint Stanislaus Church 231-1668
Faller Henry E Rev
CAMBRIDGE AV INTERSECTS
6917 Szturo Barny ® 241-2364
WINCHESTER AV INTERSECTS

160

(NOT OPEN BET WINCHESTER AV (NOT OPEN BET WINCHESTER AND BRISTOL AV)
BRISTOL AV INTERSECTS
CORRINGTON AV ENDS
CRYSTAL AV INTERSECTS
K C S R R INTERSECTS
MANCHESTER AV INTERSECTS
SKILES AV INTERSECTS

18TH ST W -FROM 1800 MAIN WEST

ZIP CODE 64108

BALTIMORE AV INTERSECTS

BALTIMORE AV INTERSECTS
110 Hotz Company (Addl Sp)
112 Hotz Company Inc (whse)
114 Hotz Company Inc ofc sup 842-4931
115 A M P Prntrs printing shop
116 Downtown Neon sign mfg 472-1190
118 Downtown Neon (Addl Sp)
119 Bay Leather Corp 421-7165
124 Neale Printing 842-5038
128 Y J Snack Bar restr 472-5533
130 Vleisides Photo Studio 421-1077

WYANDOTTE INTERSECTS
214 Roto Rooter Services 924-0855
215 United Artists Theatre Circuit
474-3050
219 Art Lithocraft Co printing plates
421-8335
Bsmt Burd & Fletcher Co (W E P M
Div) (Whse) 842-2261
220 Sebring & Co whol & distr 842-8141
CENTRAL INTERSECTS

400 Vacant 402 Vacant 412 Hernandez Antoinette @ 474-0811

412 Hernandez Antoinette ⊚ 4/4-0811 Hernandez Bernardo 221-7877 414 Arrequin Ramon M ⊚ 221-4758 416 Gonzales Salvador ⊚ 221-2497 Hernandez Robert roofer 421-1015 422 Hernandez Joachim ⊚ 471-5478 WASHINGTON ST INTERSECTS 504 Vacant

JEFFERSON INTERSECTS SUMMIT ST INTERSECTS

(NOT OPEN BET THREE FOURTHS BLK WEST OF SUMMIT AND MADISON AV) MADISON AV INTERSECTS

BELLEVIEW AV INTERSECTS W PENNWAY ST INTERSECTS JARBOE ST INTERSECTS 1102 Harris Karen 421-1364 1103 Shockley Carol D 1104 Morris Jane 1104 Morris Jane 1105 Vacant 1106 Vacant 1107 ★ Hardin Wytossie I 221-9408 1108 Alexander M H 1109 Bishop Rod 1111 ★ Moore Margt A 471-1780 1112 ★ Porter Felica D 421-5914

ZIP CODE 64102 HOLLY INTERSECTS MERCIER INTERSECTS

18TH TER E -FROM OPP 1814 CLEVELAND AV EAST

ZIP CODE 64127 MYRTLE AV INTERSECTS

CHELSEA AV INTERSECTS 4820 Vacant Vacant 4832 Hansuld Wilbur V @ 483-6799 4834 Cooper 4842 Ford Laura B @ 231-1457 POPLAR AV INTERSECTS

ZIP CODE 64126 6320 Wise Chas S III **©** 231-5684 6325 No Return 6325 No Return
6401 Bright Vera Mrs © 231-3934
6409 Sysavath Toonkeo Mrs © 483-6892
6410 Dobson Larry © 483-1475
6411 Archvieta Robt ©
6413 Buga Mike © 231-7942
6417 Cutler Loren L ©
6500 No Return
6501 Ewing Robt L © 231-7949
6503 Altis Jeff R ©
6507 Friedly Lewis © 483-4445
6508 Willis Ray E ©
6511 Oliver Charles G © 241-2423
6517 Mays Wm J © 483-3733
6518 Wrzesien Katherine Mrs © 241-0418
6521 Rose Arth R © 241-5847
6525 Adkins Vera © 483-1094
6526 Winters Wayne ©

115 19TH AV E (NORTH KANSAS CITY)-FROM 1900 ERIE EAST TO HOWELL

ZIP CODE 64116 405 Medical Center 471-2414 Suites

Suites
A Mullins Pileggi & Haley Md's Inc phys 471-2414
A Mullins Bernard L phys 471-2414
A Pileggi Felix A phys 471-2414
A Haley Ted M phys 471-2414
B Robert's Prescriptions 471-4149
C Thompson Frederick E phys 781-3371

781-3371
D Nourbakhsh Mahmoud M surgeon 471-0909
E Vacant
FAYETTE ST INTERSECTS
520 Hallmark Market Research 274-4728
522 Bob's I G A Two 421-6176
State Motor Vehicle & Drivers
License (N K C Br) 471-5280
HOWELL ST INTERSECTS

107 19TH AV W (NORTH KANSAS CITY)-FROM 1900 BURLINGTON

ZIP CODE 64116 200 A D M Soybean Processing 221-2117

45 19TH ST E -FROM 1900 MAIN EAST ZIP CODE 64108

Vacant WALNUT INTERSECTS 114 Vacant GRAND AV INTERSECTS

43

93

MC GEE ST TRFWY INTERSECTS 54

MC GEE ST INTERSECTS OAK INTERSECTS 56 LOCUST ST INTERSECTS 511 Glorified Pride auto body shop 221-3335

525 Crane Supply (LOT)

Tal Breakfast

Tal Available

Tansas Kansas City, Mo 64111 1-800-228-5150

100

MAI

Member FDIC

屉 531-7500

40

Kansas City, M.

64110

#### A OLD AMERICAN INSURANCE COMPANY

TEL. (816) 753-4900

4900 Oak St., P.O. Box 573

1701 Vacant 1707 Vacant

E 18TH ST—Contd 1619 Eighteenth Street T V Repair 421-0180 421-0180 1627 Eighteenth St TV Repair (Addl Space) 4'.1-0180 HIGHLAND AV INTERSECTS 1715 Kansas City Call Inc publishers 842-3804 1725 Vacant WOODLAND AV INTERSECTS ZIP CODE 64127 MICHIGAN AV INTERSECTS EUCLID AV INTERSECTS GARFIELD AV INTERSECTS 1900 Lucas Ernestine Mrs 842-8446 1902**★**Johnson Amos 1904 Sain Stella L 471-6594 1904 Sain Stella L 471-6594 1906 Gordon Roberta 221-4958 1908 Mc Keithen Rose 474-7547 1908 Mc Keithen Rose 474-7547
1910 No Return
1911 Tension Envelope Corp 471-3800
1912 Warren Dale C 842-0654
1914 Coleman Mary M 474-3221
1916 Gassoway Edna G Mrs
1918 Bandy Theresa
1920 Godley Vivian 842-4640
1922 Sampson Delores K
1951 Schroer Cast Mfg metal stamping co
231-7136

231-7136 2021 Jetalum Corp mfr doors & windows 231-7011 2100 Valspar Corp chemical mfrs 471-3866 2104 Valspar Corp (Addl Sp) 471-3866 BROOKLYN AV INTERSECTS 2200 Vacant 2202 Express Cleaners 231-5181 2204 Kathy's Travel Agency 241-0000 2204 Kathy's Travel Agency 241-0000
2206 Vacant
2207 Vacant
2208 Wings 'n Things Unlimited restr
241-2500
PARK AV INTERSECTS
2300 Bossert Co Inc industrial sup distr
241-0123
2307 City Public Works Dept (Parking
Let 254-1695

Lot) 254-1625 2318 City Public Works Dept (Parking Lot)
OLIVE INTERSECTS
2409 City Water Dept (garage & meter shop) 274-2558
WABASH AV INTERSECTS

PROSPECT AV INTERSECTS 2601 Nicholson Lounge tavern 231-9645 2605 Nicholson Albert © 231-8229 MONTGALL AV INTERSECTS BENTON BLVD INTERSECTS

BENTON BLVD INTERSECTS 2814 Watkins Brothers Memorial Chapels Inc 241-2300 Inc 241-2300 Watkins Bros Burial Plan 241-2300 KANSAS AV INTERSECTS AGNES AV INTERSECTS WALROND AV INTERSECTS

COLLEGE AV INTERSECTS 3208 Calderon Manuel Co blacksmith 483-6730 3232 Albert Tamm Lumber Co 231-7221 INDIANA AV INTERSECTS BALES AV INTERSECTS

ASKEW AV INTERSECTS
3601 A-J Manufacturing Co air conditioning sups 231-5522
MONROE AV INTERSECTS
3701 Shur Start Battery Mfg Co 241-9400
Battery Cable & Terminals Co battery sup 241-9400
3722 Lawless & Johnson rug clns 231-7135
3723 A & L Small Engine & Lawn Mower Repair 231-9121
3727 Golden Auto Service auto repr & serv 241-0094

CLEVELAND AV INTERSECTS CLEVELAND AV INTERSECTS
3806\*Grover John
3909 Williams John J © 231-2796
NORTON AV INTERSECTS
JACKSON AV INTERSECTS
4209 Breen Mary © 241-5779
SPRUCE AV INTERSECTS
4300 Bethel Baptist Church 241-0160
KENSINGTON AV INTERSECTS
4412 Copenhaver Charles © 231-6884
CYPRESS AV INTERSECTS
4501 Vacant 4501 Vacant 4505 Phillips 4509 Ballew Harry A © 483-4058 4511 Morgan Ernie F © 241-5693 ELMWOOD AV INTERSECTS

4609 Townsend De Etta ⊚ 4615 Walker Ruth ⊚ 231-0538 LAWN AV INTERSECTS LAWN AV INTERSECTS
4705 James
4706 ★Snow Levi
4708 ★Brault R Robt
4710 ★Sterling Mildard A Mrs
4714 Eversole Wm G ② 241-2943
4715 Flavell David A ③ 483-5723
4716 Tinsley Ann 231-4455
LISTER AV INTERSECTS
4809 Ballou Donald L ② 241-7158 4809 Ballou Donald L ⊚ 241-7158 4810 Vacant 4811 Cubbage Wm J © 241-1976 4815 Vacant 4816 Gray Eddie A © 231-5521 4816 Gray Eddie A ⊚ 231-5521
4818 Nelson Eleanore M ⊚ 241-4843
4820 Wells Lorne L
4821 Anderson Jerome
4822★Forrester John
4823★Stimmel Henry
4824★Teuster Lois N ⊚
4828 Nelson Ina B ⊚ 483-5371
4831 Chism Quay ⊚ 241-0633
4832★Wortman Sherry ⊚
4835 Thomlin Marjorie Mrs
4843 Roland Shirley J ⊚ 231-3301
4845★Wallins Dennis
4847★Turner Sandra
4851 Mc Laughlin Etta M ⊚ 483-4179
4853 Vacant 4853 Vacant 4940 Trader John D © 231-5141 4946 Landes Paul J © 231-1347 4950 Bears Paul D © 231-4881 HARDESTY AV INTERSECTS
(NOT OPEN BET BRIGHTON AV
AND HARDESTY AV) 5502 Chavez John R © 5508 Sugg Patk G © 5512 Malone Irene Mrs © 231-7178 5514 Hardiman Gladys M © TOPPING AV INTERSECTS
ZIP CODE 64126
BELLAIRE AV INTERSECTS
5900 Moore J L ©
5904 Jacobs Chris © 231-4957
5906 Bennett Raynard W © 231-6337
WHITE AV INTERSECTS
FULLER AV INTERSECTS
6500 Rzepczyk Mike 241-4281
6501 Caldarella Anthony S ©
6506 Kelly Gerald R © 483-2067
6507 Gardner Wayne © 483-0743
6508 Vacant

6507 Gardner Wayne ⊚ 483-0743
6508 Vacant
6513 Falco Joe M ⊚ 483-6959
6519 Dec Tad J ⊚ 241-3505
BENNINGTON AV INTERSECTS
6603 Hodges Douglas P ⊚ 483-5688
6607 Hodges Marvin P ⊚ 231-7967
6609 Brandon Dale P ⊚ 241-6498
6611★Harvision James 241-7313
6617 Storms John K ⊚
6621★Wilson Chas ⊚ 241-1117
NEWTON AV INTERSECTS
6700 Vacant 6700 Vacant 6701 Braden James M © 483-0853 6701 Braden James M ⊚ 483-0853 6703 ★Robinson Nancy ⊚ 231-7738 6705 Davidson's Automatic Washer Repair 241-0388 Davidson Le Roy ⊚ 241-0388 6711 Kreeger Bernice N 241-5949 6715 Turner Wm ⊚ 241-7453 6717 Davidson Wm T ⊚ 483-4484 EWING AV INTERSECTS 6808 Saint Stanislaus Church 231-1668 EWING AV INTERSECTS
6808 Saint Stanislaus Church 231-1668
Faller Henry E Rev
CAMBRIDGE AV INTERSECTS
6917 Szturo Barny © 241-2364
WINCHESTER AV INTERSECTS

(NOT OPEN BET WINCHESTER AV AND BRISTOL AV)
BRISTOL AV INTERSECTS
CORRINGTON AV ENDS
CRYSTAL AV INTERSECTS
(NOT OPEN BET CRYSTAL AV AND SKILES AV)
K C S R R INTERSECTS
MANCHESTER AV INTERSECTS
SKILES AV INTERSECTS

192 18TH ST W -FROM 1800 MAIN WEST

ZIP CODE 64108

BALTIMORE AV INTERSECTS
110 Hultz Company (Addl Sp)
112 Hotz Company Inc (whse)
114 Hotz Company Inc ofc sup 842-4931
115 Graphic Arts 421-3879
116 Downtown Neon neon sign mfg
472-1190
118 Vacant
119 Bey Louther Corp 421 7165

119 Bay Leather Corp 421-7165
 124 Neale Printing 842-5038
 128 T J Snack Bar restr 472-5533
 130 Vleisides Photo Studio 421-1077

214 Roto Rooter Services 924-0855 215 Commonwealth Amusement Corp 474-3050 474-3050
Commonwealth Theatres Inc 474-3050
Commonwealth Theatres Inc (film leasing dept) 474-3050
Commonwealth Theatres Inc (concession dept) 474-3050
217 Commonwealth Theaters Inc (adv ofc) ofc)
219 Art Lithocraft Co printing plates 421-8335
Bsmt Burd & Fletcher Co (W E P M
Div) (Whse) 842-2261
220 Sebring & Co whol & distr 842-8141
CENTRAL INTERSECTS 400 Schuber Jos W 421-0605 402 Castro Michael

412 Hernandez Tony © 474-0811 412 Hernandez Tony © 474-0811 Hernandez Bernardo 221-7877 414 Arreguin Raymond M © 221-4758 416 Gonzales Salvador 221-2497 Hernandez Robert roofer 421-1015 422 Hernandez Joachim © 471-5478 WASHINGTON ST INTERSECTS 504 Nottingham Apartments 221-8546 Rsmt Vacant Bsmt Vacant 101★Albright Chas 101 \* Albright Chas 102 Vacant 103 \* Williams Richd E 104 \* Burriss Tim 105 \* Chorn Roy 106 \* Hager Matthew 107 \* Adams Charles 108 Magdaleno Philip 109 \* Bryant William 110 \* Johnston Viola 110 ★Johnston Viola
111 Vacant
112 Vacant
114 ★Taylor Wayne
115 Murphy Patk H 842-8599
116 Garcia Julian
117 ★Mc Donald Alan
201 Carter D 221-8546
202 Vacant
203 ★ Dickerson Bernard

203★Dickerson Bernard 204 Dominguez Roy 205★Baker Christopher 206★Thomas Lester 207★Matzler Rinehart 208★Wilcox Laird 209★Cartee Grace 210★Nitchey Hal 211 Vacant 211 Vacant
212\*Fitzpatrick Calvin
214\*Stringer Darlene
215\*Dunnahay Jim
216\*Torres Mario H
217\*Lynch Joseph
301\*Casey Claude
303 Scurlock David
303 Vacant
304 Vacant 304 Vacant 305 x Rodriguez Ed 306 Vacant 307 Squires Ruby M Mrs 471-3699 308 Flores Bill
309 Vacant
310 \* Willis Willie
311 Vacant
312 Vacant 312 Vacant
314\*Manarca Jose
315 Edwards Leslie
316\*Johnson Kenneth
317\*Roberson Victoria
PENNSYLVANIA AV INTERSECTS

JEFFERSON INTERSECTS STREET CONTINUED SUMMIT ST INTERSECTS

(NOT OPEN BET THREE
FOURTHS BLK WEST OF SUMMIT
AND MADISON AV)
MADISON AV INTERSECTS
BELLEVIEW AV INTERSECTS
W PENNWAY ST INTERSECTS
JARBOE ST INTERSECTS
1102 Harris Karen 421-1364
1103 Herrera Manuel
1104\*Morris Jane
1104 Alexander M H
1109\*Bishop Rod
1111\*Strozier Cynthia Y 472-0119
1112 No Return

ZIP 20DE 64102 HOLLY INTERSECTS MERCIER INTERSECTS

18TH ST TER E —FROM OPP 1814 CLEVELAND AV EAST

ZIP CODE 64127 MYRTLE AV INTERSECTS

CHELSEA AV INTERSECTS 4820 Ace Moving & Storage 483-5760

Overman Delbert © 483-576 4832 Hansuld Wilbur V © 483-674 4834 Cooper 4842 Ford Laura © 231-1457 POPLAR AV INTERSECTS

ZIP CODE 64126
6320 Wise Chas S III © 231-5684
6325 Mansker Larry © 231-1063
6401 Payne Alvin L © 483-3177
6409 Turowski Joseph ©
6410 Dobson Larry © 483-475
6411\*Archvieta Robt ©
6413 Buga Mike © 231-7942
6417 Cutler Loren L ©
6500\*De Atley Christine Mrs ©
6500\*De Atley Christine Mrs ©
6500 Ewing Robt L © 231-7949
6501 Ewing Robt L © 231-7949
6503 Altis Jeff R © 483-8599
6507 Friedly Lewis © 483-4445
6508 Willis Ray E ©
6511 Oliver Charles G © 241-242
6517 Mays Wm J © 483-3733
6518 Wrzesien Bruno © 241-0418
6521 Rose Arth R © 241-5847
6525 Adkins Wm H © 483-1094
6526 Winters Wayne ©

19TH AV E (NORTH KANSAS FROM 1900 ERIE EAST TO HOWELL

ZIP CODE 64116 405 Medical Center 471-2414 Medical Center 471-2414
Suites
A Mullins Pileggi & Haley Maphys 471-2414
A Mullins Bernard L phys 471-2414
A Pileggi Felix A phys 471-2414
B Robert's Prescriptions 471-414
C Vacant

C Vacant
D Nourbakhsh Mahmoud M 471-0909
E Vacant
FAYETTE ST INTERSECTS

FAYETTE ST INTERSECTS
520 Hallmark Market Research 20
522 Bob's I G A Two gro 421-612
State Motor Vehicle & Drives
License (N K C Br) 471-520
HOWELL ST INTERSECTS

19TH AV W (NORTH KANSAS ( FROM 1900 BURLINGTON ST

ZIP CODE 64116 200 A D M Soybean Proces

19TH ST E -FROM 1900 MAIN

ZIP CODE 64108 Vacant WALNUT INTERSECTS

114 Vacant GRAND AV INTERSECTS

MC GEE ST TRFWY INTE

MC GEE ST INTERSECTS
OAK INTERSECTS

LOCUST ST INTERSECTS Vacant 525 Propane Industrial prope 241-4200 604 Kansas City Power & Light C (Substation) CHERRY ST INTERSECTS

619 Vacant 619 Vacant 620 Kansas City Power & Light C (Substation)

HOLMES INTERSECTS
707 Betco Scaffold 474-000
CHARLOTTE INTERSECTS
814 C & D Auto Salvage Inc 421819 Tension Envelope Building Floors
3d Fl Tension Envelope Co
5th Fl Tension Envelope Co
(Personnel)
9th Fl Tension Envelope Co 9th Fl Tension Envelope
Operations)
CAMPBELL INTERSECTS
901 Waco Scaffolding & Equicontr sup 221-0747
906 Barco Inc whse 471-5784
910 Barco Inc (Store Rm)
919 Glasco Electric Co elected
HARRISON INTERSECTS
1014 Sentry Protective Alexander

1014 Sentry Protective Alarma 1023 B R W Liquidations (Who 421-7644 TROOST AV INTERSECTS

4601 Van Stratten Alta M ⊚

WYANDOTTE INTERSECTS

**VOTARY PUBLIC - SECRETARIAL SERVICE** 

S

نى

نِ

 $\mathbf{\alpha}$ 

M

Ш

0

Z 0

 $oldsymbol{\alpha}$ 

Ō

SERVICE

ESTATE

REAL Ш

INVESTMENT

COMMERCIAL

COMPLETE

**662**1

Kansas

邕

Street,

\*

<del>1</del>80

Building,

Services

913-341-4200

Phone :

E 18TH ST—Contd 3341 Limpus Mfg Co Inc 241-2982 INDIANA AV INTERSECTS BALES AV INTERSECTS ASKEW AV INTERSECTS 3601 A-J Mfg Co air conditioning registers 231-5522 MONROE AV INTERSECTS 3701 Vacant 3722 Lawless & Johnson rug clns & installed 231-7135
Western International Delivery Inc 241-6513

CLEVELAND AV INTERSECTS NORTON AV INTERSECTS
JACKSON AV INTERSECTS
4209 Breen M E Mrs ©
SPRUCE AV INTERSECTS SPRUCE AV INTERSECTS
4300 Bethel Baptist Church 241-0160
KENSINGTON AV INTERSECTS
4412 Copenhaver Charles © 231-6884
CYPRESS AV INTERSECTS
4501 Allen David W © 483-6037
\*Eckinger Linda C 241-6907
4505 White Eug Mrs ©
4509 Ballew Harry A © 483-4058
4511 Morgan Ernie F © 241-5693
EI MUCOD AV INTERSECTS ELMWOOD AV INTERSECTS

4601 Van Stratten Alta M @ 483-8915 4609 Vacant 4615 Walker Ruth LAWN AV INTERSECTS
4703 Mitchell Jack S workshop
4705 Mitchell Jack S © 241-0512 4706 ★Bernol Aurelia 4708★Mc Cubbin Roy E 241-1720 4710 Hart 4710 Hart
4714 Eversole Wm G ⊚ 241-2943
4715 Flavell David A 483-5723
4716★Tinsley Hattie ⊚ 231-4455
LISTER AV INTERSECTS
4809 Ballou Donald L ⊚ 241-7158
4810 Herring Chas W ⊚ Rear Vacant
4811 Cubbage Wm J © 241-1976
4815 Wright Russell © 4816 Gray Eddie A © 241-0153
4818 Nelson Eleanore M Mrs © 241-4843
4819 Compas Miguel
4820 Vacant 4821 Anderson Jerome 4822★Patswald Beryl D 231-4612 4823★Holland Bonnie 483-6120 4824 Vacast

4824 Vacant 4827★Flood David W 483-1840 482 / Mriood David W 483-1844 4828 Nelson Ina B 483-5371 4831 Siren Dawn M 241-7570 4832 No Return 4835 Thomlin Marjorie Mrs 4837 Vacant 4842 Vacant 4843 Roland Lyle D © 483-2958 4845 Adams Garnett H ©

4845 Adams Garnett H ©
4847 Adams Geneive © 241-2155
4851 Mc Laughlin Bernard A © 4834853 Collier James E © 241-4961
4940 Trader John D © 231-5141
4946 Landes Paul J © 231-1347
4950 Bears Paul D © 231-4881
HARDESTY AV INTERSECTS
(NOT OPEN BET BRIGHTON AV
AND HARDESTY AV)
5412a Vacant 5412a Vacant
5412a Wilson David 483-0197
5502 Chavez John R @ 241-1613
5508 Sugg Patk @ 483-7247
5512 Malone Irene Mrs @ 231-7178
5514 Vacant

483-4179

TOPPING AV INTERSECTS
ZIP CODE 64126
BELLAIRE AV INTERSECTS
5900 Moore J L © 483-2472
5904 Jacobs Chris © 231-4957
5906 Bennett Raynard W © 231-6337
5907 Gardner Richd R © 483-6321
WHITE AV INTERSECTS
(NOT OPEN BET WHITE AND
FULLER AV)
FULLER AV INTERSECTS
6500 Repezyk Mike 241-4281
6501 Caldarella Anthony S ©
6506 No Return
6507 Gardner Wayne © 483-0743
6508 Vacant 6508 Vacant
6513 Falco Joe M ⊚ 483-6959
6519 Dec Tad J ⊚ 241-3505
BENNINGTON AV INTERSECTS
6603 Hodges Douglas ⊚ 483-5688
6607 Stahley Home Products 231-8433
Hodges Marvin P ⊚ 231-7967
6609 Brandon Dale P ⊚ 241-6498
6611 Haskell Marie 241-0559
6617★Starhm John ⊚ 6508 Vacant 6621★Hickman Jarry L ⊚ NEWTON AV INTERSECTS

6700 Broski Frank B © 231-8913 6701 Adamczak Andrew J © 483-0853

6703 Vacant 6705 Davidson's Automatic Washer Repair 241-0388

241-0388
Davidson Le Roy © 241-0388
6711 Kreeger Bernice N 241-5949
6715 Turner Wm ©
6717 Davidson Wm T © 483-4484
EWING AV INTERSECTS
6808 Saint Stanislaus Church 231-1668
Faller Henry E Rev 231-1668
CAMBRIDGE AV INTERSECTS
6917 Szturo Barny © 241-2364
WINCHESTER AV INTERSECTS

(NOT OPEN BET WINCHESTER AV AND BRISTOL AV) (NOT OPEN BET WINCHESTER AV AND BRISTOL AV) BRISTOL AV INTERSECTS CORRINGTON AV ENDS CRYSTAL AV INTERSECTS (NOT OPEN BET CRYSTAL AV AND SKILES AV)
K C S R R INTERSECTS
MANCHESTER AV INTERSECTS
SKILES AV INTERSECTS

18TH ST W -FROM 1800 MAIN WEST

ZIP CODE 64108

192

BALTIMORE AV INTERSECTS BALTIMORE AV INTERSECTS
109 Graphic Arts Services 421-3879
110 One Ten Building ofc bldg
J & J Typesetting 471-6243
112 Hotz Company Inc whse
114 Ofc Building
Hotz Company Inc 842-4932
115 Paragon Products Inc souveniers
842-0696
116 Vacant 118 Vacant 119 Bay Leather Corp 421-7165
 124 Neale Printing 842-5038
 128 Vacant
 130 Vleisides Photo Studio 421-1077

WYANDOTTE INTERSECTS 214 Gelco Courier air cargo 474-8944 Gelco Courier del serv 474-8944 215 Commonwealth Amusement Corp 474-3050 474-3050
Commonwealth Theatres Inc 474-3050
Commonwealth Theatres Inc film
leasing dept 474-3050
Commonwealth Theatres Inc
concession dept 474-3050
217 Commonwealth Theaters Inc adv ofc

217 Commonwealth Theaters Inc adv ofc 219 Art Lithocraft Co 421-8335 Bsmt Burd & Fletcher Co (W E P M Div) (Whse) 842-2261 220 Sebring & Co whol & mfg 842-8141 CENTRAL INTERSECTS

1st Fl Wolfe Viola 842-1563 2d Fl Vacant 1st Fl Haugen Harry 471-8583 406 Vacant 1st Fl Haugen Harry 471-8583
406 Vacant
2d Fl Ford Alma Mrs 842-5205
408 Fitzpatrick Calvin 221-8197
1st Fl Jordan Nancy
2d Fl Schuber Jos W 420-0605
412 Hernandez Antonio ⊚
414 Arreguin Raymond M ⊚ 221-4758
416 Gonzales Salvador 221-2497
Hernandez Robt 421-1015
422 Hernandez Joachim ⊚ 471-5478
WASHINGTON ST INTERSECTS
500 Vacant
504 Nottingham Apartments 221-8546
Bsmt\*Lutes Emette 221-3029
101 Hyden Kenneth 421-7294
102 Riggs L
103 Loza
104 Hontz J

104 Hontz J 105 Chorn Buvena V 842-8517 106 Cabrea 107 Luis 108 Magdalino Philip 109\*Atkisson Dennis 221-8546

110 Vacant 111★Manig T 842-4126 112★Marks Carl

114 Vacant 115 Murphy Patk H 842-8599 116 Vacant 117 Wilhamson Louis 421-2897 201\*Price Charles 842-4314

202 Vacant 203 Vacant 204 Mc Carty Catherine 421-1762 205 Vacant 206 Ramond

207 Zavala 208 Vacant 209★Paulson Ronnie 210\*Ramirez L 211 Dugent 212★Wester Les 214 Vazquez

215 Ross L 216 Singer 301 Chadd Gladys 842-8674 302 Lopez 303 Santillian 303 Santillan 304 Finkle Lester 221-8056 305\*Snyder Deleros 471-4921 306 Sanchez Paul J 307 Squires Ruby M Mrs 471-3699 308 Spangly 308 Snavely
309 Mulhollan Ruth E Mrs 221-9572
310\*Salazar Robt 471-7399
311 Padilla 312★Lopez M 314 Monarca
316 Anderson Kenneth L
317\*Hardin B 474-3038
PENNSYLVANIA AV INTERSECTS

JEFFERSON INTERSECTS 711 Seven Eleven Apartments 1 Vacant STREET CONTINUED
SUMMIT ST INTERSECTS

(NOT OPEN BET THREE
FOURTHS BLK WEST OF SUMMIT
AND MADISON AV)
MADISON AV INTERSECTS
BELLEVIEW AV INTERSECTS
W PENNWAY ST INTERSECTS
JARBOE ST INTERSECTS
1100 Blackmon Carol A 474-3387
1101 Coleman Donna Mrs 842-1754
1102 Vacant
1103 Herrera Manuel 474-5748
1104 Shelby Cheryl Mrs 474-8302
1106 Vacant

1106 Vacant 1105 Vacant 3★Everheart Amelia 1111★Ledesma Jose 1112 Vacant

1114 Lewis Francis L 421-0826 1129 Hall Brookie M 221-5288 1131 Johnson L George 1133 ★ Brigs Twila 421-6824

ZIP 20DE 64102 HOLLY INTERSECTS MERCIER INTERSECTS

18TH ST TER E —FROM OPP 1814 CLEVELAND AV EAST

ZIP CODE 64127 MYRTLE AV INTERSECTS (NOT OPEN BET MYRTLE AV AND ½ BLK WEST OF CHELSEA AV)

CHELSEA AV INTERSECTS
4809 Hamby Ralph ⊚ 231-5604
4820 Overman Delbert ⊚ 483-5760
4832 Hansuld Charles W ⊚ 231-1868
4834 Mc Million James 483-5696
4842 Cooper
POPLAR AV INTERSECTS

ZIP CODE 64126
6320 Wise Chas S III 231-5684
6325 \* Mansker Larry © 231-1082
6401 Payne Alvin L © 483-5140
6409 Turowski Joseph © 241-3644
6410 \* Dobson Larry © 483-1475
6411 Locascio Leonard © 483-8410
6413 Buga Mike © 231-7942
6417 Cutler Loren L ©
6500 Yingling Floyd C © 483-7142
6501 \* Ewing Robt L © 231-7949
6503 Altis Jeff ©
6507 Friedly Lewis W © 483-44445 6503 Altis Jeff ©
6507 Friedly Lewis W © 483-4445
6508 Willis Ray E © 241-8062
6511 Oliver Charles G © 241-2423
6517 Mays Wm J © 483-3733
6518 Wrzesien Bruno © 241-0418
6521 Rose Arth R © 241-5847
6525 Adkins Wm H © 483-1094
6526 Winters Wayne ©

19TH AV E (NORTH KANSAS CITY) FROM 1900 ERIE EAST TO HOWELL

ZIP CODE 64116 405 Medical Center 471-2414 Suites A Mullins Pileggi & Haley Md's Inc

A Mullins Pileggi & Haley Md's Inc phys 471-2414 A Mullins Bernard L phys 471-2414 A Pileggi Felix A phys 471-2414 A Haley Ted M phys 471-2414 B Robert's Prescriptions 471-4149 C Hodge Richd M dentist 221-3255 D Nourbakhsh Mahmoud M phys 471-0909 471-0909 FAYETTE ST INTERSECTS (NOT

522 Northland Justrite gro 421-6176 HOWELL ST INTERSECTS

19TH AV W (NORTH KANSAS CTT) FROM 1900 BURLINGTON ST VI

ZIP CODE 64116 110 State Hwy Dept (ENG) 421-4780 200 A D M Milling Co elev (soy beans process plant) 221-2117

19TH ST E -FROM 1900 MAIN EAST

ZIP CODE 64108
7 National Fabrics Co Inc 421-5220 WALNUT INTERSECTS

GRAND AV INTERSECTS

MC GEE ST TRFWY INTERSECTS

MC GEE ST INTERSECTS OAK INTERSECTS

93

LOCUST ST INTERSECTS 511 American Auto Parts Inc stge

515 Vacant
525 Bowman Constn Co parking lot
604 Kansas City Power & Light Cons.
Substation
CHERRY ST INTERSECTS

619 Vacant
620 Kansas City Power & Light Co.
Substation

HOLMES INTERSECTS
707 Seers Crane Rentals 471-3284
708 J T Supply Co Inc tooling sup
842-3734
722 D's Bar & Grill tavern 471-9555
CHARLOTTE INTERSECTS
800 Tension Envelope parking let
805 Better Foods Wholesale Grocery Co
842-6850
809 Friction Materials Inc brake shee
rebuilding 471-2682
814 C & D Auto Salvage Co 421-3802
819 Tension Envelope Building
Floors HOLMES INTERSECTS

Floors
3d Fl Tension Envelope Corp 471-380
5th Fl Tension Envelope Corp Unit
9th Fl Tension Envelope Corp Unit
CAMPBELL INTERSECTS

CAMPBELL INTERSECTS
901 Waco Scaffolding & Equipment Cocontr sup 221-0747
906 Barco Office Equipment Co whee
471-5784

910 Barco Office Equipment Co (Stora Rm) 919 Glasco Electric Co elec equip 421-70 HARRISON INTERSECTS

narrison intersects
1014 Sharp Bros Contracting Co 474513,
1023 Renner Supply & Millwork Co
(Millwork Facility) 842-6041
TROOST AV INTERSECTS

1114 Precision-Bilt Parts Co (Employed Parking Lot)
FOREST AV INTERSECTS
1212 Merchants Delivery Co express parcel del 221-4141
Merchants Contract Del Inc contract furniture del 221-4141
1219 Belger Cartage Service (Bp. Ofc)
474-3250

1219 Belger Cartage Service (Br. Oct.)
474-3250
TRACY AV INTERSECTS
1316 Martin Mech Co boiler repr & 471-0543
LYDIA AV INTERSECTS
1411 Kansas City Iron & Metal salvage yard 471-2854
GROVE ST INTERSECTS
1414 Regal Aluminum Window & Door 421-3625
1419 Timberline Inc wholesale lbr & Martin 421-0117
1433 Vacant
PASEO INTERSECTS
1500 Dixie-Lan Bar-B-Que (whse)

1500 Dixie-Lan Bar-B-Que (whse)
421-8759
1510 F & G Auto Service 471-8687
1512 Vacant
1514 Vacant
1516 Vacant

1518 Dixie-Lan Bar-B-Cue 421-8939 1520 Vacant VINE ST INTERSECTS

VINE ST INTERSECTS
1601 Blankinship Distributors What
1602 Arnolds Place 471-9119
1604 Vacant
Rear No Return
1608 No Return
Baxter Frank 921-5623
1608½ No Return
1610 Vacant
Rear Vacant
1612 Baxter Emma Rev 474-8515
1614 Church Of The Living God The

1614 Church Of The Living God The HIGHLAND AV INTERSECTS

Professional

Over 58 Years With Never A Loss To Any Investor, • Never A Dividend Missed • Accounts Insured To \$40 July

DOWNTOWN KANSAS CITY, MO. 1001 Walnut

NORTH KANSAS CITY OFFICE, 1804 Swift

E 18TH ST—Contd
5412\*Hamilton C K © 241-8951
5502 Upp Ethel A Mrs © 483-6141
5508\*Sugg Patk
5512 Malone Ossie B © 231-7178 Rear Vacant 5514 Goldsmith John C ⊚ 241-7511

TOPPING AV INTERSECTS
ZIP CODE 64126
BELLAIRE AV INTERSECTS
5900 Moore Jackson L @ 483-2472
5903 Sanders Raymond 231-1626
5904 Jacobs Chris 231-4957
5906 Bennett Raynard W @ 231-6337
5907 Gardner Richd R 483-6321
WHITE AV INTERSECTS
(NOT OPEN BET WHITE AND
FULLER AV)
FULLER AV INTERSECTS
6500 Rzepczyk Mike 241-4281
6501 Caldarella Anthony S @
6506 No Return
6507 Daniel James M @
6508 Vacant 6508 Vacant 6503 Falco Joe M © 6519 Wood John O © BENNINGTON AV INTERSECTS

BENNINGTON AV INTERSECTS
6603 Hodges Douglas ⊚
6607 Hodges Marvin P ⊚ 231-7967
6609 Brandon Dale P ⊚ 241-6498
6611 No Return
6617 Bates John ⊚ 241-0832
6621 Wilson Rose Mrs ⊚ 241-1117
NEWTON AV INTERSECTS
6700 Broski Mary M Mrs ⊚ 231-8913
6701 Adamczak Andrew J ⊚ 483-0853
6703 Fairbairn Noah ⊚ 483-2369
6705 Davidson's Automatic Washer Repair
241-0388
Davidson Le Roy ⊚ 241-0388 241-0388
Davidson Le Roy © 241-0388
6711\*Haskell Marie L Mrs 241-0559
6715 Turner Bill R ©
6717\*Davidson Wm © 483-4484
EWING AV INTERSECTS
6808 Sain Stanislaus Church 231-1668
Faller Henry E Rev 231-1668
CAMBRIDGE AV INTERSECTS
6917 Sytup Berry © 241-2364

6917 Szturo Barny © 241-2364 WINCHESTER AV INTERSECTS

(NOT OPEN BET WINCHESTER AV AND BRISTOI AVA (NOT OPEN BET WINCHESTER AV AND BRISTOL AV) BRISTOL AV INTERSECTS CORRINGTON AV ENDS CRYSTAL AV INTERSECTS (NOT OPEN BET CRYSTAL AV AND (NOT OPEN BET CRISTAL AV A SKILES AV) K C S R R INTERSECTS MANCHESTER AV INTERSECTS SKILES AV INTERSECTS

18TH ST W -FROM 1800 MAIN WEST

ZIP CODE 64108

BALTIMORE AV INTERSECTS 110 One Ten Building ofc bldg Stone Enterprises film exhibitor 842-5814
Thomas & Shipp Films Inc 421-1692
112 Key Intl Film Distributors Inc whse
113 Market-Masters electronics 474-5870 113 Market-Masters electronics 474-5870
114 Ofc Building
Hotz Company Inc 842-4932
115 Daragon Prod soveneirs 842-0696
116 Ambrosi-Bros Cutlery distr-nut & bolt fasteners 421-1277
118 Kays D W Co 471-0154
119 Bay Leather Corp HA1-7165
124 Neale-Prntg 842-5038
128 A Printing Establishment 421-5780
130 J&J Typesetting 471-6243

WYANDOTTE INTERSECTS 214 Apollo Airways air cargo 474-8944 Bankers Dispatch Corp del serv 474-8944
International Air Courier air cargo
474-8944 215 Commonwealth Amusement Corp

474-3050
Commonwealth Theatres Inc 474-3050
Commonwealth Theatres Inc film
leasing dept 474-3050
Commonwealth Theatres Inc
concession dept 474-3050
Tarkio Popcorn Contracting Corp
popcorn distr 474-3050
217 Commonwealth Theaters Inc adv ofc
219 Art Lithcoraft Co 421-8335
Besmt Burd & Fletcher Co (W E P M Div)
(Whee) 842-2261
220 Sebring & Co window coverings
842-8141
CENTRAL INTERSECTS

CENTRAL INTERSECTS

402 Kingsbury Wm 404★Martin Irene

406 Haugen Harry 471-8583 Starling Jean
Rea Leslie A 842-8062
408 Lewis J D
410 Jordan Bonnie Mrs 421-2236
412 Hernandez Sarah Mrs ⊚ 471-7213

413 R & J Parking Lot
414 Arreguin Raymond M © 221-4758
416 Gonzales Salvador 221-2497

\*Hernandez Robt 421-1015
422 Hernandez Joachim © 471-5478
WASHINGTON ST INTERSECTS
500 Vacant WASHINGTON ST INTERSECTS
500 Vacant
504 Nottingham Apartments
Bsmt\*Lutes Emmett
101 Goheen Mary Mrs 421-7294
102 Vacant

★Buck Richd 104 Vacant 105★Chorn Buvena V 842-8517 106\*Strohrich James 107 Atterbury Charles E 471-2837 108\*Magdalino Philip 109 Simcoe Jane Mrs 110 Vacant

111**★M**arques Roberto 112 Vacant

112 Vacant
114 Store Rm
115\*Murphy Patk
116 Troeger Wm L
117\*Boin Larry 471-2506
201\*Magdaleno Aurolio 474-3027
202 Vacant
203\*Kerns Leroy Jr 203★Kerns Leroy Jr

204

Johnson Marvin 2005\*Tahach Jacqueline 474-6527 206 Shell S W 207 Vacant 208\*Donovan Lawrence 474-8168

ZUS\*LOnovan Lawrence 474-816 209 Buitron Josephine 471-6357 210\*Ross Lee 211 Kerns Duane 842-1492 212\*Webster John J 214 Correa Jose L 215\*Tores Mario

216 Vacant 217 Vacant 301★Hutson Richd 305 Vacant

306 Store Rm 307 Squires Ruby M Mrs 471-3699 308 Mc Allister Geo E 221-3993 309 Mulhollan Ruth E Mrs 221-9572 310 Vacant

310 Vacant 315\*Vchoa Ted 316 Anderson Kenneth L 317\*Jorgensen Mary L 221-5496 505 Eighteenth Street Apartments 1stfl Vacant

Vacant
Vacant
507 Apartments
1stfl Vacant
3d Fl Vacant

509 Murphy Patk H 842-8599 511 Smith Chester F PENNSYLVANIA AV INTERSECTS

JEFFERSON INTERSECTS 711 Seven Eleven Apartments
1\*Reny Ronnie D 474-6276
2 Vacant 3★Rhoads F 474-9166

4 Pasada Delores 5\*Holt Bill 6\*Waidlon Sandra 7 Vacant 8 Vacant 9 Vacant 10 Vacant 11 Vacant 12 Vacant

13 Vacant

14 Vacant
STREET CONTINUED
SUMMIT ST INTERSECTS

(NOT OPEN BET THREE
FOURTHS BLK WEST OF SUMMIT
AND MADISON AV)
MADISON AV INTERSECTS
BELLEVIEW AV INTERSECTS
W PENNWAY ST INTERSECTS
JARBOE ST INTERSECTS
1100 Blackmon Carol A 471-7861
1101 Coleman Donna Mrs 474-8021
1102 Vacant
1103 Vacant
1104 Shelby Cheryl Mrs 474-8302
1105 Vacant
1111 Brown Sarah 471-7438
1112 Vacant
1133 Kaufman Pamela 474-5426

ZIP 20DE 64102 HOLLY INTERSECTS MERCIER INTERSECTS

18TH ST TER E —FROM OPP 1814 CLEVELAND AV EAST

ZIP CODE 64127

MYRTLE AV INTERSECTS (NOT OPEN BET MYRTLE AV AND ½ BLK WEST OF CHELSEA AV)

CHELSEA AV INTERSECTS 4809 Hamby Ralph © 483-6245 4820 Overman Delbert 483-5760 4832±Saltkill Clyde © 483-7123 4834 Johnson Mariann 4842 Ford Laura 231-1457 POPLAR AV INTERSECTS

ZIP CODE 64126 ZIP CODE 64126
6320 Monteleone Dominick T © 241-6014
6325 Cravens Jerry © 483-0123
6401 Payne Alvin L © 483-5140
6409 Tourowski Joseph © 241-3644
6410 Jones Lawrence A ©
6411 Locascio Leonard © 483-8410
6413 Buga Mike ©
6417 Cutler Loren L ©
6500 Vacant
6501 O'Dell W Vernon © 231-6665
6503 Altis Jeff ©
6507 Friedly Lewis W © 483-4445 6503 Altis Jeff ©
6507 Friedly Lewis W © 483-4445
6508 Willis Ray E © 241-8062
6511 Oliver Charles G © 241-2423
6517 Mays Wm J © 483-3733
6518 Wrzesien Bruno © 241-0418
6521 Rose Arth R © 241-5847
6525 Adkins Wm H 483-1094
6526 Winters Wayne ©

19TH AV E (NORTH KANSAS CITY) FROM 1900 SWIFT EAST TO RIPLEY

ZIP CODE 64116 ERIE INTERSECTS 405 Medical Center 471-2414 Suites

Suites
A Mullins & Pileggi Medical Center phys 471-2414
A Mullins Bernard L phys 471-2414
A Pileggi Felix A phys
A Perico Carlos J phys 471-2414
A Haley Ted M phys 471-2414
B Robert's Pharmacy 471-4149
C Hodges Richd M dentist 221-3255
D Colorite Inc distr films 471-2377
FAYETTE ST INTERSECTS (NOT OPEN)

OPEN) 22 Northland Thriftway gro (br) 421-6176 GENTRY ST INTERSECTS (NOT HOWELL ST INTERSECTS

HOWELL ST INTERSECTS (NOT OPEN)
OPEN)
OZARK ST INTERSECTS (NOT OPEN)
POLK ST INTERSECTS (NOT OPEN)
QUEBEC ST INTERSECTS (NOT OPEN) RIPLEY ST INTERSECTS (NOT OPEN)

19TH AV W (NORTH KANSAS CITY) FROM 1900 BURLINGTON ST WEST

110 State Hwy Dept (ENG) 421-4780 200 Tabor Milling Co mill-elev 221-2005

19TH ST E -FROM 1900 MAIN EAST

ZIP CODE 64108 7 National Fabrics Co Inc 421-5220 WALNUT INTERSECTS

114 Comet Printing Service 842-7285 116 Leonard Donald L GRAND AV INTERSECTS

MC GEE ST TRFWY INTERSECTS

OAK INTERSECTS

LOCUST ST INTERSECTS 511 American Auto Parts Inc stge 515 Vacant 525 Bowman Constn Co parking lot 604 Kansas City Power & Light Co Substation CHERRY ST INTERSECTS 619 Vacant

620 Kansas City Power & Light Co Substation

HOLMES INTERSECTS HOLMES INTERSECTS
706 Vacant
707 Seers Crane Rentals crane rental
471-3282
708 J T Supply Co Inc 842-3734
714 Vacant
718\*Lumpkins Mary
722 Mary's Bar & Grill 471-9158
CHARLOTTE INTERSECTS
800 Tenging Envelope parking lot

800 Tension Envelope parking lot

805 Better Foods Wholesale Groomy Ca 842-6850

842-6800
809 Friction Materials Inc brake show rebuilding 471-2682
814 C & D Auto Salvage Co auto wreckers 421-3802
819 Tension Envelope Building

819 Tension Envelope Building
Floors
3d Fl Tension Envelope Corp 471-077
3d Fl Tension Envelope Foundation
471-0979
5th Fl Tension Envelope Corp Unit
9th Fl Tension Envelope Corp Unit
CAMPBELL INTERSECTS
901 Waco Scaffolding & Equipment Co
contr sup 221-0747
906 Barco Office Equipment Co when
471-5784

471-5784
910 Barco Office Equipment Co (8

910 Barco Office Equipments
Rm)
919 Glasco Electric Co elec equip 4214
HARRISON INTERSECTS
1014 Sharp Bros Contracting Co 474-513
1023 Sharp Bros Stge Lot
TROOST AV INTERSECTS

1114 Vacant
FOREST AV INTERSECTS
1212 Mistletce Express Service 221-4141
Merchants Delivery Co 221-4141
1219 Belger Cartage Service (Rr) and applications of the control of

221-4141

1219 Belger Cartage Service (Br) cap as 474-3250

TRACY AV INTERSECTS

1316 Martin Midwest repr blrs & widg 471-0543

LYDIA AV INTERSECTS

1411 Kansas City Iron & Metal 471-364

1418 Regal Aluminum Co storm does 421-3625

1419 Timberline Inc wholesals Br 421-0117

1433 Vacant

PASEO INTERSECTS

1500 Dixie-Lan Bar-B-Que Parking Let
1510 Bagby & Sons auto repr 421-761

1512 Vacant

1514 Vacant

1514 Vacant

1516 Dirie-Lan Bar-B-Que 421-633 1520 Vacant VINE ST INTERSECTS

1600 Blankinship Distributors When 1602 Arnold's Place 471-9119 1604 Vacant 1606 Haskins John @ 421-7631 1606 Williams Ernie @ 1608 Scott Randolph

Rear Vacant 1608½ Vacant 1610 Stovall Mollie

1610 Stovall Mollie
Rear Knighton Lois Mrs
1614 Church Of The Living God Tas
1612 Baxter Emma Rev 474-8515
HIGHLAND AV INTERSECTS
1701 Vacant
1711 Colum Lula Mrs @ 842-2537
1711½ Miller Estella Mrs 421-3318
1713½ Vacant
1715½ Williams John 471-5597
1717 Vacant

1717 Vacant

WOODLAND AV INTERSECTS
ZIP CODE 64127
1818 Attucks School 421-8235
1912 Mason Aluminum Prod 423-7240
1913 Manning Metals Products Inc
231-3379
2000 Jetalum Corporation mfg storm
windows & doors 231-7011
2002 Howmet Corporation home
improvement 231-2800
EUCLID AV INTERSECTS
2007 Western Engineering & Supply 5
483-1939
2008 Vacant

2008 Vestern Engineering & Supply
483-1939
2008 Vacant
2010 Toblers Flowers Inc wholesals
flowers 241-6150
2011 Schooley Printing & Stationary
2016 Nasco K C wholesals wide or 241-4566
2019 Quality Roofing Co (Whee)
2022 Roberts Door & Window mig or & windows 231-4343
2035 Quality Roofing Co contre 211Donovan R W Co mfr agt 211-4
2039 Grace Temple Church
BROOKLYN AV INTERSECTS
2208 Meek Fannie L Mrs © 455-68
2211 Davis Waterproofing Co 231-77
PARK AV INTERSECTS
2313 Mitchell Building Material
OLIVE ST INTERSECTS
(NOT OPEN BET OLIVE AND
AGNES AV)
2411 No Return

agnes **av intersects** 3007 Regency Carpet 483-2240 3009 Williams Rosie B Mrs © 488-

Where To Buy?

Consult the Classified **Business** Lists This

Directory

# NO. 1 LOCAL TION OF LABO BROTHE (ERS LC) AN FEDERATIO WORKE AMERICAN F presenting : INTERNAT -ECTRICAL AFFILIATED WITH

0.

ż

103d

تب

EASTER CLEANING FOR CARS, TRUCKS NEEDSCOMMERCELL | 531-1415 RAILERS, BUSES ...ANY OR Ш ZO STRLIL Ĭ 0



# NORTHWESTERN MUTUAL LIFE INSURANCE CO.

OF MILWAUKEE, WISCONSIN

32

4707 Belleview Av. (K.C., Mo.)

W 18TH ST—Contd
215 Commonwealth Amusement Corp
471-2390
Commonwealth Theatres Inc 471-2390
Commonwealth Theatres Inc film

Commonwealth Theatres Inc film leasing dept 471-2390
Commonwealth Theatres Inc concession dept 471-2390
Tarkio Popcorn Contracting Corp popcorn distr 471-2390
Victor Cinematic Importing & Distributing Corp film distrs 842-6649
Art Lithocraft Co 421-8335 on Burd & Fletcher Co (W. F. P. M.

Bsmt Burd & Fletcher Co (W E P M Div)
(Whse) 842-2261 220 Sebring & Co window coverings 842-8141 CENTRAL INTERSECTS

402 Starling Jean
404 Hughes Daryl 221-1643
406 Haugen Harry 471-8583
Ford Alma Mrs 842-0883
★Rea Leslie A 842-8062
408★Connatzer Lemuel 221-4897
410 Jordan Bonnie Mrs 421-2236
412 Hernandez Sarah Mrs ⑨ 471-7213
413 R & J Parking Lot
414 Arreguin Raymond M ⑨ 221-4758
416 Gonzales Salvador 221-2497
422 Hernandez Joachim ⑨ 471-5478
WASHINGTON ST INTERSECTS
500 Vacant
504 Nottingham Apartments 421-8763
Bsmt★Bedford A R
101 Goheen Mary Mrs 421-7294
102★Barlow S

101 Goheen Mary Mrs 421-7
102★Barlow S
103 Vacant
104★Reedy M
105★Chorn Buena
105 ★Chorn Buena
107 Dennis James 471-3395
108 Auen Geo F 474-5369
109★Simcoe Jane Mrs
110★Sotello S
110★Grant

114 Vacant 115 Mc Kenna L 842-5328

114 Vacant
115 Mc Kenna L 842-5328
116 Troeger Wm
117 ★ Leonard I
201 ★ Drounette Hardy R
202 ★ Auer Geo F 474-5369
203 ★ Jorgenson Kenneth 221-9653
204 ★ Jimenez R
205 Martin Frank M 471-3699
206 Shell S H
207 Baumer R
208 Stegner Wm
209 Lay Rosalie Mrs
210 ★ Rios Joe
211 ★ Egbert D
212 Vacant
214 ★ Fisher L W
215 ★ Woods V
216 Hood W R 842-4907
217 Merritt Joy
301 Vacant
302 ★ Floyd R

111 Vacant 112 ★Conaghan J E

114 Vacant

302★Floyd R

304 ★Boin Larry 305 Concannon Howard 306 Lusten H J 842-3763

308 \* Perez D 309 Milliman Alleta Mrs 221-0935 310 Vacant 311 \* Owens M

314 ★ Brewer Larry 421-6949

1stfl Savage Phoebe Mrs 842-7876

lstfl Vacant 3d Fl Vacant 509 Murphy Patk H 842-8599 511 Mulhollan Ruth E Mrs 221-9572 PENNSYLVANIA AV INTERSECTS

315 Vacant 316 Anderson K L

317★Shouse A N 505 Eighteenth Street Apartments 2dfl Vacant

612 Bartlow Court Apartments 24 Fulmer John E 471-6590

618 Apartments
17\*Karns Maria
18 Hess Eliz M Mrs 471-7631

19 Vacant 20 Miller Wm 421-0364 21 Vacant

24 Fulmer John E
614 Apartments
23 Miller James
Bsmt Vacant
616 Apartments
25 Vacant
26 Vacant
27 Turner Everett
28 Vacant

29 Vacant 30 Vacant 31 Vacant

32 Vacant

303 Vacant

307 Vacant

RON E. SCHERMACHER, C. L. U., General Agent

Tel. 531-6500

# 22 Stearns Charles T

22 Stearns Charles 1 620 Apartments 11 Brown Robt E 471-4381 12 Dever Andrew 13 Hewett Ronnie 14 Hewett Le Lavern

15 Vacant 16 Vacant 622 Apartments 3★Simerly Lester 4 Miller Wm

Vacant 6 Vacant

Vacant Vacant Vacant Vacant

10 Babb James
624 Apartments
2 Vacant
626 Apartments
1 Vacant
JEFFERSON INTERSECTS

711 Seven Eleven Apartments
1 Miller Bonnie
2★Conklin Harley E
3★Dinwiddie Don

4 Vacant 5 ★ Ford Lester 6 ★ Hankins Edgar 7 Vacant 8 Vacant 9 Vacant

10 Vacant

12 Erwin K
13\*Weaver Bill
14 Vacant
STREET CONTINUED

721 \* Franse Carol Mrs 471-3986 SUMMIT ST INTERSECTS

(NOT OPEN BET THREE (NOT OPEN BET THREE FOURTHS BLK WEST OF SUMMIT AND MADISON AV) MADISON AV INTERSECTS BELLEVIEW AV INTERSECTS W PENNWAY ST INTERSECTS W PENNWAY ST INTERSECTS JARBOE ST INTERSECTS 1100 Wilson Constance 1101 Coleman Donna Mrs 474-8021 1102 Rodriquez Marqarita 221-2123

1103 Vacant

1103 Vacant 1104 Shelby Cheryl 474-8302

1104 Shelby Cheryl 474-8302 1105 Vacant 1106 Jacobs Rose 421-7742 1107 Johnson Linda M 1108 Jones Brenda 221-2319 1109★Garrett Karen 471-4547 1110 Canaday Sarah A Mrs 471-3352 1111★Robinson Maurice 221-1335 1112 Greenwood Rutha Mae 474-4998 1114★Nickerson Barbara

1114 Nicerson Barbara 1115 Hardin Mable 1117 Vacant 1119 Swan Wanda Mrs 221-4578 1121 Vacant 1123 Reed Christina 221-2120

1125 Vacant 1127 Vacant

1129 Wells Brookie 221-5288

1131 Vacant 1133 Vacant

ZIP 20DE 64102 HOLLY INTERSECTS MERCIER INTERSECTS

# 18TH ST TER E —FROM OPP 1814 CLEVELAND AV EAST

ZIP CODE 64127 MYRTLE AV INTERSECTS
(NOT OPEN BET MYRTLE AV
AND ½ BLK WEST OF CHELSEA AV)

CHELSEA AV INTERSECTS 4816 Vacant. 4816 Vacant 4820★Rainey Roy ⊚ 241-9593 4832★Sugs Robt L 241-3812 4834 Vacant 4842★Ford Laura 231-1457 POPLAR AV INTERSECTS

ZIP CODE 64126
6320 Monteleone Dominick T ⊚ 241-6014
6325 ★ Craven Jerry ⊚ 483-0123
6401 Payne Alvin L ⊚ 483-5140
6409 Touroski Joseph ⊚ 241-3644
6410 Jones Lawrence A ⊚
6411 Locascio Leonard ⊚ 483-8410
6413 Buga Mike ⊚

6417 ★ Cutler Loren L 6500 Love Galen M ⊚ 6501 O'Dell Wm V ⊚ 231-6665 6503 ★ Altis Jeff ⊚ 6507 Friedly Lewis W @ 483-4445

6508 Willis Ray E ⊚ 6511 Oliver Charles G ⊚ 241-2423 6517 Mays Wm J ⊚ 483-3733 6518 Wrzesien Bruno ⊚ 241-0418 6521★Rose Arth R ⊚ 241-5847

6525 Vacant 6526★Winters Wayne ⊚

# 19TH AV E (NORTH KANSAS CITY) FROM 1900 SWIFT EAST TO RIPLEY

ZIP CODE 64116 ERIE INTERSECTS

405 Medical Center Suites A Mullins & Pileggi phys 471-2414 A Mullins Bernard L phys 471-2414 A Mullins Bernard L phys 471-2414 A Pileggi Felix A phys 471-2414 A Perico Carlos J phys 471-2414 A Haley Ted M phys 471-2414

B Robert's Pharmacy 471-4149 C Whitehead Wayne C dentist 221-3255

D Vacant FAYETTE ST INTERSECTS (NOT

522 Kroger Co The br 221-8117 GENTRY ST INTERSECTS (NOT

OPEN) HOWELL ST INTERSECTS NODAWAY INTERSECTS (NOT OPEN)
OZARK ST INTERSECTS (NOT OPEN)

POLK ST INTERSECTS (NOT OPEN) QUEBEC ST INTERSECTS (NOT OPEN) RIPLEY ST INTERSECTS (NOT OPEN)

#### 19TH AV W (NORTH KANSAS CITY) FROM 1900 BURLINGTON ST WEST

ZIP CODE 64116 200 Tabor Milling Co mill-elev 221-2005 B N RY CROSSES

#### 19TH ST E -FROM 1900 MAIN EAST

ZIP CODE 64108 National Fabrics Co Inc 421-5220 WALNUT INTERSECTS

114 Comet Printing Service 842:7285 116 Leonard Donald L GRAND AV INTERSECTS

MC GEE ST TRFWY INTERSECTS

#### OAK INTERSECTS

LOCUST ST INTERSECTS 511 American Auto Parts Inc 515 Trucker's Inn restr 471-9560

525 Bowman Constn Co parking lot 604 Kansas City Power & Light Co

Substation CHERRY ST INTERSECTS

619 Vacant 620 Kansas City Power & Light Co Substation

HOLMES INTERSECTS

HOLMES INTERSECTS
704 Vacant
706 J & T Supply Co Unit
707 Seers Co crane rental 221-5686
708 J & T Supply Co 842-3734
714 Vacant
722 Costello Bar & Grill 471-9158
CHARLOTTE INTERSECTS

800 Tension Envelope parking lot 801 Vacant 805 Better Foods Wholesale Grocery Co

842-6850

Rear Friction Materials Inc brake shoe rebuilding 471-2682

814 C & D Auto Salvage Co auto wreckers 421-3802

819 Tension Envelope Building Flors

819 Tension Envelope Building
Floors
1st Fl Tension Envelope Corp 471-3800
5th Fl Tension Envelope Foundation
471-3800
5th Fl Bewes C Co Inc real est
471-3800
9th Fl Vacant
CAMPBELL INTERSECTS
901 Waco Scaffolding & Equipment Co
contr sup 221-0747
906 Barco Office Equipment Co whse
471-5784

910 Barco Office Equipment Co (Store

917 Seers Crane Rentals Unit 221-5686 919 Glasco Electric Co elec equip 421-7020 HARRISON INTERSECTS

1002 Vacant 1014 Sharp Bros Contracting Co 221-2747 1023 Vacant TROOST AV INTERSECTS

1114 Vacant FOREST AV INTERSECTS

1212 Mistletoe Express Service 221-4141 Merchants Delivery Co package delivery 221-4141 Merchants Contract Deliveries Inc del serv 221-4141 1219 Belger Cartage Service (Br) exp co.

1219 Belger Cartage Service (Br) exp co
421-0441
TRACY AV INTERSECTS
1316 Martin's Midwest Boiler & Welding
Co 471-0543
1319 Vacant
LYDIA AV INTERSECTS
1411 Kansas City Iron & Metal 471-2854
1414 Regal Aluminum Co storm doors
421-3625
1419 Timberline Inc wholesale lbr
421-0117

421-0117
PASEO INTERSECTS
1500 Vacant
1510 Bagby & Sons auto repr 421-7421

1512 Vacant

1514 Vacant 1516 Dixie-Lan Bar-B-Que 421-8939

1510 Vacant
1520 Vacant
VINE ST INTERSECTS
1600 O K Furniture Whse 1602 Vacant

1604 Vacant 1606 Haskins John 421-7631 1606½ ★Williams Ernie 1608★Hyner Hazel 842-3989

1608 # Hyner Hazel 842:3989
Rear Vacant
1608½ Vacant
1610 Stovall Mollie
Rear Oliver Wendall T
1610½ Morrison Mollie J
HIGHLAND AV INTERSECTS
1701 Vacat 1701 Vacant

1701 Vacant
1705 Vacant
1705½ Vacant
1705½ Vacant
1707½ Syers E
1707½ Mackey Charles P 471-6418
1709 Vacant
1711 Colum Lula Mrs ⊚ 842-2887
1711½ Miller Estella Mrs 421-3216
1713 Hancock Fannie M 471-2642
1713½ Barnes Leah L 842-7896
1715★Smith Rose T 421-5113
1717★Odom Afton
1717½ Vacant

1717½ Vacant 1719 Epps Leonard 1719½ ★Davis Eva B 471·2856 1721 ★ Wilson Willie 1721½ Centenial United Methodist Church

WOODLAND AV INTERSECTS WOODLAND AV INTERSECTS ZIP CODE 64127 1818 Attucks School 421-8233 1919 Manning Metals Products Inc 231-3379 EUCLID AV INTERSECTS

2007 Western Engineering & Supply Co 483-1939
Wesco Sales Co air filter mfg 483-2688
Wesco Manufacturing spiral pipe mfg

483-2688 483-2688

2011 Pax Distributing Co livestock feeding equip mfrs 231-8877

2019 Quality Roofing Co (Whse)

2035 Quality Roofing Co 231-4400

Donovan R W Co mfr agt 231-4400

2039 Vacant

039 Vacant BROOKLYN AV INTERSECTS

2208 Meek Fannie L Mrs © 483-0806 2211 Davis Waterproofing Co 231-7104 2216 Mrs Meek's Mortuary 241-1177

2216 Mrs Meek's Mortuary 241 2219 Vacant 2219 Vacant 2221 Smith Lewis 241-6249 22214 Vacant 2223 Clark Patricia R 483-3815

2223 Vacant
PARK AV INTERSECTS
2313 Mitchell Building Material 231-4526
OLIVE ST INTERSECTS
(NOT OPEN BET OLIVE AND

AGNES AV)

AGNES AV INTERSECTS
3009 Williams Rosie B Mrs © 483-5284
3013 Mc Kinnis Robt C © 483-8572
3017 Hall Etta C Mrs © 483-8572
3029 Hall E L Rev
WALROND AV INTERSECTS 3101 Jackson Memorial Free Will Baptist Church 483-3726

3105 Steele H D Mrs © 231-1867

3108 Vacant
3113 Vacant
3210 Turner Sarah Mrs ⊚ 241-3108
3216 Vacant

3217 Stovall Guy @ 241-4207

3218 Vacant 3219 Rhea Louis 3220 Williams Rosalie L 231-2023 3221 Saunders Ola S Mrs ⊚ 241-4583 COLLEGE AV INTERSECTS

3301 Ashford Pete V ⊚ 241-1927 3302 Blankinship Minnie M Mrs ⊚ 483-5235

2935

149

ESTABLISHED SEPTEMBER FIFTEENTH 1908

Member Federal Deposit Insurance Corporation, Member Federal Reserve System

Tel. GRand 1-4828

Walnut at Sixth 18TH ST W--CONTD

620 APARTMENTS
11 BROWN ROBT E
12 VACANT
14 HEWETT LEVERVE
15 VACANT
16 FUNK RICHD

622 APARTMENTS
3 GARCIA JOSEPH
4 BROWN THOMAS
5 SITES EARL
6 MILLER GERRY
7 CHISP LONNIE
8 DAY HERMAN
9 BUNK CLAUDE L
10 BABB JAMES
624 APARTMENTS
626 APARTMENTS
626 APARTMENTS
626 APARTMENTS
711 SEVEN ELEVEN APARTMENTS
1 WALDRUP MARY MRS HAI-1527
2 RODS GENE
3 HAMMER JAMES
4 YEAGER IRENE MRS
5 GREEN ROBT
6 BROWN JOHN W 18TH ST W--CONTD 4 YEAGER TRENE MRS
5 GREEN ROBT
6 BROWN JOHN W
7 SMITH LORETTA MRS
8 LYBARBER MARGARET MRS
9 HARRIS DONALD
10 WEAVER GEORGIA A MRS
11 NEWSOME RICHD
12 MORGAN CHARLES B
13 VACANT
5TREET CONTINUED
721 LUTHERAN MISSION OF THE
GOOD SHEPHERD
---SUMMIT INTERSECTS 474-9826 1117 CHEADLE NATH 1119 SWAN WANDA MRS BA1-0690 1121 REEVES HOBART R VI2-9139 1123 VACANT 1125 GRAVES THOMAS 474-8087 1127 SLOAN CLAUDE GRI-7952 1129 HOLLIMAN DELORES MRS GRI-3816 1131 HUDSON THEODIS 1204 RODRIGUEZ SOCORRO MRS 
BA1-B829
---HOLLY INTERSECTS
---MERCIER INTERSECTS
1800 RIVERA'S BEAUTY SALON
GR1-2242 18TH ST TER E -FROM OPP 1814 CLEVELAND AV EAST CLEVELAND AV EAST

---IP CODE 64127
3800 NOW THOS! BE1-8872
3801 REED JESSIE MRS • CH1-6143
REAR GERKIN ALVIN E
3802 JEFFERY EDDIE • CH1-8997
3803 VACANT
3806 MC GINTY J T • CH1-6642
3807 ERSERY JAMES O • HU3-6866
3808 VACANT
3810 HALL WM E • CH1-9947
3811 WILSON FLOYD R • HU3-0377
3812 HARDY MANUEL L REV •
CH1-1691
3813 JONES LOUIS B REV •
CH1-17!1 SHELBY HU3-4846
3903 BASKIN LUELLA MRS HU3-7671
3904 VACANT
3905 VACANT
3905 VACANT
3905 VACANT
3905 DANE BUS • HU3-5494 3903 BASKIN LUELLA MRS HU3-7671
3904 VACANT
3905 VACANT
3907 DRANE GUS ● HU3-5494
3908 ROSS EUG ● BEI-2982
3909 ADMSON ROBT L ● CH1-2699
3910 WILLIAMS LEON ● BEI-4981
3911 FRAZER CHARLES A JR ●
CH1-0564
3914 EKSTROM ELMER J ● BEI-3848
3915 JOHNSON KENNETH
3916 HARRIS CHARLES L ●
HU3-2667
3919 BROWN HARVEY L ● HU3-1532
3920 BANKS FANNIE L MRS
3921 VACANT ●
--MYRTLE AV INTERSECTS
---(NOT OPEN BET MYRTLE AV
--AND & BLK WEST OF CHELSEA ---CHELSEA AV INTERSECTS
4809 HANBY RALPH • 4816 CORNSHUCKER BILL 241-7074
4816 ASINEY ROY A • CHI-9593
4832 LIGGETT E D • CHI-8980
4834 MC CLINTICK ORA 0 • BEI-1848
4842 BISHOP FREDK S JR • CHI-5713
---POPLAR AV INTERSECTS
4848 GRAHAM JOE S •

6500 NO RETURN 6501 O'DELL WM V • BE1-665 6503 ALTIS GERALD M • HU3-9405 6507 FRIEDLY LEWIS W • HU3-4445

6508 WILLIS RAY E • CH1-8062 6511 OLIVER CHARLES G CH1-2423 6517 MAYS WM J • HU3-3733 6518 JANES FRED J • BE1-7048 \_\_\_\_\_ 115 19TH AV E (NORTH KANSAS CITY)-FROM 1900 SWIFT EAST TO RIPLEY \_\_\_\_\_ 19TH AV W (NORTH KANSAS CITY)-FROM 1900 BURLINGTON WEST ---ZIP CODE 64116 30 FLOUR MILLS OF AMERICA INC 8A1-2009 110 VACANT, ---CBEGRR CROSSES 38 19TH ST E -FROM 1900 MAIN EAST ---ZIP CODE 64108
7 AMERICAN HOUSE & WINDOW CLEANING CO SIDE INT 114 VACANT 116 VACANT ---GRAND AV INTERSECTS ---MC GEE ST TRFWY INTERSECTS --- OAK INTERSECTS ---LOCUST ST INTERSECTS
511 DUNN CHAPLES MACHINERY INC
CONSTN EQUIP VIL2-8200
515 TRUCKER'S INN RESTR
HA1-9763
525 KANSAS CITY EAGLE BOTTLING
CO PARKING LOT
---CHERRY ST INTERSECTS
619 COHEN I J & CO INC STEEL
HA1-2160 1
---HOLMES INTERSECTS
704 MARTIN MIDWEST BOILER & WELDING CO GRI-0543
706 JOHNSON TOOL & SUPPLY CO STORE ROOM
707 KANSAS CITY PIPE & STEEL (DIV OF I J COHEN & CO) STEEL PRODUCTS DLRS HAI-2160
708 JOHNSON TOOL & SUPPLY CO DIE MKRS EQUIP VI2-3734
714 VACANT (714-16)
714% CARTER JAMES
716% VACANT
718 COSTELLO BAR & GRILL GRI-9158
718% LEE GERTRUDE GRI-3316
720% RILEY ROOSEVELT
---CHARLOTTE INTERSECTS
800 TERNSION ENVELOPE PARKING LOT
801 VACANT BOO TENSION ENVELOPE PARKING

LOT NO ENVELOPE PARKING

BOS BETTER FOODS WHOLESALE
GROCERY CO VI2-6850

B14 C & D AUTO SALVAGE CO AUTO
WRECKERS HAI-3802 CO AUTO
WRECKERS HAI-3802 CO AUTO
FENSION ENVELOPE BUILDING
FLOORS
1STFL VACANT
5THFL TENSION ENVELOPE
FOUNDATION GRI-3800
5THFL BEWES C CO INC REAL
9THFL VACANT
9THFL VACANT
9THFL VACANT
901 WACO SCAFFOLDING &
EQUIPMENT CO CONTR SUP
BAI-0747

904 GOODWILL INDUSTRIES STORE BAI-0747

904 GODDWILL INDUSTRIES STORE

906 BARCO OFFICE EQUIPMENT CO
WHSE GRI-5784

910 BARCO OFFICE EQUIPMENT CO
(STORE RM)

919 GLASCO ELECTRIC CO ELEC
EQUIPMENT STORE
---HARRISON INTERSECTS

1002 JAMAR-DLMEN ENGINEERING CO
SHI MIL WKS HAI-2853

1014 SHARP BROS CONTRACTING CO
SHI MIL WKS HAI-2853

1014 SHARP BROS CONTRACTING CO
SHAPP BROS CONTRACTING CO
(STORAGE)
---TROOST AV INTERSECTS 1114 BANKS LUCY
1116 BANKS RALPH
1118 VACANT
1120 GORDON WALTER • BA1-0525
1122 VACANT
1124 VACANT
---FOREST AV INTERSECTS
1212 MERCHANTS DELIVERY CO
PACKAGE DELIVERY BA1-4141
MERCHANTS CONTRACT
DELIVERIES INC DEL SERV
BA1-4141

--TRACY AV INTERSECTS

1311 VACANT
1315 REGUNDOD LILLIE MRS •
GR1-4578

1316 BELLANTI CONSTRUCTION CO
1317 VACANT
1319 VACANT
1319 VACANT
1319 VACANT
1402 AMALCO-UNITED STATES
WRECKING CO INC BLDG
WRECKING COINC BLDG
WRECKING
WRCCKING
WRECKING
WRCCKING
WRCCKIN 1721% VACANT

146

---WOODLAND AV INTERSECTS
1818 ATTUCKS SCHOOL HA1-8233
1901 VACANT
1905 RICHARDSON LLOYD •
1907 VACANT
1913 MANNING SCREW PRODUCTS CO
8E1-9379
1917 VACANT
2--EUCLID AV INTERSECTS
2007 WESTERN ENGINEERING 6
SUPPLY CO HU3-1939
WESCO SPIRAL PIPE MFG
2011 PAX DISTRIBUTING CO METAL
AWNINGS BEI-8877
2019 QUALITY ROOFING CO
DONGVAN R W CO MFR AGT
8E1-4400
2039 MITCHELL'S AUTO PARK NO 1
--BROOKLYN AV INTERSECTS
2200 MITCHELL'S PARKING
2208 MEK FANNIE L MRS •
CH1-1177
211 DAVIS WATERPROOFING CO
SAND BLASTING BE1-7104
2219 VACANT
2219 VACANT
2219 VACANT
2219 SACANT
2219 BARTLETT THOMAS E CH1-0188
2223 BARTLETT THOMAS E CH1-0188
2223 BARTLETT THOMAS E CH1-0188
2305 HARLEY WAYNE BAPTIST CHURCH
BEI-7468
2301 BROOKS PINK TRUCKER •
8E1-75468
2305 HARLEY WAYNE •
2307 WASHINGTON LUSTER •
2307 WASHINGTON LUSTER •
2307 PATTERSON HATTIE MRS •
2307 PATTERSON HATTIE MRS •
2309 YACANT
2309 PATTERSON HATTIE MRS •
2309 YACANT 2308 PATTERSON HATTIE MRS •
BEI-8973
2309 YEAGER EVA W MRS BEI-7993
2309% VACANT
2310 MOORE LEROY CHI-7589
SHELBY DINAH MRS HU3-4087
2311 JENKINS FRANCES MRS
403-4384
2311% STEVENSON RUTH MRS
2313 MITCHELL BUILDING MATERIAL
BEI-4526
---OLIVE ST INTERSCTS
--(NOT OPEN BET OLIVE AND
---AGNES AV) 269
3005 VACANT
3007 JONES JAMES
3009 WILLIAMS LEROY • HW3-3890
3013 MC KINNIS ROBT C •
HU3-8572
3015 EMERY FRANK BEI-2969
3017 HALL ETTA C MRS • HU3-0760
3019 VACANT
3029 GLEESE SPENCER R 241-9736
--WALROND AV INTERSECTS
3101 JACKSON MEMORIAL FREE WILL
BAPTIST CHURCH HU3-3726 BAPTIST CHURCH HU3-3726
3105 NG RETURN
3106 VACANT
3113 BUTLER BESSIE C MRS •
BEI-1978
3210 TURNER ALBERT • CH1-3108
3214 VACANT
3217 STOVALL GUY • CH1-4207 3218 MORROW ANNIBE MRS BE1-2175
3219 EVANS MATTHEW A • CH1-1544
3220 WILLIAMS PINKIE G MRS •
BE1-0235
3221 SAUNDERS OLA S MRS •
CH1-4583
---COLLEGE AV INTERSECTS

3301 ASHFORD P V • CH1-1927
3302 BLANKINSHIP WM C •
HU3-5235
3305 STEWART JAMES E BE1-5954
3311 HUPP BUDDIE L HU3-7236
3315 BENNETT CARRIE C MRS •
CH1-608
3317 VACANT
3319 DAVIS BESSIE • CH1-4674
3320 YEAGER SCHOOL BE1-4653
3323 VACANT
3325 WASHINGTON OZIE
3327 THOMPSON ANDREW • BE1-2431
3327 THOMPSON ANDREW • BE1-2431
3329 DUNN ERMAN L • CH1-3073
3331 ROY CLIFFIE MRS HU3-2640
3333 NELSON CHARLOTTE MRS
3333A NO RETURN
---INDIANA AV INTERSECTS ---ASKEW AV INTERSECTS
3601 SMALLS MELVIN • CH1-7950
3603 RICHARDSON JAMESETTA MRS •
3607 JACKSON ORVILLE E •
CH1-7967
3608 WORD INEZ B MRS
3612 MARTIN DELORES MRS •
BE1-7056
---MONROE AV INTERSECTS 192
3806 OWENS HELEN V MRS • 192
HU3-3126
3807 KEATH MARIE MRS • CH1-6275
3811 TRIGG ROBT L •
3812 BROWN STEVE •
3812 BROWN STEVE •
HU3-0956
3816 VACANT
3817 PAULY DELLA E MRS •
HU3-7318
3818 WILLIAMS ABR B • HU3-5397
3819 BRADFORD CHARLES J •
CH1-4933
3820 VACANT 3819 BRADITUTE CH1-4933 3820 VACANN 3821 WARTIN THOS F • CH1-7656 3821 WARTIN THOS F • CH1-7656 3822 SMITH ELIZ H MRS 241-5505 ---MERSINGTON AV INTERSECTS 3900 ALTHUF WALTER F • CH1-4714 3821 MARTIT TO THE SEAT OF THE STATE OF THE 4011 BLACKBURN WILLIE H JR • CHI-5540
4013 VACANT
4015 SEALS KATE MRS • 4017 ARMSTRONG JOHN D • BEI-2121
--NORTON AV INTERSECTS
4101 THOMPSON CHARLIE C • HU3-4665
4103 LOUIS HENRY • BEI-5628
4105 PARKS BEULAH B BEI-2970
4109 JONES RODSEVELT • 4111 HENNEPIN DIANA
4111% JEFFRIES ARISTEN • CHI-3534
--JACKSON AV INTERSECTS
4204 MUCKEY EMMA MRS • 4204 MUCKEY EMMA MRS • 4204 TUCKNESS WM V • BEI-3896
--SPRUCE AV INTERSECTS
4301 GROSS HURLEY D • BEI-1401
4303 DE SCHEPPER W • BEI-2046
4305 O'HARE LOIS MRS • 4305 O'HARE LOIS MRS • 4305 CHARE LOIS MRS • 4307 LUSK JAMES E • HU3-4413
--KENSINGTON AV INTERSECTS
4501 TALLY. WALTER
4505 VACANT
4507 PERROW HIRAM • HU3-4964
4509 VACANT
4510 ESHLEMAN ANNA MRS • HU3-4671
--ELMWOOD AV INTERSECTS ---LAWN AV INTERSECTS ---LISTER AV INTERSECTS 4810 EADS J C ● 241-5663 ---BRIGHTON AV INTERSECTS ---BRIGHTON AV INTERSECTS
---CHELSEA AV INTERSECTS
---POPLAR AV INTERSECTS
---BRIGHTON AV INTERSECTS
---(NOT OPEN BET BRIGHTON AND
---OAKLEY AV)
---OAKLEY AV INTERSECTS ---TOPPING AV INTERSECTS
---BENNINGTON AV INTERSECTS
---NEWTON AV INTERSECTS
---(NOT OPEN BET EWING AV
---AND SKILES AV)
---CAMBRIDGE AV INTERSECTS
---(NOT OPEN) ---SKILES AV INTERSECTS 35 19TH ST W -FROM 1900 MAIN WEST ---ZIP CODE 64108
6 VACANT
7 SPENCER PRINTING CO VI2-1961
8 CLEVENGER THOS M BARBER
GRI-9769
8 MONGOLD'S HAROLD A-AARON OFC
MACHINES SLS & SERV
HAL-6085 MACHINES SLS & SERV
HAI-6085
9 SOLBERG FRED M BARBER SUPPLY
VI2-330
10 LEE ELECTRIC MOTOR SERVICE
REPR HAI-5999
10% GILLESPIE EDW
11 VACANT ---BALTIMORE INTERSECTS
---SOUTHWEST BLVD BEGINS
103 NINETEENTH & BALTIMORE
BUILDING OFCS
COOL RITE ENGINEERING CO
REGER & REPRS BAI-2030





hone

342-0985

Expect

You

From

More

**STANDARD** 

And

You

Get It



#### P. W. HANICKE MFG. CO.

Orthopedic and Surgical Appliances Fracture Appliances

 Braces • Trusses

a Artificial Limbs · Foot Supports

• Elastic Hosiery

1009 McGee

Tel. VIctor 2-4750

# 1-7161

BONDING

SERVICE

HOUR

ui 609

# FIREPROOF WAREHOUSE CO. -you can't FORGET PLAZA 3-OI

118 Stromberg Time Corp time clocks
Δ BA 1-9693
120-22 United Film Exch film distr
Δ HA 1-1490-VI 2-8544
126-28 Vacant
130 Allied Artist Pictures Inc (br)
film distr Δ HA 1-2305 Oakley av intersects

218

Topping av intersects

5809 Jodoin Sylvio A ⊕ A C H 1-2916

5900 Moore Jacson L ⊕ A HU 3-2472

5902 Dopp Frank ⊕ A BE 1-8345

5903 Hudson Clarence C ⊕ A HU 3-26892

5904 Driskell Abner L ⊕

5996 Bennett Raynard W ⊕

A BE 1-6337

5907 Melton John R ⊕ A CH 1-0888

5909 Eagan Wm ⊕ A BE 1-8899

5911 Kilough Chas S ⊕ A HU 3-5595 buting Corp A GR 1-2109 Lowe's Inc film distra Lowe's Inc film distrs
221-23 Film Center Bidg
National Theatre Supply Co
Δ BA 1-0858
RCA S rvice Co Inc Δ HA 1-6953
Art Litheraft Co Inc
Δ HA 1-8325
S & S operating Co ofc
Δ HA 1-6364
E & S Theatre Enterprises Inc
(0fc) (ofc)
A Mobile Microwave Communications Δ GR 1-2508
Broadway intersects White av intersects (not open)
(Not open between White
and Fuller av)
Fuller av intersects
Bennington av intersects 400 Hogan Jas Δ BA 1-3207
Koppitz Maurice L
Δ BA 1-8219
402 Lahey John P Δ BA 1-2724
Riley Arth
404 Scott Chas E Δ VI 2-8635
404 Grechus Belva J Δ BA 1-8739
406 Pickering Frank E Δ BA 1-2136
Wingo Thos Δ HA 1-2670
Duff Arnold J Δ HA 1-1279
Sanders Herbert D
408 Reid Leona Mrs
Cominetti Adolph D Δ BA 1-4961
Munger Chester
409 Sprifte Alfred I 

6917 Szturo Barny ®
Winchester av intersects
av and Bristol av
216

(Not open between Winehester av and Bristol av Bristol av intersects Corrington av ends Crystal av intrsects (Not open between Crystal av intersects (Not open) Manchester av intersects Skiles av intrsects City Ilmits

18TH W—From 1800 Main west to Mercier (not open between 3/4 blk west of Summit and Madison av)

Mercier (not often between 3, 31 keyest of Summit and Madison av)

Baltimore av intersects

109 Kansas City Ticket Co prints

Δ HO 1-5199

110 Fremen Paper & Specialties

Δ BA 1-7736

Mercury Advertising Co (recording serv) Δ VI 2-8722

112 Merchants Brondeasting System

Δ VI 2-7944

G&R S's steel and plastic

Δ VI 2-7944

113 Ascher B F & Co pharmaculicals Δ BA 1-9634

Δ BA 1-9634

Missouri Uniform Cap Co Inc

mfrs Λ VI 2-4940

114 Melcher Bidg

Hollywood Serv-master Co hot

dog mach mfrs Δ HA 1-6856

L & L Popcorn Co confectioners

sups Λ HA 1-6856

Poppers Supply Co confectioners Supply Co confectioners sups Λ HA 1-6856

Buena-Vista Film Distribution

Co Inc Λ BA 1-6929

115 Missouri Theatre Supply Co br

Δ BA 1-3070

116 HOWCO Film Exchange

409 Sprifke Alfred I
410 Birch Jone
Jeffers Faye O lMrs
Δ GR 1-3144
Higginbotham John F
412 Herandez Bernardo @
Δ HA 1-3029
414 Arreguin Ramon M @
Δ BA 1-3799
416 Reyes John @ Δ GR 1-7591
422 Hernandez Guadalupe Mrs @
Δ HA 1-5799
500 Tankel's Groceries Δ GR 1-8874
504 Traffic View Apartments
504 Traffic View Apartments
505 Thirkles Jas E
101 Totten Richd P
103 High Ram
104 Smith Ram
105 Rumsey Forest A
106 Indgier Jerry L
107 Vocant
108 Vacant
109 Vacant Sprifke Alfred I Birch Ione

104 Smith Ray
105 Rumsey Forest Λ
106 Indgier Jerry J,
107 Vacant
108 Vacant
109 Kok Dale D
110 Hathorn Thos D Λ BA 1-5287
111 Whitten Fred E Λ BA 1-7285
112 Beck Killian F
114 Vacant
115 Dougan Robt W
116 Vacant
117-18 Jaramillo David
201 Simpson John D Λ HA 1-6215
202 Langenhorst Jas W
203 Norman Gerald A
204 Marsh Vernon G
205 Gregory Revel L Λ BA 1-8261
206 Trowbridge Donald E
207 Davis Wayne F
208 Harrison Wayne
209 Dickey Willard D Λ BA 1-1682
210 Stille Larry
211 Brotherton C Glenn
212 Thomas Chas R Λ BA 1-5231
214 Aguirre Jesse Λ BA 1-0771
215 Barrera Frank
216 Vacant
217 Vacant
217 Vacant
218 Obeen Hubert R Λ HA 1-7294
302 Snider Demnis
303 Crittenden Fred W
304 Wiggins Ronald J
305 Graham Jas R Λ BA 1-7896
306 Dragoo Jerry
307 Clark Ronald E
308 Vacant
310 Vacant
311 McKay Phillip D Λ HA 1-1879
312 Treaster Richd
314 Vacant
315 Vacant
315 Vacant
317 Schieber Loren W
505-11 Vincent Apts
505 Dilbeck Ernest H
Moody Ethan
507 McFarland Wm L Λ HA 1-6136
509 Spurgeon John W Λ GR 1-8249
511 Manbeck Glen H Λ HA 1-1247

511 Ware Chester L Pennsylvania av intersects 43

32 Levin Rosalie

Jefferson intersects

711 Seven Eleven Apartments
1 Davis Wm C Δ GR 1-8430
2 Vacant
3 Vacant
4 Vacant
5 Vacant
6 Woodward J L
7 Jaeger Cath
8 Smith Charlene
9 O'Neal Iva
10 Freedman Maude Δ HA 1-2504
11 Lawrence Neil
12 Vacant
13 Vacant
14 Vacant
15 Vacant
16 Vacant
17 Vacant
18 Vacant
19 Vacant
19 Vacant
19 Vacant
10 Freedman Maude Δ HA 1-2504
11 Lawrence Neil
11 Vacant
12 Vacant
13 Vacant
14 Vacant
15 Vacant
16 Vacant
17 Vacant
17 Vacant
18 Vacant
18 Vacant
18 Vacant
18 Vacant
19 Vacant
19 Vacant
10 Vacant
10 Vacant
10 Vacant
11 Vacant
11 Vacant

14 Vacant
Street continued
715 Smith Alma Mrs A GR 1-7889
719 Gonzales Robt
721 Cabot Richd Club Clinic
A GR 1-0191
Summit intersects
93

(Not open between 3/4 blk west of Summit and Madison av) Madison av intersects Belleview av intersects West Pennway intersects Jarboe intersects

Conard Earl
Vacant
Rodriquez Edith
Vacant
Maherry Sara Mrs A BA 1-6063
Vacant
Lopez Guillermo
Vacant
Sanare L sweepen

Vacant
Vacant
Alaniz Jesse A
Vacant
Rodriquez Ernest
Cotton Sullivan C
Vacant
Vacant
Vacant
Vacant

1204 Deason Fred

Helly intersects Mercier intersects

192
18TH ST TERRACE E—From Opposite
1814 Cleveland av east to Brighton
av (not open between Myrtle av and
1/2 blk west of Chelsea av)

3800 Snow Thos I A BE 1-8872 3801 Reed Saml C ⑥ A CH 1-6143 rear Gerkin Alvin

3902 Harralson Hubert J @ Δ HU 3-1633
3903 Cooper John L @ Δ HU 3-1371
3904 Williams Annie M
3905 Throat Eug @ Δ BE 1-7367
3907 Drane Gus Δ HU 3-5494
3908 Ross Eug @ Δ BE 1-2982
3909 Adamson Robt L @ Δ CH 1-2699
3910 Williams Leon @ Δ BE 1-4981
3919 Williams Leon @ Δ BE 1-4981
3914 Ekstrom Elmer J @ Δ BE 1-3848
3915 Lankford Helen Mrs @ Δ HU 3-4555
3916 Harris Chas L @ Δ HU 3-5087
3919 Brown Harvey @
3920 Banks Kenneth L @
Δ HU 3-4275
3921 DeHart Lewis G @ Δ HU 3-2860
Myrtie av intersects
(Not open between Myrtie av
and ½ blk west of Chelsea av)
4809 Nixon David O

4809 Nixon David O Chelsea av intersects

4816 Allen John W ©
4816 Allen John W ©
4820 Stafford W ©
4832 Cruickshank Arth ©
A HU 3-0530
4842 Bishop Fredk S Ir ©
A CH 1-5713 Poplar av intersects
4848 Hyland Floyd C © A BE 1-1617
Brighton av intersects

19TH E—From 1900 Main east to City
limits (not open Between Olive and
Agnes av, between Brighton av and
Newton av and between Ewing av
and Skiles av)
7 Unit Service Exchange
Co clutch re-bldrs
Q GR 1-6329
15 Goldblatt Tool Co side eng
Walnut intersects
40

114 Vacant 116 Reed Jas F phys 118-20 White's Cafe A HA 1-9524 Grand av intersects 50

McGee St trfwy intersects

Oak intersects

Cherry intersects
619 Cohen I J & Co Inc new and used
steel A HA 1-2160

Holmes intersects

7141-2811 Edw A HA 1-3271
7161-2Larthridge J ®
718-20 Costello Bar & Grill
A GR 1-9158
7201-2Shelton Clara Mrs
Charlotte i 800-12 K C Power & Light Coparking lot Charlotte intersects

PERRING NO.

801-09 Vacant.
814 C & D Auto Salvage Co auto
repr A H 1-3802
819 Southwest Warehouse Bidg
1st fl Southwest Fountain Grill
A HA 1-8905
PS Sta No 39

PS Sta No 59
2d-3d fls Vacant
4th 5th 6th fls Tension Envelope
Corp Δ HA 1-0092
5th fl Bewes C Irc real est
Δ HA 1-0092
5th fl Britley Mach Co Δ HA 1-0092
Walbert Machine Co
What Vacant
Campbell interse

Campbell intersects

Campbell intersects

900 Vacant
901 Air Filter Sales & Service Co
Inc ventilation equip
\( \Lambda \) VI 2-2850

902 Vacant
904 Hanks Stanley Painting Corp whse
905-08 Barco Office Equip whse
910-12 Reliance Paper Co
\( \Lambda \) GR 1-8338

916 Wiedenmann W C & Sons whse
916-25 mith Luther \( \Lambda \) R-1.6208

918 Wiedenmann W C & Son Inc
hole print room
918-25 mith Luther \( \Lambda \) R-1.6208

918 Wiedenmann W C & Son Inc
hole print room
918-25 mith Luther \( \Lambda \) R-1.6208

918 Wiedenmann W C & Son Inc
hole print room
918-25 Moltoley Erra L Mrs \( \Lambda \) GR 1-6974

919 Glasco Elec Co elec equip
\( \Lambda \) Harrison intersects

# MACK'S EMPLOYMENT SERVICE

CAFE HELP—CAR WASHERS—PORTERS—DOMESTIC HELP OF ALL KINDS

2909 PROSPECT AVE.

BONDED AND LICENSED

TEL. WA 3-6300

PRACTICAL AND THOROUGH
COURSES IN
Gregg Shorthand. Touch
Typewriting, Houble Entry
Bookkeeping, Higher Acr, Public Speaking, Advertising.
PHONE VICTOR 1348 Salesmanship, Business Commercial Art

# **Oldsmobile**

Oldsmobile Sales and Service

Kansas City Motor Co. 1626 McGee PHONE **HARRISON** 2277

Fine Used Cars



# THE MINNESOTA MUTUAL LIFE INSURANCE COMPANY AGENCY STAFF L. RUSSELL MCKEE J. E. LYNN ORGANIZED IN 1880 O. K. FEARING ORGANIZED IN 1880 O. K. FEARING ORGANIZED IN 1880

AGENCY STAFF

L. RUSSELL MCKEE J. E. LYNN
Joplin, Missouri Kansas City, Missouri

A. H. FEARING
Luwrence, Kansas Kansas City, Missouri O. K. FEARING Kansas City, Missouri Kansas City, Mo.

224 BOARD OF TRADE BUILDING Tel. HArrison 3858 O. K. FEARING. A. P. ALLEN,

18TH W—Contd 113∆Metro Premium Co adv agcy 115ΔIndependent Theatre Sup-

ply Co
Atlantic Pictures
116ΔPostal Teleg-Cable Co (br)
118ΔFilm Club The restr
126 Vacant
128 Vacant
130ΔMonogram Film Distrib-

utors Inc

ACentral Theatre Equipment
Co

Wyandotte intersects

213-15 Commonwealth Midwest Bldg 213ACommonwealth Amuse-

ment Corp
ARCA Mfg Co sound equip
215\( \text{ARepublic Pictures Midwest} \)
Film Distbrs
217\( \text{Amidwest Advertising Services} \)

AK C Theatre Advertisers
219\(\Delta\) Columbia Pictures Corp
220\(\Delta\) Metro-Goldwyn-Mayer Distributing Corp
221-23 Film Center Bldg
\(\Delta\) National Theatre Supply

Co

AUnited Artists Corp

AGrand Natl Pictures Inc

AAmerican Desk Mfg Co

AKans-Mo Theatre Assn

Central intersects

319 U S PO Employees Garage

Broadway intersects

Broadway interset
400 Marlett Nellie Mrs
Pickett Frank
402 VanBibber Kenneth
Stites Fred C
404 Ballow Benj A
Cowell Donald H
406 Hink Maggie G Mrs
Roddy Luke J
408 Mitchell Maude M Mrs
Enochs Hartley B
410 Gehring Lula M Mrs
Stewart Lawrence H
412 McKenzie Floyd H
412½ Bernard Jas T
414 Taylor Delia A Mrs
bsmt Vacant
416 Agnodgrass Cecil C

114 Taylor Delia A Mrs bsmt Vacant 4162Snodgrass Cecil C AGregory Hazel D Mrs 422 Gardner Arth V AAnderson Thos Ramsey Donald S

Washington intersects

500\Delta Eyssell Court Market 501-09 Vincent Apts 501 Well Jos 504\Delta Eysselt Court Apts

504AEysseli Court Apts
Apartments:

1 Gibson Harry C
2 Donaldson Earl
4 Vacant
6 Hargraves Gilbert
7 Waight Roy
8 Cook Avery
9 Gee Leo F
Gee Rose A Mrs mgr
10 Leppert Geo E
11 Blalack Zona Mrs
12 Gregg Alvin J
14 Armon Emory L
15 Kissinger W A
16 Jones Wm
18 Morris John
19 Robinson Harold

15 Kissinger W A
16 Jones Wm
18 Morris John
19 Robinson Harold
20 Lamb Harold
21 Champion Jos
22 Finch Boyd
24 Maupin Jack
26 Gilham Chas
27 Bass Albert E
28 Davis J Wesley
30 Vacant
31 Jackson Fern Mrs
32 Helmquist Kay
33 Coghlin Thos F
34 Carey Hal
35 Birkes Geo W
36 Vacant
37 Smith Wm O
38 Dalley Thos W
40 Shaw Wm R
41 Blattler Paul
42 Hutchinson Benj
44 Martin Robt F
47 Vacant
48 Cornehl Henry
50 Blackburn Albert J
51 Robinson Harry J
52 Taylor Frank
53 Tometie Chas
54 Salmon John L
55 Beck Bessie Mrs
56 Weddle Naomi
57 Steele Saml H
58 Phelps Arlie
60 Pine Nola Mrs
treet continued
505 Cannon Chas F

Street continued Street continued
505 Cannon Chas F
Cannon Naomi M Mrs mgr
Hopkins Laura B Mrs
507 Lowder Nadine Mrs
Whitworth Archie D
McKee John R
509 Jackson Beatrice
Chappell Theo E
Arnold Bovard
510 Sutton Danl L

511 Schriefer Louis G Carter Mollie Mrs Smith L R Pennsylvania intersects 614-26 Bartlow Court Apts

Smith L R
Pennsylvania intersects
614-26 Bartlow Court Apts
Apartments:
1\Delta\slambda\text{Slavens} Elmer H
2\Delta\knight Clarence R
3 York John J
4\Delta\dama\text{Adams} Jesse J
5 Gammet Clarence A
6 Strom Roy L
7 Graham Granville H
8\Delta\text{Bair} Pauline
9 Henderson M T
10 Dodson Chas M
11 Bruce Deo L
12 Brock Bert
13 Gann D Elbert
14 Deeter Harry J
15 Richardson Ernest
16 Connelly Wm J
17 Tibbetts Thos A
18 Hayward Wm C
19-20\Delta\text{Bartlow} Jas H
Bartlow Lelia Mrs mgr
21\Delta\text{Raechele Geo M}
22\Delta\text{Robinson Clifford H}
23 Masevero John
24 Doyle John
25 Klebenston Roy D janitor
26 Quigley Jos
27 Considine John F
28 Vacant
29 McCorkendale Milton
30 Craig Geo W
31 McCorkendale Milton
32\Delta\text{Madsen Louis}
bsmt Vacant

1 Roberts Lewis E @ mgr

1 Roberts Lewis E @ mgr

Apartments:

1 Roberts Lewis E @ mgr
2 Vacant
3 Vacant
Companial Dora Mrs Campbell Dora Mrs Hamlett Claude

Hamlett Claude
Vacant
Masters Ted E
Shuitz Edw S
Spuehler Harry C
Vacant

sphenier Harry C
10 Vacant
11 Belt Preston
12 Saunders T Gordon
13 Vacant
Street continued
715 A Minor Leonard L
719 A McLaughlin Vena Mrs
721 A West Side Health Center
A Cabot Richd Club
Summit intersects
811 Sonnenberg Jennie Mrs
813 A Henderson Frank E
Madison av intersects
910 Gibson Raymond
Belleview av intersects

910 Gibson Raymond

Belleview av intersects

Jarboe Intersects

1110 Sevedge Wm I

1110 ½ AHines Chas J

1111 Young Paul
Beadles Harvey L

1112 Connelly Sarah E

1112½ Hodges Harry H

1114 Vacant

1116 Vacant

1118 Paynter John S

Holly intersects

1204 Shepherd Claude M @ 1208 Vacant

Mercier intersects

Mercier intersects

18TH ST TER E—From Cleveland av east to Myrtle av (Formerly Hammond Pl), and from Chelsea av east to Brighton av (Formerly Montrose av) I south of E 18th 3800∆Snow Thos I

Thomas Hollis S phys Fielding Geo B
3801 Kennedy Jacob N
3802 Cooper Willis A
3803 Stewart Clifford E
3804 Vacant
3805 Shanabarger Chas E
3806 Van Gorkon John
3807 Mingauw Gus
3808 Gaston Harry E
3809 McHone Bernard E
3810 Ahall Wm E
3811 Eisele Clifford E
3812∆Adams Louis P ⊚
3813 Taggart Orville B
3814 Wilmore Allen B ⊚
3815 Vacant
3902 Harris Eustace J
Harris J Edw
3903∆Herrick Wm O ⊚
3904∆Workizer Chas J ⊚
3905 Walker Robt D
3908 James Claude
3909△McNicol May Mrs ⊚
3910 Vacant
3911∆Mills Piercie

3909AMcNicol May Mrs (
3910 Vacant
3911AMills Piercle
3914ABuck Clement C (
3915 Vacant
3916ARyle Corle E (
3919AJackson John A (
3920 Cheatham Fay H
3921 DeHart Lewis G (

Myrtle av intersects Lister av intersects 4809 Nixon Orville F @

4816 Beamon Emily Mrs
4818 Williams Edw @
4820 Metzler Louis H @
4832 Stewart Wm L @
4842 Weiland Arth H
4848 Russum Jos E
Chelsea av Intersects
Poplar av intersects
Brighton av intersects

18TH AV (NKC) — From 1800
Burlington east to Swift av
150 ABernie's Garage
ASundahl Sheet Metal Shop
154 Sundahl Clarence
200 ANorth Town Feed Co

19TH E — From 1901 Main east to Topping av Main intersects 4 Robertson Vernon D restr 6 Payne Cecil S barber 7-9\(\Delta\)Automotive The auto

ANational Pumps Corp
AForeman W D Co axles
ASteelcote
paints

Walnut intersects
114 Chemical Specialties Co

polish 116\( \text{Postal Teleg-Cable Co br} \) 120 Rebori John restr 122 Vacant

120 Vacant
121 Stephens Presley B barber
Grand av intersects
214\( \text{Detter Piston Ring & Service Co} \)
McGee intersects
315-21\( \text{Denne Eagle Salvage & Parts Co} \)
Oak intersects

409 Vacant Locust intersects

511-13\Data Tobias Machine Works
523 Vacant

Cherry intersects 619∆Shaw J Coal & Material

619\( \Delta \) Shaw J Coal & Material Co

Co

Holmes to Cherry Holmes
Square Park
Holmes intersects

701 Martin Oil Co fill sta
707-09\( \Delta \) Dean Coal Co

708\( \Delta \) Campbell M L Co paint
mfrs
\[ \Delta \) Adams & Elting Co paint
mfrs
\[ \Delta \) Cown Spray Gun Co
\[ \Delta \) Bradshaw-Prager Co
shellac mfrs

ABradshaw-Prager Co shellac mfrs 710 Glenn John E 714 Slaughter Albert 716 Brown Helen Mrs AJohnson David 718 Nelson Gertrude Mrs 720 Burney David 722∆Casanova Cafe

Charlotte intersects 800 Vacant 801-09△K C Power & Light Co trans dept 802\( \Delta\) Missouri & Kansas Coal Co Sears Roebuck & Co fuel

Sears Roebuck & Co Added
dept
814-34\Delta Ingersoll Corp auto
accessories
819 Southwest Warehouse
Bldg
1st fl\Delta Southwest Warehouse
(dept of K C P & L Co)
Witschner Sadie L Mrs
olgars cigars AInnis Speiden & Co

AInnis Speiden & Co
fumigants
P O Sta No 39
Edmonson Robt B notary
public
AArco Co The paints
2d, 3d and 4th firs K C Power
& Light Co
4th flΔReliance Jobbers Inc

tires

AMerco-Nordstrom Valve Co Pittsburgh Equitable Meter

Co whse ABabson Bros Co dairy

equip 5th fl\Derkowitz Envelope Co 5th flΔBerkowitz Envelope Co
Baltimore Paper Co
Bewes C Inc real est
Berkit Corp auto Indry
oprs office
6th flΔGeneral Electric Co whse
service dept and refrigeration dept
7th and 8th flrs M B A Rifle &
Gun Club
9th flΔNatl Carbon Co Inc
ΔK C Power & Light Co
service dept
Street continued

Campbell intersects 900∆Shores Arch M restr

900ΔShores Arch M restr 902 Vacant 902 VaCSmith Emily Mrs 904ΔDeady Chemical Co ΔSodium Sales Co water treating chemicals 906-08 Vacant

910 \( \Delta \) Vogl Tool Co
916 \( \Delta \) Anderson-Near Iron Works
916 \( \Delta \) Reese Aline Mrs
917 \( \Delta \) Evers Works
917 \( \Delta \) Evers Works
Harrison intersects
1002 Bennett Edw H Rev
StGeorge's Holy Catholic
Church
1002 \( \Delta \) Russell Wm
1007 \( \Delta \) Curry Geo R Rev
1014 Schaffer Theobalt blksmith
1015 Smith Eldridge
1017 Mackin Perry
1020 Shelton Elmer C auto repr
1023 Vacant
1023 \( \Delta \) Vacant
1023 \( \Delta \) Vacant
1024 \( \Delta \) Arcade Hotel
Arnold Howard
1025 Vacant
1026 Vacant
1100 StMary's Baptist Church
(col)
1101-07 \( \Delta \) Class

1100 StMary's Baptist Church
(col)
1101-07\(\Delta\)Central Mirror & Glass
Works
1104 Spann Virginia Mrs restr
1104\(\frac{1}{2}\) Spann Virginia Mrs
1106 Vacant
1106\(\frac{1}{2}\) Walker Jack
1107\(\frac{1}{2}\) Bridges Bertha furn

1106 Vacant
1106 Walker Jack
1107 Bridges Bertha furn
1108 Thomas Elnora Mrs
1110 Thomas Elnora Mrs
1111 Vacant
1114 Cook Alice Mrs
1115 Vacant
1115 Vacant
1116 APleasure Mary Mrs
1118 Rainwater Lillian Mrs
1120 Rogers Ida
1122 Roper Susie Mrs
1124 Hudson Mary Mrs
1126 Vacant
1128 Fleming Jos
1128 Fleming Jos
1128 Fleming Jos
11219 Britton Andrew
1212 Britton Andrew
1212 Britton Andrew
1214 Hale Mack
1219 ARiverside Coal Co
Anderson David H
Toracy av Intersects
1216 Coleman Earl
1310 Welch-Sandler Cement Co
Gate City Trucking Co
Awelch-Sandler Sand Co
1311 Awelch-Sandler Sand Co
1315 Coleman Earl
1317 Wesley Kath
Moore Mamie
1319 Smith Fred
Greer Willis
1400Acme Can Co
1408 Harvey Minnie Mrs
Raybon Louise drsmkr
Daniel Pearl Mrs 2d hd clo
1409-11 AGrove Iron & Metal Co
1409-11 AGrove Iron & Metal Co
1410 Hubbard Stella Mrs minr
and dresses
1412 Thomas Wm
Eagle Georgia Mrs
Grove Intersects
1414AK C Exchange Co bottles
International Spiritual
Church of Christ (e)
1429-31 Vacant
1431a Perry LeRoy
1431b Vacant
1433 APaseo Tire & Supply Co
1433a Parks John
14330 Vacant
Paseo intersects
1501A Paseo Branch YWCA (col)

Paseo intersects
1501ΔPaseo Branch YWCA (col)
1510-12ΔNineteenth Street.
Garage
1514 Vacant
1516 Ida Mae Print Shop
Lemmons Robt W
1518 Allen A Perry
1520-22ΔKentucky Barbecue
Wine intersects
1600ΔPorters Social Club
1602ΔEuthola Beauty Shoppe
1604 Sojourner John M printer
1606 Williams Morris
1606 Williams Morris
1607 Gray Lillian
Gienn Miles
1608 Barnett John
1608½ Wintield Mamie Mrs
1608 Barnett John
1608¼ Wintield Mamie Mrs
1609 Johnson Geo
1610 Sanders Chas
Perkins Jas
1610½ Jackson Tunsil
McCoy John E
1613-16ΔWilson Jas W gro
1613a Murrell Wiley
1615a Johnson Martha Mrs
1617 Vacant
1619 Williams Sarah Mrs
1627 Perry Henry barbecue
Highland av intersects
1701ΔWalls John

Highland av intersects
1701 \( \Delta \) Walls John
Cannon Herschel
Hinton Carl
1705 Centennial Cleaners
White Glenn D
1705 \( \Delta \) Mason Mattle
1706 Vacant
1707 Colum Lulu Mrs confr

# **Loose Leaf Binders** 面

# Business Men's

LIFE-ACCIDENT-HEALTH GROUP ALL-WAYS INSURANCE



# Assurance Co.

B. M. A. Building Tel. MAin 7323

| 18TH W-Contd                | 418 Vacant                 |
|-----------------------------|----------------------------|
| 719 Stanford Laura B Mrs    | Locust intersec            |
| 721 West Side Health Center | 511-13 Tobias Machine Worl |
| Cabot Richd Club            | 523-25 Myer's Auto Wreckin |
| Summit intersects           | Co Charry intersec         |
|                             |                            |

|      | Summit intersects                          |
|------|--|
|      | Sonnenberg Peter                           |
| 8.13 | Henderson Frank E<br>Madison av intersects |
|      |  |
|      | Ramsey John L                              |
|      | Braden Louis                               |
| 909  | Wood Hazel Mrs                             |

| 910  | Gibson Rayme | ond          |
|------|--------------|--------------|
| 911  | House Geo W  |              |
|      | Belleview a  | v intersects |
|      | Jarbo        | e intersects |
| 1110 | Vacant       |              |

| 1110 vacant            |   |
|------------------------|---|
| 1110½ Williams Chester | L |
| 1111 Dykes Jas A       |   |
| May Frank              |   |
| 1112 Jones John A      |   |
| Connelly Wm J          |   |
| 44404/ 77              |   |

1112½ Vacar 1114 Vacant 1116 Vacant 1118 Vacant

Fidelity

Holly intersects
1204 Shepherd Claude
1208 Morgan Benj F
Mercier intersects

18TH ST TER E—From Cleve-land av east to Myrtle av (Formerly Hammond Pl),

(Formerly Hammonu A), and from Chelsea av east to Brighton av (Formerly Montrose av), 1 south of E

Montrose av), 1 south of
18th
3800 Snow Thos I pntr
3801 Buck Ellis
3802 Hicks Jas I @
3802 Stewart Clifford E
3804 Thomas Arth O @
3805 Cummins Wilfred M
3806 Shanabarger Chas E
3807 Figge Felix
3808 Gaston Harry E
3809 Biddle Loretta C Mrs
3810 Hall Wm E
3811 Baker Mildred Mrs
3812 Adams Louis P @
3813 Vacant
3814 Bilmore Allen B

3815 Vacant 3815 Vacant Mersington av intersects 3902 Wright Alf 3903 Herrick Wm O © 3904 Kistler Nathan ©

3903 Herrick Wm O ©
3904 Kistler Nathan ©
3905 Barlac Rudolph
3907 Shields Rollin R
3908 Reynolds Franklin E ©
3908 McNicol May Mrs ©
3910 Oakey Thos M © pntr
3911 Vacant
3914 Buck Clement C ©
3915 Vacant
3916 Ryle Corle E ©
3919 Jackson John A ©
3920 Rountree Aaron D
3921 DeHart Wm H
Myrtle av intersects
Lister av intersects
4809 Barron Rose C Mrs
4816 Beemon Franklin R ©
4818 Williams Edw ©
4826 Runyon Eli ©
4826 Vacant
4832 Stewart Wm L ©
4824 Welland Arth H
4848 Green Arth F
Chelsea av intersects
Poplar av intersects
Brighton av intersects
19TH E—From 1901 Main east

19TH E—From 1901 Main east to Topping av Main intersects 4 Taylor M L lunch 6 Hartman Van H barber 7-9 Automotive Warehous-ing Corp.

ing Corp
Walnut intersects
114 Barfnet Henry E mfrs agt 116 Postal Teleg-Cable Co

(br) 120 Rebori John restr 122 Vacant

124 Stephens Presley B barber Grand av intersects

214 Vacant 216 Vacant McGee intersects
315 Bratt Jacob auto wrecker
317 Vacant
321 Lone Eagle Auto Wrecking Co

Cherry intersects
619 Schermes Fuel Service Co
Holmes intersects
Holmes to Cherry Holmes
Square Park
707-09 Kinney-Katzmaier
Coal Co
708 Campbell M L Co furn
finshrs
710 Whitmire Madison
714 Nelson Gertrude Mrs
716 Green Ida Mrs
718 White Pearl Mrs
720 Long Clarence L
720A Vacant
722 Vacant

720 A Vacant 722 Vacant Charlotte intersects 800 Vacant 801-11 K C Power & Light Co

801-11 K C Power & Light Co-garage 802 Vacant 814 Vacant Campbell intersects 819 Southwest Warehouse

819 Southwest Warehouse
Bidg
Southwest Warehouse
1st fl Witschner L L cigars
Edmonson Robt B
notary
Innis Seiden & Co
P O Sta No 39
Hersey Mfg Co whse
2d, 3d and 4th firs K C Power
& Light Co stores dept
5th fl Berkowitz Envelope Co
Baitimore Paper Co
Bewes C Inc
6th fl General Electric Co
whse

6th fl General Electric Co whse 7th fl Vacant 8th fl Merco-Nordstrom Valve Co whse Pittsburgh Equitable Meter Co whse 9th fl Natl Carbon Co Wilson Chas H mfrs agt Street continued Campbell intersects

Wilson Chas H mfrs agt
Street continued
Campbell intersects
900 Miller Paula A Mrs restr
900 ½ Hays Dorothy
902 Vacant
902½ Cole Frank
904 Deady Chemical Co
906-08 Crook Paper Box Co
910 Vogl Tool Co
916 Anderson-Near Iron
Works
916½ Reese Aline Mrs
917 Eureka Petroleum Co
918 Peters Wm C restr
Harrison intersects
1002 Foley Geo E plmbr
1002½ Brown Frank
1007 Curry G B Rev
1014 Schaffer Theobalt blk

smith 1015 Vacant 1017 Oliver Jas

1017 Oliver Jas 1019-21 Vacant 1020 Vacant 1023 Frick Leo P boxes 1023½ Woods Ruth Mrs 1024 Arcade Hotel Roemer E L cabt wks

1025 Vacant

Troost av intersects
1100 True Vine Baptist Church
1101-05 Central Mirror & Glass
Works
1104 Booker John H restr
11041½ Love Virginia Mrs
1106 Ruckman Alex
11061½ Moore Marion
1107 Vacant
11071½ Turner Wm R
1108 Childers Jesse H
1109-11 K C Art Glass Wks
1110 Williams Armatha Mrs
1110 Williams Armatha Mrs
1113 Stricker Wm inventor
1114 Buchanan Della Mrs
1115 Vacant
1116 Pelesure Mary Mrs

1214 Hale Mack
1216 Perty Katie Mrs
1219 Riverside Coal Co
1222 Scott Wm
1224 Douglas Edw tinshop
Tracy av intersects
ne cor Tracy Lincoln High
School
1301 McClelland Hosea
1311 Welch-Sandler Cement
Co
1315 Dolton Ernest

1315 Dolton Ernest 1315 Dolton Ernest
Lee Juanita
McDaniel Jane Mrs
Wiggins Forney
1317 Forter Sylvester
1319 Mitchell Samantha Mrs
Jermany Jesse
Greer Willis
Royal Chas
Lydia av intersects
1400 Kitchen & Robinson auto
reprs

reprs 1402 Newman Edw D 1408 Smith Geo H 1409-11 Agron Kessel junk 1410 Wallace Ophelia Mrs

restr 1412 Evans Line Mrs Whisiter Susie Mrs 1413 Vacant

Grove intersects 1414-18 K C Exchange Co bottle exch

bottle exch
1426 Vacant
1427-31 Vacant
1431A McBain Jack
1431B Jones Vica Mrs
1433 Paseo Tire & Supply Co
1433A Brooks Ruth Mrs
1433B Thomas Luvenia Mrs
Paseo intersects
1500 Hayter Lettie Mrs
1501-03 Paseo Branch Y W C A

1501-03 Paseo Branen i W C (cd) 1502 Dillard Sallie Mrs 1508 Murphy Saml 1508 Dimery Emanuel 1510 19th St Garage McGill Cecil radio repr 1514 Vacant

1514 Vacant 1516 Bethlehem Baptist Church 1518 Allen Anna G beauty

shop 1520-22 Vacant

Vine intersects

1600 West Appleton & Jones
undtkrs

1602 Jackson Gwendolyn
beauty shop

1604 Sojourner J M printer

1606 Thomas Marguerite Mrs
Ross Lee

1606 Thomas Marguerite Mr.
Ross Lee
Williams Chas W
1607 Williams Thos
Patterson Saml
Glenn Miles
1608 Bradley Martha Mrs
Bryant Bessie Mrs
1609 Thompson Marion Mrs
Burnett Alma Mrs
1610 Simpson Jas M
Harris Mattie Mrs
1612 Lippman Louis gro
1613 Snell Ketchum E Indry
aggy

1613 Snell Ketchum E Indry
agcy
1613A Johnson Geo
1614 Chism Thos G
1615 Wilson Jas
1615A Johnson Martha Mrs
1616 Hall Elmer
1617 Vacant
1618 Staton Earl
1619 Wilson John used clo
1620 Carreathers Elijah
1627 Perry Henry barbecue

Hiehland av intersec

Main intersects
L lunch
Van H barber
ve Warehousalnut intersects
enry E mfrs
eg-Cable Co
In restr

resley B barber
ind av intersects
li122 Williams Cecil
li22 Williams Cecil
li24 Jirner Arth
li263 Carreathers Elijan
1063 Carreathers
Highland av intersects
1107 Wacant
1107 Vacant
1107 Vacant
1108 Childers Jesse H
1109-11 K C Art Glass Wks
1110 Williams Armatha Mrs
1113 Stricker Wm inventor
1114 Buchanan Della Mrs
1115 Vacant
1116 Pleasure Mary Mrs
1118 Rainwater Leon R
1120 Vacant
1122 Williams Cecil
1124 Jirner Arth
1126 Vacant
1126 Vacant
1126 Vacant
1128 Fleming Jos
1130 Vacant
1118 Landon Rose Mrs
1715 Vacant
1716 Vacant
1717 Logan Addie Mrs cosmetics
1717 Logan Addie Mrs cosmetics
1718 Reinhart Chas W clnr
Wilson Norma L Mrs
1721 Briscoe Jasper W gro

### 110-12 Famous Players Lasky Corp 111 Standard Film Co 111 Western Union Tel Co 111 Western Union Tel Co 111 Western Union Tel Co 111 U S Army Motion Picture Service 111 KC Film Board of Trade 111 Exhibitors Film Delivery & Service Co 113 Exhibitors Poster Exchange 115 Wm Flynn cigars 115 Enterprice Distributing Corp 116 Postal Tel Co breh 120 Motion Picture Theater Owners of K C Mo 122-24 Wm Flynn restr 128 Motion Picture Theater Owners of Kanass Inc 130-32 A H Blank Film Enterprises 130-32 Midwest Educational Film Exchange \* WYANDOTTE 213 Channey P Storm 213B Joseph A Blau 215A Clarence A Tracy 215B Geo W Taylor 217 Dani Cheesman 217 Allie Whitehead 219 Harry Kennett 221 Ellis Mount 224 Oda Shepard 225 Andy G Warren \* CENTRAL BROADWAY 400 Wiley W Bennett 400 David Woodward 402 Clinton C Byrn 404 Joseph E Huntington 406 Chas A Hendricks 406 Chas A Hendricks 406 Sam Blankenship 407 Frank Chilton 410 Margaret Hackleman 410 Anthony Weber 411 Lloyd M Keon 412 Lloyd M Keon 413 Llows Chenoweth chiropractor 414 Clyde C Lynn 416 Willis F Darr 416 Geo E Doty 417 Homer H Hughes 419 Lowise Chenoweth chiropractor 414 Clyde C Lynn 416 Willis F Darr 417 Homer H Hughes 419 Lowise Chenoweth chiropractor 414 Clyde C Lynn 416 Willis F Darr 417 Homer H Hughes 419 Lowise Chenoweth chiropractor 414 Clyde C Lynn 415 Geo E Doty 416 Wilfred C Gibbs 417 Don Kerst 420 John M Hatten 504 Eyssell Court Apts 505 Margaret V Turner 505 Wilfred C Gibbs 507 Archie D Whitworth 508 A J Brown 509 Danl M Westfall 510 Joseph Esslinger 510 Laura A Smith 511 Andrew O Hamm \* PENNSYLVANIA 602 Minnie Ryan 602 Thos Clarkin 7 Don Kerst 7 Don Kerst 7 Don Kerst 7 Don Kerst 7 Don Clarkin 7 Do 18TH EAST-CONT'D Vernon C Johnston Danl Finney Martha C Marcus Nathan C Carter Chas Wilson MERCIER 1204 3912 Christian J Crumm 3913 Erastus Scheilabe;ger 3919 Julia J Goremer 3921 Emmett P Kegin \* MYRTLE 1208 $\frac{1208}{1208}$ MYRTLE 4000 Frank Ginsberg grocer 4000½ R A Abbott clur 4002 Jake Brenner 4004 James R Harris 4008 Eno. h Pickett 4010 Willis E Martin 4012 Elmer Selby 4014 Ernest C Skuse NORTON 4138 Gus Sears restr JACKSON SPRUCE 19TH (EAST) From 1901 Main e to City Limits \* MAIN 4 Mark L Taylor lunch 6 Martin Hartman barber 7 Southwest Electric Supply Co 9 Valley Electric Co 14 Gateway Station Post Office \* WALNUT \* John Petropulos restr y Valley Electric Co 14 Gateway Station Post Office WALNUT 114 John Fetropulos restr 116 David Marzel taflor 120 John Rebori restr 121 Joseph E Starla restr GRAND AV 204-206 Otto Schulz grocer 208 Wm G Lantelhie auto repr 214 Postal Tel-Cable Co McGEE 212 John A Garrick 214 Jacobs Iron & Metal Co 215 Colenan Coll & Feed Co 317 John A Garrick 216 John A Garrick 217 John Coleman tires OAK 401 Edgar Buckingham soft drinks 401 Julia Banks 405 St Luke's Zion Church 407 Louis Webb 409 Benj Washington LOCUST 510 Wm Summers 511-13 W O Phillips 514 Wm Webs 525 W M Underwood garage \* CHERRY \* HOLMES 500 Wm Underwood garage \* CHERRY \* HOLMES 501 Wm Webb 502 Wm Underwood garage \* CHERRY \* HOLMES 503 Sw cor Holmes Schermes Fuel Service Co 504 Wm Bobien 504 Juseph Humphries 507-09 Kinney Coal Co 508 Builders Cabinet Co 509 Builders Cabinet Co 500 Wm Heck 514 Nama White 518 Ray Bunch 520 Ethel Dunlap 520 Joseph Zimmerman soft drinks 510 CAMPBELL Sw Cor Campbell SOUTHWEST 501 WAREHOUSE BLDG \* JACKSON \* SPRUCE Myra B Payne ne cor Spruce av Oakhurst M E Church 4412 Alfred M Fernald \* KENSINGTON 4511 Harry E Karcher \* CYPRESS \* ELAMAGO CIFRESS ELMWOOD EARI McManus John H Everett LAWN Fred E Heath Clarence C Millison Geo Phillips Eugene O Jarman August Mcenlebach Wm J O'Connor LISTER Lavid Sutherlin Chas F Satuerlin Sterne H Gartrell Chas R Chafice Gertrude A. Ferkenhoff Thurman Molder Cleve.and W Robinson Manuel R Rodriguez Wm L Waguer Rout F Bell Carl Tolle Wm R Briscoe Darius B Lunsy Lernest N Locke Carl C Crawford John W Peuster Glenn R Roberts Thos V Tave.er Fred C Ernest Herbert L Tackett Eidert F Smith Robt L Hasten CHELSEA John W Stanley Danil G Morgan Tim McCarthy Pak J Quinn BRIGHTON Geo Winterberger Frank M Filson DENVER CULORADO HARDESTY DRURY AV OAKLEY TOPPING 4809 4810 4811 4812 4815 4819 4:21 4:22 4 .37 4843 4845 4853 4934 sw cor Campbell SOUTHWEST WAREHOUSE BLDG se cor Campbell TRADERS BUILD-ING bsmt K C Oxygen Gas Co 1st fl L L Witschner cigars 2d fl K C Power & Light Co 5th fl Berkowitz Envelope Co 5th fl General Electric Co OAKLEY TOPPING WHITE David H Langley CECIL Edw S Barnett Peter D Sutto. Olenza McCook FREMONT BENNINGTON Chas Snow Albert R Stewart Edw E Robinson John L Hobson Kanley Maeskenski NEWTON Mike Broski grocer Lee Heinke Geo Davidson Thos W Stewart John H Miller Thos Courtney EWING Frank L Polcyn CAMBRIDGE WINCHESTER BRISTOL CORRINGTON 711 711 711 711 711 711 715 715 719 719 719 729 5809 oth H General Electric Cowaranhouse 6th fi Seiberling Rubber Co 7th fi Southwest Warehouse Corp 7th fi National Carbon Co (Inc) 7th fi Pittsburgh Meter Co 8th fi Saml Sideman dress gds 8th fi Abram Rosenberger real Sth fl Abram Rosenoeses. Sth fl Sharpless Separator Co Sth fl R M Hollingshead Co auto supplies 9th fl United States Appraiser 9th fl Bradly-Vrooman Paint Co 9th fl J R Watkins Co household goods 6700 S11 Peter Sonnenberg S13 John Powell \* MADISON 905 Harry C Bray 907 Clissie Luckenga 909 Vernon New 910 Carnett M Barnes 911 James Warbington 913 Noah Abernathy 914 Wm Womack \* BELLEVIEW AV 1017 Clarence Jones 110 Joseph F Kollerman 1110 Edw M Dolan 1110 Edw M Dolan 1110 Edw M Dolan 1110 Edw M Dolan 1110 Expert C Young 1110 Sylvester V Helm 1111 Ernest Thornsberry 1112 Noah R Crossly 1116 Chas H Hauley 1118 Saml M Chaille 1118 Saml M Chaille 1118 Thos E Porter 1115 C G Romme \* JARBOE \* HOLLY STREET CONTINUED 1000 L. M. Creel drugs 1002 Kansas City Soldering Works 1004-12 W. E. Murray Transfer & Storage 1010-12 Vogel Tool Co 1014 James W. Maynaid blksmith 1016 Frank Starks 1017 Katzmaier Cool Co 1018 Frank G. Miller restr 1018 HARRISON 1018 Church 1019 Church 1019 Country Catholic 1019 Church 1019 CORRINGTON CRYSTAL AV EASTERN OAKLAND RICHMOND 18TH (WEST) Church sw cor Harrison Freidson-Greenman Coal Co 1002 Geo E Foley plumber 1007 Rev Leo E McCormack 1008 John Phillips 1012 Joseph Arnold 1014 Theobalt Schaffer blksmith From 1800 Main w to Mereier MAIN BALTIMORE Yale Theatre Supply Co W W Hodkinson Corp films Cole Theatre Supply Co

| Miller      | 94 • 816 -444 • 3927                           | 7     |
|-------------|--|-------|
| usseldorp   | . 98 816 -444 - 3927                           | 7     |
| Taylor      | NP<br>. 97 ◆ 816 -363 - 2463                   | ,     |
| laker       | . 56 • 816 -444 - 8792                         | ,     |
|             | NP<br>. 78 • 816 -444 - 8535                   |       |
| iaax<br>NTS | .78 • 816 -444 - 8535                          | ,     |
|             | . 98 • 816 -523 ◊8591                          | .     |
| ER INTS     | . 50 - 610 - 525 70551                         | '   I |
| ITS         |  |       |
| D INTS      |  | i     |
| d           | .86 816 -363 - 5584                            |       |
|             | .83 • 816 -363 -5584<br>.91 • 816 -523 - 0461  |       |
| ogci        | 97 • 816 -822 - 1409                           |       |
| Aia         | .97 • 816 -822 - 1409<br>.97 • 816 -363 - 7848 |       |
|             | . NP<br>81 • 816 -333-0913                     |       |
| Mungali     | 81 • 816 -333 -0913<br>.79 • 816 -333 -5259    |       |
| yan         | . /3 0 010 -333 - 3239                         | Α     |
| es          | NP<br>. 70 • 816 -444-8987                     |       |
| Brincks     | . 96 • 816 -R22 - 9827                         | n     |
| Schreibe    | r 98 816 -444 - 0088                           | D     |
| wann        | . 92 • 816 -333 - 1952                         | U     |
| wann .      | .97 • 816 -333 - 1971                          | R     |
| Strauss     | .81 • 816 -444 -8598                           |       |
| ASSOC .     | .89 816 -333 - 2909<br>.67 • 816 -333 - 5699   | Ε     |
| 1           | 93 • 816 - 361 - 3548                          | S     |
| in . , .    | .88 • 816 -822 • 9089                          | 3     |
| Larson      | .69 • 816 -361 - 7106                          | S     |

|                | 2000 KANSAS CITY C   | OLE PAGE 925  |
|----------------|--|---|
| )1<br>200      | 1735 Fidel Gonzales 98 816 - 221 - 78  |   |
| _              | A Gutterrez . II 816-471-38  | 93   2932 NP  |
| 216<br>35      | Ciria Hernandez . 94 816 -471 - 25  Judy Hurtado . 86 816 -474 - 45  26 L F Jones . 87 816 - 842 - 14  D Macias . Lt 816 - 421 - 09  807 Robert P Mejjia . 97 816 - 842 - 06  603 Pauline Mischanko 83 816 - 842 - 06  Pedro Ontiveros . 98 816 - 842 - 00  406 Consuelo Ramirez . 91 816 - 474 - 15  65 Joe P Reyes . 88 816 - 471 - 44  Alicia Rocha . 96 816 - 842 - 89  202 Maria Rosano . 93 816 - 421 - 56  Maria C Vargas . 94 816 - 421 - 16  809 J M Walden . 88 816 - 421 - 16  801 D R White . 83 816 - 221 - 35  Eddie Williams . 95 816 - 421 - 56  ** Posada Del Sol . 83 816 - 421 - 62  ** Posada Del Sol . 83 816 - 421 - 49  1742 Ty45 . NP  1747 Adam Jones . 89 • 816 - 421 - 81  1748 Manuel R Quintero . 56 • 816 - 842 - 699  ** Blvd Cafe 816 - 842 - 699  ** Manuel R Quintero . 56 • 816 - 821 - 632  ** Manuel R Quintero . 56 • 816 - 821 - 632  ** Manuel R Quintero . 56 • 816 - 822 - 639  NP  1800 ** Cabot Wistad WiC . 97 816 - 471 - 72  1800 ** Cabot Wistad WiC . 97 816 - 471 - 72  1800 ** Cabot Wistad WiC . 97 816 - 471 - 72  1800 ** Cabot Wistad WiC . 97 816 - 471 - 72 | 17 2938 3020NP<br>36 3030 * Ks City Teleport .85 816 -753 -0020   |
| 309<br>338     | 307 Robert P Mejia 97 816 -842 - 06 603 Pauline Mischanko 83 816 -474 - 15   | 3660 3660 E 64111<br>32 3660 G Bell   |
| 74             | Pedro Ontiveros  | 75 FW Brisbin 94 816 531 - 0109<br>Pat Cockrell 95 816 -753 - 8952  |
| 48             | 65 Joe P Reyes   | D Hapner 98 816 - 753 - 7654<br>lona Kopp   |
| 72<br>72<br>54 | 202 Maria Rosano . 93 816 -421 - 56<br>Maria C Vargas . 94 816 -421 - 78<br>609 J M Waklen . 88 816 -421 - 16  | 77  |
| _              | BX31 D R White 83 816 -221 - 35.<br>Eddie Williams 94 816 -221 - 54  | * The Summit 94 © 816 -931 - 1196 2 - SOUTHWEST TRFY INTS   |
| 03             | P Williams   | 9 - W 38TH ST INTS  |
| 5<br>4         | 1730 Joe Seigel  | 3 - W 43RD TER INTS 64111 - W 43RD ST INTS  |
| 56<br>49       | 1742 1745  | - W 44TH ST INTS<br>9 4400 Gary L McDonald . 98 816-531-7871  |
| 09             | * Blvd Cafe 816 -842 - 698  * Boulevard Cafe ⊙ 816 -842 - 698  1748 Manuel R Quintero 56 • 816 - 221 - 836   | 4 4404  |
| 2              | 1752   | 4 4408 Stacey L Clanney 98 816 931 - 5235<br>7 4412 Thomas W Gear - • 816 - 931 - 6377<br>4415 S Glover 98 816 - 960 - 7099<br>2 4418 Apartments  |
| 39             | 1810 * Cabot Wstsd Cinc 89 816-471-090   | 0 6 Deidre L Chase 95 816 - 561 - 9745  |
| 05             | ** Richard CBT Medic 72 © 816 – 471 – 093  1811 Robert Arceneaux 98 816 – 421 – 003  C Rodgers 95 816 – 471 – 183  B Smith 87 816 – 472 – 908  1815 L Castilleja 96 © 816 – 221 • 126  Emily S Bono 96 © 816 – 471 0409  A E Robertson 98 816 – 842 – 167  1819 William A Ramsey 92 816 – 842 – 265  1822 Alfredo Ramirez 96 © 816 – 472 – 043  1824 NP  | 0 5 Dawn M Fleming 97 816 -753 -7586<br>5 2 Randall Rempe 94 816 -931 -4972   |
| 6<br>6         | 1815 L Castilleja  | 6 - CORBIN TER INTS<br>0 - W 44TH TER INTS  |
| 6<br>6<br>7    | A E Robertson 98 816 -842 - 167<br>1819 William A Ramsey 92 816 -842 - 265   | 3 4422 Noah Fleischman LT 816-561-9691<br>4426 Mae Williams 71 • 816-531-3980<br>1 4428 James S Reyes 71 • 816-531-6395<br>6 4432 Vincent J OBrien 98 • 816-753-7938  |
| 6              | 1822 Alfredo Ramirez . 96 • 816 -472 - 043<br>1824 NP<br>1833 Peter Harakas  | 6 4432 Vincent J OBrien 98 • 816 -753 -7938 4436 NP   |
| 6              | 1824 NP 1833 Peter Harakas 87 • 816 -472 0849 Alfredo Parra 87 816 -472 -849 1835 L Lesniewski 96 • 816 -221 -778  | 4436 NP 1537-7366 4438 Mark Minor 98 • 816 - 931 - 8069 4440 Ricardo Barraza - 816 - 931 - 5008 Trenedad Barraza - 816 - 531 - 7966   |
| 6              | - W 20TH ST INTS   | 4442 Apartments   |
| 6              | 1913 1918 1926 NP<br>1936 Building<br>* Heart Amer Family 92 816 -871 - 790  | A1 Brian Main 95 816 - 753 - 1376<br>Karl Mendenhall . 97 816 - 561 - 4992<br>- W 45TH ST INTS  |
| 5              | * Ks City Mssr Pub 97 816-871-791  | 4502 NP   |
|                | <b>★ West High Building 92 © 816 – 871 – 790</b><br>2005 NP<br>2006 Jose Rodriguez . 97 816 – 471 – 699  | 4504 John R Williams 97 816 – 561 – 1052<br>4506 D Molder 11 816 – 960 – 1587<br>4509 John R Fackler – 816 – 561 – 1252   |
|                | 2007 Maria I Esparza . II 816-421-848<br>Juan L Martinez . II 816-421-218  | 4510 Apartments  1 Matthew Berridge .98 816 -561 - 5372 Adrian Roise  |
|                | 2009 Ed Muzquiz  | 4511 * K R B Graphics   |
|                | 2013 Bernardo Lopez  | 4514 A D Bagby 97 816 - 561 - 4567<br>4515 Jerry F Hart 96 • 816 - 753 - 2948   |
| ,              | 2017 2018 NP<br>2019 J Parra   | 4510 I R Jester   |
| 4              | WEST   West High Building 92   816 - 871 - 790   | Adrian Rolse II 816-561-2451  4511 * K R B Graphics 77 816-753-0529  * K R B Graphics 77 816-753-8135  4514 A D Bagby 97 816-561-4567  4515 Jerry F Hart 96-816-753-2948  4516 NP  4517 I R Jester 95-816-931-0787  J D Jester 95-816-931-0787  4518 NP  4520 Patrick Shibley II 816-756-2213  4521 H W Jester 65-816-931-9013  4523 Jennifer Woods II 816-531-8617  4524 4528 4529 NP  4530 Christon Holtzman 4531 Tony Giblin 98 816-756-3948  J M Harmon 96 816-753-7198  J M Harmon 96 816-753-7198 |
| 4              | F J Meixueiro . 79 816 –474 – 7273<br>2025 Gus V Sifuentes . 56 • 816 –471 – 2038  | 4521 H W Jester   |
| 6              | 2026 2029 2031 2032 NP<br>2034 Nick Garcia 95 816 - 221 - 3532<br>Targes M. Gaior  | 4530 Christon Holtzman II 816 – 960 – 3425<br>4531 Tony Giblin 98 816 – 756 – 3948  |
| 3              | P Ibarra   | J M Harmon 96 816 - 753 - 7198 4533 D A Tinsley 95 816 - 756 - 0127 4534 John E Kelly Sr 68 • 816 - 931 - 2448  |
| 8              | A Ibarra   | 4535 Tristan Tzara 79 816 -931 -4483  |
| 3   7   3      | W 21ST ST INTS W PENNWAY ST INTS   | 1 200 Steve ivi lunpana . 96 816-756-1623 1   |
| 2              |  |   |
| ,              | 2108 NP<br>2112 Frank C Garcia 88 816~842~5487<br>2116 2118 NP   | K L Brungardt - 816 - 551 - 1809 K L Brungardt - 816 - 756 - 5028 Tom Kramer 96 816 - 753 - 0829 Leif Kurth II 816 - 551 - 9195 H Mann 97 816 - 753 - 6077 Joseph C Moran - 816 - 756 - 5199 G Smythmier II 816 - 756 - 5199  |
|                | 2120 Roman G Merino 96 • 816 - 842 - 0051<br>2122 John Lopez 71 • 816 - 842 - 9487   | Leif Kurth  |
|                | 2124 Raymond Munoz 97 816 - 474 - 0855<br>2130 Sara C Santos II 816 - 842 - 5937   | G Smithmier   |
|                | 2132 Genovebo Lopez .86 • 816 -842 - 5197<br>2139 Dan Hale95 816 -221 - 9665<br>Peter I Jacobs .95 816 -221 - 9665   | - W 46TH ST INTS  |
|                | Jeff Jarrett   | W 47TH ST INTS 4603 Edward Lazarus93 816-561-3529 4605 Apartments   |
|                | Manuel Chavez   -   816 - 471 - 3627   | 1S Steven C Rogers 84 816 -531 - 2310<br>Andrea Rose 96 816 - 931 - 9057  |
|                | Carlos Rodriguez . 98 816 -842 - 4217<br>2305 Roberto Mattez . 97 816 -842 - 2394  | 4607 M E Miller   |
|                | Cecil Smith  | B Kellison  |
|                | 2309 D Rios  | 4607   ME Miller   93   816 - 931 - 9613     Jenny Scott  |
|                | * Wstsd Sstnbi Plan 98 816 -221 - 3650   | 1 4017 NP   |
|                | 2459 * Outdoor Systems . 82 816 - 421 - 5720<br>— TROOST AVE INTS<br>— W 26TH ST INTS  | 4726 Susan Burkhalter   |
|                | 2520 * Gants Enforcement 84 816 -221 -2232 * Gants Police Fan 84 @ 816 -221 2222   | Hilt  |
|                | * Law Enformat Eqp 84 © 816 -221 - 2232<br>* Leeco 92 © 816 -221 - 2232  | K Stevenson 816 -531 - 1348<br>4730 Jim Abrams . 89 816 -531 - 3490   |
|                | 2802 Joseph Gonzales 89 • 816 – 753 – 1025<br>2804 NP<br>2806 Ignacio Garcia 82 • 816 – 531 – 5114   | 4726   Susan Burkhaiter   H   816 - 753 - 8159     Brad Burr  |
|                | 2810 2814 NP<br>2818 Timothy Lona . — 816 –531 – 7253  | Reuben E Morrow II 816 - 960 - 0618  - W 48TH ST INTS   |
|                | Timothy Lona   | 4734 H Cooper   |
|                | 2824 2826 NP 2828 J A Ramirez  | Reuden E Morrow   |
|                | Carlos D Noriega . 98 816 - 753 - 6703<br>2840 A M Morales 95 • 816 - 931 - 7514<br>2842 Nancy A Carrillo 97 • 816 - 531 - 8542  |   |
|                | 2846   | 4938 K Blackmar   |
|                | 2850 NP  | - SUNSET DR INTS  |
| i              | 2910 Hugo Melgoza - 816 -531 -6335   | - W 49TH TER INTS   |

TCREST DR

7100 - 7199 CT 524.07
Pam Gillis 98 9
Bruce H Garrison 90 92 9
Jay Sjerven 92 9
Jason Beck 98 9
Charles Racki 91 9
Naimish Patel 92 9
Jeff Burgess 92 9
Jeffrey Cook 92 9
Jeffrey Cook 92 9
Jeffrey Cook 92 9
Jeffrey Special Patel 93 9
RESIDENCE

SUMMIT PL 66103

N w of 2500 Main 1000- 1099 CT 451 \$E..F25 1400- 1499 CT 423 \$E..D24

SE..D24

Don Campbell
E Blacksher
D Menningen
1621 1623 1625
Ton Coyne
P Erikson
Alfredo Sierra
Ali Shirazi
David Polivka

R M Lambson 1637 B Gomez

Juan Morales John E Allen Jerry Pulido Jeffrey Ramos Dina Thomas

Travis Bechtel Michael Kauffman

115 J Dimsdle Chris Meixueiro Robin Meixueiro

1724 1726

Daniel Rojas
Glizabeth Riggs
James Sams
1730 1733
Pesada Del Sol
W Benton
Josephine Buitron
Margarita Carmona
Concepion Carrillo
T A Chrismer
A P Compos Sr
Vincent Cordero
Beatriz Cortes
Rosa A De La
Margaret Ellis
Felix Exposito
M Femandez

M Fernande

75 • 816 - 471 - 3027 NP .65 • 816 - 421 - 3996 .56 816 - 221 - 3380 .92 816 - 421 - 8056 .- 816 - 842 - 9878 ... 816 - 471 - 2591 ... 816 - 842 - 6034

- 816 -842 - 6034 92 816 -842 \$2504

.91 816-472-5847 .90 • 816-421-7509 .90 816-421-7509 .NP

. 84 ● 816 -471 -3020 . 95 816 -221 - 1595 . II 816 -842 - 2102 . NP

SUMMIT LN

MANNIE ST INTS

SUMMIT ST

66281

64152

i611**1** .013

6216

ASS 5455

216

394

74 65 117

-|1

Dean F Schlicht 91 913 -321 - 4200 42 RESIDENCE

.07 \$A...835 913 - 248 - 0809 913 - 268 - 3638 913 - 268 - 963 913 - 248 - 0174 913 - 631 - 2748 913 - 268 - 632 913 - 962 - 0572 913 - 962 - 0572 913 - 948 - 1454

64105

| _  | SUMMIT ST   |
|--|---|
| 5011 Mary A Sebree<br>5012 Marie B Smith       | 97 816 - 363 - 1483   |
| 5012 Marie B Smith                             | 92 • 816 - 531 - 3133<br>93 • 816 - 531 - 3133<br>93 • 816 - 531 - 3309<br>10 • 816 - 531 - 3309<br>10 • 816 - 931 - 7068<br>98 • 816 - 531 - 1551<br>96 • 816 - 531 - 1551 |
| * MIb Designs Inc                              | . 96 816 -531 - 3309  |
| * Smith Marie Brt                              | hit 93 ⊙ 816 -531 - 3133  |
| 5020 Elias E Zirul Do<br>5023 Fred S Truog     | .80 • 816 -931 -7068  |
|  |   |
| I 5030 S A Rudnick                             | / 6 8 (6 - 53) - 50 40  |
| 5035 P W Keitges                               | 94 • 816 -531 -5391<br>NP   |
| - W 51ST ST INTS                               |   |
| •  | • • • • 64113   |
| 5815 Michael Rosenblu                          | m 98 • 816 –333 – 8991<br>. H 913 –962 – 9880   |
| 5823 Michael S Minter - HUNTINGTON RD INT      | . □ 913-962-9880  |
| - W 60TH TER INTS                              | 3   |
| 6031 K E Parker                                | 90 • 816 -333 - 7221  |
| - W 61ST ST INTS<br>6106 Curtis F Woods        |   |
| 6106 Curtis E Woods<br>6112 Alvin D Wilken     | 86 • 816 -363 - 0352<br>78 • 816 -363 - 3663  |
| Blair Wilken                                   | 92 816 - 363 - 8481   |
| Whitney Wilken .                               | 86 • 816 -363 - 0352<br>78 • 816 -363 - 2562<br>92   816 -363 - 8481<br>92   816 -363 - 8481  |
| W 62ND ST INTS<br>6201 Judith L Miller         | 04 - 010 444 - 0007   |
| R Van Dusseldorp                               | 94 • 816 -444 • 3927<br>. 98 816 -444 - 3927  |
| 6202   | NP  |
| 6212 Thomas Taylor<br>6215 Glen S Baker        | . 97 • 816 -363 - 2463<br>. 56 • 816 -444 - 8792  |
| 6229   | . NP  |
| 6233 John L Jaax                               | .78 • 816 -444 -8535  |
| - W 63RD ST INTS<br>6304 Steve Stark           | . 98 ● 816 -523 ◊8591   |
| - GREENWAY TER INTS                            |   |
| - VALLEY RD INTS                               |   |
| - W MEYER BLVD INTS<br>6410 M J Boyd           | 00 010 202 5504   |
| S L Schermerhorn                               | .86 816 -363 - 5584<br>.83 • 816 -363 - 5584  |
| 6411 Richard Vogel 6417 A Bower                | .91 • 816 -523 - 0461   |
| 6417 A Bower 6418 J C Gale Aia                 | .97 • 816 -822 - 1409<br>.97 • 816 -363 - 7848  |
| 6422   | NP  |
| 6423 Richard J Mungall<br>6425 John J Ryan     | 81 • 816 -333 -0913<br>.79 • 816 -333 -5259   |
| 6430   | NP .  |
| 6434 Bob Hughes<br>6435 Michael Brincks        |   |
| 6435 Michael Brincks<br>6440 Thomas J Schreibe | .96 • 816 -822 - 9827   |
| 0441   | NP I  |
| 6444 Michael Swann                             | .92 • 816 -333 - 1952<br>.97 • 816 -333 - 1971  |
| Michael Swann<br>6445 Frank G Strauss          | . 97 • 816 -333-1971<br>. 81 • 816 -444-8598  |
| * Strauss&Assoc                                | . 89 816 – 333 – 2909   |
| 6502 Fred B Greusel<br>6503 Todd Voth          | h/ ♦ X16 = 333 - 5699   |
| 6509 T I Maupin                                |   |
| 6510 Donald N Larson                           | .69 • 816 - 361 - 7106  |
| 6515 David A Sosinski<br>6516 John McCann      | 93 • 816 - 363 - 2917   |
| 6522 Farl C Padgett                            | 76 • 816 - 363 - 4026   |
| 5523 Inomas M Deacy                            | 88  |
| 6527 Robert Coe 6528 Jim Stradinger            | .98 • 816 -333 -4523<br>. ☐ 816 -444 -4357  |
| 6533   | NP  |
| 6534 Julie Morris                              | . 97 • 816 -363 - 2621  |
| Mark Morris 6537                               | . 96 816 -822 - 9525<br>. NP  |
| 6540 Robert Redmond                            |   |
| 6541 Michael Parmely                           | ■ 816 -333 - 7744   |
| 6543 Mark J Bauman<br>6544 George Medina       | .94 • 816 -444 - 5641<br>.92 • 816 -523 - 5179  |
| 6546 Daniel S Rogge .                          | .71 • 816 -333 -2563  |
| - W 66TH TER INTS                              |   |
|  | CATTA   |

| •    |   | 641                        | 14  |
|------|---|----------------------------|-----|
|      | REGORY BLVD IN                                    | rs                         |     |
| 7105 | Barney C Mc Cov                                   | .98 • 816 - 363 - 1        | 488 |
| 7111 |   | . NP                       | 700 |
| 7115 | Bernard H Judd                                    | .75 • 816 -523 - 3         | 724 |
| 7117 | Allyson Burton                                    | .98 816-444-5              |     |
| 7121 | Anyson Durton .                                   |                            | 906 |
| 7127 | Charles Cold II                                   | . NP                       |     |
|      | Stanley Caldwell<br>Patrick Tangen                | . /2 ● 815 -444 - 4        | 798 |
| 7131 | Patrick_Langen .                                  | . 95 ● 816 ~523 – 2        | 715 |
| 7137 | Steve Schafer                                     | . 97 • 816 – 361 – 8       | 188 |
|      | Jill Smith  | 97 816 361 9               | 100 |
| 7139 | Jordan Page                                       | . II 816 - 333 - 0         | 759 |
| 7141 | Dana Odle   | 89 913-962-0               | 334 |
|      | Jordan Page<br>Dana Odle<br>Todd Odle             | 95 912 962 2               | 000 |
| 7145 | M R Erickson                                      | . 82 • 816 -363 - 0        | 003 |
|      | IST TER INTS                                      | . 02 - 010 -303 - U        | 0/4 |
|      |   |                            |     |
|      | 2ND ST INTS                                       |                            |     |
| 7200 | Ronald Janes                                      | . <b>二</b> 913-962-7       | 226 |
|      | Edward H Muglach                                  | 62 • 816 - 361 - 9         | 803 |
| 7201 | C Scholbe   | 92 • 816 -333 -6           | 964 |
| 7204 | 7209  | . NP                       |     |
| 7211 | 7209  | $98 \bullet 816 - 523 - 3$ | 174 |
| 7212 |   | . NP                       |     |
| 7215 | Dave Tinsley                                      | 94 . 816 333 7             | 701 |
| 7216 | Michael Lowe Atty                                 | 97 . 816 . 922 94          | 240 |
| 7217 | James R Tinsley                                   | 90 a 910 -022 - 00         | 140 |
| 7219 | Marchall C M.                                     | 03 4 010 -301 - 34         | 102 |
| 7220 | Marshall S Murray<br>Karol OBrien<br>Larry Smiley | 00 - 816 -333 - 32         | 242 |
| 7223 | Karur Oblien                                      | 97 - 816 -363 + 59         | 380 |
|      | Larry Smiley                                      | 98 • 816 -333 - 21         | 171 |
| 7224 | J A Powell  | 98 • 816 -361 - 98         | 380 |
| 7225 | 22  | . NP                       |     |
| 7228 | C Turner  | - 816 -523 - 03            | /22 |
| 7232 |   | . NP                       |     |
| 7235 | Michael Swords .                                  | H 816-363-87               | /በዓ |
|      | C A Wentling                                      | - 816-444-19               | 1ÃÔ |
| 7236 | - · · · · · · · · · · · · · · · · · · ·           | . NP                       | 70  |
| 7239 | J S Schanbacher                                   | 93 - 816 -822 05           | 12  |
| 7240 | Jas A Klebenstone                                 | 71 • 816 -322 -01          | 21  |
| 7243 | Charles B Huyett                                  | 90 - 916 361 90            | 31  |
| 7244 |   |                            | 70  |
| 7247 | Steven Shoemaker                                  |                            |     |
| 1241 | Stangth SticktingK6t                              | 96 • 816 -523 - 14         | 92  |

| 1244   |                          | . N    | P                |   |
|--------|--------------------------|--------|------------------|---|
| 7247   | Steven Shoemaker         | 96 •   | 816 -523 - 1492  | , |
| - W :  | 73RD ST INTS             |        |                  |   |
| 7300   | Denise Davies .          | . 91 • | 816 -333 - 3870  | ı |
| 7301   |                          | п      |                  |   |
| 7305   |                          | 94 •   | 816-444-4728     |   |
| 7309   |                          |        | 816-333-7846     |   |
|        |                          |        | 816 -333 - 7846  |   |
| 7310   |                          |        | 816-444-1147     |   |
| 7315   |                          |        | 816-361-8911     |   |
| 7318   |                          |        | 816 -361 - 6873  |   |
| 7319   |                          |        | 816-444-7880     |   |
| 7325   |                          |        | 816-444-8023     |   |
| 7327   | Ben L Kelly              | 64     | 816-444-9308     |   |
| 7328   |                          | . NP   |                  |   |
| 7334   | Marc I. Kue:nmerlein     |        |                  |   |
| 7335   | Edward M Narramore       | 71 •   | 816 - 361 - 6575 |   |
| 7339   | J Tranter                | e 88   | 816 -822 00153   |   |
| 7340   | Molly A Hooker .         | 96 ●   | 816 -333 - 3212  |   |
|        | Jeffrey R Hupke .        | 96     | 816-333-3212     |   |
| neizad | consent of the sublished |        |                  |   |

SUMMIT ST

| **************************************  | STUBBS RD M 64138 N of 10600 Bannister Rd   | 5416         Lou Desalvo         .94         268 – 3168           Lou Desalvo         .94         .962 – 9626           Lou Desalvo         .95         .268 – 8168           5419         Daniel J Bedora         .94         .631 – 4550           Daniel J Bedora         .96         .631 – 7925 | 1710 1714 NP 1715 J Dimsdle  |
|---|---|--|--|
| Bayes M   | 9100- 9499 CT 144 \$AF18<br>9100 ★ Mobile Power Wash 95 761-4441<br>9120 Loy S Griffin • 956-0096<br>9121 Tom Curry 95 • 763-3773   | • • • • • • • • • • • • • • • • • • •  | Robin Meixueiro 90 ● 421 – 7509<br>1720 NP ●<br>1724 Daniel Roias 84 ● 471 – 3020  |
| ### Achies Anon Srnty . 86 262–9700 ## ST INTS ### Danie Dr-In No 2 80 384–3663 ### Corelyus Salon Bty 70 831–1359  | 9201 Sam M Ervin  | - SUMMIT ST INTS   | 1726 Elizabeth Riggs   |
| Carelyns Salon Bty  | 9201   Sam M Ervin   96   | 7100 Michael Salierno 91 962 - 1987 7104 Mike Jackson  | Concepion Carrillo   |
| Novard Cook   | 3300 Kevin Odneal .94 ● 761 – 6307<br>9301 Rusty Metcalf .96 767 – 8927<br>Tonja Schuepbach .94 765 – 3222<br>9304 Richard Sanders .83 ● 966 – 8463                                 | 7112   | G De La Rosaa  |
| Antonio Gomez   | 9312 9323 NP<br>9328 B A Long 93 • 761-1030<br>9330 Dan Lewis 96 • 966-1124   | 7123 Patrick G McNally 90 631 – 3347<br>7124 Thomas H Boerner 92 268 – 9220<br>7129 Mark G Green 96 962 – 9066   | M Fernandez 92 472 – 4605<br>Aurora Garcia 90 421 – 6818<br>Henrietta Gonzalez 83 221 – 4125<br>Ciria Hernandez 94 471 – 2578  |
| Cossar Martinez   |   | 7132 Benjamin Levitin 96 631 – 2096<br>43 RESIDENCE K 66101  | Judy Hurtado   |
| M R Detmer 59 831 – 4536  Daniel Eisenhower – 677 – 6640  | STURGEON ST SM66212  9200- 9499 CT 519.02 \$B.B36  9220 Darryl Jones 90 599-4819  | 1 BI E of 3000 N 10th Trfway<br>1- 99 CT 409.01 \$EB24   | Robert P Mejia   |
| TH ST INTS  NP  Argain Unid Presby 64 831–4539  | 9221 Darrin F Hansen 95 599-5085<br>9224 * R&W Auction Svc 67 888-6013<br>9225 Steph Chamberlain 88 888-3164<br>9228 Warren Wise 79 888-9101  | 1 Herman C Grogan  | Howard Ragsdale . H 842 - 3815 Consuelo Ramirez 91 474 - 3619 65 Joe P Reyes . 88 471 - 4405 Iris Rocha . 96 842 - 8920 Maria Rosano . 93 421 - 5627 J V Sifuentes . 89 421 - 7521 48 Ruby Squires . 89 471 - 3699 Maria C Vargas . 94 421 - 7808 609 J M Walden . 88 421 - 1881 601 D R White . 83 221 - 3529 Eddie Williams . 94 221 - 5482 P Williams . 94 221 - 5482 |
| *Argeta Until Presby . 54 831-4539 NP Sendra Villalabos . II 722-4017 3810 3811 3812 . NP 3815 . NP Anthony C Talavera . 92 432-5707  | 9232 Frank B Nelson 92 888-8172<br>9236 NP<br>- W 93RD ST INTS  | 14 Cyril Winkelbauer 91 371-4170   | Maria C Vargas 94 421 - 7801  Maria C Vargas 94 421 - 7808   |
| Manuel Talavera 91 831 – 1920<br>Howard E Johnson 56 831 – 4310   | 9300   Raymond Severin   67   888 - 6127   9301   L K Walker   81   541 - 8349   9304   Donald W Love   67   888 - 6265   9305   Theodore M Glenn   86   888 - 1171                 | 16 R M Pickering   | 609 J M Walden   |
| 3905   NP   | 9308 C Baldwin  | 19 20 21 22 NP<br>23 Arlie J Martin 68 621-5492<br>24 R M Bachman 86 342-1813<br>25 NP   | Frank F Zaccagnini 83 842 8306  * Posada Del Sol 83 221 3537 1736 Joe Seigel 61 421 4993 1737 Genaro Villanueva 94 474 8813 1740 Greg Grimm 93 842 3025 1742 1745 NP   |
| * Church of Librist 80 © 831 – 3444<br>* Church Christ  | 9404 Charles B Lynn 69 888 – 6043<br>9405 Joe Kasha 80 888 – 4990<br>9408 Terry Clark 83 888 – 0728<br>9409 NP  | 23 Afrile 3 Martin   | 1/4/ Adam Jones  |
| 4007 4008 4010 . NP<br>NP<br>NP<br>II 8312754   | 9419 Mark S Wilson 95 599-6757<br>9413 V Rice 92 894-2143<br>9416 Dan Duong - 438-3181<br>9420 E R Miller 75 492-7017<br>21 RESIDENCE 1 BUSINESS                                    | = Chaldcheal FL INIA   | 1748 Manuel R Quintero 56 ◆ 221 – 0307<br>1752 NP<br>  |
| \$ Ramirez  | NW SUMAC LN M 64152   | 30 NP 31 Robert Anver 93 342 - 2660 33 M D Goff 86 342 - 4227 34 Patricia E Reid 93 371 - 7064 35 NP 36 Marlin Holyfield 95 342 - 3269 37 James Martin 96 371 - 2181 38 L Willgrube 84 281 - 2103 39 Gina Reid 94 342 - 2620 40 NP 41 Charles Hatfield 96 371 - 5612                                 | ★ Cabot Wstsd Cinc 89 ○ 471 - 0900<br>★ Richard CBT Medcl 72 ○ 471 - 0900<br>1811 Maribel V Rivera 1 221 - 9584<br>C Rodgers 95 471 - 5497   |
| 0. R. Meyer     79     831 − 2811       P. Stuckman     96     831 − 0733       NP     NP       D. Vargas     93     236 ♦ 8883       NP     NP       Michael Pettey     78     236 − 4187       Ne H. Resvers     58     831 − 2811       Res H. Resvers     58     831 − 2811 | At 7700 N 65th W<br>6500- 6599 CT 301.03 \$BG 5<br>6503<br>BX1222 C G McConnell   | 38 L Willgrube   | B Smith  |
| Steven A Salazar 80 262-1045  | 6505 John B Calovich 89 • 741 - 6031  | 42 Dean F Schlicht 91 321-4200<br>40 RESIDENCE   | 1819 William A Ramsey 92 ● 842 – 2651<br>1822 S Cervantes  |
| NP  *Longwith Jesse M70 831-2100  *Longwith J&Co&Ins70 831-2100  *Strong Ave Dental .91 677-1509  | 6508 Francis V Daily 63 741 – 9303<br>6509  | SUMMIT LN SM66216  7100- 7199 CT 524.07 \$A.B35  7122 Bruce H Garrison   | 1822   S. Cervantes  |
| ★ Wylie Joy S DDS      96 ⊙ 677 – 1509         Joy S Wylie Dds      95       677 – 1509         Exh ST INTS      84       384 – 3219  | ● SUMMERS ST M 64152  Parkville 100- 299 CT 303.03 \$BF 4   | 7130 Jason Jas   | 1926 NP • 1936 ★ Heart Amer Family . 92 871 – 7900 ★ Ks Cty Mssr Pub . II 871 – 7916 ★ Schis Ks Cty Mssr . 96 418 – 5375   |
| A220  | 200 Paul E Sherwood   | 7142 Jeff Burgess  | ★ West High Building . 92 ○ 871 – 7900<br>— W 20TH ST INTS<br>2005<br>2006 Jose Rodriquez – 471 – 6991   |
| Robert L Ross   | ■ SUMMER ST K 66111  New Street-1973.  400- 799 CT 447.02 \$CD13  402 ★ Sultans Uphlstry 91 441-6924  | SUMMIT PL K 66103 7th W of 2500 Main 1000— 1099 CT 451 \$EF25  | 2007   |
| Shawn James   | 504 Arthur C Thorn Jr 77 441–3247<br>1 RESIDENCE 1 BUSINESS   | - S IOWA ST INTS<br>1001 Bernice J Lyons 74 262-0558<br>1010 NP<br>1020 Matthew B Davis 88 362-3609  | 2014 NP<br>2015 Joe Munoz 95 421-4239<br>2017 Rosendo Maldonado 471-6648   |
| NP   78   236 - 8019   NP   NP   NP   NP   NP   NP   NP   N   | NW SUMMER ST M 64152 Nth of NW 72nd Parkville 7500- 7599 CT 302.03 \$8F 5   | - S MINNIE ST INTS   | 2018 NP 2019 J Parra   |
| 15TH TER INTS<br>4903 4906 NP<br>Frank Bohac  | 7514 C. Hilton = 741-2400   | 4 RESIDENCE  SUMMIT ST M 64105   | 2018   |
| I Ines H Watson 87 287 – 6186<br>I Forest L Watson 86 596 – 2520  | Jeremiah Riddick  | 1215 * Bee Line Service  | 2026 2029 2031 2032 NP<br>2034 W E Coyote 471-1006<br>J M Estrada  |
| Michele Sanders   | SUMMIT CIR SM66216 New Street-1975. 4800- 4899 CT 523.01 \$AA35   | 1614 Bob Nieto   | David Hoalta   |
| J.A. Graham   | 4805 Kenneth J Kennedy - 268-5455<br>4809 NP<br>4817 Thomas P Lewis 96 631-8342   | 1625 NP - 842 - 0818 P Erikson - 842 - 0818 1628 Alfredo Sierra - 221 - 5513   | 2041 NP  - W PENNWAY ST INTS 2100 Carlos Marron II 842-0830 2108 NP 2112 Frank C Garcia NP 2116 NP   |
| 8   | 4825 John L Cristofani 80 268-3536<br>4826 NP<br>6 RESIDENCE  | 1629 Ali Shirazi92 ● 471 – 4617<br>1630 David Polivka  | 2112 Frank C Garcia  |
| 1 Flavio Martinez 95 287-6403<br>25TH ST INTS<br>5TH ST INTS<br>5 Van Hayward 94 596-2911   | SUMMIT CT SM66216  4700- 5499 CT 523.01 \$AA35 7100- 7199 CT 524.07 \$AB35  | 1612   1613  | 2122 John Lopez  |
| Michael Enloe   | 4723 Thomas E Tischer   | 1844     John E Allen     .56 • 221 – 3380       1645     Jerry Pulido     .92     421 – 8056       1646     1647     . NP       1648     J A Falbo     .95     471 – 2579   | 2139  2F Dan Hale 95 221-9665  J Jacobs 95 842-0857  Jeff Jarrett 92 842-6254  E G Schempf 86 474-0059   |
| STRUPWOOD CT  Street-1968.  | 4724 Vertuin Felin U 962 – 9449<br>4727 Hill U 962 – 9449<br>Larry Hill U 962 – 9487<br>N Hill U 962 – 1123<br>Nancy Hill U 962 – 9744<br>4735 NP<br>5300 Dave Raffel 94 631 – 2949 | Michael Kauffman   | E G Schempf  |
| 7100- 7199 CT 104.01 \$DH30  PR 2 • • • • • • M 64133  2 Paul Rayford   | Dave Raffel   | 1649   | 2303   2301   NP   2303   2421-8239  |
| Mitchell Young 79 • 358 - 5076 8 lawrence L Lewis 74 • 358 - 0940 1 Arvil Campbell 80 • 353 - 1287 C L Campbell 80 • 353 - 1287 2 ODell I Walker 74 • 358 - 3109  | 5 5308 Ken Foxx 94 962 2571<br>5309 Albert J Otto 96 268 4778<br>Pamela J Quarles 96 288 4778<br>5312 James Davidson 95 631 3461  | 1661★City Deli 283-3393<br>1663 J D Zimmerman 95 471-4990<br>1666 NP<br>1667★ Jingles Market 63 471-0450   | 2311 Carmen Briseno  |
| 2 ODell I Walker 74 ◆ 358 − 3109 7 € T Jenkins 78 ● 358 − 4533 Carl C Jenkins Jr 78 ● 353 − 7117 ★ Pfissnl Protect 78 ● 358 − 4026 8  | 5400   Bradley Hamilton   94   631 - 9647   5404   NP   | w W 17TH ST INTS   | We have it! Mailing labels, floppy disks or CD-ROM.  |
| 6 COPYRIGHT INFORMATION ON THIS PAG   | E MAY NOT BE KEY PUNCHED ENTERED INTO A COMPU   | 1704 NP  | Call your local Cole office.  R EXCEPT AS AUTHORIZED BY THE PUBLISHER.   |
|   |   |  |  |

1997-1998 KANSAS CITY

S

STATE LINE RD-Contd

7927 AMERICAN SPEEDY PRINTING 523-6633 7933 EXPRESSIONS beauty salon

333-7820 **7933a** Vacant

7935 STATE LINE TAILOR & FASHION BOUTIQUE 444-0250 7939 MANZO ANTHONY N chiropractor 333-5100

7941 Vacant 7943 PETE 'N' REPEAT consignment childrens clo 333-3739
7945 Vacant
7945a ELDER CARE OF KANSAS CITY

INC 333-3322 7941a BI-BE-LO INC home improvement

361-6400

7947 STATE FARM INSURANCE

363-6777 WITT RONALD J chiropractor 523-1988 RUSTICI TERA L chiro 523-1988

RUSTICI TERA L chiro 523-1988
7951a NEWTON JOSEPH G INCOME
TAX 363-6779
7953-8011 Vacant (2 Businesses)
8140 U S SPRINT 276-6000
8201 MAJORS ALEXANDER
HISTORICAL HOUSE museum
333-5556
• W 81ST ST ENDS
8301 BROWN EUGENE D REALTORS
361-6666

361-6666 • SUITES

UITES
100 P2500 psychologist 363-5600
108 CHARLES EDDY A chiropractor
363-5311
105 JOHNSON BRICKELL
MULCAHY AND ASSOC INC
trans & planning consultants
363-4005

110 Vacant 112 FUCHES LORI M A & ASSOCIATES learning ther 363-1544 200 ARTHRITIS FOUNDATION

WESTERN MISSOURI 361-7002
201 SANFORD ROSE &
ASSOCIATES exec recruiting

363-3011 202-8301 Vacant (2 Businesses) 203 EICHHOLZ MARK J atty 361-3317 203 PREFERRED CARE LEASING

203 PREFERRED CARE LEASING
361-3311
203 Physicare Systems Control Inc
acctg sups 361-5320
203 U S A ADVERT 361-3317
203 ELECTRONIC SERVICE &
SUPPORT GROUP INC 861-3317
5000 MIDDLEWEST GREIGHTWAYS INC

204 FARMER'S INSURANCE GROUP

822-9411
216 FAMILY INSTITUTE OF
KANSAS CITY INC psychology

· W 83D ST ENDS

• STATE LINE RD • W 85TH ST INTERSECTS 8507 WATERWAY GAS & WASH 523-4105

523-4105
• W 85TH ST TER ENDS

\$21 MONTGOMERY WARD & CO
(AUTO CENTER) 276-2661
• W 86TH ST INTERSECTS

• W 89TH ST INTERSECTS 100 U S DEPT AGRL • W 92D ST INTERSECTS 9201 CASUALTY RECIPROCAL EXCHANGE ins 361-3400 DODSON INSURANCE GROUP RECIPROCAL EXCHANGE (dodson ins group) 361-3400
EQUITY MUTUAL INSURANCE CO

361-3400

• W 92D ST INTERSECTS 9301 ROCKHURST HIGH SCHOOL 363-2036 • W BANNISTER RD INTERSECTS 141 HOUSEHOLDS 58 BUSINESSES

# STILWELL ST -FROM 1815 N MANCHESTER TRFWY EAST

• ZIP CODE 64120

227-A 4706 CENTRAL TRANSPORT trucking 483-3426 4900 HYMAN FREIGHTWAYS INC

231-8181

4901 MARMON-KEYSTONE TUBULAR SERVICE CORP tubing distr 241-8222

4915 COMPFORMS INC busn forms

483-9393 4925 LUCKY INTL TRADING INC chinese foods 231-3168

4950 Vacant
4951 DOUGLAS & LOMASON CO k c serv cntr 231-7100
5001 CITY LIGHTING PRODUCTS CORP indus lighting fixtures 231-4080
5200 ASHLAND CHEMICALS DISTR mfrs

231-7600 N SOUTHERN RD INTERSECTS

NOUTHERN RD INTERSECTS
 5600 SHEFFIELD STEEL CORP steel
 fabricator 231-1500
 5800 LIBBY CORP generators mfg
 231-6039
 6100 CASTLE METALS steel serv (br)

231-6100 11 BUSINESSES

### STRATFORD RD -FROM 5900 WARD PKWY SOUTHWEST AND WEST

• ZIP CODE 64113 • WARD PKWY INTERSECTS 1200 Not Verified 1206 Gresham Thos G 6 ⊚ 361-8199 1207 Steele Donald B & Ann 9 + ⊗

1208 Sode Eug T 4 @ 444-8417 1211 Johnson Perry E & Adeline G 9+

© 444-0690 1212★Maple Robt Jr & Cathy © 333-9871 1215 Mos Gerard J III & Martha A 🗐+

333-0233

© 333-0233

Mos Leanne P 333-0233

1216 Dudley Gary A 2 © 333-4570

Dudley Michelle 333-4570

1218 Vacant

1220 Not Verified

1240 Field Delbert H & Carol W 9+ ⊕
444-3004
1241 Pace E K 9+ ⊕ 361-6515
Pace Courtney P 361-6515
1244 Mc Kee Howard M & Jean C 4 ⊕
363-5363
1245 Gusewelle C 9+ ⊕ 333-0994
1248 Hunzicker Warren J & Marjorie
J 9+ ⊕ 363-2688
1249 Mohr Lewis S 9+ ⊕ 444-2869
Mohr Paul F 444-2869
1252 Johnson Thos G 9+ ⊕ 333-3622
1255-1262 Not Verified (3 Hses)
1263★Freilich Robt H
• STATE LINE RD INTERSECTS
24 HOUSEHOLDS

24 HOUSEHOLDS

# SUMMIT ST -FROM 800 W 10TH S $^{43}$

ZIP CODE 64105

• ZIP CODE 64108

215 BEE-LINE SERVICE frame & alignment shop 842-5330
• W 13TH ST INTERSECTS
• W 14TH ST INTERSECTS
• ZIP CODE 64108
• S 16TH ST INTERSECTS

1613 Vacant 1613 vacant 1614 Nieto Bob 421-1614

1614 Nieto Bob (2 © 421-1614 1615 Not Verified 1616 Sierra Alfredo & Maria ☑ 221-9058 Sierra Marcos 221-9058 Sierra Ricardo 221-9058 1617★Routhieaux Molly

280

1617★Routhieaux Molly
Braley S
Ahern B J
1618 Vacant
1622 Vacant
1622★Pulido Jerry R & Eulalia real
est ② 421-8056
Castio Antonio 421-8056
1625 Rea Venancio & Elvira 4 ◎
471-4852 471-4852

471-4852
Rea Estaben L 471-4852
Rea Enrique 471-4852
1626 Castillo Rebecca 9 → 471-6305
Bryant Clifford E & Jessie
471-6305
1628 Vacant

1629**★**Shirazi Stephanie A

421-3996
1644 Allen John E ② 221-3380
1645 Vacant
1646a★Soltero Lisa 221-2310
1646b Mueller Suzette ②
1647-1648a Vacant (2 Hses)
1648b Kauffman ② 1649 Vacant

1649 Vacant

1650a ± Luna 1650h Markel 2 1652a Yaffe Sam 2 471-6051 1652b Johntz 2 1657★Brockman David ◎ 842-6320 1659-1663 Vacant (2 Businesses) 1667 JINGLES MARKET 471-0450 • W 17TH INTERSECTS 1700 Vacant

1701 Community Electrical Construction (Stge) 1702 Vacant 1704 Vacant

1706 Armstrong Joseph D
Wycuff Olwyn L
1711 COMMUNITY ELECTRICAL

Apartments 1★Macias Dominga ⊚ 421-0922 1★Macias Dominga © 421-0922
2★Lopez Aniceto
2 Correl Luciano
3★Ramirez Uvaldo
1724 Rojas Danl & Linda ② 471-3020
Rojas Candy 471-3020
Rojas Gabriel 471-3020
1726 Gabaree Clifton A & Eliz A ⑨+ ⊚
221-8605

221-8605
221-8605
Gabaree Clifton A Jr
221-8605
Gabaree Clifton A Jr
221-8605
Oxiorra Irene 2 © 221-3201
Aranda Aurelio C & Maria
H 221-3201
Aranda Maria 221-3201
Aranda Maria 221-3201
Aranda Maria 221-3201
Oxiorra Irene 3 931-7615
Oxiorra PosADA DEL SOL APTS 221-3537
NUMBERED IRREGULAR
511 Salinas Augustine 3 931-7615
Oxiorra 931-7615
Oxiorra

202 Vacant 203 Jones Letha F 3 203 Jones Letha F 3 204 Hernandez Ofelia 3 471-8017 607★Carrillo Concepcion 205 Barbosa Margt 3 474-9632 304 Fernandez Modesta 3 421-5948 306 Robertson Henry King Jr 3 842-5158 307★Warking Herabol 477-0000

842-5158 307★Watkins Herchel 471-2941 308 Goss Jessie 2 21-6541 309 Benton Wilma F 3 471-5469 311★Aragon Juanita 842-8623

Vacant 401 Zuniga Gloria 3 421-7102 404 Alvarez Julia 3 471-9016 503★Montoya Simon 842-8631

404 Alvarez Julia ☑ 4/1-5010
503 Montoya Simon 842-8631
509 Vacant
601 White Doris 図 221-3529
603 Mischenko Pauline 図 474-1532
605 Lopez Ramona ③ 471-6471
605 Chrismer Tilly 471-6471
608 Dassaro Sam ②
609 Walden Nelly
610 ★Mora John 421-7146
301 Not Verified
104 Pacheco Richd ③
201 Carmona Angelina ② 471-8289
206 Ortiz Jennie ② 471-0205
210 ★Carmona Margarita 471-3205
302 Medina Leonor ③ 471-3195
303 Zaccagnini Frank ③ 842-8306
305 Martinez Joe ②
310 Garcia Aurora ② 421-6818
403 Kuschel Celia ⑦ 472-0319
405 Mejia Leonard ② 842-7461
406 ★Ramirez Venita 474-0551
409 Vacant
410★Fernandez Marcelino Y &

410★Fernandez Marcelino Y &

409 Vacant

410★Fernandez Marcelino Y & Angelina

501 Reyes Joe & Mary 3 471-4405

502★Mc Donald Wm 842-2968

504★Ramirez Consuelo 474-3619

505 Rodriguez Sandy 3 474-3382

506 Squires Ruby 3 471-3899

507★Gonzalez Esther 471-4324

508★Castaneda Leocardia 842-0809

510 Stevens Ruby 7 421-6889

604 Rios Delores 2 221-4464

606★Wortheam Dolores

611★Fierro Joe 421-5297

402★Duncan Biddy E 421-2939

1736 Seigel Mary D 1 421-4993

1737 Villanuva Genaro 1 & Bertha D 1 474-8813

1740★Grimm Gregory L & Sherry L

421-0294

1742★Roland John

1745★Ruiz Teresa 221-4275

Ceniceres Pablo & Guadalupe 221-4275

Deic Genard 1 & DONE

Guadalupe 221-4275 Ruiz Genaro R 221-4275

842-2651
Stevenson Diane 842-2651
Ramsey David 842-2651
1822 Pacheco Victoria B ♣ ⊕ 474-4235
Medina Antonio E ᠑ + ⊕ 421-3478
Basement Martinez Jesus 421-3478
1824 Apartments
1st Fl★Vasguez Rosalinda
2d Fl Arguello Joe & Maria ②
1833 Harakas Peter ♣ ⊕ 472-8495
1835★Polio Thos 421-7981
1837 Not Verified
1936 NEW PASEO HIGH SCHOOL OF
THE ARTS 871-7900

W 20TH ST INTERSECTS

2004 Vacant
2005 Floors
1st Fl Vacant
2d Fl Orozco John & Teresa 
2006 ★Castillo Mercedes
2007 Floors
1st Fl Arredondo Simona 
1st Fl Arredondo Simona 
2 823-3299
2d Fl★Esparco De Avila Juan &
Consuelo 842-4969
2000 Vacant 2004 Vacant

2009 Vacant 2011 Not Verified 2013 Lopez Bernardo & Elena 6 © 842-5614

2013 Lopez Bernardo & Elena [6] 
842-5614

2015 Vacant
2017★Espinoza Josefina 
221-7942
Espinosa Bato 221-7942

2018★Juares Veronica & Loisa 
283-0336

2019 Parra Josephine R 
9+ 
842-8008

Parra Robt H 842-8008

2020 Vacant
2021 Apartments

33-2021 Vacant (2 Apts)
2n★Paez Elias & Veronica
2s★Enriguez Gale D

2024 Meixueiro Fausto J 
9+ 
474-7273

2025 Sifuentes Tomasita Q 
9+ 
471-2038
Sifuentes Gus Jr 471-2038
Ist Fl★Quijas Richd J

2d Fl Vacant
2032 Avila Delores 
9+ 
2024 Apartments

2100 RED VAN mexican bakery 842-3 Apartments 1-2100 Vacant (2 Apts) 3★Marron Cantado 3 Ruiz Natividad 2108 Villalobos Rosa S 6 421-2566 2112 Garcia C Frank & Lucy M 2 ⊚ 842-5487 Morales Ernestine 842-5487

2116 Floors

116 Floors

1st Fl Calderon V Jos & Henrietta 2

421-5468

2d Fl Morales Geo & Carmen ⑨+ ⊚

421-1078

118★Navarro J ⊚ 221-3988

© 474-0855 2 Garcia Michl & Mary G 474-0855 2124½ Garcia Michl J & Mary 474-0855 Garcia Maria D 474-0855

2128 Vacant 2130 Gomez Jenny **9+ ⊗**2132 Lopez Genovebo & Irene **9+**842-5197 2139 Apartments

Apartments
1 Schempf E G 3 474-0059
2\*Gentry Brent
3\*Patton Sharon
2143 Vacant W 23D STREET TRFWY INTERSECTS



# Liberty, Independence, MO ERSTAT BUREAU, 0 m (816) 252-3330

47

SI

AS

IMPORTANT AS, WHERE TO SELL

GOODS

WHERE TO BUY THE

KNOWLEDGE QF

Blvd.

COMPLETE COMMERCIAL - INVESTMENT REAL ESTATE SERVICE Leawood, KS. 66211

WARNUM •

=

DEETE

# **ENGLEWOOD PLAZA REALTORS**

836-1020

INDEPENDENCE, MO.

533

246

roddard CIR-Contd Ingley Steven W ⊚ 587-9914 Insta John L 587-7585 

520 DARD ST NW -FROM NW 81ST

1723 APPLETON

CODE 64151

ATFORD RD -FROM 5900 WARD WY SOUTHWEST AND WEST

CODE 64113 Cobb 64113

Company Al S

Company Thos G ⊚ 361-8199

Steele Donald B ⊚ 444-0859

Sode Eug 444-8417

Johnson Perry E ⊚ 444-0690

Vacant

Mos Gerard J III ◎ 333-0233

Scott Geo P ◎ 444-4815

Thacker Ralph A ◎ 444-0878

Melick Jeffery R 523-3095

Biggar Susan B ◎ 444-0858

Robinson Margt B Mrs ◎ 523-8728

White Frank P ◎ 444-5831

Mc Carty Jack R ◎ 361-1246

Dolan W Patk ◎

Walters Max E ◎ 363-6444

Pield Delbert H ◎ 444-3004

Pace Jas P ◎ 361-6515

Mc Kee Howard W ◎ 363-5363

Gusewelle Charles W ◎ 333-0994

Hunzicker Warren J ◎ 363-2688

Mohr Lewis S ◎ 444-2869 Hunzicker Warren J © 303-24
Mohr Lewis S © 444-2869
Johnson Thos G © 333-3622
Sioan Peter B © 333-3092
Hubbard Wm S © 444-8002
Morgan Richd J © 523-0645
Freilich Robt H © 333-8448

STATE LINE INTERSECTS

ATHBURY AV N -FROM NW OTH ST NORTH

ZP CODE 64151 Ward Jerry © 587-9377 Turner Rayfill J 587-8124 Vacant

23 Berg Buddy L 01 Twyman Anthony J 741-9231 12 Willis Rodney E

NW 64TH ST INTERSECTS O Ford Albert E ◎ 741-4715 W 64TH TER INTERSECTS

MATHBURY ST NW -FROM NW 66TH NORTH 5 WEST OF NW US BWY 71

ZIP CODE 64151 01 Haynes J H 587-0712 12 Sickman Thomas 587-2737 13 Graf Reta M

No Return

55 Asplund Jas E © 741-8862
56 Pratt Rick
57 Asplund Fred E ©
58 Cook D R 587-0904
56 Housholder Vickey 587-4903 10 No Return

310 No Return
511 n Callahan Patrick M
512 Broadway Mark D ⊚ 587-8063
513 Holbrook
514 Marra
515 n Both Jan ⊚ 587-7659
516 Magruder Anne J Mrs 741-1792
517 Pate Benny ⊚ 741-5173
518 Kobos Debbie 741-8978
519 Smith Robt L 741-9635
520 Rollins L J 741-7984
519 Smith Charles L ⊚ 741-5015

21 Smith Charles L @ 741-5015
22 Wilson J K 741-1620
22 Peterson P 587-0085

224 Howard H O Mrs ⊚ 587-5343 224 Howard H O Mrs ⊚ 587-5343 225 Spotts Jas V 741-4324 227 Black Glenn W ⊚ 741-5575 220 Oshaunesy Robt 741-2332

333 Buettgenbach Robt B © 587-5235 338 Wisdom Clinton L 741-7063 N NORTHWOOD INTERSECTS

NW 73D ST INTERSECTS
7318 Vargas Samuel ●
7224 Vacant
7400 Duran David R 587-2923
7401 Leonard Carol ● 587-3641
7406 Elliott John W ● 741-4951
7411 © Gillilliand K 587-8745
7412 Vacant
7426 Roath Sterling

STRUPWOOD CT -FROM 7100 GREGORY BLVD NORTH WEST

ZIP CODE 64133
7101 White Fred ©
7102 Rayford Paul 353-3750
7104 Young Mitchell © 358-5076
7105 Franklin Larry ©
7108 Lewis Lawrence L © 358-0940
7111 Campbell Arvil L © 353-1287
7112 Walker Odell I © 358-3109
7117 Jenkins Carl C Jr © 353-7117
7118 Sampson Ronald © 358-4922
CORRINGTON AV INTERSECTS

STUBBS RD -FROM 1 BLK NORTH OF E 92D SOUTH 2 EAST OF RAYTOWN RD

ZIP CODE 64138
9100 Kirby Frances 
9120 Shands
9121 Reardon Eug F 
9763-5365
E 92D ST INTERSECTS
9201★Ervin Sam J
9207 Stubbs Edna M 
9763-0744 9207 Stubbs Edna M © 763-0744
9211 Spohn Dale 765-3628
9215 Mackey John R © 763-6858
9216 Empson Geuane © 966-8151
9219 Kirkman Ruby J © 763-7322
9220 Irvin May Mrs © 761-4892
9221 Lilleston Marvin 765-1763
9300 Parr Paul L © 761-4446
9301 Pederson Russell H © 765-7318
9304 Sanders Steve 966-8463
9323 Anderson Gregg L 966-0166
9328 Long V E © 761-1030
9330 Thacker Wm R 761-7631
9331 Kovac Kathy A © 765-5730
9332★Strobel Ron © 765-7694
E BANNISTER RD INTERSECTS

SUMMER ST NW -FROM NW 75TH ST TER NORTH TO BELVIDERE PKWY

SUMMIT ST -FROM 800 W 10TH S

ZIP CODE 64105
W 12TH INTERSECTS
W 13TH INTERSECTS
W 14TH INTERSECTS
ZIP CODE 64108
S 16TH INTERSECTS
1613 Gonzalez Paul 842-1670
1614 Nieto Bob @ 421-1614

1615 ★Munoz Antonia 1616 Sierra Alfred 211-9058 1617 Vacant 1618 Vacant 1622 Vacant 1625 Rea Venancia © 471-4852 1626 Castillo Ignacio © 1628 Vacant

1629 Vacant 1630 Vacant

1000 vacant 1631 ★Guttierrez M T 1633 Silverheel Barbara M ⊚ 474-7822 1638 Gomez John M ⊚ 471-3027 1642 Morales Juan ⊚ 421-3996 1644 Allen John E ⊚ 221-3380 1645 Vacant

Vacant Apartments 1 Vacant 1 Vacant 2 Vacant 3 Vacant 1648 Vacant 1649 Vacant

1650 Vacant 1652 Vacant 1652 Vacant
1657★Zahner Mark ◎ 474-6235
1659 El Taquito restr 221-0247
1663 Mister Shoo's Tavern 421-3813
1663½ Fowler Laura 221-0026
1667 Jingles Market 471-0450
W 17TH INTERSECTS
1700 Van Mary L 472-4097
1701 Storage

1700 Valt Ma 1701 Storage 1702 Vacant 1704 Vacant

1704 Vacant 1706 Aguila Lucio 472-7215 1711 Under Constn 1714 Contreras Victoria 1715 Old World Antiques 472-0815 1718 Vacant 1720 Macias Dominga @ 421-0922

1720 Macias Dominga © 421-0922 1724 No Return 1726 Gabaree Clifton A © 221-3947 1730 ★Aranada Aurelio © 221-6497 1735 Posada Del Sol Apts 221-3537 NUMBERED IRREGULAR 511 ★Salinas O 421-7858

602★Fields Jack

602mrtelds Jack 207mcGudelia Judy Mrs 474-4517 208 Pena Ruth 221-2916 407 Collins Mary M 221-2935 209 Gonzalez Henrietta 221-4125 111 Pequeno Celia 421-0197 105 Bevenue A 421-0458 211mrten Maria

410★Rios Sal

211 ★Hentzen Maria
410 ★Rios Sal
102 No Return
103 ★Florez Jack 542-3097
101 ★Gutierrez Julia V Mrs 221-3537
202 Padilla Maria 474-9754
203 ★Jones Letha F 842-1436
204 ★Hernandez Ofelia 471-8017
607 ★Barbosa M 221-4560
304 ★Fernandez Modesta Mrs 421-5948
306 ★Robertson King Jr 842-8809
307 ★Hill Nelle G 474-7666
308 ★Joss Jessie Mrs 271-6541
309 ★Benton Wilma Mrs 471-5469
311 Roberts Alma 421-0765
605 Robinson Vernaro 474-1386
401 ★Zuniga Gloria Mrs 421-7102
402 ★Alvarez Julia Mrs 471-9106
503 ★Robinson Janice Mrs
509 Hernandez Maxine 474-6735
601 White S L 221-3529
603 Mischanko Pauline 474-1532
603 ★Rassaro Sam
610 Stroud Russell 471-1524

608★Rassaro Sam 610 Stroud Russell 471-1524 301 Lee Willie Mae 421-0266 104★Pacheco Richd 201 Vacant

206 Peterson Kathryn 283-3002 210 Zamroa Rita 842-0630 302★Medina Leona 471-3195 303★Zaccagnini Frank 842-8306 305★Zaccagnini Frank 842-8306 310 Arnold Vera 421-0293 403 Kuschel Sally 472-0319

405 Leonard

406★Fields Clementine 221-1375 408★Marquez Robt 409★Tiger Rosa L Mrs 472-5895 410 Vacant

410 vacant 501★Reyes Joe 471-4405 502★Munoz Gilbert O 474-5917 504★Aquino Juana

503 ★Aquino Juana
505 ★Rodriguez Sandy
506 ★Squires Ruby Mrs 471-3699
507 Salmander Maxine
508 Purdy Jerie L 474-9829
510 Stevens Ruby 421-6869
601 Vacant
604 Rios D 221-4464
606 Edwards Gina 474-5370
611 Mc Graw Douglas 283-3230
No Return
402 Corbett V M 474-0160
1736 Seigel Joe Mrs ⊚ 421-4993
1737 Villanueva Genaro ⊚ 474-4637
1740 Villanueva Victoria
1742 Vacant
1745 No Return

1745 No Return 1747 Aeling Jeff genl contr ⊚ 421-0579 1748 Quintero Conception O ⊚ 221-0307 W 18TH INTERSECTS 1810 Cabot Richd Clinic 471-0900

1810 Cabot Richd Clinic 471-0900
 Arrieas Auroa phys 471-0900
 Rethorst James L dentist 471-0900
 1811 Ibarra Jos P 221-2628
 1815 Castilleja Bernie 421-4877
 1817★Sheppard Jas P ⊚
 1819 Ramsey Wm A ⊚ 842-2651
 1822 Pacheco Victoria ⊚ 474-4235
 Medina Tony E ⊚ 421-3478
 1824 Vacant

1824 Vacant

1824 Vacant 1833 Harakas Peter 472-8495 1835 Davis Lorraine V Mrs © 471-0152 1837 Van Dyke Elman © 421-5323 1936 Switzer Schools 421-5242

W 20TH ST INTERSECTS

2004 Vacant 2005 Floors 1st Fl Martinez Pedro 421-0940 2d Fl Orozco John 2006 Howlett Theresa @ 221-8975

Floors
1st Fl Valdez Genovevn
2d Fl\*Simental Damian L

2009 Baldaso Louie
2011 Hernandez Ronald E 421-8160
2013 Lopez Silvino @ 474-7841
2015 Medina Sandra 221-3282
2017 Rushing Tresa @ 421-2077
Delgato Maria @ 471-8192
2018 Varent

Delgato Maria @ 471-8192
2018 Vacant
2019 Parra Josephine @ 842-8008
2020 Lopez Timotea T @ 471-0445
Bsmt Lopez Christopher Jr
2021 Apartments
1 Garcia Christopher
2 Perez Anette 221-7549
3 Enriquez Gale 472-4686
4 Vacant

2024 Meixueiro Fausto J @ 474-7273 2025 Sifuentes Tomasita Q Mrs @ 471-2038

Quijas Delfina Mrs 2029 Vacant

2032 Avila Frank © 221-0959 2034 Vacant

2034 Vacant
2035 Corona Louis ⊚ 474-8048
2037 No Return
W 21ST ST INTERSECTS
WEST PENNWAY INTERSECTS
2100 Vacant
2108 Villalobos Rosa

2112 Bermudez Acension © 2114 Vacant 2116 Morales Geo © 421-5634 Calderon Jos 421-3697

Calderon Jos 421-3697
2118 De Peralta Danl pntr 472-1018
2120 No Return
2122 Lopez John S 842-9487
2124 Munoz Raymond V 474-0855
2124½ Garcia Mary Grace
2128 Arzola Robt 471-1580
2130 Gomez Delores Mrs 221-8087
2132 Lopez Genovebo 842-5197
2d Fl Schempt
2143 Van Harlingen Jean A artist
472-4948
W 23D STREET TRFWY INTERSECTS
2301 Vacant

2301 Vacant 2305 Vacant 2305½ Vacant 2305½ Vacant

2307 Rivera Consuelo P 2309 Rios Helen © 471-6008 2309½ Zapien Utimio 471-7897

2311 Apartments 1st Fl No Return 2d Fl Lozano Rafael G @ 421-1229 2314½ Cortes Enrique 471-7125 2315 Vacant

2316 California Taqueria bar-tavern 474-5571 2322 Vacant

2324 Vacant SOUTHWEST BLVD INTERSECTS W 24TH ST INTERSECTS 2401 Vacant

2403 Vacant

2405 Vacant 2450 Support Resources Inc printing & mailing 283-1300 2459 Gannett Outdoor Co Of Kc

advertising 421-5720 W 25TH ST INTERSECTS

2500 Vacant 2514 Vacant

2516 Vacant 2520 Law Enforcement Equipment Co 221-2232 2524 Vacant

W 2011 INTERSECTS
W 27TH INTERSECTS
2802 Gonzales Joseph ©
2804 & Gamaz Tony
2806 Garcia Nucho © 531-5114
2808a Victor Rosco © 561-5150 2820 ★Pacino Lallo E @

2824 Tovar Alfredo © 561-6936 2826 Vacant 2828 Vacant

2826 Vacant 2836 Morales Alfonso ⊚ 561-5923 2840★Ortez Louis 2842★Carrillo Robt ⊚ 531-3426 2846 Ramirez Jesse R ⊚ 561-1716 2848★Gonzales Gilbert M ⊚ 561-6457

W 29TH INTERSECTS
PENNSYLVANIA VALLEY PL
2928 New Hope Baptist Church 531-2594
2932 Carrillo Steve © 753-0476

2932 Carrillo Steve © 753-0476
2936 Hergins Geraldine 561-7369
2938 Vacant
3020 K Y 102-K Y Y S F M 561-9102
3030 W D A F-TV 4 Taft TV & Radio
Inc 753-4567
3020 W D A F Radio A M 753-4567
3030 W D A F-TV 753-4567
Radio K Y 102 K Y Y S-F M
MADNES BLVD INTERSECTS

KARNES BLVD INTERSECTS

ZIP CODE 64111 AIT CODE 64111
W 31ST INTERSECTS
3112 Mendoza Pauline ⊚ 561-2830
3114 Mc Fadden John
3116 Weeks S M 753-1368

3118 Loredo
3120 Cedillo Jose P ⊚ 561-7409
3124 Lopez Natalie ⊚
3128 Cendejas Consuelo ⊚ 931-2487
3132 Henricks Richd ⊚ 753-5870
3144 Glavas Nick ⊚
3146 Vacant
W 32D INTERSECTS

w 32D INTERSECTS
3200 Vacant
3201 Penn Valley Community College
932-7600
Regional Police Academy sch
931-5273

931-5273
3202 Lemos Julian ⊚ 531-0518
3206 Nealy D 753-7427
3208★Carklin Paul 531-0492
3210 Gomez Vincent R Jr ⊚ 531-5091
3216★Acosta Mary
3220 Fernandez M R ⊚ 753-4858
3230 Nixon Anita 753-7426

3232 Apartments

(913)491 -8900

49



8906 WORNALL RD 444-3709

87

Specializing In Maa BUSINESS RINCESS GARDEN

& GROUP

4G WELCOME 8505 COLLEGE BLVD. OVERLAND PARK, KS. 339-9898

# CHARLES F. CURRY COMPANY MORTGAGE BANKERS

531

TEL. 471-8300 TEL. 649-4401



147

361-1400 Brookside

Better

451-4 Shannon

362-I Prairie

1732 OAK

> Safelite Auto



20 W. NINTH ST. 6580 W. 95th ST. (OVERLAND PARK, KANS.)

500 ER ST NW —FROM NW 75TH ER NORTH TO BELVIDERE

CODE 64152 larrero John J © lassey James L © 741-2486 Readding Jim © 587-0839 Clark Geoff A © 75TH TER INTERSECTS

TST -FROM 800 W 10TH S

CODE 64105 12TH INTERSECTS arcia Mick 471-6326 herra Alfred 211-9058 haxton Kathy J 474-7532 Accent Good News Church Wolfe Castillo Ignacio © 471-6305 scant ilverheel Jay © 474-7822 omez John M © 471-3027 orales Juan © 421-3996 omarr Maria © 221-3380

partments Bales Michael E stock

Villiamson Barbara S ⊚ 1 Taquito restr 221-0247 facant | facer Shoo's Tavern 421-3813 Vacant

Vacant
ingles Market 471-0450
Vacant
ITH INTERSECTS
P L Church
Upstairs Van Mary L
Vacant
Vacant
Vacant
Vacant
Vacant
Vacant
Correl Francis
Vacant
Contreras Victoria
Od World Antiques 472-0

Contreras Victoria
Old World Antiques 472-0815
Cariedaughter P E
Macias Dominga © 421-0922
Capular Linda R © 471-3020
Cabaree Clifton A © 221-3947
Calenzula Jesus J © 221-6497
Calenzula Jesus J © 221-3537
CALENTED IRREGULAR
SUITA Varez Julia ili\*Alvarez Julia 2º Fields Jack 421-3014 3º Fena Ruth 221-2916 o\*Barbosa M L 3º Gonzalez Henrietta 221-4125

ii Pequeno Celia 421-0197 16#Bevenue A 421-0458 Corbett V Ii Hentzen Maria

11 Hentzen Maria
10 Hurtado G
12 Benton W 471-5469
13 Indra Seria Q 221-8657
14 Floyd Ida M 471-6570
15 Floyd Ida M 471-6570
15 Padilla Maria 474-9754
15 Rosas Maria 471-2037
15 Vacant
17 Barker Henrienne

M Vacant

7 Barker Henrienne
Sarbosa Mary Hilda
Sarbosa Mary Hilda
SHeminger M
Sarbosa Mary Hilda
SHeminger M
SHeminger M
SHeminger M
SHeminger M
SHeminger M
SHernandez M
SHe

Peterson Kathryn

Zamara Rita

Medina Leonore
Zaccognini Frank
Castro Henry
Roberson King Henry
Hill Nelle
Goss Jesse
Arnold Vera
Kuschel Sally
Carter Chas

Carter Chas Fields Clementine

SOUTHWEST BLVD INTERSECTS
W 24TH ST INTERSECTS

408\*Padilla Maxine 409\*Pohlig J 410 Zuniga Manuel

501 \* Rodriguez S 502 Robinson Janice 504 Briceno Manuela 505 \* Smith M 506 Garcia Thos 507 Salmander Maurice

508 Purdy Jerie L 510 Stevens Ruby 601★Rios Sal 604★Rios D

606 Edwards Gina
611 Mc Graw Douglas

\*Munds D

\*Tiger R \*Ervin E

★Gutierrez Julia 1736 Seigel Joe Mrs ⊚ 421-4993 1737 Villanueva Genaro ⊚ 474-4637 1740 Vacant

1737 Villanueva Genaro Genaro 1740 Vacant
1740 Vacant
1742 Rowland John ⊚
1745 Ruiz Genaro
1747 Aeling Jeff contr ⊚ 421-0579
1748 Quintero Conception O ⊚ 221-0307
W 18TH INTERSECTS
1810 Cabot Richd Clinic 471-0900
1811 Ibarra Jos P 221-2628
1815 Castilleja Bernie 421-4877
1817 Camareno Pascual ⊚
1819 Ramsey Wm A ⊚ 842-2651
1822★Arguello Maria ⊚
Medina Tony E ⊚ 421-3478
1824 Linehard

1824 Linenard
18t Fl\*Kipp Albert
1835 Davis Lorraine V Mrs ⊚ 471-0152
1837 Van Dyke Elman ⊚ 421-5323
1936 Public Library (West Branch)

471-1591

B R A C Training Cntr bay matkowski 421-0837
WEST 20TH ST INTERSECTS

W 20TH ST INTERSECTS 2004 Vacant

2005 Floors
1st Fl Martinez Pedro
2d Fl\*Orozco John
2006 Howlett Theresa © 221-8975

rioors 1st Fl★Palacios Casandra 2d Fl★Gucman Francesco

2d Fl\*Gucman Francesco
2009 Baldaso Louie
2011 Hernandez Ronald E 421-8160
2013\*Lopez Silvino ⊚ 474-7841
2015 Medina Sandra
2017 Marquez Robt S ⊚
Delgato Maria 471-8192
2019 Parra Josephine ⊚ 842-8008
2020 Lopez Timotea T ⊚ 471-0445
Bsmt Lopez Christopher Jr
2021 Apartments
2021 Apartments

2021 Apartments
1\*Garcia Christopher
2 Perez Anette 221-7549
3 Enriquez Gale 472-4686

4 Vacant
STREET INTERSECTED
2024 Meixueiro Fausto J © 474-7273
2025 Sifuentes Tomasita Q Mrs ©
471-2038
2026 Cervantes

2026 Cervantes
Quijas Delfina Mrs
2029 Terreros Deloros © 421-1128
2032 Avila Frank 221-0959
2034 Vacant
2035 Corona Louis © 474-8048
2037 Pantoja Helen 471-3974
W 21ST ST INTERSECTS
WEST PENNWAY INTERSECTS
2100 Conzalez Frances

2100\*Gonzalez Frances
2108\*Villalobos Rosa
2112\*Bermudez Acension © 842-4890
2114 Under Constn
2116 Morales Geo © 421-5634
Calderon Jos 474-1943
2118 De Peralta Dani pntr © 471-2256
2120 Estavan Lupe 221-8896
2122 Lopez John S © 842-9487
2124 Munoz Raymond V © 474-0855
2124½ Garcia Mary
2128 Arzola Robt 471-1580
2130 Gomez Delores Mrs © 221-8087
2132 Lopez Genovebo 842-5197
2139 Vacant
2143 Van Harlingen Jean A artist 2100★Gonzalez Frances

2143 Van Harlingen Jean A artist 472-4948 W 23D STREET TRFWY INTERSECTS

2301 Vacant 2305 Vacant

2315 Vacant 2316 California Taqueria 474-5571 2322 Esparza Garage 471-8933 2324 Vacant

2401 Vacant 2403 Vacant 2405 Vacant

2450 Support Resources Inc printing &

mailing 283-1300
2459 Gannett Outdoor Co Of Kc
advertising 421-5720
W 25TH ST INTERSECTS
2500 D S T Inc 556-5300

2514 Vacant 2516 Vacant

2520 Law Enforcement Equipment Co 221-2232

2524 Honeybake Farms sandwich sup 474-6661

W 26TH INTERSECTS W 27TH INTERSECTS 2802 Gonzales Joseph ⊚

2804 Vacant

2806 Garcia Ignacio © 531-5114 2808 Orozco Victor 2810 Guerria Gilbert E © 561-5150 2820 Vacant

2820 Vacant
2824 Tovar Alfredo ◎ 561-6936
2826 Vacant
2828 Vacant
2836 Morales Alfonso ◎ 561-5923
2840 Ortiz Lou pntr ◎ 753-4008
2842 Fabian Nancy A ◎ 531-3426
2846 Ramirez Jesse R ◎
2848 Batrez Victoria ◎ 561-6457
W 297H INTERSECTS
PENNSYLVANIA VALLEY PL
2928 New Hope Baptist Church 531-2594
2932 Carrillo Steve ◎ 753-0476
2936 Vacant

2936 Vacant 2938 Vacant 3020 K Y 102-K Y Y S F M 561-9102 3030 W D A F-TV 4 Taft TV & Radio Inc 753-4567

3020 W D A F Radio A M 753-4567 3030 W D A F-TV 753-4567 Radio K Y Y S-F M KARNES BLVD INTERSECTS

ZIP CODE 64111 W 31ST INTERSECTS 3112 Mendoza Dennis ⊚ 561-2830 3114\*Mc Fadden John 3116 Weeks Susie M 753-1368

3118 Loredo 3120 Cedillo Jose P ⊚ 561-7409 3120 Cedillo Jose P ⊚ 561.7409 3124 Lopez Natalie ⊚ 753.7540 3128 Cendejas Consuelo ⊚ 931.2487 3132 Henricks Richd ⊚ 753.5870 3144 Glavas Nick ⊚ 3146 Flores Raul ⊚ 753.0316

W 32D INTERSECTS
3200 Wilkus Irene Mrs © 753-8486
3201 Penn Valley Community College
932-7600

Regional Center For Criminal Justice 931-5273 3202 Lemos Julian © 531-0518

3206 Alexander Crystal 3208★Tan Paul 931-2083 3210 Gomez Vincent R Jr ⊚ 531-5091 3216 No Return 3220 Fernandez M R ⊚ 753-4858 3230 Nixon Anita 753-7426

3232 Apartments
1 Naber Roger 931-5414
3 No Return

3236 No Return W 33D INTERSECTS

3312 Pierson Jeannine G 753-0669 3314★Lake James N II 3316 Thomas F T ⊚ 753-3895 3320 Sullivan John J Jr ⊚ 561-6975 3324 Villa Ignacia Mrs ⊚ 931-0451 STREET CONTINUED

STREET CONTINUED
3326 Kelley Leo J ⊚ 931-6005
3332 Clune Peter F ⊚ 531-4350
3334 Puga Rita ⊚
3336 Adams Della J Mrs ⊚ 561-3231
3340 Wucik Stanley ⊚ 531-0830

3344 No Return
3346 No Return
W 34TH INTERSECTS 3401 Iglesia Bautista Mexicana Church 561-5175

Apartments
1n★Webb Dennis R
2n★Guerra John 931-3283

2n★Guerra John 931-3283
No Return
sh★Samuel
2s★Coheler M
3s★Zanola Mary
Vacant
2nd Fl Vacant
1st Fl Shea Viola A ⊚ 753-4529
2nd Fl O'Brien Joseph L 561-2426
No Return

3419 No Return
3421 Vacant
3425 Johnston Dennis A electronics tech contr 531-5421
3433 Arth Marvin E 561-6178

3433b Merino A 3437 Santillan Gabriel 3438 Vasquez Jesse G © 561-5088

3439 Taylor L R 753-4402 3440 James Paul F ⊚ 931-4186 3441 No Return Aguirre Michl 753-8093 3444 No Return

W 35TH ST INTERSECTS W 351H 51 INTERSECTS 3512 Vacant 3514 Vacant 3516 Cresthaven Nursing Home 931-4024 W 36TH ST INTERSECTS

3600 Vacant
3604 Houchen James V 

561-9840
101 Vacant
103 Kartrude Charles E 931-8258

201 Vacant 203 Brull Bernard 753-4645

49

87

203 Brull Bernard 753-4645
3607 Apartments
102 Desnoyers
202 Vacant
10 Roose E I Mrs 531-3369
302 Summers Harold B 531-1627
303 Hinton Ralph L 756-0983
3617 Alpers Nancy 753-6273
3623 Apartments
1\*Sims N E 561-6042
3\*Duncan Biddy
3625 Apartments

Apartments
1 Wilson Frank 531-1964
2 Knight Bryce M 753-5521
2 Wiederkehr
3 Wolf V

3629 Apartments 1★Trent Edward 2 Brown Ernest E 531-1255 3 Foster P 4★Bridgman Harry B

4★Bridgman Harry B
5 Fox
6 Vacant
VALENTINE RD INTERSECTS
636 Summit Ridge Apartments 561-3390
101★Williamson B Maurice
102★Villirillo Nance
103★Atkinson C E 531-6869
104 Lies Michl 561-3390
201 Vacant
202 Brown Barbra 756-1884
203★Stephens Matt
204★Cole P
301 Edwards Teresa M
302★Lee John E
303★Dyer E
304 Williams Karlos
640 Amherst Apartments

304 Williams Karlos
3640 Amherst Apartments
101\*Stinson Johnny
102\*Hinton Glen
103 Jefferson B 756-0658
104\*Spence Cyn
201\*Paziresh M
202\*Koerperich R
203 Greer Ruth 753-7216
204\*Hakata Christopher
301\*Perkins Willinda
3642 Amherst Apartments
302\*Pihl Toni
303\*Wilkerson W
304 Kahmann S

303\*Wilkerson W
304 Kahmann S
3651 La Turin Milton D ⊚ 931-7268
3653 Todd Edw L ⊚ 487-0557
3655 King Geo B ⊚
3657\*Moore J
3669 Under Constn
3660 Roanoke Manor nursing home
753-6566
W 37TH ST INTERSECTS
3700 Coleman J 561-9480
3701 Valentine Video video rentals
561-3701
3701a A.Pain-Less-Way Hair Removal
& Tan Salon
3703 Performance Three alcoholics
anonymous
3705 Columbia School Of Broadcasting sch
561-3422

561-3422

3707 Valentine Suites real est mgmt 931-6300

931-6300
3708 Apartments
101 Moody
102 Valdivia
103 Eisterhold M J 561-8956
104 Vacant
201 Eilte
203 Owen Funice 753 4018 203 Oman Eunice 753-4018 2004 \*Burgess 301 Nace 302 Asbury Virginia D 753-5668 303 Kline

303 Aline
304 Burgman
3709 National Building Cleaning Co jan
serv 753-0333
3709a W A Composition typesetting
931-4006

931-4006
3710 Vacant
202 Dullenty Ed 561-4057
3711 Midwest United florist 931-9349
3712 Patti Victor L Jr ⊚ 931-6060
3713 Apartments
101 Wilson
102 Mathews
102 Moreno Susan M 561-4398
103 Turner Jackie 753-1091
104 Laury G

104 Laury G 201 Wiser

202★Dewitt J

"GIVE US A BREAK"

삨

ä

Serporation ks. 63rd and Holmes ?

Insurance Co Motor Banks, 6

Deposit I

Member Federal

363-4400

ᆵ

ĸ **63rd** 

SQUARE FE SPACE AVA ON (NKC)

,000,000,

Kansas

# International Brotherhood Of Electrical Workers Local No. 124 AFFILIATED WITH AMERICAN FEDERATION OF LABOR (C.I.O.)

REPRESENTING SKILLED CRAFTSMEN

301 E. 103d ST. TER., P.O. BOX 8727

H3 Carmen Robt H5 Vacant H7 Vacant

H9 Vacant H11 Soto Alberto 483-5627 560 Stonewall Ct Apts C1 Folsom Robt F 483-3526 C3 Cordell J D

C3 Cordell J D
C5 Ray Kelly
C7 No Return
C9 Vacant
C11 Ayer Vada
561 Stonewall Ct Apts
H2 Goldberg Pauline 483-1962
H4 Hernandez Betty
H6 Vacant

2 Stonewall Ct Apis B2 Burins Steve B4 Lockhart Cindy B6 Fearis Fay Mrs 483-2509 B8 Albin Joyce L 241-7313 B10 Babcock Marjorie B12 Vacant

B12 Vacant
3 Stonewall Ct Apts
G1 No Return
G3 Embry Ada 483-2665
G5 Wilhite Lloyd 231-0353
G7 Dixon Adeline
G9 Sanchez Rafael
G11 Vacant

G11 Vacant
564 Apartments
B1 Vacant
B3 Allison Harry
B5 Myer Mary C
B7 Oswald Layton
B9 Davis Ruby
B11 Eden Linda
565 Apartments
G2 Battaglia Joe F 483-6042
G4 Bivona Joseph A
G6 Mc Carthy James J Jr
G8 Harbison Deloris
G10 No Return
G12 Morton Mary
566 Apartments

566 Apartments
A2 Fox Georgia A 231-5693
A4 Powell Mary K
A6 Walker Gladys 231-1935
A8 Vacant

A8 vacant
A10 Brown Thos H
A12 Sawyer Robt C 231-8350
7 Apartments
F1 Gibbs Richd P

F3 Shields Francis E F5 Hatfield Jewel 231-7092 F7 Murphy Robt F9 Vacant

F9 Vacant
568 Apartments
A1 Stewart Maxine
A3 No Return
A5 Waltermate Clyde
A7 Finley John A 231-1395
A9 Flynn Therasa
A11 Hall Bruce
569 Stonewall Court Apartments
F2 Silvas Rafael
F4 Vacant
F6 Byxbe Mildred 231-6477
F8 Kidd Maude 483-3654

F8 Kidd Maude 483-3654 F10 Rumsower Joan F F11 Vest Diana L 483-7029

STRATFORD RD —FROM 5900 WARD PKWY SOUTHWEST AND WEST

F12 Hannon Anita Bsmt Vacant

H6 Vacant H8 Mc Cool Norma J H10 Ashford Ryan

H12 Leap Susan Vacant 562 Stonewall Ct Apts

G11 Vacant

TEL. 942-7500



1 780

STONEWALL CT—Contd C10 No Return C12 Vacant 559 Stonewall Ct Apts H1 Florez Jack 231-3421

STRATHBURY AV N —FROM NW 64TH ST NORTH AND WEST

ZIP CODE 64151 5601 Haynes J H © 587-0712 5602\*Harris James 587-2485 5603 Wheat Steven M 587-8754 5604 Hastings Michl D 587-0671 5605 Asplund James © 741-8862 5606 Agins Judi L 587-2694 5606 Agins Judi L 587-2694
Buchs Randy N
5607 Asplund Fred E ⊚
★Asplund Terry L
5608 Cook Darlene R 587-0904
5609 George Dwight K 741-4764
5610★Mc Pherson Jeffrey 741-1392
5611 Eller Roy J ⊚ 741-6775
5612★Jones Cheryl 741-8269
5613 Murphy Dennis K 741-7308 5614 \* Robinson J A © 741-4119 5615 Vacant 5616 \* Magruder Richard A 741-1792 5617★Pate Peggi ⊚ 741-2956 5618 Kobos D S 741-8978 5619★Smith Robt C 741-9635 5620★Mayo J 741-1978 5621 Smith Charles L 741-5015 5622 Wilson J K 741-1620

NW 73D ST INTERSECTS 7318★Vargas Samuel ⊚
7324★Linam John H 587-1304
7400★Waakland Darrell R ⊚ 587-0678
7401★Watkins Robert R ⊚ 587-1439
7406★Johnson L J ⊚ 587-1989
7412 Ufferman Kenneth ⊚ 587-9120

ZIP CODE 64133 ZIP CODE 64133
7100 Vacant
7101 White Fred ©
7104 Young Mitchell © 358-5076
7108 Lewis Lawrence L © 358-0940
7111 Campbell Carolyn © 353-1287
7112 Walker Odell I © 358-3109
7117 Jenkins Carl C Jr © 353-7117
7118 No Return
CORRINGTON AV INTERSECTS

ZIP CODE 64138
9100 Kirby Frances © 966-8685
9120 Ross John 763-5365
9121 Reardon Eug F © 763-5365
E 92D ST INTERSECTS
9201 Williams Don R © 765-1966
9207 Stubbs Edna M © 763-0744
9211\*Spohn Bill 765-3628
9215 Williams Forrest G © 763-9421
9216 Empson Gevane © 966-8151
9219 Kirkman Walter S © 763-7322
9220 Irvin Alvis F © 761-4892
9221\*Lybarger Ronald
9300 Parr Paul I. © 761-4446
9301 Brewer O G © 763-3275
9304\*Van Hoozer Jack 763-4741 PKWY SOUTHWEST AND WEST

ZIP CODE 64113

1200 Huebner Wm L @ 444-2649

1206 Bernard Wm T @ 333-3353

1207 Steele Donald B @ 444-0859

1208 O'Laughlin Geo T @ 363-1429

1211 Johnson Perry E @ 444-0859

1212 Martin John T @ 333-4263

1215 Hard Benj F 523-4111

1216 Scott Geo P @ 444-4815

1218 Thacker Ralph A @ 444-0878

1220 Mullin M Celeste Mrs @ 444-1355

1221 Biggar Edw S @ 444-0858

1224 Robinson Margt B Mrs @ 523-8728

1225 White Frank P @ 444-5831

1227 Mc Carty Jack R @ 361-1246

1232 Dolan W Patk @ 361-930

1233 Dean Frank J Jr @ 444-9472

1240 Field Delbert H @ 444-3004

1241 Pace James P @ 361-8515

1244 Mc Whirter A Cooper Jr @ 444-4416

1245 Gusewelle Charles W @ 333-0994

1248 Hunzicker Warren J @ 363-2688

1249 Mohr Lewis S @ 444-2669

1252 Johnson Thos G @ 333-3622

1255 Schultz Linda A 333-3565

1259 Hubbard Wm S @ 444-8002

1262 Craft John C @ 363-1173

1263 Freilich Robt H @ 333-8448 9301 Brewer O G ⊚ 763-3275 9304★Van Hoozer Jack 763-4741 9322 White Dennis 9328 Long Virginia E ⊚ 761-1030 9330 Thacker Wm R ⊚ 761-7631 9331 Mackey Kenneth 761-4954 9332 Rice Genevieve Mrs ⊚ 761-7421 E BANNISTER RD INTERSECTS

ZIP CODE 64152
7509 Marrero John J ©
7513 Modrcin Ida Mrs ©
7514 Hilton Donald W © 741-0543
7515 \*Armentrout Donald © 741-9354
7517 Knouse Craig © 587-8179
NW 75TH TER INTERSECTS

SUMMIT ST -FROM 800 W 10TH S

ZIP CODE 64105 W 12TH INTERSECTS W 13TH INTERSECTS W 131H INTERSECTS 1308 Vacant 1312 Sisco Elmer W 14TH INTERSECTS ZIP CODE 64108 S 16TH INTERSECTS S 16TH INTERSECTS
1613 Gonzolas Paul 842-1670
1614 No Return
1615 Monger Joy 471-4154
1616 Garcia Nicholas 421-5080
1617★Salcido Olivia
Bsmt★Coria Alina
1618★Rivera Carmen
1622 Church Of God Of Prophecy
1625 Rea Venancio ⊚ 471-4852
1626 Cacillo Impacio ⊚ 471-4852

1626 Castillo Ignacio © 471-6305 1628 Vacant 1630 Croney Noll E 474-3083

1631 ★Cervantes Miguel 1633 Vacant 1638 Comez John M ◎ 471-3027 1642 Morales Juan ◎ 421-3996 1644 Allen John E ⑨ 221-3380 1645 Dobbin Danl

1646 Vacant 1647 Bales Lenord 842-0695 1648 Vacant 1649 Hatchel Wilburt L 471-1729 1650 Hatfield Apartments 471-2865 1★Mauser Kenneth 2 Hatfield Herbert © 471-2865

2 Matter Herbert ©
3 Mattox Gene
4 Herrera Albert
5 Foster Emmit
6 Jennings Everett W
7 Vacant

7 Vacant
8 Shrimpskin
1657 Nipper Jesse T ⊚ 221-2966
1659 El Taquito restr 221-0247
1663 Westside Democratic Club 471-8814
Linda's Tavern 421-9684
1663½ ★Mc Donald Charles 471-4716

1667 Jingles Market 471-0450 1668 Vacant W 17TH INTERSECTS

w 1714 INTERESTS 1700 Spiritualistic Church 1700½ Vacant 1701 Flor De Mayo sls mexican prod 474-5113 1702 Wyatt Television serv & repr 842-4064

842-4064 1702½ Vacant 1704★Houston Mattie Rear★Cotrel Francis 1706 Madrigal Albert 471-4536 1710 Vacant

1710 Vacant 1711 Baron Distributing Co 1714 Contreras Victoria 1715 Wholesale Warehouse 221-9380 1718 ★ Mariedaughter P E

1718★Mariedaughter P E
1720 Vacant
1724 Aguilar Linda R ⊚ 471-3020
1726 Gabaree Clifton ⊚ 221-3947
1730 Valenzula Jesus J ⊚ 221-6497
1736 Seigel Mary D Mrs ⊚ 421-4993
1★Villanueva Genaro ⊚ 474-4637
1742 Rowland John ⊚
1745 Ruiz Genaro
1747 Apartments

1747 Apartments
Summit Apts 421-9648
101★Summit Grover 421-9648
203★Armstrong Joseph
202★Makley Frank
204★Tuller Wm
301★Chrisp Eldon
303★Wright Robt
1748 Quintero Conception O ② 221-0307
1752 Bryant Clifford E ③ 471-0537
W 18TH INTERSECTS
1810 Cabot Richd Clinic medical 471-0900
Cabot Richd Childrens Clinic
471-0626
1st Fl Carter Rhoda J Mrs 1747 Apartments

Cabot Richa Childrens Clinic
471-0626

1st Fl Carter Rhoda J Mrs
2d Fl\*Ruiz Ed 221-6471

1815\*Castilleja Bernie 421-4877

1817 Camareno Pascual ©

1819 Ramsey Wm A © 842-2651

1822 Pacheco Victoria Mrs © 474-4235

Zamora Rita 842-0630

Herrera Inez © 221-0644

1st Fl\*Bocanegra Gloria 842-2057

2d Fl Alvarez Victor

1835 Davis Lorraine V Mrs © 471-0152

1837 Van Dyke Elman © 421-5323

1936 Public Library (West Branch)
471-1591

West Side Community School

West Side Community School 421-1458 WEST 20TH ST INTERSECTS

W 20TH ST INTERSECTS 2004 Vacant 2d Fl Orozco John 421-0263 2d Fl Orozco John 421-0263 2006 Howlett Theresa ⊚ 221-8975 1st Fl\*Lopez Francisco 474-9515 2d Fl\*Palacio 2009 No Return (2009-2013) 2015 Medina Chris 474-9063 2017 Gonzales Eva Mrs ⊚ 2018★Arvizo Gilberto Bsmt★Hernandez Lionel 221-0765 2019 Parra Josephine © 842-8008 2020 Lopez Timotea T © 471-0445 Rear Lopez David 421-4308 2021 Apartments
1 Pantoja Helen Mrs
2 Vacant

4 Orozco Syvlia M 221-0889 STREET CONTINUED

4 Orozco Syvlia M 221-0889

STREET CONTINUED

2023 Vacant

2024 Meixueiro Fausto © 474-7273

2025 Sifuentes Gus V © 471-2038

1st Fl\*Macias Desidero

Bsmt Quijas Delfina Mrs

2029 Terraros Delores Mrs © 421-1128

2032 Avila Frank © 221-0959

2034 Apartments

Vacant

2035 Ibarra Angela © 474-8048

Corona Louis

2037 Vacant

W 21ST ST INTERSECTS

WEST PENNWAY INTERSECTS

2100 Penn Market 471-9175

2100 V₂ No Return

2108 Thornton Venus Mrs 421-3733

2112 Yerian Wm V © 842-6892

2116 Morales Geo ③ 421-5634

Calderon Jos 842-5462

2118 De Peralta Danl ©

Bsmt Vacant

1210 ★ Estavan Lupe

2122 Lopez John S ⑥ 842-9487

2124 Munoz Raymond V ⑥ 221-2869

2128 Arzola Robt

2130 Gomez Delores Mrs ⑥

21312 Lopez Genovebo 842-5197

2139 La Terraza Club non profit

recreation org 842-1624

2139 La Terraza Club non profit recreation org 842-1624 2141 Eltapatio Arcade amusement pl

2141 Eltapatio Arcade amusement pl.
474-8864
2143 El Tapatio restr 471-8926
W 23D STREET TRFWY INTERSECTS.
2301 Vacant
2301½\*Parra Robt H
2305 Zapien Raphael 221-9813
2305½\*Esteban Myrna
2307 Rivera Robt © 471-0950
2309 Rios Helen © 471-6008
2309½ Zapien Utimio 471-7897
1st Fl Sanchez Jesus © 221-7297
2d Fl Lozano Rafael 421-1229.

2d Fl Lozano Rafael 421-1229
2314 Vacant
2314½ Ramirez Bernardo
\*Cortes Enrique
\*Hernandez Tony
2316 Beam Construction Co 471-6282
2322 Thomas Wesley Garage 471-5933
Vacant

Vacant No Return

2324 Vacant

2324 Vacant
2326 No Return
2335 Chihuahua Mexican Restaurant
2337 Vacant
SOUTHWEST BLVD INTERSECTS
W 24TH ST INTERSECTS
2401 Gelco Rent-A-Car 474-4209
2405 Westside Employment & Training
Center 842-7262
2450 Industrial Bearing Transmission
471-6616

2450 Industrial Bearing Transmission
471-6616
2459 Eller Outdoor Advertising Co Of K C
421-5720
W 25TH ST INTERSECTS
2500 Realex Corporation export 842-8092
Bakan Plastics (Div Of Realex Corpo
842-8092
Real Kill household products
842-8092

842-8092

Florida Plastics (Corporate Ofc) 842-8092 2514 Home Of Tile Inc The mfrs 421-825 2516 Reavis Products Inc Co hand trucks 421-6751

Ulrich Arlon K tax serv 421-6332 2520 Vacant 2522 Vacant

2524 Honeybake Farms sandwich sup 474-6661

W 26TH INTERSECTS
W 27TH INTERSECTS
2802 Vacant
2804 Gomez Tony ©
2810 Guerra Gilbert E © 561-5150
2814 Vacant
2820 Garrie B

2810 Guerra Gilbert E © 561-5150
2814 Vacant
2820 Garcia Herman 531-7436
2824 Vovar Alfredo © 561-6936
2826 Vacant
Garcia Thos J 756-1221
2836 Morales Alfonso © 561-5923
2840 Ortiz Lou 753-4008
2842 Robles Carmen Mrs ©
2846 Ramirez Jesse R © 931-2076
2848 Batrez Victoria C Mrs © 561-6457
W 29TH INTERSECTS
PENNSYLVANIA VALLEY PL
2928 New Hope Baptist Church 531-2594
2932\*Carrillo Steve 753-0476
2936 Hergins Homer N © 561-7369
2938 Hernandez Esperanza Mrs 753-4551
3030 Taft Broadcasting Co 753-4567
W D A F Radio A M 753-4567

STATE LINE INTERSECTS

ZIP CODE 64151 NW 64TH ST INTERSECTS 6400 Ford Albert E © 741-4715 NW 64TH TER INTERSECTS

STRATHBURY ST N —FROM NW 56TH NORTH 5 WEST OF NW US

5622 Wilson J K 741-1620
5623 Newmyer Doris R Mrs ⊚ 741-5259
5624 No Return
5625 Spotts James V 741-4324
5627★Black Glenn W 741-1069
5629★Oshaunesy R 741-2332
5631 Vacant
5633 Spencer Lloyd V ⊚ 741-2058
5635★Robinson Robbie
N NORTHWOOD INTERSECTS

STRUPWOOD CT —FROM 7100 GREGORY BLVD NORTH WEST

STUBBS RD —FROM 1 BLK NORTH OF E 92D SOUTH 2 EAST OF RAYTOWN RD

SUMMER ST NW —FROM NW 75TH ST TER NORTH TO BELVIDERE PKWY

000 8

\$4

8

TAK O SERVICE

CHE SUNG IN WALLE

LEGALS HANDLED **PROMPTLY** AND **CORRECTLY** 

CLASSIFIED

**OUR ADS** REALLY DO THE JOB

DIAL

254-8600 321 W. Lexington Ave. P.0. **Box 458** Independence.

Mo. 64051

**60** RETAIL LOCATIONS

1111 GRAND AVENUE

SHOPPING CENTERS

MOSELEY& COMPANY

"NOTHING BUT BUSINESS PROPERTIES"

**OFFICES** INDUSTRIAL SITES

TEL. (816) 842-7765

522

N STRATHBURY AV—Contd NW 64TH ST INTERSECTS 6400 Ford Albert E @ 741-4715 NW 64TH TER INTERSECTS 7401 No Return

0

# STRATHBURY ST N —FROM NW 56TH NORTH 5 WEST OF NW US HWY 71

ZIP CODE 64151
5601 \*Branson Michl W 587-0789
5602 Noble Tom 741-1925
5603 \*Wheat Steven M 587-8754
5604 \*Murphy Michl
5605 Asplund James E © 741-8862
5606 Vacant 5606 Vacant
5607 Asplund Fred E ⊚ 741-9342
Asplund Terry L
5608 Estrada Diana Mrs 741-4425
5609★Webb Richd E 741-0432
5610 Ewert Steph M ⊚ 587-8532
5611 Eller Roy J ⊚ 741-6775
5612★Mc Kahan Wm 587-9890
5613 Murphy Dennis K
5614 Vacant
5615★Dickey James D 587-8962 5613 Murphy Dennis K
5614 Vacant
5615\*Dickey James D 587-8963
5616\*Colvin Phil
5617 Gerke David ⊚ 587-8417
5618 Kobos O S 741-8978
5619\*Dennis J F 741-2337
5620\*Graf Rita Mrs
5621 Smith Charles L 741-5015
5622 Vacant
5623 Newmyer Doris R Mrs ⊚ 741-5259
5624\*Pollard Willa B Mrs
5625\*Spotts James V 741-4324
5627 Griffin Franklin D
5629 O'Shaunesy Robt J ⊚ 741-2332
5631 Vacant
5633 No Return
5635\*Tobin Beverly E
N NORTHWOOD INTERSECTS

### STRUPWOOD CT -FROM 7100 GREGORY BLVD NORTH WEST

ZIP CODE 64133 7101 White Fred © 7104 Mohammad Nathl 7108 Lewis Lawrence L © 358-0940 7112 Walker Odell © 358-3109 7117 Porter John W © 353-7117

# STUBBS RD —FROM 1 BLK NORTH OF E 92D SOUTH 2 EAST OF RAYTOWN RD

ZIP CODE 64138
9100 Evans Harold T Rev ◎ 763-4925
9120\*Donland Arth
9121 Reardon Eug F ◎ 763-5365
E 92D ST INTERSECTS
9201 Williams Don R ◎ 765-1966
9207 Stubbs Wm F Jr ◎ 763-0744
9211\*Spohn Dale ◎ 765-3628
9215 Williams Forrest G ◎ 763-9421
9216\*Williams Forrest G ◎ 763-9421
9216\*Williams Craig ◎
9219 Kirkman Walter S ◎ 763-7322
9220 Irvin Alvis F ◎ 761-4892
9221\*\*Spryan D ◎ 966-8163
9300 Parr Paul L ◎ 761-4446
9301 Brewer O G ◎ 763-3275
9304 Van Hoozer Claudell Mrs ◎
763-4741 ZIP CODE 64138 763-4741 9323 No Return 9323 No Return 9328 Long Virginia E ⊚ 761·1030 9330 Thacker Wm R ⊚ 761·7631 9331 Aulgur Robt F 763·1863 9332\*Rice Christopher ⊚ 761·7421 E BANNISTER RD INTERSECTS

# SUMMER ST NW -FROM NW 75TH ST TER NORTH TO BELVIDERE PKWY

ZIP CODE 64152 7509 Marrero John J © 741-4681 7513 Modrcin Ida Mrs © 7514 Hilton Donald W © 741-0543 7515 Armontrout Donald © 741-9354 7517 Knouse Craig © NW 75TH TER INTERSECTS

#### SUMMIT ST -FROM 800 W 10TH S

ZIP CODE 64105 W 12TH INTERSECTS W 13TH INTERSECTS Apartments
1 Vacant 2 Vacant 3 Vacant
4 Vacant
1312\*Bryant Wanda 471-1519
1316 Apartments 1330 Apartments
W 14TH INTERSECTS
ZIP CODE 64108
S 16TH INTERSECTS

1612 Swan Wanda Mrs 221-4578
1613 Wiese Henry S ⊚ 421-7465
1614 Nieto Frank S ⊚ 842-4581
1615★Facundo John 842-3498
1616★Garcia Nicholas
1617 No Return
Bsmt No Return Bant No Return
1618\*Tucker Russell

\*Jones Charles 474-4394

\*Lawrence Virgil 1621 Apartments
1622 Church Of God Of Prophecy
1625 Rea Venancio ⊚ 471-4852
1626 kRose David L ⊚ 474-6299 1628 Vacant 1629 Vacant 1629 Vacant
1630 Croney Jesse
1631 Renfro Stanley ⊚ 842-1849
1633★Schoettlin Fred 471-2439
★Bales Leonard F 842-4921
1638 Gomez John M ⊚ 471-3027
1642 Morales Juan ⊚ 421-3996
1644 Allen John E ⊚ 221-3380
1645 Vacant
Vacant Vacant No Return \*Crum Bill 1650 Hatfield Apartments 471-2865 1 Vacant 1b Chessari Sam 1 Volume

1 Volume

1 Volume

1 Volume

1 Volume

2 Hatfield Herbert 

3 Mattox Gene

4 Whittaker Helen M

5 Foster Emmett D

6 Jennings Everett W

7★Brile Anthony

8 Vacant

1657 Nipper Jesse T 221-2966

1659 Midwest Repair air reduction equip repr 471-4066

1663 Westside Democratic Club 471-8814

Linda's Tavern 421-9684

Membrillo Isodor 

1664 True's Tavern 471-5770 True's Tavern 471-5770

1664 True's Tavern 471-5770
1666 Vacant
1666 Vacant
1667 Jingles Market 471-0450
1668 Vacant
W 17TH INTERSECTS
1700 Spiritualistic Church
1700½ Brown Robt E 221-1960
1701 La Flor De Mayo sls mexican prod
474-5113

1702 Wyatt Television serv & repr 842-4064 1702½ Vacant 1704 Vacant

Vacant 1706 Killet Alice 471-6866 1710 Vacant

Vacant 1711 Vacant

Vacant K C Sign Supplies Inc 221-4126 Meixueiro Fausto J ⊚ 471-1798

1730 Apartments
2 Vacant
1724 Aguilar Linda S © 471-3020
1726 Gabaree Charles L
1728 Hahn Fredk E 1730 Valenzula Jesus J

1736 Seigel Mary D Mrs @ 421-4993 1737 Apartments 1 Vacant 2 Vacant

3 Vacant
4 Vacant
4 Vacant
1740 Cecil Lester L ⊚ 421-2466
Hatchell Florence Mrs 471-1729
Hatchell Wilburt Jr 471-1729
1742★Rowland Dennis R 471-0119
1745 Almedo
1747 Apartments
Bsmt Albrbaugh Donald
201★Mondosa Oscar
203★Mondose Edw O
204 Tullar Wm C
205★Alumbaugh Don
301 Wilson Gene
302 Vacant
303★Stewart Kathy

302 Vacant
303 #Stewart Kathy
Bsmt Storeroom
1748 Quintero Manuel R © 221-0307
1752 Bryant Clifford E © 471-0537
W 18TH INTERSECTS

Cabot Richd Clinic medical 471-0900 Cabot Richd Childrens Clinic 471-0626

1st Fl Carter Rhoda J Mrs 2d Fl Mea Meredith 471-7254

2d Fl Mea Meredith 471-7254
1815 Vacant
1817 Camareno Pascual ©
1819 Ramsey Wm A © 842-2651
1822 Pacheco Victoria Mrs © 474-4235
Lopez Juan
1824 Vacant
Barrera Manuel M © 842-9547
1833 \*Santillian Adelle B
1835 Davis Lorraine V Mrs © 471-0152
1837 Van Dyke Elman © 421-5323

1936 Public Library (West Branch) 471-1591

West High School 421-1458 W 20TH ST INTERSECTS

2004 Vacant 2005 Orozco John 421-0263 2005 Orozco John 421-0263 2006 Howlett Carter E © 221-8975 2007 Lopez Robt 474-8304 Garcia Guadalupe V 221-7659 2009 Baldasso Louis R 2011 Hernandez Gregoria Mrs 421-6183 2013 Amador John © 421-4852 2014 No Return 2015★Alvarez Vince P ⊚ 421-7745 2016 Vacant

2016 Vacant 2017 Gonzales Eva Mrs ⊚ 2018 Mora

2018 Mora
Bsmt Comacho Adolpho 842-7680
2019 Parra Adolph É ⊚ 842-8008
2020 Lopez Christopher V ⊚ 471-0445
Rear Lopez David 421-4308

2021 Apartments
1 Pantoja Helen Mrs 471-4441
2\*Alvarez Alf
3 Vacant

o vacant
4\*Orozco Joseph 221-0889
STREET CONTINUED
2023\*Palacios Cassandra 474-3012
2024 Vacant
2025 Signatur

2025 Sifuentes Gus V @ 471-2038 2026 Mosqueda Primativo 471-4055 Rear Quijas Delfina Mrs 471-2556 Castilleja 2029 Terraros Delores Mrs @ 421-1128 2031 Vacant

2032 Avila Frank @ 221-0959 2 Avia Frank © 221-0959
4 Apartments
Union Cultural Mexicana Club club
421-7892
2 Silva Ysidoro

2 Shva Taldoro 3 Luis R R 471-9669 4 Vacant 5 Vacant

6 Vacant

2035 Ibarra Angela @ 474-8048 \*Corona Louis @ 2037\*Sanchez Antonio @ 2039 Vacant

2039 Vacant
W 21ST ST INTERSECTS
WEST PENNWAY INTERSECTS
2100 Penn Market gro 471-9175
2100½★Villalobos Octavio 221-2371
2108 Thornton Venius Mrs 421-3733
2112 Yerian Wm V ⊚ 842-6892
2116 Martinez Joseph

2118 De Peralta Danl © Rear Vacant

120 ★ Estavan Lupe Mrs 221-8896 2122 Lopez John S ⊚ 842-9487 2124 Munoz Raymond V ⊚ 221-2869 2128 ★ Arzola Robt

2128\*Arzola Robt
2130 Gomez Delores Mrs © 221-8097
2132 Lopez Genovebo 842-5197
2139 U C M Auxiliary Corp non profit
recreation org 842-1624
2141 No Return
2142 Vocaturn

2143 Vacant
W 23D STREET TRFWY INTERSECTS

W 23D STREET TRFWY INTERS: 2301 ★ Guerra Carmon E 2301 ★ Parra Robt H 474-9140 2303 Vacant 2303 ★ Harakas Petro 221-5036 2305 Zapien Raphael 221-9813 2305 ★ Calderon Joseph V 842-9004 2307 ★ Kerns Robt 221-0272 2309 Rios Helen © 471-6008 2309 ½ Zapien Utimio 471-7897 2311 Sanchez Jesus © 221-7297 Lozano Rafael 421-1229 2314 Vacant

2314 Vacant

2314 'A Ramirez Bernardo © 471-7125 Sanchez Jose 2316 Beam Construction Co 471-6282 2322 Esparza Andy Garage

∠ Esperza Andy Garage
Apartments
1★Esparza Carlos
2★Ezparza Andres C 471-3395
3 Vacant
4 Vacant
5 Vacant
4 Vacant

2324 Vacant 2326 Vacant

2326 Vacant
2335 Chihuahua Mexican Restaurant
2337 Vacant
SOUTHWEST BLVD INTERSECTS
W 24TH ST INTERSECTS
2401 Feld Rent-A-Car 474-4200
2405 Human Resources Employment &
Training Systems 842-7262
2450 Industrial Bearing Transmission
471-6616 471-6616

2459 Eller Outdoor Advertising Co Of K C 421-5720 W 25TH ST INTERSECTS

2500 Realex Corporation export 842-8092
Bakan Plastics (Div Of Realex Corp)
842-8092 Realkill household products 842-8092
Florida Plastics (Corporate Ofc)

842-8092
2514 Home Of Tile Inc The mfrs 421-6265
2516 No Return

Reavis Products Inc Co hand trucks
421-6751
Ulrich Arlon K tax serv 421-6332
2520 Pan Products Distributors Inc auto
sound equip als 421-4200
2522 Vacant Honeybake Farms sandwich sup 474-6661

W 26TH INTERSECTS W 27TH INTERSECTS 2802 Liberty Arth @ 531-1018 2804 Gomez Tony @ 753-8497 2806 No Return 2804 Gomez Tony © 753-8497
2806 No Return
2808 Orozco Victor ©
2810 Vicencio Theresa Mrs © 561-9233
2814 Piseno Yolanda ©
2820 Esquivel Othelia Mrs 931-7655
2824 Tovar Alfredo © 561-6936
2826 Cabraro Robt
Vacant
28264 Vacant
28264 Vacant

28264 Vacant
2828 Aquino Senovia Mrs 931-3385
2836\*Morales Alfonso © 561-5923
2840\*Orosco Carman ©
2842 Robles Carmen Mrs ©
2842 Robles Carmen Mrs ©
2846 Ramirez Jesse R © 931-2078
2848 Batrez Victoria C Mrs © 561-6487
W 29TH INTERSECTS
PENNSYLVANIA VALLEY PL
2928 New Hore Bertist Church 531 9864

PENNSYLVANIA VALLEY PL
2928 New Hope Baptist Church 531-2594
2932 Reyes Vincent 931-0029
2936 Hergins Homer N © 561-7369
2938 Trujillo John
3030 Taft Broadcasting Co 753-4567
W D A F Radio 753-4567
W D A F-TV 753-4567
KARNES BLVD INTERSECTS

ZIP CODE 64111 211 CODE 64111
W 315T INTERSECTS
3112 Mendoza Dennis © 531-9176
3114 French Ralph
3116 Weeks Walter A © 753-1368
3118 Vacant 3118 Vacant 3120 Cedillo Jose P ⊚ 3124 Lopez Salvador ⊚ 753-7540 3128 Cendejas Consuelo ⊚ 931-2487 3132 Falcon Faraon ⊚ 561-8308 3144 Vacant

Mc Afee James R 561-3178
3146★Cushing M ⊚ 931-4468
Zillner Kath Mrs 531-6478
W 32D INTERSECTS

3200 Wilkus Irene Mrs © 753-8486 3202 Lemos Julian © 531-0518 3206 Bailey Agnes M © 561-0888 3208 No Return 3210 x Carmona S 931-2698
3216 Acosta Francisco ©
3220 x Fernandez Marcelino © 753-4858

3230 Vacant 3232 Apartments 1\*White Juanita L 531-2749

2 No Return 3 No Return

4 Born Al 5 Vacant 3236 Tejeda Mary L Mrs © W 33D INTERSECTS

3312 Mc Crink J G 753-0669
3314 Reeves Lela Mrs ⊚ 753-6789
Heaton Jerry 561-3647
3316 Thomas Florence T Mrs 753-3895
★Hellwig David 531-6475
3319 Vacant

Sullivan John J Jr @ 561-6975 Vacant Villa Ignacia Mrs ⊚ 931-0451

3324 Villa Igua. 3325 Apartments 1 Vacant

Worman Vincent B 531-4680 Diemler Everett L 531-0785 Vacant 6 Guillermo Anthony

7 \*Forgey Ernest S Jr 8 Pecina Lucio 931-0844
STREET CONTINUED
3326 Kelley Leo J @ 931-6005
3327 Vacant

3327 Vacant 3329 Summit Washerette 753-9580 3332 Clune Peter F © 531-4350 3334 Puga Frank © 3336 Adams Della J Mrs © 561-3231

3340 Hendrikson Judy Mrs 3441 Barkley Michl 3344 De Weese Frances Mrs © 531-4972 3346 Vacant W 34TH INTERSECTS

3401 Iglesia Bautista Mexicana Church 561-5175 3409 No Return

Snow Larry 561-6378

Marshall Victor J 753-4823

\*Campbell Velta V

Merino

3411 Andres Manuel V

3415 Ortiz Sandra K

Franano Rose M Mrs @ 561-2098 3417 Shea John J @ 753-4529

HWY.

U.S.

Complete Savings and Loan Service

# SAFETY FEDERAL SAVINGS & LOAN ASSN.

910 Grand Av. ● 4800 Main St. ● 666 Red Bridge Road ● 3308 E. Linwood Blvd. ● 16300 E. 24 Hwy.

STRUPWOOD CT—Contd
7108★Lebis Lawrence ⊚ 358-0940
7112★Walker Odell ⊚ 358-3271
7117 Porter John W ⊚ 353-7117

STUBBS RD —FROM 1 BLK NORTH OF E 92D SOUTH 2 EAST OF RAYTOWN RD

ZIP CODE 64138 9100 Evans Harold T Rev ◎ 763-4925 9120★Snow Conrad W 763-2104 9121 Reardon Eug F ◎ 763-5365 E 92D ST INTERSECTS E 92D ST INTERSECTS
9201 ★ Mc Lain James R 761-5772
9207 Stubbs Wm F Jr ⊚ 763-0744
9211 Ideker Harvey W ⊚ 761-0593
9215 Williams Forrest G ⊚ 763-9421
9216 Empson Geuane D ⊙ 761-9748
9219 Kirkman Walter S ⊙ 763-7322
9220 Irvin Alvis F ⊙ 761-4892
9221 Martin Wm L ⊚ 763-6886
9300 Parr Paul L ⊚ 763-6886
9300 Parr Paul L ⊙ 761-4446
9301 Brewer O G ⊚ 763-3275
9304 Van Hoozer John J Jr ⊚ 763-4741
9323 Zion Raymond R ⊚ 761-4463
9328 Long Otis W ⊙ 761-1030
9330 Thacker Wm R ⊚ 761-7631
9331 ★Aulgur Robt F 736-1863
9332 Thacker Roxanne 765-2061
E BANNISTER RD INTERSECTS

SUMMER ST NW —FROM AVALON NORTHWEST 1 EAST OF NW CONGRESS AV

E BANNISTER RD INTERSECTS

ZIP CODE 64152 7509 Marrero John J ⊚ 741-4681 7513 Modrcin Ida Mrs ⊚ 7514 Hilton Donald W ⊚ 741-0543 7515 Armontrout Donald ⊚ 741-9354 7517★Knouse Craig ⊚

SUMMIT ST -FROM 800 W 10TH S

ZIP CODE 64105 W 12TH INTERSECTS W 13TH INTERSECTS 1215 Bee Line Services auto repr 842-5330 1308 Apartments 1 Ramirez Augusto H 842-6139

2\*Francisco Juan 3 Lamkey Chester O ⊚ 1312\*Poole Chrisse Mrs 474-4694 1312 \*Poole Chrisse Mrs 474-4694
1316 Vacant (Apts 101-311)

1 Vacant
2 Vacant
3 Vacant
W 14TH INTERSECTS
ZIP CODE 64108
S 16TH INTERSECTS
1612 Nichols Donald 474-4445
1613 Wiese Henry S @ 421-7465
1614 Nieto Frank S @ 842-4581
1615 Cadogan Gary 842-0290
1616 Nobles J W Rev 454-5273
1617 Coria Celina
Bsmt Vacant
1618 No Return
1619 Vacant
1621 Apartments

1621 Apartments
1 Vacant
2\*Jones Charles 474-4394

3 Vacant 4★Gaston Ernest A 842-4330

4 ★ Gaston Ernest A 842-4330
1622 Church Of God Of Prophecy
1623 Shannon Opal Mrs
★ Spray Edna
6123 Vaughan Joe
1623 Westside Housing & Relocation
Center 474-6635
1625 Rea Venancio ② 471-4852
1626 Pruitt Vern A ③ 221-7048
Pruitt Ethel F ⑤ 471-7907
1627 Vacant
1628 Hahn Fred 221-7896
Harris Donald

5★Roberts Patsy Bsmt Vacant

1 Larabee Alvin 84 1★Larabee Ina 3★Larabee Russell 4★Barns Geo

1642 Morales Juan ⊚ 421-3996 1644 Allen John E ⊚ 221-3380 1645 Vacant ★Kellerman Mary Mrs 1647 ★Hicks Mickey K 842-6231

Vacant

Bsmt Vacant 1748 Quintero Manuel R ⊚ 221-0307 1752 ★ Molina Valentine W 18TH INTERSECTS

1810 Cabot Richd Club Clinic medical 471-0900

A71-0900
Cabot Richd Club Clinic medical
471-0900
Cabot Richd Childrens Clinic
471-8280
1811 Carter Rhoda J Mrs 421-5938
Brumitt Richd E 421-5938
1815 Alvarez Rudolph ⊚ 221-3652
1811 ★Mea Meredith GR1-7254
1817 Camareno Pascual
1819 Ramsey Alva ⊚ 842-2651
1822★Pacheco Victoria Mrs 474-4235
Hutchings Frank
1824★Guilar Sadie
Barrera Manuel M ⊚ 842-9547
1833 Hernandez Hope Mrs 471-7820
1835 Davis Lorraine V Mrs ⊚ 471-0150
1837 Van Dyke Elman ⊚ 421-5323
1936 Public Library (West Branch)
471-1591
West High School 421-1458

W 20TH ST INTERSECTS 2004 Vacant 2005 Orozco John

2006 Orozco John 2006 Howlett Carter E ⊚ 221-8975 2007 ★ Lopez Timotea ⊚ 471-0445 2009 Baldasso Louis R 842-8231 2011 Hernandez Gregoria Mrs 421-6183 2013 Amador John ⊚ 421-4852

2013 Amador John © 421-4852
2014 Vacant
2015 Medina Augustin © 421-4853
2016 Newton Mary Mrs ©
2017 Gonzales Eva Mrs ©
2018 Vacant
Bsmt★Hernandez John
2019 Parra Adolph E © 842-8008
2020 Lopez Christopher V © 471-0445
Rear Lopez David 421-4308
2021 Apartments
1 Pantoja Helen Mrs 471-4441
2 Perez Greg
3 Vacant
4 Magana Salvadore

4 Magana Salvadore
STREET CONTINUED
2023 Hernandez Alex Jr
2024 Vacant

2025 Sifuentes Gus V @ 471-2038

2025 Situentes Gus V ⊚ 471-2038 2026 Castilleja Bernie M Rear Quijas Delfina Mrs 2029 Terraros Delores Mrs ⊚ 421-1128 2031 Folsom Joe R ⊚ 842-3556 2032 Avila Frank ⊚ 221-0959

2034 Apartments
Union Cultural Mexicana Club club
421-7892

Vacant 3 Vacant 4 Vacant 5 Vacant 6 Vacant

6 Vacant
2035 ★Ibarra A ⊚ 474-8048
2037 Sanchez Antonio E ⊚ 221-2639
2039 Vacant
W 21ST ST INTERSECTS
WEST PENNWAY INTERSECTS

west Fennway intersects 2100 Penn Market gro 471-9175 2100½ Gonzales Frances 2108★Thornton Venius Mrs 421-3733 2112 Yerian Wm V ⊚ 842-6892 2116 Martinez Joseph

2116 Martinez Joseph
2118 De Peralta Concepcion ⊚ 221-8976
Rear Vacant
2120 ★ Munoz John 221-1386
2122 Lopez John S 842-9487
2124 Munoz Raymond V ⊚ 221-2869

2124 Munoz Raymond V ⊚ 221-2869
2128 Garcia Irene Mrs 221-6598
2130 Gomez Albert ⊚ 221-8097
2132★Reyna Ganaro 221-0984
2139 U C M Auxiliary Corp non profit recreation org 842-1624
2141 United Culture Mexican Credit Union loans and shares 842-7719
2143 Vacant
W 23D STREET TRFWY INTERSECTS
2301 Westside Model Cities Planning Acon

W 23D STREET TREWY INTERSECTS 2301 Westside Model Cities Planning Assn Inc 421-0120 2301½ Parra Robt H 474-9140 2303 Westside Model Cities Planning Assn

2303 Westside Model Cities Planning Unit Ofc 2303 Neal James 474-9646 2305 Zapien Raphael 221-9813 2305 Calderon Joseph V 2307 Vacant 2309 Rios Gabriela Mrs © 471-6008

2309½ Zapien Utimio 471.7897 2311 Sanchez Jesus © 221.7297 Lozano Rafael 421.1229 2314 Vacant

23141/2 Gongalez Ron

2316 Mora Landis Contractors genl contractors 842-1892 2322 Hernandez Engine And Transmission

Shop Apartments

Vacant. 2 Vacant 3 Vacant 4 Vacant 5 Vacant

3 vacant 2324 Vacant 2326 Larry's Barber Shop 471-9862 2337 Human Resources Corp Center 842-7262 SOUTHWEST BLVD INTERSECTS

SOUTHWEST BLVD INTERSECTS
W 24TH ST INTERSECTS
2401 Feld Rent-A-Car 474-4200
2405 Feld Leasing Company Inc (License & Fuel Dept) 474-5113
2459 Eller Outdoor Advertising Co Of K C
421-5720
W 25TH ST INTERSECTS
2500 Realey Correction expect 843 8000

2500 Realex Corporation export 842-8092

Bakan Plastics (Div Of Realex Corp) 842-8092

Vacant 2514 Home Of Tile Inc The mfrs 421-6265

2516 Kansas City Ornamental Plaster & Stone Co 421-6751
Reavis Products Inc Co hand trucks 421-6751 Ulrich Arlon K tax serv 421-6332 2522 Vacant

W 26TH INTERSECTS W 27TH INTERSECTS W 27TH INTERSECTS
2802 Liberty Arth © 531-1018
2804 ★Chandler Margie © 753-8497
2806 Garcia Ignacio ©
2808 Orozco Victor ©
2810 Vicencio Theresa Mrs © 561-9293
2814 Piseno Rose © 931-6098
2820 ★Garcia Herman
2824 Tovar Alfredo © 561-6936
2826 Jones Letha F Mrs 931-8999
Vacant
2826 ½ Vacant
2828 Aquino Senovia Mrs

2826½ Vacant
2828 Aquino Senovia Mrs
2828½ Singleton Raymond L
Esparza Josephine
2836 Romero Thelma M ⊚ 531-3048
2840 Orozco Carmen ⊚
2842 Robles Carmen Mrs ⊚
2846 Ramirez Jesse R ⊚ 931-2078
2848 Batrez Victoria C Mrs ⊚ 561-6457
W 29TH INTERSECTS
PENNSYLVANIA VALLEY PL
2928 New Hope Baptist Church 531-2594

PENNSYLVANIA VALLEY PL 2928 New Hope Baptist Church 531-2594 2932 ★ Reyes Vincent 931-0029 2936 Vacant Hergins Homer N © 561-7369 2938 ★ Trujillo John 531-9159 2940 Vacant

2940 Vacant
3030 Taft Broadcasting Co 753-4567
W D A F Radio 753-4567
W D A F.TV 753-4567
3040 Signal Hill Standard Service gas sta
561-8480 KARNES BLVD INTERSECTS

ZIP CODE 64111 W 31ST INTERSECTS 3112 Mendoza Dennis © 531-9176

3114 No Return 3116 Weeks Walter A © 753-1368 3116 Weeks Walter A © 3118 Hernandez Jose M

3120 No Return

3120 No Return
3124 Lopez Salvador ⊚ 753-0370
3128 Cendejas Consuelo ⊚ 931-2487
3132 Falcon Faroan ⊚ 561-8308
3144 Karr Nancy I 561-1895
3146 Meek Thos W ⊚
Zillner Kath Mrs 531-6478
W 32D INTERSECTS
3200 Wilkus Irene Mrs ⊚ 753-8486
3202 Lemos Julian ⊚ 531-0518
3206 Bailey Agnes M Mrs ⊚ 561-0888
1stfl No Return
3210 Mosqueda Paul Jr 753-5074
3220 Vacant
3224 Vacant
3232 Apartments

3232 Apartments
1 White Juanita L 531-2749
2★Robertson Gail 531-5346
3 Vacant

4 Kates Dallas 5 Johnson Ethel 3236 Tejeda Louis © W 33D INTERSECTS

3307 Lutz & Sons Plumbing & Heating 931-6118

3309 Vacant 3312 Vacant 3313 Creative Decor home interior prod

3313 Creative Decor home interior proc mfg 561.2727

3314 Reeves Lela Mrs ⊚ 753-6789
Heaton Jerry 561.3647

3315 Shay Mabel G Mrs 753-4986
Marler Mattie E Mrs 561-7653
Lundy Mary 561-9874
Dupin Erma Mrs

3316 Thomas F T 753-3895

3317 Star Trophy Co unit ofc 931-4580

3319 Vacant

3319 Vacant 3320 Sullivan John J Jr ⊚ 561-6975

Vacant Villa Ignacia Mrs ⊚ 931-0451

3325 Apartments 1 Baez Jose C 2 Vacant

2 vacant 3 Worman Vincent B 531-4680 4 Diemler Everett L 531-0785 5★Baez Jose R 561-5543 6★Hernandez Andrew M 931-2924

8 Pecina Lucio 931-0844

# B&G M.B.I.C.D. INC. MANAGEMENT AND BUILDERS - BUYERS INVESTORS - DISTRIBUTORS

4216 Main St., P.O. Box 6072

931-5596

Harris Donald 1629 Hanson Gordon @ 421-7662 1630 No Return
1631 Greer Ida Mrs ⊚ 421-3639
1633 Pelsor Hobert F 471-2439
★ Hockaday Bill
1635 Vacant
1637 ★ Roberts Bill
1638 Vacant K.C., 1638 Vacant Gomez John M 471-3027 1 Larabee Alvin 842-2644 MANCHESTER,

1648 Castro Tony ★Renfro Dorothy ★Renfro Dorothy ★Renfro Stanley J 1649★Martin Mary 221-9021 1650 Hatfield Apartments 471-2865 1 Vacant 1 Vacant
1b★Chessari Sam
2 Hatfield Herbert ⊚ 471-2865
3 Mattox Gene
4 Whittaker May
5★Foster Emmett D
6 Jennings Everett W
7 Vacant
8★Leeper Kenneth
Nipper Jesse T 221-2966 8★Leeper Kenneth
1657 Nipper Jesse T 221-2966
1659 Summit Outlet genl mdse 221-1858
1663 Westside Democratic Club 221-1392
Linda's Tavern 421-9684
1663½ Leber Wm L ⊚
1664 True's Tavern 471-5770
1666 Vacant 16661/2 Vacant 1666½ Vacant
1667 Jingles Market 471-0450
1668 Graham Drug Co 471-6220
W 17TH INTERSECTS
1700 Spiritualistic Church
1700½ Vacant
1701 Vacant
1702 Wyatt Television serv & repr
842-4064
1702½ Jones Richd
1704 Jackson Turnie 1702½ Jones Richd
1704 Jackson Turnie

★Jacobus Robt
1706 Killet Alice 471-6866
1710★Garcia Nicholas

★Hernades Jesse
1711 Big Wash Coin Operated
Laundromat Laundromat
1714 Medellin Victoria
1715 Kansas City Sign Supplies Inc
221-4126
1718 Meixueiro Fausto J @ 471-1798 1720 Apartments 1 Vacant 2 ★ Monarca Refugio 3 Vacant 4 Vacant 1724 Grammens Margt M Mrs ® 471-2127
1726 Vacant
1728 ★ Clifford Roy
★ Donivan Martha E
★ Doudna Edw M
1730 ★ Swan Martha 421-0259
1735 William Jewell Baptist Church
842-7454
1736 Seizel Mary D Mrs ⊚ 421-4993 471-2127 1736 Seigel Mary D Mrs © 421-4993 1737 Apartments Apartments
1★Villanueva Yolanda O 471-1033
2 Ramirez John R 471-1033 Vacant Vacant 1740 Cecil Lester L @ 421-2466 1740 Cecil Lester L ⊚ 421-2466 Hatchell Florence Mrs 471-1729 1742 Behrbaum Lyle D ⊚ 471-7231 1745 Plunkett Wm H ⊚ 471-6108 1747★Wiseman Tricia Mrs 421-9648 103★Austin Earl 221-3949 203 ★ Sisney Hov 203★Sisney Hoy 204★Phillips Don 301★Wilson Gene 302★Gregg Olan 303★Fields Le Roy 304★Garcia Xavier



# RET Associates Inc.

Robert E. Turley President

Investments

Foreign and Local Income Properties

Project Coordinators

Phone AC 816 PLaza 3-3556

3725 Broadway Kansas City Mo., Zip Code 64111

Tel. TErrace 1-2000

KANSAS CITY, KANSAS 1927-1969—52 Years of Service

BANK

K

Ō

AL

INDUSTRI

l and Strong Ave.



SUMMIT ST--CONTD

1706 WALTERS RITA S MRS
1710 CARCIA JOSE A @ 421-7829
1711 ECON-O-WASH LAUNDRY
1714 MEDELLIN TRINIDAD @
1715 KANSAS CITY SIGN SUPPLIES
1718 MENTAL SIGN SUPPLIES
1718 METAL SIGN SUPPLIES
1718 METAL SIGN SUPPLIES
1720 CUBBERSON APARTMENTS
HA1-9263 APARTMENTS
HA1-9263 MYRTLE L MRS
1724 RAYBON MYRTLE L MRS
1724 RAYBON MYRTLE L MRS
1724 RAYBON MYRTLE L MRS
1725 SLOAN ROBTE @ HA1-2127
1728 SLOAN ROBTE @ HA1-2409
1730 MICHAEL JOSEPL BAPTIST
CHURCH VI2-7454
1736 SEIGEL JOE HA1-4993
1737 SCHERAL REPAIR REPR SHOP
HA1-2466
CECIL LESTER L @ HA1-2466
HATCHEL FLORENCE MRS
GRI-1729
1745 PLUNKETT WM H @ GRI-0119
1745 PLUNKETT WM H @ GRI-0119
1745 PRAY EDDIE W HA1-9525
BSMT VACANT
1748 BUINTERD MANUEL R @
BA1-0307 MANUEL R @ ---W 20TH ST INTERSECTS
2000 BONITA APARTMENTS
1 COMSTOCK GILBERT L
2 ORTIZ LOUIS G
3 GARCIA NICHOLAS
4 VACANT 4 VACANT
5 COMSTOCK JERRY R
2002 WATKINS MAY B W MRS
BSMT VACANT
2004 VACANT
2005 ORAZCO JOHN
2006 HOWLETT CARTER E ●
BAI-B975 2006 HOWLETT CARTER E BAI-8975
2007 LOPEZ RICHD
PAREDES MANUEL
2009 BALDASSO LOUIS R VI2-8231
2011 HERNANDEZ GREGORIA MRS
2013 AMADDR JUNA BHAI-4852
2014 MORGAN VANCE BAI-0465
JONES DRA MRS GRI-5690
2015 MEDINA AUGUSTIN HAI-4853
2016 NEWTON MARY MRS
2018 MARCUM LEE J
BSMT VACANT
2019 PARRA ADDLPH VIZ-8008
2020 LOPEZ CHRISTOPHER V GRI-0445
REAR GONZALEZ DON M
2021 APARTMENTS
1 CASTRO ANTONIA D MRS
2 VACANT
3 MC LAUGHLIN LARRY
VIZ-8753
4 VACANT
STREET CONTINUED
2023 VACANT 4 VACANT
STREET CONTINUED

2023 VACANT
2024 VACANT
2025 SIFUENTES GUS • GR1-2038
2026 MC DUFFIE HORACE •
HAI-8248

2029 TERRARDS DELORES MRS •
HAI-11128
2031 FORD ALBERT J • BAI-9187
2032 AVILLA FRANK • BAI-0959
2033 VACANT
2034 APARTMENTS
1 VACANT VACANT VACANT TRAFFICWAY FOOD MART GRO JE1-6220 PEEVES LELA MRS ◆ PL3-6789 SHAY MABEL G MRS PL3-4986 MARLER MATTIE E MRS 4 GUMEZ ALBENT
5 NO RETURN
2324 SANCHEZ'S MARKET GPO
HAI-8541
2326 LARRY'S BARBER SHOP
471-9862
2328 VACANT
--SOUTHWEST BLVD INTERSECTS
---W 24TH ST INTERSECTS MARLER MATTIE E MRS LO1-7653 LUNDY MARY DUPIN ERMA MRS LO1-4368 THOMAS FLORENCE T MRS PL3-3895 CABLER PETER LO1-7749 PHANEUF EDW A

3317 STAR TROPHY CO UNIT OFC
3319-21 STAR TROPHY CO WEI-4580
3319 NEWCOMER ENTERPRISES CABT
COUNTERS & BAR TOPS
LOI-8199
3320 SULLIVAN JOHN J • LOI-6975
3323 VACANT COUNTERS 6 BAR TOPS
LO1-B199
3320 SULLIVAN JOHN J • LO1-6975
3323 VACANT
3324 VILLA SALVADOR •
3325 APARTHENTS
1 BAEZ JOSE C
2 VACANT
3 WORMAN VINCENT B JE1-4680
4 DIEMERE EVERETT L
JE1-0785
5 VACANT
6 REASON RUTH
7 VACANT
8 REINHARDT LURA
5TREET CONTINUED
3326 VACANT
3327 FRANK'S DE LUXE SANDWICH
CO WHOL JE1-5339
3329 SUMMIT WASHERTTE PL3-9580
3334 PUGA FRANK
3334 PUGA FRANK
LO1-3231
3340 WUCIK STANLEY • JE1-0830
3341 DE WEESE FRANCES MRS •
JE1-4972
3346 NO RETURN 3346 NO RETURN
3416 INTERSECTS
3401 IGLESIA BAUTISTA MEXICANA
CHURCH LO1-5175
3409 STUEMMEL HANS G
3411 ANDRES MANUEL V
3415 CAVAZOS JOE G REV
FRANANO ROSE M MRS •
3417 SHEA JOHN J • PL3-4529
SMITH ARTH WEI-8514
3419 BARNES FRANCIS W •
PL3-8477
3421 HERZIG FRANK • L01-4493
3423 ELIAS WM • 531-8268
3425 BEBERMEYER JACK A •
WEI-0436 3455 BEBERMEYER JACK A • WEI-0436
3427 BARRY JAMES L • PL3-B320
3433 TRENT EDWARD J WEI-4391
3433A STALL ROBERTA
3435 HUTCHINSON WM + • L01-7607
3437 YOCKEY STEWART = •
L01-0640
3438 JDY BLANCHE M • L01-5357
3439 SPEAR LEWIS C •
3440 VACANT
3441 VACANT
3444 VACANT
3444 LONALDSON BERTHA J MRS •
L01-S038 3441 VACANT
3444 DONALDSON BERTHA J MRS •
L01-5038

---W 35TH ST INTERSECTS
3512 ALEXANDER FLORENCE E MRS
WE1-9741
3516 CRESTHAVEN CONVALESCENT
HOME WE1-4024
NOLSON RUBY
---W 36TH ST INTERSECTS
3600 ENDICOTT JOHN V • WE1-3192
3604 HOUCHEN JAMES V • L01-9840
3605 VALENTINE APARTMENTS
103 KARTRUDE CHARLES E •
WE1-8258
201 VACANT
202 THOMAS JAMES E •
PL3-1231
203 DESNOYER F
3607 APARTMENTS
102 WAY HAROLD WE1-5910
202 VACANT
301 VACANT
301 VACANT
303 VACANT
301 VACANT
303 VACANT
303 FARRAH MINNIE MRS WE1-3270
ILLILINGWORTH NAOMI
RUF DAVE JR WE1-4706
WHITE ESTHER MRS WE1-8980
3625 BROWN ERNEST A PL3-0573
KOEHLER CLAUDINE JE1-7899
WATSON EDITH
RUF DAVE JR WE1-4706
WHITE ESTHER MRS WE1-8980
3629 SMITH WM • L01-6683
NELSON EDITH MRS JE1-8129
MARS MARTON B L01-3783
GORHAM VERA L MRS WE1-4483
PEARMAN VIRGINIA L MRS
L01-8914
ALLGOOD WADE W L01-6449
---VALENTINE RO INTERSECTS
85MT VACANT
103 ATKINSON CATH E
101 WASMER THOMAS
102 HENDRICKSON GARY
103 ATKINSON CATH E
201 CREEK EVERETT G
202 TOMLIN JAMES R JE1-3075
204 BRISTON MARGUERITE E
201 CREEK EVERETT G
302 PICHER OATH
303 NO RETURN
303 NO RETURN
303 NO RETURN
304 VACANT
305 PILKINGON CARDLA B MRS
WE1-7378
202 KRAUSS BETTY L LEGAL
SWE1-7378
202 KRAUSS BETTY L LEGAL
SWE1-7378
204 GRANTHAM GARY B
WE1-6252 301 BUTONT DORA MRS
302 PICKARD M
3642 AMHERST APARTMENTS
103 PILKINGTON CAROLA B MPS
PL3-0940
104 GRANTHAM GARY B
WE1-6252
203 SHIELDS BLANCHE
WE1-0604
204 SEIFERT ROY R JE1-4622
303 ENRIGHT EDNA MRS
304 ANDREWS JOHN A MRS
304 ANDREWS JOHN A JE1-4628
3653 JE1-1065
3654 AYERS DICK G WE1-8050
3655 DOWNS MARGT H MRS JE1-5087
KING GEO B D JE1-6868
3653 JSSEN MAX C PL3-8130
3655 DOWNS MARGT H MRS JE1-5087
KING GEO B D JE1-6868
3657 DOWNS MARGT H MRS JE1-5087
KING GEO B D JE1-5087
3657 JORDAN FRED D
3658 ROANOKE COURT APARTMENTS
KUMPER INEZ JE1-7153
HENNESSY NELL M JE1-5057
BSMT JOLLIFF DEAN
3660 ROANOKE NURSING HOME
WE1-1019
3661 MC CARTER MARIE MRS
WE1-1019
3661 MC CARTER MARIE MRS
WE1-1019
3662 BE M FRANCES L01-3451
HODKINS ROSELEE PL3-6178
VAUGAUN STERLING D
JE1-1963
3665 BARGAR EUNYCE JE1-4538
HALL RUBY M MRS L01-7397
KECK MIAMMA C L01-4778
3667 DEUSER WALTER WE1-9015
HURLBERT DOROTHY WE1-3037

3669 ANDERSON MAYNARD L
PL3-7490
HORNE JESSIE W MRS
WE1-3495
SANSKA JIM WE1-7257
3671 SMITH RALPH L01-2629
GREENQUIST EDNA S JE1-9299
RITTER GEORGE WE1-6798
3673 WHEELER KAY WE1-0217
FYFE GRETA C MRS L01-6824
3675 BISWICK AMY JE1-7537
MC DADE MARJORIE MRS
JE1-7537
PARR LERDY JE1-5024
3677 PEE FRANCIS C WE1-6269
QUINTORIO THOMAS
3679 PARR LERDY JE1-5024
3678 REE FRANCIS C WE1-6269
QUINTORIO THOMAS
3679 PARR LERDY JE1-5024
3681 MORCHER IRENE 931-2651
WISERNER ROSETTA 753-4858
FORD FRED W PL3-7124
3683 VALENTINE APARTMENTS
107 O'NEAL MARQUITA
109 DINKLAGE MYRTLE M MRS
WE1-4166
201 KINNEY GEORGIA PL3-4254
203 PENISTON GRACE MRS
L01-6521
205 MC BRIDE ALBERTA H MRS
206 TERRY INA MRS L01-6082
207 JENREE M CORINNE MRS
101-16521
205 MC BRIDE ALBERTA H MRS
301 TOLLE THOS
303 REDDING JANE
305 BAUER G
306 TURNER EMILY M L01-1670
309 VACANT
3685 VALENTINE APARTMENTS
100 HACKBARTH MARY M
753-2730
101 HERRICK LORNA A MRS
WE1-4384
106 SCHAD MYRTLE J JE1-7543
108 SCOTT CLAUD JE1-5288
200 DAY GRACE L PL3-6896
202 SAMPSON EILEEN JE1-5022
204 VACANT
208 WEBSTER ETHEL M MRS
JE1-1736
300 CHANDLER MARY H
753-2088
300 CHANDLER MARY H
753-2088
300 CHANDLER MARY H
753-2088
304 JOHNSON DOROTHY
JE1-6806 CRETHEL M MR

1-1736
CHANDLER MARY H
753-2088
302 COMBS MICHAELENE H
WE1-8844
304 JUHNSON DOROTHY
JE1-6806
308 VACANT
10 ° CONNER THOS
2 MILKS ELLA MRS PL3-4970
3 STEINKIRCKNER R A
4 GERRITSEN LEONA M
WE1-3370
5 VACANT
7 VACANT
8 VACANT
9 VACANT
129 MONTGC
WF
31 9 VACANT
25 ADKINS TERRI A 753-3473
29 MONTGOMERY L ROY
WE1-3082
31 HIGHLAND BRUCE
33 VACANT
35 OUDERKIRK LILA
39 ROBERTSON JESSAMINE
WE1-4897
3689 SUMMIT ARMS APARTMENTS
6 VACANT
10 CARPENTER LENA B
JE1-6012
20 LICHTY GRACE WE1-3504
21 FERGUSON VERA L WE1-6508
22 JONES HOWARD WE1-33453
23 ZURGA MARGT A MRS
JE1-3150
24 ZIMMERMAN R TOM
26 VACANT
27 PECK MARTHA L MRS
PL3-30676
28 WILEFORD MARGT MRS
JE1-0751
30 FRANKLYN JESSIE L
PL3-6130
32 HEYRMAN CATHERINE T MRS
34 VACANT
36 BENDERT MELBA L01-7720
37 LUNDELIUS MASON 531-7273
38 FRAZIER CATH MRS
JE1-6133
371H ST INTERSECTS
3700 APARTMENTS
1 MARSHALL ALYCE MR
2 KING BIRDIE B MRS
PL3-3589
3 SUTTON FLOY W WE1-2607
4 PIPER WAY
3705 DURA BUSINESS MACHINES CO
MACKEY RAYMOND JE1-8296
3703 LA FRANCAISE BEAUTY SHOP
JE1-2944
3705 DURA BUSINESS MACHINES CO
1NC PL3-7778
3707 LAW ENFORCEMENT EQUIPMENT
CO POLICE EQUIP L01-3544
3708 APARTMENTS
101 HARTMAN HAP JE1-0103
102 NININGER MYRTLE B MRS
PL3-2230
103 NO RETURN
104 DAVIS N E
201 ANDERSON FLORA I
204 CASEY THAN SHOP
310 ANDERSON FLORA I
205 ANDERSON FLORA I
206 ANDERSON FLORA I
207 ANDERSON FLORA I
208 ANDERSON FLORA I
209 ANDERSON FLORA I
201 ANDERSON FLORA I
201 ANDERSON FLORA I
202 ANDERSON FLORA I
203 LOBERTS WE1-0657
3711 BURYYIN E MARTIN CONSULT
ENGS WE1-2491
3713 WHITTIER APPARTMENTS
BSMT ENGLISH RICHD
3713 WHITTIER APPARTMENTS
BSMT ENGLISH RICHD
3713 WHITTIER APPARTMENTS
BSMT ENGLISH RICHD
3714 WASFIELD MARY
3713 WHITTIER APPARTMENTS
BSMT ENGLISH RICHD
101 PETERSON MARY E
201 MANSFIELD MARY
3713 WHITTIER APPARTMENTS
BSMT ENGLISH RICHD
101 PETERSON MARY E
201 MANSFIELD MARY
3713 WHITTIER APPARTMENTS
BSMT ENGLISH RICHD
101 PETERSON MARY E
201 MANSFIELD MARY
3713 WHITTIER APPARTMENTS
BSMT ENGLISH RICHD
101 PETERSON MARY E
201 MANSFIELD MARY
3713 WHITTIER APPARTMENTS 104 VACANT
201 MEYES IRIS A ME1-4583
202 KARYCKI STANLEY J
PL3-3225
203 SHAFFER MARVIN L
761-7814
204 TRUDEN JULIA JE1-7984
301 JACKS MARGUERITE MRS
JE1-2404

"Selling Druggists Only" Our

Policy

GRAND

1-4179 GRAND 1-4180

DEAN

# BARRET, FITCH, NORTH & CO.

Members New York Stock Exchange 1006 BALTIMORE AVE.

**INVESTMENT BANKERS — BROKERS** 

Offering a Complete Investment Service Stocks — Bonds — Mutual Funds

And Other Leading Stock Exchanges

PHONE GRAND 1-8600

SUMMIT—From 800 W 10th south beyond W 105 St ter (not open between ½ block south of W 11th and W 12th, between W 39th and W 43d, between W 39th and Westport rd changed to Waddell av between W 48th and W 49th St ter, between W 53t and W 52d, between W 63d and W Gregory blvd and between W 79th and W 80th)

of n and W Both)
W 11th intersects
(Not open between 1/2 block south
of W 11th and W 12th)

W 12th intersects W 13th intersects

1305 Ladd Robt L 1307 Casey Claude △ BA 1-5498 Nicholson Dollie Mrs McLean Victor

Nicholson Dollie Mrs
McLean Victor
Tabres Jesse R
Hornback Loren
Brown Geo S \( \triangle \trian

Rees May Mrs & GR 1-1488 Masuch Lindy Snyder Geo S @ △ HA 1-7893 Frisbee O D Luna Ramon R

Δ HA 1-2798

1419 Green John P Λ BA 1-4682

1421 Medley Arth F

1422 Victen Cora E Mrs ⊚
Δ HA 1-7114

1423 Cook Bert E ⊚ trucking
Δ BA 1-9225

Kuhl Justine Δ GR 1-0861

Swarnes Alf

1424 Brace John M ⊚
Biggs Edgar C

1425 Coen Russell H ⊚ Δ BA 1-1247

1426 LeVon Ants

Biggs Edgar C

1425 Coen Russell H ⊕ △ BA 1-1247

1426 LeVon Apts

bent Alley Ralph

1 Cacek Dorsie △ HA 1-3989

2 Fox Dana D △ HA 1-4749

3 Clousson Martha

4 McWilliams

5 Coulter John

6 Jones Maudie C Mrs

7 Clemens Bud

8 Montgomery Mary

91 Calhas O Hla

10 Calhas O Hla

12 Whitehurch Clas B △ HA 1-3308

13 Balkley Sherman

15 Matzke Joe

16 Norris Rebeaca Mrs △ HA 1-7983

17 Johnson Leona

18 Bush J W

19 Fairchild Wm

20 Vacant

21 Todd Roy

22 Walton Ernest

23 McIntire Frank

24 Thomas Rosie

25 Penny C H

26 Martin Earl

27 Howard Thos

28 Jones John

THIS Eug
bant Vacant
1625 Rea Venancio (i) A GR 1-4852
1626 Pruitt Rose L Mrs (ii)
A GR 1-0178
Pruitt Ven A
1627 Robertson Howard (ii)
A 2-0071
1628 Carlew Munice E (iii)
A Hannon Bessle Mrs A VI 2-7014
1629 Hanson Geo
1630 Wilson John E (ii) hauling
A GR 1-6589
Wilson Gilbert
1631 Greer Homer
1633 Reedle Wilbur W (iii)
Frazier Edw L A HA 1-0573
Frazier Edw L A HA 1-0573

1631 Greer Homer
1633 Breeile Wilbur W ⊕ Δ HA 1-0573
Frazler Edw L Δ HA 1-0573
Frazler Edw L Δ HA 1-0573
1635 Watters Vernie ⊕
1637-39 Konsek Anna B Mrs
Δ GR 1-6258
Decker Phillip
Rogers Lucy M
Perdue E Virginia
Bailey Bennie
bant Rowland Ellen
1638 Gomez Bonny V ⊕ Δ GR 1-7464
1642 Gonez Bonny V ⊕ Δ GR 1-7464
1642 Gonez Bonny V ⊕ Δ GR 1-7464
1643 Gonez Bonny V ⊕ Δ GR 1-7464
1644 Alten John E ⊕ Δ BA 1-3380
1645 Shoftner Freeman Δ GR 1-4620
Kipn Irna
1647 Duffey Francis S Δ GR 1-5135
Dunean Gerirude Mrs
bonner Flegius Hillman P
Δ GR 1-4443
1648 Bond Class H ⊕ Δ GR 1-1170
Willis Albert tree tran
1649 Shoeffner Freeman Δ GR 1-4620
1651 McNeefy Albert Δ Δ GR 1-527
Belk Oliver W Δ GR 1-1284
1652 Smith Elsie Mrs ⊕ furn rms
Δ GR 1-8678
1653 Toyne Harry E ⊕
1657 Flowers Tonny ⊕ furn rms
Flowers Jas Δ HA 1-7244
1659 Hill Air Conditioning
Δ GR 1-1508
1662 Phillip's Dry Gds & Shoes
Δ HA 1-1008
1663 Neiderhoff Clyde Δ HA 1-9916
1663 Velzber Wm L
1666 True's Tavern Δ GR 1-9150
1666 Martin Grace H Δ GR 1-1527
Davis Ruby M Mrs Δ BA 1-9156
1666 Tys Market Δ GR 1-9252
1666 Graham Drug Co No 2
Δ GR 1-9423
1700 Phil's Cafe
1700 Phil's Cafe
1700 Phil's Cafe

A GR 1-9423

A GR 1-9423

1700 Phil's Cafe
1701-03 Excello Cicaners Δ HA 1-2151
1702 Wyatt Electric radio repr
Δ VI 2-4064
1702½ Evans Harold F
1704 Bingham Wm
McLain Wayne Δ BA 1-2127
1705 Emmett Wm furn rms Δ VI 2-8321
1706 Hill Bill
1710 Garcia Jos A Φ Δ GR 1-3898
1714 West Side Beauty Shop
Bravo Inaclo Δ BA 1-6851
1715 Kansas City Sign Supplies
Δ BA 1-4126
1718 Chavez Martin M Φ Δ HA 1-8278
1719 Casa De Rosa Hotel Apts
1 Qujas Vincent
2 Chaddock Rosella Mrs
bsmt Garcia Lola Mrs
bsm

2000-02 Bonita Apts 2000 Wilson Clyde W Taylor Thos 2002 Carmack Pauline Mrs bsmt Ambler Marion 2004 Harvey Anna Mrs 2005 Clavez Candido 2005 Vacant

2006 Howlett Carter E @ A GR 1-1389

2005 Vicami
2006 Vicami
2007 Vicami
2007 Vicami
2009 McKey Marion L
2011 Juarez Jos H ⊕ △ GR 1-0271
2011 Morgan Vance ⊕ △ BA 1-0465
2015 Garcia Henry △ HA 1-1487
2016 Newton Mary Mrs
2017 Molina Joel △ GR 1-4607
2018 Folsom Joe
bemt Hernandez Harry
2019 Parra Adolph ⊕ △ VI 2-8008
2020 Lopez Christopher ⊕ △ GR 1-1109
biant Espinosa Miguel △ BA 1-7946
rear Lopez David
2021 Rhodd Harvey △ BA 1-5071
2021 Rhodd Harvey △ BA 1-5071
2022 Alelson David R
rear Lopez David
2024 Alelson Bevid R
2025 Sifurnies Gis ⊕ △ GR 1-2038
2026 McKinsey Thommie
2029 Jerrecos Augustine ⊕
2031 Cook Chas V ⊕ △ BA 1-4654
2032 Aguilar Alfonzo
2034 Agartentis
2034 Agartentis
2034 Hartier Frank
3 Fiedler Leatha Mrs △ HA 1-3617
4 Beaman Rolland H
5 Smith Chas
6 Vacant

Street continued
2035 Group Louis ⊕ △ GR 1-2886

6 Vacant Street continued 2035 Corona Louis (i) A GR 1-2886 2037 Sanchez Antonio (ii) 2039 Vacant

2037 Sanchez Antonio @
2039 Vacant

West Pennway intersects
2100 Penn Market gro Δ GR 1-9175
2100 V2Carter Harold Δ VI 2-1659
2100 V2 Rose Jas
2108 Yerlan A Guy @ Δ HA 1-1817
Roberts Laura Mrs
2112 Yerlan Wm V @ Δ VI 2-6892
2116 Martinez Jos @ Δ HA 1-5877
2118 dePeralta Concepiction
Δ BA 1-5658
2119-37 Shirley Apts
2119a Humphrey Pauline
2119b Simmons Omer
2119e Parksey John
2119d Harris John S
2120 Rodriquez Ignasio Δ HA 1-5962
2121a Vacant
2121b Bakr Otto
Rhea Anna Mrs

21216 Bakr Otto
Rhea Anna Mrs
Whitmore D
2121e Wilson John
2121d Ingram Virgil
2122 Lopez John S Φ Λ VI 2-6313
2123a Brown Harry E Λ VI 2-0774
2123b Sullivan Edgar
2123c Cammerlilo Manuel
Cass Kenneth
2123d Vacant
2124 Munoz Jose Φ Λ GR 1-2799
2125a Goins Martin
2125b Burch Frank
2125c Wood Alviba Λ BΛ 1-1252
2125d Vacant

2127a LaBella Anthony G
2127b Mays Robt
Marshall Adell
2127e Preston Wm
2127d Whitman Raymond
2128 Ortega Mercedes Mrs
Δ VI 2-7619
2129a Hunter Andrew H
2129b Priec Chas
2129c Cortez Ramon
2129d Ingram Virgil
Garcia Nick
2130 Gomez Albert ©
2131a Frisch David
2131b Vesigel Joe Δ HA 1-4993
2131c Wasson Harold
2131d Vacant
2132 Briseno Jesus © Δ GR 1-4758
2133a Gunter Kenneth D Δ VI 2-4498
2133a Gunter Kenneth D Δ VI 2-4498
2133b Webb Harold R
2135b Vacant
2135c Colstion Wm J
2135d Richardson Jas A
2137a Cordray Lovell C
2137 Vacant
2137c Morris Hugh Δ GR 1-7455
2137d Smith Vada Δ BA 1-6298
Street continued
2139 UCM Hall Δ VI 2-7719
UCM Credit Union Δ VI 2-7719
Union Cultural Mexiciana Club
Δ VI 2-9917
2141 Munoz Grocery Δ GR 1-8859
2143 Rodeo Club tavern Δ GR 1-9739
Δ VI 2-9917
2141 Munoz Grocery Δ GR 1-8859
2301 ½ Vacant
2305 ½ Vacant
2305 Vacant
2305 Vacant
2307 Rivera Ygnacio ⑥ Δ BA 1-7868
2309 Rios Babriela Mrs ⑥
Δ BR 1-6008
2311 Sanchez Jesus ⑥ Δ GR 1-1229
Lozano Rafael
2314 LaAurora Bakery Δ HA 1-9481
2314½ Gonzales Sylvia
2315 Anchez Jesus ⑥ Δ GR 1-1229
Lozano Rafael
2314 LaAurora Bakery Δ HA 1-9481
2314 ½ Gonzales Sylvia
315 Sanchez Jesus ⑥ Δ GR 1-1229
Lozano Rafael
2316 Cook D H West Side Fix-It cabt mkrs Δ GR 1-3873
rear Cook Delmar
2316½ Ramierez Jos R ⑥
2322 Apartments
1 Vacant
2 Molano Jose F
3 Vacant
4 Renfroe John
5 Vacant
6 Masson Jack C
Street continued
2324 Gabriel Clurs Δ GR 1-9420
Gabriel Lillian I Mrs
A GR 1-8892

5 Vatan.
6 Mason Jack C

Street continued
2324 Gabriel Clurs A GR 1-9420
Gabriel Lillian I Mrs
A GR 1-892
2326 Angel's Barber Shop
2328 Vacant

Southwest blvd intersects
W 24th intersects
- mark Leasing Corp

2328 Vacant

Southwest blvd intersects

W 24th intersects

A VI 2-5557

2459 General Outdoor Advertising

Co Inc Δ VA HA 1-5720

2500 Cook Chemical Co mfrs

Kan-Jax Co (ofc insecticides

Δ VI 2-8092

Real-Kill Co (Div of Cook Chemical Solvents Co (genl ofc)

mfrs Δ VI 2-8092

Bakan Plastics Inc Δ VI 2-8092

Chemical Solvents Co (genl ofc)

mfrs Δ VI 2-8092

2514 Slater Tile & Mantel Co

Δ HA 1-6265

2516 K C Ornamental Plaster &

Stone Co plaster ornaments

mfrs Δ HA 1-6751

Ulrich Arlon K bkpg serv

Δ HA 1-6332

Bradbury Gilhert V research eng

Δ HA 1-6332

Bradbury Gilhert V research eng

Δ HA 1-6364

2522 Freight Rate Service Co

Δ GR 1-6141

2524 Mosale Tile of Missouri

Δ GR 1-5826

2525 Armstrong Contracting & Supply

Corp insulation ΔVI 2-2991

2530 Schroeger Lena A Mrs @

Δ HA 1-0326

2534 Cano Pyro @

2536 Tejeda Luis @ Δ HA 1-2554

2538 Drees Lawrence J @ Δ BA 1-2046

2542 Percz Martin V Δ HA 1-7415

2544 Bennett A Claude @

Δ BA 1-9261

2550 Vacant

2550 Vacant

2600 Summit Market Δ VA 1-9177

W 26th intersects

2600 Summit Market Δ VA 1-9177

2600a Pena Albert F

2602 Lopez Florence
2602½Florez Veronica
2608 Knaus Frank ⊚ Δ LO 1-1448.

2610 Ramos Jesus W ⊚ Δ VA 1-0588

2614 Raya Clement Δ HA 1-3179

Andrede Jesse



# **AUTOMOBILE CLUB OF MISSOURI**

SERVICE AND PROTECTION FOR MOTORISTS WHO QUALIFY 2525 Gillham Rd. Call HArrison 1-4177

RUBBER MFG COMPANY 16th and Iron North Kansas City, Missouri S. W. **NOGGLE** CO., INC. Supplies For BAKERS CONFECTIONERS ICE CREAM **MAKERS PUBLIC INSTITUTIONS** 

> HOTEL AND RESTAURANT

EQUIPMENT

OVEN

EQUIPMENT AND **SUPPLIES** 

PHONE

VICTOR 2-2698

5TH AND

WASHINGTON



# RICH-CON Everything in HARDWARE

KELVINATOR DISTRIBUTORS

STATE LINE-Contd STATE LINE—Contd
4315 Needham Ida Mrs @
4317 Trinity Church of the
Nazarene.
4323 Burns John R
4325 ARichter Geo W @
4329 AWilliams Howard W
4333 Dushek Franklyn C @
4335 ACOX Edmond C @
4355 ACOX Edmond C @

Tresson Paul A
4339 Miller A E
4334 Maragala Leo M ②
4345 Wirth Jos
Forty-fourth intersects
4401 Molotsky Ely ③
4405 Alhenry Patk ③
4411 Misenhelter Edna B Mrs ③
4411 Misenhelter Edna B Mrs ③
4412 Misenhelter Edna B Mrs ③
4413 Misenhelter Edna B Mrs ③
4414 Misenhelter Edna B Mrs ③
4415 Lowery Clarence L ③
4419 Avincent Wm E ②
4421 Johnston Thos
4427 Spencer Sue A Mrs ③
4428 Young Anna J Mrs ⑥
4428 Young Anna J Mrs ⑥
4433 Agnasted John C
4435 Seigler John A
Forty-fifth intersects
4513 Ormsby Julia Mrs ③
4514 Gabrielson Wm ②
Wittse John
4517 Vacant
4519 McBratney Richd S ④
4523 Verstyn Jos
4525 AGood Erskin ④
4527 Aketcham Dale
Forty-sixth intersects
4607 AFoster Lee F ⑥
4613 Killingsworth Earl W ⑥
4633 Ogden Kenneth
4655 Jacobson Edw C
Forty-seventh intersects
4800 Jenkins Wm W ⑥
Stockbauhr Albert
Harmon John W dairy
products
4802 Jenkins Elza E ⑥
AStewart Claude E
4806 Miller Lona White Mrs
4807 Meyers W C
4811 Brown Milton P
4817 Alays Myron E
4821 Vacant
Forty-ninth intersects
4901 Alheath Otho J ⑥
4914 Achristopher Hearne ⑥
491

5100 DeFord Dinwiddie W clng
Dlant
5111ΔNault Clifford A ®
5115ΔMoore Hugh C ®
5116 Westwood Dairy Store gro
5119ΔCamp Saml H ®
5120ΔGreen Parrott Inn restr
ΔDowd John B
Fifty-second intersects
5200ΔWalters Dean Service fill
sta

5301\(^2\)Mission Hills Country Club
Mission dr begins
5400\(^3\)Stote Arch B \(^0\)
5410\(^3\)Graham Edwin H \(^0\)
5440\(^3\)Shepard Clarence E \(^0\)

Fifty-fifth intersects
5530\Dicket Hiram S \( \bar{0} \)
5550\Dicket Walthall Damon \( \bar{0} \)

Fifty-sixth intersects
56004Conway Gerald G ©
56204Hellings Jas M ©
562204Hellings Jas M ©
57284Washburn F R ©
57204Cowden Geo R ©
57254Wolferman Fred ©
57404Kuhn Henry H ©

5740ΔKuhn Henry H 

Fifty-eighth intersects

5800ΔJones Lillian Mrs

5811ΔVardeman Alma Mrs 

5815ΔGordon Geo L 

5820ΔWarrick Dupuy G 

5825ΔBerger Homer H 

5840ΔGregg S Boone 

Fifty-ninth intersects

5916ΔMohr Paul M

5924\( \Delta\) Burns Linford V \( \text{\text{0}}\)
Stratford rd intersects
6024\( \Delta\) Ford Ida C Mrs \( \text{\text{0}}\)
6025 Fiquet Louis A

Huntington rd intersects
6150\( \Delta\) Ridgway Susan Mrs \( \text{\text{0}}\)
6550\( \Delta\) Hahn Frank A \( \text{\text{0}}\)
7345\( \Delta\) Mathis Harold J \( \text{\text{0}}\)
7419 Vacant
7419 Vacant
7443\( \Delta\) Hickok Harrison S \( \text{\text{0}}\)
7444\( \Delta\) Hilbersst School
Seventy-fifth intersects
7500\( \Delta\) University of K C Golf
Club

Club

Club
Stewart Jack
Stewart Jack
T509 Kurzweil Floyd W
7701\[Delta Meadow Lake Riding Academy T723 Matthey Chas \( \emptysee \)
Ameadow Lake Riding Academy
7723 Matthey Chas \( \emptysee \)
Ameadow Lake Greenhouses
Seventy-ninth intersects
F022\[Delta Lectury se Julia Mrs
79221 Vacant
79221 Vacant
7923 Monahan Grover C
7941 Vacant
Fighty-first intersects
8141 Dunn John F chiropractor
8145\[Delta Johnston Louisa P \( \emptysee \)
8149\[Delta Heathman Homer V \( \emptysee \)

STEPTOE-(Changed to W 43d

STERLING PRICE AV—(Changed to W 53d)

STONE—From Dowden pl south two blocks, 2 east of N Mon-

STRATFORD RD — From W Fifty-ninth and Ward Park-way southwest across State Line to Oakwood rd (Mission Hills)

way southwest across State Line to Oakwood rd (Mission Hills)
1200AEddy Ned A
1206AKincaid Marvin B
1207ANotzon B A ®
1208AOppenheimer Geo ®
1211ACarpenter Emily K Mrs ®
1215ARobertson Earl E ®
1216ADowning Blatchford ®
1216ADowning Blatchford ®
1216AOcurtis Geo E ®
1221ACconnor John J ®
1224AChristopher Max A ®
1225AWoodbury Frank H ®
1225AWoodbury Frank H ®
1227 Vacant
1232AMurray Everett B ®
1241AChristopher Max A ®
1224AChristopher Max A ®
1225AWoodbury Frank H ®
1227 Vacant
1232AMurray Everett B ®
1241AChowles Howard Partin P ®
1245AWoods Robt P ®
1241AChowles Howard Partin P ®
1256ADavidson Hyman
1256ADavidson Hyman
1259ASmith Chester C ®
1262AHealey Michl J ®
1263ARoss Chas C ®
1263ARoss Chas C ®
1241ALuce Pauline M Mrs ®
1416AStewart Stanley G
1411AChieger Jack ©
1416AStewart Stanley G
1421ALuce Pauline M Mrs ®
1426APlickering Zoe C Mrs
1430ACasey Wm T
High dr intersects
1430ACasey Wm T
1500ABlack A Herbert @
1500ABlack A Herbert @
1500AGustafson Clarence W @
1516ASchopflin Helen Mrs @
1426ALINAN AV—(Changed to E
141th)

SULLIVAN AV-(Changed to E

SUMMIT—From 719 W Tenth south to E Eighty-third (From Thirty-ninth to Westport rd changed to Waddell av)

Thirty-ninth to Westport rechanged to Waddell av)

1003 Vacant
1005 Vacant
1007 Turner W Clyde
1009 Vacant
1011 Vest Della L Mrs
1015 Stengel Grant
Young Noah W
Dick Gerald R
Frame J Harry
bsmtAJones Maudie L
1017 Huff Eug S @
1025-31 Apartments
1025 Limerick Chester
ADeines Anna E Mrs mgr
Johnson Roy M
Duncan Harry I
1027 Reynolds Dorsey
Tatum Jas
Caldwell Thos C
Bickett Paul B
1028 Happy Grover C
1029 Peterson Carl
Kallas Louis
George Ludwig E
1031 Hinkel Seth L

Knight Carl
Dowell Jack
Owens Robt
Retheford Henry
Maisch Carl P
Cavender Geo
Bolle Henry
Simpson Virgil
Thompson Isaac
Cheek Harry
Dean Jas
Hunt Lionel
Simpson Michl

Hunt Lionel
Simpson Michl
Astewart John A
1036 Ferguson Ruth Mrs
Naughton Jas P
Dickerson Georgia Mrs
Watford Carl B
1100 Gladys Apts
ADavis Rose Mrs mgr
Fountain Alf N
Hickerson S Roy
bsmt Showalter Elinora Mrs
1102 Grandview Apts
Apartments:

1102 Grandview Apts
Apartments:
101\(\text{Alivers}\) Helen A Mrs mgr
102 Brown Eva Mrs
103 Miller Everett E
104 Coghill E S
201 Meade Albert G
202 Wallace John
203 Coleman Jas E
204 Pinkerman Russell
301 Hayes Geo
302 Beckham Floyd L
303 Vacant
401\(\text{Awadsworth}\) Perry D
402 Wadsworth Lawrence
403 Nelson Harry
404 Vacant
500 Sol Janitor

402 Wadsworth Lawrence
403 Nelson Harry
404 Vacant
bsmt Dyson Sol janitor
Street continued
1110 Wagner Geo

Twelfth intersects
1305-07 Cox Chas V furn rms
1308ΔTharp Anna Mrs
1309 Weisbrod Fred ②
1309½ Terrett Fred D
1311 Vacant
1312 McCabe Mary ③
1313ΔSullivan Mary M ④
1313ΔSullivan Mary M ①
1314 Star of Hope Temple
Spiritualist Church
1315 Vacant
1316 Westlake Hotel
1323 Stahl Ernest A
1327 Vacant
1330 Robertson Clara M Mrs
Fourteenth intersects
1400ΔTriple A Food Market
1400½ Kurtis Michi
1402 Hatchel Wilburt L
1405 Long Thos
Reischman John H
Hanley Carl O
rearAFord Ernest H
1408 Osborne Wm H
1410 Vacant
1411ΔLatham John C ③
1412 Vacant
1413ΔCollins Robt F

1411\(\Delta\)Latham John C \(\emptyrearrag{0}\)
1412 Vacant
1413\(\Delta\)Collins Robt F
1415 Dennis Louis D \(\emptyrearrag{0}\)
1417\(\Delta\)Morris Ambrose F \(\emptyrearrag{0}\)
1418 Hunter David G \(\emptyrearrag{0}\)
1419 Beaver Logan C
1421\(\Delta\)Mendenhall Geo W
1422 Kirkley R Meivin \(\emptyrearrag{0}\)
1423 Cook Bert E
Little Louis
1424 Brace John M \(\emptyrearrag{0}\)
1425 Lamberta Dominico \(\emptyrearrag{0}\)
1426\(\Delta\)Levaughn \(\Delta\)pts
4partments:

Apartments:
1 Matthews Gladys Mrs mgr
2 Vacant

Backett Carl

Backett Carl
Bedenbender Irene
Mills Walter W
Carson Caid
Hurtt C Euell
Mitchell J J
Vacant
Vacant

10 Vacant
11 Cooley Alpha T
12 Vacant
13 Blakeley Sherman
14 Vacant
15 Bond Chas L
16 Maxwell Frank
17 Thomas Bernie
18 Newell Harry J
19 Francis Dale
20 Fisher Thos
21 Cook Ralph H
22 Getz Emma Mrs
23 Vacant
24 Slaton Herman J
25 Johnson Beulah Mi

24 Slaton Herman J
25 Johnson Beulah Mrs
26 Livingston G L
27 Neal Frank E
28 Stout Theo
29 Gibbons Helen
30 Anderson Alex J
31 Kurtze David E
bsmt McLaurian Thos
8treet continued
1427\(^2\)Moorhead Earl E @
1429\(^2\)Letcher Jack L
1431\(^2\)Goodell Louise Mrs @

SUMMIT—Contd rear Ward Henry Braden Mordica L 1432 Goodell Robt 1434 ACconey Jos P ® 1438-40 ASherman Wm W ®

**PHONE VICTOR 7600** 

furn rms

Sixteenth intersects

1603 Vacant

1604 Self Edwin J

1605 Bruno Saml shoe repr

1607 Walsh Wallace radio repr

1609 Vacant

1610 Medae Dillie Mrs @

1612 Sheehan Lawrence D

1613 Wiese Jas A

1614 Hayslip John W

1615 O'Bryan Ina Mrs

1616 Sheldon Fred

1617 Alrwin Ollie E

1618 Cecil Chas L

1619 ABrown Chas E

1620 AForeman Marion E

1621 Erwin Floyd

Walker Jas

Carpenter Acel A

1622 Church of God

1623 Large Anna Mrs furn rms

1625 ALittle Clara J Mrs

1626 APruitt Wm A @

1627 Martin Wm C

1628 ALynch John C @

1631 Enlow Archie W

1633 Bryant Mayme L @

1631 Bnlow Archie W

1633 Bryant Mayme L @

1635 Berrey Joel A

Toyne Ralph

bent Vacant

1637 Adcock Stanley H

Thompson Howard

1638 Woods Jos

1639 ACordova Jos L

AChernikoff Mayor

1642 Walker Lottie L Mrs

1644 Conner Wm H @

1645 Haas Albert J

Tooker Teresa Mrs

Griggs Mildred

ARedwine Hoilis

1646 Hixson Ray

1647 Bougher Albert L

AStretton Herbert

AScheetz John R

bent Lofil Phillips David T

bent Vacant

1649 ABougher Lon @

1650-52 ALogeman Geo

1651 Phillips David T furn rms Sixteenth intersects 1603 Vacant

1659-E20 Logeman Geo
1651 Phillips David T
bent Vacant
1653 Wise Aubrey
1657ASharp Albert ©
1659ARoark Reginald L
1661 Roark Reginald L used

1669ΔRoark Reginald L
1661 Roark Reginald L used
cars
1662 Wells Wm T dry gds
1663 Connor Gerald J beer
1663½ O'Connor Gerald J
1664ΔWonder Bar liquor
1666ΔWest Side Realty Co
ΔSheldon Hervey E dentist
ΔBishop John D
1667ΔChernikoff & Co
1668ΔGraham Drug Stores
Seventeenth intersects
1700ΔMabry Saml A phys
ΔMcDermit & Weise
billiards
Allison Clifford
Daugherty Edw G
1701-03ΔStern & Co dry gds
1702ΔPlayer Roscoe C jwlr
1704ΔMossom Marie Mrs ⑥
1705ΔHerring Lon furn rms
1706ΔBuckley Edw M ⑨ plmbr
1710 Molineux Jos W
1713 Summit Theatre
1714ΔAnderson Andrew ⑩
1715 Coffey Vlasta Mrs confr
1718ΔPardue E G ⑩
1719ΔBoener John B ⑩ furn
rins
1700 Cole Winford

1718ΔPardue E G ®
1719ΔPardue E G ®
1719ΔPacener John B ® furn
rms
1720 Tole Winford
1721 Vacant
1724 Grammens Edw ®
1726ΔLarkin John B ®
ΔFlahive Thos P
1728 Wilson Hazel E Mrs
1729ΔRowden Wm C
1731 Wright Sarah Mrs
VanHorn Ralph D
1735 Jewell Wm Baptist Church
1736 Bruno Sami
1737ΔPhares Jos
1740 Baker Geo
1742 Driver Anna Mrs
1745ΔReber Clara A Mrs ®
1747 Williams Elsie Mrs
Dern Geo ®
1748ΔPope Lula M Mrs ®
1752 Poland Wm H ®
Eighteenth intersects
1800 Vacant

1800 Vacant 1800 Vacant
1802 Vacant
1804 Vacant
1806 McCampbell Otis
1811AWhite Carrie H Mrs
Hinecker Rex
1815 Hamby Gus ©
1817 Kronar Tillie furn rms
1819ACuningham Mary I Mrs

# REEDER **INSURANCE AGENCY**

"The Agency Known for Its Friendly Service"

Save 25% on Your Fire Windstorm and Automobile Insurance

1009 **Baltimoré** Avenue

TELEPHONE VICTOR 2608

Paper BOOK Ruler MANUFACTURERS W ercla" Binding **LOOSI** 

DERS

Liberal Trade-Ins!

1101 McGEE NORTH - MEHORNAY VICTOR 3366

# MORTGAGE LOANS TEL. HARRISON 1311 1 - INSURANCE MANAGED œ | REALT RENTALS ESTATES N = 6 ш ESTATE — LONG BLDG. ☎. 6 ينا ¥

E. F.

PIERSON

& CO.

**INSURANCE** 

Automobile Bonds Liability

> Compensation Burglary Life Accident

٠ REAL **ESTATE** Sales Rentals Loans Leases

Appraisals Property Management

311 COMMERCE BUILDING K. C., MO. HA. 6717 2029 Haggard Robt E
2030 Vacant
2031\(^{\text{A}}\) Robertson John
2032\(^{\text{A}}\) Hardin Jas E clnr
2033 Gentry Frank
2034 Stiles E Paul
Orahood Etta M Mrs
Kincaide Kenneth
Carey John
Ketter Louis
2035 Loomis Raymond H
Cook Martha E Mrs
2037 Wood Jas A
Stand Berne S Mrs
Twenty-first intersects
West Pennway intersects
2100\(^{\text{A}}\) Oglivie Pharmacy
\(^{\text{A}}\) ADicuss Cleo
\(^{\text{A}}\) Shenk Ethel Mrs
2106 Kee Arth 2100 A Oglivie Pharmacy A Dicuss Cleo AShenk Ethel Mrs
2106 Kee Anth
2108 A Verian Emma J Mrs ©
2112 Yerian W Verle
2116 Conway Stella N Mrs A VanCamp Jerry F
2118 Ramirez Jos R
2119-3 Terminal Block Apts
2119a Bloom Wm
2119b Mattson Jack
2119b CaKunz Ruth Mrs
2119d Lehmer Richd A
Watkins Stanley
2120 Rhodes Elmer L
2121a Barlow Freda Mrs
2121b Holiman M Elbert
2121c Vacant
2121d Sinclair May
2122A Lopez John ©
2123a Remley Jas
2123b Vacant
2123c Smith Clyde
2123d Nichols Matilda Mrs
2124 Carreon Carlos Rev
2125c Wood Patk
2125c Wood Patk
2125d Vacant
2127a A Hammack Geo
Hammack Mary Mrs mgr
Office of Apts
2127b Hearn Lonnie E
Elliott Benj
2127c Whitacre Eug K
2127d Taylor Chas M
Valdepena Bernard
2128A Frogue Arth J ©
2129a Estes Harold
2129b Pearson Geo E
Winterhalter G Wm
2129c Grubb Jos W
2131b Moore Laura Mrs
2131c Wood Russell W
2131a Davis Ray V
2131b Moore Laura Mrs
2131c Wood Russell W
2133b Farrow Henry
2133b Farrow Henry
2133c King Elbert B
2133d Turner Maggie V Mrs
2135b Vacant
2135c Vacant
2135c Vacant
2135c Vacant
2135c Vacant

Kansas City, Mo.

SUMMIT—Contd
1822 Wall John R
ΔKranichfield Andrew H
1824 Sheahan Nora
Fiedler Leatha Mrs
Hosey Albert H
1833 Garcia Rafael
1835ΔHickey Jennie M Mrs
1837 Arnold Tandy J
nw cor TwentiethΔWest Junior
High School
ΔPublic Library (West Br)
Twentieth intersects

High School
APublic Library (West Br)

Twentieth intersects

2000-22 Bonita Apts
2000-22 Bonita Apts
2000-24 H contr
Beach Gilbert
VanDolah Floyd
bent Lewis Arth janitor
2002 Masters Dessa Mrs
ASpyres Claude E
Stevens Earl F
2004 Tinsley Marshall
2005 Shappell John J
Bennett Whorton N
2006 Smith Harvey S @
2007 Canning Francis O @
2007 Canning Francis O @
2009 Duff Margt Mrs
2011 Rogers Chas B @
2013 Laughrey Clyde
2014 Beades Wm @
Terrell Wolford C
2016 Graham Edw @
2016 Newton Mary E Mrs @
2017AYoung Jos K
Root Jas A
2018 Clay Lawson @
2019 Wagner Edw G
2020 Baker Hess
2021 Whitaker Edw L
AKnapp Jess G
2023 Paul John K
Trehilcott Wm jr
2024 Scruggs A Jennie Mrs @
2026 Crow Roxie Mrs
2026 Crow Roxie Mrs
2027 Haggard Robt E
2030 Vacant
2031ARobertson John
2022AHardin Jas E clnr

**EASY TERMS!** 

FURNITURE COMPANY "Everything for Everyroom in Everybome!" 2137a Cates Zelpha Mrs
Cavner Frances M Mrs
Estes Clyde
2137b Bresnahan Jas
2137c Smith Ella Mrs
2137d Newhouse Robt
2139\(\Delta\) Swedish N N & E Hall
Facklan Independent Order
of Vasa
Astrid Independent Order
of Svitiob
Danish Brotherhood
Danish Brotherhood
Winnekee Council of Pocahontas hontas
Thowald Independent Order of Vikings
Swedish Pioneer Society of K C der of Vikings
Swedish Pioneer Society of
K C
Gotha Independent Order
of Svitiob
K C Lodge No 220 (O of
R M)
Nytta Noje & Enighet
Lodge
Brotherhood of Locomotive
Engineers No 824
Brotherhood of Locomotive
Firemen & Enginemen
Roanoke Lodge No 692
Brotherhood of Railway
Trainmen No 732
Brotherhood of Railway
Carmen No 439
Royal Neighbors
Brotherhood of Railway
Firemen & Eng No 231
Vacant 2141 Vacant 2143 Vacant yards
Twenty-fifth intersects
2516\( \Delta \) C Ornamental Plaster &
Stone Co
\( \Delta \) Slater Tile & Mantel Co
\( \Delta \) Bradbury Gilbert V
research eng
252\( \Delta \) Shelmandine Pauline \( \Delta \) Mrs
252\( \Delta \) Gilbern \( \Delta \) Mrs 2520JSneimandine Pauline Mrs 2524 Gibson Asa 2525 Vacant 2526 Groom Cecil E 2527 Daws Dallas H @ 2529 Wilborn Andrew D 2530ASchroeger Lena A Mrs @ 2532AStromer Wm @ 2530∆Schroeger Lena A Mrs
2532∆Stromer Wm ⊕
2533 Vacant
2534 Magnuson Ernest F
2535 Mith Dennis G
2536∆Walsh Wm P
2537 Riggs Jos C
Hauber Josie E Mrs ⊕
2538∆Wallace Fred G
2538½ Walsh Wm F
2539 Fleming Patk J ⊕
2541 McCrary Herbert K
2542 Kupersmith Julius J ⊕
2541 McCrary Herbert K
2542 Kupersmith Julius J ⊕
2543 Williams Jas R
2544 Leftwich Frank
2545 Close Hubert
2546 Baker Frank W
2547 Beaman Amos W
2548 Rawson Orville B
Richardson Geo L
2549∆Kupersmith J J restr
2550½ Rounds Bert
Twenty-sixth interse 

2642 Worrel Albert H AGillam Geo A Twenty-seventh interse

2700 Lacey Augusta C Mrs

2704\(^\text{Newby}\) Chas E @

2706 Thompson Ray W

2708 Hawkins Geo C

2710 Davenport Edgar B

2712 Miles Russell W

2714 Nolan Ann Mrs

2716 Kelley Jas J

2718 Davis Edgar J

27120\(^\text{Weaver John E}\)

27220\(^\text{Weaver John E}\)

27224 Vaughan Roy E @

2728 Vacant

2730 Laird Albert E

\(^\text{ABoyer Carrie E Mrs}\)

2734 \(^\text{Vacant}\)

2736 Brittain Ora H

2736 Brittain Ora H

2738 Vacant

2740\(^\text{MmcDonnell Alex J}\)

Watts John J

2742\(^\text{MmcDonnell Mayme Alale Edgar E}\)

bomt Collins Myytle Mrs

Twenty-eighth interse Twenty-seventh intersects Twenty-eighth inte

2802 Liberty Arth R

2804 Kreisel Herman L

2806 Vacant

2808 Moran Frank P ©

2810 Pickett Michi J ©

2812 AHeinze Jos E

ABarron Marie Mrs

2814 Lynch Jas W

2826 Qualis Ershel D

2828 Clarkson Ella Mrs

Rothberger Leo A

2836 ABrown Roy

2840 Brown Norman

2842 APatterson Earl ©

2844 Wright Mary E Mrs

2846 Bolin Strother D

2846 Vacant

2848 Martin Etta J Mrs

2848 Martin Etta J Mrs

2850 ½ Reed John L

Twenty-ninth inte Twenty-eighth intersects Twenty-ninth intersects
2900\( \Delta \text{Stov}\_2 \) Reed John L

Twenty-ninth intersects
2900\( \Delta \text{Stov}\_1 \) Claude D \( \text{@ gro} \)
2901\( \Delta \text{Schmidt} \) Lena Mrs \( \text{@ Brown Mary Mrs} \)
2914\( \Delta \text{Stell Granville S} \( \text{@ } \)
2919 \( \text{Bibbs} \) Alpha O
2921 \( \text{Vacant} \)
2925 \( \text{Vacant} \)
2927 \( \text{Jackson Wilbur} \)
2928 \( \text{Power More Missionary} \)
Colored \( \text{Baptist Church} \)
2934\( \Delta \text{Ezell Wayman} \)
2934 \( \Delta \text{Ezell Wayman} \)
2938 \( \Delta \text{Williams Harvey A} \)
2938 \( \Delta \text{Boyd Chester L} \)
2942\( \Delta \text{Hatcher Herbert T} \( \text{@ } \)
3008 \( \text{Vacant} \)
3010 \( \text{Lacy Chas} \)
3040\( \Delta \text{Avidson Harold B} \) \( \text{fill sta} \)
\( \text{Karnes blvd intersects} \) 3008 Vacant
3010 Lacy Chas
3040 Arvidson Harold B fill sta

Karnes blvd Intersects
31050 Alexidson Kath M Mrs (a)
31050 Alexidson Kath M Mrs (a)
31050 Alexidson Kath M Mrs (a)
31010 Alexidson Kath M Mrs (a)
31110 Alering J Carl
31110 Alering J Carl
31110 Alexidson Mrs (a)
31110 Alexidson Mrs (a)
31110 Alexidson Floyd L
3115 McIntyre Leo J (b)
3116 Kells Arth W
ASchwartz Esta Mrs
3117 Mageri John
3118 Acolgan Floyd L
3119 Alilier Evan E
31200 Mason Dica A Mrs (a)
31210 Alarson Hedda Mrs (a)
3122 Alarson Hedda Mrs (a)
3125 Colwell Geo R
3127 Alarks Harriett L Mrs (a)
3126 Alarson John J
3129 Alexidson John J
3132 Donaldson Ernest L (a)
3133 Alexidson Ernest L (a)
3133 Alexidson Michi J (a)
3141 Bishop Wm H
3143 Thompson Leroy (a)
3144 Murray John T (a)
3146 Aldolan Margt Mrs (a)
Thirty-second intersects
3201 Alexidson Mrs (a)
3203 Vacant
3204 Malexidson Patk J
3217 Alaring Mrs
3219 Dempsey Verne
3210 Alaring Mrs
32110 Alaring Mrs
32110 Pempsey Verne
32214 Chambers Dora Mrs (a)
32215 Chambers Dora Mrs (a)

**EASY TERMS!** 3237AOrgan Jack C
3231 Vacant
3241 Vacant
3241 Vacant
3243 Huoni Mary E Mrs ②
3247ΔRoanoke Cleaners
Thirty-third Intersects
3301ΔStack's Pharmacy
3303ΔGodler Saml shoe repr
3305 Vacant
3307ΔLutz Wm Plumbing &
Heating Co
3309ΔFuller Cleaners
3311ΔTsugawa Seichi
3312ΔPalmer Bertha T Mrs ③
3311ΔTsugawa Seichi
3312ΔPalmer Bertha T Mrs ④
3316 Apartments
1 ΔBarthelson Hildur C mus
tchr
2 Cousins Harold
3 Plumberg Leo A
4 ΔGrooms Kath
3316ΔSmith Anna M ④ drsmkr
3317ΔJackson Estella M
ΔPetite Beauty Salon
319ΔMagee Electric Co
Morris Chas E barber
3320ΔSuilivan John J ⑥
3321ΔMartha Beauty Shop
3323 Graham Eva W Mgs
women's wear
Graham Chas E ⑥
3325 Apartments
1 Gavin John F
2ΔSegrist Urna F Mrs
3 Anderson Thos E
4 Ahlenstorf Roy
5 Nelson Oscar R
6 Rosenberg Elsie
7ΔHunt Birch
8 Chapman F G
8treet continued
3226ΔKelley Wm ⑥
3327ΔFletcher Ray A gro
3324Δashe Michl J ⑥
3324Δashe Michl J ⑥
3324ΔAshe Michl J ⑥
3334ΔAshe Michl J ⑥
3334ΔAshe Michl J ⑥
3334ΔAshe Michl J ⑥
3334ΔAshe Ralph J ⑥
3344 Murphy Jos W ⑥
3346ABurkhardt Edw A ⑥ phys
Thirty-fourth intersects
3401 Kearney Frank J
Smith Quantrell
3411 Vacant
3415ΔMullin Michl E ⑥
3419 Vacant
3415ΔPrink Eliz B
3417 Houlihan Edw J
ΔRing Robt E
3419 Vacant
3415 Hart Cornelius A
ΔSheppard Robt W
3437ΔTobin Edw T ⑥
3438ΔHiggins May Mrs ⑥
3438ΔHiggins May Mrs ⑥
3438ΔHiggins May Mrs ⑥
3434ΔHurgins May Mrs ⑥
3434ΔHurgins May Mrs ⑥
3434ΔHurgins May Mrs ⑥
3444ΔDonaldson John E ⑥
Thirty-fifth intersects
3416ΔCresthaven Convalescent
Home 3512\Davis Dean T @
3516\Davis Dean T @
Thirty-sixth intersects

ne cor 36th Norman School
3605-07 Valentine Apts
Akaiser David D
Brooks Laura M Mrs
Sells Genevieve Mrs
3607\David Gilliat Ralph
AFleeman Pearl M Mrs
Asykes Geo B
Bennett Jas F
3617\David Vouart Harry A @
3621\David Evans Elijah J E @
3621\David Evans Elijah J E @
3623\David Farrah Wm Y
\[ \David AHObbs Zacheus A \]
\[ \David AHOBS Zacheus A \]
\[ \David AHOB

fur ca · 1113 ·

FURS OF DEPENDABLE QUALITY

SUMMIT—Contd 1426 LeVaughn Apts

SUMMIT—Contd

1426 LeVaughn Apts

Apartments:

1 Jackson Walker E 
3 Laird Theo
4 Price Frank
5 Dorsey Leo
6 Setarlee Fred
7 Roberts Louise
8 Mangio Nellie Mrs
9 Vacant
10 Kelly Lula Mrs
11 Fitzgerald Owen J
12 Vacant
13 Scott Edw
14 Vacant
15 Monger Thos
16 Vacant
17 Walls Roy
18 Lowman Robt
19 Vacant
20 Dudley Jack
21 Cook Ralph
22 Moss Clarence
23 Smith Mildred V
24 Slayton John
25 Maxadeen Chas
26 Brown Herschel
27 Blattman Homer
28 Morrison Wm
29 Cravens John

23 Smith Mildred V
24 Slayton John
25 Maxadeen Chas
26 Brown Herschel
27 Blattman Homer
28 Morrison Wm
29 Cravens John
30 Denton Jas E
31 Coen Robt D
bsmt Craig Erwin janitor
Street continued
1427 Moorehead Earl E ©
1429 Basta Michl
1431 Goodell Lou Mrs furn rms
1432 Fry Andrew
1432 Fry Andrew
1434 Cooney Jos P ®
1438 Sherman Wm W furn rms
1440 Plank Jack

Sixteenth intersects

Sixteenth intersects

Sixteenth intersects

Wall Mattie Mrs beauty

Shop

1604 Forrest Griss

1605 Vacant

1607 Hardin Jas E clnr

1609 Vacant

1610 Medae Dillie Mrs

1612 Sheehan Lawrence D

1614 Dellinger W F @

1615 Hurshey Steven A

1616 Sheahan Wm J

1617 Garnett David H @

1618 Grantham Jos F

1619 Nitchy Augusta H @

1620 Young Wm L

1621 Vacant

1622 Summit St M E Church

1623 Large Nannie Mrs furn

1624 Vacant

1625 Neitling Selina Mrs

1626 Pruitt Wm A

1627 Pruitt Harley H @

1628 Lynch John C

1629 Hanson Jas J @

1630 Peterson Albin E

1631 Beasley Gertrude @

1632 Morrison Bessie Mrs

1633 Green Cardia

1635 Lotz Elmer

1637 Davis A May Mrs

1638 Berger Anna C Mrs

1637 Bovis A May Mrs

1641 Murphy Wm V

1642 Scheetz John R

1644 Holloway Elmer R

1644 Holloway Elmer R

1645 Glass Maurice B

1646 Glass Maurice B

1647 Morrell Frank

1647 Morrell Frank

1648 Bell John C

1649 Beugher Lon @

1640 Crockett Marshall A

1641 Murphy Mr O

1642 Collins Birdie Mrs

1653 Bradfield W M @

1654 Vacant

1655 Clonnial Dining Room

1656 West Side Realty Co

1657 Sherlow A Sararath Sararath

1656 Coroder Clifton C drugs

1657 Moss Fred B gro

1650 Coroder Clifton C drugs

Seventeenth intersects
Graham Wm V drugs
Mabry S A phys
Mathews Frank
701-03 Stern & Co dry gds

1702 Player R C jwlr
1704 Mosson John B
1705 Spitzer Floyd furn rms
1706 Buckley E M @ plmbr
1710 Bayless Lewis E @
1714 Anderson Anderso @
1715 Summit Theatre
Summit Confy
1718 Pardue May Mrs @
1719 Boener John B @ furn
1718 Pardue May Mrs @

Summit Conty
1718 Pardue May Mrs ®
1719 Boener John B ® furn
1720 Williamson Ivan
1721 Vacant
1721 Vacant
1724 Gammens Edw ®
1725 McNulty H J
Clark Francis M
Larkin Maude E ®
1728 Hayslip John H
1729 Rowden W C
1731 Braden Hugh
Graham Ornan E
Letcher Jack S
1735 Jewell Wm Baptist Ch
1736 Williams John A
1737 Bodenhamer Harry E ®
Sandlin Jos
1740 Callison Chauncey S ®
rear Hill Mary J Mrs
1742 Holman Genamer Harry E
1742 Johnson Leonard W
1745 Reber Clara A Mrs ®
1744 Pope Lula M Mrs ®
1748 Pope Lula M Mrs ®
1890 Border John W
1890 Border John W
1802 Hildreth Carrie M Mrs
1804 Saunders Jas H
1806 McCampbell Otis
1811 White Carrie Mrs
Harris Clifford
1815 Hamby Gus ®
1817 Gilliland John E
1819 Vacant
1822 Wilkerson Myrtle M Mrs
1824 Duff Margt Mrs
Hovis Lowry
1833 Vacant
1835 Hickey Jennie M Mrs ®

1833 Vacant 1835 Hickev Jennie M Mrs @ 1837 Arnold Wm R 1839 Hasten Wm H nw cor Twentieth West Junior High School

High School

Twentieth intersects

2000-02 Bonita Apts
2000 Turley Robt H
Spurgin Walter E
2002 Doering Emil L
2004 Vacant
2005 Dodson Stella Mrs
Curts Bert H
2006 Smith Harvey S
2007 Canning Paul ©
2009 Wenne Edw
2010 Christian Jos
2011 Doyle Thos L
2013 Spaulding Frank
2014 Beades Wm ©
2015 Bolling Wm S
2016 Newton Mary E Mrs
2017 Hasenritter Grace Mrs

2016 Newton Mary E Mrs

2017 Hasenritter Grace Mrs
Eberhardt Earl D

2018 Clay Lawson ®
2019 Simpson Fred E
2020 Harris Lula Mrs
2021 Paul John P
2023 Young Jos K

2024 Bryant Gus
rear Cruggs Jennie A Mrs
2025 Hayward Jay T
2026 Crow Roxie Mrs ®
2027 Laughrey Clyde
2028 Davis Cornelia Mrs
2027 Laughrey Clyde
2028 Davis Cornelia Mrs
2029 Zito Jas S
2031 Ade Harry C
2022 Burke C Michl confr
2032% Vacant
2033 Bayless Lawrence C
2034 Misenhelter Emma Mrs
2035 Nichols Jas P
Heimovitch Morris ®
2035 Schwartz John
2037 Hammack Geo V ®
Wimmer Agnes Mrs
Ade Harry
Twenty-first intersect
West Pennway intersect

Ade Harry

Twenty-first intersects

West Pennway intersects

2100 Ogilvie Benj L drugs

2100 Renz Stacy

2106 Higgins Wm D

2108 Yerian Emma J Mrs ©

Yerian Arlie G

2110 Vacant

2112 Yerian W E

2118 Guerra Jos

2119-37 Terminal Block Apts

2119A Snyder Edw C

2119B Crandal Robt B

Terminal Block Apts—Contd
2119C Matthey Thos—M
Hankins Nathaniel B
2119D Warrenburg Wilton E
2120 Bates Jack L
Lauten Carl
2121B Young Paul
McGaughey Carl W
2121C Vacant
2121D Banning Eliz Mrs
2122 Bair Lester C
2123A Vacant
2123B Jones Clarence A
2123C Crabtree Marie Mrs
2124S Nagles Corbet A
2125E Nagles Corbet A
2125B Nagles Corbet A
2125C Vacant
2127B Armstrong Thos
2127B Armstrong Thos
2127C Cramer Wm H
2127C Cramer Wm H
2127C Cramer Wm H
2127C Cramer Wm H
2127D Vacant
2129D Bradley Wm H
2129D Bradley Wm H
2131D Bradley Wm H
2131A Brown Chas F
Turner Margt V Mrs
2131B Vacant
2131D Barnes Ray
Ewing Roy
Boren Jos
2132B Barnard Wm E 
Bloom Oscar L
2133A Fitzgerald John
Hill Harry H
Chatham Jack
2133B Vacant
2133C Woodward Jas W
Taylor Ida Mrs
Thomas Glenn
2133D Mathews Ollie Mrs
Riedl John
2135A Adkins Frank L
Cate Zylpha Mrs
2135B Nickels Lodema Mrs
2135B Nickels Lodema Mrs
2137D Barnes Ray
2137A Ross Virginia Mrs
2137D Bradley Nettie Mrs
2137D Branes Ray
2137A Ross Virginia Mrs
2137D Branes Ray
2137B Smith Henry
2137C Bradley Nettie Mrs
Crumpacker Chas
2137D Hayes John C
2138 Rumbley John P
2139 Swedish N N & E Hall
Nytta Noje & Enighet
Society
211 Trabon R J gro
2121 Stainbrook Sherman
2314 Southwest Cleaners
2314 Survez Jora Mrs
2315 Naciel Jos
Silva Julio
2307 Rivery Tynacio
Gomez Jos
2309 Moran Cath Mrs
2311 Keating Caroline Mrs
2311 Keating Caroline Mrs
2311 Keating Caroline Mrs
2312 Stainbrook Sherman
2314 Southwest Cleaners
23149 Survez Marshall R
2316 Vacant
2316 Vacant
2316 Vacant
2316 Vacant
2316 Vacant
2316 Vacant

2314 Southwest Cleaners 23144/Suarez Marshall R 2316 Vacant 2318 Vacant 2320 Vacant 2320 Vacant 2322 Sullivan Wm 2324 Beswick Harold 2d hd

furn Biechel N J barber

Vacant Southwest blvd intersects
Twenty-fourth intersects
2401 Barnett Fuel Co
O K Coal Co
American Fuel Co

American Fuel Co Liberty Coal Co People's Coal Co K C Power & Light Co yards 2435 K

Twenty-fifth intersects
2516 K C Ornamental Plaster
& Stone Co
Vermiculite Insulating

Corp Slater Tile & Mantle Co whse

whise
Bradbury Gilbert V contr
Chrisman Jas W
Bowen Fred
Downey Fred
Groom Thos D
Wagner John E  $\frac{2520}{2524}$ 2525

Victor 1583 ROOFS OVERHAULED 1007 Waldheim

Fire, Plate Glass, ņ ٦٩

PHONES HARRISON 3441-3442 916 WALNUT ST. BLDG. R. FIDLAR, Branch I WRITING Bonds and Au Automobile

KANSAS CITY,

nch Manager

S

# rescent Electrical Company

Phones VI 8002-8003

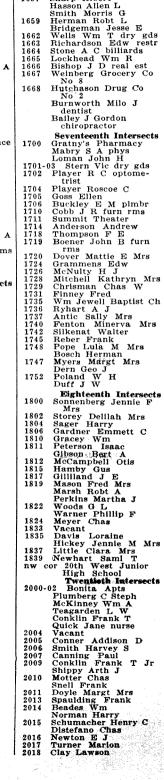
CONTRACTING ENGINEERS Power and Lighting Installations, Motors, Supplies & Repairs.

808 Delaware St.

| 1015                 | Gargotto Chas   | Aparti               |
|----------------------|---|----------------------|
|                      | O'Neill Jas J Bishop J L Johnson Bertha Mrs                                   |                      |
| 1017                 | Huff Eug S  |                      |
| $1024 \\ 1025$       | Vacant<br>McKimm Jas  |                      |
| 1027                 | Brown Claude L<br>Gabriel Alex  |                      |
|                      | Lanning J<br>Lindahl Wm<br>O'Brien Myrtle Mrs                                 | 1                    |
| $1028 \\ 1029$       | O'Brien Myrtle Mrs<br>Yingling Chas H   | 1 1                  |
|                      | Harmon Berry<br>Boles Grace Mrs   | 1                    |
| 1031                 | Deines John J<br>Mosby Ernest<br>Mills Fred                                   | 1                    |
| 1034                 | Mills Fred<br>Dobbins May   | 1                    |
| 1034                 | Dobbins May<br>Jacoby John<br>Clark Daisy                                     |                      |
| 1036                 | Cole Eliz   | ]                    |
|                      | Lynd Thos  Eleventh Intersects  |                      |
| 1100                 | Gladys Apts<br>Maloney J M<br>Pollock Willie Mrs                              |                      |
|                      | Pollock Willie Mrs<br>Lurker J P  |                      |
|                      | Huntington Fred   | i .                  |
|                      | Troxell Mary L<br>Kersey Mary L<br>Moore Jesse                                |                      |
|                      | Ott Roy   |                      |
|                      | Edmond Paul<br>Brice Wm<br>Hill Hazel Mrs<br>Shelton Thos W                   | 1427                 |
|                      | Sherron Thos W  | 1429                 |
| 1102                 | Grandview Apts  | 1431<br>1432<br>1434 |
| Apai                 | 1 Hart Ernest<br>2 Vacant   | 1434<br>1438         |
|                      | 3 McAdoo Alva R   |                      |
|                      | 5 O'Brien H J   | 1603<br>1604         |
|                      | 6 Vacant<br>7 Ridenour Jas M  | 1605<br>1607         |
|                      | 7 Ridenour Jas M<br>8 McAdoo Fred<br>9 Gosney Josef                           | 1609                 |
|                      | 10 Winningnam Chas  | 1610<br>1612         |
|                      | 11 Colvert A J<br>12 Alien C F<br>13 Carlyle Farris R                         | 1613<br>1614         |
|                      | 14 Vacant<br>15 Johnson Andrew  | 1615<br>1616         |
| 1110                 | 16 Seaton Robt L  | 1617                 |
| 1110                 | ½ Leonard Hazel Mrs   | 1618                 |
| 1221                 | Twelfth Intersects<br>Vacant  | 1619<br>1620         |
| 1305                 |   | 1621                 |
| 1308                 | furn rms<br>Rich Edw furn rms   | 1622                 |
| 1369                 | Myers Clara Mrs   | 1623<br>1623A        |
| 1311<br>1312<br>1313 | Oulrey Helen Mrs Myers Clara Mrs Welsbrod Fred McCabe Mary Sullivan Mary M    | 1624                 |
| 1313<br>1314         | Sullivan Mary M Hart & Hart whse Brown Claude Riverview Hotel Campball Martha | 1625                 |
| 1315<br>1316         | Brown Claude<br>Riverview Hotel   | 1626                 |
|                      | Campbell Martha J<br>Mrs  | 1627<br>1628<br>1629 |
| 1323                 | Jones Jos E   | 1629<br>1630         |
|                      | Hodgden Glenn R<br>Conser Chas  | 1631<br>1632         |
| 1327<br>1330         | Plank John<br>Ryan W J<br>Counsell C M phys                                   | 1633                 |
| 1330                 | Rex Bessie Mrs  | 1634<br>1635         |
| 1400                 | Fourteenth Intersects<br>Asner Clarence gro                                   | 1637                 |
| 1400<br>1402         | Williams Annie Mrs  |                      |
| 1405                 | Chambers Clarence<br>Eatherton Harry E  | 1638                 |
| 1408<br>1410         | Paullin Nannie B Mrs<br>Vacant  | 1639                 |
| 1411<br>1412         | Deem Wm J<br>Hale Douglas C   | 1641                 |
| 1413                 | Carlson John<br>Downs John  | 1642<br>1644         |
| 1415<br>1417         | Kurzwell Mamie Mrs  | 1645                 |
| 1418                 | Hunter D G  |                      |
| 1419<br>1421<br>1422 | Smith Arth<br>Collins R F<br>Kirley R M                                       | 1646                 |
| 1422<br>1423         | Williams John   | 1647                 |
| 1424                 | Kelley Lucy<br>Brace J_M_   | 1648<br>1649         |
| 1425<br>1426         | Dominico Lamberta<br>Le Vaughn Apts   | 1650                 |
|                      | Jackson Walker E  | l                    |
| 8                    |   |                      |

| parti                | nents   |
|----------------------|---|
| •                    | 1 Scannell Paul   |
|                      | 3 Epard Elberta   |
|                      | 6 Todd Paul   |
|                      | 7 Bowman Jos<br>8 Vinyard Ralph<br>9 Custer Martha  |
| ,                    | 9 Custer Martha   |
| 1                    | 0 Billman Henry<br>1 Smithers Theo<br>2 Brown J A   |
| 1                    | 2 Brown J A 3 Lersman Raymond A 4 Price Chas F 5 Schraeder Claude   |
| 1                    | 4 Price Chas F<br>5 Schraeder Claude  |
| 1                    | 6 Batman Hettie<br>7 Passler Warren T   |
| 1                    | 5 Schrädder Claude 6 Batman Hettie 7 Passler Warren T 8 Mackey Leo 9 Vacant   |
| 2                    |   |
| 2                    | 1 Vacant<br>2 Leonard Francis<br>3 Stubblefield Clarence  |
| 2                    | 4 Snyder Frances<br>5 Parker Bradley  |
| 2                    | 6 Vacant<br>7 Cantrell Barbara  |
|                      | Mrs   |
| 2                    | 28 Dowell Frank<br>29 Warnsfro Wm   |
|                      | 29 Warnsfro Wm<br>30 Greenway Geo W<br>31 Heath Clarence R  |
| 1427                 |   |
| 1429                 | Van Deusen Millard A<br>O'Connor John   |
| 1431<br>1432         | Goodell Lou furn rms  |
| 1434<br>1438         | Moorhead Earl<br>Van Deusen Millard A<br>O'Connor John<br>Goodell Lou furn rms<br>Wade Clara F<br>Cooney Jos<br>Sherman Wm W                                    |
|                      | Sixteenth Intersects  |
| 1603<br>1604         | Vacant<br>Roy Edgar E   |
| $1605 \\ 1607$       | Zawada John<br>Vacant   |
| 1609                 | Wacant<br>Whittington Joel C<br>barber  |
| $1610 \\ 1612$       | Medae C E<br>Scott Albert D<br>Wiese J A  |
| $1613 \\ 1614$       | Wiese J A<br>Dellinger W S  |
| 1615<br>1616         | Vacant<br>Sheahan Wm J  |
| 1617<br>1618         | Garnett D H   |
|                      | Luppens Francis   |
| $1619 \\ 1620$       | Nitchy Augusta H<br>Kessinger Nettie E  |
| 1621                 | Mrs<br>Garrett Chas H   |
| 1622                 | Garrett Chas H Summit St M E Church Large Naunie Mrs Cooper Tena Snell Ralph  |
| 1623<br>1623 A       | Large Napple Mrs<br>Cooper Lena   |
| 1624                 | Andrews Definer D   |
| 1625                 | Moore Hub<br>Vacant<br>Pruitt W A   |
| 1626                 | Pruitt W A<br>Higgins Jas   |
| 1627<br>1628         | Higgins Jas<br>Wright J B<br>Lynch John C   |
| 1629                 | Hanson Jas<br>Lower Flora G Mrs   |
| 1630<br>1631<br>1632 | Howell Clarence   |
| 1633<br>1634         | Hanson Jas<br>Lower Flora G Mrs<br>Howell Clarence<br>Gardner Jas W<br>Shepherd Claude<br>Vacant  |
| 1635                 | Jameson Jos F<br>Worthen Horace   |
| 1637                 | McGriggs Stella   |
|                      | McGriggs Stella<br>Klifer Wm<br>Butts B H<br>Eman Delia   |
| 1638                 | Eman Delia<br>Robbins Sarah Mrs   |
| 1639                 | Robbins Sarah Mrs<br>Greer B H<br>Davis May<br>Lockhead Wm R  |
| 1641                 | Lockhead Wm R   |
| 1642<br>1644         | Faherty Henry<br>Scheetz J R<br>Lowe J W<br>Neal Walter   |
| 1645                 | Neal Walter<br>Mitchell Clifford R  |
|                      | Black Orville   |
| 1646                 | Bosch Herman  |
| 1647                 | Kaechele Geo M<br>Morrell Frank S   |
| 1648<br>1649         | Mitchell Clifford R Black Orville Black Wm O Bosch Herman Kaechele Geo M Morrell Frank S McDonald Jas A Bougher H A Murray Edw Howard Daisy Mrs Combs Granville |
| 1650                 | Murray Edw<br>Howard Daisy Mrs  |
|                      | Combs Granville   |
|                      |   |

| -   |       |   |
|-----|-------|---|
| 1   | 1651  | Grant Roy I.  |
| - 1 | 1652  | McMillan Mildred Mrs  |
| - 1 | 1653  | Grant Roy L<br>McMillan Mildred Mrs<br>Bradfield W M            |
| - 1 | 1656  | Nichols F P   |
| - 1 | 1657  | Sharp Albert  |
| - 1 | 1001  | Hasson Allen L  |
| ı   |       | Smith Morris G  |
| 1   | 1050  | Herman Robt L   |
| - 1 | 1659  | Deidesman Logge E   |
| - 1 | 1000  | Bridgeman Jesse E<br>Wells Wm T dry gds<br>Richardson Edw restr |
| - 1 | 1662  | wens win I dry gus  |
|     | 1663  | Richardson Edw restr  |
| - 1 | 1664  | Stone A C billiards Lockhead Wm R Bishop J D real est           |
|     | 1665  | Locknead wm R   |
| A   | 1666  | Bishop J D real est   |
| - 1 | 1667  | Weinberg Grocery Co   |
| - 1 |       | No 8  |
| - 1 | 1668  | Hutchason Drug Co   |
| - 1 |       | No 2  |
| - 1 |       | Burnworth Milo J  |
| - 1 |       | dentist   |
| - 1 |       | Bailey J Gordon   |
|     |       | chiropractor  |
| - 1 |       | Seventeenth Intersects  |
| ce  | 1700  |   |
|     | 2.00  | Gratny's Pharmacy<br>Mabry S A phys                             |
|     |       | Loman John H  |
| -   | 1701- |   |
|     | 1702  | Player R C optome-  |
|     | 2.02  | trist   |
|     | 1704  | Player Roscoe C   |
|     | 1705  | Goss Ellen  |
|     | 1706  | Buckley E M nlmbr   |
|     | 1710  | Buckley E M plmbr<br>Cobb J R furn rms<br>Summit Theater        |
|     | 1711  | Summit Theater  |
|     | 1714  | Anderson Andrew   |
|     | 1718  | Thompson F E  |
| A   | 1719  | Boener John B furn  |
|     | 1113  | rms   |
| ns  | 1720  | Dover Mattie E Mrs  |
|     | 1724  | Grammens Edw  |
|     | 1726  | McNulty H I   |
|     | 1728  | McNulty H J<br>Mitchell Kathryn Mrs                             |
| ts  | 1729  | Chrisman Chas W   |
|     | 1731  | Finney Fred   |
|     | 1735  | Wm Jewell Baptist Ch  |
|     | 1736  | Ryhart A J  |
|     | 1737  | Antic Sally Mrs   |
|     | 1740  | Fenton Minerva Mrs  |
|     | 1742  | Silkenat Walter   |
|     |       | Dobon Frank   |
|     | 1745  | Reber Frank<br>Pope Lula M Mrs                                  |
|     | 1748  | Pope Lula M Mrs   |
|     | 1747  | Bosch Herman<br>Myers Margt Mrs                                 |
|     | 1747  | Dern Geo J  |
|     | 1752  |   |
|     | 1/52  | Poland W H<br>Duff J W  |
|     | 1     |   |
|     | 1000  | Eighteenth Intersects   |
|     | 1800  | Sonnenberg Jennie F   |











Iron Fireman Division The Darby Corp. 2016 Grand Ave

PHONE HARRISON 321: Make-Up, Lock-U Leads, Slugs and Borders 928 CENTRAL STREET COMPOSITIO

| 503 | Chas F Russell   |
|-----|------------------|
| 506 | Harry A Anderson |
| 508 | Scott Smith      |
| 510 | Chas W Smith     |
| 511 | Saml Smith       |
| 512 | Mary Walker      |
| 513 | June B Collins   |
| *   | PENNSYLVANIA     |
| 600 | Laura Boaz       |
| 600 | Virgil Bradshaw  |
| 602 | Walter A Hatch   |
| 607 | Sarah Walker     |
| 608 | Lucy Haithman    |
| 669 | Isaac Drew       |
| 610 | Henry Elliott    |
| 611 | Geo D Thomas     |
| 612 | Benj J Givens    |
| 612 | Wayman Sinclair  |
| 614 | Ernest Ewing     |
| 616 | Cyrus Birch      |
| 617 | Robt O Ransom    |
| 622 | Frank Locke      |
| *   | JEFFERSON        |
| 706 | Perry West       |
| 714 | Flora E Gales    |
| 714 |                  |
| 715 | Saml L Culley    |
| *   | SUMMIT           |
|     | STONE            |

Second e of Monroe from Dowden Pl s 2 blks

#### STRATFORD ROAD

First s of 50th from Ward Parkway to State Line 1212 R S McClintock

| 1 <del>- 1 -</del> | it is miconition   |
|--------------------|--------------------|
| 1215               | Harry E Clark      |
| 1216               | J M Daniels        |
| 1218               | James P Ellison    |
| 1220               | Geo E Curtis       |
| 1221               | Leo V Burnett      |
| 1221               | John J Connor      |
| 1224               | Max A Christopher  |
| 1225               | Frank Woodward     |
| 1237               | Howard Knowles     |
| 1240               | Morton Jones       |
| 1241               | Amos C Erdman      |
| 1245               | James E Nugent     |
| 1252               | Stewart H Richards |
|                    | Harold M Stunz     |
|                    |                    |

#### SULLIVAN AVENUE

First s of Fourteenth from Cleveland e to Jackson av CLEVELAND

NORTON JACKSON

#### SUMMIT

From 801 W Seventh to Fifty-ninth

```
From 801 W Seventh to Fifty-ninth

* SEVENTH
* EIGHTH
* NINTH
* TENTH
1003 James M De Witt
1005 Opie C Reid
1007-09 Calvert
1011 Alta Arnold
1015 A M Badgley
1015 Sol Luster
1015 Chas Gargatto
1015 Floyd A Kelly
1015 Danl Asiba
1025 Thos A Casey
1027 Leslie E Allen furn rms
1028 Chas E Eagan
1029 Jamen Harmon
1029 Julius H Rains
1031 Herman Hatcher
1031 David Johnson
1031-33 Jennie Taylor furn rms
ELEVENTH
1100 Gladys Apts
1100 Eagene W Gregory
1100 Esther S Monreau
1100 John K Burns
1100 Lee Courtney
1102 Grandview Apts
1102 Martin F Burns
1102 W Bryan Davis
1102 W C Patterson
1104 Joseph Volbracht furn rms
* TWELFTH
1213 Amanda Hunter
1217 Lula Wijkins
* THIRTEENTH
1305 Homer H McCray furn rms
1308 Edw Rich
1309 Knud C Knudson
1309½ Al Wanzer
1311 Fred Weisbrod
1313 Timothy J Sullivan
1315 Fred Sharp
1316 Thirsa E Martin furn rms
1323 Homer Shivers
```

1656 Robt C Young
1657 Hugo Lund
1659 Robt L Herman
1659 John R Sheetz
1659 Robt J Herman garage
1659 Robt J Herman garage
1662 Union Pactific Tea Co
1663 W C Salyer restr
1664 A C Stone billiards
1666 John D Bishop real est
1666 John D Bishop real est
1668 B L Cgilvie drugs
1668 B L Cgilvie drugs
1668 B L Cgilvie drugs
1668 B L Rosenberg phys
\* SEVENTEENTH
1700 Wm H O'Brien drugs
1700 Saml A Mabry phys
1701 Edgar E Richardson furn rms
1701 Edgar E Richardson furn rms
1701 Edgar E Richardson furn rms
1701 Edward M Buckley plumber
1702 Roscoe C Player
1706 Roscoe C Player
1706 Roscoe C Player
1707 Edward M Buckley plumber
1710 J R Cobb
1710 Andrew D Partee
1713-15 Summit Theatre
1714 Hannah Lundine
1729 Mattie E Dover
1724 Eridget Cunningham
1724 Edw Grammens
1726 Harry J McNulty
1728 James A Malcom
1731 Albert T Finney
1735 Wm Jowell Baptist Church
1736 Clara Summes Saml Adler Thos Kimbrough Wm J Ryan Chester M Counsell phys Cleve Daud  $\begin{array}{c} 1325 \\ 1325 \\ 1327 \end{array}$ Cleve Daud
FOURTEENTH
Clarence Asner grocer
Leonard E Hale
Wm L Sage
Wm A Goff
Fred Lacer
Hugh Cunningham
James Johnson
rear Elmer Hyatt
rear Joseph C Allen
rear Frank Burns
Nannie B Paullin
Chas Kunkle
Roy W Lumpkin
Douglas Hale
John A Carlson
Wm C Cross
John Peterson
A L Morris
David G Hunter
Chas Leat
Otis Hils
James A Hughey
Tobin L Courtney
Robt N Kirtley
John Millams
Elisha Morgan
John Peterson
L Smith
Saml R McCarty
Joseph B Carlton contr
Floyd Miller
Robt Hepper
Robt Hepper
Robt Hepper
Robt Hepper
Robt Hepper
Hervey W Jones
James F Clark furn rms
James F Delaney
Hervey W Jones
James F Clark furn rms
James F Daug-erty
Rachael Bain
Henry Herman
Roy Gary
SIXTEENTH
Arch C, Robb FOURTEENTH 1400 1400 1400  $1400 \\ 1402 \\ 1405 \\ 1405$  $\frac{1405}{1405}$ 1405 1405 1408 1410 1417 1418 1418 Mattie E Dover
Bridget Cunningham
Edw Grammens
Harry J McNulty
James A Malcom
Albert T Finney
Wm Jewell Baptist Church
Jeff Chudwick
Clara Summers
Myrtle Williams
Andrew J Ryherd
Lawrence Antic
Saml J Fenton
Chas H Burkey
Bridget O'Connell
Frank Reber
John H Myers
Ira Dellinger
Leo'V Roper
Lawrence A Pope
W F McLain
Wm H Poland
B F Henry
EIGHTEENTH 1421 1423 1736 1736 1423 1423 1424 1736 1736 1736 1737 1740 1742 1743 1745 1747 1748 1748 1748 1748 1424  $\frac{1425}{1427}$ 1499 James F Chain

James Daugaerty

Rachael Bain

Henry Herman

Roy Gary

SIXTEENTH

Arch C Robb

Chas Medae

John H Havslip

James A Wiese

Hannah Brown

Noah Bail

Kater L Crouch

Eden Deraney

Caddy Wilson

To Dave Garnett

Roy Mason

Darrell Capshaw

Roy Mason

Robert Willard

John F Clarke

Candy Wilson

Robert Willard

John F Clarke

Company

Langusta H Nitchie

John F Clarke

Langusta H Nitchie

John Bates

Langusta H Nitchie

John Bates

Langusta H Nitchie

Langusta H Nitchie

Langusta H Nitchie

John Bates

Langusta H Nitchie

L  $\frac{1423}{1431}$   $\frac{1432}{1432}$ 1432 1752 Wm H Poland
1752 B F Henry

\* EIGHTEENTH
1800 Bertha V Weaver
1802 Grant A Baxter
1802 Grant A Baxter
1804 Elizie R Douglas
1806 Elizabeth Block
1810 Jeff Langford
1811 Stephen Chamberlain
1812 Doris Walker
1812 Augustus Martin
1815 Gus Hanby
1816 Joseph Sears
1816 James Martin
1819 Irene Williamd
1819 Irene Williamd
1819 Irene Williamd
1822 Grant L Woods
1822 Joseph S Trotter
1824 Dennis Ready
1824 Henry Kohlbeck
1837 John W Bougher
1839 H Bisman
1839 J E Blundon

\* TWENTIETH 1837 John W Bougher
1839 J E Blundon

\* TWENTIETH
2000-02 Bonita Apts
2000 Robt Blumberg
2002 Thos Cleary
2002 Chas Melendez
2004 Geo Watson
2005 Nora J Davis furn rms
2006 Harvey S Smith
2007 Paul Caning
2009 Everett H Koyle
2010 Michil J Rogerson
2011 Margaret Doyle
2013 James W Stout
2014 Wm Beades
2014 Reese G Stump
2015 Henry C S-humacher
2016 Elijah J Newton
2017 Clark S Gibson
2017 Roy Larmore
2018 Clay Lawson
2019 Jennie Norling
2020 Robt Rhodes
2021 Geo Stanleton furn rms
2021 Frank S Morrell
2023 Wm M Drury
2024 Zach Hutt
2023 Wm M Drury
2024 Zach Hutt
2025 Clarence E Sheffield
2026 Geo Combs
2027 Clara Rockers
2028 Chas Ellis
2029 Wm H Monahan
2030 Mt Sindi Rautist Church
2031 Lewis T Wolfe plumber
2032 Louis Freiling shoe tept
2032 Kansas City Stuffed Date Co

| VI.      | Δ     | D | )1 | S | C | N              | i   | A | V  | Έ  |  |  |
|----------|-------|---|----|---|---|----------------|-----|---|----|----|--|--|
| VP       | 8 8 8 | 1 | 6  | _ | 7 | 51<br>51<br>51 | ۱-  | 0 | 54 | Ö  |  |  |
| VP<br>VP | 8     | i | Ğ  | _ | 7 | 56<br>53<br>61 | } - | 7 | 42 | 29 |  |  |
| VP<br>VP |       | • | •  |   |   | 6              | 4   | 1 | 12 | 2  |  |  |

Α D D R E

> S S

| 3700 | Andrew H McCann - 816-753-4209          |  |
|------|---|--|
| 3701 | M E Regan 93 ● 816 – 931 – 5020         |  |
| 3707 | Judith L Bradley .72 816 -753 ◊ 7854    |  |
|      | James D Campbell 87                     |  |
| 3711 | Alan Steinlage 97 ● 816 – 561 ♦ 5345    |  |
| 3712 | John R Kane Jr . 61 ● 816 -531 -4970    |  |
| 3714 | William Wenzel 83                       |  |
| 3719 | Marcus B Manson 84 • 816 -531 - 8938    |  |
| 3723 | David Shaughnessy 94 • 816 - 931 - 2039 |  |
| 3726 | Howard E Sanders 56 ● 816 –931 – 6483   |  |
| 3727 | E Delahunt 97 ● 816 -531 - 8867         |  |
| 3731 | John Ware 98 ● 816 -756 ♦1425           |  |

**PAGE 727** 

COLE

| 3/19   | Marcus b Manson   | 84 🕶  | 010-531   |
|--------|-------------------|-------|-----------|
| 3723   | David Shaughnessy |       | 816 931   |
| 3726   | Howard E Sanders  | 56 ●  | 816 -931  |
| 3727   | E Delahunt        | .97 • | 816 -531  |
| 3731   | John Ware         | .98 • | 816 - 756 |
| - W 38 | TH ST INTS        |       |           |
| - WEST | TPORT RD INTS     |       |           |
| - W 43 | RD ST INTS        |       |           |
| 4300   |                   | . NF  | •         |

| ۷.         |                    |        | 010-331-49/0              |              | Unoneigrazzociarez                    |
|------------|--------------------|--------|---------------------------|--------------|---------------------------------------|
| ŀ          | William Wenzel .   |        |                           | 4519         | Bunker Hill Bldg                      |
| 3          | Marcus B Manson    | 84 €   | • 816 –531 –8938          | 4520         |                                       |
| 3          | David Shaughnessy  | 94 •   | • 816 931 2039            |              | See Building Drty                     |
| 3          | Howard E Sanders   | 56 €   | ▶ 816 <b>–931 – 6483</b>  | 4521         |                                       |
| 7          | E Delahunt         | . 97 • | ▶ 816 -531 -8867 <b> </b> | 4523         |                                       |
| ١          | John Ware          | . 98 • | ▶ 816 -756 ◊1425          | 1            | William Milford                       |
| 31         | BTH ST INTS        |        |                           | 4527         |                                       |
|            | TPORT RD INTS      |        |                           | 4535         |                                       |
|            | SRD ST INTS        |        |                           | 4542         |                                       |
| ı T        |                    | N      | P                         | 4546         |                                       |
| <b>A</b> . | ATH ST INTS        |        |                           |              | •                                     |
| 1          | O Almen            | 98     | 816 561 9142              |              | , , , , , , , , , , , , , , , , , , , |
| •          | C B Ball           |        | 816 -753 04241            | 4600         |                                       |
|            | M S Barker         |        | 816 - 753 - 6820          |              | See Building Drty                     |
|            | Craig B Barnett ., |        |                           |              | NOKE PKWY INTS                        |
|            | Harold Bingham .   | 97     | 816 -753 -0314            |              | 6TH ST INTS                           |
|            | R D Bitters        | άŘ     | 816-931-1645              |              | 7TH ST INTS                           |
|            | Janet Blake        | 97     | 816-960-1316              | 4601         |                                       |
|            | Marshall Bliss     |        | 816 - 960 - 7206          |              | See Building Drty                     |
|            | A F Bolt           | ٠ ــــ | 816-931-1746              | 4627         | 4631 4635 4681                        |
|            | Betty Bowers       | `н     | 816 -753 - 2547           |              | <b>)</b>                              |
|            | Mary Bras          | · 🛱    | 816 -531 - 5864           | 7200         | James H Vandenboom                    |
|            | Richard P Brous    | 96     | 816 -931 - 1004           |              |                                       |
|            | Robert C Clyne .   |        |                           | 7201         | 2ND ST INTS                           |
|            | F A Colburn        | 97     | 816 -753 - 7661           |              |                                       |
|            | Frank M Cooper     | 98     | 816 -753 -6377            | 7204         | Kathleen Jackson .                    |
|            | D M Cortner        |        | 816 -531 - 2871           | 7205         | C C F                                 |
|            | I S Cox            |        | 816 -960 - 0352           | 7208         | S C Evans                             |
|            | J C Craig          |        | 816 -756 -2736            | 7209<br>7212 | B A Hoyt Cody Buhrmeister .           |
|            | M J Crouch         |        | 816 -931 - 5096           | 7212         | Michael Blakemore                     |
|            | Lewis L Dail       |        | 816 -561 - 2233           | 1213         |                                       |
|            | Carmen Daniel      |        | 816 -931 - 7651           | 7210         |                                       |
|            |                    |        | 816-531-3689              | 7216<br>7217 |                                       |
|            | Richard A Erickson |        |                           | 7220         |                                       |
|            | Perry Faeth        | 96     | 916 -531 - 4959           | 7220         |                                       |
|            | Emil R Favaro .    |        |                           | 7224         | A Dennehy R K Franklyn                |
|            | Earl Feeley        |        | 816-561-4174              | 7225         | William Pulliam                       |
|            | can reelev         | . 44   | 010-001-41/4              | 1225         | vviisam ribitam                       |

| 4001   | camp rire          |              |          |
|--------|--------------------|--------------|----------|
|        | See Building Drty  |              |          |
| 4627   | 4631 4635 4681     | . NP         |          |
| •      |                    |              | 64114    |
| 7200   | James H Vandenboom |              |          |
| - W 72 | ND ST INTS         |              |          |
| 7201   | J A Sheridan       | .89 • 816 -3 | 53 – 485 |
| 7204   | Kathleen Jackson   | . 98 • 816 4 | 44-312   |
| 7205   |                    | . NP         |          |
| 7208   | S C Evans          | 98 • 816 -3  | 63-702   |
| 7209   | B A Hovt           |              |          |
| 7212   | Cody Buhrmeister   |              |          |
| 7215   | Michael Blakemore  |              |          |
|        |                    | .98 816 -3   |          |
| 7010   | Charles I'm James  | 00 - 010 0   |          |

4505 Madison See Building Drty 4510

4510 4510 4515 \* First Trustee Serv 97 \* Heartland Proctate 97 \* Hoober & Associates 95

| 2004<br>2005<br>2009<br>2020<br>2100<br>2101<br>2108<br>2121<br>2129<br>2130<br>2132<br>2133 | Jeff Ford 97 ● 816 -361 - 5616 2007 2008 NP David Stewart 92 ● 816 -523 - 8949  James E Moloski H 816 -523 - 3584 James L Richardson 93 ● 816 -822 - 7397 Taylor Spriggs Jr H 816 -363 - 8291 2125 2128 NP Emma Love 98 816 -363 - 9251 L Williams H 816 -333 - 9061 D A Riley 94 ● 816 -523 - 7966 Wesley Riley 94 ● 816 -363 - 4420 Alysia Miller 98 ● 816 -361 - 4480 Jon Miller 98 ● 816 -361 - 4480 Jon Miller 98 ● 816 -361 - 5881 36 RESIDENCE 98 816 -361 - 5881 |
|--|--|
| 3rd N  | ADDOX AVE 66103<br>I of 2600 Merriam Blvd<br>1400- 1599 CT 450 \$E.F24<br>2600- 2699 CT 434 \$E.D15  |
| 2601<br>2609<br>2612<br>2619<br>2620   | George W Teeters 56 913 – 262 – 7280 A R Walker 85 913 – 722 – 2353 2616 NP Ada McCombs 98 913 – 722 – 2289 Karen A Carotenter II 913 – 831 – 6736   |
| 6th Y  | Doug Menteer . 85 913 -677 - 2541<br>8 RESIDENCE 64105<br>ADISON AVE 64105<br>V of 500 Broadway S 4500 Int<br>45th 7500 Int At W 75th  |
|  | 500- 599 CT 1 \$E.D26<br>1500- 1899 CT 29 \$E.D26<br>2100- 2399 CT 30 \$E.E26<br>2500- 2999 CT 45 \$E.E26<br>3600- 3799 CT 46 \$CF26<br>4200- 4283 CT 70 \$DF26<br>4284- 4599 CT 71 \$DG26   |
|  | 4284- 4599 CT 71 SDG26<br>4600- 4699 CT 73 SBG26<br>7200- 7711 CT 92 SBE16<br>7712- 7853 CT 101.05 SAF16<br>7854- 7899 CT 212.03 SCF 7<br>7900- 7933 CT 101.05 SAF16<br>8554- 9499 CT 99 SCF16   |
| 520  | 8554-9499 CT 99 \$CF16<br>10800-11899 CT 101.05 \$A.F16<br>11900-12099 CT 134.07 \$A.G16<br>\$Birchmeier Bus 89 816-421-0355<br>\$Birchmeier Bus 89 816-421-0404   |

Allan Winkler 1602 F C Lewis J Stocker J A Wolters

Greg Grimm Ken Burden Lisa Correu Lisa Correu

Andy Rowzee

C A Coleman

Antonio Sierra Lidia Sierra
William Vogt
A L Blumer
John McDonald

James Hickisch

R A Laderoute Susi Lulaki

K L Marts M Mason 1659 1660 1661

Juan Navarrete
M. C. Fink
B. Kluepfel
Bruce Smith
Bruce Smith
Carol Haenisch
1723

Harold McDonald

MICN:

WITTH ST INTS

el F Martin

vay \$ 4500 int
At W 75th
I 1 \$E.D26
I 29 \$E.D26
I 30 \$E.E26
I 46 \$C.F26
I 70 \$D.F26
I 71 \$D.G26
I 73 \$B.G26
I 73 \$B.G26
I 73 \$B.G26
I 73 \$B.G26
I 71 \$D.G26
I 73 \$B.G26
I 73 \$B.G26
I 70 \$S.F16
I 212.03 \$C.F7
I 101.05 \$A.F16
I 212.03 \$C.F7
I 101.05 \$A.F16
I 212.03 \$C.F7
I 101.05 \$A.F16
I 29 \$C.F16
I 39 \$B.F16
I 100.01 \$B.F16
I 100.01 \$B.F16
I 100.07 \$A.G16
.89 \$B16-472-0404

64108

. NP . 95 816 - 421 - 1932 . 95 816 - 421 - 1932 . II 816 - 842 - 3830 . NP

. 95 816 -842 -6541 . NP \_ .

. NP - ● 816 -221 -6816 . NP

- NP
- 816 - 221 - 8616
- 83 • 816 - 842 - 4315
- 87 • 816 - 842 - 4315
- 87 • 816 - 421 - 0598
- 92 • 816 - 471 - 1516
- 816 - 471 - 1516
- 816 - 471 - 4524
- NP
- 83 • 816 - 221 • 5217
- NP
- 96 • 816 - 474 - 4363

1 816 -842-9379 NP

NP
94 • 816 - 221 - 7260

- 816 - 221 - 2546
NP
- 816 - 471 - 0783
- • 816 - 842 - 5002
NP
95 • 815 - 421 - 4028

NP .95 • 816 -421 -4039 .85 • 816 -842 -6234 .97 816 -221 -8168 .90 816 -221 -0231 .96 816 -221 -0765 .97 • 816 -842 -7646 .99

. NP . 98 • 816 -221 -6124 . NP

3645 3649

3658

3672 3675 3681

James P Starr .

VALENTIN

п

MACON ST

2015 2016 2017 Apartments 1/2 Mike Bain

MADDI AVE

Jeff Ford 2007 2008

1807 \* Opprints Unitd . . 89 816 - 471 - 7227 1813 \* Mdwstrn Ming Svc 96 816 - 421 - 1085 ARMOUR RD INTS

| 2139  | rrank valuivia  | щ   | 010   | -4/   | 1-0332   |
|---|---|---|---|---|--|
| 2141  | Gilbert E Guerra .  | .76   | 816   | -47   | 4-1515   |
| 2142  | Cesar Cea   | . NP  |   |   |  |
| 2305  | Cesar Cea   | 83 ·  | 816   | -47   | 4-9592   |
| 2309  | 00001 000   | . NP  |   | .,  |  |
|   | Our Lady Gdlp Schi  |   |   | 22  | 1 2520   |
| 2310 7  | Our cauy duip scin  | 000   | 210   | -22   | 1-2333   |
| × ×   | Schools Our Lady  | 92 0  | 810   | -22   | 1-2539   |
| 2311  | P Kerns   | 93 •  | 816   | ~22   | 1-1536   |
|   | Robert Kerns  | . 80  | 816   | -22   | 1-0272   |
| 2315  | Robert Kerns V E Valdivia Frank Miranda   | .72   | 816   | -22   | 1-0021   |
| 2316  | Frank Miranda   | 94  | 816   | -47   | 1 – 4495   |
| 2317  | 2318 2320   | NP  |   |   |  |
| 2321  | 2318 2320 Leopold H Arzola .  | 82 .  | 216   | -22   | 1 - 3108   |
| 2323  | Phyllis Gallardo  | 02  | 016   | - 22  | 1 - 1147   |
| 2324  | riiyiis dallardo  | . JZ W  | 010   | -22   | 1-11-7   |
|   | Juan C Dominguez  | . 111   | 010   | 22  |  |
| 2326  | Juan C Dominguez  | 98 •  | 816   | -22   | 1-6405   |
| 2340  | Henry Diaz  | . 69 🕶  | 816   | -84   | 2-6048   |
| - SOUT  | HWEST BLVD INT  | S   |   |   |  |
|   | <b>DST Syst Inc Otpt</b>  |   | 816   | -22   | 1-1234   |
|   | Output Tchnigs Gen  |   |   |   | 1-1234   |
|   |   |   |   |   | 5 - 3050   |
|   |   |   |   |   |  |
|   | Output Tchnigs Hone   |   |   |   |  |
| 2544  | J Betzen  |   |   |   | 2-1549   |
| 2544<br>- W 26  | J Betzen  | 96  | 816   | -84   | 2-1549   |
| 2544<br>W 26<br>2600  | J Betzen TH ST INTS Lorenzo Lopez   | . 96<br>. 67 •  | 816   | -84<br>-93  | 2 - 1549<br>1 - 5285   |
| 2544<br>- W 26<br>2600<br>2601 *  | J Betzen  | . 96<br>. 67 •<br>. 96  | 816<br>816<br><b>816</b>                                    | -84<br>-93  | 2 - 1549<br>1 - 5285   |
| 2544<br>- W 26<br>2600<br>2601 *  | J Betzen TH ST INTS Lorenzo Lopez The Roasterie Inc   | . 96<br>. 67 ●<br>. 96<br>. NP  | 816<br>816<br><b>816</b>                                    | -84<br>-93<br>- <b>93</b>   | 2 - 1549<br>1 - 5285<br>1 - 4000   |
| 2544<br>- W 26<br>2600<br>2601 *<br>2602  | J Betzen TH ST INTS Lorenzo Lopez The Roasterie Inc   | . 96<br>. 67 ●<br>. 96<br>. NP  | 816<br>816<br><b>816</b>                                    | -84<br>-93<br>- <b>93</b>   | 2 - 1549<br>1 - 5285<br>1 - 4000   |
| 2544<br>- W 26<br>2600<br>2601 *<br>2602<br>2604  | J Betzen TH ST INTS Lorenzo Lopez The Roasterie Inc Patrick D Dobson  | . 96<br>. 67 •<br>. 96<br>. NP<br>. 97 •  | 816<br>816<br>816   | -84<br>-93<br>- <b>93</b>   | 2-1549<br>1-5285<br>1-4000<br>3-8560   |
| 2544<br><b>W</b> 26<br>2600<br>2601 *<br>2602<br>2604<br>2606   | J Betzen TH ST INTS Lorenzo Lopez The Roasterie Inc Patrick D Dobson  | . 96<br>. 67 •<br>. 96<br>. NP<br>. 97 •  | 816<br>816<br>816   | -84<br>-93<br>- <b>93</b>   | 2-1549<br>1-5285<br>1-4000<br>3-8560   |
| 2544<br><b>W</b> 26<br>2600<br>2601 *<br>2602<br>2604<br>2606<br>2608   | J Betzen TH ST INTS Lorenzo Lopez The Roasterie Inc Patrick D Dobson Manuel Martinez  | .96<br>.67 •<br>.96<br>. NP<br>.97 •<br>. NP  | 816<br>816<br>816<br>816                                    | -84<br>-93<br>- <b>93</b><br>-75  | 2-1549<br>1-5285<br>1-4000<br>3-8560<br>3-0632   |
| 2544<br><b>W</b> 26<br>2600<br>2601 *<br>2602<br>2604<br>2606<br>2608<br>2609   | J Betzen TH ST INTS Lorenzo Lopez The Roasterie Inc Patrick D Dobson Manuel Martinez T Melgoza  | .96<br>.67 •<br>.96<br>. NP<br>.97 •<br>. NP<br>.84 •                                   | 816<br>816<br>816<br>816<br>816                             | -84<br>-93<br>- <b>93</b><br>-75  | 2-1549<br>1-5285<br>1-4000<br>3-8560<br>3-0632   |
| 2544<br>- W 26<br>2600<br>2601 *<br>2602<br>2604<br>2606<br>2608<br>2609<br>2610  | J Betzen TH ST INTS Lorenzo Lopez The Roasterie Inc Patrick D Dobson Manuel Martinez T Melgoza 2611   | .96<br>.67 • 96<br>. NP<br>.97 • . NP<br>.84 • .77 •                                    | 816<br>816<br>816<br>816<br>816                             | -84<br>-93<br>-93<br>-75<br>-75<br>-93                                    | 2 - 1549<br>1 - 5285<br>1 - 4000<br>3 - 8560<br>3 - 0632<br>1 - 9261                                       |
| 2544<br>- W 26<br>2600<br>2601 *<br>2602<br>2604<br>2608<br>2608<br>2609<br>2610<br>2612                                    | J Betzen TH ST INTS Lorenzo Lopez The Roasterie Inc Patrick D Dobson Manuel Martinez T Melgoza 2611 Dan F Mc Namara   | .96<br>.67 • 96<br>. NP<br>.97 • . NP<br>.84 • .77 • . NP                               | 816<br>816<br>816<br>816<br>816<br>816                      | -84<br>-93<br>-93<br>-75<br>-75<br>-93                                    | 2 - 1549<br>1 - 5285<br>1 - 4000<br>3 - 8560<br>3 - 0632<br>1 - 9261<br>1 - 0942                           |
| 2544<br>- W 26<br>2600<br>2601 *<br>2602<br>2604<br>2608<br>2608<br>2609<br>2610<br>2612<br>2613                            | J Betzen TH ST INTS Lorenzo Lopez The Roasterie Inc Patrick D Dobson Manuel Martinez T Melgoza 2611   | .96<br>.67 • 96<br>. NP<br>.97 • . NP<br>.84 • .77 • . NP<br>.98 • .98                  | 816<br>816<br>816<br>816<br>816<br>816<br>816               | -84<br>-93<br>-93<br>-75<br>-75<br>-93                                    | 2 - 1549<br>1 - 5285<br>1 - 4000<br>3 - 8560<br>3 - 0632<br>1 - 9261<br>1 - 0942                           |
| 2544<br>- W 26<br>2600<br>2601 *<br>2602<br>2604<br>2608<br>2608<br>2609<br>2610<br>2612                                    | J Betzen TH ST INTS Lorenzo Lopez The Roasterie Inc Patrick D Dobson Manuel Martinez T Melgoza Z611 Dan F Mc Namara John Tinoco   | .96<br>.67 • 96<br>. NP<br>.97 • . NP<br>.84 • .77 • . NP                               | 816<br>816<br>816<br>816<br>816<br>816<br>816               | -84<br>-93<br>-93<br>-75<br>-75<br>-93                                    | 2 - 1549<br>1 - 5285<br>1 - 4000<br>3 - 8560<br>3 - 0632<br>1 - 9261<br>1 - 0942                           |
| 2544<br>- W 26<br>2600<br>2601 *<br>2602<br>2604<br>2608<br>2608<br>2609<br>2610<br>2612<br>2613                            | J Betzen TH ST INTS Lorenzo Lopez The Roasterie Inc Patrick D Dobson Manuel Martinez T Melgoza 2611 Dan F Mc Namara John Tinoco   | .96<br>.67 • 96<br>. NP<br>.97 • . NP<br>.84 • .77 • . NP<br>.98 • .98                  | 816<br>816<br>816<br>816<br>816<br>816                      | -84<br>-93<br>-93<br>-75<br>-75<br>-93<br>-75                             | 2-1549<br>1-5285<br>1-4000<br>3-8560<br>3-0632<br>1-9261<br>1-0942<br>3-6216                               |
| 2544 - W 26 2600 2601 * 2602 2604 2608 2609 2610 2612 2613 2614 2615  | J Betzen TH ST INTS Lorenzo Lopez The Roasterie Inc Patrick D Dobson Manuel Martinez T Melgoza 2611 Dan F Mc Namara John Tinoco Miquel Meneses                                  | .96<br>.67 • 96<br>. NP<br>.97 • . NP<br>.84 • . 77 • . NP<br>.98 • . NP                | 816<br>816<br>816<br>816<br>816<br>816<br>816               | -84<br>-93<br>-93<br>-75<br>-75<br>-93<br>-75                             | 2-1549<br>1-5285<br>1-4000<br>3-8560<br>3-0632<br>1-9261<br>1-0942<br>3-6216                               |
| 2544  | J Betzen TH ST INTS Lorenzo Lopez The Roasterie Inc Patrick D Dobson Manuel Martinez T Melgoza 2611 Dan F Mc Namara John Tinoco Miguel Meneses                                  | .96<br>.67 • 96<br>. NP<br>.97 • NP<br>.84 • . NP<br>.98 • .98<br>. NP                  | 816<br>816<br>816<br>816<br>816<br>816<br>816               | -84<br>-93<br>-93<br>-75<br>-75<br>-93<br>-75                             | 2-1549<br>1-5285<br>1-4000<br>3-8560<br>3-0632<br>1-9261<br>1-0942<br>3-6216<br>3-0211                     |
| 2544<br>  | J Betzen TH ST INTS Lorenzo Lopez The Roasterie Inc Patrick D Dobson Manuel Martinez T Melgoza 2611 Dan F Mc Namara John Tinoco Miguel Meneses Charles R Clark                  | .96<br>.67 • 96<br>. NP<br>.97 • NP<br>.84 • .NP<br>.98 • .NP<br>.98 .NP                | 816<br>816<br>816<br>816<br>816<br>816<br>816<br>816        | -84<br>-93<br>-93<br>-75<br>-93<br>-75<br>-93<br>-75<br>-93               | 2-1549<br>1-5285<br>1-4000<br>3-8560<br>3-0632<br>1-9261<br>1-0942<br>3-6216<br>3-0211<br>1-5278           |
| 2544 - W 26 2600 2601 ± 2602 2602 2608 2609 2610 2612 2613 2614 2615 2616 2617 2618   | J Betzen TH ST INTS Lorenzo Lopez The Roasterie Inc Patrick D Dobson Manuel Martinez T Melgoza 2611 Dan F Mc Namara John Tinoco Miguel Meneses                                  | .96<br>.67 • 96<br>. NP<br>.97 • . NP<br>.98 • . NP<br>.95 . NP<br>.91 • . NP           | 816<br>816<br>816<br>816<br>816<br>816<br>816<br>816        | -84<br>-93<br>-93<br>-75<br>-93<br>-75<br>-93<br>-75<br>-93               | 2-1549<br>1-5285<br>1-4000<br>3-8560<br>3-0632<br>1-9261<br>1-0942<br>3-6216<br>3-0211<br>1-5278           |
| 2544 — W 26<br>2600   2601 ± 2602<br>2604   2608<br>2609   2610<br>2612   2613<br>2614   2615<br>2616   2617<br>2618   2620 | J Betzen TH ST INTS Lorenzo Lopez The Roasterie Inc Patrick D Dobson Manuel Martinez T Melgoza 2611 Dan F Mc Namara John Tinoco Miguel Meneses Charles R Clark Andrew M Alvarez | .96<br>.67 • 96<br>. NP<br>.97 • . NP<br>.98 • . NP<br>.95 . NP<br>.91 • . NP           | 816<br>816<br>816<br>816<br>816<br>816<br>816<br>816        | -84<br>-93<br>-93<br>-75<br>-75<br>-93<br>-75<br>-93<br>-75<br>-93<br>-75 | 2-1549<br>1-5285<br>1-4000<br>3-8560<br>3-0632<br>1-9261<br>1-0942<br>3-6216<br>3-0211<br>1-5278<br>1-5646 |
| 2544 - W 26 2600 2601 ± 2602 2602 2608 2609 2610 2612 2613 2614 2615 2616 2617 2618   | J Betzen TH ST INTS Lorenzo Lopez The Roasterie Inc Patrick D Dobson Manuel Martinez T Melgoza 2611 Dan F Mc Namara John Tinoco Miguel Meneses Charles R Clark                  | .96<br>.67 • 96<br>. NP<br>.97 • . NP<br>.84 • NP<br>.98 • . NP<br>.95 . NP<br>.95 . NP | 816<br>816<br>816<br>816<br>816<br>816<br>816<br>816<br>816 | -84<br>-93<br>-93<br>-75<br>-75<br>-93<br>-75<br>-75<br>-75<br>-96<br>-96 | 2-1549<br>1-5285<br>1-4000<br>3-8560<br>3-0632<br>1-9261<br>1-0942<br>3-6216<br>3-0211<br>1-5278<br>1-5646 |

2000 KANSAS CITY

. NP

NP

John Munoz

82 ● 816 − 221 − 1386

NP

Ceterino Lozano
Rafael F Cervantes II
Frank Valdivia
Gilbert E Guerra

76
NP

816 − 421 − 8087

816 − 471 − 1992

76
NP

216 − 474 − 1515

NP

93 816 -221 02911

. NP . 88 • 816 --842 -- 0327 . NP . • 816 -- 221 -- 0998 . • 816 -- 421 -- 5884

97 • 816 - 221 - 5893 NP . NP . 98 • 816 - 471 - 4692 . NP . 90 • 816 - 474 - 5371 . NP

1741 1743 1744 1748 . . . . . . B Hardin . . . .

1840 1842 - W 20TH ST INTS 2104 2107 2108 2114 Tommy Reyes Jr 2115 2117 2118 2119 C Vaca \* Vaca Trucking

Ray M Sanchez 2125

Dan Islas . . . E M Castilleja

John Munoz

1739 1747

2120 2121 2122

64132

| 2013 | John Hilloco      | . 30 810 - / 33 - 0210 |
|------|-------------------|------------------------|
| 2614 |                   | . NP                   |
| 2615 | Miguel Meneses    | .95 816 -753 - 0211    |
| 2616 |                   | . NP                   |
| 2617 | Charles R Clark . | .91 • 816 -931 -5278   |
| 2618 | Andrew M Alvarez  | 60 • 816 - 561 - 5646  |
| 2620 |                   | . NP                   |
| 2621 | John B Moreno .   | . H 816-960-3896       |
|      | John Tinoco       | .56 • 816 -561 -5842   |
| 2622 |                   | . NP                   |
| 2623 | Raymond Diaz .    | .58 816-561-4909       |
| 2624 | Salvador Lopez .  | .97 • 816 -561 -6002   |
| 2625 |                   | ND                     |

97 • 816 - 561 - 6344

| 2630    | Linda D Reyes 97 ● 816 -753 - 4663       |
|---------|--|
|         | Ramon J Reves 61 816-531-0742            |
| 2631    | A Franco 94 • 816 -531 -6523             |
| 2632    | NP                                       |
| 2633    | Heriberto Lopez 78 • 816 - 561 - 7231    |
| 2634    | Joe L Reves 66 ● 816 - 531 - 7447        |
|         | Mario Reves Jr 816 - 561 - 7674          |
| 2636    | 2637 2638 2639 . NP                      |
| 2642    | Salvador Gutierrez . 72 816 - 931 - 9759 |
| 2645★   | 21st Htg&Cool Inc - 816-960-6684         |
| 2648    | Josefine Reves 86 ● 816 -931 - 1037      |
| - E 271 | TH ST INTS                               |
| - W 27  | TH ST INTS                               |
| 2700    | 2706 NP                                  |
| 2708    | Ezekiel Amador Jr 87 • 816 -931 - 1923   |

2627 R O Orozco

| 2708 | Ezekiel Amador Jr 87 • 816 -931 - 1923 |  |
|------|--|--|
| 2710 | NP                                     |  |
| 2712 | Kenneth Kentch56 • 816 -931 ◊0356      |  |
|      | Lola J Tilley 92 816 -931 - 0356       |  |
| 2811 | Frances Florido 90 816-931-2726        |  |
| 2813 | 2817 2818 2821 . NP                    |  |
| 2822 | E Florez 92 816 - 756 - 3217           |  |
| 2824 | Ralph T Zaragoza .92 • 816 -756 - 0979 |  |
| 2825 | NP                                     |  |
| 2827 | F K McCaffrey 56 • 816 - 561 - 3873    |  |
| 2829 | 2831 NP                                |  |
| 2833 | A J Morales 85 816 -931 - 5649         |  |
| 2834 | Richard Ramirez . 88 ● 816 -753 - 7210 |  |
| 2835 | R Garcia 90 816 - 561 - 3594           |  |
|      |  |  |

| 2813 | 2817 2818 2821   | . NP                         |
|------|------------------|------------------------------|
| 2822 |                  | .92 816-756-3217             |
| 2824 | Ralph T Zaragoza | .92 • 816 ~756 - 0979        |
| 2825 |                  | NP                           |
| 2827 | F K McCaffrey .  | . NP<br>.56 • 816 -561 -3873 |
| 2829 | 2831             | NP                           |
| 2833 |                  | .85 816-931-5649             |
| 2834 |                  | .88 • 816 -753 - 7210        |
| 2835 |                  | .90 816-561-3594             |
| 2837 | 2841             | NP                           |
| 2844 |                  | .98 816-531-7387             |
| 2845 | and the referen  | NP                           |
| 2846 | Raiph Morales .  | .98 816-531-0/22             |
| 2847 |                  | NP                           |
| W 25 | OTH ST INTS      |                              |
|      | )                | 64111                        |
| 3600 | Larry Selis      |                              |
|      |                  |                              |

| 29 | TH ST INTS  | ı |
|----|---|---|
| Ð  | 64111   | ı |
| ĭ  | Larry Selis 84 • 816 -756 - 2937  | ı |
| ĺ  | Joseph M Murray . 97   ■ 816 –753                                       | ı |
| )  | Courtney Watkins 87 • 816 -931 -7787                                    | ı |
|    | Mary S Watkins 94 816 - 931 - 7787                                      | ł |
|    | Watkins Courtney 87 816-931-7787  | ı |
|    | Watkins Curt 92 ® 816 - 931 - 7787                                      | ı |
| *  | Watkins M Phtgrphr 94 © 816 -931 -7787                                  | l |
|    | E P Walker 816 -561 -4721   | ı |
| }  |   | ı |
|    | NTINE RD INTS   | ı |
| 3  | G K Kennard 84 • 816 - 561 - 3134                                       | ı |
|    | C P Perucca 90 816 -931 - 2050  | ı |
| 9  | NP NP   | l |
| ,  | D L Cranmer 96 • 816 - 561 - 9483                                       | ı |
| }  | G Krizman 93 • 816 - 931 - 4301<br>Mike Stensland 92 • 816 - 931 - 1965 | ı |
| •  | Kay E Johnson 84 816 -756 0718  | ı |
| •  | Wm F Koenigsdorf 84 • 816 -756 \$0718                                   | ı |
| 3  | Steve Foutch 95 • 816 -931 - 7069                                       | ı |
| í  | J L Atterbury 816 -753 - 3383   | ı |
|    | Edward D Stevens # 816-753-3383   | ł |
| )  | NP  | ı |

. 95 • 816 -931 -7815 . NP

| Farl Fooley   | 00 016 621 7466   |
|---|---|
|   | 96 616-331-7466<br>17 816-561-4174  |
| F Fennell   | 97 816 -561 -5717   |
| I D Gatz  | - 816 -931 - 0681   |
| E N Gillmor   | 97 816 - 756 - 2008   |
| M F Glore   | 98 816 - 931 - 6262   |
| S Gradinger   | 98 816 – 753 – 8534   |
| Joan Grate  | 96 816 -756 - 0716  |
| B J Hernandez   | 96 816 - 561 - 1250   |
| E M Hickman   | 816 -531 - 8576   |
| Alice A Hoyt  | 9/ 816-531-5936   |
| Paul A Jordan .   | 9/ 816-561-9092   |
| U Kepiinger   | 3/ 010 - 301 - 30/3   |
| Loie E Lanning  | 98 816 561 0261   |
| Edward G Lee  | 98 816 -531 01427   |
| F MacKiewicz  | - 816-960-3739  |
| Janet Malcolm   | 96 816 - 561 - 0553   |
| M Milledge  | 97 816 - 531 - 1340   |
| V L Mitschele   | <b>-</b> 816 - 561 - 0259   |
| Ida Moore   | 98 816-931 \$4402   |
| R Morrow  | 97 816 - 753 - 7998   |
| Mabel Neil  | 98 816-531-0310   |
| Neale H Oliver  | 96 816 - 753 - 0611   |
| Francis Paxton  | 97 816-960-0269   |
| Frances Phillips  | 98 816-531-3146   |
| E PIERCE  | 96 816-331-3/82   |
| Paul V Plaulier   | 1-07 010 -331 -7344<br>1-07 016 521 9021  |
| Charles Ouinlan   | 96 816 -753 - 8590  |
| Anna B Randolph   | 97 816 - 753 - 8086   |
| Mary M Reefer   | H 816 -753 - 0969   |
| Mver M Rich   | 97 816 - 531 - 4548   |
| Dorothy F Riggs   | .96 816 -753 - 6729   |
| Elizabeth Ross  | 98 816-561-7958   |
| Urban A Schick  | 97 816 -531 - 5340  |
| L M Schwamb   | # 816 -561 -6703  |
| C Sharp   | 97 816 -531 - 7358  |
| James C Shelton   | Jr98 816-531-7707   |
| Margaret N Simor  | 105 97 816 -/53 - 8960  |
| P Stone   | 9/ 010-331-7032   |
| D Stapp<br>Walton W Stoole  | 97 816 531 1028   |
| n F Stenn   | 96 816 -931 - 8786  |
| H F Stewart   | 97 816 -531 -6404   |
| Courtney H Taber  | r = 816 -756 - 0721   |
| Mary E Thomson  | .96 816 -931 - 8390   |
| Esther R Trew   | 97 816 - 960 - 1791   |
| V F Truog   | 98 916 921 4722   |
|   | 30 010-331-4122   |
| Edith Wake  | 98 816-960-0746   |
| Edith Wake V W Walch  | . 98 816 - 960 - 0746<br>. 98 816 - 561 07702   |
| Edith Wake V W Walch Chas E Waldron .   | . 98 816-960-0746<br>. 98 816-561 07702<br>Jr = 816-960 07260   |
| Edith Wake<br>V W Walch<br>Chas E Waldron<br>V H Weatherly  | 98 816-960-0746<br>98 816-960-0746<br>198 816-960-07260<br>196 816-9531-0280  |
| Edith Wake<br>V W Walch<br>Chas E Waldron<br>V H Weatherly<br>Thomas A Webst  | 98 816 -960 - 0746<br>. 98 816 -561 07702<br>Jr - 816 -960 07260<br>. 96 816 -531 - 0280<br>ter - 816 -561 - 3144   |
| Edith Wake<br>V W Walch<br>Chas E Waldron<br>V H Weatherly<br>Thomas A Webst<br>Leslie J Wells  | 98 816 -950 -0746<br>98 816 -551 07702<br>Jr - 816 -950 07260<br>96 816 -531 -0280<br>per - 816 -551 -3144<br>98 816 -950 -0348   |
| Edith Wake V W Walch Chas E Waldron V H Weatherly Thomas A Webst Leslie J Wells H Williams  | 98 816 -960 -0746<br>98 816 -561 07702<br>Jr - 816 -960 07260<br>96 816 -531 -0280<br>97 816 -551 -3144<br>98 816 -960 -0348<br>97 816 -753 -3872   |
| Edith Wake V W Walch Chas E Waldron V H Weatherly Thomas A Webst Leslie J Wells H Williams I E Wilson Charles H Varian  | 98 816 - 960 - 0746<br>98 816 - 561 0 7702<br>17 - 816 - 960 0 7260<br>96 816 - 531 - 0280<br>18 16 - 561 - 3144<br>98 816 - 960 - 0348<br>97 816 - 753 - 3872<br>97 816 - 753 - 2223<br>96 816 - 753 - 2881  |
| Edith Wake V W Walch Chas E Waldron V H Weatherly Thomas A Webst Leslie J Wells H Williams I E Wilson Charles H Young E Zimmerman   | 98 816 -960 -0746<br>98 816 -960 07760<br>98 816 -960 07260<br>96 816 -951 -0280<br>97 816 -960 -0348<br>97 816 -953 -3872<br>96 816 -753 -0881<br>96 816 -753 -0881<br>96 816 -753 -3353   |
| Edith Wake V W Walch Chas E Waldron V H Weatherfy Thomas A Webst Lesile J Wells H Williams I E Wilson Charles H Young F Zimmerman * Biehon Spencer  | 98 816 -960 -0746<br>98 816 -561 07702<br>97 - 816 -960 07260<br>96 816 -531 -0280<br>107 - 816 -960 -0348<br>97 816 -753 -3872<br>97 816 -753 -3872<br>98 816 -753 -3881<br>98 816 -753 -3881<br>99 816 -753 -3881<br>91 96 816 -753 -3881   |
| Edith Wake V W Walch Chas E Waldron V H Weathery Thomas A Webst Lesiie J Wells H Williams I E Wilson Charles H Young F Zimmerman ** Bishop Spencer ** Byers Fred C DI   | 98 816 -960 -0746<br>98 816 -561 07702<br>98 816 -561 07702<br>96 816 -531 -0280<br>107 - 816 -960 -0348<br>108 816 -950 -0348<br>109 816 -753 -3872<br>109 816 -753 -3872<br>109 816 -753 -3881<br>109 816 -753 -3881<br>109 816 -753 -3881<br>109 816 -931 -4277<br>109 816 -931 -5262  |
|   | 98 816-531-7466 LI 816-561-1774 97 816-561-1774 97 816-561-5717 97 816-513-7486 98 816-931-6262 98 816-733-8534 96 816-756-0716 96 816-561-1250 97 816-561-1250 97 816-561-1250 98 816-531-5876 97 816-561-5875 98 816-561-0261 98 816-561-0261 98 816-561-0261 98 816-561-0261 98 816-561-0261 98 816-561-0261 98 816-561-0261 98 816-561-0261 98 816-561-0261 98 816-561-0261 98 816-561-0269 98 816-561-0269 98 816-561-0269 98 816-561-0269 98 816-561-0269 98 816-561-0269 98 816-561-0269 98 816-561-0269 98 816-561-0269 99 816-561-0269 97 816-561-0259 98 816-561-0259 98 816-561-0259 98 816-561-0259 99 816-561-0259 99 816-561-0259 99 816-561-0259 97 816-561-0259 97 816-561-0259 97 816-561-0259 97 816-561-0259 98 816-561-0259 97 816-561-753-8960 |
| 4308  | 98 816 -960 -0746 98 816 -561 07702 Jr - 816 -960 07260 96 816 -531 -0280 er - 816 -561 -3144 98 816 -960 -0348 97 816 -753 -3872 97 816 -753 -3872 96 816 -753 -3881 97 816 -753 -3851 97 816 -753 -3851 98 816 -931 -5262   |
| 4308<br>4310 4310 Madison   | NP  |
| 4308<br>4310 4310 Madison<br>See Building Dri   | NP  |
| 4308<br>4310 4310 Madison<br>See Building Dr  | NP<br>ty  |
| 4308<br>4310 4310 Madison<br>See Building Dr  | NP<br>ty  |
| 4308<br>4310 4310 Madison<br>See Building Dr  | NP<br>ty  |
| 4310 4310 Madison<br>See Building Dri<br>4311 4312 4315 4318<br>4319 4321<br>4322 Jesse Omelas<br>4326  | ty<br>NP<br>NP<br>NP<br>NP<br>NP<br>NP<br>NP 316 – 531 – 1500   |
| 4310 4310 Madison<br>See Building Dri<br>4311 4312 4315 4318<br>4319 4321<br>4322 Jesse Omelas<br>4326  | ty<br>NP<br>NP<br>NP<br>NP<br>NP<br>NP<br>NP 316 – 531 – 1500   |
| 4308 4310   | NP  NP NP 816 -753 -8539 NP 90 816 -531 -1500 PA 94 © 816 -531 -1500 NP NP 1 90 816 -531 -1500 NP   |
| 4310 4310 Madison See Building Dri 4311 4312 4315 4318 4319 4321 4322 Jesse Ornelas 4326 4328 ★ Rolf&Assoc CPA ★ Sims Joseph R C 4334 4338 4342 4343  | NP  NP NP 816 -753 -8539 NP 90 816 -531 -1500 PA 94 © 816 -531 -1500 NP NP 1 90 816 -531 -1500 NP   |
| 4310 4310 Madison See Building Dri 4311 4312 4315 4318 4319 4321 4322 Jesse Ornelas 4326 4328 ★ Rolf&Assoc CPA ★ Sims Joseph R C 4334 4338 4342 4343  | NP  NP NP 816 -753 -8539 NP 90 816 -531 -1500 PA 94 © 816 -531 -1500 NP NP 1 90 816 -531 -1500 NP   |
| 4308 4310 Madison See Building Dri 4311 4312 4315 4318 4319 4321 4322 Jesse Ornelas 4328 * Rolf&Assoc CPA   | NP  NP NP 816 -753 -8539 NP 1. 90 816 -531 -1500 NP NP NP NP  |
| 4308 4310 4310 Madison See Building Dri 4311 4312 4315 4318 4319 4321 4322 Jesse Ornelas 4326 ** Roli&Assoc CPA ** Sims Joseph R C 4334 4338 4342 4343 4345   | NP  ty NP NP 816 -753 -8539 NP 90 816 -531 -1500 PA 94 © 816 -531 -1500 NP NP NP  |
| 4308 4310   | NP  (Y NP NP NP 16 - 753 - 8539 NP 1 90 816 - 531 - 1500 NP NP NP NP NP NP  |
| 4308 4310 Madison See Building Dri 4311 4312 4315 4318 4319 4321 4322 Jesse Omelas 4326 4328 ★ Rolf&Assoc CPA ★ Sims Joseph R C 4334 4335 ───────────────────────────────────   | NP  NP NP NP 816 -753 -8539 NP 1 90 816 -531 -1500 NP NP NP NP NP NP  |
| 4308 4310   | NP  NP NP NP NP NP NP NP NP NP NP NP NP   |
| 4308 4310 Madison See Building Dri 4311 4312 4315 4318 4319 4321 4322 Jesse Omelas 4326 4328 ★ Rolf&Assoc CPA ★ Sims Joseph R C 4334 4335 ■ W 45TH ST INTS 4400 Reaves Building Off Beaves Building Dri 4401 ★ Kissinger&Assoc 4402 4403 4406 4407 4408 4410 4411 4413 4414 4415 4420 Dysart Taylor   | NP  NP NP NP NP NP NP NP NP NP NP NP NP   |
| 4308 4310   | ty . NP   |
| 4308 4310 Madison See Building Dri 4311 4312 4315 4318 4319 4321 4322 Jesse Omelas 4328 * Rolf&Assoc CPA * Sims Joseph R C 4334 4338 4342 4343 4345 * W 45TH ST INTS 4400 Reaves Building Dri 4401 * Kissinger&Assoc 4402 4403 4406 4407 4408 4410 4411 4413 4414 4415 4420 Dysart Taylor See Building Dri 4421 4425 4431   | ty NP  ty NP NP NP NP 16 - 753 - 8539 NP 16 - 531 - 1500 NP NP NP  ty NP  |
| 4308 4310 Madison See Building Dri 4311 4312 4315 4318 4319 4321 4322 Jesse Omelas 4328 * Rolf&Assoc CPA * Sims Joseph R C 4334 4338 4342 4343 4345 * W 45TH ST INTS 4400 Reaves Building Dri 4401 * Kissinger&Assoc 4402 4403 4406 4407 4408 4410 4411 4413 4414 4415 4420 Dysart Taylor See Building Dri 4421 4425 4431   | ty NP 816 -753 -8539 NP 1. 90 816 -531 -1500 NP 1. NP   |
| 4308 4310   | ty NP  ty NP  NP  816 -753 - 8539  NP  1. 90  816 -531 - 1500  NP  NP  NP  ty NP  NP  ty NP  NP  ty NP  |
| 4308 4310 Madison See Building Dri 4311 4312 4315 4318 4319 4321 4322 Jesse Omelas 4326 4328 ★ Rolf&Assoc CPA ★ Sims Joseph R C 4334 4335  ■ W 45TH ST INTS 4400 Reaves Building Dri 4401 ★ Kissinger&Assoc 4402 4403 4406 4407 4408 4410 4411 4413 4414 4415 4420 Dysart Taylor See Building Dri 4221 4425 4431 4434 E T Zahner 4435 4437 Elva Orten   | NP  NP NP NP NP NP NP NP NP NP NP NP NP   |
| 4308 4310   | ty NP 816 -753 - 8539 NP 1. 90 816 -531 - 1500 NP 1. NP   |
| 4308 4310   | NP  ty NP NP 10 816 -753 - 8539 NP 10 90 816 -531 - 1500 NP   |
| 4308 4310 Madison See Building Drf 4311 4312 4315 4318 4319 4321 4322 Jesse Ornelas 4328 ★ Rolf&Assoc CPA ★ Sims Joseph R C 4334 4338 4342 4343 4345 ■ W 45TH ST INTS 4400 Reaves Building Drf 4401 ★ Kissinger&Assoc 4402 4403 4406 4407 4408 4410 4411 4413 4414 4415 4420 Dysart Taylor See Building Drf 4421 4425 4431 4436 E T Zahner 4437 Elva Orten 4441 4444 4445 4450 Chris Fugitt 4500 ★ Martin&Assoc Inf | NP  |
| 4308 4310   | NP  NP NP NP NP NP NP NP NP NP NP NP NP   |
| 4308 4310 Madison See Building Drf 4311 4312 4315 4318 4319 4321 4322 Jesse Ornelas 4328 ★ Rolf&Assoc CPA ★ Sims Joseph R C 4334 4338 4342 4343 4345 ■ W 45TH ST INTS 4400 Reaves Building Drf 4401 ★ Kissinger&Assoc 4402 4403 4406 4407 4408 4410 4411 4413 4414 4415 4420 Dysart Taylor See Building Drf 4421 4425 4431 4436 E T Zahner 4437 Elva Orten 4441 4444 4445 4450 Chris Fugitt 4500 ★ Martin&Assoc Inf | NP  NP NP NP NP NP NP NP NP NP NP NP NP   |

| ,,,,,  |   |
|--------|---|
| •      | 64112   |
| 4600   |   |
| 7000   | See Building Drty   |
| - 0044 | IOKE PKWY INTS  |
|        | TH ST INTS  |
|        |   |
|        | TH ST_INTS  |
| 4601   | Camp Fire   |
|        | See Building Drty   |
| 4627   | 4631 4635 4681 . NP   |
| •      | 64114   |
| 7000   |   |
| 7200   |   |
|        | ND ST INTS  |
| 7201   | J A Sheridan 89 ● 816 - 363 - 4853                                      |
| 7204   | Kathleen Jackson . 98 ● 816 -444 - 3123                                 |
| 7205   | NP  |
| 7208   | S C Evans   |
| 7209   | B A Hoyt 78 ● 816 - 363 ♦ 3181  |
| 7212   | Cody Buhrmeister . 97 ● 816 - 361 - 0255                                |
| 7215   | Michael Blakemore 98 816 - 333 - 4823                                   |
|        | Derek Ramsav 98 816 - 333 - 4823  |
| 7216   | Derek Ramsay 98 816 -333 -4823<br>Steven Lindgren 95 ● 816 -333 ◇5147   |
| 7217   | Stephen J McRae . 78 • 816 - 361 - 6338                                 |
| 7220   | Clyde V Owen 88 ● 816 -333 ◊7027  |
| 7221   | A Dennehy 95 ● 816 -333 -7771   |
| 7224   | R K Franklyn • 816 -333 ◊ 5661  |
| 7225   | William Pulliam 62 • 816 -523 -6037                                     |
| 7228   | William Pulliam 62 • 816 -523 - 6037<br>M J Wilcox 79 • 816 -363 - 3698 |
| 7229   | 1 Watt 95 • 816 -523 - 1680   |
| 7232   | J Watt  |
| 7233   | Scott Asile A - 010 - 503 - 5403  |
| 7236   |   |
| 7237   | 7240 NP   |
| 7241   | 7240 NP<br>J A Reed 94 • 816 – 333 – 3130                               |
| 7244   | 7245 NP   |
|        | 7243NF  |
|        | RD ST INTS  |
| 7300   |   |
|        | Tate Piano Service 86 816 -333 ♦9801                                    |
| 7005   | Tate William A Jr 86 © 816 -333 ♦ 9801                                  |
|        | Hans J Haywood . 93 816 -444 - 4370                                     |
| 7310   | H B Warriner Jr . 77 816 - 361 - 1235                                   |

| /310 | H B Warnner Jr   |         |      |      |      |     |
|------|--|---------|------|------|------|-----|
| 7311 | Theodore F Gepper  | rt 96 • | 816  | -361 | - 05 | 49  |
| 7320 | Kevin Niederhauser   | 97 •    | 816  | ~363 | -49  | 52  |
| 7323 | Gregory E Muleski  | 96 •    | 816  | -523 | -02  | 20  |
| 7327 | Danne Webb   |         |      |      |      |     |
| 7328 | Dick Young   |         |      |      |      |     |
| 7331 |  |         | ,,,, | 000  | ,,,  |     |
| 7338 | John Stokes  |         |      | _822 | _06  | ne  |
| 7344 | Jim White  | 91 •    | 816  | -361 | _ 50 | 10  |
|      |  | . 31 🛡  | 010  | -301 | - 50 | • • |
|      | ITH ST INTS  |         |      |      |      |     |
| 7400 | C Eastwood   |         |      |      |      |     |
|      | Ed Nicholson   |         |      |      |      |     |
| 7401 | Bob Fama   |         | 816  | -523 | 063  | U   |
| 7406 | Karen Knox   |         |      |      |      |     |
|      | C Talley   |         |      | -333 | -59  | 72  |
| 7409 | i de la companya di Amerika di Am | NI      | P    |      |      |     |
| 7414 | J E Smith  | . 95 🏓  | 816  |      |      |     |
| 7417 | Clinton Brumback   | . 64 •  | 816  | -444 | -56  | 12  |
| 7424 | Lisa L Kusnetzky   | .97 •   | 816  | -363 | -35  | 87  |
| 7425 | D Guyol-Meinrath   | 94 •    | 816  | -822 | - 25 | 72  |
| 7426 | D L Weissinger .   |         |      |      |      |     |
| 7428 | P Lobach   |         |      |      |      |     |
| 7429 | John Hubbard   | 97 •    | 816  | -361 | -51  | 87  |
| 7433 | Grea G Brown .   | 86 •    | 816  | -523 | -43  | 43  |
| 7434 | Greg a brown .   | NIA.    | D 10 | 320  | - 45 | 70  |
| 7435 | Suzanne Carter   | Q1 a    | 216  | 333  | _90  | ΔS  |
| 7445 | Suzainie Gaitei .  | . 31 4  | 010  | -330 | - 30 | 70  |
|      |  | 191     |      |      |      |     |
|      | STH ST INTS  | • 11    | ^    |      |      |     |
| 7500 | M K Murphy   | NI      | ٠    |      |      | ٠.  |
| 7514 | M.K. Murphy  | . 89 •  | 816  | -333 | -30  | 31  |
| 7515 |  |         |      |      |      |     |

| 7515 | Gregory T Cotton                              | . – •  | 816 -333 - 3695        |
|------|---|--------|------------------------|
| 7516 | Gregory T Cotton<br>John J Klug               | . 61 • | 816 -444 -6454         |
| 7518 | Patrick M Bickers                             |        | 816 - 361 + 9204       |
| 7519 | Mick Durk                                     | 79 -   | 916 - 363 - 11AA       |
| 7522 | Robert Swearengin                             | 97 •   | 816 -523 - 2270        |
| 7523 | James Huston .                                | .91 •  | 816 -444 - 6933        |
|      | Robert Swearengin<br>James Huston<br>K Huston | 92     | 816-361-3848           |
| 7526 | Stan Henry                                    | п      | 816-822-7078           |
| 7527 |   |        | 816-444-3140           |
| 7530 | K Herrin                                      | 98 •   | 816-444-5439           |
| 7531 | B C Fasken                                    | 86 •   | 816-444-8646           |
| 7534 | B C Fasken K C Minter                         | 97 •   | 816-822-8618           |
| 7535 | James Gubar                                   | 62     | 816 -523 - 7951        |
| 7536 | Albert V Amet .                               | 65     | 816 -523 -8671         |
| 7538 | Pat Sibenaller                                | . 90   | 816 -822 - 1273        |
| 7539 | J C Dill                                      | . 67 • | 816-333-0793           |
| 7540 | Said B Awad                                   | .72 •  | 816 - 363 - 5337       |
| 7543 | C S Jones                                     | . 81 • | 816 - 361 - 2746       |
| 7547 | C S Jones<br>Tracy L Duesing                  | . 98 • | 816 -523 -6389         |
| 7600 | Aaron Jones                                   | . 98   | 816 -444 - 7301        |
|      | Aaron Jones                                   | . 92 • | 816 - 361 - 6957       |
| 7601 | leff Rinskey                                  | uh ●   | X16 -3333 - 5037       |
| 7602 | R C McDowell                                  | . 95 🕶 | 816 -523 - 7617        |
| 7605 | Gien E Koni                                   | . 56   | 816-444-0932           |
| 7609 | L R Harvel                                    | . 66 • | 816 -363 - 4635        |
| 7610 | J Lackey-Harrison                             | 92 •   | 816 -822 - 9694        |
| 7612 | Eric L Aust                                   | . •••  | 816 -333 -9997         |
|      | Eric L Aust                                   | . 95 • | 816 -333 - 0080        |
| 7614 | Earl T Chappell .<br>L Henning                | . 56 🗣 | 816 -333 - <b>5608</b> |
| 7615 | L Henning                                     | . П    | 816 444 9864           |
| 7616 | James W Fuchs .                               | . 93   | 816-363-5117           |
| 7617 | W C Tillotson .                               | . 56 🔹 | 816 -444 - 0837        |
| 7621 | John Kina                                     | 98 •   | 816 - 361 - 4176       |
| 7626 | Mark L Obanion                                | . 97 • | 816 -523 -6575         |
| 7627 | Mark L Obanion<br>Bruce Newland               | . 91 🔹 | 816 -444 - 6218        |
| 7628 | Mai Thomas K Craio                            | ı 60 ● | 816 333 0442           |
| 7629 | Arthur Wortman .                              | . 79 • | 816 -523 - 8940        |
| 7633 | 7635  | . NF   |                        |
| 7636 | C E Nelson                                    | . 66 🕶 | 816 -333 - 8022        |
| 7640 | G E Golden<br>Mark Golden                     | . 76 🔹 | 816 -333 - 5753        |
|      | Mark Golden                                   |        | 816 -333 -5530         |
| 7644 | Lisa Lacv                                     | . II . | 816 -444 -6716         |

|   | 1997-1998 KANSAS CITY COL   | E'S PAGE 719   | MADISON AVE  |
|---|---|--|--|
| Weaver 696-1131   | W 005 0067  | 1658 1659 1660 1661 . NP   | 3660 D L Cranmer   |
| Perker 96 339 - 6819 Lerson 96 469 - 6127 Zarin 96 663 - 2461 Lesso Anthry 1 338 - 1927 | 14725   | 1685 M C Fink   158  | 3664 Kay E Johnson   |
| 2   2   3   4   5   6   6   6   6   6   6   6   6   6                                   | 2000 Int At 1100 Armour Rd  North Kansas City  1100 1999 CT 200 SE.H 7  | 1717 Carol F Haenisch  | 3669 R M Gregory 86 • 531 – 3199 R M Gregory 96 • 531 – 6157 Steven A Mitchell 1 531 – 6157 3672 P C Forte 86 931 – 9311                                 |
| J Kress   | 1100- 1999 CT 200 \$E.H 7<br>2000- 2599 CT 201 \$D.H 7<br>1207* Future Foam Inc 88 842-5745<br>1219* Lof  | 1725 Harold Mc Donald  | Diana McEver   |
| Shaner  | 2000 - 2599 CT 201 SD.H / 1207★ Future Foam Inc 88 842 - 5745 1219★ Lof II 421 - 6008 ★ Libbey Owns Frd II 421 - 6008 1737★ Negrii Foods Inc 87 221 - 1010 1805★ Dry Ice Inc 96 471 - 4443 1807★ Opprints Unitd 89 471 - 7227 1813★ Mdwstrn Ming Svc 96 421 - 1085 APMOUNT RD INTS  | 1721 1723 NP 1725 Harold Mc Donald 94 • 221 - 6124 1726 1733 1735 1736 NP 1737 Olivia Valles 94 • 471 - 8255 Sandra Valles 94 • 472 - 8704 1739 1741 1743 1744 NP 1750 B Hardin NP 1750 B Hardin 93 • 221 ∘ 2911  ■ W 18TH ST INTS 1810 ★ Shis Ks Ctv Mssr 92 871 - 7930 | 3681 NP •  |
| Foranti 96 663 – 3168 Flocati 96 491 – 0289 Rose 1 696 – 0795 Voung 94 451 – 7722       | ADMOIN OR ON  | — W 18TH ST INTS<br>1810★ Schis Ks Cty Mssr 92 871-7930<br>★ Switzer Annex Bidg 92 0 871-7930  | 3701 Cary C Godoman 33 • 331 - 5020 3707 Judith L Bradley . 72 753 0 7854  |
| Toung   | 2015 2016 NP<br>2017 Melanie Morgan 96 842 – 8434<br>3 RESIDENCE 7 BUSINESS   | ** Switzer Annex Bidg . 92 © 871 – 7930<br>1829 ** Heert Amer Family . 94 871 – 8115<br>1840 1842 NP   | 3712 John R Kane Jr  |
| 17 12318 NP<br>NP NP  | NE MACY ST M 64117 At 3200 N Prospect 2600- 2699 CT 205 \$DG 7  | ■ W 21ST ST INTS 2104 2107 2108 NP 2114 Tommy Reyes Jr 88 ● 842 – 0327 2115 2117 NP 2118 Angelina Lipari 842 – 7611 2119 2120 NP 2121 Ray M Sanchez NP 2122 NP 2125 NP 2127 Dan Isalas 96 471 – 4692   | 3713 Mark E Kelly 90 ● 753 – 5023  |
| NP  | 2610 2611 NP<br>2613 Alan Nickell 88 459–8947<br>2614 NP  | 2115 2117  | ■ W 38TH ST INTS<br>4000 ★ Aviation Lease Grp 931-7300<br>■ WESTPORT RD INTS<br>4300 S Gradinger   |
| NP 498-1181<br>1 Björseth   | ZOID NF   | 2122   | 4301 C. D. Dall 96 753 04241   |
| H   | MADDI AVE M 64132 At 1800 E 83rd 1800 – 2199 CT 95 \$EE16   | 2129 NP<br>2131 E M Castilleja 90 ● 474 – 5371<br>2133 NP  | M S Barker 96 753 - 6820  R E Bedlington - 444 - 6406  R E Bedlington II 531 - 2434  S Bigham 96 531 - 7996  Harold Bingham II 753 - 0314                |
| ST INTS McLemore  | At 1800 E 83rd<br>1800 – 2199 CT 95 \$E.E16<br>1805 Edward McMurray . 60 ● 333 – 2517<br>1808   | 2134 John Munoz  | Harold Bingham   |
| 1241 NP<br>1 Winship II 696-0324<br>1244 12348 NP                                       | 1810   Katherine M Worley   19 303 - 032   1812   Fred J Eisenhauer   69 • 523 - 0643   1821   Frank A Digiovanna   59 • 361 - 0006   1825   NP   1826   NP   1828   NP   1830   NP   1831   Wisher Correction   96 523 - 3753  | 2136 Ceferino Lozano   | Francis Buchanan II 931 - 8416 N L Chappelow - 753 - 1105 B A Clary 96 531 - 3307 213 Robert C Clyne 96 960 - 1212 E B Coffman 96 531 - 0625             |
| Stobaugh - 498 - 5434<br>1 - 100 Stein  | 1828  | 2309 Cipriano Rodriguez  | 213 Robert C Clyne   |
| ## A Serdella   | 1833 Jeff N Riley 80 • 333-4978<br>1834 1835 1843 1844 NP<br>2000 R L Smith 94 333-4770   | 2311 P Kerns   | E B Coffman  |
| Crane   | 2001 2003   | 2316 Frank Miranda   | A E Deacon 561-0910<br>Charlotte G Dight . II 756-2945<br>F L Dycus  |
| Sanko   | 2009 David Stewart  | Robert Kerns   880 = 221 - 0272  | W Elliott - 753 - 4292 Wilbur B Ennis . 96 531 - 7720 204 R A Erickson Atty . 96 561 - 3356 R Evans . 9331 - 7412  |
| Sanks   Ahnes   96   663 - 2779   | 1831 ★ Winks Ceramics   | + Quenus Princ & Mail 94 @ 221 - 1234  | Perry Faeth  |
| Fredrickson   | *Stephanies Bus Ln  | * Output Tchnigs   |  |
| Symonds   | 2134 ROBERT MACKIN 2 BUSINESS  MADDOX AVE K 66103   | 2601 * The Roasterie Inc 96 931-4000   | Chas R Golder Sr — 531 \0.8170   |
| Sample  | 3rd N of 2600 Merriam Blvd<br>1400— 1599 CT 450 \$EF24  | 2604 Patrick D Dobson — • 753 – 8560<br>2606 NP<br>2608 Manuel Martinez 84 • 753 – 0632<br>2609 T Melgoza 77 • 931 – 9261<br>2610 Eric Wilbanks 94 531 – 8380  | Joan Grate   |
| Section F Jardine 96 897-4214   | 1418 Raymond Kirch /1 236-802/  | 2612 Dan F McNamara 56 931 – 0942  | J A Hullsick 931-7728  |
| Ball  | 2801         George W Teeters         .56         262 – 7280           2609         A R Walker         .85         722 – 2353           2612         2616 2619         NP           2620         Liberty Alden         .82         384 – 3523           2625         Doug Menteer         .85         677 – 2541           8         RESIDENCE  |  |  |
| Sect Wegner 681-1485<br>Sect Berg Jr 685-2691   | 2625 Doug Menteer 85 677 – 2541<br>8 RESIDENCE  | 2013 2014<br>2015 Miguel Meneses 95 • 753 − 0211<br>2616 NP<br>2617 Charles R Clark 91 • 931 − 5278<br>2618 Andrew M Alvarez 60 • 561 − 5646<br>2620 NP<br>2621 John Moreno 92 931 − 2019  | Veva Killer  |
| Lary Gustafson  | 6th W of 500 Broadway S 4500 Int  | John Tinoco 56 ● 561 – 5842<br>2622 NP<br>2623 Raymond Diaz 58 561 – 4909  | L M Mead   |
| Practi   96   681 - 6062  | 500- 599 CT 1 \$E026<br>1300- 1399 CT 11 \$A026<br>1500- 1899 CT 29 \$E026  | 2624 Salvador Lopez  | J Moore  |
| A Sisti   | 2100- 2399 CT 30 \$E.E26<br>2500- 2999 CT 45 \$E.E26<br>3600- 3799 CT 46 \$C.F26  | 2630 Linda D Reyes   | Margaret K Oliwine   |
| Besman  | 4200- 4299 CT 70 \$D.F26<br>4300- 4599 CT 71 \$D.G26<br>4600- 4699 CT 73 \$B.G26<br>7200- 7699 CT 92 \$B.E16  | 1 2634 Ing   Reves 66 • 531 - 7447   | 7   Erancie Payton II 960-0269   |
| Top Young   | 7700 8499 CT 93 \$D.E16<br>8500 9499 CT 99 \$C.F16<br>950010399 CT 100 01 \$8 F16   | C Rodriguez 95 753-2786 2636 2637 2638 2639 NP 2642 Salvador Gutierrez 72 ● 931-9759 2645 ★ RC Graphics Inc  | Paul W Plattner 96 931-/344  |
| Charles E Ide 90 681 – 8478   | 10400-11899 CT 101.05 \$AF16<br>11900-12099 CT 134.07 \$AG16<br>520* Birchmeier Bus 89 421-0355<br>** Birchmeier Bus 89 472-0404  | I W 27TH T2 HT7C W   | 1 Evalua Prostor EL 561 – 8654   |
| THE ST INTS NP  | 1301 Leslie J Wells   | 2700 2706 NP 2708 Ezekiel Amador Jr 87 • 931 – 1923 2710 NP 2712 Kenneth Kentch 56 931 > 0356 Lola J Tilley 92 931 – 0356  | 208 Dorothy F Riggs 96 753 - 6729  |
| P Jordan  | M 64108 1600 Allan Winkler  | 2811 Frances Florido 90 931-2726<br>2813 2817 2818 2821 .NP<br>2822 E Florez 92 756-3217<br>2824 Ralph T Zaragoza 92 6 756-0975  |  |
| Date R Minardi II 90 897 – 5198<br>Date C Piner 95 897 ◆ 624                            | 1606 J A Wolters  | 2825 NP 2827 FK McCaffrey  | 9 W J Shaw - 980 - 0863<br>Margaret N Simonds II 753 - 8960<br>George P Smith - 581 - 8946<br>Robert B Snook - 561 - 6506<br>Freda E Stacy II 531 - 7052 |
| Moncke  | 3   | 2831 NP • 2833 A J Morales 85 • 931 – 5645 2834 Richard Ramirez  | Freda E Stacy 1 531-7052<br>B Stapp 531-8718<br>Walton W Steele 531-1028   |
| SM66223   | 1614 Andy Rowzee  | 2813 2817 2818 2821 NP 22 756 - 3217 2822 E Florez   | 4 111 D E Stepp 96 931-8786<br>H E Stewart - 531-6404<br>313 Ross E Taggart 96 756-5986<br>Mary E Thomson 96 931-8390                                    |
| ### A Sore  | Michelle Martin   | 2846 NP • 2847 NP •  | A L Iyler  |
| Retent J Boileau  | 7 1623 Lidia Sierra . 78 842-4315<br>2 1624 William Vogt . 87 421-0598<br>5 1625 A L Blumer . 92 • 471-1516   | 2910 D Lienhard  | Josephine Washburn   |
|   | 0 John McDonald   | 3600 Larry Sells   | 7 Herbert J Westring 931-7935<br>7 Aileen Wheelock   |
| Sheri Willis  | 10 1 1028 1029  | * Watkins Courtney   | 7   Sara Williamson  |
| 2000 James ↔ 000 – 423  | 12 1 1640 1644 NP   | 3645   | 4010 F 7: 06 762 3363  |
| Schult  | 13 1647 Tina L Tucker 95 • 421 − 747 € 1648 Ethel Garrison 67 • 842 − 715 € 1651 1650 R A Laderoute 94 • 221 − 726 € 1651 1654 NP 93 • 221 − 726 € 1651 1655 Nick Roberts 93 • 221 − 472 € 166 MAY NOT BE KEY PUNCHED ENTERED INTO A COMPILIBITION OF THE PROPERTY OF THE PRO | 3050 U N NENNAME   | # Geiger G L RN  |
| COPYRIGHT INFORMATION ON THIS PA  | GE MAY NOT BE KEY PUNCHED ENTERED INTO A COMPA<br>Listing To Directory —— New Listing To Street   | 95,96,Etc. — Year First Listed 1995,96,Etc. • — \  | Verified Homeowner   |

poq

2

name

your

Put

your type

heading

every l

under ever

⋛

# accent **ADVERTISING**

Serving Businesses Since 1965

- Promotions
- Premiums
- Business Gifts
- Advertising Specialties

816-842-1860 FAX 816-471-4836

1227 Clay St. North Kansas City, MO 64116

#### O HOMEOWNER

474-4633

LYON AV-Contd 

### MADDI ST -FROM 8300 BLK OF THE PASEO EAST

• ZIP CODE 64131 • THE PASEO INTERSECTS 1805 Mc Murray Edw B & Vincie M 3 © 333-2517

© 333-2517

1808 Vacant

1810 Worley Kath M ③ © 363-0392

Howery Marie 363-0392

1812 Eisenhauer Mary ③ © 523-0643

1821 Di Giovanna Josephine ⑤ © 361-0006

1825★Toley J D & E K © 333-9807

1826 Carter Allen & Trena M ② ©

Brown Sheri A

1828 Foreman Angel ②

1830 Houk Clarence W & Irene F ③ ©

333-6718

1831 Winkinhoffer Geo W & Shirley ③

© 523-3753

© 523-3753
Winks Ceramics 523-3753
1833 Riley Jeffrey N 3 © 333-4978
1834-1835 Vacant (2 Hses)
1843★Amrine Angelia 444-0640
1844★Leeper Ralph ©
2000 Ramsey Walter H & Mildred I 3 © 333-0920
2001 Vacant
2003★Perkins Anthony ©
2004 Rice Chas V & Robin R 2 © 363-4934
2007 Schultes Wes & Sylvia 3 © @ 523-3753

363 4934

2007 Schultes Wes & Sylvia 3 ⊚
363-1062

2008 Aldridge Frances 3 ⊚ 523-2506

2009 ★Stewart David & Peggy ⊚
523-8949

2020 Perkins Mike & Sally 2

2100 Rutledge Stanley R & Teresa L 2

2101 Vacant

2108 Not Verified
2121 Corder Nathan G & Beatrice E 3
◎ 333-9978

2125 Vacant

2128 ★Cross Carol

2125 Vacant 2128 ★Cross Carol 2129 Johnson Carolyn B 2 361-1800 2130 Powell Michl G & Gaye 3 ⊚ 361-8860 2132 Vacant

# MADISON AV -FROM 900 WOODSWETHER RD SOUTH

ZIP CODE 64105

479 Vacant 515 AMERICAN FELT CO 842-3388 520 J & F EXPRESS 421-0355 • INTERCITY TRFWY INTERSECTS • ZIP CODE 64101

• W 8TH INTERSECTS
• (NOT OPEN BET W 8TH AND
• W 13TH)

W 13TH INTERSECTS

• W 14TH INTERSECTS
1539 Vacant
1541 Villanueva Genaro I & Theresa 221-2498 • ZIP CODE 64108

• ZIP CODE 64108
1600-1601 Vacant (2 Hses)
1604★Hamcho Bassam 283-3950
1606 Katlin Julia 9+ ⊕ 421-7439
1609 Katlin Wm & May 9+ ⊕ 421-2968
1612★Atkinson Kathy L
1614★Lally Jill harp player
Henderson Dan
1616 Vacant

471-4678

1620 Sierra Antonio L & Florence 9+ ⊕
471-7093

1644★Neighbors Steve 221-8879 Upstrs Tucker Kathy S 🚺 471-4526

Downstairs Daniels Ronald & Margaret Mathson
Rear Turner Ronald ☑
1648 Garrison Ethel ⑨+ ⊚ 842-7159
1653 Jackson Turnie L ③ ⊚ 221-4168
1659-1661 Vacant (2 Hses)
1665 ★Fink Mary C 842-6234
1668 Uhl Henry ⑨+ ⊚ 842-5388
1671 Cody E J (Addl Sp)
1675 ★Smith Bruce 221-0231

• W 17TH ST INTERSECTS
1717★Heiman John Henry 842-9804
1725 Mc Donald Harold © ©
1726 Vacant
1733 Not Verified
1735 Vacant
★Valles Baltazar & Olivia ©
421-7832

1733 Not Verified

1735 Vacant

★Valles Baltazar & Olivia ●

421.7832

Valles Baltazar Jr 421-7832

Valles Sandra P 421-7832

1739 Not Verified

1750 Hardin B [7] ● 221-2911

• W 18TH ST INTERSECTS

1810 FAXON MONTESSORI SCHOOL sch

871.7930

1829 NEW PASEO MAGNET SCHOOL

871.7990

1840 Not Verified

1842 Vacant

• W 20TH ST INTERSECTS

• WEST PENNWAY ST INTERSECTS

• WEST PENNWAY ST INTERSECTS

• W 21ST ST INTERSECTS

2104-2107 Vacant (2 Hses)

2114 ★Reyes Tommy Jr 842-0327

2115 Pecina Antonio C Jr [9]+ ●

2117 Magana Salvador M & Frances [9]+

⑥ 842-9457

2119 Vaca John L [7] ⑥

2120 Ramirez Bachel [6] ⑨ 221-0095

Ramirez Jamie L 221-0095

Ramirez Jamie L 221-0095

Ramirez Jamie L 221-0095

Ramirez Jamie L 221-0095

Ramirez Hachel [6] ⑨ 221-2307

2122 ★Flores Enrique & Bertha L ⑩

221-7609

2123 Nicholopas Nick [2]

2125 Not Verified

2127 Medina Augustin [6] ⑨ 221-2307

2129 Rodriguez Arth G & Margaret M [9]+

◎ 221-4070

2131 Castilleja Elizabeth M [6] ◎ 474-5371

2133 Morales John [2]

2134 Munoz John & Irene [9]+ ◎

221-336 (201 e20)

• (NOT OPEN BET SOUTHWEST BLVD • AND W 25TH)

• W 25TH ST INTERSECTS
2519 UNITED MICROGRAPHICS
SYSTEMS INC laser prntg & micro
filming 221-1234
Output Technologies Inc laser prntgmicro filming 435-3070
2534 ACME SIGN INC 842-8980
2537 DESIGNS FOR THE NEEDLE
needlewk 221-0706
2540 SACRED HEART CHURCH 842-6146
Sacred Heart Rectory 842-6146
Walker Michl Rev 18 842-6146
Walker Michl Rev 18 842-6146

• W 26TH ST INTERSECTS
2600 Lopez Lorenzo & Carmen 19+ ©
931-5285
2601 BARR-THORP ELECTRIC CO INC W 25TH ST INTERSECTS

264

931-9261

Melgoza Tomas & Aricia (19) \* 9

931-9261

Melgoza Tomas Jr 931-9261

Melgoza A Judy 931-9261

Melgoza Adriana 931-9261

2610★Turner P S 531-8824

2612 Mc Namara Mary L (19) + ○ 931-0942

2613 Tinoco John (1) ○ 531-7250

2615-2616 Not Verified (2 Hses)

2617 Clark Chas R & Helen M (19) + ○ 931-5278

Clark Michael A 931-5278

2618 Alvarez Andrew M (19) + ○ 561-5646

2620 Vacant

2621 Tinoco John & Lupe M (19) + ○

561-5842

2621 Tinoco John & Lupe M 19 + ©
561-5842
2621½ Orozco Sylvia 6 561-3394
2622 Banes Pamela A 2 Taylor Michael P 2
2623 Diaz Raymond E & Margt 9 + ©
561-4909

931-0356
Tilley Patricia G 931-0356
Norton Carol A 931-0356
Tilley Lola G 931-0356
• W 28TH ST INTERSECTS
2811 Florido Frances 9 931-2726
2817 Florez Isaac G & Ann 9 + ©
753-0465
2818 Not Verific 2

753-0465
2818 Not Verified
2822★Rocha E ⊚ 756-3217
2825 Vacant
2827 Mc Caffrey F K 🖭 + ⊚ 561-3873
2829 Aguilar Guadalupe M & Delores 🖭 +

2831 Salas Jesus V & Mary L **8 6** 753-2559 2833 Morales Augustine J & Susan M **2 6** 931-5649

2834 Building

2847★Zargosa Rosa © 753-5765 • W 29TH ST INTERSECTS

W 29TH ST INTERSECTS
2910 Vacant
2912 Not Verified
 W 30TH ST INTERSECTS (NOT OPEN)
 (NOT OPEN BET ½ BLK SOUTH OF W 20TH AND

4309 Vacant
4310 MILLER LAW FIRM 531-0755
MILLER RICHD W atty 531-0755
TILDEN JAS C atty 531-0755
BJERG ROBT J atty 531-0755
MILLER STEPHEN R atty 531-0755
MILLER STEPHEN R atty 531-0755
4311★Ross John
Be Lookin Doncha
4315 Not Verified
4319 Anatments

4315 Not Verified
4319 Apartments
In#Moore Blake
In Gillespie Julia
1s Vacant
4320 Alvarez Simon → 753-0215
Morales Ron 753-0215
In#Robinson S L
Is#Haag Joel E 561-9458
4322#Rimann J 531-2165
4328 ROLF & ASSOCIATES acct 531-1500
Country Club Bank Office Center
(Addl Sp)
4333 I M C PLAZA ofc bldg

100 I M C INSURANCE
MANAGEMENT CORP ins agcy
756-1410
105 DASTA CONSTRUCTION
MANAGEMENT CO constn
mgmt 753-6500
4343 Not Verified
1 Christie [2]
• W 44TH ST INTERSECTS
4400 REAVES BUILDING ofc bldg
756-2100
100 REAVES CRAIG C atty 756-2100
100 HAYNES ANDREW K atty
756-2100

756-2100
200 SLOAN AGENCY THE ins
531-3680
200 WEED INS COUNSEL INC ins

531-2855 204 BOLTE INS AGCY INC ins

204 BOLTE INS AGCY INC ins
756-1150
4401 KISSINGER & ASSOC INC
landscape design & conslt 531-1530
Kissinger Brian T 2 © 531-1530
4420 Office Building
• ROOMS

OOMS
104 METROPOLITAN FEDERAL
CREDIT UNION 931-4164
110 FOLGER EVANS &
ASSOCIATES archts & planners
756-2272

756-2272
150 IMAGEMARK SOFTWARE LABS
INC computers software & serv
753-1316
150 MIRAKEN DEVELOPMENT INC

150 MIRAKEN DEVELOPMENT INC
real est 753-1316
170 SCHMIDT CORNISH & SMITH C
P A'S 753-6063
185 UNIQUE COOPERATIVE
SOLUTIONS INC comp
distributors 931-8872
200 DYSART TAYLOR PENNER
LAY & LEWANDOWSKI Iwyrs
931-2700
222 BERKOWITZ & COOK Iwyrs
753-5000

222 BERROWITZ & COOK IWYRS
753-5000
4434 Zahner Leo W 9 + ⊚ 753-4479
4437 Orten Elva 8 561-7497
Orten Patricia 561-7497
4446 HAMER ADVERTISING CO INC
561-0700
FARM BEST INC calibrators farm
sprayers 561-0700

sprayers 561-0700
4450 Mc Mahon Michl 931-8140
• W 45TH ST INTERSECTS

4500 PLAZA PRE SCHOOL 531-6555

4500 PLAZA PRE SCHOOL 501-0000
4501 Vacant
4504 Plaza Pre School (Addl Sp)
4505 Q E D DATA SOLVE comp data
servs 531-8686
BARR & ASSOCIATE attys 561-1010
CARLSON RANDAL atty 561-2150

4506 Vacant 4510 Not Verified 4520 BUNKER HILL BUILDING 262-4022 • ROOMS

OOMS
ROOMS Irregular
14 ANDCO ARCHITECTURAL
SIGNAGE brass signs & polis co
756-0147
14 LIVERS BRASS PRODUCTS INC

bronze ornamental work 756-0147

20 PLAZA COUNSELING GROUP

coun serv 531-2900 100 MEYERS DAN & CO 531-4041 101 PLAZA INSURANCE AGENCY 753-8944 105 DOSHI AND ASSOCIATES P C

cpa 756-3020 102 HIGDON & HALE CPA 753-5220 105 DOSHI & ASSOCIATES P C

accts
103-4520 Vacant (2 Businesses)
200 M B F CORPORATION busn
forms 561-0101
301 BLOOD PRESSURE CONTROL
INSTITUTE psychologist
931-1171
302 Vacant

302 Vacant

302 Vacant
303 Whitaker William D atty
531-5333
4521 Apartments
1★Ericson Vaughn S 531-6488
2★Crum Rodney W 531-2897
3★Lemaster Kenneth E 531-4683
4★Decker Robin 753-7801
4523 Apartments
1-4523 Vacant (2 Apts)
3★Steiner Steven 561-4106
4540 Plaza West Parking
• W 46TH ST INTERSECTS

• W 46TH ST • ZIP COP 4600 PLAZA 931

Ro

BUILDING

816-931-5252

419

# WADISON AV -FROM 900 WOODSWETHER RD SOUTH

ZIP CODE 64105 (BET W 47TH AND WARD PKWY CHANGED TO ROANOKE PKWY) 79 Vacant 15 American Felt Co 842-3388

Vacant
INTERCITY TRFWY INTERSECTS INTERCITY TREWY INTERSECTS
ZIP CODE 64101
W 4TH ST VIADUCT INTERSECTS
W 8TH INTERSECTS
(NOT OPEN BET W 8TH AND
W 13TH)

W 13TH INTERSECTS W 13TH INTERSECTS
1903 Vacant
1905 Vacant
W 14TH INTERSECTS
1539 No Return
1541 Villanueva Genaro 221-2498
2IP CODE 64108
1000 No Return
1001 Vacant
1002 Hamilton Howard L 842-1118

1604 Vacant 1606 Katlin Julia 421-7439 1609 Katlin Wm ⊚ 421-2968 1614 Hainey Jane

1615 Vacant
1616 Hayden Pauline 842-9290
1617 Richardson Jessie Mrs ⊚ 471-4678
1620 Sierra Antonio ⊚ 471-7093
1623 Sierra Lydia ⊚ 842-4315

1623 Sierra Lydia ◎ 842-4315
1624 No Return
1625★Wiley Marki
1626 Hardin S V ◎ 471-5933
1630 Atchley Jack ◎
1633 Martin Michl F contr ◎ 221-2797
1637★Hickisch James H ◎
1644 Maximovitch Julie 472-0344
1647 Tucker Cathy
Downstairs★Richardson Patty A
1648 Rear Turner Ronald
1648 Garrison Ethel ◎ 842-7159
1653★Jackson Turnie L ◎ 221-4168
1661 Vacant

1868 Uhl Henry 842-5388
1871 D & W Marketing auto shades & leather goods 221-3015

W 17TH ST INTERSECTS 1717 Vacant

1717 Vacant 1725 Mc Donald Harold 1726 Vacant 1733★Tooley Elie M 221-5436 1735 Valles Baltazar 421-7832

1737 Vacant

1737 Vacant
1739 Sanders Susie ◎ 421-1537
1750 Hardin B Mrs ◎ 221-2911
W 18TH ST INTERSECTS
1810 Switzer Headstart Center 421-7818
1829 Switzer Elementary School 421-5242
1840 Houcks Elmer L 842-7496
1842 Vacant
W 20TH ST INTERSECTS
WEST DENNWAY ST INTERSECTS

W 20TH ST INTERSECTS
WEST PENNWAY ST INTERSECTS
W 21ST ST INTERSECTS
2104 Vacant
2107 No Return
2114 Vacant
2115 Pecina Antonio C Jr ⊚ 474-0315
2117 Magana Salvador ⊚
2118 Arzola Salvador ⊚ 842-4726
2119 Vaca John L ⊚
2120 Ramirez Rachel ⊚ 221-0095
2121 Sanchez Ray 472-8571
2122 Zamarripa Francisco ⊚ 221-8663
2123 No Return
2125 Aguirre Rudy ⊚ 471-7648

2123 No Return 2125 Aguirre Rudy © 471-7648 2127 Medina Augustin © 221-2307 2129 Rodriguez Arth G © 221-4070 2131 Castilleja Elizabeth M © 474-5371

2133 Vacant

2133 Vacant
2134 Munoz John ⊚ 221-1386
2135 ★River Jenny
2136 Lozano Ceferino ⊚ 221-6639
2137 Chavez Candido Jr 842-1383
2139 Guerra Bartola R Mrs ⊚ 421-8436
2141 Guerra Gilbert E ⊚ 474-1515
2143 Vacant
W 22D ST TRFWY INTERSECTS
2205 Cea Republic @ 474-9592

W 22D ST THEWY INTERSECTS

2005 Cea Renaldo © 474-9592

2009 Rodriguez Cipriano © 221-0937

2010 Our Lady Of The Americas School
221-2539

Sisters Of Saint Joseph & Sisters Of

Sisters Of Saint Joseph & Sisters Of Loretto 221-2563

2311 Kerns Robt © 221-0272

2315 Valdivia Virginia E Mrs © 221-0021

2316 Hernandez Manuel P © 471-4495

2317 Moralaes

2318 Vacant

2320 Vacant

2320 Vacant

2321 Arzola Leopold @ 221-3108 222 Vacant 2323 Pulido Jerry © 421-8056 234 Carrillo Guillen 221-4066 2324/4#Florido Vincent © 474-5493 2326 Sanchez John P © 221-9873 2339 Zarate Cabinet Shop 474-5562 2340 Diaz Henry roofing contractor ⊚ 842-6048 (NOT OPEN BET SOUTHWEST BLVD

AND W 25TH)

W 25TH ST INTERSECTS
2519 Support Resources 435-1300
2100 Acme Sign Hangers Inc 842-8980
2534 Acme Sign Hangers Inc 842-8980
Peerless Products Inc alum window 2100 Acme Sign Hangers Inc 842-8980
2534 Acme Sign Hangers Inc 842-8980
Peerless Products Inc alum window & doors 421-6690
Peerless Products Inc 421-6690
Acme Neon Of Kansas City Inc Fine Arts Sign Co mfrs 842-1200
2537 Designs For The Needle needlewk 221-0706
2540 Sacred Heart Church 842-6146
Sacred Heart Rectory 842-6146
Sacred Heart Rectory 842-6146
Sacred Heart Rectory 842-6146
Sacred Heart Rectory 842-6146
W 26TH ST INTERSECTS
2600 Lopez Lorenzo ® 931-5285
2601 Barr-Thorp Electric Co Inc wholesalers 531-8840
2602 Magerl Joseph S ® 931-3912
2604 Mc Gonigle Mark T 561-3315
2605 Barr-Thorp Electric (Stge)
2608 Martinez Manuel ® 753-0632
2609 Melgoza Tomas ® 931-9261
2610 White Danl J
2611 White Ernest F ® 531-7444
2612 Mc Namara Mary ® 931-0942
2613★Tinoco John ® 531-7250
2616 Perez David ® 931-2046
2617 Clark Charles ® 931-5278
2618 Alvarez Andrew M ® 561-5646
2620 No Return
2621 Tinoco John ® 561-5842
2621½ Orozco Sylvia 561-3394
2622★Guzma Martha
2623 Diaz Raymond E ® 561-4909
2624 Lopez Hariberto ® 561-7231
2625 Tilley Lola J Mrs ® 531-0742
2631 Franco Albert Jr ®
2632 No Return
2633 Vacant
2634 Reyes Francisca N Mrs ® 531-7447
2636 Troncoso Valerie 531-6351
2637 Lopez Antonia ® 931-2989
2638 Vacant
2639 No Return
2640 Perez Herlinda O Mrs ® 531-7619
2645 Gem Interiors decorators & despres

2638 Vacant
2639 No Return
2640 Perez Herlinda O Mrs © 531-2619
2642 Gutierrez Salvador © 931-9759
2645 Gem Interiors decorators & dsgnrs
931-6400
2648 Reyes Josefine © 931-1037
E 27TH ST INTERSECTS
2700★Kenteh David
2706 Barrera John A © 931-0127
2708 Amador William © 931-6967
2710 Orozco Ruben Jr © 561-5037
2712 Kentch Kenneth A © 931-0356
W 28TH ST INTERSECTS
2811 Florido Frances © 931-2726
2817 Florez Isaac © 753-0465
2818 Ramirez Venita Mrs © 931-3922
2822 Lombrano Edw
2825 No Return
2827 Mc Caffrey E K © 561-2879

2825 No Return
2827 Mc Caffrey F K ⊚ 561-3873
2829 Aguilar Guadalupe M ⊚
2831 Salas Jesus V ⊚ 753-2559
2833 Vacant

2834 Building Floors
2d Fl Waresback Charles W ©
753-0498
1st Fl Aucutt Garland 561-0842
2835 Garcia Roberta
2837 Sanchez Alicia
2841 Gallegos Federico © 753-6582
2841½ Silva Manuel

2844 ★Hernandez Mike 2844½Ramierz Richard 2845 Vacant 2846 Morales Augustine J © 931-5649 2847★Zaragoza Rose Mrs @ 753-5765 W 29TH ST INTERSECTS

2910 No Return
2912 No Return
W 30TH ST INTERSECTS (NOT OPEN) (NOT OPEN BET ½ BLK SOUTH OF W 20TH AND W

ZIP CODE 64111
W 36TH ST INTERSECTS
3600 Sells Larry E @ 756-2937
3601 Carson Jerry @ 931-3038
3610 Watkins Curt @ 931-7787
3645 Buffington Guy F @ 931-5620
3649 Myers Jerry
VALENTINE RD INTERSECTS
3658\*Kenpard G K 561-3134

VALENTINE RD INTERSECTS
3658★Kennard G K 561-3134
3659★Roger Marvin
3660★Mc Reynolds Wm R ⑤
3661 Edwards Ralph W Jr ⑥ 531-1628
3663★Gilmore Timothy 931-1965
3664 Koenigsdorf Wm F ⑥ 756-0718
3668 Shaughnessy Patricia A Mrs ⑥
931-3920

3669 Gregory R M ⊚ 531-6157 3672 Building

W 40TH ST TER INTERSECTS (NOT OPEN BET ½ BLK SOUTH OF W 40TH STREET TER & W 43D)

4307 Vacant 4309 Santee W Milt Associates food facilities conslt 753-3590 4310 Miller & Bash P C attys 531-0755

4311 Vacant 4315 Vacant 4319 Apartments

4319 Apartments
In★Monachino Chris 931-5086
Is Jackson T M 561-6760
4320 Alvarez Augustine ® 763-4215
4321 Wilhelm Olive E ® 931-0783
4322 York Standley M 561-3483
4328 Hamilton Paul Co Realtors 756-0266
4333 Office Building
Roms

Rooms
100 1 M C Insurance Management
Corp restr busn 756-1410
4343 Pfaff Jeff @ 931-4131
4345 Vacant
W 44TH ST INTERSECTS

4400 Suites

700 Reaves Craig C lwyr 756-2100 102 Crown Service Inc temp sec servs 931-3222 4401 No Return

4403 Vacant 4403 Office Building ROOMS 100 Vacant

104 Metropolitan Federal Credit Union 931-4164 106 Vacant

Vacant

108 Vacant
110 Folger Evans & Associates archts
& planners 756-2272
115 Dysart Taylor Penner & Lay lwyrs 931-2700
170 Schmidt Cornish & Smith C P A's

753-6063

200 Dysart Taylor Penner & Lay 215 Vacant 240 Vacant 250 Vacant

270 System C 753-1316 280 Vacant One Software comps

Vacant

4434 Zahner Leo © 753-4479 4435 Vacant 4437 Orten Elva 561-7497 4441 Vacant

4441 Vacant
4446 Hamer Advertising Co Inc 561-0700
Farm Best Co mfg calibers-farm
spreaders 561-0700
4450 Vacant

W 45TH ST INTERSECTS

4500 Plaza Pre School 531-6555

4501 Vacant
Vacant
4504 Plaza Pre School (Addl Sp)
531-6555
4505 Campbell Morgan Gibson P C

561-2506
4506 Madison Group The audio visuals aids 531-1995
4510 Stehle Danl J 931-3779

4515 Vacant 4520 Bunker Hill Building 262-4022 ROOMS

ROOMS
Rooms Irregular
4520 Andco Architectural Signage
756-9650
14 Livers Associates bronze
ornamental work 756-0147
15 Vacant

15 Vacant 20 Mongaiti & Morgan Advertising 531-3604 100 Meyers Dan & Co 531-4041 101 Plaza Insurance Agency 753-8944 105 Doshi Kant D & Co cpa 756-3020 102 Higdon & Hale Cpa 753-5220 103 Vacant 104 Vacant

104 Vacant
200 Vacant
301 Blood Pressure Control Institute psychologist 931-1171
301 Koch Harold psychologist

301 Koch Harold psychologist
931-1171
302 Duplex Products Inc sls of comp
forms 931-5776
303 Plaza Counseling Group
psychologists 531-2900
4521 Apartments
1 No Return
2 Bradlay Gapy 931-7641 2 Bradley Gary 931-7641 3 Bryan Charles 756-1008 4 Hernandez Danl E 931-7431

4 Fernance 24. 4523 Apartments
1 Peters Douglas A 531-0817
2 Mc Gonigle R 756-2811
3 Schneidawind John A

4527 Vacant 4529 Vacant 4535 Vacant 4539 Vacant 4540 Plaza West Parking 4541 Olson Patk G @ 931-8111

4543 Bean Ron P 4545 Vacant

W 46TH ST INTERSECTS ZIP CODE 64112 4600 Plaza West Office Building 491-9499

701 Variety Club Of Greater K C charities 753-6427 1020 Mutual Of Omaha Company ins 561-1020 1008 Vacant

1008 Vacant 1000 Freilich Leitner Carlisle & Shortlidge attys 561-4414 1500 Bernstein-Rein Advertising Inc 756-6640 4601 Camp Fire Inc 756-1950

4627 Bunker Hill Apartments 101 Vacant 102 Pettus Jerry D 753-6421 103 Vacant

104 Gomez 105 Wayne 106 Warren Wm 107 Marley 108\*Albert Sammy L

108 Ahert Sammy L
201 Jenning Greg
202 Orlando J
203 Vacant
204 Smith C
205 Vacant
206 Vacant
207 Krueger Jerry 531-4943
208 Vacant
208 Vacant

Barada Apartments 101 Sanchez 102 Baumgarner Kent 103 Stickelman

104 Vacant 105 Harris Mark J 756-0327 106 Galvin 107 Vacant 108 Vacant

109★Petti John 110 Stiefel Edith 531-8006 201 Vacant 202 Mc Keon P F 561-4505

203 Vacant 203 vacant 204 Telfer Mary G 756-0185 205 Guerra M 206 Vacant 207 Vacant

208 Mueller 209 Miller Scott C 561-1974 210 Callahan Patk D 931-8781

ZIP CODE 64114 W 72D INTERSECTS 7200 Bundy Michl @ 444-6192

7200 Bundy Michl © 444-6192
7201 Vacant
7204 ★Geary Roger ©
7205 ★Carvajal Lourdes © 523-1822
7208 ★Boosman Mitch © 333-9725
7209 Hoyt P A © 363-3181
7212 Otterstrom Mark J © 363-8865
7215 Gibbons Mary A © 444-6680
7216 Hoven Don 523-8021
7217 Mc Rae Steph J © 361-6338
7220 Owens Clyde V © 523-0017
7221 O'Donnel Thos P © 33-7875
7224 Franklyn Earl K © 523-7446
7225 Pulliam Wm © 523-6037
7228 Willcox M Joan Mrs © 363-3698
7229 Coffey Eleanor Mrs © 363-3698
7229 Coffey Eleanor Mrs © 363-3053
7233 Rodecker Lillian © 363-3053
7236 Mc Gannon Paul ©
7237 Vacant
7240 Dressler Earl B © 523-3488

7237 Vacant 7240 Dressler Earl B ⊚ 523-3488 7241 Crowe Larry K ⊚ 361-7019 7244 Postlewait Marjorie F Mrs ⊚ 444-1993

7245 Clark Robt E @ 363-6190 W 73D ST INTERSECTS

**Better Homes** 361-1400 BROOKSIDE

942-3211 RED BRIDGE

Better

451-4415 SHANNON VALLEY

PRAIRIE





83rd & MISSION

IH. COMPLETE (913) 381-8444 JEWELRY SERVICE

CORINTH SQU

205

169

### 12th & GRAND • 79th & WARD PARKWAY • 556-8000 • MEMBER FDIC 1801 MAIN • 13th & BALTIMORE

SON AV—Contd Hickisch James ⊚ Maximovitch Gregory
Tucker Cathy
Downstairs Paine Hazel Mrs 842-4347 Turner Ronald
Garrison Ethel © 842-7159
Jackson Turnie © 221-4168 •Bryant Maria Fink Mary C ⊚ 842-6234 Uhl Henry 842-5388 17TH ST INTERSECTS 7 Vacant Mc Donald Harold

6 Vacant 3 Vacant 5\*Valles Baltazar 421-7832 5\*Sanders Susie © 421-1789 Vacant Vacant

Vacant

O Hardin Dan J ⊚ 221-2911

N 18TH ST INTERSECTS Switzer Headstart Center 421-7818 Switzer Elementary School 421-5242 Houcks Elmer L 842-7496 Vacant

0 Houcks Elmer L 842-7496
2 Vacant
2 Varant
2 Varant
2 VAT ST INTERSECTS
TEST PENNWAY ST INTERSECTS
2 1ST ST INTERSECTS
4 Mendoza Mary
6 Garcia Norbert ◎ 474-6861
144-Jones Paula
5 Pecina Antonio C Jr ◎ 474-0315
17★Magana Salvador ◎ 474-0315
17★Magana Salvador ◎ 842-4726
19 Vaca John L ◎
20★Ramirez Rachel
21 No Return
22 Zamarripa Francisco ◎ 221-8663
23★Long Frank
25 Aguirre Rudy ◎ 471-7648
27★Medina Augustin ◎ 221-2307
29 Rodriguez Arth G ◎ 221-4070
311★Castilleja Elizabeth M ◎ 474-5371
33 Vacant
4 Munoz John ◎ 221-1386

313 Castilleja Elizabeth M ◎ 474-5371

33 Vacant

34 Munoz John ◎ 221-1386

35 Stenson D J

36 Lozano Ceferino ◎ 221-6639

37 ★Chavez Candido Jr 842-1383

39 Guerra Bartola R Mrs ◎ 421-8436

41 Guerra Gilbert E ◎ 474-1515

Conchola Ester

43 Vollay Lies

44 Guerra Gilbert E ⊚ 474-1010
Conchola Ester

13★Volley Lisa

15 Cea Renaldo ⊚ 474-9592

15 Cea Renaldo ⊚ 474-9592

16 Rodriguez Cipriano ⊚ 221-0937

10 Our Lady Of The Americas School 221-2539

Sisters Of Saint Joseph & Sisters Of Loretto 221-2563

11 Kerns Robt ⊚ 221-0272

12 Valdivia Virginia E Mrs ⊚ 221-0021

13 Hernandez Manuel P ⊚ 471-4495

13 Moralaes

13 Arzola Leopold ⊚ 221-3108

122 Vacant

123 Pulido Jerry ⊚ 421-8056

124 No Return

125 Sanchez John P ⊚ 221-9873

136 Zarate Cabinet Shop 474-5562

140 Diaz Henry roofing contractor ⊚

1842-6048

NOT OPEN BET SOUTHWEST BLVD

842-6048 (NOT OPEN BET SOUTHWEST BLVD AND W 25TH)

W 25TH ST INTERSECTS
519 Leiter's Designer Fabrics 221-3100
Interactive Information Management
computer serv & sls 471-3333
532 Skelly Oil Co (Parking Lot)
534 Peerless Products Inc alum window
& doors 421-6690
537 Designs For The Needle needlewk
221-0706

221-0706

221-0706

Sacred Heart Church 842-6146

Sacred Heart Rectory 842-6146

W 26TH ST INTERSECTS

500 Lopez Lorenzo © 931-5285

501 Barr-Thorp Electric Co Inc

wholesalers 531-8840

502 Magerl Joseph S © 931-3912

504 Vacant

505 Barr-Thorp Electric (Stge)

506 Banes Howard G © 561-4229

508\*Martinez Manuel © 753-0632

509 Melgoza Tomas © 931-9261

510 Vacant

511 White Ernest F © 531-7444

512 Mc Namara Mary L © 931-094

\$11 White Ernest F © 531-7444
\$12 Mc Namara Mary L © 931-0942
\$134 Pena Alex
\$15\*\*Meneses Mario ©
\$16 Perez David © 931-2046
\$17 Clark Charles © 931-5278
\$18 Alvarez Andrew M © 561-5646
\$20\*\*Hernandex Luis ©
\$21 Tinoco John © 561-5842
\$21½\*\*Crozco Sylvia
\$22 No Return

20172 ¥ Offozeo Sylvia 2022 No Return 2023 Diaz Raymond E ⊚ 561-4909

2624\*Lopez Hariberto © 561-7231
2625 Tilley Lola J Mrs © 531-3150
Jones L F 931-8999
2627 Orozco Ruben A © 561-9979
2630 Reyes Alice Mrs © 531-0742
2631 Franco Albert Jr © 561-5047
2632 Rogers Esther 474-8355
2633 Lopez Herbert © 561-7231
2634 Reyes Francisca N Mrs © 531-7447
2636\*Troncoso Valerie 531-6351
2637 Lopez Ray ©
2638\*Garcia Mario
2639 Troncoso Seferino A © 561-9352
2640 Perez Herlinda O Mrs © 531-2619
2642 Gutierrez Salvador © 931-9759
2645 Vacant
2648 Reyes Bertha © 531-7724

2645 Vacant
2648 Reyes Bertha ⊚ 531-7724
E 27TH ST INTERSECTS
2700 Kentch David 561-3915
2706 Barrera John A ⊚ 931-0127
2708 Amador William ⊚ 931-6967
2710 Orozco Ruben Jr ⊚ 561-5037
2712 Kentch Kenneth A ⊚ 931-0356
Norton Carol ⊚ 931-0356
W 28TH ST INTERSECTS
2811★Palico Manuel

2811\*Palico Manuel 2817 Florez Isaac © 753-0465 2818\*Ramirez Venita Mrs © 931-3922

281 No Return 2825 No Return 2827 Mc Caffrey F K ⊚ 561-3873 2829 Aguilar Guadalupe M ⊚ 2831 Salas Jesus V ⊚ 753-2559 2833 Vacant

2833 Vacant
Floors
2d Fl Waresback Charles W ⊚
753-0498
1st Fl Aucutt Garland 561-0842
2835★Garcia Roberta
2837 Sanchez Alicia
2841 Gallegos Federico ⊚ 753-6582
2841½★Silva Manuel
2844 Vacant 2844 Vacant

2845 Zaragoza Rose Mrs ⊚ 753-5765 2846 Morales Augustine J 931-5649 2847 Vacant W 29TH ST INTERSECTS

W 29TH ST INTERSECTS
2910★Hernandez Rose ⊚
2912 No Return
W 30TH ST INTERSECTS (NOT OPEN)
(NOT OPEN BET ½ BLK SOUTH OF
W 20TH AND W

ZIP CODE 64111
W 36TH ST INTERSECTS
3600 Sells Larry E @ 756-2937
3601 Carson Jerry © 931-3038
3610 Egle Joe L @
3645 Buffington Guy F @ 931-5620
3649 Myers Jerry 561-6791
VALENTINE RD INTERSECTS
3658 Vacant
3659 Vacant
3660 Mc Reynolds Wm R @

3660 Mc Reynolds Wm R ⊚
3661 Edwards Ralph W Jr ⊚ 531-1628
3663 Vacant
3664 Koenigsdorf Wm F ⊚ 756-0718

3668 Shaughnessy Patricia Mrs ⊚ 931-3920 3669 Shehan Mary T ⊚

Floors 1st Fl Shuttee Harry Mrs ⊚ 753-8249 2d Fl\*Bousman Andrea 3675 Winston Lynn E 931-9323 3681 Goheen John R © 931-8963 W 37TH ST INTERSECTS

W 37TH ST INTERSECTS
3700 Goodman Cary C © 531-5919
3701 Vacant
3707 Bradley
3711★Penrod Mark © 561-9360
3712 Kane John R Jr © 531-4970
3714 Wenzel Hal 561-7911
3715 Bowers Jas C Jr © 561-1755
3719 Manson Marcus B © 531-8938
3723 Ingles Lorena Real Estate 931-3616
Ingles Lorena B Mrs © 931-3616
3726 Sanders Howard E © 931-6483
Speiser Olivia 753-5676
3727 Sanders Frances R © 531-2895
3731 Antone Mildred M © 561-3383
W 38TH ST INTERSECTS

W 40TH ST INTERSECTS W 40TH ST TER INTERSECTS (NOT OPEN BET ½ BLK SOUTH OF W 40TH STREET TER &

4307 General Equipment Sales Inc (Br)
mfrs reps 561-3120
Manning Thos J Co mfrs agt indus
refgr equip 561-1525
4309 Santee W Milt Food Service
consultant 753-3590
4310 Miller & Bash P C attys 531-0755

4311 Vacant 4315 Vacant 4319a Monachino Chris 931-5086

4319 Apartments In Lynch Mary K

18 Jackson 4320 Alvarez Augustine ⊚ 763-4215

4321 Wilhelm Olive E © 931-0783 4322 York Standley M 561-3483 4328 Hamilton Paul Co Realtors 756-0266

100 Mc Govern Company The restr busn 756-2108 101 Madison Avenue Studio

103 Vacant 106 Vacant

200 Vacant
203 St Luke's Hospital (home hlth
care) 756-1160
207 Vacant
302 C D F M (Addl Sp)
320 C D F M Architects 753-7621
4343 Baker Neva M Mrs © 931-9577
4345 Vacant 4345 Vacant

W 44TH ST INTERSECTS w 44111 31 INTERSECTS
4400 Hancock John Mutual Life Insurance
(Br) 753-7575
4401 Henn Theresia Mrs ⊚ 531-8475

4403 Vacant

4420 Office Building ROOMS 100 Vacant

100 Vacant
104 Safeway Kansas City Federal Credit Union 931-4164
106 Vacant
108 Five Star Temporaries emp contr-temporary help 931-9266
110 Vacant
130 Vacant
190 Schmidt Cornish & Smith C.P.A.

110 Vacant
130 Vacant
130 Vacant
130 Vacant
130 Schmidt Cornish & Smith C P A
's 753-6063
160 Tenney & Co real est 531-4800
180 Reza Mark E atty 531-1550
180 Commercial Systems &
Development Inc 931-3819
180 Purdy Harold E ofc investments
753-5252
180 Northland Industrial Supply
180 Chestnut Kelly lwyr 931-8711
180 Nichols Institute
180 Walker Gary Insurance Agency
561-2160
200 Vacant
215 Vacant

215 Vacant

240 Vacant 250 Hattaway & Associates graphic dsgnr 756-0480

270 System One Software comps 753-1316

280 Vacant
290 Folger Evans & Associates archts
& planners 756-2272
4425 Vacant

4434 Vacant 4435 Vacant 4437 Orten Kathleen 561-7497 4441 Vacant

4441 Vacant
4445 Vacant
446 Hamer Advertising Co Inc 561-0700
 Farm Best Co mfg calibers-farm
 spreaders 561-0700
4450 Vacant
 W 45TH ST INTERSECTS

155
4500 Plaza Pre School 531-6555
4501 Kraus Jim Real Estate Inc 756-2230
Vacant
4504 Madison Group The audio-visuals
production 531-1995
4505 Campbell Morgan Gibson
4506 Madison Group The (Stge Sp)
4505 Wickers Bar B Q Products 531-2520
4510 Sharon Marianne 753-6230
4515 Bunch & Skeens Law Firm 561-2720
4520 Bunker Hill Building 262-4022
ROOMS
Andco Architectural Signage
756-9650
14 Livers H P Associates Inc metal

Andreo Architectural Signage
756-9650

14 Livers H P Associates Inc metal
fabrication 756-0147

15 Gray Jim D & Co adv art &
graphics 531-3566

20 Mongaiti & Morgan Advertising
531-3531

100 Gilbert Charlotte Personnel emp
agcy 753-0022

100 Selden & Co 753-0022

105 Doshi Kant D & Co cpa 756-3020

102 Higdon & Hale Cpa 753-5220

103 Vacant

104 Miller Kelly M chiropractor
753-2378

104 K C Thermographic Assoc

104 K C Thermographic Assoc 753-2432

753-2432 200 Tuttle-Ayers-Woodward Co civil engineers 756-0444 333 Re-Max Central Real Estate 561-8666

561-8666
301 Koch Harold psycologist 931-1171
302 Duplex Products Inc sls of comp forms 931-5776
303 Plaza Counseling Group psychologists 531-2900
4521 Apartments
1 No Rature

1 No Return 2 Bradley Gary 931-7641 3 Bryan Charles 756-1008 4 No Return

4523 Apartments 1 Peters Douglas A 531-0817 2 Vacant

4544 Volson Patk ⊚
4543 Vacant
4545 No Return
W 46TH ST INTERSECTS
ZIP CODE 64112
4600 Plaza West Office Building
701 Kroh Brothers Residential Sales
Country Club Off 932-0600
1020 Kroh Brothers Real Estate
Investments 932-0600
1008 J B R Corp 932-0575
1000 Feinstein Herrick Attorneys At
Law attys 932-0555
4601 Camp Fire Inc 756-1950
4627 Bunker Hill Apartments
101★Stuart M L
102 Pettus Jerry D 753-6421
103★Gude E
104 Tyrrell 104 Tyrrell 105\*Mc Atee Pat 106\*Barzee Susan 561-7639 107\*Hanna G 108 Tate 201★Mc Farland Lawr D 202 Vacant 203 Blattwer Cecil D 204 Vacant
205 Lucero
206 Vacant
207\*Krueger Jerry 531-4943
208 Lemkee D J 931-7955
4631 Barada Apartments
101 Vacant
102\*Madril J L
103 Vacant
104 Edwards S 204 Vacant 104 Edwards S 105 Harris Mark J 106 Vacant 107 Vacant 108 Vacant 109 Vacant 109 Vacant 110 Stiefel Edith 531-8006 201 Vacant 202 Mc Keon 203 Vacant 204\*Katow M 756-0185 205 Guerra M 206\*Lassiter T G 207 Ricketts 208 Vacant 209★Miller Scott C 210 Vacant 4635 Bunker Hill Apartments 101 Vacant 102 Korb Tom 753-4356 103 Vacant 104 Smith Carol M 753-1509 104 Smith Carol M 105 Vacant 106 Vacant 107 Ireland 108 Vacant 109 Vacant 110 Vacant 201 Freeman Jos A 202 Lemmon R 2012 Lemmon R 2003 \*Busby Mary Ann 204 Swanson Ellen Mrs 561-2472 205 \*Wade Stacey 206 Vacant 207 \*Hulcomb M B 208 Kelly Patk W 931-2810

3 Schneidawind John A 531-0710 4527 Vacant 4529 Vacant 4531 Vacant 4535 Nugent Phillip Jr 531-3787 4539★Martin J C 4540 Plaza West Parking 4541★Olson Patk ⊚

169 ZIP CODE 64114 W 72D INTERSECTS 7200 Bundy Michl © 444-6192 7201 Heitman Larry S © 363-4486 7204+Hill Eliz © 333-3457 7201 Heitman Larry S ⊚ 363-4486
7204 ★Hill Eliz ⊚ 333-3457
7205 No Return
7208 Tanner Eric B ⊚ 444-5974
7209 Hoyt Burnedette A ⊚ 363-3181
7212 ★Otterstrom Mark J ⊚ 363-6583
7215 Gibbons Mary A ⊚ 444-6680
7216 ★Hoven Don 523-8021
7217 Mc Rae Steph J ⊚ 361-6338
7220 Gautier Joseph F ⊚ 523-0017
7221 O'Donnel Thos P ⊚ 33-7875
7224 Franklyn Earl K ⊚ 523-7446
7225 Pulliam Wm ⊚ 523-6037
7228 Willcox M Joan Mrs ⊚ 363-3698
7229 Coffey Eleanor Mrs ⊚ 363-3698
7229 Coffey Eleanor Mrs ⊚ 363-3698
7229 Coffey Eleanor Mrs ⊚ 363-3053
7236 No Return
7237 Kappel Geo J ⊚ 363-0094
7240 Dressler Earl B ⊚ 523-3488
7241 Crowe Larry K ⊚ 361-7019
7244 Postlewait Marjorie F Mrs ⊚
444-1993
7245 Clark Robt E ⊚ 363-6190

205

W 73D ST INTERSECTS
7300 Baber Duke J @ 444-9097
7303 Tate Piano Service tuners 333-9801
Tate Wm A Jr @ 333-9801
7309 Haywood Gretchen C I Mrs @ 363-4294

4913

Ĺ

### RENTAL COMPANY

902 E. 63rd ST.

TEL. 444-8956

VANS • BACKHOES

• PICK-UPS • BOBCATS

• PADS • LAWNMOWERS • DOLLIES • STAKE-BEDS

DUMP-TRUCKS



# PACON ST (NORTH KANSAS CITY) PROM 1200 LEVEE RD NORTH

ZIP CODE 64116
E 12TH AV INTERSECTS
1377 Owens-Corning Fiberglas Corp
(Supply Div) 842-6444
Owens-Corning Fiberglas Corp (Zone
Ofe) insulation, 842-1855
1211 Western Paper Co 221-2363
BEDFORD AV INTERSECTS
(NOT OPEN BET BEDFORD AV
ARMOUR RD)
Z 16TH AV INTERSECTS (NOT OPEN)
PASCO MIDTOWN FREEWAY
INTERSECT(NOT OPEN)
AVS)

AVS) ARMOUR RD INTERSECTS

2015 Brooks Nellie S ©
2016 Phelps Juanita
2017 Wood Lyle E
2017 W fthe Pherson Darrell
21ST AV INTERSECTS
22D AV INTERSECTS
23D AV INTERSECTS
(NOT OPEN BEY 24TH AV)
24TH AV INTERSECTS (NOT OPEN)
25TH AV INTERSECTS (NOT OPEN) BTH AV INTERSECTS (NOT OPEN)

# MADDI ST —FROM 8300 BLK WOODLAND AV EAST

ZIP CODE 64132

1806 Mc Murray Edw B © 333-2517

1806 Kent Gary 444-8595

1810 Worley Kath M © 363-0392

1812 Eisenhauer Mary Mrs © 523-0643

1821 Di Giovanna Frank A © 361-0006

1823 Vacant

1825 Moley Saml ©

1826 Bollinger Gary A roofing contr Bollinger Gary A roofing contr

301-9242 1830 Houk Irene F Mrs ⊚ 333-6718 1831 Winkinhoffer Geo W ⊚ 1833+Riley Jeffrey N ⊚ 333-4978 1834+Cates Martha M 363-5568 1835 Vacant

1839 Vacant
1843 Parscle Betty ◎
1844 Vacant
2000 Ramsey Walter H ◎ 333-0920
2001 Winterton Betty Y Mrs ◎ 363-7738
2003 Dennis Harley ◎
2004 Potter Kenneth C ◎ 333-4565
2005 Wiebold Paul W ◎ 444-0556
2007 Schulte Sylvaster F ◎ 322 1020

2004 Potter Kenneth C ⊚ 333-4565 2005 Wiebold Paul W ⊚ 444-0556 2007 Schulte Sylvester E ⊚ 363-1062 2008 Aldridge F Mrs 523-7506 2009 Phelps Roy L Jr ⊚ 444-2304 2020 Hodgins Kenneth A ⊚ 444-2139 2100 Walworth Burton V ⊚

2101 Vacant 2108\*Scott Wm © 363-5782 2121 Corder Nathan G © 333-9978 2125 Bledsoe Raymond E © 363-6126 2123 Veach Bessie L Mrs © 2129 Kastl Carol 363-1962

2130\*Powell Michl ⊚ 2132\*Claus John ⊚ 523:7904 2133\*Neff Arnold R ⊚ 444-8506 2134 Macklin Jim E ⊚ 444-7412

# MADISON AV —FROM 900 WOODSWETHER RD SOUTH

ZIP CODE 64105

ZIP CODE 64105
(BET W 47TH AND WARD PKWY
CHANGED TO ROANOKE PKWY)
479 Tamko Asphalt Prods Inc-Stge
507 Bayvet Corp main entrance
Rear Davis G E Co Inc The steel
fabricators 421.8190
515 American Felt Co 842-3388
520 Sandhaus Harold M Truck Line
842-7259 842-7259

842-7259
Martin Truck Line 842-7259
INTERCITY TRFWY INTERSECTS
ZIP CODE 64101
W 4TH ST VIADUCT INTERSECTS
W 8TH INTERSECTS
(NOT OPEN BET W 8TH AND
W 13TH)

W 13TH INTERSECTS 1303 Smith Mattie Mrs © 221-6846 1305 Fitzgerald Donna D © 221-2569 W 14TH INTERSECTS

W 14TH INTERSECTS
1400 Apartments
1538 Mc Ginnis Velma L 842-6523
1538½ Dunham Fred
1543 Smiglewski Leonard 842-4694
ZIP CODE 64108
1600 Hamilton Howard L ◎ 842-1118
1601 Carpenter Dolly L Mrs ◎ 421-7858
1604 Taylor Otis O ◎ 221-4079
1606 Katlin Julia Mrs ◎ 421-7439
1609 Katlin Wm 421-2968
1612 Vacant

1612 Vacant 1615 Richardson Robt E @ 471-1724

1616 Hayden Pauline ⊚ 842-9290 1617 Richardson Jessie Mrs ⊚ 471-4678 1620★Sierra Anthony ⊚ 1623★Sierra Lydia ⊚ 842-4315 1624 Mullens Lloyd L ⊚ 421-4152

1624 Mullens Lloyd L ⊚ 421-4152 1625★Randall James M 1626★Hardin James E 471-5933 1628 Vacant 1629 Vacant 1630★Atchley Jack ⊚ 1633 Williams Jearl D 1636 Paine Gilbert 842-4347 1637 Vacant 1639 Hickisch James ⊚ 221-2079

1639 Hickisch James © 221.20.1 1644 Vacant 1647\*Menz Joan Rear Rodriguez Andrew 471-4651 3★Sosa Paul 221-7942 1648 Garrison Ethel ⊚ 842-7159 1653 Jackson Turnie ⊚ 221-4168

1653 Jackson Turnie © 221-4108 1655 Vacant 1659 Vacant 1661 Walsh Verna M ⊚ 421-1159 1665 Hudson Frances Mrs ⊚ 471-7821 1668 Uhl Henry ⊚ 842-5388 1675 Nesbitt Doug And David Specialty

**Brokers** 

W 17TH ST INTERSECTS 1717 Johnson Geraldine J @ 421-7563 1721 Vacant

1723 Fields Jack ⊚ 421-3014 1725★Sears Clarence 1726 Vacant

1726 Vacant 1737 Lowrey Brenda © 471-1685 1739 Washington Susie M © 421-1789

1739 Washington Susie M ⊚ 421-1789
1741 Vacant
1744 Vacant
1750 Lee Willie M 421-0266
W 18TH ST INTERSECTS
1810 Switzer School Annex
1829 Switzer School Elem 421-8327
1810 Switzer-Follow Through Project
471-7469 471-7462

1840 Apartments 1 Houcks Elmer 842-7496

1 Houcks Elmer 842-7496

1842 Vacant

W 20TH ST INTERSECTS

WEST PENNWAY ST INTERSECTS

WEST PENNWAY ST INTERSECTS

2107 Garcia Norbert ⊚ 474-6861

2114 Reyes Thos F ⊚ 471-7422

2115 Pecina Antonio C ⊚ 474-8320

2117 Magana David ⊚ 221-2843

2118 Arzola Salvador ⊚

2119 Portillo Lydia 471-0747

★Daca John L ⊚ 471-3231

2120 Ramirez Jose ⊚ 221-2095

2121 Sanchez Ray ⊚

2122 Zamarripa Francisco ⊚ 221-8663

2123★Hernandez Fred ⊚

2125 Qauirri Rudy

2123\text{Hernandez Fred © 2125 Qauirri Rudy 2127 Garcia Carlotta H Mrs © 221-2307 2129 Rodriguez Arth G © 2131 Garcia Daniel A © 842-8756 2133 Morales John 471-5215 2134 Munez John 2135 Vacant

2134 Munez John
2135 Vacant
2136 Lozano Ceferino ⊚ 221-6639
2137 Rios Dolores B Mrs ⊚ 221-4464
2139 Guerra Bartola R Mrs ⊚
2141 Guerra Gilbert ⊚ 474-1515
2142 Guerra Store delicatessen 421-0158

2143 Vacant

W 22D ST TRFWY INTERSECTS
2305 Navarro H ⊚ 221-4837
2309 Rodriquez Cipriano ⊚ 221-0937
2310 Our Lady Of The Americas School
221-2539

2310 Our Lady Of The Americas School
221-2539

Sisters Of Saint Joseph & Sisters Of
Loretta 221-2563

2311 Kerns Robt © 221-0272

2315 Valdivia Virginia Mrs © 221-0021

2316 Hernandez Manuel P © 471-4495

2317 Lozano K 842-6974

2318 Vacant

2320 Salinas Charles

2321 No Return

2323 Pulido Jerry © 421-8056

2324 Munoz Carol 842-6517

2326 Sanchez John © 221-9873

2339 Body Shop 842-4074

2340 Diaz Henry roofing contractor ©
842-6048

842-6048 (NOT OPEN BET SOUTHWEST BLVD AND W 25TH)

W 25TH ST INTERSECTS 2519 Simon-Johnson Inc poultry supplies 471-1577 Henry Simon Inc 221-3793
2532 Skelly Oil Co (Parking Lot)
2534 Peerless Products Inc alum window
& doors 421-6690
2537 Pritchard Service genl contractors

221-1717 Vacant Sacred Heart Church 842-6146 No Return W 26TH ST INTERSECTS

washi interactions 2600 Lopez Lorenzo @ 931-5285 2601 Barr-Thorp Electric Co Inc 531-8840 2602 Magerl Joseph S @ 931-3912

2604 Quebas Belia 931-8745 2605 Barr-Thorp Elec unit 2606 Banes Howard G ⊚ 2608 Mendez Gonzalo R ⊚ 753-7643 2609 Melgoza Tomas ⊚ 931-9261 2610 Baughman Lois M Mrs 561-0168 2611 White Ernest F ⊚ 531-7444 2612 Mc Namara Danl F ⊚ 931-0942 2613 Jamison Ina H Mrs ⊚ 931-8956

2612 Mc Namara Danl F ⊚ 931-0942
2613 Jamison Ina H Mrs ⊚ 931-8956
2615 Vacant
2616 Vacant
2617 Clark Charles ⊚ 931-5278
2618 Alvarez Ascension ⊚ 561-5646
2620 Hernandez Louis
2621 Tinoco John ⊚ 561-5842
2621½ Pena Zaragoza ⊚
2622 Duran Thos 753-1413
2623 Diaz Raymond E ⊚ 561-4909
2624 Alvarez Pedro V ⊚ 561-6192
2625 Tilley Eug ⊚ 531-9072
2627 Orozco Ruben A ⊚ 561-7739

2627 Orozco Ruben A © 561-7739 2630 Reyes Ramon J © 531-0742 2631 Franco Albert Jr © 561-5047 2632 Vacant

2032 Vacant 2633 Lopez Herbert © 561-7231 2634 Reyes Francisca N Mrs © 531-7447 2636 Baum Marcel © 531-6351 2637 Lopez Ray © 531-0043 2638 Vacant

2639 Troncoso Seferino A © 561-9352 2640 Perez Herlinda O Mrs © 531-2619 2642 Gutierrez Salvador © 931-9759

2645 Vacant 2648 ★ Reyes Josefine ⊚ 531-7724 E 27TH ST INTERSECTS

2700 Kentch David 2706 Barrera John A ⊚ 931-0127

2706 Barrera John A ⊚ 931-0127
2708 Vacant
2712 Kentch Kenneth A ⊚ 931-0356
W 28TH ST INTERSECTS
2811 Barraza Roberto 756-2783
2817 Florez Isaac ⊚ 753-6809
2818 Rocha Venita Mrs ⊚ 931-3922
2819 Vacant
2825 Report Reumand ⊚ 551-3462

2019 Vacant
2825 Bernal Raymond ⊚ 561-2463
2827 Mc Caffrery F K ⊚ 561-3873
2829 Aguilar Guadalupe M ⊚
2831 ★Saias Jesus V ⊚ 2833 Vacant

2834 Waresback Charles W © 561-0842 Bsmt Aucutt Garland 2835 Vacant

2837 Sanchez Alfredo @ 2841 Gallegos Federico 2841½ Tegina 2844 Barrora Juan 561-3626 Barroza Robt 931-1318

2845 Zaragoza Rose Mrs © 2846 Reyes Danl 756-3243

2846 Reyes Dani 100-02-2 2847 Vacant W 29TH ST INTERSECTS 2910 Hernandez Rosa G Mrs © 753-8550 2912★Cooke Hennry 753-0588 2922 Johnson J C © W 30TH ST INTERSECTS (NOT OPEN) (NOT OPEN BET ½ BLK SOUTH OF W 20TH AND W

ZIP CODE 64111

W 36TH ST INTERSECTS
3600★Kates Robt ⑤
3601 Strong J M ⑥ 931-3038
Carson Jerry ⑥ 931-3038
3610 Egle Joe ⑥ 931-3674
3645 Buffington Guy F ⑨ 931-5620
3649 Macy Arth ⑥ 561-6791
3658 Kennard G Keith ⑥ 561-3665
Glenn Douglas W 561-3134
3659★Decedare Dahmen 756-0584
3660 Mc Reynolds Wm R ⑥ 561-9483
3661 Pratt Janis H ⑥ 531-1628
3663 Boyer Jack ⑥ 561-3384
3664 Flanigan Danl J ⑨ 931-0490
3668 Shaughnessy Patricia Mrs ⑥
931-3920
3669 Sheban Mary T ⑩ 531-8153

3668 Shaughnessy Patricia Mrs ⊚
931-3920
3669 Shehan Mary T ⊚ 531-8153
1st Fl Shuttee Irma Mrs ⊚ 753-8249
2d. Fl★Hardwick Jas
3675 Winston Felix B ⊚ 931-9323
3681 Goheen John R ⊚ 931-8963
W 37TH ST INTERSECTS
3700 Goodman Cary C ⊚ 531-5919
3701 Bowser John F ⊚ 561-3991
3707★Doyle Tom 561-5304
3711 Cameron Claire ⊚ 931-2073
3712 Kane John R Jr ⊚ 531-4970
3714 Beverage Nancy ⊚ 931-6867
3715 Bowers James C Jr ⊚ 561-1755
3719★Rogers Douglas 531-4318
3723 Ingles Lorena Real Estate 931-3616
↓ Ingles Lorena B Mrs ⊚ 931-3616
3726 Sanders Howard E ⊚ 931-6483
Speiser O 753-5676
3727 Sanders Frances R ⊚ 531-9062
3731 Antone Mildred M ⊚ 561-3383
W 38TH ST INTERSECTS

W 38TH ST INTERSECTS

W 40TH ST INTERSECTS W 40TH ST TER INTERSECTS (NOT OPEN BET ½ BLK SOUTH OF W 40TH STREET TER &

4307 Finley Jack & Associates Inc mfrs rep 561-6688 General Equipment Sales Inc (Br) mfrs reps 561-3120 Manning Thos J & Assoc mfrs agt indus refgr equip 561-1525 Midwest Mechanical Sales mfrs agt 931-5000

931-5000

Madison Avenue Distributing Inc food service equipment 561-3877

4308 Holle Kathy ⊚

4309 Santee W Milt Food Serv food consultant 753-3590

4311★Callahan P K 756-3041

4312 Harris Philip B 931-2548

4315 Lyndon Kathleen A ⊚ 531-0022

4318 Cross Dennis M 561-4946

4319a Yannes Jose H 931-6763

4319b★Veal M 753-3120

4319c Conde Ricardo 561-5249

4320 Alvarez Augustine ⊚

4321 Wilhelm Olive E ⊚ 931-0783

4322★Howieson A E 753-8059

4333 Hamilton Paul Company real estate 756-0266

Vacant

Vacant Hamilton Mortgage Corp 756-0266 Hamilton Bolte Insurance Agency Inc 756-1150

4334 Vacant 4343 Baker Neva M Mrs ⊚ 931-9577 4345 Vacant 4345½★Anderson Jean F 753-3046 W 44TH ST INTERSECTS

4400 Hancock John Mutual Life Insurance (Br) 753-7575 Vacant Profesco Corp financial planning

Profesco Corp financial planning 931-0775
4401 Henn Theresia Mrs ⊚ 531-8475
4403 Morgan Burl C ⊚ 931-4874
4407 Trejo Richd L 561-2129
4409★Hamer Doug
4411 Campbell Chas W ⊚ 561-9187
4413 Vacant
4415 Jones Ralph M ⊚ 561-9687

4420 Office Building ROOMS 100 No Return

100 No Keturn
104 Safeway Kansas City Federal
Credit Union 931-4164
106 Schwartz Herb & Associates ins
531-9335
108 G & W Properties Inc land co
531-3629
110 Fherla Robt A & A

110 Eberle Robt A & Associates

design consultant 931-2428
120 Vacant
130 Emrich Richd Advertising
531-7121

531-7121 140 Interstate Claims Service marketing consultant 531-6630 150 Vacant 170 Sapp Warren H lwyr 931-8711 170 Chestnut Kelly lwyr

Vacant

Commercial Systems & Development Inc 931-3819 Commercial Systems And Accounting Inc 561-6344

4 Hammett Richd L ins agt 753-3534 5 Purdy Harold E ofc 753-5252 6 Bauer Lynn W consultant 561-1633 7 Vacant

8 R-C Developement Co real est 931.7790 9 Ward Paul R Investment 10 Rixon-Sangamo Electric Co 531.4411

11 Business Opportunities Unlimited 756-0101 190 Shryock Realty Co 531-2054

190 Vacant

190 Vacant
200 Colhour Melvin D Insurance Agency 931-6400
206 Republic National Life Insurance Co 931-2012
210 Continuous Data Systems Ltd time sharing computers 931-1308
215 Wagner-Hohns-Inglis Inc constructions consultants 931-2240
225 Hickerson-Powell & Associates

225 Hickerson-Powell & Associates
Inc adv agey 753-1702

230 Vacant
240 Associated Commercial Analysts
Corporation real estate 561-3565
250 Vacant

250 Vacant
280 Kansas City Area Hospital Assn
531-5969
290 Folger Evans & Associates archts
& planners 756-2272
4421 Harrison Floyd E 931-3539
4425 Vacant
4427 Cates Sally @ 942-8309
4429 Vacant
4431 Martinez Adolphus M @ 931-4296

4434 Zahner Leo W ⊚ 753-4479 4435 Maglio Kathryn Mrs ⊚ 531-5907 4437 Vacant

4441 Nolte & Fasnacht eng consultants
531-6915 4445 Vacant

4446 Hamer Advertising Co Inc 561-0700 Scott Controls Inc engs 531-7474



# ERSTATE **BUREAU**, Z (816) 241-4457



# Who Sells

ls Answered by the Classified Business Lists in this Directory

# FARMS • RANCHES • ACREAGE BUSINESSES • TOWN and COUNTRY HOMES

### National Headquarters

612-RP West 47th - Kansas City, Mo. 64112 Phone: 816--753-4212

Over 550 Sales Offices in 40 States

407

YDIA AV—Contd

A\*Peterson Anton E 942-5608

B Perusse Virginia D Mrs 942-5097
C\*Hopkins Thos
D\*Armstrong Daniel E 942-3576

\$6 Mews Apartments
A\*Justice Gladys 942-9566

B Reardon Sharon 942-6044
C Kuhn Gary 942-7398
D Frerichs James H 942-4463

\$40 Mews Apartments
A Hughes A Hughes B Moser A fugites
B Moser
C Foley Walter M 942-6082
D Mitchell Lavene P Mrs 942-2177
44 Mews Apartments
A Ferritor C Ann Mrs 942-0848
B Pickett David 942-3046
C Nettles A 942-9096
D Sodomka Marianne 942-1455
TREET CONTINUED
700 Wietharn Wm S @ 942-2688
701 Crotty Edw R Jr lwyr @ 942-5560
WINSLOW PL INTERSECTS
97TH TER INTERSECTS
97TH TER INTERSECTS 701 Crotty Edw R Jr | wyr | © 942-5560

WINSLOW PL INTERSECTS

706 Kolar E A © 942-1569

712 Pascolini Asterio © 942-3419

713 Piggott Leo L © 942-2372

717 Searls Karl © 942-6016

718 Dyche Geo A © 942-0012

728 Smith L Bradley © 942-2461

730 Warinner Robt L © 942-2564

730 Warinner Robt L © 942-5646

731 Mullane Thos J © 942-7451

732 George Whitaker John H © 942-5618

733 E 98TH TER INTERSECTS

734 Winslow PL INTERSECTS

735 WINSLOW PL INTERSECTS

736 Honderson Floyd E © 942-2172

736 Honderson Floyd E © 942-2172

737 Henderson Floyd E © 942-2172

738 Henderson Floyd E © 942-2172

739 Henderson Floyd E © 942-2172

730 Honderson Floyd E © 942-2172

735 Honderson Floyd E © 942-2172

736 Hoobery Joel J © 942-2012

737 E 99TH ST INTERSECTS

738 Honderson Floyd E © 942-2172

739 Honderson Floyd E © 942-2172

730 Honderson Floyd E © 942-2172

731 Hansen Joseph H © 942-8233

731 Mahoney Jerome T © 942-5109

732 Houston Richd E 942-0761

733 Loborn Kenneth O © 942-0903

732 Oborn Kenneth O © 942-0903

732 Oborn Kenneth O © 942-0903

732 Oborn Kenneth O © 942-5743

732 Oborn Kenneth O © 942-5138

733 Nood Statham Terrell S © 942-5138

734 Glynn James T © 942-5138

735 Russell Willis C © 942-5743

736 Oborn Kenneth O © 942-5151

736 Blyeu Warren H © 942-5209

737 Willie Earl W © 942-1988

738 E 100TH ST TER INTERSECTS

739 Old Forsaker V M © 942-1988

740 E 100TH ST TER INTERSECTS

750 Old Forsaker V M © 942-2929

750 Willie Earl W © 942-2929

284
0900 Young John M ⊚ 942-0666
0901 Brandt Wm B ⊚ 942-1713
0905 Cooksey Willard R ⊚ 942-1401
0906\*Mc Collum Ernest ⊚ 942-9277
0911 Thro Rita J Mrs ⊚ 942-9277
0912 Klimt Geo F ⊚ 942-9291
Klimt Geo & Associates mfrs agt
(album covers) 942-9292
0917 Matson Bobbie L Mrs ⊚ 942-1306
0918 Thomas Oscar W Jr ⊚ 942-1306
0923 Paul Geo E ⊚ 942-5647
0924 Moffett Lida L ⊚ 942-8547
0929 No Return
0930 Casisky Donald R ⊚ 942-1515
0935 Franklin Kenneth D ⊚ 942-0158
0936 Clatworthy J Edwin Jr ⊚ 942-9723
0941 Miller Cantor M ⊚ 942-5230
0942 Schattuck Eliz Mrs ⊚ 942-0397
0947 Boosman D A ⊚ 942-3991
0948 Melson Robt E ⊚ 942-6488
0953 Bliven Mary K ⊚ 942-9179
1801\*Hardy Donald J ⊚ 942-6845
CITY LIMITS

# YDIA AV N —FROM 36TH N BEY 38TH N

ZIP CODE 64116
615\*\*Woods Virginia
635 Kilgore Claude F @ 452-5322
643 Vacant
636 Vacant
703 Ballieu James E @ 452-6202
717 Long Richd S @ 452-2544
723\*\*Fuller Donald E 455-3372
731 Slates Robt L @
NE 38TH INTERSECTS

ZIP CODE 64118

5219★Harper David C 454-2505
5220 Brockman Ronald E ⊚
5225 Galligan Michl ⊚ 453-1587
5226 Robison Layton E ⊚ 455-1135
5231 Burkhead Kenneth E ⊚ 452-2366
5232 Willoughby Howard W ⊚ 452-9503
5237 Closterman Royce D ⊚ 453-2318
5238 Libra Everett T ⊚ 453-5791
5243 Vaughan Wm C Rev ⊚ 453-5670
5244 Grindel John R ⊚ 453-4514
5249 Weir Robt D ⊚ 453-4921
5250 Meador Randy E ⊚ 455-1983
5300 Shipman James F ⊚
5301 Poole John A ⊚ 454-662
5307★Bridges J ⊙ 454-6715
5308 Newland Matthew M ⊚ 452-2961
5313★Terzis Vincent G ⊚ 455-3209
5314 Frey Robt A ⊚ 454-9025
5319 Mathews Bruce ⊚ 455-2107
5320 Smith Harold A ⊚ 452-6088
5325 Colburn Clair B ⊚ 452-0572
5326 Blanchard Lilly B ⊚ 453-6739
5332 Mac Murchy Le Roy Jr ⊚ 452-5377
5338 Vacant
5344★Fairchild Kenneth F ⊚
5400★Phair Douglas O ⊚
5406 Middleton Jerome W ⊚ 452-6745
5412 Whitaker Wm V ⊗ 454-6848
5415 Tournoy Louis H ⊚ 453-1269
5418 Farley Kathleen M Mrs ⊚ 452-4885
5421 Ayres Wm S 454-4893
5424 Avis Milton F ⊚ 452-5544
5427★Irving Jerome G ⊚ 453-0769
5430 No Return
5433 Wright Albert E ⊚ 452-3597
5436 Erickson Charles A ⊚ 454-0680
5501 Palermo Carl ⊚ 452-5226
5513 Long Edwin ⊚ 452-2677
5517 Braden Hugh L ⊚ 452-6302
5525 Boller Robt R ⊚ 452-7543

LYDIA AV N (GLADSTONE)—FROM

### 336 LYDIA AV N (GLADSTONE)—FROM E 76TH NORTH NORTH 1 EAST OF N TROOST

**ZIP CODE 64118** 

ZIP CODE 64118 E 76TH ST TER N INTERSECTS
7515 Lytle James C ◎ 436-2669
7516 Riley Philip L ◎ 436-3094
7517 Sutton Paul P ◎ 436-4298
7518 Byrd James E ◎ 436-4219
7519 Ladd Glen
7520 Coole James C ◎ 436-3952
7521 Maucelli Marion J ◎ 436-4259
7522 Worden Roger A 436-4407
7523 Harper Charles E ◎ 436-2664
7524 Bosworth Jesse J ◎ 436-2174
7525 Marshall John E ◎ 436-5342
7526 Vacant
7527 Frazier Paul R ◎ 436-3375
7528 Vacant
7529 Damon Donald D ◎ 436-6857
7603 Payne Charles L ◎ 436-6087

7529 Damon Donald D ⊚ 436-6857
7603 Payne Charles L ⊚ 436-6087
7612\*Murphy Gail ⊚ 436-5064
7700 Grimes Lloyd W ⊚ 436-4460
7701 Blodget Paul E Jr ⊚ 436-6756
7706 Cataland Joe
7707 Roberson Bruce D ⊚ 436-2371
7714 Parks Lowell 436-4705
7715 Shaw Edw F ⊚ 436-4476
7801 Young Charles T ⊚ 436-1340

# LYDIA CIRCLE N (GLADSTONE) FROM N LYDIA AV NORTHEAST

ZIP CODE 64118
7800 Millner Jon M © 436-7243
7801 Strong Howard L © 436-0710
7802 Jensen C A © 436-4229
7804 Young Roy T © 436-9332
7805\*Barletta R 436-0186

### LYNN AV —FROM 2817 VINE SOUTHEAST

ZIP CODE 64109 E 29TH INTERSECTS HIGHLAND AV INTERSECTS 2910 Gant Maggie Mrs © 861-4123 2912 Vacant 2914 King Joseph W © 921-4953 WOODLAND AV INTERSECTS

# LYON AV —FROM 327 N DENVER AV EAST

ZIP CODE 64123
5208 Schlaffer Isabell M Mrs © 241-4721
5209 Ebenhack Leonard C © 241-7562
5210 Anthony Richd J ©
5211 Waite Gary ©
5212 \*Elledge Robt
5215 Fanning Arth © 241-1674
5217 Ortego John D © 241-2579
5219 Welch D Irene Mrs © 231-7324
5220 Miller C O ©
5221 Morreale Lucy Mrs © ZIP CODE 64123

5223 Wise Forrest W ⊚ 483-0681
5224 Belch Ada E Mrs ⊚ 241-2125
5228 Williamson Toni Mrs ⊚ 241-8798
1 Hemmer Robt N
2 Sandstrom John C
5231 Belingloph Frank ⊚ 231-2448
5232\*Mitchell Linda 231-0826
5240 Stark John C ⊚ 241-1989
5242 Bonavia Carrie M ⊚ 483-0049
5243 Pointer Mary E Mrs ⊚ 241-1786
5244 Simmons Terry L ⊚ 231-469
5245 Rellihan Michl I ⊚ 231-3724
5246 Moore Lois C Mrs ⊚ 231-2208
5247 Mitchell Daisy P Mrs ⊚ 241-1990
N HARDESTY AV INTERSECTS

# MACE RD NW —FROM STATE HWY 9 NORTH & SOUTH

9 NORTH & SOUTH

ZIP CODE 64152
NW 68TH ST INTERSECTS
6818 Morrison Danl J 741-7481
6988 Houston Morris E ⊚ 741-4997
N BROMSTOM RD INTERSECTS
7000 Mc Gilton Victoria Mrs ⊚ 741-4545
7060 Riddle Lyle ⊚ 741-1346
Archers H C Mrs 741-3879
7110 Basham Allie ⊚ 741-1597
7114 Johnson Orvel C ⊚ 741-3502
7130★Hady Ted E ⊚ 741-9126
7138★Karnes Ken K ⊚ 741-0710
7216 Fuqua Robt J ⊚ 741-8136
7232 Kelly David L ⊚ 741-3182
7248★Wagner Herman
NW 73D ST INTERSECTS
7414★Kilpatrick Scott ⊚ 741-5821
7424 Housh Raymond V 741-0360
7712 Brink E Frank 741-1595
7742★Hetzel Wayne ⊚ 741-7916
7915 Witt Gary A ⊚ 741-1113
8100 Megown Larry W ⊚ 741-5538

# MACON ST (NORTH KANSAS CITY) FROM 1200 14TH AV NORTH

ZIP CODE 64116
1207 Owens-Corning Fiberglas (Sup Div)
insulation 842-1855
1211 Allied Egry Business Systems scm
whse 842-7149
BNRY INTERSECTS
15TH AV ENDS
1501 Abex Corp r r products whse
471-5161
(NOT OPEN BET 15TH AND 19TH
AVS) AVS)
16TH AV INTERSECTS (NOT OPEN) 17TH AV INTERSECTS (NOT OPEN) 18TH AV INTERSECTS (NOT OPEN) 19TH AV INTERSECTS (NOT OPEN) ARMOUR RD INTERSECTS

2015 Brooks Nellie S © 221-9761
2016 Dietrich Myra B Mrs © 842-4976

\*Mc Intire D M 474-6961
2017\*Jones Era
2017\*Jones Era
2017\*Z\*Ritter Robt II 221-3047
21ST AV INTERSECTS
22D AV INTERSECTS
23D AV INTERSECTS
(NOT OPEN BEY 24TH AV)
24TH AV INTERSECTS (NOT OPEN)
25TH AV INTERSECTS (NOT OPEN)
27TH AV INTERSECTS (NOT OPEN)
27TH AV INTERSECTS (NOT OPEN)
27TH AV INTERSECTS (NOT OPEN) 28TH AV INTERSECTS (NOT OPEN)

# MADDI ST —FROM 8300 BLK WOODLAND AV EAST

ZIP CODE 64132
1805 Mc Murray Edw B ⊚ 333-2517
1808 Worley Kath ⊚
1810 Moore Everett ⊚
1812 Eisenhauer Mary Mrs ⊚ 523-0643
1821 ★ Di Giovanna Frank A ⊚ 361-0006
1825 Moley Saml ⊚
1826 ★ Bollinger Gary A 361-9242
1830 Houk Clarence W ⊚ 333-6718
1831 Winkinhoffer Geo W ⊚
1833 Vasholz Mollie A Mrs ⊚ 523-0542
1834 ★ Roach Bertha 363-5568
1835 Rawson Florence B 361-6531
1843 Vacant 1835 Rawson Florence B 361-6531
1843 Vacant
1844 Moulder B I ⊚ 363-2607
2000 Ramsey Walter H ⊚ 333-0920
2001 Winterton Betty Y Mrs ⊚ 363-7738
2003 Aldridge Malissa Mrs ⊚ 523-7506
2004 Potter Kenneth C ⊚ 333-4565
2005 Wiebold Paul W ⊚ 444-0556
2007 Schulte Sylvester E ⊚ 363-1062
2008 Vacant
2009 Phale Pay L L © 444-2304 2008 Vacant
2009 Phelps Roy L Jr ⊚ 444-2304
2016 Vacant
2020 Hodgins Kenneth A 444-2139
2100 Walworth Burton V ⊚
2101 ★Bearce Phyllis M 333-9123
2108 Hodgins Don E ⊚
2121 Corder Nathan G ⊚ 333-978
2125 Bledsoe Raymond E ⊚ 363-6126
2128 Veach Bessie L Mrs ⊚ 444-3855
2129 Eckstein John M ⊚ 333-3520

2130 Quillin Bob C @ 444-9909 2132 Brummel N J @ 333-6904 2133 Rhodes Steve E @ 444-8074 2134 Macklin Jim E @ 361-9575

### MADISON AV —FROM 900 WOODSWETHER RD SOUTH

ZIP CODE 64105 (BET W 47TH AND WARD PKWY CHANGED TO ROANOKE PKWY) CHANGED TO ROANOKE PKWY)
479 Vacant
515 American Felt Co whol 842-3388
Rear Davis Co Inc The steel fabricators
421-8190
520 Sandhaus Harold M Truck Line
842-7259
ZIP CODE 64101
W 6TH STREET TRFWY INTERSECTS
W 8TH INTERSECTS
(NOT OPEN BET W 8TH AND
W 13TH)

95 W 13TH INTERSECTS 1303 Smith Geo M ⊚ 221-6846 1305 Fitzgerald Lawrence J ⊚ 221-2569 W 14TH INTERSECTS W 14TH INTERSECTS
1400 Apartments
1538 Mc Ginnis Velma L 842-6523
1538 ½+Gurman Fred
1539 Castillo Ignacio ⊚ 474-5237
1541 Villanueva Genaro I furn repairer ⊚
474-4637
1543 Vacant
ZIP CODE 64108
1600 Hamilton Howard L ⊚ 842-1118
1601 Carpenter Dolly L Mrs ⊚ 421-7858
1604 Taylor Otis O ⊚ 221-4079
1606 Katlin Julia Mrs ⊚ 421-7439
1609 Vacant
1611 Ducey Lon Mrs ⊚ 221-3361

1609 Vacant
1611 Ducey Lon Mrs © 221-3361
1612 Vacant
1615★Ghan Dello P
1616 Hayden Pauline © 842-9290
1617 Richardson Jessie Mrs 471-4678
1620 Bradley David F © 842-0631
1623 Rivera Enrique Y ©
1624 Mullens Lloyd L © 421-4152
1625 Vacant
1626★Hardin Stella V Mrs
1628★Vacant

1629 ★ Dobbins Beulah 1630 Spencer Virginia Mrs ⊚ 1633 No Return 1636 Paine Gilbert © 842-4347 1637 Vacant

1637 Vacant
Miller M L
1639 Bryan Walter E
1644 Sullins Rex
1647 Mendoza Loretta

1647 Mendoza Loretta
Rear Vacant
1648 Garrison Ethel ⊚ 842-7159
1653 Jackson Turney 221-4168
1654 Jackson Carl W
1659 Hansell Richd
1661 Walsh Thos P ⊚ 421-1159
1662★Morgan Claudine Mrs
1665 Hudson Frances Mrs ⊚ 471-7821
1668 Uhl Henry ⊚ 842-1452
1675 Kansas City Plating Co (Unit Ofc)
471-2934

W 17TH ST INTERSECTS
1717 Womack Goree E Mrs ⊚ 421-7563
1721★Sears Clarence 474-4667
1723 Fields Jack ⊚ 421-3014
1725 Johnson Larry
1726 Vacant
1733 Mc Nealy Isaac ⊚ 421-2992
1735★Shuriock Mary 221-2719
1736 Vacant
1737★Lowrey Brenda 471-1685
1739 Washington Geo ⊚ 421-1789
1741 Vacant
1743 Vacant
1743 Vacant
1744 Smith Rosie L Mrs ⊚ 421-0884
1747 Vacant
1750 Lee Willie M 421-0266 1747 Vacant
1750 Lee Willie M 421-0266
W 18TH ST INTERSECTS
1810 Switzer School Annex
Switzer-West Junior Health Center
421-7722 1829 Switzer School Elem 421-8327 Switzer-Follow Through Project 421-8327

1840 Apartments 1 Vacant

1 Vacant

1 Vacant

1 Vacant

1 Vacant

W 20TH ST INTERSECTS

WEST PENNWAY ST INTERSECTS

W 21ST ST INTERSECTS

2107 Garcia Norbert © 474-6861

2114 Reyes Thos F © 471-7422

2115 Pecina Antonio V © 474-8320

2117 Magana David 221-2843

2118 Arzola Salvador © 842-4435

2119 No Return

2120\*Ramirez Joseph © 221-2095

2121 Sanchez Ray © HA1-1479

2122 Zamarripa Francisco © 221-8663

2123 Herandez Fred ©

2125 Aquirri Rudy 471-4648

Columbia, , Plaza, Blue bia, Missouri, Ridge, Tulsa and Oklahoma Corinth City

.1977\_

97

Metcalf

South,

Downtown,

# Who's Whoand Where?

Such questions can only be answered by the Directory and that is where people look when they want to buy.

> Are you properly displayed therein to get the business?



PROFESSIONAL CLEANING SERVICES

HOMES - COMMERCIAL - DISASTER RESTORATION CARPETS - FURNITURE - DRAPERIES

TEL. 931-2506 OR 931-2151

Eduard

Creators

of Fine

Residential

and

Business

Interiors

4646 Belleview Kansas City. Mo. 64112

816 531-9200

VINCENT !

OFLAHERTY

Sales

Management

Rentals

Loans

General

Insurance

**Appraisals** 

561-5300

MACON ST (NKC)-Contd Bsmt Vacant
2017 Darnell Thelma F @ 221-1879 2017 Darnell Thelma F @ 221-1879
2017½ Vacant
21ST AV INTERSECTS
22D AV INTERSECTS
23D AV INTERSECTS
(NOT OPEN BEY 24TH AV)
24TH AV INTERSECTS (NOT OPEN)
26TH AV INTERSECTS (NOT OPEN)
27TH AV INTERSECTS (NOT OPEN)
28TH AV INTERSECTS (NOT OPEN)

MADDI ST -FROM 8300 BLK WOODLAND AV EAST

ZIP CODE 64132 1805 Mc Murray Edw B ⊚ 333-2517 1808 Worley Kathryn ⊚ 361-0798 1810 Moore Everett ⊚ 1812 Eisenhauer Fred J ⊚ 523-0643 1821 Di Giovanna Frank A © 361-0006 1825 Moley Saml ⊚ 1826 ★Morrow Dorothy G Mrs 523-5598 1830 Houk Clarence W ⊚ 333-6718 1831 Winkinhofer George W ⊚ 1831 Vasholz Frank J ⊚ 523-0542 1834 Schreiner Betty L 333-5737 1835 Darr Floyd E 361-1509 1843 No Return 1844 Holmes Melvin L © 363-2607 2000 Ramsey Walter H © 333-0920 2000 Ramsey Walter H @ 333-0920 2001 Winterton Betty Y Mrs @ 363-7 2003 Aldridge Malissa @ 523-7506 2004 Potter Kenneth C @ 333-4565 2005 Wiebold Paul W @ 444-0556 2007 Schulte Sylvester E @ 363-1062 2008 Knox Chester R 523-3916 2009 Phelps Roy L Jr © 444-2304 2016 Vacant 2020 Hodgins Robert K © 333-2247 2020 Hodgins Robert K ⊚ 333-2247
2100 Walworth Burton V ⊚
2101 Burton Lewis W
2108 ★ Hodgins Don E
2121 Corder Nathan G ⊚ 333-9978
2125 Burch Morris J ⊚ 444-1645
2128 Veach Bessie L Mrs ⊚ 444-3855
2129 Eckstein John M ⊚ 333-3520
2130 Quillin Robert C ⊚ 444-9909
2132 Brummel Nicholas J ⊚ 333-6904
2133 ★ Rhodes Steve E ⊚ 444-8074
2134 Macklin Jim E ⊚ 361-9575

MADISON AV —FROM 900 WOODSWETHER RD SOUTH

ZIP CODE 64105
(BET W 47TH AND WARD PKWY CHANGED TO ROANOKE PKWY)
479 Vacant
515 Davis Co Inc The steel fabricators 421-8190 421-8190 520 Saint Louis Kansas City Express Inc 842-5000 ZIP CODE 64101 W 6TH STREET TRFWY INTERSECTS
W 8TH INTERSECTS
(NOT OPEN BET W 8TH AND

W 13TH INTERSECTS 1303 Smith Geo M ⊚ 221-6846 1305 Fitzgerald Lawrence J ⊚ 221-2569 1306 Watkins Ernest J Vacant 1309 ★ Weaver Charles 221-6069 1309 ★ Weaver Charles 221-606:
1314 ★ Castle Virgil
1315 Summit Hill Apartments
Bsmt Vacant
1 Vacant
2 Vacant
3 Vacant
4 Vacant
5 Vacant
6 Vacant
7 Vacant
8 Vacant
8 Vacant

8 Vacant 9 Vacant 10 Vacant 11 Vacant

12 Vacant

1316 Vacant
W 14TH INTERSECTS
1400 Apartments
1438 \* Mc Ginnis Velma L 842-6523 1438 1/2 Vacant

1439 ★ Castillo Ignacio © 474-5237 1440 Vacant 1441 ★Villanueva Genaro I furn repairer ⊚ 474-4637 1442 Vacant

1443 Vacant

1443 Vacant 1443 Vacant 1445 Vacant 1445 Vacant 1447 No Return ZIP CODE 64108

21F CODE 64108
1600 Hamilton Howard L ⊚ 842-1118
1601 ★Carpenter Dolly L Mrs ⊚ 421-7858
1604 ★Wright Kathy
1606 Katlin Julia Mrs ⊚ 421-7439
1609 Vacant

1611 ★ Ducey Lon Mrs 221-3361 1612 Vacant 1613 ★ Miller Anne 221-1380 1614 Vacant 1014 Vacant
1615 Rose David ⊚ 474-4736
1616★Hayden Pauline ⊚ 842-9290
1617★Richardson Jessie Mrs 471-4678
1620 Bradley Anna Mrs ⊚ 842-0631
Lambley Monday
1623 Vacant 1624 Wallens Lloyd L © 421-4152 1625 Vacant 1626 Garcia Marsha Mrs 1628 Vacant 1628 Vacant
1629 Hickisch James

★ Krantz Carl
1630 Spencer Virginia Mrs ⊚
1633 ★ Larimore Jerry 842-7868
1636 Paine Gilbert 842-4347
1637 Hardin James E ⊚ 471-59
1639 Bryan Walter E
1644 ★ Sullins Rex
1647 Vacant

2d Conney John M 474-8166 2d Conney John M 474-8166 Rear Vacant 1648 Garrison Ethel ⊚ 842-7159 1650 ★ Miller Mary Mrs 842-4513 1653 ★ Brady T 474-5258 1654 ★ Giddons Marie Mrs 1656 Vacant 1658 Mahurin Wm G 842-3986 1659 Portillo Valente 221-2433

1659 Portillo Valente ∠21-2400 1660 Vacant 1661 Walsh Thos P ⊚ 421-1159 1662 ★ Moody Marlin 1665 Hudson Frances Mrs ⊚ 471-7821 1668 Uhl Henry ⊚ 842-1452

W 17TH ST INTERSECTS 1717 Womack Goree E Mrs © 421-7563 1721 Fields Berdia Mrs 471-2563 1723 Fields Jack 421-3014 1725 Jones Clarence Rear Vacant

1726 Hargreaves Bobbie Mrs 1733 Mc Nealy Isaac © 421-2992 1735 Scurlock Paul J 421-7954 1736 Vacant 1737 Vacant

1737 Vacant
1739 Washington Geo ⊚ 421-1789
1741 Lee Willie M 421-0266
1743★Harrell Alice Mrs 474-9860
1744 Smith Rosie L Mrs ⊚ 421-08
1747 Robin Robt ⊚ 421-8127
1748★Smith Job 474-9866
1748½ Vacant

1750 Morgan Mannie © 842-5358
 W 18TH ST INTERSECTS
 1810 Switzer School Annex
 Switzer-West Junior Health Center

421-3748

421-3/48 1829 Switzer School Elem 421-5442 Siwtzer-Follow Through Project 421-4620 Cortez Valentine

2 Ryan Loye

3 Vacant
4 Vacant
5 Vacant
6 Vacant
7 Vacant
8 Vacant
9 Vacant
10 Haucks Elmer

11 Hanann Gerald 1842 Vacant

W 20TH ST INTERSECTS
WEST PENNWAY ST INTERSECTS
W 21ST ST INTERSECTS

W 21ST ST INTERSECTS
2104 Mendoza Steven HA1-0612
2107 Garcia Norbert 474-6861
2108 Vacant
2114 Reyes Thos F ⊚ 471-7422
2115 Pecina Tony O ⊚
2117 ★ Magana David
2118 Arzola Salvador ⊚ 842-4435
2119 Macias Michl J ⊚ 221-3249
2120 Ramirez Jose C ⊚ 221-0095
2121 Sanchez Ray HA1-1479

2120 Ramirez Jose C © 221-0095
2121 Sanchez Ray HA1-1479
2122 Zamarripa Francisco © 221-8663
2123 Herandez Fred ©
2125 Aquirri Rudy
2127 Garcia Carlotta H Mrs © 221-2307
Escareno Cynthia Mrs
2129 Estrada Maria Mrs ©
Rodriguez Arth G
2131 Garcia Daniel A ⊚ 842-8756
2133 Ruiz Mary Evans Mrs piano tchr ⊚
471-0893

2133 Ruiz Mary Evans Mrs piano tch
471-0893
2134 Morales John ©
2135 Rivers Joseph A
2136 Lozano Ceferino © 221-6639
2137 Rios Dolores B Mrs © 221-4464
2139 Guerra Bartola R Mrs ©
2141 Guerra Gilbert © 471-7079
2142 Guerra Store
2143 Vacant
W 22D ST TRFWY INTERSECTS
2305 Aguirre Herman © 221-0814

w 22D 31 IRFWT INTERSECTS 2305 Aguirre Herman © 221-9814 2309 Rodriguez Cipriano © 221-0937 2310 Our Lady Of The Americas School 221-2539

Sisters Of Saint Joseph & Sisters Of Loretta 421-3719

Loretta 421-3719
2311 Pappamanolopoolas Margt Mrs ©
421-2859
2313 Vacant
2315 Valdivia Virginia Mrs 221-0021
2316 Hernandez Manuel P © GR1-4495

2317 Vacant 2317 Vacant 2318 Twyman Jennie G Mrs ⊚ 421-5326 2320 ★Salinas Charles

2321 Arzola Hermelinda H Mrs © 221-3108

2323 Pulido Jerry © 421-1485 2324 Juarez Jesse 2326 Sanchez John © 221-9873

2339 Rightway Service General Garage 421-5851 2340 Diaz Henry © 842-6048 (NOT OPEN BET SOUTHWEST BLVD AND W 25TH)

W 25TH ST INTERSECTS 2519 Johnson Gordon Industries Inc

Johnson Gordon Industries Inc poultry supplies 471-1577
2532 Skelly Oil Co (Parking Lot)
2534 Peerless Products Inc alum window & doors 923-1350
Skelly Oil Co whse 471-5215
2537 Mid-West Contractor publication 842-2902

842-2902

Mid-West Records Inc publs 842-2902

842-2902
Peters Reports publications 842-2902
2540 Sacred Heart Church 842-6146
Elmer James L Rev
W 26TH ST INTERSECTS
2600 ★Lopez Lorenzo 931-5285
2601 Barr-Thorp Electric Co Inc 531-8840
2602 Magerl Joseph S ⊚ 931-3912
2604 Vacant

2604 Vacant

2604 Vacant
2605 Barr-Thorp Elec unit
2606 Banes Howard G ⊚
2608 Mendez Gonzalo R ⊚ 753.7643
2609 Lopez J ⊚
2610 ★ Baughman Lois M Mrs
2611 White Ernest F ⊚ 531.7444
2612 Mc Namara Danl F ⊚ 931.0942
2613 Jamison Ina H Mrs ⊚ 931.8956
2614 Vacant
2615 Vacant

2614 Vacant
2615 Vacant
2616 White Wm F ⊚ 561-1451
2617 Clark Charles R ⊚ 931-5278
2618 Alvarez Bonifacio ⊚ 561-5646
2620 Hernandez Louis
2621 Tinoco John ⊚ 561-5842
2621½ Morales Christopher ⊚ 561-9533
2622 Guzman Josephine Mrs ⊚ 931-1416
2623 Diaz Raymond E ⊚ 561-4909
Garcia Benj M ⊚ 531-3304
2624 Alvarez Pedro V ⊚ 561-6192
2625 No Return
Rear★Scanlon John R 561-4226
2627 Brozco Ruban A ⊚ 561-7739
2630 Reyes Ramon J ⊚ 531-0742
2631★Franco Albert Jr ⊚ 561-5047
2632 Hernandez Pedro M
2633 Lopez Herbert ⊚ 561-9639
2634★Francisca N Mrs ⊚ 531-7447
2636 Baum Aug A ⊚ 531-6351
2637 Lopez Ray ⊚ 531-0043
2638 Vacant
2639 Troncoso Seferino A ⊚ 561-9352
2640 Perez Herlinda O Mrs ⊚ 531-3980
2642 Gutierrez Mary Ann ⊚ 931-9759
2645 Barsto Distributing Co auto radio distr 531-9556
2648 Vargas Margarito ⊚ 753-7980

2645 Barsto Distributing Co auto radio distr 531.9556
2648 Vargas Margarito ⊚ 753.7980
E 27TH ST INTERSECTS
2700 Ade Lucille M Mrs ⊚ 531.2885
2706 Barrera John A ⊚ 931.0127
2708 Amador Richd 531.7737
2710 Rodriguez Raymond G ⊚ 753.2654
2712 Kentch Kenneth A ⊚ 931.0356
W 28TH ST INTERSECTS

2811 Vacant

2813 Vacant

2817 Florez Isaac © 753-6809 2818 Rocha Venita Mrs © 931-3922 2821 Lienhard John B © 753-2958 2822 Vacant

2822 Vacant
2825 Bernal Raymond ⊚ 561-2463
2829 Aguilar Guadalupe M ⊚
2831 Salas Jesus P ⊚ 753-2559
2833 Wiley Leroy 531-0262
2834 Waresback Charles W ⊚ 561-0842

2834 Waresback Charles W © 561-Bsmt Aucutt Garland 2835 Hernandez Cruz 531-6453 2837 Garcia Manuel L © 931-4598 2841 Gonzales Claudio C 561-2668 2841½ Vacant 2844 Vacant

2845 Zaragoza Rose Mrs © 753-6927 2846 Morales Augustine © 561-2265 2847 \* Gonzales Alf 931-1078 W 29TH ST INTERSECTS

ZIP CODE 64111

W 29TH ST INTERSECTS
2910 Hernandez Rosa G Mrs ©
2912 Worrell Dale F 756-0869
2922 Johnson J C ©
W 30TH ST INTERSECTS (NOT OPEN)
(NOT OPEN BET ½ BLK SOUTH OF
W 20TH AND W

W 36TH ST INTERSECTS
3600 Hughes Roxa F Mrs ⊚ 753-6998
No Return
3601 ★Fain Robt P Gov ⊚ 931-0308
3610 ★Barkley Brian E ⊚ 931-3967
3645 Buffington Guy F ⊚ 931-5620
3649 Myers Geraldine 561-6791

W 36TH ST INTERSECTS

3658 Kennard G Keith © 561-3 3659 West David J © 561-1423 3660 Shea Patk V 3661 Pratt Peter R © 531-1628 3663 Boyer Jack © 561-3384 3664 Carey Neil V © 931-6421 3668 Shaughnessy Joseph B Jr © 931-3920

931-3920
3669 Shehan Mary T Mrs © 531-8153
3672 Shuttee Harry C © 753-8249
2d F1\*Vitale John M 931-8287
3675 Winston Felix B © 931-9323
3681\*Goheen John R © 931-8963
W 37TH ST INTERSECTS
3700\*Cary Goodman © 531-5919
3701 Bowser John 561-3991
3707\*Gaylin Mack ©
3711 Cameron Elmer © 931-2073

3701 ★Gaylin Mack ◎
3711 Cameron Elmer ◎ 931-2073
3712 Kane John R Jr ◎ 531-4970
3714 Booth Wilkes ◎ 931-9865
3715 ★Bowers Jas C Jr 561-1755
3719 Sails Robt E 753-3846

3723 Ingles Lorena Real Estate 931-3616
Ingles Lorena B Mrs ⊚ 931-3616
3726 Sanders Howard E ⊚ 931-6483

Longinotti Leo ★Speiser O 753-5676 ★Turner John L 531-5079

3727 Sanders Frances R ⊚ 531-9062

3731 Antone Charles L ⊚ 561-3383

W 38TH ST INTERSECTS

W 40TH ST INTERSECTS
W 40TH ST TER INTERSECTS
(NOT OPEN BET ½ BLK SOUTH
OF W 40TH STREET TER &
W 43D)

4307 Finley Jack & Associates mfrs rep 561-6688 561-6688
General Equipment Sales Inc (Br)
mfr sups 561-3120
Manning Thos J mfrs agt refgr
equip 561-1525
Midwest Mechanical Sales mfrs agt
931-5000

931-5000 Swift John F Printing 531-5544 4308 Encyclopedia Americana 561-4640 4309 Santee W Milt & Associates food consultant 753-3590 4311 Williams Wilton H @ 531-0224

4312 Vacant

4315 Lyndon Michl J ⊚ 531-0022 4318 ★Capen Charles 531-6147 4319a Welshimer Robt E 753-0202 4319b Vacant 4319c Vacant

4319c Vacant
4320 Alvarez Augustine ⊚ 931-0573
4321 Wilhelm Alice M Mrs ⊚ 931-0783
4322 Rice James R 561-4212
4333 Calhoun Insurance Agency 931-6400
Gulf Insurance Co 561-7040
Hamilton Paul Company real estate
756-0266
433 Crown Life Insurance Co 561-7979
4333 Mid-America Fire & Marine

4333 Mid-America Fire & Marine
Insurance 753-5359
Monarch Life Insurance Co 561-9393
Hamilton Mortgage Corp 756-0266
4334 Maris Mary A ©

Vacant

Vacant

4343 Baker Neva M Mrs © 561-3040 Neva's Beauty Shop 561-3040 4345 Vacant 4345½ Vacant W 44TH ST INTERSECTS 4400 Hancock John Insurance (Br) 753-7575

4401 Henn Theresia Mrs ⊚ 531-8475 4403 Morgan Burl C ⊚ 931-4874 4407 Trejo Richd L 561-2129

4407 Trejo Richd L 561-2129 4409 Hamer Advertising Inc 561-0700 4411 Campbell Charles W ⊚ 561-9187 4413 Smith Ruth

4415 Jones Ralph M © 561-9687 4419 Vacant ROOMS

OOMS
100 Gustin H M private ofc 753-5585
104 Safeway Kansas City Employees
Federal Credit Union 931-4164
106 Pace D H Co business
management 931-8304
108 G & W Properties Inc land co
531-3629

120 A C A Corp real est 561-3565 160 Mid America Insurance Co 931-4600 190 Pacific Mutual Life Insurance Co

190 Pacific Mutual Life Insurance Co 753-6450
190 Kansas City Michelson Agency ins 753-6450
190 Pacific Mutual Life Ins 753-6450
190 Pacific Consulting Corp ins 753-6450

4117 **Broadway** 

The Original Home of the KANSAS CITY STEAK

Supper Dancing All Types of Music ORGAN ACCORDION PIANO VOCALS Entertainment Nightly **Closed Sunday** 

•

### HOTEL NEW YORKER

Restaurant and Cocktail Lounge In The Heart of Downtown KANSAS CITY

1114 Baltimore Ave.

Victor 2-9711

COMPANY, INC.

 $\Xi$ 

ш

ш

OMMERCIA

1-3587

and Construction of Control Systems

Design ; Ö

and Repair

Maintenance

WYANDOTTE

တ

Electrical

CONSTRUCT CI

NORTH & SOUTH

---NW MACE RD
---ZIP CODE 64152
---NW BOTH INTERSECTS
ANDERSON ESTHER MRS © SH1-1116
BASHAM ALLIE © SH1-1597
BRINK EMMETT F © SH1-5159
BINKERD ROBT D © SH1-1119
HOUSH RAYMOND V © SH1-0360
HOUSTON MORRIS E © SH1-4856
HUTSLER THOS E © SH1-0983
JOHNSON ORVEL C © SH1-3502
KELLEY DAVID L © SH1-3182
KING CHARLES E © SH1-6054
MASON ROBT E © SH1-4604
MC GILTON PAUL T © SH1-4545
VACANT
RIDDLE LYLE © SH1-1340
BARRON ROBT H © SH1-1595
FUKUA ALBERT SH1-15228
HOUSH ALBERT SH1-1316
WITT JEWELL J © SH1-1115 MACON ST (NORTH KANSAS CITY)-FROM 1200 14TH AV NORTH ---ZIP CODE 64116
1207 OWENS-CORNING FIBERGLAS
INSULATION VI2-6444
---RAILROAD AV INTERSECTS
---15TH AV ENDS
1501 ABEX CORP (RAILROAD PRODUCTS DIVISION) BRAKE SHOE GRID-5161
---(NOT OPEN BET 15TH AND 19TH ---AVS) --- (NOT OPEN BET 15TH AND 1
--- AVS)
--- 16TH AV INTERSECTS (NOT OPEN)
--- 18TH AV INTERSECTS (NOT OPEN)
--- 19TH AV INTERSECTS (NOT OPEN)
--- 19TH AV INTERSECTS (NOT OPEN)
--- ARMOUR RD INTERSECTS

LYNN AV--CONTD
---E 29TH INTERSECTS
--HIGHLAND AV INTERSECTS
2910 VACANT
2912 SHULTZ ROBT J • WA4-8380
2914 KING JOSEPH W • WA3-5255
---WOODLAND AV INTERSECTS

-----LYON AV -FROM 327 N DENVER AV EAST

LYON AV -FROM 327 N DENVER AV EAST

--ZIP CODE 64123
5208 SCHLAFFER ISABELL M MRS • CH1-4721
5209 WILSON LILLE M MRS • CH1-7562
5210 BLACKBURN JESSIE MRS • CH1-5939
5211 GINN LESLIE E • 5212 WACANT
5215 FANNING ARTH • CH1-9342
5217 WHITMAN PETER • CH1-4170
5219 WELCH ARCH S PHOTOG • CH1-0402
5220 OLIVER RALPH E JR • CH1-3159
5221 MORREALE PHILLIP • HU3-8311
5223 WISE FORREST W • HU3-0681
5224 BELCH EMIL E • CH1-2125
5228 WILLIAMSON DONALD E • 5229 MOORE RUTH MRS
5231 BELINGLOPH FRANK • BEI-2448
5232 SCHENEMAN MEDA L MRS • BEI-4752
5240 WILLIAMSON LUCY A MRS • CH1-3181
5243 BONAVIA MARY MRS • HU3-0049
5243 POINTER MARY E MRS • CH1-1786
5244 VACANT

CH1-1786
5244 VACANT
5245 RELLIHAM MICHL I •
BE1-3632
5246 MOORE LOIS C MRS •
BE1-2208
5247 MITCHELL DAISY P •
CH1-1990

CHI-1990
5253 APARTMENTS
1 VACANT
2 NEWTON EARL
3D FL BREEDING GERALD
4 VACANT
BSMT VACANT
---N HARDESTY AV INTERSECTS

-----MACE RD NW -FROM STATE HWY 9 NORTH & SOUTH

228
2015 BROOKS NELLIE BA1-9761
2016 ABERDINT REGINALD
BSMT FORSYTH WM J
2017 LEMONDS NELL MRS BA1-7098
2017% POOLER MERTON 471-1241
---21ST AV INTERSECTS
---22D AV INTERSECTS
---23D AV INTERSECTS
---23D AV INTERSECTS
---10NT OPEN BEY 24TH AV)
---24TH AV INTERSECTS (NOT OPEN)
--25TH AV INTERSECTS (NOT OPEN)
--27TH AV INTERSECTS (NOT OPEN)
---28TH AV INTERSECTS (NOT OPEN)
---28TH AV INTERSECTS (NOT OPEN)
---28TH AV INTERSECTS (NOT OPEN)

MADDI ST -FROM 8300 BLK WOODLAND AV EAST

\_\_\_\_\_\_

WOODLAND AV EAST

---ZIP CODE 64132
1805 MC MURRAY EDW B ● DE3-2517
1808 AYERS MYRTLE L MRS ●
H14-2251
1810 MOORE EVERETT ● JA3-2997
1812 DI GIOVANNA JOSEPH ●
JA3-0643
1821 DI GIOVANNA FRANK A ●
EMI-0006
1825 MOLEY SAML
1826 NASH JAMES E EM3-8740
1830 HOUK CLARENCE W ● DE3-6718
1831 WINKINHOFER GEORGE W ●
1833 VASHOLZ FRANK J ● JA3-0542
1834 HUTCHINSON BILL
1835 SCHREINER BETTY MRS
1844 VACANT

W. H. BALLARD REALTY CO.

COMMERCIAL—RESIDENTIAL & ESTATES

TEL. GLadstone 2-1279

**4031 NORTH CHERRY** 2000 RAMSEY WALTER H • DE3-8832
2001 WINTERTON BETTY Y MRS •
2003 ALDRIDGE JAMES L •
2004 POTTER KENNETH C •
DE3-4565
2005 WIEBOLD PAUL W • HI4-0556
2007 SCHULTE SYLVESTER E •
EM3-1062
2008 PETERSON DONALD DE3-7987
2009 PHELPS ROY L JR • HI4-2304
2014 BOKONICH STEPHEN M •
2016 NO RETURN
2020 HODGINS ROBERT K •
DE3-2247
2100 WALWORTH BURTON V •
2101 LINVILLE NATHAN F •
114-4585
2128 EVACH BESSIE L MRS •
HI4-3855
2129 ECKSTEIN JOHN M • DE3-3520
2130 QUILLIN ROBERT C •
HI4-3855
2129 ECKSTEIN JOHN M • DE3-3520
2130 QUILLIN ROBERT C •
HI4-3855
2129 ECKSTEIN JOHN M • DE3-3520
2131 BRUMMEL NICHOLAS J •
DE3-6909
2132 BRUMMEL NICHOLAS J •
DE3-6904
2133 RAYNES CHARLES D •
EM1-3971
2134 MACKLIN JIM E • 346

97 MADISON AV -FROM 900 WOODSWETHER RD SOUTH

1416 BELL ELMER W ● VI2-5329
1418 VACANT
1419 NO RETURN
1420 BRYANT KENNETH ●
1422 VACANT
1423 VACANT
1424 WILLIAMS DONALD R ●
HA1-4952
1427 TENNISON LONNY
ROBLEADO MANUEL
1428 MACALUSO ANNA M MRS
HA1-5897
1429 CRAIN REBECCA M BA1-1381
1430 COLLINS DELBERT E ●
VI2-4928
1431 CASTILLEJA BERNIE M
HA1-3073
1432 VIACANT
1433 COLLINS HORACE W VI2-4791
1435 REVEZ MARSHALL ● VI2-5532
1435 RAGO ALLEN ● HA1-1435
1438 MC GINNIS VELMA L ●
VI2-6523
1439 CASTILLO JEWEL ● 474-8829
1439 CASTILLO JEWEL ● 474-8829
1439 WEST CHAPEL PRESS PRNTR
1441 PENNWAY UPHOLSTERING
BA1-9023
VILLANUEVA GENARO ●

1440 WEST CHAPEL PRESS.

1441 PENNWAY UPHOLSTERING
BA1-9023
VILLANUEVA GENARO •
BA1-9023
1442 VACANT
1443 VACANT
1443 VACANT
1445 QUIJAS DELFINA MRS
1445 MAXWELL EVALENA MRS
1447 SMIGLEWSKI LEONARD •
--2IP CODE 64108
1601 CARPENTER DOLLY L MRS •
HA1-7858
1602 HAMILTON HOWARD • VI2-1118
1604 TAYLOR DOIS A HA1-5731
REAR LOYD LEO C
16048 WHITE WM L
1606 KATALIN JULIA • HA1-7439
1609 TILLISCH CAROLINE C •
GRI-0779

REAR LOYD LEO C
16048 WHITE WM L
1606 KATALIN JULIA ● HAI-7439
1609 TILLISCH CAROLINE C ●
GRI-0779
1611 WYRICK VIRGIL
1612 VACANT
1613 ALDERSON MARGT MRS ●
1614 WALCH BAI-1542
1614 VACANT
1615 BULERSON MARGT MRS ●
1615 BULERSON MARGT MRS ●
1616 THOMAS MORRIS S ● VI2-5683
1617 GROSS DELANEY ● VI2-5641
1619 VACANT
1620 BRADLEY ANNA ● VI2-0631
1622 SUMMERS JOE GRI-2885
1623 ERGOVICH STELLA N MRS ●
BAI-02786

MILLER ANNA
MULLENS LLOYD HA1-A152

1625 MC DANIEL ANNA E MRS
WARMHOLZ WM • HA1-B264

1626 HAYDEN PAULINE MRS
BA1-0562

1629 SETTIE ELSIE I • HA1-4567

1630 CLEMENS ORVAL E • HA1-7008

1633 EPPINGER WM J • BA1-1332

SHERIDAN NADINE MRS

1636 BEST MAE MRS •
HOLMES ELLEN MRS
NO RETURN

1637 HARDIN JAMES E • GR1-5933

1639 PROFFITT JAMES A •
BA1-0327

1640 PEOPLES EVA M BA1-3145

1641 VACANT
1642 VACANT
1644 VACANT
1645 VACANT
1645 VACANT
1651 AYER RICHD HA1-7743

1653 VACANT
1651 AYER RICHD HA1-7743

1653 VACANT
1654 ROSE DAVID L HA1-4393
1658 WINSLOW GEO HA1-2269
1659 VACANT
1661 MASH THOS P • HA1-1159
1662 MARTIN EARL HA1-4627
1665 HASSON VIRGIL • GR1-7821 1665 HUDSON VIRGIL • GR1-7821 1668 VACANT

RODRIGUEZ ARTH G BA1-4221
2130 VACANT
2131 GARCIA DANIEL A • VI2-8756
2133 RUIZ MARY E MRS PIANO TCHR
• GRI-0893
2134 MORALES JOHN HA1-6215
2135 NICHOLSKY H MRS VI2-9541
2136 LOZANO CEFERINO • BA1-6639
2137 RIOS DOLORES B MRS •
8A1-4664
2139 GUERRA VINCENT L JR •
2141 GUERRA GILBERT • GR1-7679
2142 GUERRA DELICATESSEN
HA1-5995
VALDIVIA VIRGINIA MRS •
8A1-0021

2340 RODRIGUEZ SOPHIA MRS •
---(NOT OPEN BET SOUTHWEST BLVD
---AND W 25TH)

BSMT FOX BEAL H
2819 RODRIGUEZ LACAS WE1-2957
2821 LIENHARD MARIE C
PL3-2958
NO RETURN
2822 ROCHA ELPIDIO •
2824 FARMER JOSEPH L
2825 BERNAL RAYMOND • WE1-1894
2826 VACANT
28267 MC CAFFREY MARY A MRS •
101-3873

2922 JOHNSON J C REFUSE REMOVER
2929 ROGROGUES JOE
--- W 30TH ST INTERSECTS (NOT
OPEN)
--- (NOT OPEN BET % BLK SOUTH OF
W 20TH AND W

289
3600 HUGHES ROXA F MRS •
PL3-6998
3601 HALEY H LEE • WE1-2058
3645 BUFFINGTON GUY F •
WE1-5620
3649 FREY GOLDA C MRS •
PL3-2547
3658 KENNARD G KEITH • L01-3665
3659 FDSTER EMMA A MRS •
PL3-2305
3660 VACANT
3661 ALLAN D DEANE • WE1-1606
3663 VACANT
3664 CAREY NEIL V • WE1-6421
3668 VACANT
3669 SUACANT
36672 SHUTTEE HARRY C • PL3-8249

3660 VACANT
3661 ALLAN D DEANE • WE1-1606
3663 VACANT
3668 VACANT
3668 VACANT
3668 VACANT
3669 VACANT
3669 VACANT
3669 VACANT
3672 SHUTTEE HARRY C • PL3-8249
3675 SCHROEGER HERBERT F • WE1-7623
3681 FOX ARCHIE • WE1-0110
3701 BOWSER JOHN F • L01-3991
3707 GROWNEY KENNETH L • JE1-3707
3711 CAMERON ELMETH L • WE1-2073
3712 KANE JOHN F JR • WE1-2073
3714 BOOTH WILKES E • WE1-9865
3719 SAILS ROBT PL3-3846



#### P. W. HANICKE MFG. CO.

- Orthopodia and Surgical Applian**ces** ( ) Fracture
- Appilances Braces
- Artificial Limbs • Foot Supports
- · Elastic Hestery

1009 McGee

Tel. VIctor 2-4750

BONDING IDS NATIONWIDE

SERVICE HOUR

ui

# SPEC FIREPROOF WAREHOUSE CO. -you can't FORGET PLAZA 3-0112

W 17th intersects

2125 Vacant
21251/2.Hernandez Fred
2127 Garcia Cristobal @ A BA 1-2723
2129 Estrade Arcadio @
2130 Morgan Rose M Mrs @
A HA 1-8184
2131 Garcia Danl A @ A HA 1-6866
2133 Ruiz Mary E mus tohr @
A GR 1-0893
2134 Munoz Ramon V @ A BA 1-6841
2135 Lyons Lee A BA 1-1037
2136 Lozano Ceferino @ A BA 1-6639
2137 Rios Salvador @
2139 Guerra Vincent L @
2141 Guerra Vincent L Ir @
A BA 1-0019
2142 Guerra Delicatessen
A GR 1-9092
21421/2.Valdiyla Salvador A BA 1-5745

2909 PROSPECT AVE.

2726 Gunther Chas R
2728 Barnhart Roy W Δ LO 1-6183
2729 Dominguez Zenon R
Δ JE 1-5670
2730 Gutterrez Frank
2730 V2Allen Freddy L
2732 Oliva Rosendo Φ Δ JE 1-0599
2733 Aguilar Jos Φ
2735 Higginbotham Francis
Δ JE 1-8832

2800 Wiley Donald G Δ VA 1-4815
Furman Harry
2804 Garcia Saml C ©
2805 Blakey Jas W
2806 Clifford Ernest V ©
2807 Vega Victor F Φ Δ LO 1-1171
2808 Garcia Ignacio
bant Estepou Ernest ir
2809 Fortner Clemmons L ©
Δ WE 1-9934
2810 Queen City Investment
Apartments
Frizzell Jack L Δ LO 1-4170
Mendoza Leo Δ WE 1-1744
Roias Jos
Galvan Herbert
Hess Robt L
Valdivia Jos
Spray Jas F
Street centinued
2811 Nunn Lonie © Δ VA 1-0142
2813 Kendal Harry G Ø Δ VA 1-0142

2821 Leinhard John B ↑ VA 1-2958
2822 Rocha Elpidio ir ♠ ↑ VA 1-1022
2824 Westlund Albert
2825 Bernal Raymond ♠ ↑ WE 1-1894
2826 Lopez Adolph U
2827 McCaffrey Mary A Mrs ♠ ↑ LO 1-3873
2829 Aguilar Guadalupe M ♠ ↑ LO 1-2430
2831 Villanueva Elias ♠ ↑ WE 1-0738
2833 Garcia Jesse
2834 Waresback Chas W ♠ ↑ LO 1-5332
Stoops Robt ↑ PL 3-4139
bsmt Vacant
2835 Gage Leo E ♠ ↑ JE 1-8379
2837 Valdivia Augustine ↑ LO 1-1419
2834 Lopez Genaro L ♠ ↑ WE 1-0885
2841 \( \bar{V}\_2\) Valerez Raymond
2843 Terreros Henry ♠ ↑ VA 1-3073
2844 Rojas Juan ♠ ↑ VA 1-7177
2845 Ising Bruno E ♠ ↑ LO 1-4834
2846 Morales Augustine L ♠ ↑ LO 1-6506
2847 Zarigoza David T ♠ ↑ VA 1-6506
2910 Hernandez Rosa G Mrs ♠

(Not open between 1/2 blk south of W 30th and W 36th)

A VA 1-1622
3661 Allan D Deane ® A WE 1-9171
3663 Davis Susie V Mrs ®
A WE 1-2330
3664 Carey Neil V ® A WE 1-6421
3668 Buchholz Sophronia C Mrs ®
A LO 1-0344
3669 Fritts Mack R ® A JE 1-3077
3672 Willer Paul H A JE 1-0035
3675 Esler Virginia R Mrs ®
A LO 1-4380
3681 Fox Archie L ® A WE 1-0110
Ritter Emmett A A JE 1-0447
W 37th intersects

Ritter Emmett A A JE 1-0447

W 37th intersects
3700 Blucher Wm E @ A WE 1-8961
3701 Bowser John F @ A LO 1-3991
3707 Heinrikson Jos J @ mfrs agt
A WE 1-1663
3711 Cameron Elmer E @
A WE 1-2073
3712 Gillesple Handley H @
A HU 3-6569
3714 Booth Wilkes E @ A WE 1-9865
3715 Henry Wm R @ A VA 1-3260
3719 McNary Nora B Mrs @
A VA 1-8046
3723 Ingles Lorena B Mrs @
real est A WE 1-3616
3726 Sanders Howard E @
A WE 1-3616
3727 Strafford Arth R @
A WE 1-9402
3731 Antone Chas L @ A LO 1-3383
W 38th intersects
(Not open between W 38th and W 40th)
55
W 40th intersects

4321 Wilhelm W Floyd ® Δ WE 1-0783

4322 Vacant
4324 Thorekmorton Ruth H Mrs ® 4325 Holker Orville L ® 4326 Welsh Martin A ® Δ WE 1-5717

4327 Smith Noel A ® Δ LO 1-1496
4328 Vacant
4329 Schlebinger Mary Mrs ® Δ LO 1-9737

4331 Wessel Ida Mrs ® Δ LO 1-1496
4334 Maris Mary ® Δ WE 1-6213
4335 Zeller Carl A ® Δ JE 1-5072
4336 Pleard Geo A ® Δ VA 1-4892
4337 Fonseca Danl P ® Δ WE 1-6917
4338 Standing Ralph H ® Δ LO 1-7706
4342 Langley Edw J ® Ins agt
4339 Porter Everitt O ® Δ VA 1-6917
4342 Langley Edw J ® Ins agt
4343 Baker Clifford D ® Δ LO 1-7706
4345 Damon Alar Corp Δ VA 1-5834
4355 ½Renne Fred L Δ M Δ 1-0062
4340 Simpson Jas W ® Δ 51 1-0213
4401 Henn Fred E Ø Δ VA 1-0062
4402 Siegfried Amelia Mrs ® Δ VA 1-5364
4403 Morgan Burl C ® Δ JE 1-1788
4406 Howe Bill B Δ JE 1-2073
4407 Arnold Geo L Δ VA 1-3997
4408 Baynton Winfred T ® Δ VA 1-5326
4409 Fugate Bernard E ® Δ VA 1-3941
4411 Scheiber S i Δ VA 1-5326
4410 Brown John S ® Δ WE 1-6945
4411 Campbell Clas W ® Δ VA 1-4991
4413 Schriefer Louis G ® Δ LO 1-0045
4414 Grauberger Fred Ir ® Δ VA 1-4991
4413 Schriefer Louis G ® Δ LO 1-9687
4418 Wagner Eliz Mrs ® Δ VA 1-1497
Sorenson Othalia mus tchr Δ VA 1-1497
4419 McCalmon Clifford F ® Δ VA 1-1497
4419 McCalmon Clifford F ® Δ VA 1-1497
4429 Miner Earl F ® Δ VA 1-0860
4421 Cosgrove Grace Mrs ® Δ VA 1-1497
4429 Miner Earl F ® Δ VA 1-0860
4421 Cosgrove Grace Mrs ® Δ VA 1-1497
4429 Miner Earl F ® Δ VA 1-0860
4421 Cosgrove Grace Mrs ® Δ VA 1-1648
4421 Marin Adolph M ® 4 ALO 1-7404
4429 Rhea Geo P P 4430 Alberswerth Edwin H ® Δ LO 1-8038
4421 Naglio Murrill W ® Δ LO 1-9644
4431 Marin Adolph M ® 4441 Costlow Milhon ® arch Δ LO 1-8038
4444 Hedberg Alvin C ® Δ LE 1-1810
4445 Funk Eva M Δ WE 1-6232
4446 McKay Phil A ir @ Δ JE 1-1810
4448 Tout Merleen Δ JE 1-1832
4450 McMahon Roy C ® Δ LO 1-6377

4450 McMahon Roy Ĉ @ Δ LO 1-6377

W 45th intersects
4500 Vacant
4501 Westerman Benj J @
Δ WE 1-6861
Hamlet Gladys M Δ JE 1-7886
4503 Newman Mary K Δ LO 1-4631
Wetherwax Lucille E Mrs
Δ VA 1-6932
4504 Coppage Donald B @ Δ JE 1-7967
4505 Templin Jay Δ LO 1-3276

4504 Coppage Donald B @ Δ JE 1-7967 4505 Templin Jay Δ LO 1-3276 Miller Warren S Δ WE 1-9772 Tompson Roland S 4506 Wolff Antoinette Mrs @ Δ WE 1-5198 4510 Bauch John T @ Δ WE 1-2441 4512 Johnson Harry H @ Δ PL 3-1057 4516 Pitts Joan @

4518 Potes Joan (9)
4518 Potestus Hans A (6) Δ JE 1-0393
4519 Yoos Peter A (6) Δ VA 1-2838
4520 Hill Chas E (6) Δ PL 3-5266
4524 Ferguson Donald M
Braga Virginia R Mrs
Δ LO 1-7092
4525 Wales Lily M Mrs Δ PL 3-4754

Δ LO 1-7092

4525 Wales Llly M Mrs Δ PL 3-4754

4526 Goldbery Chas Δ VA 1-7833

Swenson Neva ⑥ Δ El 1-6006

4527 Crumpley Betty J Δ JE 1-3238

4528 Hoke Mary L Δ VA 1-6356

4529 Miller Chas ⑥ Δ LO 1-4206

4530 Noger Danl A ⑥ Δ LO 1-3454

4531 Argraves Teddy ⑨ Δ LO 1-6515

4533 Vacant

4535 Daley Sarah Mrs ⑥

4538 Lay Geraldine F Mrs

Δ JE 1-0040

4539 Ronning Juanita E Mrs

Δ JE 1-2923

Tyson Mary Δ WE 1-5619

4541 Hahn Ralph E ⑨ Δ WE 1-7623

4542 Kratzberg Laurence H Ω

Δ LO 1-1334

4543 Geoeth Leland R ⑨ Δ LO 1-5079

4544 Cheney Leonard L ⑩ Int dec

Δ WE 1-8710

4546 Hampton Howard B ⑩

4546 Cortenbach Lewis J Δ PL 3-4226

4546 Hampton Howard B ⑩

4546 Cortenbach Lewis J Δ PL 3-4226

4560 Burten Geo L Δ WE 1-2629

4600 Burten Geo L Δ WE 1-2629

TEL. WA 3-6300

# MACK'S EMPLOYMENT SERVICE

BONDED AND LICENSED

CAFE HELP—CAR WASHERS—PORTERS—DOMESTIC HELP OF ALL KINDS

# E. F. **PIERSON** & CO. INSURANCE Automobile

Bonds Liability Compensation Burglary Life Accident

#### • REAL **ESTATE**

Sales Rentals Loans Leases Appraisals Property Management

311 COMMERCE BUILDING K. C., MO.

HA. 6717

### 1101 McGEE NORTH - MEHORNAY VICTOR 3366 Kansas City, Mo.

#### FURNITURE COMPANY Liberal Trade-Ins!

"Everything for Everyroom in Everybome!" **EASY TERMS!** 

EASY TERMS!

LYDIA AV—Contd

5311\(^2\Delta\) McGowan Francis G \(^3\)
5312\(^2\Delta\) Riley Wm P \(^3\)
5315\(^2\Delta\) Donohue Felix G \(^3\)
5315\(^2\Delta\) Cohored Hary A Mrs \(^3\)
\(^3\)
\(^3\) AWhite Leonard A Mrs \(^3\)
\(^3\)
\(^3\) AWhite Leonard A Mrs \(^3\)
\(^3\)
5318\(^3\) Ronser Thos J

5318\(^3\) Ronser Thos J

5318\(^3\) Ronser Thos J

5320\(^3\) Kruse Walter F

5321\(^3\) Kruse Walter F

5321\(^3\) Kruse Walter F

5321\(^3\) Kruse Walter B \(^3\)
5322\(^4\) Coen Cranston J

5322\(^4\) Coen Cranston J

5325\(^4\) Asgar Howard M

5327 Vacant

5328\(^3\) Brennan Jas J

5339\(^3\) Galbraith Jas A

5331\(^4\) Connors Marie Mrs \(^3\)
5331\(^4\) Connors Marie B \(^3\)
5331\(^4\) Connors Marie B \(^3\)
5331\(^4\) Connors Marie \(^3\)
5341\(^4\) Dahlstrom Edw E \(^3\)
5341\(^4\) Dahlstrom Edw E \(^3\)
5342\(^4\) Colden Dalphon L \(^3\)
5343\(^4\) Alarrington Frank \(^3\)
5343\(^4\) Mits\(^3\) ire Maude \(^3\)
5343\(^4\) Mubard Passe \(^3\)
\(^5\)
Fitty-fourth intersects
5400\(^4\) Kamen Benj
5401\(^4\) Barker Loran \(^3\)
5407\(^4\) Waldron Isabelle J Mrs \(^3\)
5409 Vacant
5411\(^5\) Elmer Henry J \(^3\)
Contr

5407 AWaldron Isabelle J Mrs © 5409 Vacant
5411 AElmer Henry J @ contr
5415 ASmith Robt F
5416 AFarr Anna Mrs @
5417 Oelrich Herman H @
5418 Vacant
5419 AWeimar Wm M
5420 APalmer Roy C @
5421 AUlrich Albert H @
5432 AULAURICH AL

54194Weimar Wm M
5420APalmer Roy C
5421AUIrich Albert H ®
5422AHanrahan Jas F
5424AWachter Wm ®
5425ARexroad Laben C
5426AReed Jas F ®
5426AReed Jas F ®
5426AReed Jas F ®
5429AVest Roy S
©
5430AYancey Wm E ®
5431AJohnson Marguerite L Mrs
5432ABulis Henry C ®
5432ASchooley Walter G ®
5436AGearhart Martha J Mrs ®
McQuerey Jas W
5440AGoodman Alma Mrs
5441AZeh Wm J ®
5441ABOnette Chas E jr ©
5444ABOnette Chas E jr ©
5447AO'Hearn Frank J ®
5516AMcCurry John L ®
5516AJahn Henry F ®
5510AMcCurry John E ®
5511ARobinson Claude L ®
5512 Jackson John A
55144Hydeman Chas L ®
5515 Vacant
55165 Vacant

55114 McCurry John E ©
55112 Jackson John A
55112 Jackson John A
55144 Mydeman Chas L ©
5515 Vacant
5516 Aweir Grace C Mrs ©
5516 Aweir Grace C Mrs ©
5517 Vacant
5518 Amalin Morris ©
5519 Anelson Peter ©
5520 Azander Laura Mrs ©
5520 Azander Laura Mrs ©
5524 Vacant
5525 Mward Ralph B
5526 Passantino Thos J
ASugar Rose
5527 ABratschie Fred S
5528 ABusby Harold C
5529 Vacant
5535 McVay F Lee ©
5537 ABratschie Jas L
5541 Aschultz Fredk E
5541 Aschultz Fredk E
5542 AGingham Frank © contr
5545 AK vacant
5545 AK vacant
5545 AK vacant
5544 ALaudon Richd M
5545 AK tz Isaac
5540 AV Neal Freeman ©
CNeal Adelle Mrs drsmkr
5547 AHansing Richd F
5601 AK rechefsky Saml L
ABernstein Martin
5603 AJackson Chas A ©
5604 ARode John J ©
5604 ARode John J ©
5614 APisher Allan M
5615 ACook Walter W
5614 APisher Allan M
5615 ACook Walter W
5619 AMoore C Donald ©
5619 AMoore C Donald ©
5620 AKammerer Steph T
5622 ABornstein Theo
5621 AWooldridge Hampton R
5632 Vacant
5632 Vacant
5632 Vacant
5633 AWooldridge Hampton R
5634 O'Connell John T ©
5634 O'Connell John T ©
5634 O'Connell John T ©
56364 Duncan Chas M ©

5638AMoseley W J ©
5642AMatthews John E
5644 McConnell Ray M
5646 Donegan Ida Mrs
Lindley Mary nurse
APoehler J Bernard ©
Fitty-seventh intersects
5701AHagan Leonard M ©
5704 Vacant
5707ACookus Jas W ©
5708 Vacant
5711AHenry Chas D ©
5712AMajor Glenn B ©
5725AMajor Glenn B ©
5731AJackson Chas W
5735ARidout Robt G ©
5731AJackson Chas W
5735ARidout Robt G ©
5737AWakeland Basil ©
6738AMcCullough Wm L
5739AMacMillan Archibald G ©
5742ATaylor Jas T
Fifty-eighth intersects
6614APecha Otto B ©
6616 Vacant
6617AWhisner Donald A
6620 Hosterman Margt A Mrs ©
6621AKenworthy John C
6624 Post Saml D ©
6625ASchlatter Earl G
6628AMiller Lawrence F
6629ACoates Estal H ©
6632 Vacant
6637 Blattman Louise H Mrs ©
7814ARoles Alvie
7118 Vacant
7119AGoles Alvie
7118 Vacant

7215AWright John W
7219AGeiger John C
7221ABelt Jas R
Seventy-third intersects
7300AKammerer Geo L @
7301AHobbie Walter M @
7305AHunt Errett T @
7306ATurpin Harold T @
7310AGregory Wm E
7316AGregrs Wm R @
7320ALoren Albert W @
7322AKempe Ellis M @
7325ASpillman John P @
7336AAhlvin Robt E @
7344AMeyn Wm F @
Seventy-fourth intersects
7401ADedrick Lyndon K @
7403AKrueger Ferdinand @
7409AScott Eben L @
7416AEmshoff Harry J @
7415AAnderson Homer K
7416AEmshoff Harry J @
7415AGrie Robt B @
7421AJolley Nettie Mrs @
7425ACockrill J Walter
Hillard M Frie @
7426AHolloway Leland E
7429AMeyers Roger P
74334Koons Eliz G Mrs @
7436 Vacant
7441AShively Roy O @
7436 Vacant
7441AShively Roy O @
7444A Vacant
7441AShively Roy O @
7444A Vacant
7441AShively Roy O @
7445ACockrill Intersects
7636ARyan John P @
7636ARyan John P

LYNN AV — From 2811 Vine southeast to Woodland av Vine intersects

2901 Vacant 2903 Vacant 2905 Vacant 2907 Vacant 2908 Vacant 2910 Moialis Frank E 2912 Shultz Robt J

2914 Campion Danl A Highland av intersects Wood and av intersects

Highland av intersects Wood and av intersects Wood and av intersects Wood and av intersects av wood and av intersects Nood av intersects Noo

MACON (N K C)--From 1200 Tenth av north to Twenty-fifth av, ninth east of Swift

av and 14th av∆No Kansas City Union Depot ∆CB&QRR pass sta ∆QO&KC Ry pass sta 1501∆Am Brake Shoe & Foundry Co

MADISON AV — From 901 W Thirteenth south to W Forty-seventh and from Seventy-second south to Eighty-third

second south to Eighty1303 Basso Anthony J
1305 Vacant
1306 Vacant
1306 Vacant
1306 Vacant
1309 Wertz Harry A
1312 Kelly Margt Mrs @
1314 Sullivan Ernest
1315-17 Madison Apts
Apartments:
1 Vacant
2 Garrison Herbert F
3 McElroy Arth A
4 Wright Ethel F Mrs
5 Hughes Wm F
6 Peck Jas T
7 Patterson Dewey J
8 Fleming Harry J
9 Elliott John G
10 Taylor Frank
11 Showalter Arnold
12 Shelton Thos W
bsmt Jackson Neil E
Street continued
1316 Stark Harry A
1320 Tustison Orville A
Fourteenth inter

#### Fourteenth intersects

Fourteenth intersect

1400 Devaney Edw G
Cook Eber L

1402 Kritser Earl D
ACoffey Beryl

1403 Zimmerman Carrie Mrs

1404a Potter Fred J

1404b Cazzel John W ©

1405 Eberhardt Earl

1406 Farquhar Benj F

1407AMurphy John E

1408 Gaggens John M

1410 Gillespie Margt Mrs

1411 Lambdin Milton L

1412 Flanagan Kate ©

1413 Pease LeRoy

1414 Burke Margt ©
Mills Verne A

1416 Vacant

1419 Katalin Martin J © 1416 Vacant
1418 Vacant
1418 Vacant
1419 Katalin Martin J ®
1420 Gross Ida Mrs
1422a Satterfield Kemmell
1422b Levens Harold J
bsmt Roberts Marion F
1423 Williams Cath A Mrs ®
1424 Piccione Nellie Mrs ®
1426 Tidona John ®
1427 Morrin John C
1428 Tidona Manuel ®
1429 Walkinshaw Edgar A
Pomahac Jos
1430 Roe Jos
1431 Burke Jos
1431 Burke Jos
1432 Dozier L Edw
1433 Courtney Walter A
1435 Hixson Vestie C
1437 DeWolf Clarence E
1438 Campbell Floyd W
1439 Vacant
1441 Lowe Wm O
1442 APeters Henry ® gro
1443 Vacant
1441 Vacant

1445 1/4 Graham Fred M
Franzeskos Gus

1447 Vacant

1601 Freytag John W
1602 Meeny Wayne D
1606 Mall Louise Mrs ©
1609 ATillisch Mary Mrs
1611 Rose John S ©
1612 Wire David P
1613 Folian Mary Mrs
1611 Vacant
1616 Currier Asa W ©
1617 Katalin Nick
1619 Kovich Michl ©
1629 Spencer Walter R
1622 Thomas Geo F ©
1623 Ergovich Philip ©
1624 Heotis John G
1625 Warmholz Amelia Mrs ©
1626 Smart Frank W
1628 Ayers Milton L
1629 ATressler Rhoda Mrs
1630 Ellerd Mable Mrs
1633 APrewitt Lee ©
1636 ABest Geo P ©
1637 Hale Verne
1639 Cady Ellmer N
1640 Snodgrass Wm H
1641 Jackson Frank ©
1644 Kuheim Harry
1648 Dodson Stella Mrs
1653 Hicks Lem
1654 Haupton Jack J
1654 Walsh Thos P
1647 Kuheim Harry
1648 Dodson Stella Mrs
1653 Hicks Lem
1654 Haupton John M
1653 Hicks Lem
1654 Baugher Everett E ©
1655 Woods Olive Mrs
1656 Nelson John
1658 Luper Joe ©
1659 Boat John F ©
1660 Brown John W
1661 Wells Wm T ©
1662 LaRose Mae M Mrs
1665 Wiser Wm W ©
1663 Bouthler Mabel Mrs ©
1713 Carlock Ray ©
1715 Scott Harvey O
Stiles Chas
1717 Bowen Ella Mrs ©
1718 Watson Willie M Mrs
1721 Vacant
1723 Awner Lower Serventer Serv

Twentieth intersects

2017 AMoore C M & Co taxidermists
2019 Alberty Thos
Jones Saml Jones Sami Simms Homer S Dobbins Helen Mrs Taylor Alf Walker Raymond 2024 Ramsey John L 2026 Brancato Matteo ice and

2026 Brancato Matteo coal 2030 Rosene Aug @ 2032 Hill Ray R 2034 Bell John S 2036 Fiocati Theo 2040 Cox Thos H 2042 Rhodes Jas H 2044 Hendrickson Geo 2046 Green Ernest S

Twenty-first intersects

Twenty-first intersect 2104 Vacant 2107 Flynn Jennie Mrs 2108 Mendoza Rafael 2110 Zuniga Manuel 2115 Garcia Nativity Mrs 2117 Haslett Mary E Mrs © 2118 Young Wm R © 2119 Meeks Wm L 2120 Nagonka Alex 2121 Membrillo Jacob 2122 Ruano Trinidad 2123 Hernandez Jos M © 2125 Rodriguez Albert 2127 Vacant

2127 Vacant 2128 American Baptist Church

Women's, Misses', Girls'

and Infants' Wearing Apparel



CONTAINS A Synopsis OF THE Banking Laws OF EACH STATE Revised to Date Also An Up-to-Date Map of each state as well as the **PRINCIPAL** RESERVE CITIES

FOR SALE BY R. L. POLK & CO. DETROIT

# BANKERS **PROTECTIVE PATROL**

Every Type of Watchman

408-410 EXCHANGE BLDG. 1207 Grand Ave.

TEL. HARRISON 1175

# HARZFEL

Petticoat Lane-Main at 11th Street Thru to Walnut

MADISON AV—Contd

1601 Sheldon Fred

1602 Keeney Edw

1604 Woodlee-Richd

1606 Mall Louise Mrs ©

1608 Matteson Wm M

1609 Tillisch Mary Mrs

1611 Rose John S ©

1612 Blakeley Edw

1613 Pollan Mary Mrs ©

1614 Stewart Laura Mrs

1615 Jones Thos

1616 Currier Asa W ©

1617 Katelin Nick O

1619 Kovich Michl ©

1620 Sullivan Helen

1622 Holdiman L L ©

1623 Ergovich Phillip ©

1624 Rouse John H

1625 Warmholz Amelia Mrs ©

1626 Vacant

1628 Nelson Merle

1629 Tressler Rhoda Mrs ©

1630 Ellerd Ralph

1633 Prewitt Lee ©

1637 Johnson Sherman

1639 Webb John

1640 Thomas Geo

1641 Jackson Frank

1644 Whittier C P

1645 Hampton Jack ©

1647 Peterson Earl F

1648 Knelsley Kenneth

1650 Gamble Frank

1651 Journey Wallace

1653 Hicks Lem

1653 Hicks Lem

1655 Durbin Gertrude Mrs

1656 Rice Jas A

1657 Durbin Gertrude Mrs

1658 Boat John F

1660 Barnes Garnett M

1661 Wells Wm T

1662 LaRose Egner L

1665 Wiser Wm W @

1668 Wallace Julia Mrs

1670 Vacant

1672 G & G Paste Co

1673 Culp Benj F

1677 Reichmeier Jos hdw

Seventeenth intersects

1712 Carlock John @

1715 Stiles Chas

1717 Bowen Thos @

1718 Watson Willie Mrs

1721 Garlock John @

1718 Watson Willie Mrs

1722 Glivard Andrew

1725 Bonner Jos

1727 Reichmeier Jos hdw

Seventeenth intersects

1713 Carlock John @

1715 Stiles Chas

1717 Huston Virginia Mrs

1723 Glivard Andrew

1725 Bonner Jos

1726 Wacant

1727 Flelwy Willie D Mrs

1737 Elley Willie D Mrs

1738 Vacant

1739 Washington Geo

1740 Fields Robt

1741 Patterson Luella Mrs

1733 Webber Andrew

1735 Vacant

1737 Elley Willie D Mrs

1738 Vacant

1747 Gray Wm

1748 Maddox Jas @

1749 Fields Robt

1741 Patterson Luella Mrs

1741 Thomas Harry

1829 Switzer School

1840 Root Jas

Miller Jefferson

1841 Dona David W

1806 Ely Wm A

1811 Thomas Harry

1829 Switzer School

1842 Root Jas

Miller Jefferson

1843 Root Jas

Miller Jefferson

1844 Dodson David W

1806 Ely Wm A

1816 Thomas Harry

1829 Switzer School

1840 Root Jas

Miller Jefferson

1841 Dona David W

1840 Root Jas

Miller Jefferson

1842 Dona John 2108 Derringer Danl 2110 Near Geo C @ 2112 Burk Jos 2115 Garcia Nativity Twentieth intersects
2001 Johnson John
2003 Vacant
2007 Ross Julia Mrs
2017 Research Products Corp
mfg chemists
2019 Moore Thos
2024 Fiocati Theo
2026 Brancatle Mattel
2030 Rosene Nels A ®
2032 Koup Albert D
2034 Bell John S
2036 Herring B Frank
2040 Williamson Elmer
2042 Eske Wm
2044 Kalinka Roger
2046 Dishong Ralph M
Twenty-first intersects
2104 Morin John
2107 Vacant

Near Geo C ® Burk Jos Garcia Nativity Mrs Vacant Toothman Orville Haslett R M ® Young Wm R Vacant Negohnkouck Alex Guerra Bincente Cerros Cecelia Mrs Hernandez Jos M Romirez Manuel Lopez Manuel Mexican Baptist Church Martinez Dolphus Morgan W P ® Hicks Roscoe C Stout Anna Mrs Saunders Delbert Pollitt Bertha Mrs Cain Mathew ® Yanger Fredk ® Saunders Delbert großarding John Boehm Edw Gonzales Jesse Twenty-third intersec 2121 2122 2123 2125 2130 2131 2133 2134 2135 2136 2137 2139 Boehm Edw
Gonzales Jesse
Twenty-third intersects
Castro Mary Mrs
Madrueno Manuel
Rodriguez Jose
Rendon Henry
Mendez Jos
Guadalupe School
Our Lady of Guadalupe
Church
Guy Clinton D ®
McMahon Edw J ®
Garcia Jos
Twyman N B
Hernandez Anistasio
Johann John B ®
Hernandez Maria Mrs
Diaz Juan
Arzola Arcadio
Feeney Frank M
Racer Grace Mrs
Ramirez Paul
vacant
Reche Marvin Gonzales Jesse 2143 2305 2307 2309 2311 2313 2314 vacant Beebe Marvin Jones Oren shoe shiner 2348 Jones Oren shoe shiner
Twenty-fourth intersects
Southwest blvd intersects
Twenty-fifth intersects
2504 Driffith Lodi
2511 Vacant
2515 Norton & Stewart Constr
Coyds
2519-29 Vacant
2533 Vacant
2534 Skelly Oil Co city office
Skelgas Co
2537 Electra Mfg Co auto supplies
2540 Sacred Heart Catholic
Church
Hogan John J Rev
Twenty-sixth intersects 

2645 K C Power & Light Cosub sta
2648 Vacant
Twenty-seventh intersects
2708 Flavin Timothy J ©
2710 Shine Michl J ©
27110 Shine Michl J ©
27112 Williams Frank
2714 Kidd Albert
2716 Triani Dominick
2718 Kelly Bridget Mrs ©
2724 Rebel Matthew
2726 Barrett Michl V ©
2729 Boyer Carrie Mrs
2730 Cobb John
2732 O'Brien Edw ©
2733 Unser Ernest
2735 Santry John J
2736 Gumminger Max M ©
2737 Slattery Thos ©
2738 Slaughter Benj V
2739 McFadden Cornelius ©
2740 Gormly Wm F
2741 Grindinger A J ©
2743 Raab Mathias
2745 Laughlin Jas F phys
Twenty-eighth intersects
2806 Cifford Danl J ©
2805 Leach Chas
2806 Cifford Danl J ©
2807 Vega Victor F @
2808 Roberts Leonard
2809 Cable Rutherford B
2810 Vacant
2811 Vacant
2812 Bolton Robt B
Hinkle Sami B
2813 Vacant
2814 Singleton Ernest
2816 Connelly Jas
Bourke Matthew J
bsmt Williams Jas
2817 Boylson Minnie Mrs
2819 Mecklenburg Otto L
2821 Lienhard Mary Mrs ©
2822 Morris Arth J
2823 Morrow Albert
2827 McCaffrey J B ©
2828 Birr Henry L
2831 Steiner John
2833 Murray Patk
2834 Trader Annie Mrs ©
2845 Stagg Earl R
2837 Brizendine Theresa H
2837 Brizendine Theresa H
2843 McMahon Thos G ©
2844 Campbell John J ©
2845 Starp Narie Mrs
2847 Brown Marie Mrs
Twenty-ninth intersects
2810 Vacant
2817 Brown Marie Mrs
Twenty-ninth intersects 2910 Vacant 2912 Edwards Fred A 2915 Sands Burell 2918 Swearingen Cath E Mrs 2915 Sands Burell
2918 Swearingen Cath E Mrs

©
2920 McCain Rebecca Mrs
2922 Anderson John ©
2924 Vacant
2926 Owens Chas
2928 Hunt Sarah Mrs
2929 Lewis Alex
2930 Le May Joeanna Mrs
2934 Merrity Frank ©
2936 Maddox Elvira Mrs
2937 Jones Jerry
2938 Hill Mathew ©
2942 Dodson Robt
Thirtieth intersects
3002 Sayers Elisha
3004 Vacant
3006 Leathers Walter R ©
3010 Adee Earl
3600 Goar J Elmer ©
3601 Doran Neal S ©
3610 Heltemes Walter M ©
3645 Ransdell Russell R ©
4255 Mayroll 128 F 3649 Eames Prescott W
Valentine rd intersects
3658 Maxwell Jas E ©
3659 Foster Forest F ©
3660 Rowe Nelson P
Manchester Geo W
3661 Allan John C ©
3663 Loschke Jos ©
3664 Vacant
3668 Buchholz Wm H ©
3669 Turner Frank W ©
3672 Muchlebach Margt M Mrs
3675 Esler Henry A ©

3675 Esler Henry A ©
3681 Wiley Wm A
Thirty-seventh intersects

#### Southwest's The Palace Clothing C 40 Years of

Greatest Clothiers

Arthur A.Guettel. Pres Twelfth and Grand Avenue Satisfactory Service

#### THE HOME OF HART SCHAFFNER & MARX CLOTHES

| 1400 10 173   | 1 1050 Dannes Connett M                              |
|---|--|
| 1400 Devaney Edw<br>1401 Murphy John E<br>1402 Giddens Floyd<br>Williams John | 1650 Barnes Garnett M                                |
| 1401 Murphy John E  | 1651 Vacant  |
| 1402 Giddens Floyd  | 1653 Presby Anna Mrs                                 |
| Williams John   | 1654 Wire David P                                    |
| 1403 Culp Benj F  | 1655 Vacant  |
| 1404A Dixon Silas   | 1656 Shepard Chas W                                  |
|   | 1658 Vacant  |
| 1404B Vacant  |  |
| 1405 Lane Richd E   |  |
| 1406 Davoren Margt  | 1660 Durbin Jos A<br>1661 Wells Wm T                 |
| 1407 Bright Geo C<br>1408 Fatino Michl  | 1661 Wells Wm T                                      |
| 1408 Fatino Michl   | 1662 La Rose Egner L                                 |
| 1410 Gillespie J J  | 1664 Vacant  |
| 1411 Willespie 5 5  | rear Vacant  |
| 1411 Vacant   |  |
| 1412 Flanagan Kate  | 1665 Weiseh Wm W                                     |
| Spencer Ella Mrs  | 1668 Pentecostal Mission                             |
| 1413 Burke Eliz Mrs   | 1670 Vacant  |
| 1414 Norris Albert A  | 1673 Carlson Oscar L paste                           |
| 1414 Norris Albert A<br>1415 Clark Vernon                                     | 1673½ Mozingo John<br>Eisemann John G                |
| 1410 Clark Vernon   | Figure Toh- C  |
| 1416 Royster C E<br>1417 Pike Wm B  | Eisemann John G                                      |
| 1417 Pike Wm B  | 1677 Sherry Wm G furn                                |
| 1418-20 McKibben Robt   | 1677½ Reisman Benny                                  |
| 1419 Katalin Martin   | Nestlerhode Wm<br>Seventeenth Intersects             |
| 1420 Crugar Edgar H   | Seventeenth Intersects                               |
|   | 1713 Carlock R W                                     |
|   | 1715 Bibbs Willie Mrs                                |
| Roberts John F  | 1715 Bibbs Willie Mrs<br>1717 Bowen Thos             |
| 1423 Leiser W M   | 1717 Bowen Thos                                      |
| 1424 Lawson Wm S<br>Haskell Prue  | 1718 Mitchell Clarence                               |
| Haskell Prne  | rear Brookins John                                   |
| 1426 Tidona John  | 1720 Ellison Geo                                     |
| 1420 Fidona John  |  |
| 1427 Vacant   | 1721 Clemons Henry                                   |
| 1428 Tidona Manuel  | 1722 Vacant  |
| 1429 Musick Hiram G   | 1723 King Edw  |
| Lauher Roy  | 1724 Vacant  |
|   | 1724½ Vacant   |
| 1430 Williams Cath A Mrs  | 1725 Scroggins John                                  |
| 1431 O'Malley John  |  |
| 1432 Foreman Marion   | rear Gibson Rosa Mrs                                 |
| 1431 O'Malley John<br>1432 Foreman Marion<br>1433 McCreight J B               | 1726 Rather H Edw                                    |
| 1435 Ray Chauncey W   | 1728 Vacant  |
| 1435 Ray Chauncey W<br>1437 Kelley H L  | 1731 Vacant  |
| 1437 Kelley H L   | 1732 Morgan Tilda Mrs                                |
| 1437 Kelley H L<br>1438 Courtney Walter A                                     | rear Vacant  |
| 1459 Westlung John  | 1733 Webber Andrew                                   |
| 1440 Vacant   |  |
| 1441 Tye John   | 1735 Gant Benj<br>1736 Scott Wm A                    |
| 1442 Peters Henry grocer  | 1736 Scott Wm A<br>rear Vacant                       |
| 1443 Vacant   | rear Vacant  |
| 14421/ Wonney William   | 1131 Jones Ray                                       |
| 1443 Warren Walter  | Ely Wm   |
| 1443½ Warren Walter<br>1445 Sangas Peter                                      | 1738 Sanders Edw                                     |
| 1445 1/2 Vacant<br>1447 Vacant  | 1739 Washington Geo                                  |
| 1447 · Vacant   | 1740 Vacant  |
| 1447½ Coker Lida Mrs  | 1740 Vacant  |
|   | 1741 Patterson Jas                                   |
| Sixteenth Intersects  | 1742 Carlock Jas H                                   |
| 1601 Hampton Jack J   | 1743 Washington Mamon                                |
| 1602 Keeny Edw  | 1747 Gray Wm   |
| 1604 Haskell Frank  | 1748 Maddox Jas S                                    |
| 1606 Mall Louise Mrs  |  |
| Sullivan Nallia   | rear Rawls Geo<br>1750 Hoyl Henry                    |
| Sullivan Nellie   | 1750 Hoyl Henry                                      |
| 1608 Lee Frank O  | Eighteenth Intersects                                |
| 1609 Tillisch Mary Mrs  | 1804 Dodson D W                                      |
| 1611 Rose J S   | 1806 Ely W A   |
| 1611 Rose J S<br>1612 Patrick Izola Mrs                                       | 1811 Thomas Harry                                    |
| 1613 Polian Matt  | 1824 Johns Cummings                                  |
|   | 1000 Deat To   |
|   | 1826 Davis Jas                                       |
| 1615 Vacant   | Brown Julius   |
| 1616 Currier Asa W  | Brown Julius<br>1828 Burnes Wm                       |
| Quesenbury Wm H   | 1829 Switzer School                                  |
|   | 1830 Vacant  |
| 1617 Katlin Nich  |  |
| 1619 Kovich Michl   |  |
| 1620 Rowden Dora  | brooms   |
| 1622 Holdiman L L   | 1840 Morris R G<br>Barlow Bryan W                    |
|   | Barlow Bryan W                                       |
| Bond Ralph  | Timmers Geo  |
| 1623 Ergovich Philip  | Timmers Geo<br>1842 Bonar C V                        |
| 1624 Weikal Grover C  |  |
| Reno Glenn  | Twentieth Intersects                                 |
|   | 2001 Vacant  |
| 1625 Warmholz Annella Mrs   | 2003 Vacant  |
| 1626 Holloway Louis L   | rear Vacant  |
| 1625 Warmholz Annella Mrs<br>1626 Holloway Louis L<br>Menasco Emmett          | 2003 % Ross Mattie T. Mrs                            |
| 1628 Vacant   | 2003 % Ross Mattie L Mrs<br>2005 West Voreece barber |
| 1629 Tressler H W   | 2005 West voreece parper                             |
|   | 2005½ Pettis Wm                                      |
| 1630 Ellerd Ralph D   | 2007 Vacant  |
| 1633 Pruitt Lon   | 2017 Best Way Transfer Co                            |
| 1636 Henry W L  | 2018 Vacant  |
| Best G P  |  |
| 1637 Hicks Lemuel   | rear Jones Harry E                                   |
| 1620 Downblow 7.35  | 2019 Thomas Robt                                     |
| 1639 Deuchler J M   | 2020 Steele Frank J                                  |
| 1640 King Ruth Mrs  | 2022 Guerra Ysauro                                   |
| Thomas Geo F  | 2024 Graham Polly Mrs                                |
| 1641 Drown Nellie M Mrs   |  |
| Jackson Frank   |  |
|   | 2028 Miller Jeff A                                   |
| 1644 Whittier C P   | 2030 Rosene N A                                      |
| 1645 Ashford Danl M   | 2032 Anderson Benj W                                 |
| 1647 Kuheim Harry   | 2034 Swaney Bert                                     |
|   | 2036 Comstock Ollie                                  |
| 1648 Peters Herman W  |  |
|   |  |

|        | 1 0010              | T. TT. 0                          |
|--------|---------------------|-----------------------------------|
|        | 2040                | Drew W C                          |
|        | 2042                |                                   |
|        | 2044                |                                   |
|        | 2046                | Juvelakie Gust                    |
|        | 1                   | Twenty-first Intersects           |
|        | 2104                | Deskins Robt                      |
|        | 2107                | Higgins F H                       |
|        | 2108                | Derringer Danl                    |
|        | 2109                | Toothman Chas S                   |
|        | 2110                | Near G C                          |
|        | 2111                | Villegas Nero                     |
|        | 2112                | Vacant                            |
|        | 2113                | Vacant                            |
|        | 2114                | Vacant                            |
|        | 2115                | Garcia Benj                       |
|        | 2116                | Vacant                            |
| aste   | 2117                | Haslett R M                       |
|        | 2118                | Benton J E                        |
|        | 2119                |                                   |
|        | 2120                | Geiger Max                        |
|        | 2121                |                                   |
|        | 2122                | Sanchez Carmen<br>Boehm Edw       |
| ects   | 2123                |                                   |
|        | 2123                | Lemken Henry                      |
|        | 01001               | De Rivas Y Jaen phys              |
|        | 2125                | Baltazer Jesus M<br>Gallagos John |
|        | 2127                |                                   |
|        | 2128                | Aguinaco Francisco                |
|        | 2120                | Mexican Baptist Ch                |
|        | 2129                | Morno Dolores                     |
|        | 2130                | Matney Benj F                     |
|        | 2130                | Mergan W P                        |
|        | 2132                | Alvrez Ramon P                    |
|        | 2133                | Vacant                            |
|        | 2134                | Evans C A                         |
| Mrs    | 2134                | Sanders Delbert                   |
| MI 1.3 |                     | Dykes Harvey                      |
|        | $\frac{2136}{2137}$ | Cain M J                          |
|        | 2139                | Yeager Fredk                      |
|        |                     | Meranda John                      |
|        | 2141                | Infant Ignatius                   |
|        | 2142                | Taylor Augusta L Mrs              |
|        |                     | Bro Brian M                       |
|        | 2143                | Dwyer Bridget Mrs                 |
|        | 4145                | Wilson Thos                       |
|        |                     | Twenty-third Intersects           |

Twenty-third Inters
Castro John
Asebeto Eleutrio
Flint Wm D
Giles Gillies
Paradez Raymond
Guadalupe School
Guy C D
McMahan Edw J
Silva Colleleno
Houston Geo
Gonzales Jesus
Pequeno Jose
Johann J B
Vc Conrddo
Vacant
Cordova Roy
Miller Frank H  $\frac{2303}{2309}$ 2309 2311 2313 2314 2315 2316 2317 2318 2319  $\begin{smallmatrix}2320\\2321\end{smallmatrix}$ 2322 2322 2323 2324 2326 2327 Miller Frank H Racer Robt E Ashpaugh Bert horse shoer Sotelo Frank Hines Columbus M 40 Sotelo Frank

2 Hines Columbus M

carp
Chagollan Robt
Ormelos Menio

44 Vacant

45 Swink & Loughrey
restr

48 Johnson Robt shoe
shine
Twenty-fourth Intersects

50 Southwest Blvd Intersects

48 Eaker F W

19 Iten Biscuit Co

30 Hogan John J

Monsignor

31 Roderiz Mendoza

48 Skelly Oil Co

40 Sacred Heart Catholic
Church
Twenty-sixth Intersects 2346 2348

2305

2504

2530 2533  $\frac{2534}{2537}$ 

2540

Twenty-sixth Intersects
McDonough Thos 2600 McDonough Thos 2601-07 Kansas City Elevator Mfg Co

Provident Mutual Life Insurance Company of Philadelphia Founded 1865



# TELEPHONE HARRISON YPES-NICKELTYPES-WAX Engraving Plant in Kansas City, Mo. 928-32 CENTRAL STREET ENGRAVI

#### McGEE-CONT'D

| 6015  | John G Lynn          |
|-------|----------------------|
| 6016  | Harry H Hodgson      |
| 6017  | Elmer E Wild         |
| 6020  | Wm K Trimble phys    |
| 6021  | Edw J Dougherty      |
| 6026  | Joseph W Howard phys |
| 6027  | L E Irwin            |
| 6032  | Thos A J Mastin      |
| 6036  | James F Cleary       |
| 6037  | Alfred Holtman       |
| 6101  |                      |
| 6121  |                      |
| 6127  | Claude D Williams    |
| 6135  |                      |
|       | Chas A Peake jr      |
| 6210  | A F Dittmar          |
| 6220  |                      |
|       | C J Sturgeon         |
| and 8 | 5th John Kornfeld    |

#### McGEE TRAFFICWAY

Continuation of McGee from Twentysecond s to Thirty-first

2200 Vincent Manfre confy
2200 Meiton Battery Service
2204 Benzo-Gas Motor & Fuel Co
filling Station
2209 Frank J Beurskens
2209 Tos Kean
2210 Clinton Tire Co
2213 Maggie Easter
2214 Hoole Tire & Repair Co
2219 Chas L Peters
2222-24 Kelly-Springfield Tire Co

\* TWENTY-THIRD
316-20 K C Jordan Co autos

\* TWENTY-FOURTH \* TWENTY-THIRD
316-20 K C Jordan Co autos

\* TWENTY-FOURTH
sw cor 24th Standard Cil Co filling
station
2406 General Tire & Rubber Co
2425 File Motor Co
2425 Serlis Motor Co
2425 Timken Roller Bearing Service
& Sales Co

\* TWENTY-FIFTH
2500 Reid-Stith Motor Co autos
2534 Lee Rubber & Tire Sales Co
2534 Republic Rubber Co whol tires

\* TWENTY-SIXTH
2610 Ever Ready Tire Service Co
2612 Lawrence Straus Motor Co
2619-21 Arthur Jacoby Furniture Exposition Co
2623-17 Haley Sign Co
2623 Klim Auto Brakes Specialties
2623-17 Haley Sign Co
2624 Twenty-Sixten
2706-08 Indiana Truck Co
2716-08 Records Motor Co
2710 J J Lawson & Co auto nainters
2716-22 Keyless Auto Lok Co
2716-22 Southwest Pump & Machy
Co
2716-22 Watson Stabilator Co of K C 2716-22 Keyless Auto Lok Co
2716-22 Southwest Pump & Machy
Co
2716-22 Watson Stabilator Co of K C
2720 Cyban Smith repr shop
2724 O S Klindworth flowers
2728 Monark Filling Station
2740-52 Corrigan Tire Co
2759 D'amond Refining Co filling sta
2760 National Refining Co filling station
2760-52 Corrigan Tire Co
2769 D'amond Refining Co filling station
2760 National Refining Station
2811 McDannold Tire Shop
2813 John Taylor Battery Supply Co
2815 James Battery Co
2815 Interstate Refineries Inc filling station
2824 Monark Filling Sta No 5
\* TWENTY-NINTH
COT 29th & White Eagle Oil Co filling station
cor 29th Sinclair Refining Co filling station
cor 29th Greenlease Motor Car Co
2920 Showers Auto Too Co
2921 Jack Evans garage
2933 J W Morgan restr
2935 Kinsov Tire & Repair Co
\* THIRTIETH
2900 Delev Tire Co
3002 Am Heater Corp
2002 Guardian Garbage Incenerators
2904 J A Mundy
2904 Andrew V King
2908 Lippman Motor Toggery
2908 S J Lippman
2911 All Car Service & Repair Co
2911 All Car Service & Repair Co
2911 All Car Service & Repair Co 3011 Hern Battery & Electric Service
3011 All Car Service & Repair Co
7012 Carrie E Willis
3012 Claude Jeter
3012-14 Elizabeth Ants
3012 Joseph B Boden

Katherine A Sykes Curtis S Mayhan Fritz Binder Claude Harrington John M Pruett Chas H Wright Porter E Flewellen Sami H Gourley C W Walkem Elmer A Johnson 3015 3018 C W Walkem
3023 Elmer A Johnson
3024 Victor C Cockran
3024-26 Day & Night Garage
3026 A C Brake & Seng Co
3027 E & F Cleaning & Dyeing Co
3028 Lynn E Bowman plumber
3030 Willis W Howe Co oil burners
3030 Example McKeighan water heat-3030 Edw E McKeignan water neac-ers
3030A L E Almon
3030 Monarch Metal Weatherstrip Co
3032 Sarah Bauerle
3032 Richd Ingram
3032 John D Hestand
3034 Lloyd B Bliss contr
3035 K C Power & Lgt Co sub sta-tion K C Power & Lgt Co sub station
Melvern E Neisler
Douglas W Clark vulcanizer
E A Reddick barber
Benj M Robb restr
Geo Drois tailor
Robt S Lee
Nathan Klausner
Philip Magazine clurs
Floyd Cunningham 3041 3042 MADISON AVENUE From 901 W Thirteenth s to Forty-eighth THIRTEENTH  $\frac{1305}{1305}$ 

THIRTEENTH
Wm Benard
Harry Brown
Ulysses G Griffin
Emma Fitzsimmons
Stephen D Foote
Gordon C Peake
Margaret Kelly
Wm H Bishop
Chas Betts
Delbert Ewing
Jessie Wright
Lucius M Hickman
Chas R Brown
Chas L Dabney
Georgin A Wills
W F Grigsby
Edw Pennington
John Webb
Richard Davis
FOURTEENTH  $1315 \\ 1315$ FOURTEENTH FOURTEENTH
John Shipley
Chrissie Nelson
F W Davis
Lew Witt
Ruth Murphy
Mary Kopp
Margaret Davern
Loran E Holland
Chas O Garner
John Daniel
Archie Guthrie
John J Gillespie
Fred Young
Kate Flanagan
Elizabeth Burke
Nola Chambers
Harvey Ream
Patk Ward
Martin Katalin
Ashton Moon
Rex Taylor
Wm Dwyer
Wm Dwyer
Wm Dwyer
Joseph Stinson
Oscar C Peters
John E Smith
John Tidona
James Guy
Otto R Blazier
W A Williams
Horace Stipes
Alvin Cramer
John B McCreight
Herbert L Kelley
James Sheer
T G Caton
Theo Monte
Henry Peters grocer
1/2 Chas Green
Fred Moss clnr
1/3 Geo Caldwell
Kovich & Stopo grocers
1/4 J F Shepard
SIXTEENTH
Lydia Bilye: John Shipley Chrissie Nelson  $1423 \\ 1424$  $\frac{1440}{1441}$ 1443 ½ 1445 | 1445 ½ 1447 1 1447 ½

1447½ J F Shepard

\* SIXTEENTH

1801 Lydia Bilve:
1602 Christop'er C Sing
1602 Chas Davis
1604 Melvin A Haskell
1606 John Sullivan

\* Fletcher Jacobs
1606 James Craig

Abraham Blankenbaker Mary Tillisch Ira Henderson Roxie Lanham Harry Antrovus A J Mock Matt Palian Robt Holland E T Watson Carl Kastner Geo F Thomas Louis Stopa Michl Kovich Wm Blaschun Goo's Indias Stopa Michl Kovich Wm Biaschun Levi L Holdiman Philip Ergovic Louis Dens Everett Bevelle Wm Warmholz Eugenia Sames Wm Hatcher Julia A Hutton Jacob Todd Harry W Pressler Fannie Goetze James H Higgins Geo P Best Lem Hicks Wm Shawgo John M Deuchler James Andersox Rolt L Meeks Nellie M Drown Frank Jackson Chas Whittier Arnold W Wyss Artie Tipton Harry Kuheim J R Carll Wm E Hoover Homer W Weston Anna Presman Cias Sokol contr Chas Stephens Wm Ditsch Katheryn Evans Frank Zollinger 1619  $1620 \\ 1622$  $\frac{1628}{1628}$  $\frac{1636}{1637}$ 1639  $1645 \\ 1627 \\ 1650$  $1653 \\ 1653$ Anna Fig.
Clas Sokol con...
Chas Stephens
Wm Ditsch
Katheryn Evans
Frank Zollinger
John F Boat
Jella Hottman
Wm H Violett
Wm E Spears
Swedish M E Church
Clarks Chapel M E Church
Fear Rev O A Johnson
Weisser Wm W
Saml Rostov grocer
Clarence E Gleason paste
Clarence E Gleason paste
Could be McAllister furniture
Sevente E Gleason
John Frice
Sevente E Gleason
Toolog E McAllister furniture
Sevente Dairy Products Co
Tia Homer Carlock
Tia Jennison
Thos Bowens
Thos Bowens
Tib Geo Bailey
Lew Watson
Toolog Bucket
Toolog Buck  $\frac{1654}{1654}$ Jo n Banks
Matilda Morgan
rear Jasper P Hope
Tramble Williams
Porter Norman
Wm McGee
Willie Ely
Andy Weber
Geo Washington
James Carlock
James Carlock
James Patterson
Wm Gray
Callie Beatty
Jawes Maddox
Geo Robinson 1750 Geo Robinson

\* EIGHTEENTH
and 18th Switzer School
1804 Harley L Dodson
1804 David W Dodson
1806 Tyson E Riley
1824 Harry Thomas
1824 Lizzle Felsburg
1826 Ma'el Robertson
1826 Larry Good
1828 Walter Smith
1828 Albert Clayton
1830 Alvy Cecil
1830 Robt Laughlin
1837 Alden N Rive lamp mfr
1840 James F Chinn
1840 John R Clevenger 1806 1824 1824 1826 1826

OTH 8 41-204 83-616

20-54**6** 83-**3316** 31-17**8** 

3-1088
54126
0-6717
3-6426
0-6717
3-6426
0-6737
3-6436
0-6553
3-4437
0-6554
0-6554
0-6554
0-6554
0-6554
0-6554
0-6554
0-6554
0-6554
0-6554
0-6554
0-6554
0-6554
0-6554
0-6554
0-6554
0-6554
0-6554
0-6554
0-6554
0-6554
0-6554
0-6554
0-6554
0-6554
0-6554
0-6554
0-6554
0-6554
0-6554
0-6554
0-6554
0-6554
0-6554
0-6554
0-6554
0-6554
0-6554
0-6554
0-6554
0-6554
0-6554
0-6554
0-6554
0-6554
0-6554
0-6554
0-6554
0-6554
0-6554
0-6554
0-6554
0-6554
0-6554
0-6554
0-6554
0-6554
0-6554
0-6554
0-6554
0-6554
0-6554
0-6554
0-6554
0-6554
0-6554
0-6554
0-6554
0-6554
0-6554
0-6554
0-6554
0-6554
0-6554
0-6554
0-6554
0-6554
0-6554
0-6554
0-6554
0-6554
0-6554
0-6554
0-6554
0-6554
0-6554
0-6554
0-6554
0-6554
0-6554
0-6554
0-6554
0-6554
0-6554
0-6554
0-6554
0-6554
0-6554
0-6554
0-6554
0-6554
0-6554
0-6554
0-6554
0-6554
0-6554
0-6554
0-6554
0-6554
0-6554
0-6554
0-6554
0-6554
0-6554
0-6554
0-6554
0-6554
0-6554
0-6554
0-6554
0-6554
0-6554
0-6554
0-6554
0-6554
0-6554
0-6554
0-6554
0-6554
0-6554
0-6554
0-6554
0-6554
0-6554
0-6554
0-6554
0-6554
0-6554
0-6554
0-6554
0-6554
0-6554
0-6554
0-6554
0-6554
0-6554
0-6554
0-6554
0-6554
0-6554
0-6554
0-6554
0-6554
0-6554
0-6554
0-6554
0-6554
0-6554
0-6554
0-6554
0-6554
0-6554
0-6554
0-6554
0-6554
0-6554
0-6554
0-6554
0-6554
0-6554
0-6554
0-6554
0-6554
0-6554
0-6554
0-6554
0-6554
0-6554
0-6554
0-6554
0-6554
0-6554
0-6554
0-6554
0-6554
0-6554
0-6554
0-6554
0-6554
0-6554
0-6554
0-6554
0-6554
0-6554
0-6554
0-6554
0-6554
0-6554
0-6554
0-6554
0-6554
0-6554
0-6554
0-6554
0-6554
0-6554
0-6554
0-6554
0-6554
0-6554
0-6554
0-6554
0-6554
0-6554
0-6554
0-6554
0-6554
0-6554
0-6554
0-6554
0-6554
0-6554
0-6554
0-6554
0-6554
0-6554
0-6554
0-6554
0-6554
0-6554
0-6554
0-6554
0-6554
0-6554
0-6554
0-6554
0-6554
0-6554
0-6554
0-6554
0-6554
0-6554
0-6554
0-6554
0-6554
0-6554
0-6554
0-6554
0-6554
0-6554
0-6554
0-6554
0-6554
0-6554
0-6554
0-6554
0-6554
0-6554
0-6554
0-6554
0-6554
0-6554
0-6554
0-6554
0-6554
0-6554
0-6554
0-6554
0-6554
0-6554
0-6554
0-6554
0-6554
0-6554
0-6554
0-6554
0-6554
0-6554
0-6554
0-6554
0-6554
0-6554
0-6

|                        | • • • • • • • 66102  |   | 400             | NO. D. E.L.   | Т                  | N 21ST PL   |
|------------------------|--|---|-----------------|---|--------------------|---|
| 100                    | NP   | 31 Ken Wacker 93 913 - 371 - 8037   | 420             |   |                    | 5 1037NP<br><b>ACON ST INTS</b>   |
|                        | MALE AVE INTS<br>MARKIN AVE INTS   | 33 Toribio Moran 98 913 - 342 - 6753<br>34 W G Hitchcock 89 913 - 321 - 7471  |                 | Joseph Davis  | 120                | 0 Jacky King 11 816-471-7376  |
| - Service<br>- Service | MINISKY AVE INTS   | D L Nicholson 89 913 –342 – 4130  |                 | Joseph H Davis - 816 - 231 - 6859<br>39 RESIDENCE   | 120<br>120         |   |
|                        | DIOMEE AVE INTS  | 37 Brad Lytch 913 -342 -3262<br>40 41   |                 | MI AATH TER   | 120                | 3 M Allen 816 - 471 - 3374  |
|                        | Baniel Kuhicki 27 913 - 342 - 0519   | 1 42 W URIZ LL 913-3/1-3102   |                 | W 20TH TER 64108<br>BI S of 1200 20th W   | 1                  | William T Eckart . 11 816-471-8233<br>Andy Hanson 98 816-471-4886   |
|                        |  | 45 C Vaughn   | i               | 1200- 1399 CT 30 \$EE26   | 1                  | Chas E Houston Jr - 816 - 283 - 3628  |
|                        | Mesandra Corral . 98 913 –321 – 0670   | 48 NP   | - HO            | DLLY ST INTS  | 120                |   |
|                        | ######################################   | 49 Apartments A Ron Russell 11 913 -621 - 4981  | 120             | 11 S A Harris 96 • 816 - 283 - 0844   | 120                | 5 D Luse  |
|                        |  | - RIDGE AVE INTS  | 120<br>120      | 13 1205NP   | 1200               | David Luse  |
|                        |  | 50 Martin Paz   | 120             | 17 NP   | 1207               | 7 Carl N Darr 91 816 – 472 – 7386   |
|                        | Dop S Yeon II 913-621-2611   | 54 M C Canady 98 913 – 342 – 5158   | 120<br>121      | 9 Kenneth Peddycoart 89 ● 816 –842 – 5547<br>0 1211 1212 1213 . NP  | 1208               |   |
|                        | Fiber to Sufa  | 57 Nick Latas71 913 – 281 – 2095<br>58 64 67 68 70 NP   | 121             | 4 1216 1217 NP  | 1210               | 0 Greg Ripee 98 816 -421 - 3169   |
| No trans               | NP   | 71 Robin Sullivan 98 913 - 371 - 7104   | 121<br>121      | 8 M E Sparks 97 • 816 -842-2053   | 1211               | Lee Rippee 88 816 -474 - 7697<br>1 C C Hendricks 95 816 -221 - 3459   |
|                        | Honry H. Hunter 71 913 - 342 - 7418  | 74 NP<br>77 Lloyd M Ruttan 60 913 –281 – 0597   | 122             | NP  | 1 :2:5             | 2 P htzgerald 92 816 – 221 – 3779   |
|                        | , , , , , , , NP   | 80 62NF   | 122<br>122      | 1 Samuel Ibarra 97 • 816 –471 – 5652<br>5 Samuel Ibarra   |                    | 5 Jeff H Miller - 816-421-3363  |
|                        | ######################################   | 85 William M King 65 913 - 342 - 3417   | 122             | 6 Emma L Sparks 86 • 816 -471 - 1289  | 1216               | 6 H J Thornsberry .70 816 -842 - 5395   |
| alos ada               | Att M Jones  | 86 James J Mullins 90 913 – 281 – 2930<br>89 Erika Jackson 96 913 – 321 – 1792  | - M             | <b>ERCIER ST INTS</b><br>3. Julian Florez Jr., 94 • 816 -842 - 9175   | 1218               | 8 V B Martin 89 816 -421 - 3484   |
|                        | W 6 Jones 96 913 –342 ♦ 5585   | Raymond Jackson . 86 913 - 321 - 3463   | 130             | 6 1307 NP   | 1219<br>1220       | 9 Elbert C Tennison .95 ● 816 –842 – 9089   |
|                        | NP   | I 94 Dawn Deichler 98 913 – 371 – 7334  | 131<br>131      | 1 Alma R Garcia 97 816 – 421 – 0767   | 1222               | 2 James Tennison . 65 816 -842 - 6646   |
|                        | MANAGEON BLVD INTS   | 96 J Winters 1 913 - 371 - 7617<br>100 * Ks-State Nati Grd 92 913 - 621 - 2134  |                 | 7   | 1223               | 3 1224 1225 NP  |
|                        | W JERSEY AVE INTS  | * Ks Army Natl Grd 94 913 -342 - 9143<br>* National Grd St . 92 ⊙ 913 -621 - 2134   |                 | 2467 AVF  | 1227               | Wendy S Schindler 11 816-842-3424   |
|                        | ••••• 66104  | - BUNKER AVE INTS   | From            | E 21ST AVE 64116<br>m 2100 Burlington E   | 1228               | 3 John H Jones 88 816 – 221 – 9276  |
|                        | # Stoon  | • 66106   |                 | North Kansas City   | 1231               | Howard 0 Wills 97 816 -842 - 5598   |
|                        | NP NP 13 Fichardson 84 913 – 371 – 6099  | 2000 Hurley Cook71 913-236-7739   |                 | 1- 1499 CT 201 \$DH 7 *1st Untd N Ks Cty 97 816-842-3944  | 1232<br>1234       | Z 1233 NP   |
|                        | France L Whiters . II 913-342-5924   | - SHEARER RD INTS<br>2001 Todd Rickels 96 913-362-2964  | - CL            | AY ST INTS  |                    | D McDaniel  |
|                        | Final Whiters II 913-3/1-6099<br>1 Convey  | 2008 G Mills 95 913 – 262 – 7532  | 20              | 1 × McConnell J L DDS 97 816-842-2235<br>4 × Paks Altrins&Dry 83 816-221-3219   | 1235<br>1237       | 5 Homer H Stoltzfus 83 816 – 474 – 5677   |
|                        | Tai M Smith 88 913 - 371 - 1151  | 2012 Raymond G Lova 69 913-236-5315   | 30              | 6× Avaion Mssq Thrpy 98 816-221-0511  | 1400               | F C Johnson Jr . 92 • 816 -842 ♦3263  |
|                        | * * * * * * * * NP   | 2015 Robert A Webber 68 913-831-1127  | - SV            | 8★ Milinum Technology 97 816-471-6385<br>VIFT AVE INTS  | 1401               | NP  |
|                        | VAE MIS  | 2020 J W Stone 97 913 – 262 – 7157  | 31.             | 5 Jeff Barton 816 - 421 - 4177  | 1405               | Judith Mendenhall 98 816 - 221 - 1907   |
|                        | Mortis Leapheart 68 913 -371 - 0137  | I lack \#/ Stone  |                 | G L Norton  | 1408               |   |
|                        | Maris Leapheart .68 913 -281 -0743 Maris Leapheart .68 913 -371 -0137 The A Brower Jr .71 913 -342 -7617 See 2512 NP   | 2033 leff Lumley 89 913 921 0044  | 40              | 5 Eual O Ray 91 816 – 842 – 9383  | 1413               | 8 Victoria Meier 🞞 816 –842 – 0087 - 💆  |
|                        | Marcy J Carrillo . II 913 –342 – 1597  |   | - FA            | YETTE ST INTS<br>NTRY ST INTS   | 1416               |   |
|                        | Milory J Carrillo . II 913 – 342 – 1597<br>Milory  | 2038 Gregory Quaas . 78 913 -432 -4194<br>2042 J E Mendenhall . 96 913 -432 -2406   | - HO            | WELL ST INTS  | 1420               | Eldon Sexton 92 816 -842 - 6465   |
|                        | Broke Brown = 913 – 321 – 4914   | 62 RESIDENCE 3 BUSINESS   | = IR(           | ON ST INTS<br>OX ST INTS  | 1421               | Haydee Bird 98 816 - 421 04427<br>Lynn E Arnett 72 816 - 421 03728  |
|                        | NP Nacine Johnson .93 913-342-8722   | ● W 20TH ST 64108   | 80              | 5 806 NP  | 1425               | Lynn E Arnett 72 816 - 421 03728 Wm Biggerstaff 86 816 - 474 - 0593   |
|                        | Manual Waterlaneous 147 012 271 4671   | From 2000 Main W  | 807             | 5 806   | 1428               | Eladio M Estrada . 74 816 -842 - 3059   |
|                        | Ala Livis  | 400- 949 CT 29 \$ED26   | 000             | 3 NP  | 1432               | Horene Estrada . 74 816 – 842 – 3059 (  |
|                        | Corrick Table  | 950— 1299 CT 30 \$EE26<br>117★J&E Products Inc 97 816—842—1914  | 809             | Jeff Barton 816 -421 - 4168<br>R A Hendrickson . 93 816 -842 - 5507   | 1433               | NP  |
|                        | Corrick Tallie 98 913 - 342 - 6991   | ★ Office Care96 816 –221 –6680  | 812             | 2 K L Freed   | 1436<br>1437       | Harry L Nolte60 816 – 221 – 9749 ■  |
|                        | Marie A Thompson 88 913 -342 - 2431  | ★ Rainen Bus Intrrs 97 816 -842 - 7368<br>★ Rainen Office Care 97 © 816 -221 - 6680   | 813             | K E Hollis 70 816 –842 – 3069<br><b>3 Apartments</b>  | 1440               | S L Martin 90 816 -474 - 6571   |
|                        | Se E Fowler 77 913 – 281 – 0319<br>834 2628 2629 . NP  | * US Ofc Furn Cirnc II 816 -471 -6200<br>* US Ofc Furn Rntls 98 ⊙ 816 -842 -7368  | 3               | S E Epperson 94 816 - 471 - 6965  | 1441               | W K Fronk 93 • 816 -842 - 7218<br>Twyla H Wood 84 816 - 283 - 3121  |
|                        |  | × US DIC Furn Antis 98 © 816 -842 -7368<br>- WYANDOTTE ST INTS  | 814             | E M Louthain 95 816 – 421 01425<br>Herald A Martin 64 816 – 842 – 4176  | ''''               | 154 RESIDENCE 5 BUSINESS  |
|                        | McGriney Jr 71 913-621-5048  | 222★ Aust Jim Advtg . 89 816 – 421 – 1000<br>★ Charter Mktg Grp 89 © 816 – 421 – 1000   | 817<br>818      | Charles Sioan 97 816 - 421 - 1645   |                    | 24.07.07  |
|                        | 6.7 Johnson 96 913 -342 - 5722   | * Charter Mktg Grp 89 © 816 – 421 – 1000  <br>* Charter Rsrch Corn 92   816 – 221 – 1014  | 820             | L Keltner 97 816 - 221 - 3595   |                    | 21ST CT 66106<br>W of 1900 21st S   |
|                        | 2842 2849 NP   | * Charter Rsrch Corp 92 816 - 221 - 1014<br>* Kit Lueg Design 90 816 - 221 - 7700   | 821<br>F        | Apartments  | ' "                | 1900- 2099 CT 428 SDD15   |
|                        | NP 913 -342 - 3927   | - SOUTHWEST BLVD INTS<br>- CENTRAL ST INTS  | 823             | J A Breen 96 816 -842 - 2116<br>Greg Duran  | 1901               | 3000- 3099 CT 434 \$ED15  |
|                        | Male Price 97 913 – 342 – 3927   | 300 NP<br>316★ Aries Installation 74 816 – 471 – 5885   |                 | Raymond L Frump 11 816-471-7825<br>V W Richardson 97 816-842-9688   | 1904               | Josef P Meditz 79 913 -831 ◊4283  |
|                        | NP 913 -621 - 0731   | - BROADWAY ST INTS  | 825             | Apartments  | 1905<br>1909       | Dolores Herrera 98 913 - 722 - 5253<br>Frank R Blazevic . 80 913 - 831 - 3517   |
|                        | 0 C Ha   | - WASHINGTON ST INTS  | 4               | William Bright 96 ● 816 – 842 – 3288<br>L A Hammond 94 ■ 816 – 421 – 3415   | 1912               | Lawrence J Bale . 60 913-831-4284   |
|                        | NP 313 343 7550  | 500 NP<br>502 Jose Beltran 95 816 – 221 – 1442  | 826             | .leff Rarton  | 1917<br>1918       | R W Stambaugh 82 913 - 262 - 0057<br>Roscoe I Dean 66 913 - 831 - 4282  |
| . /                    | NP   913 - 342 - 7559   NP   913 - 342 - 7559   NP   913 - 321 - 6985   NP   913 - 321 - 6985   NP   NP   NP   NP   NP   NP   NP   N   | 504 Mana Mova 96 816-471-3608 E   |                 | Delores Becker 98 816 -221 - 0219<br>Ken Cross 11 816 -842 - 8411   | 1924               | Thomas E Wagner 94 913-677-5071   |
|                        | Branch Mosley 98 913 – 321 – 6985  | 506 NP<br>508 R Ortiz 97 816 -471 - 0971<br>510 Alegandro Beltran . 94 816 - 842 - 6004   | 827             | Apartments  | 1925<br>1930       | Charles U Weldon . 61 913 – 831 – 4287  |
| - Standard             | C Michigan   | 510 Alegandro Beltran .94 816 -842 - 6004   | 3               | A Betancourt 816 - 842 - 5985<br>Barbara Floyd 97 816 - 842 - 4393  | 1936<br>1941       | Donald Pluff 84 913 -677 - 2429   |
|                        | Lance Brown Jr . 88 913 – 321 – 5209   | 512 Antonio Guillen 98 816 - 842 - 8057<br>514 Martin Gomez 95 816 - 471 - 8528<br>516 518  | ,               | Barbara Floyd . 97 816 -842 - 4393<br>Brooke Lewellen . 11 816 -842 - 4889<br>B Presley . 75 816 - 221 - 1554   | 1946               | Andrea Thornton 97 913 -262 - 3736  |
|                        | Carta Ecitiey 95 913 - 371 - 0165  | 516 518 NP - PENNSYLVANIA AVE INTS  | 828             | Jeff Smith 95 816 -471 - 0065   | 1952<br>3014       | Wayne Holwick 69 913 - 831 - 2721   |
|                        | <b>8 E Parker</b>  | - W PENNWAY ST INTS   | 829             | Jeff Smith  | 3019               | Randy Humphrey 11 913 789 9872  |
|                        | NP Shine Reed  | - JEFFERSON ST INTS   | 830             |   | 3020<br>3021       | ⊔sa Monsees • 913 -671 - 8018   |
| Ž.                     | NP 913 –342 – 7084<br>NP 913 –342 – 1511   | 713 John H Goodson 70 816 -421 - 1427   | 2               | Shannon Cousins . 38 816 -842 - 2027<br>Shannon Cousins . 1 816 -842 - 7821   | 3024               | Leon Demoret 85 913 – 362 – 1281  |
| - %                    | WESTINE Strimons . 72 913 -342 - 1511  | 715 Hosa M Corona 98 816 – 842 – 6284   717 Mayola Arquello 95 816 – 221 – 7908   | 5               | Wayne Ebert 94 816 - 471 - 3742<br>C. Filenbarger 99 815 - 471 - 3742   | I 3030             | David W Carey 73 913 - 236 - 6112<br>Jas F Millholland . 76 913 - 831 - 0477  |
| 1                      | NP 913 -621 -3418 10 8cot 80 913 -621 -6725  | - SUMMIT ST INTS  |                 | Amanda Cousins 98 816-842-2027<br>Shannon Cousins II 816-842-7821<br>Wayne Ebert 94 816-471-3731<br>C Ellenbarger 98 816-471-1331<br>Mark Parker - 816-421-4103 | 3036               | 3037 NP<br>23 RESIDENCE   |
| 46500                  | 3000   | 820 * Ks City Lbry&MD 93 816-871-7910<br>* Ks City Lbry&MD 93 816-871-7912  | <b>832</b><br>C | Eugene P Asav Sr 97 816 – 221 – 4464  |                    | LO REGIOEIVEE   |
| - 1                    | NP . NP  | ★ Ks City Mssr Pub 94 © 816 -871-7912  - MADISON AVE INTS   | В               | B Baldwin   |                    | 21ST PL 66102   |
|                        | NP 913 -621 - 6847   | - RAITIMORE AVE INTO  |                 | S Blough 97 816 - 221 - 2015  | 1 Bi               | W of 1000 10th N<br>1000- 1099 CT 416 \$E.C23   |
|                        | NP NAME OF THE PARTY OF THE PAR | - HOLLY ST INTS 1201 1203 1205 1207 NP 1211 F Moreno  | D<br>833        | S Blough 97 816 - 471 - 0097<br>Margaret Porter 98 816 - 842 - 6940<br>Apartments   | 1000               | 2600- 2899 CT 404 SF R23  |
|                        | 300 3011 3013 . NP   | 1211 F Moreno 96 816 -221 -7251   | 4               | Reed Braden 94 816 -471 - 3046  | 1010               | 1011 NP   |
|                        | 504 5035 NP  | 1214 1215 NP  |                 | Reed Braden   | 1014               | K S Ham 89 913 – 321 – 9424   |
|                        | 3011 3013 NP<br>17 5119 3023 NP<br>17 5219 3023 NP<br>17 5219 3023 NP<br>18 913 -621 - 4733<br>Williams 96 913 -321 -2271<br>18 92 913 -371 - 2617<br>18 92 913 -371 - 2617  | 1217 Maria Martinez = 816-221-9162 I  | 1               | David P Simpson . 93 816 -842 - 6132  | 1018               | NP<br>Edward C Welty . 63 913 – 371 – 5965  |
|                        | Williams 92 913 – 321 – 2271   | 1221 1223 NP<br>26 RESIDENCE 14 BUSINESS  | 835             | Margaret Hunter . 85 816 - 283 - 0918   | 1028               | Edward C Welty 63 913 - 371 - 5965<br>Emma J Grant 89 913 - 321 - 5073<br>S Williamson 98 913 - 621 - 0790                |
|                        | 3943 3044 NP   |   | 836<br>1000     | NP  | - STAT             | 5 Williamson 98 913 –621 – 0790<br>TE AVE INTS  |
|                        | NR 913 -321 - 3282<br>3057 3060 . NP<br>172 3075 3094 . NP<br>189 3090 3094 . NP   | E 20TH TER 64127  |                 | Susan I Bays 85 816 -472 -4349  | •                  | 66104   |
| - 3                    | W/: 5084 NP  | 3000- 3399 CT 33 SE.E28   | 1001<br>1005    | K G Weeks 83 816 - 221 - 7951   | 2609               | Sarbaick Harris NP 012 242 0200   |
|                        |  | 3002 Alonzo Williams93 ● 816 – 483 – 8836<br>3008 3009 3012 NP  | 1006            |   | 2636               | Sherl Canady  |
|                        | AVE BUTS NP  | 3014 Francisco Camacho 98 816 -231 - 3679   | 1007<br>1008    | leff Foreschler 90 916 471 5063   | 2637<br>2647       | Eric Barnett  |
|                        | 2 BUSINESS   | 3015 3017 NP<br>3018 Frank Buford 64 • 816 – 231 – 5573   | 1010            | M Smith 816-471-3468  | 2703               | Sedwick Harris  |
|                        | <b>2011 ST</b> 66102   | 3019 3022 NP  | 1011            | M Smith . — 816-471-3468 NP Sherri Mayhle . 97 816-471-4197 John Moore . 81 816-421-1257 Pat Merrill . 79 816-421-0131  | 2706<br>2708       | U HERIGERSON 85 913 – 342 – 0058<br>D Locke   |
|                        | Control Ave S  | 3023 3027 3030 3033 . NP  | 1014<br>1015    | John Moore 81 816 – 421 – 1257<br>Pat Merrill 79 816 – 421 – 0121   | 2711<br>2712       | D Locke   |
|                        | 200 CT 422 \$ED23  | WALROND AVE INTS  | 1016            | Lisa Gonzalez 94 816 -471 - 3544  | 2712               | S Looney - 913 -281 -4386   |
|                        | NP \$0015  | 3200 NP<br>3202 Quneasha L Cole II 816 –483 – 1925<br>3206 3207 3208 3211 NP  | 1017<br>1018    | Annelia M Wallace 98 816 421 _ 2072   |                    | S Looney - 913 - 281 - 4386<br>Brenda Stallings 96 913 - 342 - 4339<br>Clarence Barnhardt 98 913 - 321 - 9062             |
|                        | NP 13-281-4339   | 3206 3207 3208 3211 . NP<br>3214 3216 3217 3227 . NP  | 1019            | 1020 1021 NP<br>Todd Schram 93 816 -283 - 0943  | 2716               | Jessie Fairrow 11 913-321-9062  |
|                        | 913-371-8083   | - COLLEGE AVE INTS  | 1022<br>1023    | David Maloy = 816 - 421 - 1904  |                    |   |
|                        | Larry R Smith 93 913 -621 - 3848   | 3301  | 1024<br>1025    | David Maloy = 816 -421 - 1904<br>Richard Wright = 816 -842 - 5245<br>NP   | 2724               | Tony Kelley   |
|                        | 66102  Correl Are S  1 - 193 CT 422 SED23  SDD15  Sol Exthem   | 2206  | 1026            |   | 2728               | Wilda Mitchell 95 913 – 281 – 4019 D Noel 1913 – 371 – 1580 Tracy Butcher 1913 – 342 – 5210 A K Paige 71 913 – 371 – 0874 |
|                        | NP 513-342-5169  | 3307 Joelonda Gallagher II 816 - 241 - 5067 3315 NP Birdie Jackson 74 816 - 231 - 3387 3319 Josh C Young 64 • 816 - 483 - 2082 3321 Sharon Bailey II 816 - 920 - 5283 3326 L E Webb II 816 - 231 - 1391 | 1027<br>1028    | NP<br>Duane Marusarz88 ◆ 816 –221 – 6835  | 2730<br>2740       | Tracy Butcher   |
|                        | McColum .85 913-621-0043   | 3317 Birdie Jackson .74 816 –231 – 3387<br>3319 Josh C Young .64 • 816 –483 – 2082  |                 | Mike Marusarz 98 816 – 421 – 5614 [   | 2744               |   |
|                        | 913-621-2699   | 3321 Sharon Bailey 1 816 -920 -5283   | 1029<br>1030    | Jennifer Waters 96 816 – 221 – 1217<br>1031 1032 NP   | 2746<br>2748       | Versie Wilson   |
|                        | 62 913 -321 - 8730 NP  | 3326 L E Webb   | 1033            | 1031 1032 NP<br>J R Pritchard 94 • 816 -842 - 7443<br>Jerry Bresheam 916 471 5035   | 2752               | Versie Wilson II 913 - 281 - 5639<br>2750 NP<br>Scliea Christwell II 913 - 342 - 3815<br>D E Jones 79 913 - 342 - 6872    |
|                        | Copyright Information on this page   | may not be reproduced or entered into any computer system   | in any          | Jerry Breshears 91 ● 816 –471 – 6076<br>manner whatsoever except with the prior written   | 2754<br>authorized | consent of the publisher.   |

| E 20TH ST  | PAGE 30 COL   | E'S 1997-1998 KANSAS CITY  | E 21ST AVE  |
|--|---|--|---|
| 3316 M 64127   | 334 NP<br>336 Dale F Maunin 78 321 – 9294   | ● S 20TH ST K 66102  | 3008 3009 3012 3014 NP<br>3015 NP •   |
| 3324 NP 3327 Lawrence Flemons  | 339 Frank Jaksa 59 621-7111<br>341 NP<br>— ORVILLE AVE INTS   | From 2000 Central Ave S<br>1— 199 CT 422 \$ED23  | 3017  |
| 3329   | - SANDUSKY AVE INTS   | 2000- 2099 CT 428 \$D.D15<br>2 4 6 NP<br>9 Chris Goode   | 3019 T Dillard  |
| BALES AVE INTS     ASKEW AVE INTS  | 610 V Unseld 92 342-0508<br>612 K Norbury - 342-0519<br>616 NP<br>622 Max E Wines Jr 56 321-7215<br>624 NP  | 10 11 NP 14 Larry R Smith93 621-3848   | Substitute  |
| 3600 3602 3603 NP<br>3604 William H Reynolds 88 ● 241-2044<br>3605 NP  | 622 Max E Wines Jr 56 321-7215 624 NP  - BARNETT AVE INTS   | 19 Wayne Richardson 64 342-5169  | 3202 3206 3207 3208 . NP  |
| 3605   | 701 Latia Bailey  | 23 NP<br>24 J C Smarker 62 321 – 8730  | 3211  |
| CLEVELAND AVE INTS     JACKSON AVE INTS  | Sandra Charles  | 25 NP<br>26 Robert B Hinkle 68 371-7981<br>31 Ken Wacker 93 371-6863   | COLLEGE AVE INTS  |
| = SPRUCE AVE INTS 4304 NP ◆ 4306 James Keys II ◆ 2310764   | Sanura Charles  | Ren Wacker   S3   371   -7981  | 3301 NP<br>3303 E Brown – 241–8333<br>3305 3307 3315 NP   |
| 4304   | Siwook Kim  | 37 Cc Clark  | 331/ Birdie Jackson   |
| - KENSINGTON AVE INTS 4400 Patricia Becker 78 231 – 1788 4401 NP   | Siwook Kim   12   021-3227     Dae K Lee   1371-8385     Roger Mendoza   1371-8220     Burt Newman   1621-3228     Hoang Nguyen   - 321-3475     Jinhee Noh   1621-2557     Mike Schneller   1621-1589     K Serigary   1242   0992 | — WIESON BEAD MILS   | 3321  |
| 4405 Margaret Brockman   | Jinhee Noh  | - OAKLAND AVE INTS 48 NP 49 Apartments   | - INDIANA AVE INTS - JACKSON AVE INTS 4200 NP   |
| 4411 Otifia Madra  | Mike Schiller   | A Dorothy Frazier  | 4200 NP<br>4208 Roy Crossland ユ 920 – 5502<br>39 RESIDENCE  |
| ## KENSINGTON AVE INTS ## 400 Patricia Becker  | Jung M Woo  | 57 Nick Latas  | ● W 20TH TER M 64108<br>1 BI S of 1200 20th W   |
|  | ★ Onnily Intrnti Ctr  | 58 64 67 68 70 71 . NP<br>74 NP<br>77 Lloyd M Ruttan 60 281-0597   | 1200- 1399 CT 30 \$EE26<br>- HOLLY ST INTS<br>1200 NP   |
| LAWN AVE INTS<br>4807 V L Brandenburg 56 241-9681<br>4809 Dovle G Riddle 66 ● 483-3336   | 800 Henry H Hunter  | 80 Shelby Bailey   | 1200  |
| 4807 V L Brandenburg   | 1315 Wayman Howell90 321-1814<br>1316 Alice M Jones96 321-3826  | 85 William M King 65 342-3417<br>86 James J Mullins 90 281-2930<br>89 Amanda Jackson 96 321-1792   | 1206 John S Harris  |
| 4300 Allieu D Diubeck // # 241-3//4  | Joey Jones  | Raymond Jackson 86 321-3463  <br>96 NP   | 1210 1211 NP<br>1212 NP   |
| 4904 Ervin Fish  | - WASHINGTON AVE INTS   | ■ RIDGE AVE INTS  100 ★ Ks State Nati Grd96 342-7498  ★ Ks State Nati Grd95 621-4251  ★ Ks State Nati Grd92 621-2134  ★ Ks Army Nati Grd94 342-9143      | 1213 1214 1216 NP<br>1217 Mary J Hernandez  |
| 4907 4911 4915 4920 . NP<br>4925 4927 NP<br>4929 J Myers 231-1095  | - INTS - OAKLAND AVE INTS - FREEMAN AVE INTS  | ★ Ks State Natl Grd 92 621-2134  <br>★ Ks Army Natl Grd 94 342-9143  <br>★ Ntnl Guard St Ks 92 ○ 342-7498  | 1219 John Chavez  |
| 4901 4902 NP 4904 Ervin Fish 86 ◆ 231 – 3352 4906 Y Neale Gonzalez 12 241 – 6964 4907 4911 4915 4920 NP 4925 4927 NP 4929 J Myers NP 4933 4937 NP 4943 Jack Slane 81 241 – 8440 ■ BRIGHTON AVE INTS  | ■ NEW JERSEY AVE INTS   | ★ Ntnl Guard St Ks 92 ○ 342 – 7498<br>★ Ntnl Guard St Ks 92 ○ 621 – 2134<br>■ BUNKER AVE INTS  | 1203  |
| - POPLAR AVE INTS - QUINCY ST INTS   | 2400 2404 NP<br>2405 R J Richardson 84 371-6099<br>2406 Brenda Whiters 93 321-4566  | 2000 Hurley Cook   |   |
| 5103 C Serrone   | 2407 S Conway 621-6252  | - SHEARER RD INTS 2001 Todd Rickels  | 1303   Julian Florez Jr   34   842 - 9175     1306   Rudy Nieto   94   842 - 8051     1307   1311   Alma R Garcia   |
| <ul> <li>HARDESTY AVE INTS</li> <li>DRURY AVE INTS</li> <li>LAWNDALE AVE INTS</li> </ul>   | 2413 Betty Briggs 96 621-2197<br>2414 Nikia D Smith 88 371-7416   |  |   |
| 5502 Van Baxley  | Taj M Smith   | 2015 Robert A Webber 68 831-1127 2019 Donald I Rowland 65 262-8078 2020 J W Stone H 262-7157 Jack W Stone 81 262-9204 2029 M 14 M 2020 NP                | ● E 21ST AVE M 64116<br>From 2100 Burlington E  |
| — TOPPING AVE INTS 5800 NP 5801 Fawn Cutchlow \$\mathcal{U}\$ 483-3895   | 2503 Morris Leapheart   | 2029 NP<br>2033 Jeff Lumley 89 831-0944  | North Kansas City 1- 1499 CT 201 \$DH 7 - CLAY ST INTS  |
| 5803 Linda Bowls 93 483-8428   | 2516 M Kirk   | 2033 Jeff Lumley 89 831 – 0944<br>2034 E C McGill Jr 78 262 – 1892<br>2038 Gregory Quas 78 432 – 4194<br>2042 J E Mendenhall 96 432 – 2406               | 201 ★ McConnell J L DDS . ☐ 842-2235<br>212 Thomas W Lona   |
| 5807 Eriana P Fianagan   | 2520 2522 2602 2604 . NP<br>2608 Angeline Johnson93 342-8722<br>2609 2610 . NP  | 60 RESIDENCE 6 BUSINESS  W 20TH ST M 64108   | 306 James R Marshall  |
| 5811 S Manny   | 2612 Alla Lewis   | From 2000 Main W<br>1- 398 CT 31 \$EE27  | 308★Milnnm Technology . ☐ 471-6385<br>315 G L Norton ☐ 471-3172<br>■ ERIE ST INTS   |
| 5814 5815 5816 5817 NP<br>5818 5819 5820 5821 NP<br>5822 Gary Edwards 88 231-4950  |   | 950— 1299 CT 30  | 405 Eual O Ray 91 842-9383  - FAYETTE ST INTS   |
| 5818 5819 5820 5821 NP 5822 Gary Edwards 88 231-4950 Mae E Edwards 95 241-8186 5823 NP 5824 P L Carpinter 11 483-8749 Dawn Kopecky 1231-4816 5825 Angela Robins 96 483-6748 5826 NP 5827 F Clemmons 96 483-1339 5828 5829 NP 5830 A T Sasser 11 241-4138 5831 Gloria Tatum 96 231-5805 5832 5833 5834 NP 5836 Hilton Simien Jr 920-6065 5838 NP 5840 Bernice Gipson 96 231-8634 5842 S644 NP 5846 Michael Mitchell 95 241-2890 | 2623  | = BALTIMORE AVE INTS<br>117★J & E Products inc 842-1914<br>★ Office Care   | GENTRY ST INTS     HOWELL ST INTS     IRON ST INTS  |
| Dawn Kopecky   | 2629 2630 2632 2635 . NP<br>2636 NP<br>2639 Jesse McKinney Jr 71 621-5048   | * Rainen Office Care 14 0 221 - 5000<br>* Rainen Rents 12 842 - 7368<br>- WYANDOTTE ST INTS  | 805 806 NP<br>807 David S Bringus   |
| 5826   | 2639 Jesse McKinney Jr 71 621-5048<br>2640 2642 NP<br>2643 Maggie McDaniel 68 621-1615<br>2645 C V Johnson  | 222 * Aust Jim Advtg 89 421 – 1000<br>* Buckley Michael 90 842 – 0959  | Chris Jenkins 421-7725 Ralph H Martin   |
| 5830 A T Sasser  | 2645 C V Johnson 96 342-5722<br>2646 2648 2649 NP<br>- LONGWOOD AVE INTS  | ★ Charter Mktg Grp . 89 ⊙ 421 – 1000<br>★ Charter Risch Corp . 92 221 – 1014<br>★ Kit Lueg Design . 90 221 – 7700<br>★ Michael Buckley . 90 ⊙ 842 – 0959 | Sheila M Johnson  |
| 5836 Hilton Simien Jr — 920-6065<br>5838 NP<br>5840 Bernice Gipson 96 231-8634   | 2700  | - SOUTHWEST BLVD INTS<br>- CENTRAL ST INTS   | Larry T Johnston 471-1003<br>813 S E Epperson   |
| 5842 5844 NP<br>5846 Michael Mitchell 95 241 – 2890<br>5848 Lynn Coleman 93 241 – 0459<br>5850 NP  | 2706 Sheryl Willis  | 300 NP<br>316 * Aries Installation74 471 – 5885<br>— BROADWAY ST INTS  | 817 Apartments<br>2N M A Poore 11 842-7939  |
| 3832 X MILITOD LOWINGMES . XX 4X3—111XII   | 2711 2712 2713 2720 NP 2724 Calvin Green — 621 – 5601 2725 Willie Adams   | - WASHINGTON ST INTS 500 Maria Perez II 471-8603   | Charles Sloan   |
| 150 RESIDENCE 8 BUSINESS  ■ N 20TH ST  | 2726 0 McIntosh   | 502 Jose Beltran   | ■ MACON ST INTS 821 Sharon Ross   |
| Int At 2000 Central Ave N<br>200 224 CT 422 \$ED23<br>225 1699 CT 416 \$EC23   | 2728         Douglas Phillips   | 510 Alegandro Beltran  | B W Richardson  |
| 1700- 1799 CT 413 \$EC23<br>2400- 2999 CT 404 \$EB23   | 2731 Herbert Gunnels 342-1854<br>2801 NP<br>2802 Mason McAfee 86 342-7084   | 514 Martin Gomez 95 471 – 8528<br>516 NP<br>518 Luis M Guzman 95 471 – 5974  | 825 Apartments 4 William Bright96 ● 842 – 3288 L A Hammond94 421 – 3415 826 Edward Kowinski96 842 – 4575 David A Pine96 221 – 6469  |
| 3000- 3099 CT 403 \$EA23<br>200 L M Krulic   | 2802   Mason McAfee   | 615 Ana G Jaco 93 221-9348<br><b>— JEFFERSON ST INTS</b>   | Delores Walker  |
| 208 L Gosserand  | 2809 Hattle Scott 80 621-6725   | 711  | 3 Barbara Floyd   |
| 219 Felix Urbina   | 2815 NP 2816 Rebecca Morton 84 321-4046 2817 NP 2818 S Nichols 321-6342 2820 M Dawson II 342-3304   | = SUMMIT ST INTS   | 827         Apartments           3         Barbara Floyd         II         842 – 4393           5         F Hoffman         II         221 – 8203           2         Rodger Kuykendall         II         471 – 3187           7         B Presley         75         221 – 1554           828         K Christopher         96         842 – 7870           Steve May         95         842 – 2697           Jeff Smith         95         471 – 0065 |
| 219 Felix Urbina 76 321-2208<br>237 NP<br>238 J Ackerly 95 621-5973<br>239 L M Covey 1 342-3229<br>241 Charles Durdel 1 321-5071<br>242 NP   |   | * Ks City Lbry&MD 93 871-7912<br>* Ks City Mssr Pub 94 ⊙ 871-7912<br>■ MADISON AVE INTS  |   |
| = GRANDVIEW BLVD INTS  | 3007 3009 3011 3013 . NP<br>3014 3017 3019 3023 . NP<br>3026 3034 3035 NP   | - W PENNWAY ST INTS<br>- HOLLY ST INTS<br>1201 1203 1205 NP  | 4 Danny Hollis — 842-7099 2 Bernard Sewell — 842-3272 830 Apartments 5 T 221 7399   |
| 300 Thomas L Lynch   | 3038 Denise Williams  | 1 1207 Carlos Mondos   | Steve Burns   |
| 300 Normals Eventon 31 321 - 1142 Susan Skwarlo 93 342 - 1142 Susan Skwarlo 93 342 - 5539 314 315 NP 316 Vicki Tilden 1  | 304/ Raweena Marks 96 281-3923<br>3053 3056 3057 NP   | 1211 F Moreno  | 832 Apartments C Eugene P Asay Sr ユ 221-4464 Brian Baldwin 90 221-2015  |
|  | 3060 David Garner 96 342-1494<br>3061 3072 3075 3084 NP<br>3086 3089 3090 3094 NP   |  | S Blough 4/1-009/<br>Amanda Cousins 96 842-2027<br>Lara Taverna 421-6507  |
| 327 Aniceto Lopez  | 3096  | E 20TH TER M 64127  1 BI S of 3000 20th E 3000—3399 CT 33 \$EE28   | 833 Apartments 4 Reed Braden  |
| © COPYRIGHT INFORMATION ON THIS PAGE   | 182 RESIDENCE 3 BUSINESS  MAY NOT BE KEY PUNCHED ENTERED INTO A COMPUT alth Rating  | 3002 Alonzo Williams 93 ● 483-8836<br>ER OR PHOTOGRAPHED IN ANY MANNER WHATSOEVER  | EXCEPT AS AUTHORIZED BY THE PUBLISHER.  |
| TIEST TANK CERSUS HEET WE  |   | . none number At 11115 Business Aggress → No P   | none seneration > no Phone/mail Solicitation  |

221

### HOMEOWNER

E 20TH ST-Contd
5802 Williams Kelvin 3
5803 Dorsey Leandee & Carla 2
5804 Davis Callie 2
5805 Young La Tanya 2
5806 Wells Vivian 2
5807 ★Bass Ann 483-8476
5808-5809 Not Verified (2 Hses)
5810 Conway Kathy 2
5811 Murray Reginia 2
5812 Scott Michelle 2
5813 Lewis Vera 4 483-5107
5814 Walls Peggy 12 231-5819
5815 Frazier Johnny 2
5816 Not Verified
5817 Owens Kelvin & Thelma 2
5818 Hill Georgett 2
5819 Lee Wm M & Racine 9 + 231-0186
5820 Haley Roselyn 2
5821 Dedner Betty 3
5822 Edward Gary M & Mae E 3
231-4950
5823 Love Mamie 2 5821 Dedner Betty □
5822 Edward Gary M & Mae E □
231-4950
5823 Love Mamie ②
5824 Canada Jimmy ③
5825 Not Verified
5826 Monica Rayford ②
5827-5330 Not Verified (4 Hses)
5831 Shears Deborah ②
5833 Not Verified
5833 Not Verified
5835 Norton Earline ②
5836 Norton Earline ②
5836 Norton Earline ②
5840 Davis Esperanza ②
5840 Davis Esperanza ②
5842 Cheffen Vernell ②
5846 ★Crim Shanar L 241-9743
5848 Ransburg Martha ②
5850 Vacant 5848 Ransburg Martha (2)
5850 Vacant
5852 Hilltop Town Home (Ofc) 483-1080
• (NOT OPEN)
• NEWTON AV ENDS
• (NOT OPEN)
• EWING AV INTERSECTS
• CAMBRIDGE AV ENDS

20TH ST W -FROM 2001 MAIN WEST

• ZIP CODE 64108 • MAIN ST INTERSECTS

• (NOT OPEN)
• BLUE RIVER CROSSES 108 HOUSEHOLDS 9 BUSINESSES

• BALTIMORE INTERSECTS

WYANDOTTE ST INTERSECTS
 SOUTHWEST BLVD INTERSECTS
222 CHARTER MARKETING GROUP
 INC 421-1000
 CENTRAL ST INTERSECTS
300 Independent Electric Machines
 (Parking Lot) 471-2610
310 Independent Electric Machines
 (Whse) 471-2610
316 ARIES INSTALLATION cabt instirs
 471-2885

• BROADWAY ST INTERSECTS

414 K C Association for the Blind 421-0141 • WASHINGTON ST INTERSECTS

PENNSYLVANIA AV INTERSECTS 615 Floors 1st Fl★Castro Alicia G 471-5932

Upper Laco And Goria
Upper Laco An Gloria
Upper Laco An Gloria
Upper Laco An Gloria
Upper Laco Structure S 715 Vacant

717 Munoz Joe & Alicia 3 @ 421-4239 719 RUTH'S CONFECTIONERY

convenience store
SUMMIT ST INTERSECTS

MADISON AV INTERSECTS
 WEST PENNWAY ST INTERSECTS
 BELLEVIEW AV INTERSECTS
 (NOT OPEN TO TRAFFIC BET
 BELLEVIEW AV AND JARBOE)
 JARBOE AV INTERSECTS
900 EDCOR SAFETY EQUIPMENT CO

• HOLLY INTERSECTS
1201 Lopez E 2
1203-1207 Vacant (2 Hses)
1211 Moreno J A 9 + ©
1213 Navarro Juan 2 ©
1214 Rivera Louis R 9 + ©
1215 Rangel Consuelo 9 + © 221-8736
1217 Deleon R 2

1221 Mora Raiphel S 9+ ©
1223 Not Verified
• MERCIER ST INTERSECTS
13 HOUSEHOLDS
4 BUSINESSES

269 20TH TER E -FROM 201 AGNES AV EAST

3025 Vacant
3027 Franklin Mary Lou 4
3030 Celestine B Mary 6 231-6014
Maxwell Machelle D
231-6014
• WALROND AV INTERSECTS

• WALROND AV INTERSECTS
3200 Vacant
3202 Bowman Thelma 3
3203 Vacant
3208 Not Verified
3211-3215 Vacant (3 Hses)
3217 Steward Harper & Etta 4
483-6178
William Emmit 483-6178
3227 Vacant
E 20TH TER
3201 Not Verified

3301 Not Verified 3303 Shepherd R E 2 3305 Not Verified 3307 Blair Donna J 2 3315 Vacant

• JACKSON AV INTERSECTS
4200 Not Verified
4201 Vacant
4205 Morris Issac E 4 @

1208 Vacant 22 HOUSEHOLDS

20TH TER W -FROM 2010 HOLLY WEST

• ZIP CODE 64108

1200 Pecina Marshall 9+
1201 Harris Dennis C 6 474-1521
1203 Vacant
1205 Dyke Wm 9+ 421-0005
1206 Harris John 9+ 221-8472
1207 Dobbins Mary 3
1208 Gill Alfred 9+ 9

1207 Bobolin Maired (□) → © 421-5624
1208 Gill Alfred (□) → © 421-5624
1210 Vacant
1211 Florez Julian (□) © 0
1212 Ruiz Arth & Mary Lou (□) + © 472-4031
1213 Sparks A L (□) © 0
1214 ★Hernandez Manuel 472-0649
1216 Peddycoart Russell (□) + © 1217 ★Sparks Raymond E 842-8247
1218 Not Verified
1219 Chavez John (□) + © 221-3237
Chavez Candido Sr & Vita 221-3237
1220 ★Vasouez Quanita

221-3237 1220★Vasquez Quanita 1221 Porras Faustino 🖲 ⊚ 1225★Musquez Bill & Della ⊚ 471-2529

21ST ST E -FROM 2100 WALNUT EAST

• ZIP CODE 64108
• GRAND AV OVERPASS
• MC GEE STREET TRFWY
• INTERSECTS
• (NOT OPEN BET MC GEE STREET
• TRFWY AV AND ½ BLK WEST OF
• CHARLOTTE)

• CHARLOTTE INTERSECTS 800 Board of Education (Facilities & Transport Dept) 871-7000

Board of Education (Eng Dept)
871-7841
Board of Education (mtce mgmt)
Board of Education (Security Dept)
871-7809
827 Delden Garage Doors (Addl Sp)
• CAMPBELL ST INTERSECTS
900 Delden Garage Doors (Parking Lot)
915 Vacant
• HARRISON ST INTERSECTS
• TROOST AV INTERSECTS

FOREST AV INTERSECTS
TRACY AV INTERSECTS
NOT OPEN BET TRACY AV AND

NOT OPEN BET TRACT AV
 FLORA AV)
 FLORA AV INTERSECTS
1516 Vacant
 VINE ST INTERSECTS
 HIGHLAND AV INTERSECTS

WOODLAND AV INTERSECTS
 (NOT OPEN BET WOODLAND AV
 AND BROOKLYN AV)
 ZIP 20DE 64127
 BROOKLYN AV INTERSECTS

21 Wroten Teresa 3

• PROSPECT AV INTERSECTS
• MONTGALL AV INTERSECTS
• BENTON BLVD INTERSECTS
2820 Lucas Randolph 9 + ⊚
2822 Vacant
2824 \*Manning Gloria J 483-5235
2825 Not Verified
• KANSAS AV INTERSECTS
2900 White Paula A 9 + ⊚ 231-1477
2902 Shorts Anita 9 + ⊚
2904 Not Verified
2906 Barbour Bridget 2
2908-2912 Not Verified (3 Hses)
• AGNES AV INTERSECTS
3002 Heard Izola 9 + ⊚ 231-0556
3008 Hunter Beulah 9 + ⊚ 483-5489
3012 Pearson James R & Anna L 9 + ⊚
241-6423
Pearson Richard L 241-6423
Pearson Richard L 241-6423
3018 ★Watts James L ⊚ 241-1908
3020 Vacant
3026 HOLY DELIVERANCE CHURCH OF
GOD IN CHRIST 483-4181
3032 Garth Irene 9 + ⊚ 231-5587
Garth Anthony P 231-5587
• WALROND AV INTERSECTS
3200 Not Verified
3202 Vacant
3210 \*\*More Roseberry W B 241-4954
3214 Vacant
3216 Bell Eliz A 9 + ⊚ 241-8170
3217 Not Verified

3214 Vacant 3216 Bell Eliz A **9**+ **⊚** 241-8170

217 Not Verified COLLEGE AV INTERSECTS

3308 Harris Henry C & Sharon M 2 @ 241-8501

241-8501
3311 Vacant
3312 Dunmore Alonzo & Alva 9+ @
231-5658
3313 Crabtree Osceola 9+ @ 241-8260
3315 Smith J D & Ollie B 9+ @

241-4034 3316★Webb Pearl M @ 241-5376 3316 Webb Pearl M © 241-5376
3317 Vacant
3318 Hicks Fred B & Viola B 🗐 + ©
483-3424
• INDIANA AV INTERSECTS
3410 Washington Mae Birdie 🗐 + ©
231-1548

231-15<sup>48</sup>
3412 King Alma R 9+ 241-7407
3415-3416 Not Verified (2 Hses)
3417 Smith Helen M 9+ © 231-2615
3419 Vacant
421★Price Gerald R 483-5124
• BALES AV INTERSECTS

• ASKEW AV INTERSECTS
• MONROE AV INTERSECTS
3711 Not Verified
3715 Duncan Jennie L ⑨+ ⊚ 483-6759
3717 Crawford Bobby ⑨+ ⊚
• CLEVELAND AV INTERSECTS

· OAKLEY AV INTERSECTS

• ZIP CODE 64126 5801 HILLTOP TOWN HOMES 483-1080 Not Verified

- ZIP CODE 64126

5801 HILLTOP TOWN HOMES 483-1080
Not Verified
5803 Smith Clifton A 9+ 231-0174
5805 Smith Debra 2
5807 Coker Verdell 2
5809 Robinson Mary 3
5811★Hamm Barbara Y 241-8352
Hamm Elliott W 241-8352
Hamm Elliott W 241-8352
Hamm Elliott W 241-8352
5813-5815 Not Verified (2 Hses)
5817 Ransburg Barbara [2]
5819 Robinson Deborah 2
5821 Baker Celestine 2
5825★Alford Faye 231-8761
Williams Brian M 231-8761
5829 Black Janice 2
5831 Not Verified
5833 Coker Michelle 2
5833 Scroggins Vivian 2
5837 ★Mc Arn Erica 231-2742
5839 Avery Shielda 3
5841 Grey Barbara 2
5843 Kent Ola 9+
5845 Vample Jerry 8 483-4733
5847 Whatley Juanita 4
5845 Vample Jerry 8 483-4733
5847 Whatley Juanita 4
5855 Robe Rowena 2
5855 Rowe Rowena 2
5857 Hall Octavia 2
5858 Price Peggy 9+ 241-3758
5861 Cowan Mitchell 2
5863 Brown Claud 9+ 241-0318
5865 Struthers Lillian 3 483-7255
5865½ Williams Dianna 2
5867 Rimson De Amos 2 483-2009
5867½ Northcutt Sandra 3
5869½ Andrews Natalie 2
5871 Jacob Jas [3]
5871 Jacob Jas [3]
5871 Jacob Jas [3]
5871 Jacob Jas [3]
5875 Vacant
5875 Vacant
5875 Plingberg Clara [3]
5879 Lora Carol [2]
5881 Vacant
5887 Ellingberg Clara [3]
5879 Lora Carol 2
5885 Williams Kevin L & Annouse K
483-2308
Wright Jeanette 483-2308
5885 Butler David 231-1931
5887 Radley Olivia 2 241-3434

483-2308 Wright Jeanette 483-2308 5885★Butler David 231-1931 5887 Radley Olivia 2 241-3434 87 HOUSEHOLDS 2 BUSINESSES

21ST ST W -FROM 2100 BALTIMORE WEST

• ZIP CODE 64108
• BALTIMORE ST INTERSECTS
• WYANDOTTE ST INTERSECTS
214 Central Insulation & Supply (Whse)
• CENTRAL ST INTERSECTS
• NORTHWESTERN AV INTERSECTS
• BROADWAY ST INTERSECTS
• SOUTHWEST BLVD INTERSECTS
520 Vacant 520 Vacant
• SUMMIT ST INTERSECTS

• MADISON AV INTERSECTS • BELLEVIEW AV INTERSECTS • JARBOE ST INTERSECTS

101

• HOLLY INTERSECTS

1200 Rodriguez Raul ③ 471-3077

1202 Ramos Horacio R & Laura ④ 474-8583

Ramos Eduardo 474-8583

1208 Segura Manuel ⑨ + ⑤

1210 ★Carmona D

1214 Vacant

1217 Moser Dorma L ⑨ + ⑥ 471-3922

1218 Flores Tina ②

★Flores Tina ② 471-2360

1220 Martinez Maria ⑨ + 1211 ★Romero Mary J 471-5104

1223 Vacant

1220 Martinez Maria 1221 ★Romero Mary J 471-5104

1223 Vacant

1224 Arroyo Salvador R & Lucy H 124

1225 Not Verified

1226 Gallegos Fredico 125

125 Not Verified

126 Gallegos Fredico 127

127 MERCIER ST INTERSECTS

1300 Bayless Orpha A 127

1300 Bayless Orpha A 127

1303 Alvarez Jos M & Theresa M 126

1304 Rodriguez Joseph 127

1304 Rodriguez Joseph 127

1316 Broyles Ervin B & Rubie E 127

1316 Broyles Ervin B & Rubie E 137

1316 TERRACE ST INTERSECTS

1316 HOUSEHOLDS

224

**COMMERICAL REAL ESTATE** 

913 / 894-2400

25

```
20TH ST-Contd
  483-3416 Quehl Glendon ● 483-3416 Gloom Jeff E ● 483-7768
  300 Jones Jeff E ● 483-7768
3054Brown R A
KENSINGTON AV INTERSECTS
400 Becker Patricia ● 231-1788
405 Lindsey Juanita Mrs ● 241-3291
407 Johnson Walter M ● 241-4641
406 Holmes John ● 483-7413
  4409 Vacant
4411 Vacant
411 Vacant
CYPRESS ST INTERSECTS
610 Overman Etta A Mrs ● 231-5450
611 Van Dyke Larry ● 241-4420
612 Murphy Laura R 241-9110
613 Vacant
614 Atwood Ira R ● 241-9836
615 Johnson Keith ●
617 Vacant
            Eskridge Marva 741-4350
```

ELMWOOD AV INTERSECTS
LAWN AV INTERSECTS
4712 Ortiz Manuel A
LISTER AV INTERSECTS 4906 Guilmette Richd A 4907 Arbuckle Florence © 241-2184 4911 ★Kaserman Emil O 4915 Vacant POPLAR AV INTERSECTS

POPLAR AV INTERSECTS

#920 Porter Thos L 
#920 Porter Thos L 
#921 Stallone Brent A

#927 Vacant

#929 Card Margt M 
#929 231-5039

#933 Hudson Harold L 
#924-0751

#937 Quiner Emmitt 241-4389

#943 Slane John M 
#9 241-8440

BRIGHTON AV INTERSECTS

QUINCY AV INTERSECTS

1003 Vacant

5103 Vacant
DENVER AV INTERSECTS
5220 Public Library (East Branch)
231-2338
S VAN BRUNT BLVD INTERSECTS
HARDESTY AV INTERSECTS
DRURY AV INTERSECTS
(NOT OPEN)
5502 Baxley Lindy L © 231-3407
(NOT OPEN BET & BLK EAST
OF DRURY AV AND BLUE RIVER)
OAKLEY AV INTERSECTS
(NOT OPEN)

TOPPING AV INTERSECTS ZIP CODE 64126 21P CODE 64120 5800 Hilltop Town Homes apts 483-1080 5801 No Return 5802★Williams Kelvin 5803★Smith Robin 5804 Walker Esther 5805★Rosell Meledy 5806 Vacant 5807★Coates R 5808★Robinson Jas 5809 ★Lovelady Judy 5810 ★Henderson Lucien 5811 Vacant 5811 Vacant 5812 Mackey Patsy 231-3912 5813 Lewis Vera 483-5107 5814#Harron Pamela 5815#Love Erania 5816 Bass Ann 483-8476 5817 Vacant 5818 No Return 5819 Lee Wm M 231-0186 5820 Vacant 5821 ★ Dedner Betty 5822★Edward Gary 5823 No Return 5824★Canada Jimmy 5824★Canada Jimmy 5825★King Sonda 5826★Taylor Jacqueln 5827 Love Betty 231-1968 5822★Shannon Jerry 5829 No Return 5830 No Return 5831 No Return 5832★Burt Alma 241-0566 5833 No Return 5834★Riley Willie 5835 Vacant 5836 No Return 5838 Vacant 5838 Wacant 5838 Wac Donald Dolores 2

5838 Vacant 5840 Mc Donald Dolores 231-5386 5842 Hamp Florence 241-8710 5844 No Return 5846★Kelley Jas 5848★Easley Vera

5850 Vacant 5852 Hilltop Town Home (Ofc) (NOT OPEN) NEWTON AV ENDS (NOT OPEN) EWING AV INTERSECTS CAMBRIDGE AV ENDS

5850 Vacant

(NOT OPEN) BLUE RIVER CROSSES

### 35 20TH ST W -FROM 2001 MAIN WEST

ZIP CODE 64108

BALTIMORE INTERSECTS

WYANDOTTE INTERSECTS SOUTHWEST BLVD INTERSECTS 222 Charter Marketing Group Inc 421-1000
CENTRAL INTERSECTS
300 Independent Electric Machines
(Parking Lot) 471-2610
310 Independent Electric Machines
(Whse) 471-2610
316 Aries Installation cabinet instlrs
471-5885
BROADWAY INTERSECTS 421-1000

414 Assn For The Blind (stge & whse) 414 Assn For The Blind (stge of 421-0141)
WASHINGTON INTERSECTS
500 Castro Alicia
502 Vacant
504 Vacant 504 Vacant 506 Rodriquez Beto 421-3052 508 No Return 510 Rodriguez Hope 471-2971 512 Mhistler Tony 514 Rodriguez Sabas 516 No Return

PENNSYLVANIA AV INTERSECTS 615\*Francisco Albor 842-6086 Upper\*Lindquist K JEFFERSON INTERSECTS JEFFERSON INTERSECTS
711 Vargas Maria Mrs @ 421-1419
713 Goodson John H @ 421-1427
715 Esquivel Blas @ 421-1492
717#Munoz Joe 421-4239
719 Ruth's Confectionery
SUMMIT INTERSECTS

MADISON AV INTERSECTS MADISON AV INTERSECTS
WEST PENNWAY ST INTERSECTS
BELLEVIEW AV INTERSECTS
(NOT OPEN TO TRAFFIC BET
BELLEVIEW AV AND JARBOE)
JARBOE AV INTERSECTS 900 Edcor Safety Equipment Co 221-7678

HOLLY INTERSECTS
1201 Vacant
1207 Eobeins Mary A 471-4117
1211 Moreno J A ●
1213 Zarate Ramon ● 842-2881
1214 Rivera Louis R ●
1215 Rangel Consuelo O ● 221-8736
1217 Vacant 1217 Vacant 1221 Mora Ralphel S ⊚ 1223 No Return MERCIER INTERSECTS

HOLLY INTERSECTS

221

### 20TH TER E -FROM 201 AGNES AV

ZIP CODE 64127 3002★Williams Alonzo 3008 Vacant 3012 Vacant 3014 Thomas Wallace C @ 241-0860 3015 Vacant 3015 Vacant
3017 Wilson Hattie B ● 231-1279
3018 Buford Francis ● 231-5573
3019 Mc Coy Lawrence ● 241-8219
3024 Carroll Evalena Mrs ● 241-9666 3025 Vacant 127 Franklin Mary Lou 130 Celestine Mary © 231-6014 WALROND AV INTERSECTS WALKUND AV INTERSECTS
3200★Hicks Roosevelt
3202★Bowman Thelma
3208 Gilmore Helen E 241-4740
3211 Vacant
3214 Vacant 3215 Vacant 3217 Steward Harper **©** 483-6178 3227 Vacant

3301★Moze Lou Anna 3303★Owen Rainll 231-6085 3305 Alexander Jean 241-1694 3307 Stanford Regina 3315 Vacant
3317 Jackson Birdie C 231-3387
3319 Young Alice ● 483-2082
3321★Montgomery Beatrice 241-2921
3326 Hudson Tyree R ● 483-7652
INDIANA AV INTERSECTS

JACKSON AV INTERSECTS

4200 Vacant 4201 Vacant 4205 Morris Issace **⑤** 4208 Williams Geo E **⑥** 483-5758

### 101 20TH TER W -FROM 2010 HOLLY WEST

ZIP CODE 64108 21P CODE 64108
1200 Pecina Marshall G ● 842-0765
1201 Harris Dennis C ● 474-1521
1203 Moreno Lucy G Mrs ●
1205 Dyke Wm ● 421-0005
1206 Harris John ● 221-8472 1207 

Dobbins Mary 1208 Gill Alfred @ 1208 Gill Alfred ●
1209 Penticourt Ken ●
1210 Vacant
1211 Florez Tricia ●
1212 Ruiz Arth ●
1213 Stubbs Nita ● 471-6804
1214 Florez Julian 1 ●
1216 Peddycoart Russell ● 47 1216 Peddycoart Russell • 474-8366 1216 Peddycoart Russell ● 474-8366
1217 Strainberg Robt ●
1218 Sparks L Gene ●
1219 Chavez John ● 221-3237
1220 Musquez Bill 472-6074
1221 Porras Faustino ●
1225 Chavez Louis ● 421-6010
1226 Sparks Raymond W ● 471-1289
MERCIER INTERSECTS
1302★Louis Floyd ● 221-2878 MERCIEN INTERSECTS
302mLong Floyd © 221-2878
1303 Gill Alfred Jr © 471-3641
1306 Wyrick Cecil P ◎ 474-5773
1306 Garcia Joseph ⑤
1307 Vacant
1311 Vacant 1313 Vacant 1317 Garner Henry •

### 228-A 21ST AV E (NORTH KANSAS CITY)-FROM 2100 BURLINGTON EAST

ZIP CODE 64116
BUCHANAN INTERSECTS
CLAY INTERSECTS
201 Mc Connell James L dentist 842-2235
SWIFT INTERSECTS
304 Pak's Alteration Service 221-3219
306 Mc Call Architects & Assoc 474-9300
K M P M Inc constr managemnt
firm 474-6900
315 Apartments
1 No Return
2 No Return
3 No Return 3 No Return ERIE INTERSECTS

FAYETTE AV INTERSECTS
GENTRY INTERSECTS
HOWELL INTERSECTS
Mc Elroy Dagg School Annex
or City Playgrounds
IRON INTERSECTS IRON INTERSECTS

805 Apartments
R★Heiman Gail 471-3014

1f Strickland Larry A 471-0594
2★Murray Linnie A 842-2872
2r★Musacchio Mark
2b Light Robert 474-4748

806 First Bapt Church Of North Ks City
(Parking Lot) 807

Apartments
le Cossey Paralee 221-3628
lw Eddins Harold
2emO'Connor Robt
2wmHawkins Jennifer Zwwniawkins Jennifer
3f#Hirtle Marlene
Bsmt#Giles Judy
808 First Bapt Church Of N Kansas City
(Prkg Lot) Apartments

1 m K Kinley James

W Davidson Richd 474-0653

Em Whiteaker Tom

2f Slater Earl Jr ZI Slater Earl Jr
1b★Brown Karen 221-2014
810 First Bapt Church Of N Kansas City
(Parking Lot)
812 Hollis Charles V ● 842-3069
913 Apartments 813 Apartments

13 Apartments
1 Greene Patricia L 842-3652
2 Mc Call Larry M ● 421-1230
3 Epperson Sandra E 474-6392
4 Claussen S L 471-3262
814 Martin Harold A ● 842-4176
816 Pratt John M 474-5904
817 Apartments
1 Moss Jeanne A 474-0726
2★Mc Fail James 421-4177
3 Mc Call William ● 221-1630
4 Chapman Joel B 474-8234
818★Schneielsiepen Janet
820 Keltner E Wayne ● 221-8214
821 Honeycutt M E 842-1851
Rear★Street Earl 842-1698
Street Eunice 842-1698
823 Apartments Apartments
1\*Rhodes Leroy G Moore Josephine 871-4729 Williamson

Bsmt★Mc Call L 472-7981 STREET CONTINUED

Apartments
1★Mc Bride Gaye 1 mmc Bride Gaye 2 mCadman Kenneth 3 mLambert Curtis 4 mBright Wm J ● 474-2120 Apartments 1 Reese Leo L ● 842-9825 2 Chandlee Mini 221-0657

3 Vogt Velma Bsmt Vacant 827 Apartments
1 Presley P
2mGoff Deborah
3mAllen Todd 421-3241
4mFitch Troy J
828 Apartments

Apartments
1 Robinson Deborah S 221-4129
2 m Jim Ronald 221-3381 3 Vacant 3 Vacant 4★Wright Linda S Apartments 1st Fl Mc Daniel 2d Fl Vacant 829

1 Rainwater Harold 2\*Libeer Larry 221-3409 3\*Chadwick Maxx Apartments

1\( \)Kelley F 2\( \)Coyle Michl E 421-5160 3\( \)Hollingsworth Gloria L 4\( \)Roscher Bill 5 Robinson Cory M Apartments
1\*Richardson Wayne 9
2\*Quick Hugh 474-1558
3 Vacant 4 No Return

Bsmt No Return
833 Apartments
1★Mc Cleery Robyn 842-6132
2★Hanson Jonnie 2nHanson Jonnie 3nJolliff Roger 4nBraden Reed 5nSmith Jerome 472-0556 6 Roach Myron 421-2925 7 Mc Laughlin Maudie B 8nSommerville Sandy 9nBaker Gail 835 Hunter Margt 283-0918 KNOX INTERSECTS

KNOX INTERSECTS
1000 Bays Susan L ● 472-4349
1001 No Return
1002★Lammers Margt S ●
1003★Beaman Dorothy ●

1003 No Return 1004 No Return 1005 Apartments Bb Weeks Kevin G 221-7951 If Shols Paul Bf Vacant

229-A

If Shols Paul
Bf Vacant
1b★Pezhouhi Hamid
1006 Parsons Mildred H Mrs 221-3525
1007 Hosier Homer G 221-8675
1008 Foerschler Jeff 471-6962
1009 Mead Letha A 1010 Mrc.
1011★Richardson Paul 842-5757
1012 Nash Thelma O 474-8638
1014 Moore John 421-1257
1015 Merrill Patk 421-0131
1016 No Return
1017 No Return
1018★Hudson Frank D 221-3292
1019★Yates Thos A 421-0272
1020★Veach John
1021 Thatcher Geo E 1022 Quinn Ervin B 842-5128
1023 Timmons Donald A 421-6258
1024★Eddy Barrie L
1025 Lovins Steve E 221-4954
1026 Mc Intosh Dorothea 221-0389
1027★Hiatt Bruce

1027★Hiatt Bruce 1028★Marusarz Duane ② 221-6835 1029 No Return 1030★Chapman J M ③ 472-1749

1031 Vacant

1032 Ferguson Nancy 1033 Pritchard Charles T constn wkr © 1034 Clayton Myrtle M Mrs © 842-6843 1035 Green Hobert W © 842-5006

1037 Apartments
A Swindell Steve
A No Return
MACON INTERSECTS MACON INTERSECTS
1200 Apartments
1 Vacant
2★Elliott Hiram J
3 No Return
1201★Wimsatt Sharon 471-1047

1201★Wimsatt Sharon 471-1047
1202★Harper Bill
1203 Apartments
1 No Return
2★Piller Sr
3★Hogue L 221-7128
4 Molder James
5 No Return
1204★Braun Joe 421-6283
1205 Williams Norman E ② 221-8875
1206 Nanneman Charlene M ③ 842-5143
1207 Westman Benj L ② 472-7224
1208 Scobee Donald E ③ 842-8905
1209 Chappell Bob ③ 471-2960
1210★Rippee Lee 474-7697
1211 Bibb Ronald D II ③ 842-1850 Kansas

commerce of Clay **FDIC • EQUAL OPPORTUNITY LENDER** County Bank

MEMBER

110 Barry Rd.
K.C. Mo.
436-8770
300 West Broadway a
134 No. Crown Hill R
637-5581
Excelsior Springs, M

0982 West 74th Terrace

Shawnee,

66203

Your Full Service Travel Agency (913) 268 1100

SANTA FE TEL

뀰

얉

### **MO-KAN CONCRETE CO. INC.** READY MIXED CONCRETE

26

TEL. 782-3333

E 20TH ST—Contd LAWN AV INTERSECTS LAWN AV INTERSECTS
4701+Nash
4712 Ortiz Manuel A
LISTER AV INTERSECTS
4807 Brandenburg Louise L © 241-9681
4809 Riddle Doyle G © 483-3336
4811 Mason James R © 241-9826
4815 Wood Edgar L © 231-5544
4817 White Albert © 483-1224
4900 Brubeck Alf D © 241-9774
4902 Vacant
4904+Fish Eriven G © 231-3352
4906 Martinez Linda
4907 Arbuckle Florence © 241-2184
4911 Crimmer
4915 Vacant
POPLAR AV INTERSECTS
4920 Porter Thos L © 483-5187
4925 Lawson
4929 Card Margt M seamstress ©
231-5039
4933 Hudson Harold L © 241-0751 4701 + Nash 4929 Card Margt M seamstress ⊚ 231-5039

4933 Hudson Harold L ⊚ 241-0751

4937 Vacant

4943 Slane John M ⊚ 241-8440

BRIGHTON AV INTERSECTS

QUINCY AV INTERSECTS

5103 Calvert Larry E ⊚ 241-0274

DENVER AV INTERSECTS

5220 City Public Library (east branch)

231-5481

S VAN BRUNT BLVD INTERSECTS

HARDESTY AV INTERSECTS

DRURY AV INTERSECTS

(NOT OPEN)

5502 Baxley Lindy L ⊚ 231-3407

(NOT OPEN BET ½ BLK EAST

OF DRURY AV AND BLUE RIVER)

OAKLEY AV INTERSECTS

ZIP CODE 64127

(NOT OPEN)

MARTIN CITY TEL. 942-2432

TOPPING AV INTERSECTS ZIP CODE 64126 5800 Park Tower Gardens apts Eubanks Janice 5801\*Parker Paul R 5801 ★Parker Paul R
5802 Johnson Joann
5803 ★Loveall Tina
5804 ★Williams L A
5805 Goudeaux Paul
5806 No Return
5807 ★Belonte Paul 241-8846
5808 Wooden Denise
5809 Vacant
5810 ★Ports V

5811 Coburn Ernestine 5812 Robins P 5813 Roe Barbara J 231-1367 5814 Rand Marquita 5815 Vacant 5816 Bass Ann 483-8476 5817 \* Mills J 241-5140 5817 ★Mills J Z41-5140 5818 Vacant 5819 Lee Wm M 231-0186 5820 Fortune Phobe 5821 Deroughrous Larry 231-3138 5822 Vacant 5823 \* Willard Ken 5824 Vacant 5825 \* Thomas W J 5826 Young Roberta M 231-3002 5827 Hayslett Priscilla A 5828 Potter Joycetta Mrs 5829 Smity 5330 \* Carson James R 231-1822 5831 Washington Cynthia 241-4596 5832 Smith 5833 Collins 5835 Collins 5834 Nichols Sharon L 241-1466 5835 Williams Tammy E 5836 Vacant 5838 Vacant 5840 Mc Innis Patricia A 5842 No Return 5844\*Reed Bill 241-0862 5846 Vacant 5848 Vacant 5848 Vacant
5850 Reid Myron
5852 Park Tower Gardens (Ofc) 483-1080
(NOT OPEN)
NEWTON AV ENDS
(NOT OPEN)
EWING AV INTERSECTS
CAMBRIDGE AV ENDS

20TH ST W -FROM 2001 MAIN WEST

ZIP CODE 64108

BALTIMORE INTERSECTS

(NOT OPEN) BLUE RIVER CROSSES

WYANDOTTE INTERSECTS SOUTHWEST BLVD INTERSECTS
22 Vacant
CENTRAL INTERSECTS 300 Independent Electric Machines
(Parking Lot)

310 Independent Electric Machines (Whse) 471-2610 316 Aries Installation cabinet instlrs 471-5885 BROADWAY INTERSECTS 414 Assn For The Blind (stge & whse) 421-0141 WASHINGTON INTERSECTS 500 Castro Alicia 221-6742 502 Ahorn G 474-1944 504 No Return 506 Vacant 508 No Return 500 No Neturn 510\*Gomez Steven 512\*Holland R C 514\*Rodriguez Sabas 516 Chad Gladys 518 Schneider Myrle H 471-1389

PENNSYLVANIA AV INTERSECTS 615 Vacant JEFFERSON INTERSECTS JEFFERSON INTERSECTS
711 Vargas Maria Mrs © 421-1419
713 Goodson John H © 421-1427
715 Esquivel Blas © 421-1492
717 Bustamante Gil Michael 842-1365
719 Ruth's Confectionery
SUMMIT INTERSECTS

MADISON AV INTERSECTS
WEST PENNWAY ST INTERSECTS
BELLEVIEW AV INTERSECTS
(NOT OPEN TO TRAFFIC BET
BELLEVIEW AV AND JARBOE)
JARBOE AV INTERSECTS
900 Edcor Safety Equipment Co 221-7678

HOLLY INTERSECTS

1201 Lopez Erie R © 474-0224

1207 Vacant

1211 Morenos J A © 421-1319

1213 Zarate Ramon © 842-2881

1214 Rivera Louis R ©

1215 Rangel Consuelo O © 221-8736

1217 Leon Adam N 474-6745

1221 Mora Rasael Jr © 421-2826

1223 Mora Concepcion 471-6971

MERCIER INTERSECTS

20TH ST TER E —FROM 201 AGNES AV EAST

ZIP CODE 64127 3002 No Return 3008 Williams L Saml 3008 Williams L Saml
3012★Simmons Anna N
3014 Thomas Wallace C ⊚ 241-0860
3015 No Return
3017 Wilson Hattie B ⊚ 231-1279
3018 Buford Francis ⊚ 231-5573
3019 Mc Coy Lawrence ⊚ 241-8219
3024 Carroll Evalena Mrs ⊚ 241-9666
3025 Vacant
3027 Shannon L Crebell 3027 Shannon L Crebell 502/ Snannon L Crebell 3030★Celestine Mary © 231-6014 WALROND AV INTERSECTS 3200★Goodloe Eric 3202★Shannon Carl W 231-4632 3208 No Return 3211 Vacant 3214 Vacant 3215 Vacant 3217 Mc Intire Rita 3227 Vacant 3301★Stanford Janet L 483-2481 3301 ★Stanford Janet L 483-2481
3303 No Return
3305 Alexander Jean 241-1694
3307 Stanford Regina 231-3336
3315 Vacant
3317 No Return
3319 Young Alice ⊚ 483-2082
3321 Kennedy Rose M
3326 Hudson Tyree R ⊚ 483-7652
INDIANA AV INTERSECTS

JACKSON AV INTERSECTS 4200 Vacant 4201 No Return 4204 Vacant 4204 Vacant 4205 \*Stark Leonard 4208 Williams Geo E @ 483-5758

20TH ST TER W —FROM 2010 HOLLY WEST

ZIP CODE 64108

1200 Pecina Marshall G ⊚ 842-0765

1201★Harris Dennis C ⊚ 474-1521

1203 Moreno Lucy G Mrs ⊚

1205 Dyke Wm ⊚ 421-0005

1206 Harris John ⊚ 221-8472

1207 No Return

1208 Gill Alfred ⊚

1209 Penticourt Ken ⊚ 1209 Penticourt Ken © 1210 Ruiz Jesse ©

1211★Florez Julie ◎ 221-5153
1212 Ruiz Arth ◎
1213 Stubbs Nita ◎ 471-6804
1214 Florez Julian I ◎
1216 Peddycoart Russell ◎ 474-8366
1217 Strainberg Robt ◎
1218 Sparks L Gene ◎
1219 Chavez Candido ◎ 221-3237
1220 Musquez Bill
1221 Porras Faustino ◎
1225 Chavez Louis ◎
1226 Sparks Raymond W ◎
MERCIER INTERSECTS
1302 Vacant MERCIER INTERSECTS

1302 Vacant

1303 Gill Alfred Jr ⊚ 471-3641

1305 Wyrick Cecil P ⊚

1306 Garcia Joseph ⊚

1307 Vacant

1311 Vacant

1313 Ojeda Modesto S ⊚ 421-0487 1317 Garner Henry ◎

21ST AV E (NORTH KANSAS CITY) FROM 2100 BURLINGTON EAST ZIP CODE 64116
BUCHANAN INTERSECTS
CLAY INTERSECTS
201 Mc Connell James L dentist 842-2235
SWIFT INTERSECTS
304 Pak's Alteration Service 221-3219
306 Mc Call-Brown Architects 474-9300
K M P M Inc constn managemnt
firm 474-6900
308 Bell Toll Marketing 472-6858
315 Apartments

315 Apartments 1★Johnson Gloria 2 Vacant 3\*Merritt Gregg ERIE INTERSECTS ZIP CODE 64116 FAYETTE AV INTERSECTS GENTRY INTERSECTS

HOWELL INTERSECTS
Mc Elroy Dagg School Annex
or City Playgrounds
IRON INTERSECTS R\*Murray Linnie A 221-1061
1 Strickland Larry A 471-0594
2\*Slater Darlene

2★Slater Darlene
3 Vacant
4★Light Robert
First Bapt Church Of North Ks City
(Parking Lot)
Apartments
1★Cossey Paralee 221-3628
2★Eddins Harold 474-7156
3★Easley Betty 283-3113
4★Hook Warren

5 Vacant
Bsmt★Cardiff T
808 First Bapt Church Of N Kansas City

808 First Bapt Church Of N Kansas City
(Prkg Lot)
809 Apartments
1★Sherman Ethel
2 Vacant
3 Slater Earl Jr
4 Schoonover Marcia
810 First Bapt Church Of N Kansas City
(Parking Lot)
812 Hollis Charles V ⊚ 842-3069
813 Apartments

812 Hollis Charles V ⊚ 842-3069
813 Apartments
1 Greene Patricia L 842-3652
2★Mc Calls Larry M ⊚ 421-1230
3 Epperson Sandra E 474-6392
4 Claussen S L 471-3262
814 Martin Harold A ⊚ 842-4176
816 Pratt John M 474-5964
817 Apartments

Apartments 1 Moss Jeanne A 474-0726 1 Moss Jeanne A 474-0726 2★Street Earl 3 Mc Call William ⊚ 221-1630 4 Chapman Joel B 474-8234 820 Keltner E Wayne ⊚ 221-8214 821 Sefers Cletus E 221-5231 Honeycutt M E 842-1851 Rear Kenington

Rear Kenington

823 Apartments
1 Karns Gordon 472-6109
2★Moore Josephine 871-4729
4 Barnett Betty 283-3367 Bsmt Vacant STREET CONTINUED

STREET CONTINUED

825 Apartments

1\*Marcel Karen

2\*Worley Faegal

3\*Fitch Troy

4 Johnson G Keith © 474-2120

4 Johnson G Keith © 474-2 Apartments 1 Reese Leo L © 842-9825 2 Chandlee Mini 221-0657 3 Vogt Velma at Vacant 826

tt Vacant Apartments 1 Presley Beverly Mrs 221-1554 2★Norton Donna 3 Mosher Lillian L 471-1981 Sandlin Brian

828 Apartments
1 Robinson Deborah 221-4129
2 Lammers Margt S

3★Mendel Vicki C 4★Cambell Linda J 472-0317 4\*Campen Linua, 7

829 Apartments

1st Fl\*Burns L Ruth 471-4

2d Fl Scott Wynonia

1 Rainwater Harold 842-693

2\*Circo Richard

3 Vacant 830 Apartments
1 Kelly Freda
2 Vacant
3 No Return 3 No Return
4 No Return
5★Robinson Cory Mark
832 Apartments
1 Geenens Margt L Mrs ©
2★Hiller Robt F II 474-1558
3★Coffee Eli Bsmt Mc Lane Harvey 421-5480 4 Vacant 4 Vacant
833 Apartments
1★Owens R
2★Betty J 474-6189
3★Hartman Mark
4★Smirl Richard 4\*Smirl Richard
5\*Still Harold 472-0556
6 Loyd Steve
7 Mc Laughlin Maudie B
8\*Mort William
9\*King G
835 Hunter
KNOX INTERSECTS
1000\*Bays Tom © 472-4349
1001 Russell Bobby R © 471-043
1002 Hughes Glen © 842-9362
1003 Cordell Edgar ©
1004 Woody Dorothy Mrs ©
1005 Weeks Kevin G 221-7951
Bsmt Shols Paul
1006 Parsons Mildred H Mrs © 2
1007 Hosier Homer G 221-8675
1008 Foerschler Jeff © 471-6962
1009 Mead Letha A ©
1010 Hardin Jack A © 221-7089
1011 Wilber Lawrence P @ 842-57
1012 Nash Thelma O © 5\*Still Harold 472-0556

229.4 1012 Moore John 421-1257 1015 Merrill Patk © 421-0131 1016\*Eber Kenneth M 221-2889 1017\*Cranford Glenn 474-3585

1017★Cranford Glenn 474-3585 1018★Werkowitch Thomas 421-153 1019 Vacant 1020 Veatch John 474-9769 1021 Thatcher Geo E @ 842-323 1022 Quinn Ervin B @ 842-5128 1023 Timmons Donald A @ 1024 Joiner Georgie 1025 Lovins Steve E 221-4954 1026 Mc Intosh Dorothea @ 221-4 1027 Vacant 1028 House Durward E @ 221-635 1029★Singtol Randy 472-4385

1029 ★Singtol Randy 472-4385
1039 ★Singtol Randy 472-4385
1030 Rigley Carol ◎
1031 Labonte Dorothy
1032 Brown Beverly
1033 Pritchard Charles T ◎
1034 Clayton Myrtle M Mrs ⑧ 842-500
1037 ★Swindell Steve 221-4629
MACON INTERSECTS
1200 Vacant
1201 ★Tubbesing Joyce E
1202 Vacant

1201 ¥ Tubbesing Joyce L 1202 Vacant 1203 Apartments 1 Mc Claskey Bertha E Mrs 2 2★Wimsatt Sharon 454-7635

1 Mc Claskey Bertha E Mn
2\*Wimsatt Sharon 454-7635
3 Vacant
4\*Molder James
5 No Return
1204 No Return
1205 Williams Norman E ◎ 221-85
1206 Nanneman Charlene M ⑥ 8
1207 Westman Benj L ② 221-1412
1208 Scobee Donald E ◎ 842-890
12109 Chappell Bob ◎ 471-2960
1210 No Return
1211 Bibb Ronald D II ◎ 842-1850
1212 Fitzgerald Pauline P ◎ 221-31
1214 \*\*Green Ronald 474-48753
1215 Beard Dan C 471-2386
1216 Thornsberry Henry J ◎ 842
1217 Pope Wm E ◎
1218 Stevens Wm T ◎ 421-6413
1219 Alderman Frank F 842-903
1220 Vacant
1221 Irwin Carl ◎
1222 Tennison Elbert C ◎ 842-86
1223 Ingram Wm F ◎ 221-4384
1224 Misenhelter Don ◎ 421-618
1225 Snipes Lavon 842-0419
1226 Vacant
1227 Bryant John ◎ 474-1502
1228 Jones John H ◎ 221-9276
1229 Vacant
1231 Pennington James W 221-3431
1231 Pennington James W 221-341
1232 Vacant

1231 Pennington James W 221-2 1232 Vacant 1233 Vacant 1234 Park Pauline R 842-6738 Vacant

vacant
Bsmt\*Seek Francis
1235 Stoltzfus Homer H @ 4743
1237 Pope Wm A @ 2214242
OZARK INTERSECTS
1400\*Phillips Bess Mrs @ 47478

TEL. 556-0303

523-6464

# KANSAS CITY SOUTHERN RAILWAY CO

LOUISIANA AND ARKANSAS LINES

GENERAL OFFICES

20TH ST W -FROM 2001 MAIN WEST

ZIP CODE 64108

BALTIMORE INTERSECTS 117 Hallmark Cards whse

WYANDOTTE INTERSECTS WYANDOTTE INTERSECTS
SOUTHWEST BLVD INTERSECTS
222 Midwest Creamery & Dairy Supply Co
421-1177
CENTRAL INTERSECTS
300 Independent Elec Mach Parking Lot
310 Independent Elec Mach (Whse)
471-2610
316 No Return
BROADWAY INTERSECTS

414 Assn For The Blind (stge & whse) 421-5848 WASHINGTON INTERSECTS 500 Castro Alicia 221-6742 502 King Joan 842-8523 504\*Morales Jesusa 471-7168 506 Padilla Mauricio 474-9754 508 Spence Don 842-4394 510 Vacant 512 Morris Kathy 842-4394 514 Durrman Ralph A 421-6584 516\*Wendleton Clyde E 474-0698 518 Schneider Myrle 471-1389

PENNSYLVANIA AV INTERSECTS
615★Gutierrez Valencia Mrs ⊚
JEFFERSON INTERSECTS
711 Vargas Maria Mrs ⊚ 421-1419
713 Goodson John H ⊚ 421-1427
715 Esquivel Blas ⊚ 421-1492
717 Bustamante Gilbert A ⊚ 842-1365
719 Ruth's Confectionery ret 471-1978
SUMMIT INTERSECTS

MADISON AV INTERSECTS
WEST PENNWAY ST INTERSECTS
BELLEVIEW AV INTERSECTS
(NOT OPEN TO TRAFFIC BET
BELLEVIEW AV AND JARBOE)
JARBOE AV INTERSECTS
900 Edcor Safety Equipment Co 221-7678

1201 Lopez Eri Jr ⊚ 1203 Krantz Earl ⊚ 221-0773 1205 Vacant
1207 Tapia Pete A ⊚ 421-0566
1211 Moreno Francis
1213 Zarate Ramon ⊚ 842-2881
1214 Rivera Louis R ⊚ 421-5325
1215 Rangel Consuelo O ⊚ 221-8736
1217★Leon Adam N 474-6745
1221 Mora Rasael Jr ⊚
1223 Mora Ralph 471-7478
MERCIER INTERSECTS

### 20TH ST TER E —FROM 201 AGNES AV EAST

3207 Vacant 3208 Williams Anna M Mrs ⊚ 483-8979 3211 Ferguson Roberta L © 241-3983 3214 Mitchell Clemmie © 231-0138 3217 Stewart Harper © 483-6178 3301★Alexander Elma J 3303 Moseley Richd 3305 Alexander Jean

3307 Ivy Lee 3315 No Return 3315 No Return
3317 Jackson Birdie Mrs 231-3387
3319 Young Alice ⊚ 483-2082
3321 Lowery Robt E ⊚ 241-6675
3326 Hudson Tyree R ⊚ 483-7652
127 Apartments
INDIANA AV INTERSECTS
(NOT OPEN BET INDIANA AV
AND JACKSON AV)

JACKSON AV INTERSECTS

4200 ★ Richardson Eric © 231-3930

4208 Williams Geo E ◎ 483-5758

4201 Bullard Rosie 4204 Daws Bill 4205 Vacant

20TH ST TER W —FROM 2010 HOLLY WEST ZIP CODE 64108
1200 Pecina Marshall G 842-0765
1201 Lopez Anthony 471-7369
1203 Moreno Lucy G Mrs 1205 Dyke Wm 421-0005
1206 Harris John 221-8472
1207 Holderby Michl L 421-5649
1208 Gill Alfred 1209 Archylete Robt 1 1209 Archuleta Robt ©
1210 Ruiz Jesse ©
1211 Pecina Nacho 421-0617
1212 Ruiz Arth 1212 Ruiz Arth
1213 Stubbs Nita 471-6804
1214 Florez Julian I @ 441-1683
1216 Peddycoart Russell @ 474-8366
1217 Strainberg Robt @ 842-2540
1218 Sparks Elgean @ 221-5893
1219 Chavez Martina @ 842-2157
1220 Vacant
1225 Chavez Louis @ 421-6010
1226 Sparks Raymond Jr
MERCIER INTERSECTS
1302 Chisam Johnnie 471-6539
1303 Vacant
1305 Wyrick Cecil P @ 421-7236 1305 Wyrick Cecil P ⊚ 421-7236 1306 Garcia Joseph © 421-73 1306 Garcia Joseph © 1307 Harris Charles 471-8238 1310 Vacant 1313 Ojeda Modesto S © 1317 No Return 21ST AV E (NORTH KANSAS CITY) FROM 2100 BURLINGTON EAST

ZIP CODE 64116 BUCHANAN INTERSECTS CLAY INTERSECTS 201 Mc Connell James L dentist 842-2235 SWIFT INTERSECTS
308 Ed Minor Dental Laby dental laby
842-7255 306 Vacant ERIE INTERSECTS

ZIP CODE 64116 FAYETTE AV INTERSECTS GENTRY INTERSECTS HOWELL INTERSECTS HOWELL INTERSECTS
Mc Elroy Dagg School Annex
cor City Playgrounds
IRON INTERSECTS
805 Apartments
1 Strickland Larry A 471-0594
2\*Phillips Donald 471-1618
3\*Trundles Russell
4\*Johnson Floyd
Bsmt\*Boles Frances
806 First Baptist Church Of N K C
(Parking Lot) Ober First Daptist Church Of N
(Parking Lot)
807 Apartments
1★Hector Alvarado
2★Fierro Ricardo 842-1759
3 Kooker Tom B
4 Vacant
5 Vacant 5 Vacant
5 Vacant
Bsmt\*Samples John
808 First Baptist Church Of N K C

(Parking Lot)
809 Apartments
1★Sefers Cletus E 221-5231
2★Slater Earl Jr
3★Ames Michael 234-2692
4★Schoonover Marcia 474-1656 816 Boring Edith E Mrs © 842-716
817 Apartments
1★Moss Jeanne
2 Mc Call Wm © 221-1630
3★Morrow Sandra
4 Woodard Clara 221-6996
818 Petree Bina M © 842-9546
820 Keltner E Wayne © 221-8214
821 Apartments
1 Honeycutt Mary E 842-1851
2 Aithors Kay

1 Honeycutt Mary E 842-185 2 Aitkens Kay Rear No Return 823 Apartments 1 Karns Carolyn K 2 Moore Josephine 471-4729 4 Chastain Henry 221-4532 Bsmt★Herron Gary 474-5615 Rear Williams H B 471-1965

STREET CONTINUED STREET CONTINUED

825 Apartments

1\*Blanton Larry

2 Gargia Julian

3\*Kaner Richd B

4\*Johnson Keith

826 Reese Leo L © 842-9825

Apt\*Bell Essie

Apt Vogt Velma

Bsmt Gray Delbert N 421-8397

827 Apartments

1 Presley Beverly Mrs 221-1554

2 Mosher Cheryl

3 Mosher Lillian L

4\*Greggs Shirley 4\*Greggs Shirley
Apartments
Robinson Deborah 221-4129 2 Lammers Margt S 3 Seek Frances M

3 Seek Frances M
4 Harvey Mary
9 Apartments
1st Fl Chaney Bessie Mrs © 842-549
2d Fl\*Scott Wynonia
1 Rainwater Harold 842-6934
2\*Smith Frank
3 Burns Ruth 471-4079

3 Burns Run 417-4073
830 Apartments
1 Dollins James W 221-2358
2 Stephenson
3 \*Shannon William M
4 \*Gough Arth W 474-6469
5 \*Ponzer Laura 474-0364 832 Genens Margt Mrs © 842-1735
2 Coffee Eli
Bsmt Mc Lane Harvey

2 Domann Stephen 842-1727 833 Apartments
1\*Owens Rhonda M 474-9783
2\*Caine Wade L
3\*Dove Dale

4 Vacant 5★Morris James ⊚ 6★Fukri Andrew 7 Mc Laughlin Maudie 8 Vacant

8 Vacant
9★Spruell Ann
835 Vacant
Rear Vacant
Rear Vacant
KNOX INTERSECTS
1000 Crockett Clyde F ⊚ 221-8571
1001★Soper Steven
Bsmt Vacant
1002 Kanabel Mary E Mrs ⊚ 842,9362

1002 Kanabel Mary E Mrs © 842,9362 1003 Vacant 1004 Woody Dorothy Mrs © 1005 Apartments 1\*Sholes Paul 221-1794 2 Mankins Betty Mrs Bsmt\* Ehrthart Beverly 1006 Parsons Mildred H Mrs © 221-3525 1007 Vacant 1008 Foerschler Jeff © 471-6962

1009 Mead Letha A ⊚ 1010 Hardin Jack A ⊚ 221-7089 1011 ★Wilber Lawerence P ⊚ 842 1012 Nash Robt J ⊚

1014 No Return 1015 Merrill Patk ◎ 421-0131

1015 Merrill Patk ⊚ 421-0131
Bsmt Vacant
1016 Engel Roger 221-7838
1017 Houk Fred A ⊚ 842-1349
1018 Cline Cliff 421-2694
1019 Vacant
1020 Hileman Dennis D ⊚
1021 Thatcher Geo E ⊚ 842-3233
1022 Quinn Ervin B ⊚ 842-5128
1023 Timmons Donald A ⊚ 421-6258
1024 ★Crawford Gary C
Bsmt Vacant
1025 Edgell Donald 221-1487
1026 Mc Intosh D ⊚ 221-0389

1025 Edgell Donald 221-1487
1026 Mc Intosh D ⊚ 221-0389
1027 No Return
1028 House Durward E ⊚ 221-6835
1029\*Lemke Mark A ⊚ 842-2978
1030 Rigley Carol ⊚
1031 Terrill Donald L 221-3584
1032 Bryant Jeffrey 421-7094
1033 Pritchard Charles T ⊚
1034 Clayton Myrtle M Mrs ⊚ 842-6843
1035 Green Hobert W ⊚ 842-5006
1037 Apartments
1 Hedrick James B 221-3845
2 Matiry A L ⊚ 842-3785
MACON INTERSECTS
1200 Apartments

1200 Apartments
1★Carpenter Fern 471-8087
2★Zook Golda I 842-3947

3\*Hawkins Kathy 471-8087 1201\*Kincaid Kenneth D 842-7801

1202 No Return 1203 Apartments 1 Mc Claskey Bertha E Mrs 842-8327 2 Vacant 3 Hamilton E A 221-4574

3 Hamilton E A 221-4574
4★Carter K
5 Vacant
1204 Tester Sheila ⊚ 842-4860
1205 Williams Norman E ⊚ 221-8875
1207 Johnson Paula ⊚
1206 Nanneman Charlene M 842-5143
1208 Scobee Donald E ⊚ 842-8905
1209★Slowen Betty A ⊚ 471-2960
1210 Mc Clanahan Alice L Mrs ⊚
842-9654

(NOT OPEN) BLUE RIVER CROSSES 4510 Overman Etta M Mrs ⊚ 231-5450 4510 Overman Etta M Mrs © 231-5450 4511 Vacant 4512 Van Gorkom Una K © 231-6982 4513 Simpson Doris L © 231-4695 4514 Atwood Ira R © 241-9836 4515 Johnson Keith © 4517 Hunnacutt Billy M 483-0610

114 W. 11th ST.

ELMWOOD AV INTERSECTS 604 No Return LAWN AV INTERSECTS

4701 Connely's Self Service Market gros 231-6752

231-6752
4703 Vacant
4712 Ortiz Chico A ©
LISTER AV INTERSECTS
4807 Brandenburg Virgil L © 241-9681
4809 Riddle Doyle G © 483-3336
4811 Mason James 241-9826
4815 Wood E Leroy © 231-5544
4817 White Albert 483-1684
4900 Brubeck Alf D © 241-9774
4901 No Return
4902 Vacant
4904 Fisher Ervin G © 231-7678
4906 Vacant

4907 Arbuckle Florence Fur Shop 241-2184 Arbuckle Florence © 241-2184

4920 Fitzpatrick Hugh D © 231-0422 4925 Vacant

vacant 4927 Baldwin Jim J ⊚ 241-9167 4929\*Card Margt C ⊚ 231-5394 4933 Hudson Harold L ⊚ 241-0751

4937 Howard Marie R © 241-4389 4943★Slane John M © BRIGHTON AV INTERSECTS QUINCY AV INTERSECTS

QUINCY AV INTERSECTS
5103 Calvert Insurance 241-0274
Calvert Larry E @ 241-0274
DENVER AV INTERSECTS
5220 Public Library (East Br) 231-5481
S VAN BRUNT BLVD INTERSECTS
HARDESTY AV INTERSECTS
DRURY AV INTERSECTS
(NOT OPEN)
5502 Baylay Lindy L @ 231,3407

(NOT OPEN)

5502 Baxley Lindy L ② 231-3407
(NOT OPEN BET ½ BLK EAST
OF DRURY AV AND BLUE RIVER)
OAKLEY AV INTERSECTS
ZIP CODE 64127
(NOT OPEN)

TOPPING AV INTERSECTS
ZIP CODE 64126
5800 Park Tower Gardens
Dye Jaequline P 483-8254
5801 \* Johnson Barbara 231-8167
-5802 Taylor Murtha Mrs 241-1779
5803 \* Pickens Melvin 483-0506

5805 Vacant 5805 Vacant 5806 Jordan Billie R 241-7588

5806 ★Jordan Billie R 241-7588 5807 ★ Davis Joyce M 483-7762 5808 Evans Virgie 5809 ★ Roeland Deborah 483-0677 5810 Wiggins Lyla J Mrs 231-3851 5811 ★ Coburn Ernestine 483-1390 5812 Robins Pearline 241-8842 5813 Roe Barbara 231-1367 5814 No Return 5815 ★ Elmer Pamela 483-6499 5816 Ross App

5817 Vacant 5818\*Garlington Lolita M 231-7696 5819 Lee Wm M 483-2893 5820 Vacant 5821 Deroughrous Larry 231-3138

5825 Vacant
5826 Robinson Lois
5827 Jackson Ivory 241-8470
5828 Taylor Sandra
5829 Howard Sherrell 241-7991
5380 Hall Xanthanese D 231-4121
5831 Washington Cynthia 241-4596
5832\*Alford J J 231-1558
5833 Law Debrah
5834 Nichols Sharon L 241-1466

5833 Law Debrah
5834 Nichols Sharon L 241-1466
5835 Vacant
5836 Hicks Anna R 231-0082
5838 White Shirley J 483-9357
5840 Fulson Robt 241-0945
5842 Torrence Dorothy L 231-6497
5844 Stewart Danl B 231-5536
5846 Vacant
5848 Vacant
5850 Kidd Jerald

5850 ± Vacant 5850 ± Kidd Jerald 5852 Park Tower Garden Apts Ofc 483-1080 (NOT OPEN) NEWTON AV ENDS (NOT OPEN)

EWING AV INTERSECTS CAMBRIDGE AV ENDS

5821 Wynn Richd 483-7773 5823 Sparks Debbie 483-0648 5824 Vacant

5816 Bass Ann

5825 Vacant

4911 Kaserman Emil O 4915 Vacant POPLAR AV INTERSECTS

E 20TH ST-Contd

4519 Vacant

Vacant

9

231-1684

PENNSYLVANIA AV INTERSECTS

HOLLY INTERSECTS

631

Kansas

Shawnee,

Road,

and

S.

**63rd** 

and

Johnson Drive

S Answered by the Classified Business Lists in this Directory

### **BOB OWEN & CO., INC. REALTORS**

7121 W. 79th ST., P.O. BOX 4308, OVERLAND PARK, KS. 13001 W. 95th ST. • SUITE 100, LENEXA, KS. 9546 NALL, OVERLAND PARK, KS. 1234 E. SANTA FE, OLATHE, KS.



TEL. (913) 642-4261 TEL. (913) 888-8260 TEL. (913) 649-4880 TEL. (913) 782-6464



E 20TH ST—Contd

4937 Howard Marie R © 241-6257

4943 Fortune Wm E © 231-6617

BRIGHTON AV INTERSECTS

QUINCY AV INTERSECTS

5103 Calvert Insurance broker 241-0274

Calvert Larry E © 241-0274

DENVER AV INTERSECTS

5220 Public Library (East Br) 231-5481

S VAN BRUNT BLVD INTERSECTS

HARDESTY AV INTERSECTS

CNOT OPEN

5502 Mahurin Louis C © 231-8106

(NOT OPEN BET '4 BLK EAST

OF DRURY AV AND BLUE RIVER)

OAKLEY AV INTERSECTS

ZIP CODE 64127

(NOT OPEN) (NOT OPEN)

TOPPING AV INTERSECTS
ZIP CODE 64126
5800#Sawyer Ernest 241-0296
5801 Neal Johnnie Mrs 231-5971
5802 Taylor Murtha Mrs
5803 Jordan Mario 5804\*Harris Harrietta 5805 Gray Linda 5806 Andrews Frankie 5807 Vacant 5807 Vacant 5808 Evans Virgie 5809 Marshall Roy 241-4611 5810 Wiggins Lyla J Mrs 231-3851 5811 ★Johnson Shirley 483-7388 5811\*Johnson Shirley 483-7388
5812\*Robins Timothy
5813 Mathews Henry A 241-2471
5814 Cummings Hayward 231-4505
5815 Vacant
5816 Vacant
5817 Vacant
5818 Vacant
5819 Wheat P P 241-4932
5820\*Jackson Lozo 5820 x Jackson Lozo
5821 Larry Deroughrous 231-3138
5822 Vacant
5823 x Billings Ronnie
5824 Calhoun Henry E 231-1333
5825 Mallory Don D 483-5880
5826 Vacant 5827 Vacant 5827 No Return 5828 Vacant 5829 Howard Serrell 241-7991 5829 Howard Serrell 241-7991
5830★Gipson Alberta
5831★Mc Gee Pamela 231-6942
5832★Frank Rozene
5833 Vacant
5834 Nichols Sharon L ⊚ 241-1466
5835 Roberts Gertrude 483-4913
5836 Hunter Mary
5838★Caldwell Carlton Rev 241-8457
5840 Fulson Robt 241-0945
5842 Vacant
5844 Saunders Wanda 241-0786 5844 Saunders Wanda 241-0786 5846 Vacant 5848\*Williams Donald 483-6042 5848+Williams Donald 483-6042
5850+Nevels Eurma
5850+Nevels Eurma
683-1080
(NOT OPEN)
NEWTON AV ENDS
(NOT OPEN)
EWING AV INTERSECTS
CAMBRIDGE AV ENDS
(NOT OPEN)
BLUE RIVER CROSSES

### 20TH ST W -FROM 2001 MAIN WEST

ZIP CODE 64108

BALTIMORE INTERSECTS 117 Hallmark Cards whse

WYANDOTTE INTERSECTS SOUTHWEST BLVD INTERSECTS 222 Midwest Creamery & Dairy Supply Co 421-1177 CENTRAL INTERSECTS 300 No Return 310 Independent Elec Mach (Whse) 471-2610

316 Aries Installation & Remodeling 471-5885 BROADWAY INTERSECTS

414 Assn For The Blind stge & whse WASHINGTON INTERSECTS
500 Castro Alicia 221-6742
502 King Joan 842-8523
504\*Quintane Isabel 221-8297
506 Padilla Mauricio 474-9754
508 Vacant
510\*Flynn Paul
512 Vacant 514 Durrman Ralph A 421-6584 516 Tate James 518 Schneider Myrle 471-1389

PENNSYLVANIA AV INTERSECTS

615 Garcia Aurora L Mrs ©
JEFFERSON INTERSECTS
711 Vargas Maria Mrs © 421-1419
713 Goodson John H @ 421-1427
715 Esquivel Blas © 421-1492
717 Lopez Edw 474-8623
719 Ruth's Confectionery
SUMMIT INTERSECTS

MADISON AV INTERSECTS
WEST PENNWAY ST INTERSECTS
BELLEVIEW AV INTERSECTS
(NOT OPEN TO TRAFFIC BET
BELLEVIEW AV AND JARBOE)
JARBOE AV INTERSECTS 900 Edcor Safety Equipment Co 221-7678

HOLLY INTERSECTS 1201 Lopez Eri Jr © 1203 Krantz Earl © 221-0773 1205\*Thomas Robt 1207 Tapia Pete A © 421-0566 1211 Vacant 1211 Vacant
1213 Zarate Ramon ⊚ 842-2881
1214 Rivera Louis R ⊚ 421-5325
1215 Rangel Consuelo O ⊚ 221-8736
1217 Cortez Julio Jr ⊚ 221-4684
1221 Mora Ralph Jr ⊚ 421-0869
1223 Mora Ralph 471-7478
MERCIER INTERSECTS

### 20TH ST TER E -FROM 201 AGNES AV EAST

ZIP CODE 64127 3002 Vacant 3008 Vacant 3012 Simmons Ersulene 483-8489 2d Fl Vacant 3014 Creer David ⊚ 231-5408 3015 Malone Nathl ⊚ 241-8784 Henderson Priscilla M Mrs © 3208 Williams Anna M Mrs © 483-8879 3211 Ferguson Roberta L © 241-3983 3214 Vacant 3215 Smith Esau ©

3301★Oliver Mable 3303★Cole Darlene 241-1516 3305 Alexander Jean 3307 Vacant 3315 Vacant 3317 Jackson Birdie Mrs 231-3387 3319 Young Alice Mrs ⊚ 483-2082 3321 Lowery Robt E ⊚ 241-6675 3326 Hudson Tyree R ⊚ 483-7652 127 Apartments
INDIANA AV INTERSECTS
(NOT OPEN BET INDIANA AV
AND JACKSON AV)

3217 Stewart Harper @ 483-6178

3227 No Return

JACKSON AV INTERSECTS 4200 Kreglingen Eugene © 4201 No Return 4204 \*\*Carter Jimmie L 4205 Williams Cath Mrs © 4208 Williams Geo E © 483-5758

# 20TH ST TER W —FROM 2010 HOLLY

ZIP CODE 64108 1200 Pecina Marshall G @ 842-0765 1201 Summers S H @ 1203 Moreno Lucy G Mrs @ 1205 Dyke Wm @ 421-0005 1206 Harris John @ 221-8472 1207 No Return 1208 Gill Alfred ⊚ 1209 Archuleta Robt ⊚ 1210 Ruiz Jesse ⊚ 1211\*Pecina D 1212\*Ruiz Arth 1212\*Ruiz Arth
1213 Sparks Nita 471-6804
1214 Fforez Julian I @
1216 Peddycoart Russell @ 474-8366
1217 Strainberg Robt @ 842-2540
1218 Sparks Elgean @ 221-5893
1219 Chavez Urbano @ 842-2157
1220 Archuleta Alf B @ 421-5068
1221 Aguilar Alfred @
1225 Chavez Louis @ 421-6010
1226 Sparks Raymond 474-4292
MERCIER INTERSECTS

1302 Chisam Johnnie 471-6539 1303 Vacant 1305 Vacant 1306 Garcia Louie © 42I-6368 1307 Hooker James A © 842-7157 1308 Sparks Ronnie © 421-0695 1309 Vacant 1310 Salled Phillis 1310 \ Salled Phillis
1311 Vacant
1312 \ Olden Preston
1313 Ojeda Severo G @ 221-3496
1315 Vacant
1317 Vacant

### 21ST AV E (NORTH KANSAS CITY) FROM 2100 BURLINGTON EAST

ZIP CODE 64116
BUCHANAN INTERSECTS
CLAY INTERSECTS
201 Mc Connell James L dentist 842-2235
SWIFT INTERSECTS
308 Minor Laboratory dental laby
842-7255
306 Vacant
ERIE INTERSECTS

ZIP CODE 64108
FAYETTE AV INTERSECTS
GENTRY INTERSECTS
HOWELL INTERSECTS Mc Elroy Dagg School Annex cor City Playgrounds IRON INTERSECTS 805 Apartments 1 Austin Sandra K 842-5648

1 Austin Sandra K 842-5648
2 Strickland Larry A
3 Hobbs Lawrence
4 Brown Beverly 421-6120
Bsmt Vacant
306 Slavens Jim F Rev 842-5282
807 Apartments
1 Vacant
2 Ross Robt
3\*Delaney L B
4 Sahni S K
5 Kinder M Helen 221-1360

4 Sanni S K 5 Kinder M Helen 221-1360 6★Newman Linda 808 Soul's Harbor Tabernacle Annex

S08 Soul's Harbor Tabernacle Annex
809 Apartments

1 Crisp Lyman 221-6894

2 Skinner Zula B 421-0639

3 Mc Gatha Helen
Bemt\*England Betty 471-1294
Bemt\*Morgan Becky
810 Soul's Harbor Tabernacle 842-5282
812 Hollis Charles V © 842-3069
813 Apartments

1\*Coreen Lena ©
2\*Shirley C J
3\*Ghott R
4\*Lentz Wm 221-2773
814 Middleton Mary E Mrs © 842-4176
816 Boring Edith E Mrs ©
817 Apartments

1\*Sloan Lois
2 Mc Call Wm © 221-1630
3 Tinney Oneta

2 Mc Call Wm ⊚ 221-1630
3 Tinney Oneta
4 Woodard Clara 221-6996
818\*Petree Brian 842-9546
820 Keltner E Wayne ⊚ 221-8214
821 Apartments
1 Honeycutt Mary E 842-1851
2\*Greer Ida L 842-3670
Rear Bellew Hazel Mrs 221-2755
823 Apartments
1 Covey Alice Mrs 221-5136
2 Moore Josephine 471-4729

1 Covey Alice Mrs 221-5136
2 Moore Josephine 471-4729
4\*Smith Patricia 421-7114
Bsmt Williams Helen B 471-1965
Rear Watson
STREET CONTINUED

STREET CONTINUED

825 Apartments

1 Young Lucille Mrs

2\*Martin M H 221-4819

3 Wray Marie W 221-3146

5\*Chhosehi Susumu

6 Norris Connie 221-9367

826 Reese Leo L @ 842-8625

Bsmt Gray Delbert N 421-8397

827 Apartments

1 Presley Beverly Mrs 221-1554

2\*Black Retta 221-1562

3\*Mosseer Lillian

3★Mosser Lillian 4 Lind Gregg W 842-6389

828 Apartments
1 Robinson Deborah 221-4129
2 Lammers Margt S Vacant Marrs Linda J

4 Marrs Linua v
829 Apartments
1st Fl Chaney Bessie Mrs ② 842-5949
2d Fl★Mc Gonnigal Susan 474-9126
1★Esgleman Harold
2 Rowland James E 474-4652
3 Burns Ruth 471-4079

330 Apartments
1★Barnett Lisa
2★Henderson Jerry
3★Cordry J A
4★Adney Richd 842-2279
5★Anderson Vicki 842-6463
★Lauerty Elaine L 474-3474

2d Fl\*Domann Steve 833 Apartments
1 Mc Pheeters Alvin L 221-7733

Wilson 4★Fischer Joni

4 WFISCHET JOHN
5 Bell Jennie
6 Copeland W
7 Edwards Rosa L Mrs
8 Coffey Gary
9 Vacant
835 Creason Julia F Mrs 221-3446
Rear Richards Wm F 221-3448

Rear Richards Wm F 221-3498
KNOX INTERSECTS
1000 Crockett Clyde F © 221-8571
1001\*Taylor Dan 842-1565
Bemt\*Sopeer Steve
1002 Kanabel Mary E Mrs © 842-968

1001\*Taylor Dan 842-1565
Bamt\*Sopeer Steve
1002 Kanabel Mary E Mrs © 843-302
1003\*Lanery F
1004 Woody Dorothy Mrs ©
1005 Apartments
1\*Lowe Hugh
2 Mankin Betty Mrs
Bamt\*Shepard Alice A
1006 Parsons Clarence E © 221-325
1007 Funkhouser Tom A © 843-002
1008 Williamson Gwendolyn H Mrs ©
842-6936
1009 Mead Alva R ©
1010 Bethel Gwendolyn ©
1011\*Spark Melvin L © 474-005
1012 Nash Robt J ©
1014 Moore John 421-2564
1015 Routh Clarence H © 842-517
Bamt Tilton Yolanda A
1016 Engel Roger 221-7838
1017\*Erdman Albert Jr 421-112
1018\*Cantrell Pamela
1019\*Johnson Pauline 842-504
1021 Cook Charles A © 221-304
Bamt Lehnhart John
1022 Quinn Ervin B © 842-513
1023 Timmons Donald A © 431-421
1024 No Return
Bamt Samborski Debra 843-000
1025 Edgell Donald 221-1457
1026 Mc Intosh Dorothes Mrs © 302-402
1027 Carroll Martha R Mrs © 303-402
1031 Vacant
1032 Vacant
1033 Pritchard Charles T ©
1035 Green Hobert W © 442-403
1037 Apartments
1 Biggs Mary C Mrs 62-773
2 Matthews Harnold W 443-403
2 Matthews Harnold W 443-403

1037 Apartments 1 Biggs Mary C Mrs 842/188 2 Matthews Harold W 0 42-MACON INTERSECTS

MACON INTERCORPE

1 No Return

2 Carpenter Fern Mrs 6716

Bemt+Zook Golda I 843-847

1201 \* Haldiman Freds 471-471

1202 Fowler Evelyn

1203 \* Austraante

Bemit Zook Golda I 843-847

1201 \* Haldiman Freds (71-47)

1202 Fowler Evelyn ©

1203 Apartments

1 Mc Claskey Berths E 16

2\*Zinn D G

3 Wonderly Mary H 211-4

4 Grady Maurine 221-468

Bemt Chamberlain Lorna 211-1204 Cordell Delbart F © 225

1206 Stine Hazel L Mrs © 211-206 Stine Hazel L Mrs © 211-206 Stine Hazel L Mrs © 211-208 Scobee Donald E © 451-221

1208 Scobee Donald E © 451-245

1219 Bendure Mary A Mrs © 211-210 Mc Clanahan Alice L 16

842-9654

1211 Ross Glen E © 451-245

1212 Fitzgerald Jefferson R 1214 \* Jasper Geo \* Young Virginis E Mrs 1214 \* Jasper Geo \* Young Virginis E Mrs 1216 Thornsberry Hussy J 1217 Pope Wm E © 551-241

1218 Stevens Wm T © 1219 \* Schuchat Ernst 1220 Alderson Wm E © 1221 Irwin Carl 1222 Tennison Elbert C 0 1223 Ingram Wm F © 1224 \* Soper Steven © 1225 \* Snipes Lavon \$13-45 |

1226 Cook Frances E Mrs 1229 Rolston William E Mrs 1229 Rolston William E Mrs 1229 Rolston William E Mrs 1221 Raley Josephine L Mrs 1223 Echelbarge Gas 1 1224 Apartments 1 Enholf Gertrain I 2 2 Schuchart Gas 1 237 \* Pone Mrs 1 237 \* Pone

**Meyer Boulevard at Prospect** 

# & S SEWER SERVICE 24 HOUR SERVICE - 365 DAYS PER YEAR

NO OVERTIME CHARGES ON NIGHTS, WEEKENDS OR HOLIDAYS

34

35 WEST

37

2607 Drury Av.

Tel. 921-9425

| E 20TH ST—Contd   |      |
|---|------|
| 4411 Diels Edith Mrs ⊚ 231-5215                           |      |
| 4417 Strahan Georgia Mrs ⊚ 241-2<br>CYPRESS ST INTERSECTS | 2901 |
| 4510 Overman Etta M Mrs ⊚                                 |      |
| 4511 Vacant   |      |
| 4512 Van Gorkom Una K 231-6982                            |      |
| 4513 Simpson Virgil H @ 231-4695                          |      |
| 4514 Atwood Ira R ⊚ 241-9836                              |      |
| 4515 Webster Bobbie ⊚                                     |      |
| 4516 Vacant   |      |
| 4517 Keeney S A 241-4636                                  |      |
| 4517½ ★ Cheek Day   |      |
| 4519 Mills Lee Jr   |      |
| 45191/2 Vacant  |      |
| ELMWOOD AV INTERSECTS                                     |      |
|   |      |
|   |      |

| ELMWOOD AV INTERSECTS                   |
|---|
| 2                                       |
| ELMWOOD AV INTERSECTS                   |
| 4604 Dockter Donald J 231-8837          |
| LAWN AV INTERSECTS                      |
| 4701 Connely's Self Service Market gros |
| 231-6752                                |
| 4703 No Return                          |
| 4712 Mc Dougal Floyd L ⊚ 483-2991       |
| LISTER AV INTERSECTS                    |
| 4807 Brandenburg Virgil L ⊚ 241-9681    |
| 4809 Riddle Doyle G © 483-3336          |
| 4811 ★ Nelson Eunice                    |
| 4815 Wood E Leroy @ 231-5544            |
| 4817 Hape E N 483-7125                  |
| 4900 Brubeck Alf D @                    |
| 4902 ★ Feazell Betty Jo                 |
| 4904 ★ Nelson Audrey                    |
| 4906★Griffin Wm F 483-9240              |
| 4907 Eureka Dress Shop 241-2184         |
| Arbuckle Florence Mrs @ 241-2184        |
| 4911 Delph Gladys I Mrs ⊚               |
| 4915 Fisher Don ⊚                       |
| POPLAR AV INTERSECTS                    |
| 4920 ★ Fitzpatrick Hugh D ⊚             |
| 4925 ★ Holloway Bert 483-2521           |
| 4927 Vacant                             |
| 4929 ★ Mc Ilvene Steve 483-8418         |
| 4933 ★ Hudson Harold L © 241-2761       |
| ★Howell Mary 241-2761                   |
| 4937 Howard Marie R @ 241-6257          |
| 4943 Fortune Wm E @ 231-6617            |
| BRIGHTON AV INTERSECTS                  |
| QUINCY AV INTERSECTS                    |
| 5103 Calvert Larry E @ 241-0274         |

| 4943 Fortune Wm E @ 231-6617           |  |
|--|--|
| BRIGHTON AV INTERSECTS                 |  |
| QUINCY AV INTERSECTS                   |  |
| 5103 Calvert Larry E ⊚ 241-0274        |  |
| DENVER AV INTERSECTS                   |  |
| 5220 Public Library (East Br) 231-5481 |  |
| S VAN BRUNT BLVD INTERSECTS            |  |
| HARDESTY AV INTERSECTS                 |  |
| DRURY AV INTERSECTS                    |  |
| (NOT OPEN)                             |  |
| 5502 Mahurin Louis C @ 231-8106        |  |
| (NOT OPEN BET 1/2 BLK EAST             |  |
| OF DRURY AV AND BLUE RIVER)            |  |
| OAKLEY AV INTERSECTS                   |  |
| ZIP CODE 64127                         |  |
| (NOT OPEN)                             |  |
|  |  |
| 221                                    |  |
| TOPPING AV INTERSECTS                  |  |
| ZIP CODE 64126                         |  |
| 5800 Vacant                            |  |
| 5801 Neal Johnnie Mrs 231-5971         |  |
| 5802 ★ Taylor Murtha Mrs               |  |

| ZIP CODE 64126                      |
|-------------------------------------|
| 5800 Vacant                         |
| 5801 Neal Johnnie Mrs 231-5971      |
| 5802 ★ Taylor Murtha Mrs            |
| 5803 Vacant                         |
| 5804 Vacant                         |
| 5805 Vaughn Phillip D 231-8712      |
| 5806 ★ Andrews Frankie 231-6166     |
| 5807 ★ Davidson P F 483-0997        |
| 5808 Vacant                         |
| 5810 Wiggins Terry 231-3851         |
| 5811 Wright L W 231-3048            |
| 5812★Morris Robt E                  |
| 5813 Mathews Henry A 241-2471       |
| 5814 Cummings Hayward 231-4505      |
| 5815 Vacant                         |
| 5816★Miller Marva                   |
| 5817 Vacant                         |
| 5818 Vacant                         |
| 5819 ★ Williams Norma 231-0450      |
| 5820 Park Tower Apartments 483-1080 |
| 5821 Larry Deroughrous 231-3138     |
| 5822 Vacant                         |
| 5823 Jones Terrance D               |
| 5824 Vacant                         |
| 5825 ★ Mallory Don 483-5880         |
| 5826 Vacant                         |
| 5827 ★ Denmon Marion 231-8320       |
| 5828 ★ Watkins John 483-1677        |
| 5829 Vacant                         |
| 5830 Lorin Kathy 483-0342           |
| 5831 Vacant                         |
| 5832 Vacant                         |
| 5833 Templeton Willie F 483-0076    |
| 5834 Martinez Tom J @ 483-2651      |
| 5835 Vacant                         |
| 5836★Simmons Eric                   |
| 5838 ★ Caldwell Chas 241-4379       |
| 5840 Vacant                         |
| 5842 Holliman Mary 241-7702         |
|                                     |

| 5844★Howard Rosetta Mrs 241-3125<br>5846 Vacant   |
|---|
|   |
| 5848 Vacant   |
| 5850 Hanson Marie 483-2974  |
| 5852 Park Tower Garden Apts Ofc<br>483-1080   |
| (NOT OPEN)  |
| NEWTON AV ENDS  |
| (NOT OPEN)  |
| EWING AV INTERSECTS   |
| CAMBRIDGE AV ENDS   |
| (NOT OPEN)  |
| BLUE RIVER CROSSES  |
|   |
| 20TH ST W -FROM 2001 MAIN V   |
| ZIP CODE 64108  |
| ZII CODE 04108  |
| DATE TO THE STATE OF THE STATE |

| BALTIMORE INTERSECTS                            | ٠. |
|---|----|
| 117 Hallmark Cards unit ofc whse                |    |
|   | 39 |
| WYANDOTTE INTERSECTS                            |    |
| SOUTHWEST BLVD INTERSECTS                       |    |
| 222 Midwest Creamery & Dairy Supply<br>421-1177 | Со |
| CENTRAL INTERSECTS                              |    |
| 300 Curt's Auto Service repr 842-0313           |    |
| 316 Aries Installation & Remodeling             |    |
| 471-5885  |    |
| BROADWAY INTERSECTS                             |    |
|   | 45 |

| 414 Vacant                    |
|-------------------------------|
| WASHINGTON INTERSECTS         |
| 500 Vacant                    |
| 502 Vacant                    |
| 504★Meyers Colleen M          |
| 506★Padilla Mauricio 474-9754 |
| 508 Pavlovich Wm E 842-6569   |
| 510 Vacant                    |
| 512 Vacant                    |
| 514 Durrman Ralph A           |
| 516 No Return                 |
| 518 Schneider Myrle 471-1389  |
| -y                            |
|                               |

| MADISON AV INTERSECTS                |
|--------------------------------------|
| WEST PENNWAY ST INTERSECTS           |
| BELLEVIEW AV INTERSECTS              |
| (NOT OPEN TO TRAFFIC BET             |
| BELLEVIEW AV AND JARBOE)             |
| JARBOE AV INTERSECTS                 |
| 900 Edcor Safety Equipment Co 221-76 |
|                                      |

| HC   | DLLY INTERSECTS                |
|------|--------------------------------|
|      | Lopez Eri Jr ⊚                 |
| 1203 | Krantz Earl © 221-0773         |
| 1205 | Harris Gerald J                |
| 1207 | Tapia Pete D @ 421-0566        |
| 1211 | Naranjo Margarita Mrs @ 842-67 |
| 1213 | Zanata Ramon                   |
| 1214 | Rivera Louis R @ 421-5325      |
| 1215 | Rangel Consuelo O @ 221-8736   |
|      | Cortez Julio Jr ⊚ 221-4684     |
| 1221 | Mora Ralph Jr                  |
|      | Mora Ralph 471-7478            |
|      | RCIER INTERSECTS               |

| 20TH S | T TER | Е | -FROM | 201 | 269<br>AGNES |
|--------|-------|---|-------|-----|--------------|
|--------|-------|---|-------|-----|--------------|

| ZIP CODE 64127                          |
|---|
| 3002 Schwitzer Margt @ 231-5066         |
| 3008 Isom Susie F @ 241-5161            |
| 3012 Simmons Ersulene 483-8489          |
| ★Kearney Mamie 241-3553                 |
| 3014 Creer David ⊚ 231-5408             |
| 3015 Malone Nathl ⊚ 241-8784            |
| 3016 Vacant                             |
| 3017 Malone Daniel F @ 483-8174         |
| 3018 Buford Frances Mrs @ 231-5573      |
| 3019 Mc Combs Bessie Mrs © 241-821      |
| 3022 ★ Showers H E 483-0470             |
| 3024 Carroll Evalena Mrs @ 241-9666     |
| 3025 No Return                          |
| 3027 Nance James B @ 241-6160           |
| 3030 Foster Robbie Mrs ⊚ 241-2491       |
| Wilson Elmer A ⊚ 231-1279               |
| 3033 Woods Alphonso @ 483-9545          |
| = |

| Guyer James W 231-0661                 | - 8 |
|--|-----|
| WALROND AV INTERSECTS                  |     |
| 3200 ★Gross Edna Mae 241-0875          |     |
| 3202 Vacant                            |     |
| 3203 Vacant                            |     |
| Vacant                                 | 80  |
| 3206 Dean Elvin N @ 241-0328           | 80  |
| 3207 Henderson Priscilla M Mrs ⊚       | 00  |
| 3208 Williams Anna M Mrs © 483-8979    |     |
| 3211 Ferguson Roberta L Mrs © 241-3983 |     |
| 3214 Vacant                            |     |
| 3215 Smith Esau @                      |     |
| 3216 Ramzy Rubin 241-2078              | 80  |
| 3217 Stewart Harper @ 483-6178         | 80  |
| 3227 Banks Mayne S Mrs @ 483-6621      | OC  |
|  |     |
| 271                                    |     |
| 3301 ★ Mc Neal Ruby L 231-8371         | Bs  |
| 3303 Vacant                            | 81  |
| 3305 ★ Alexander Jean                  | 81  |
| 3307 Vacant                            | 81  |
| 3319 Young Alice Mrs @ 483-2082        | •   |
| 3321 Laurey Robert E ⊚ 241-6675        |     |
| 3326 Hudson Tyree R ⊚ 483-7652         |     |
| INDIANA AV INTERSECTS                  | 81  |
| (NOT OPEN BET INDIANA AV               | 81  |
| AND JACKSON AV)                        | 81  |
|  | 0.  |
| 192                                    |     |
| JACKSON AV INTERSECTS                  |     |
| 4200 Kreglingen Eugene ⊚               |     |
| 4201 Owens Dick                        | 81  |
| 4204 Humphrey Wm © 241-3288            | 82  |
| 4205 Williams Cath Mrs ⊚               | 82  |
| 4207 Vacant                            |     |
| 4208 Williams Can F @ 492 5750         |     |

### 10

4208 Williams Geo E @ 483-5758

| 20TH ST TER W —FROM 2010 HOLLY<br>WEST        | 1 Ĉovey             |
|---|---------------------|
| WEST  | 2 Cain D            |
| ZIP CODE 64108                                | 3 Willian           |
| 1200 Vacant                                   | 4★Gerge             |
| 1201 Summers Olive ©                          | 5 Vacant<br>★Turne  |
| 1203 Moreno Lucy G Mrs ©                      | STREET CO           |
| 1204 Vacant                                   | 825 Apartme         |
| 1205 Dyke Wm 421-0065                         |                     |
| 1206 Harris John ⊚ 421-7496                   | 1 Young<br>2 Park P |
| 1207 No Return                                | 3 Wray !            |
| 1208 Gill Alfred ⊚                            | 5 Igarash           |
| 1209 Archuleta Robt © 221-1268                | 6 Norris            |
| 1210 Ruiz Jesse @ 471-3228                    | 826 Reese L         |
| 1211 ★ Doyle Frances ◎ 221-5897               | #Garnet             |
| 1212 Larimore Ray E ⊚                         | 827 Apartme         |
| 1213 White Gary 474-5528                      | 1 ★ Cook            |
| 1214 Florez Julian I Jr ⊚                     | 2 Ortell (          |
| 1216 Peddycoart Russell ⊚                     | 3★Ortega            |
| 1217 Strainberg Robt ⊚ 842-2540               | 4★De Ja             |
| 1218 Sparks Elgean © 221-5893                 | 828 Apartme         |
| 1219 Chavez Urbano © 842-2157                 | 1 Lamme             |
| 1220 Archuleta Alf ©                          | 2★ Hough            |
| 1221 Ortega Glafira Mrs ⊚                     | 3★Robins            |
| 1225 Chavez Louis ⊚ 421-0147                  | 4 Davis I           |
| 1226★Gill Richd 421-5931                      | 829 Apartme         |
| MERCIER INTERSECTS                            | Bsmt Vacant         |
| 1302 Chisam Johnnie 471-6539                  | 1 Chane             |
| 1303 Vacant                                   | 2 Burns             |
| 1305 Vacant                                   | 3 <b>★M</b> un      |
| 1306 Garcia Joseph J © 42I-6368               | 4 Staffo            |
| 1307 Hooker James A ⊚ 842-7157                | 830 Apartme         |
| 1308 Sparks Ronnie ©                          | 1★Emme.             |
| 1309 Vacant                                   | 2 Sanford           |
| 1310 Vacant                                   | 3 Copelan           |
| 1311 Vacant<br>1312 Vacant                    | 4 Vacant            |
|   | 5 Vacant            |
| 1313 Ojeda Severo G ⊚ 221-3496<br>1315 Vacant | 832 Geenens         |
| 1317 ★ Rivera Gus                             | Bsmt ★ Coffee       |
| Total Rivera Gus                              | # Hawl              |
| 900   | 833 Apartme         |
| 228   | 1 Vacant            |

## 21ST AV E (NORTH KANSAS CITY)

| 2131 AV E (NORTH KANSAS CITY)        |
|--------------------------------------|
| FROM 2100 BURLINGTON EAST            |
|                                      |
| ZIP CODE 64116                       |
|                                      |
| BUCHANAN INTERSECTS                  |
| CLAY INTERSECTS                      |
| 201 Fotopoulos Chris K phys 471-2226 |
| Hendren Thomas H phys 471-2226       |
| SWIFT INTERSECTS                     |
| 304 Minor Laboratory dental laby     |
|                                      |
| 842-7255                             |
| 306 Agee Sales 221-6844              |
| 308 Merchandise International Inc    |
| 474-8083                             |
| ERIE INTERSECTS                      |
| FAYETTE INTERSECTS                   |
| FAILUE INTERSECTS                    |
|                                      |
| 229                                  |
| ZIP CODE 64108                       |
| 505 ★Grouse Jerry A 842-6714         |

| ZIP CODE 64108                 |       |
|--------------------------------|-------|
| 505★Grouse Jerry A 842-6714    |       |
| GENTRY INTERSECTS              |       |
| HOWELL INTERSECTS              |       |
| '16 North Kansas City High Sch | Annex |
| study hall building            |       |
| or City Playgrounds            |       |
| IRON INTERSECTS                |       |
|                                |       |

| 805 Apost   | 1   |
|---|-----|
| 805 Apartments  | 3   |
| 1 Austin Sandra K 842-5648                                |     |
| 2 Vacant<br>3 Mc Glothlin Monroe E 221-5                  | 2   |
| 4★Elrod Geo C 221-8873                                    | 0   |
| 806 ★ Ferguson Berney Rev 221-86                          | è   |
| 807 Apartments  | 1   |
| 1★Cave Mable B 471-0282                                   |     |
| 2 Bratcher C  |     |
| 3 George John   |     |
| 4 Burge David   |     |
| 5★Kinder M Helen 221-1360                                 |     |
| 808 Vacant  |     |
| 609 Apartments  |     |
| 1★Mc Quinn Donna  | ż   |
| 2 Skillier Zula HAI-0039                                  |     |
| 3 Mc Gatha Helen  |     |
| Bsmt Samborski Debbie<br>810 Grace Temple                 |     |
| 812 Hollis Charles V @ 842-3069                           | ŝ   |
| 813 Apartments  | ß   |
| 1 Mc Call Larry M ⊚                                       | Ä   |
| 2 Vacant  | 777 |
| 3 Hess P L 421-7849                                       | 9   |
| 814 Middleton Mary E Mrs @ 84                             | 2   |
| 816 Boring James W  |     |
| 817 Apartments  |     |
| 1 ★ Forrester Jennie                                      |     |
| 2 Mc Call Wm ® BA1-1630                                   |     |
| 3 Tinney Oneta  |     |
| 4 Woodard Clara 221-6996<br>818 Petree Lloyd F ⊚ 842-9546 |     |
| 820 Keltner E Wayne © 221-8214                            | è   |
| 821 Apartments  |     |
| 1 Honeycutt Mary E 842-1851                               |     |
| 2 Mc Williams Geo N Jr 421-6                              | 2   |
| Rear Bellew Hazel 221-2755                                |     |
| 823 Apartments  |     |

|    | 818 Petree Lloyd F ⊚ 842-9546    |           |
|----|----------------------------------|-----------|
|    | 820 Keltner E Wayne @ 221-8214   |           |
|    | 821 Apartments                   | 9         |
|    | 1 Honeycutt Mary E 842-1851      |           |
|    | 2 Mc Williams Geo N Jr 421-62    | ń         |
|    | Rear Bellew Hazel 221-2755       |           |
| 91 | 823 Apartments                   | 100       |
| Y  | 1 Covey Alice Mrs 221-5136       |           |
|    | 2 Cain Daisy Mrs 842-1904        | 300       |
|    | 3 Williams H B 471-1965          | Ž,        |
|    | 4★Gerger Steve 221-0352          | 8         |
|    | 5 Vacant                         |           |
|    | ★Turner Viola I 474-9291         |           |
|    | STREET CONTINUED                 | 1         |
|    | 825 Apartments                   | 100       |
|    | 1 Young Lucille Mrs              | 865.5     |
|    | 2 Park Pauline                   | 9000      |
|    | 3 Wray Marie W 221-3146          |           |
|    | 5 Igarashi Tohrie                | S. Salar  |
|    | 6 Norris Robt E 221-9367         | 200       |
|    | 826 Reese Leo L @ 842-9825       | 100       |
|    | ★Garnett Anna Mrs 474-8832       | 1         |
|    | 827 Apartments                   |           |
|    | 1★Cook Peggy M 221-5283          | 2000      |
|    | 2 Ortell Guelda N 221-5653       |           |
|    | 3★Ortega Golda                   | 3         |
|    | 4★De Jager Floy                  | 100       |
|    | 828 Apartments                   | 2.0       |
|    | 1 Lammers Margt S 842-8338       | 0.00      |
|    | 2 ★ Houghton Jacqueline 221-1794 | 2050      |
|    | 3★Robinson D 221-4129            | 36.00     |
|    | 4 Davis Bernadine                |           |
|    | 829 Apartments                   | 2.58      |
|    | Bsmt Vacant                      | 100       |
|    | l Chaney Bessie Mrs ⊚ VI2-59     | 4         |
|    | 2 Burns Ruth 471 4079            | Sec. 620. |
|    | 3★Munkers Pam S 471-7876         | 45        |
|    | 4 Stafford Roy                   |           |
|    |                                  |           |

| 830 Apartments                                    |
|---|
| 1★Emmerich S 471-0537                             |
| 2 Sanford James                                   |
| 3 Copeland Duane 842-0003                         |
| 4 Vacant  |
| 5 Vacant  |
| 832 Geenens Charles ⊚ 842:1735<br>Bsmt★Coffee Eli |
| ★Hawkins Susie 221-6838                           |
| 833 Apartments                                    |
| 1 Vacant  |
| 2 Mc Pheeters Alvin L 221-773                     |
| 3 Linder Ettie M 221-5198                         |
| 4 Honeycutt Jo Ann 842-1499                       |
| 5★Thomas Wayne 842-9314                           |
| 6 Jones Wm H 421-5127                             |
| 7 Bendercook Ron                                  |
| 8 Stephens Kathy                                  |
| 9 Frazier Donald K 221-2395                       |
| 835 Richards Wm F 221-3498                        |
| Creason Walter Mrs 221-3892                       |
| LANCON INTERPRETATION                             |

| KNOX INTERSECTS                   |
|-----------------------------------|
| 1000 Crockett Clyde F ⊚ 221-8571  |
| 1001 ★ Detmer Nellie M 221-5195   |
| Bsmt Vacant                       |
| 1002 Kanabel Mary E Mrs ⊚ 842-936 |
| 1003 ★Shepard Ruby © 842-2748     |
| 1004 ★ Woody Dorothy Mrs          |
| 1005 Apartments                   |
| 1★Russell Ruth 842-8453           |
| 2 Vacant                          |
| D                                 |

| Bsmt | Vacant                               |
|------|--------------------------------------|
| 1006 | Parsons Clarence E @ 221-3525        |
| 1007 | Funkhouser Tom A ⊚ 842-0352          |
|      | Williamson Gwendoln H Mrs © 842-6936 |
| 1009 | Mead Alva R ⊚                        |



2525 Gillham Rd. 1509 S. Noland Rd.

# **AUTOMOBILE CLUB OF MISSOURI**

# SERVICE BUREAU CORPORATION A SUBSIDIARY OF IBM DATA PROCESSING SERVICES In Street Kansas City, Missouri Tel. PLaza 3-214

# Company Lumber Tamm

# CENTRAL BANK of Kansas City, Mo.

**3030 TRUMAN ROAD** 

TEL. HUmboldt 3-1210

|  | _ |
|--|---|
| 19TH ST WCONTD   |   |
| 1911 S1 W-CUNITY  106 FRANCO MANUFACTURING CO WHSE HAI-3634 GUARANTEED PARTS CO INC WHSE HAI-3634 KANSAS CITY WAREHOUSE SERVICE CO HAI-3634 MC CORD CORP WHSE HAI-3634 108 SWETNAM & GRIER ILLUSTRATIVE PHOTOGRAPHY COML PHOTOGRAPHY HAI-6484 110 K C WAREHOUSE SERVICE CO |   |
| WHSE HAI-3634 KANSAS CITY WAREHOUSE SERVICE CO HAI-3634 MC CORD CORP WHSE HAI-3634   |   |
| 108 SWETNAM & GRIER ILLUSTRATIVE PHOTOGRAPHY COML PHOTOGRAPHY HA1-6484   |   |
| 110 K C WAREHOUSE SERVICE CO<br>WHSE HA1-3634<br>111 VACANT  |   |
| WYANDOTTE INTERSECTS 202 VACANT  |   |
| 208 FEDERAL LETTER CO INC<br>LETTER SERV HAI-5164  |   |
| WHOL RETAIL FLOUR SUPPLIES GRI-1511 211 KANSAS CITY WELDING & MACHINE WORKS HAI-540B 215 CITY FIRE DEPT STA NO 3   |   |
| CENTRAL INTERSECTS   |   |
| 311 ANDERSON H F ENGRAVING CO<br>HAI-1111<br>BROADWAY INTERSECTS   |   |
|  |   |
| (NOT OPEN BET BROADWAY STAND LIBERTY ST)ALLEN ST INTERSECTSLIBERTY ST INTERSECTSWYOMING ST INTERSECTS(NOT OPEN BET GENESSE ST(NOT OPEN BET GENESSE STAND STATE LINE ST)STATE LINE INTERSECTS   |   |
| WYOMING ST INTERSECTSGENESEE ST INTERSECTS(NOT OPEN BET GENESEE ST   |   |
| STATE LINE INTERSECTS  |   |
| 19TH ST TER E -FROM 1901<br>WOODLAND AV EAST   |   |
| ZIP CODE 64127<br>BROOKLYN AV INTERSECTS<br>2100 STANDARD LINEN SUPPLY   |   |
| HU3-6680   |   |
| AGNES INTERSECTS<br>3005 MOORE EARLINE CH1-8421<br>3007 KEITH PHILIP J   |   |
| CH1+6365   |   |
| 3012 VACANT  |   |
| 3014 WAYES IDA L MRS BE1-3655<br>MC CLENDON CLARA MRS<br>HU3-B824<br>3015 VACANT   |   |
| 3023 SEALS ROBT K • CH1-5936<br>3025 VACANT  |   |
| WALROND AV INTERSECTS<br>3101 MC CALLOP LEON ● HU3-7565<br>3102 HARRISON ELIZ HU3-3898<br>3103 CHARLES E T ● CH1-5594  | - |
| 3108 LUMPKINS WILL • HU3-8046  |   |
| 3110 EVANS RUBY L MRS • 3111 MATTHEWS WILLIE • BE1-3897 3117 VACANT 3119 MACK RUBY MRS •   |   |
|  |   |
| 3120 DAVIS OPHELIA MRS 6<br>BEL-1420<br>3122 GRIFFIN JOHNNY HU3-1535<br>3126 VACANT<br>COLLEGE AV INTERSECTS   |   |
| 271  |   |
| 3303 VACANT<br>3307 VACANT<br>3309 GRAY PEARL MRS<br>3310 COATS ELLEN MRS • CH1-4460   |   |
| 3311 BEASLEY LEE • HU3-0340<br>3312 MC NEAL ONITA MRS BE1-1231   |   |
| 3314 GRANGER ROBT<br>3315 VACANT<br>3316 KITCHEN MABLE H ● BE1-2932<br>DAVIS ELMAL MRS BE1-2932<br>3317 TIGER ROSALIE MRS  |   |
| 3317 TIGER ROSALIE MRS 3318 ANTWINE LUGENIA MRS  BE1-6467  |   |
| 3316 ANTWINE LUGENIA MRS • BEI-6467 3319 WILLIAMS ROSELLE MRS 3320 HAYSLETT WM T CH1-4051 3321 LANDON B LOUISE MRS •   |   |
| 3322 NOCILLA EMMANUEL •  |   |
| 3326 NU RETURN   |   |
| 3327 WELLS M BEATRICE MRS • CHI-3134 3328 MC CULLOUGH ANN M MRS • 3329 REED ARWILDA HU3-1053INDIANA AV INTERSECTS  |   |
| 70 TATE AV INTERSECTS  |   |
| 19TH ST TER W -FROM 1920<br>WYANDOTTE WEST<br>ZIP CODE 64108   |   |
| ZIP CODE 64108 209 KANSAS CITY MANTEL & TILE CO TILE CONTR VI2-2338 210 COLONIAL FIXTURE CO INC CARINET MAKERS   |   |
| 215 VACANT<br>217 GENERAL DIAPER SERVICE   |   |
| VI2-6336 218 VETERINARY LABORATORIES INC VI2-0114CENTRAL INTERSECTS  |   |
| CENTRAL INTERSECTSBROADWAY INTERSECTS  |   |

20TH AV E (NORTH KANSAS CITY)-FROM 2000 BURLINGTON EAST

EAST

---ZIP CODE 64116
---BUCHANAN INTERSECTS
---CLAY INTERSECTS
216 ART'S PACKAGE LIQUOR STORE
BA1-0010
218 PERRY'S TAVERN GR1-8715
222 VACANT
--SWIFT INTERSECTS
---(NOT OPEN BY SWIFT)
---ZIP CODE 64116
---NODAWAY INTERSECTS
---OZARK INTERSECTS (NOT OPEN)

Control of the Control of the Control of the

| 20TH AV # (NORTH CANASAS  20TH AV # (NORTH C | AD.     | MEMBI  | ER F.D.I.C.   |
|--|---------|--|---|
| 20TH AV # INDOTH KANSAS  20TH STE CODE 06119  20TH STE CODE  |         |  | 32  |
| Control  |         | QUEBEC INTERSECTS (NOT OPEN)RIPLEY INTERSECTS (NOT OPEN)                                   | 3602 VACANT<br>3603 WHITE FRANK HU3-4137<br>3604 REYNOLDS JOE L • HU3-3851                                      |
| 2011 ST E -FROM 2000 MAIN EAST  - HIP CODE MISS SETT VIZ-1080 - HI | 34      | 20TH AV W (NORTH KANSAS<br>CITY)-FROM 2000 BURLINGTON                                      | BE1-7510<br>3607 VACANT<br>3609 FARR SADIE L MRS ●  |
| 207 M ST E -PROM 2000 MAIN BAST  | Y<br>84 | i  | MONROE AV INTERSECTS  |
|  |         | 38   | CLEVELAND AV INTERSECTSMERSINGTON AV INTERSECTS   |
| 100 ANNEUSER-BUSCH INC DIV ORD  VILLEGRAD  VILLEGRAD  O 15TH VIZ-4177  | 39      | 2 HEREFORD HOUSE RESTR VI2-1080  | MYRTLE AV INTERSECTSJACKSON AV INTERSECTS 4203 VACANT   |
| 215 CADITAL SERVICES INC OF COLUMN ROBY ELEASE BROKER CLUME ROBY ELEASE BROKER CLUME ROBY ELEASE BROKER CANNOT CARRY ST INTERSECTS   | co      | 100 ANHEUSER-BUSCH INC DIV OFC<br>VI2-9533<br>ANHEUSER-BUSCH INC BEER<br>DISTR VI2-4177    | 4217 BILLINGS BERTHA A MRS 4219 WILHELM REBA 0 BEI-2322 4221 LOCKE ROBT D WRITER 0 CH1-3867SPRUCE AV INTERSECTS |
| 99   |         | 1 215 CAPITAL SERVICES INC. DEC.   | 4306 BLAU LEONIDE MRS • CH1+2192  |
| OAK INTERSECTS  401 VACANTCREEN ST INTERSECTS  401 VACANTCREEN ST INTERSECTS CREEN ST I  | )       | I MAI-0123   | 4311 MOBERLY LUCILLE M MRS • CHI-5826<br>4315 NO RETURN   |
| 14-1.0 COUNT TO TIMERSECTS   | 99      | OAK INTERSECTS   | 4400 RIDDLE GORMAN • HU3-3797<br>4401 BOLING BILL<br>4403 VACANT  |
|  |         | 401 VACANT   | CH1-3291<br>4407 BRAIUCA VICTOR F •   |
|  |         | TRACY AV INTERSECTS  | 4408 KANG JUNG<br>4409 THIEMER EVERETT W •  |
| 2200 SYLANG JAMES B BEI-8777 2200 STEWART HAMPTON D JAS 221 2200 STOVALL AUDIE BEI-8704 2200 STOVALL AUDIE BEI-8704 2210 STOVALL AUDIE BEI-8708 2200 STOVALL AUDIE BEI-8708 2210 STOVAL AUDIE BEI-8708 2210 STOVAL AUDIE BEI-8708 2211 MERIN AULIETE 2212 STOVAL AUDIE BEI-8708 2211 MERIN AULIETE 2212 STOVAL AUDIE BEI-8708 2211 MERIN AULIETESECTS 2212 STOVAL AUDIE BEI-8708 2213 JONES JOHN E 2215 CONTROL MERIN MISS E 2216 SAUSBY WHYBILE MS BUISH MISS E 2217 LOCKETT BETTY J 2217 LOCKETT BETTY J 2218 SAUSBY WHYBILE MS BUISH MISS E 2217 LOCKETT BETTY J 2218 SAUSBY WHYBILE MS BUISH MISS E 2318 SAUSBY WHYBILE MS BUISH MISS E 2319 SAUSBY SAUSBY E 2310 MERIN SAUSBY SEE E 2310 SAUSBY WHYBILE MS BUISH MISS E 2310 SAUSBY SAUSBY SEE E 2310 SAUSBY SAUSBY SEE E 2311 MISS SAUSBY SEE E 2311 MISS SAUSBY SEE E 2312 SAUSBY SAUSBY SEE E 2312 SAUSBY SAUSBY SEE E 2313 SAUSBY SAUSBY SEE E 2314 MISS SAUSBY SEE E 2315 SAUSBY SAUSBY SEE E 2316 SAUSBY SEE E 2317 SAUSBY SAUSBY SEE E 2317 SAUSBY SEE E 2318 SAUSBY SEE E 2319 SAUSBY SEE E 2310 SAUSBY SEE E 2311 SA | 46      | BROOKLYN AV)   | 4411 DIELS EDITH MRS 6 BE1-5215<br>4415 LOVAELL ANN L MRS 6<br>4417 STRAHAN SAML P 6 CH1-2901                   |
| ASIA METASTICS   |         | 2202 EVANS JAMES R BE1-5775<br>2204 WILSON JAMES L • BE1-5221<br>2206 STEWART HAMPTON D JR |   |
| 13-9-ASK AN INTERSECTS   2309 VACANT   2309 TOWNSELL MABEL MRS   |         |  | 4512 HICKS CARL R HU3-3276<br>4513 SIMPSON VIRGIL H •   |
| 2309   ASSET   | 269     | PARK AV INTERSECTS<br>2306 VACANT<br>2308 VACANT   | 4514 ATW 1D IRA R • CH1-9836<br>4515 CRU /LEY JERRY D •   |
| 1  |         | BE1-9040<br>OLIVE INTERSECTS   | 4516 WILLIAMS WM M e<br>4517 MILLS LEE JR   |
| 2515 BAUSEY MYSTLE MRS HU3-2137 2517 LOCKETT BETTY J 2517 LOCKETT SETTY  | 31      | WABASH AV INTERSECTS   | 4519 HINKEN HARRY M HU3-6445<br>4519% CREEDS WILBURN W BE1-3519   |
| PROSPECT AV INTERSECTS(NOT OPEN BET PROSPECT AVAND AGNES AVAILED BET PROSPECT AV 300 BET PROSPECT AV 300 JUNNES JANIE L MRS • 150 300 JUNNES JANIE L MRS • 151 300 JUNNES JANIE L MRS • 152 300 JUNNES JANIE L MRS • 153 300 AGACATY 3000 ADERSON COURTNEY L • 154 300 ADERSON COURTNEY L • 155 301 FREYEMBUTH ELSIE MRS • 156 301 FREYEMBUTH BELSIE MRS • 157 301 FREYEMBUTH BELSIE MRS • 158 301 FREYEMBUTH BELSIE MRS • 159 301 FREYEMBUTH BELSIE MRS • 150 31 FREYEMBUTH BELSIE MRS • 150 31 FREYEMBUTH BELSIE MRS • 150 31 FREYEMBUTH BELSIE MRS • 151 301 FREYEMBUTH BELSIE MRS • 151 301 BUSSEY ROBT DO CHI-7394 152 301 BUSSEY ROBT DO CHI-7394 153 301 ML ARS BARBARA P 150 302 BANKS WILLIE M MRS 150 302 BANKS WILLIE M MRS 150 302 BANKS WILLIE M MRS 150 302 PREVES CLEO HUJ-3-0336 151 302 PREVES CLEO HUJ-3-0346 152 303 PREVES CLEO HUJ-3-0356 153 304 ALACY JAMES W • CHI-6538 152 302 BYERS ARSHO • HUJ-3-0356 153 304 ALACY JAMES W • CHI-6538 152 303 WILLIAMS VIRGINIA MRS 152 303 WILLIAMS VIRGINIA MRS 152 303 WILLIAMS VIRGINIA MRS 152 303 MILLIAMS VIRGINIA MRS 153 304 ALACY JAMES W • CHI-6538 153 305 BRADLEY GERNARD 154 320 BEAR DE HUS MRS 155 400 LORD WRS W • CHI-6538 155 400 BERNARD WILLIAMS SALE MRS W • HUJ-52163 155 400 LORD WRS W • CHI-6538 156 VACANT 310 MRS MRS W • HUJ-6538 157 50 MUDICH MRS W • CHI-7693 158 50 MUDICH MRS W • CHI-7693 159 50 MUDICH MRS W • HUJ-6178 159 50 MUDICH MRS W • HUJ-6184 159 50 MUDICH MRS W • HUJ-6184 150 50 MUDICH MR            | 5       | 2515 BAUSBY MYRTLE MRS HU3-2137  | ELMWOOD AV INTERSECTS 4604 VERNON PANSY P MRS • BE1-8371  |
|  |         |  | 4701 CONNELY'S SELF SERVICE<br>MARKET GRO BE1-6752<br>4703 OGLE JOHN  |
| 3006 ABERGROMBIE JAMES BEI-8491 3007 BROCKS EVERETT 0 3009 ANDERSON COURTNEY L 0 CHI-8579 311 VACANT 3011 VACANT 3018 BEI-5501 3015 GARNER RUEY MRS 0 CHI-7394 3016 GARNER RUEY MRS 0 CHI-7394 3018 LARS BARBARA P 3018 LARS BARBARA P 3019 BUSSEY ROTT D 0 CHI-7493 3020 TURNLEY MARADOTE MRS 0 3021 FIUSHACT PRINCE TO 0 3022 BANKS WILLIE M MRS 3020 FIELDS FRANK C N-13-3746 3020 MAEI-0063 FRANK L 0 3021 BEI-5601 3022 BANKS WILLIEM MRS 3020 MAEI-0063 FRANK L 0 3021 HARRIS BARBARA J MRS 3020 MELI-1ARS 1 3020 MAEI-10063 FRANK L 0 3021 HARRIS BARBARA J MRS 3020 WILLIAMS CINA CHI-9149 3201 HARRIS BARBARA J MRS 3203 BRADLEY GERNARD 1 3204 HARRIS BARBARA J MRS 3205 BRADLEY GERNARD 1 3205 BRADLEY GERNARD 1 3206 BRADLEY GERNARD 1 3207 THOMAS HENRY C 0 3210 GREAD GERNARD 1 3211 GREEN EATHYL MRS 3212 GAVIS HARRY L 0 HU3-1127 3213 WODDARD MARY A MRS 0 3216 GRIDDINE NADINE MRS 0 HU3-4108 3217 GRIDDINE NADINE MRS 0 HU3-4108 3218 GRIDDINE NADINE MRS 0 3219 GRIDDINE NADINE MRS 0 3216 GRIDDINE NADINE MRS 0 3217 GRIDDINE NADINE MRS 0 3218 GRIDDINE NADINE MRS 0 3219 GRIDDINE NADINE MRS 0 3210 GRIDDINE SAML T 0 CHI-7693 3210 GRIDDINE NADINE MRS 0 3211 GREEN EATHYL MRS 0 3212 GRIDDINE NADINE MRS 0 3213 GRIDDINE NADINE MRS 0 3214 GRIDDINE NADINE MRS 0 3215 GRIDDINE NADINE MRS 0 3216 GRIDDINE NADINE MRS 0 3217 GRIDDINE NADINE MRS 0 3218 GRIDDINE NADINE MRS 0 3219 CUNNINGHAM JASPER L 3300 MC FADDEN WM D 0 HU3-4096 3300 MITCHELL THELMA MRS 0 3300 FINDLEY JOHNER 0 HU3-5183 3300 FINDLEY JOHNER 0 HU3-5183 3300 FINDLE NADINE MRS 0 3300 MITCHELL THELMA MRS 0 3300 FINDLE OUT THE SECTS 0 HU3-5183 3300 FINDLE OUT THE SECTS 0 HU3-5193 3300 FINDLE OUT TH | 5       | BE1-5620   | HU3-2991  |
| 3011   VACANT   3013   FREYERMUTH ELSIE MRS   3011   VACANT   3013   FREYERMUTH ELSIE MRS   3016   VACANT   3016   VACANT   3017   VACANT   3017   VACANT   3017   VACANT   3018   VACANT      |         | 3006 ABERCROMBIE JAMES BE1-8491<br>3007 BROOKS EVERETT ●<br>3008 VACANT                    | 4807 BRANDENBURG VIRGIL I .   |
| 197   SIL   1981   1982   19   | •       | 3011 VACANT  | 4809 RIDDLE DOYLE G • HU3-3336<br>4811 VACANT<br>4815 WOOD F LERDY • BF1-5504                                   |
| 3018 LARS BARBARA P   3019 BUSSEY ROBET DO CHI-7493   3019 BUSSEY ROBET DO CHI-7493   3021 STRONG LAWRENCE J • 4907 EUREKA DRESS SHOP CHI-218   4908 MILDER CLAUDIA MRS • 4907 EUREKA DRESS SHOP CHI-218   4908 MILDER CLAUDIA MRS • 4907 EUREKA DRESS SHOP CHI-218   4908 MILDER CLAUDIA MRS • 4907 EUREKA DRESS SHOP CHI-218   4908 MILDER CLAUDIA MRS • 4907 EUREKA DRESS SHOP CHI-218   4908 MILDER CLAUDIA MRS • 4907 EUREKA DRESS SHOP CHI-218   4908 MILDER CLAUDIA MRS • 4907 EUREKA DRESS SHOP CHI-218   4908 MILDER CLAUDIA MRS • 4907 EUREKA DRESS SHOP CHI-218   4908 MILDER CLAUDIA MRS • 4907 MILDER CLAUDIA MRS • 4907 MILDER CLAUDIA MRS • 4907 MILDER CLAUDIA MRS • 4911 DELPH GLADYS I MRS • 4911    | 97      | BE1-5801<br>3015 GARNER RUBY MRS • CH1-7394<br>3016 VACANT                                 | 4900 BRUBECK ALF D • CH1-1322   |
| 3021 STRONG LAWRENCE   0   |         | 3018 LARS BARBARA P<br>3019 BUSSEY ROBT D • CH1-7493                                       | 4904 REED DONALD B<br>4906 HOLDER CLAUDIA MRS •<br>4907 EUREKA DRESS SHOP CH1-2184                              |
| 3026 WASHINGTON FRANK L  |         | 3021 STRONG LAWRENCE J • HU3-4672  | ARBUCKLE FLORENCE MRS • CH1-2184  |
| 1  | 71      | BE1-0063   | BE1-3796<br>POPLAR AV INTERSECTS<br>4920 SINK WM H ♥ BE1-7264   |
| 3202 BYERS ARSBY • HU3-3215 3203 WILLIAMS VIRGINIA MRS 3204 MIACY IMMS VIRGINIA MRS 3204 MIACY MESS W • CH1-6538 3205 BRADLEY GENARD 3206 JONES CHESTER A BE1-3222 3207 THOMAS HENRY C 3210 BEARD GENTRY • CH1-9149 3211 GREEN EATHYL MRS 3212 DAVIS HARRY L • HU3-1127 3213 WODDARD MARY A MRS •  HU3-33570 3216 GRIDDINE NADINE MRS • 3217 GRIDDINE NADINE MRS • 3218 VACANT 3218 VACANT 3219 CUNNINGHAM JASPER L 3219 CUNNINGHAM JASPER L 3210 TAPP MARY MRS 3210 TAPP MARY MRS 3210 TAPP MARY MRS 3210 TAPP MARY MRS 3302 MC FADDEN WM D • HU3-61811 3302 MC FADDEN WM D • HU3-61811 3305 MORRIS ROBT H • HU3-4096 3306 MITCHELL THEEMA MRS • 3310 JONES MYRA D HU3-0731 3010 MC FADDEN WM D • HU3-6181 3315 SUBER TILLIE L 3315 NAPIER WM HAULER HU3-1036 REAR VACANT 3315 NAPIER WM HAULER HU3-1036 REAR VACANT 3317 VACANT 3328 OWENS OZELL MRS CH1-8594 3319 GODWIN ROENA MRS • CH1-6935 CH1-8594 3320 GODWIN ROENA MRS • CH1-6935 CH1-8594 3320 OF FAULKNER FAITH MRS • BALES AV INTERSECTS 3600 FAULKNER FAITH MRS •  444 KANSAS CITY ASSN FOR THE 45 KANSAS CITY ASSN FOR THE 46 KANSAS CITY ASSN FOR THE 47 KANSAS CITY ASSN FOR THE 48 KANSAS CITY ASSN FOR THE 4937 FRADBURY OLGA J MRS 60 10306 JANUAR STAND 1206 JANUAR STAND 1207 JANUAR STAND 1208 JANUAR STAND 1209 JANUAR      |         | WALROND AV INTERSECTS<br>  3200 NO RETURN  | 4925 BINGHAM TUNY E 6 HU3-5286  |
| VILLIAMS GINA   120  |         | 3202 BYERS ARSBY • HU3-3215<br>3203 WILLIAMS VIRGINIA MRS                                  | 4937 BRADBURY OLGA J MRS • CH1-5171   |
| 3210 BEARD GENTRY • CH1-9149 3211 GREEN EATHYL MRS • GENTRY • CH1-9149 3211 GREEN EATHYL MRS • HU3-1127 3213 WODDARD MARY A MRS • HU3-3570 3215 GRIDDINE NADINE MRS • HU3-4108 3217 GRIDDINE SAML T • CH1-7693 3218 VACANT 3219 CANN BRUND MARTINE MRS BEI-1489 3219 CANN BRUND MARTINE MRS BERANDON ALONZOCOLLEGE AV INTERSECTS  3301 MC FADDEN WM D • HU3-6181 3305 MORRIS ROBT H • HU3-4096 3306 MITCHELL THEMA MRS • 3306 MITCHELL THEMA MRS • 3307 JENKINS ULYSES • HU3-5143 BSMT SHAMP ROOSEVELT 231-2318 3309 FINDLEY JOHN L • CH1-6914 3310 JONES MYRA D HU3-0731 DUMAS BIRDIE D BEI-2072 3312 NOLEN THOS J • BEI-6044 3315 SUBER WILLIE L • 3317 VACANT 3316 VACANT 3316 VACANT 3316 NAPIER WM HAULER HU3-1036 REAR VACANT 3328 OWENS OZELL MRS CH1-8594 3329 GODWIN ROENA MRS • CH1-6385INDIANA AV INTERSECTS 360 FAULKNER FAITH MRS •  161 BALES AV INTERSECTS 360 FAULKNER FAITH MRS •  414 KANSAS CITY ASSN FOR THE BLIND HA1-5066 418 MOORE BETTY J MRS BA1-0006  |         | WILLIAMS GINA<br>3204 LACY JAMES W ● CH1-6538  | BRIGHTON AV INTERSECTS  |
| 3213 WOODARD MARY A MRS O HU3-3570 3215 GRIDDINE NADINE MRS O HU3-4108 3217 GRIDDINE SAML T O CH1-7693 3218 VACANT JOHNSON MARTINE MRS BEL-14459 3219 CUNNINGHAM JASPER L BEL-1415 3220 TAPP MARY MRS BRANDON ALONZOCOLLEGE AV INTERSECTS  3301 MC FADDEN WM D O HU3-6181 3302 VACANT 3307 MORRIS ROBT H O HU3-4096 3306% COLE PAUL A HU3-0071 3307 JENKINS ULYSSES O HU3-5143 BSMT SHAMP ROOSEVELT 2311-2318 3319 JONES MYRA D HU3-0731 DUMAS BIRDIE D BE1-2072 3315 NUBER WILLIE L O 3316 NAPIER WM HAULER HU3-1036 REAR VACANT 3317 VACANT 3327 VACANT 3327 VACANT 3327 VACANT 3327 VACANT 3328 DWENS OZELL MRS CH1-8594 3329 GODWIN ROENA MRS O CH1-7995 CH1-7995 3330 ADAMS MARGIE H MRS O CH1-7995 CH1-7990 CH1-7995 CH1-7995 CH1-7995 CH1-7995 CH1-7995 CH1-7995 CH1-7997 CH1-7995 CH     |         | 3207 THOMAS HENRY C<br>3208 VACANT   | I BE1-5481  |
| ### HU3-3570  3215 GRIDDINE NADINE MRS 0  HU3-4108  3217 GRIDDINE SAML T 0 CH1-7693  3218 VACANT  JOHNSON MARTINE MRS  BE1-1489  3219 CUNNINGHAM JASPER L  BE1-1415  3220 TAPP MARY MRS  BRANDON ALONZO COLLEGE AV INTERSECTS  3301 MC FADDEN WM D 0 HU3-6181  3302 VACANT  3305 MGRRIS ROBT H 0 HU3-4096  3306 MITCHELL THELMA MRS 0  3306 MITCHELL THELMA MRS 0  3307 JENKINS ULYSSES 0 HU3-5143  BSMT SHAMP RODSEVELT 231-2318  3309 FINDLEY JOHN L 0 CH1-6914  3315 SUBER WILLIE L 0  3316 NAPIER WM HAULER HU3-1036  REAR VACANT  3317 VACANT  3317 VACANT  3324 HOLLOWELL SADIE 0 BE1-4632  CLARK MATTIE  3327 VACANT  3328 GDWNN ROENA MRS 0  CH1-7995  3330 ADAMS MARGIE H MRS 0  CH1-7995  3300 FAUNKHER FAITH MRS 0  161  161  162  163  164  165  165  161  164  16 MOORE BETY J MRS BA1-0006  164  168 MOORE BETTY J MRS BA1-0006  |         | 3212 DAVIS HARRY t. • HU3-1127   |   |
| 3218 VACANT     JOHNSON MARTINE MRS     BEI-1489 3219 CUNNINGHAM JASPER L     BEI-1415 3220 TAPP MARP WRS     BRANDON ALONZO    COLLEGE AV INTERSECTS  3301 MC FADDEN WM D • HU3-6181 3302 VACANT 3305 WACANT 3306 MITCHELL THELMA MRS • 3306 MITCHELL THELMA MRS • 3307 JENKINS ULYSES • HU3-5143 BSMT SHAMP RODSEVELT 231-2318 3309 FINDLEY JOHN L • CHI-6914 3310 JONES MYRA D HU3-0731 DUMAS BIRDLE D BEI-2072 3311 NOLEN THOS J • BEI-6044 3315 SUBER WILLIE L • 3316 WACANT 3315 VACANT 3317 VACANT 3317 VACANT 3324 HOLLOWELL SADIE • BEI-4632 CLARK MATTIE 3327 VACANT 3328 OWENS OZELL MRS CHI-8594 3329 GODWIN ROENA MRS • CHI-7095 3330 ADAMS MARGIE H MRS • CHI-6385INDIANA AV INTERSECTS 3600 FAUKWERF FAITH MRS • BALES AV INTERSECTS 3600 FAUKWERF FAITH MRS •  |         | HU3-3570<br>3215 GRIDDINE NADINE MRS ♥   | 5502 MOULDER DONALD   |
| 3219 CUNNINGHAM JASPER L BE1-1415 3220 TAPP MARY MRS BRANDON ALONZOCOLLEGE AV INTERSECTS  3301 MC FADDEN WM D • HU3-6181 3302 VACANT 3305 MORRIS ROBT H • HU3-4096 3306 MITCHELL THELMA MRS • 3307 JENKINS ULYSSES • HU3-5143 BSMM SHAMP RODSEVELT 2311-2318 3309 FINDLEY JOHN L • CH1-6914 3310 JONES MYRA D • HU3-6181 3315 NOBER WILLIE L • 3316 NAPIER WM HAULER HU3-1036 REAR VACANT 3317 VACANT 3317 VACANT 3324 HOLLOWELL SADIE • BE1-4632 CLARK MATTIE 3327 VACANT 3328 OWENS OZELL MRS CH1-8594 3329 GODWIN ROENA MRS • CH1-7995 CH1-7995 CH1-7995 3330 ADAMS MARGIE H MRS • CH1-6385INDIANA AV INTERSECTS 3600 FAUKKNEEF FAITH MRS • 418 MOORE BETTY J MRS BA1-0006 418 MOORE BETTY J MRS BA1-0006   |         | 3218 VACANT<br>JOHNSON MARTINE MRS   | (NOT OPEN)  |
|  |         | 3219 CUNNINGHAM JASPER I   | (NOT OPEN)  |
| 3301 MC FADDEN WM D • HU3-6181 3302 VACANT 3305 MORRIS ROBT H • HU3-4096 3306 MITCHELL THELMA MRS • 3306 MITCHELL THELMA MRS • 3307 JENKINS ULYSES • HU3-5143 BSMT SHAMP RODSEVELT 231-2318 3309 FINDLEY JOHN L • CH1-6914 DUMAS BIRDLE D BE1-2072 3312 NOLEN THOS J • BE1-6044 3315 SUBER WILLIE L • 3316 NAPIER WM HAULER HU3-1036 REAR VACANT 3316 VACANT 3317 VACANT 3324 HOLLOWELL SADIE • BE1-4632 CLARK MATTIE 3327 VACANT 3328 OWENS OZELL MRS CH1-8594 3329 GODWIN ROENA MRS • CH1-7095 CH1-7095 330 ADAMS MARGIE H MRS • CH1-6385INDIANA AV INTERSECTS 360 FAUKKNEF FAITH MRS • BALES AV INTERSECTS 360 FAUKKNEF FAITH MRS • BALES AV INTERSECTS 360 FAUKKNEF FAITH MRS •  | 39      | BRANDON ALONZO   | (NOT OPEN)EWING AV INTERSECTSCAMBRIDGE AV ENDS  |
| 3306 MITCHELL THELMA MRS 0 3306% COLE PAUL A HU3-0071 3307 JENKINS ULYSSES 0 HU3-5143 BSMT SHAMP RODSEVELT 2312-2318 3309 FINDLEY JOHN L 0 CH1-6914 3310 JONES MYRA D HU3-0731 DUMAS BIRDLE D BE1-2072 3315 NOLER WILLIE L 0 3316 NAPIER WM HAULER HU3-1036 REAR VACANT 3317 VACANT 3317 VACANT 3324 HOLLOWELL SADIE 0 BE1-4632 CLARK MATTIE 3328 DWENS OZELL MRS CH1-8594 3329 GOWIN ROENA MRS 0 CH1-7995INDIANA AV INTERSECTS 3300 FAUKKNEEF FAITH MRS 0 BALES AV INTERSECTS 360 FAUKKNEEF FAITH MRS 0 418 MODER BETTY J MRS BAI-0006  |         | 3301 MC FADDEN WM D • HU3-6181<br>3302 VACANT  | (NOT OPEN)  |
| 3310 JONES MYRA D HU3-0731 DUMAS BIRDIE D BE1-2072 3312 NOLEN THOS J • BE1-6044 3315 SUBER WILLIE L • 3316 VACANT 3314 HOLLOWELL SADIE • BE1-4632 CLARK MATTIE 3324 HOLLOWELL SADIE • BE1-4632 CLARK MATTIE 3329 GODWIN ROBNA MRS • CH1-7995 3330 ADAMS MARGIE H MRS • CH1-6385 CH1-6385 AV INTERSECTS 3600 FAUKKNER FAITH MRS •  161 BALES AV INTERSECTS 3600 FAUKKNER FAITH MRS •  414 KANSAS CITY ASSN FOR THE BLIND HAI-5056 418 MOORE BETTY J MRS BAI-0006  |         | 3306 MITCHELL THELMA HOC A   | 35<br>20TH ST W -FROM 2001 MAIN WEST  |
| 3315 NULEN THOS J • BE1-6044  3316 NAPIER WM HAULER HU3-1036 REAR VACANT 3316% VACANT 3317 VACANT 3317 VACANT 3324 HOLLOWELL SADIE • BE1-4632 CLARK MATTIE 3327 VACANT 3328 OWENS OZELL MRS CH1-8594 3329 GODWIN ROENA MRS • CH1-7095 3330 ADAMS MARGIE H MRS • CH1-6385INDIANA AV INTERSECTS BALES AV INTERSECTS 360 FAUKWEEF FAITH MRS •  161  162  163  164  165  17 HALLMARK CARDS WHSE  3WYANDOTTE INTERSECTSSOUTHWEST BLVD INTERSECTS 222 MIDWEST CREAMERY & DAIRY SUPPLY CO HAI-1177CENTRAL INTERSECTS 300 CURT • S AUTO SERVICE VI2-0313 310 ZAHNER MFG CO KITCHEN UTENSILS HAI-7585 316 ZAHNER MANUFACTURING CO (FCTY)BROADWAY INTERSECTS 414 KANSAS CITY ASSN FOR THE BLIND HAI-5056 418 MODRE BETTY J MRS BAI-0006  | 1C      |  | 37  |
| PEAR VACANT 316% VACANT 3316% VACANT 3317 VACANT 3324 HOLLOWELL SADIE • BE1-4632 CLARK MATTIE 3327 VACANT 3328 OWENS OZELL MRS CH1-8594 3329 GODWIN ROBNA MRS • CH1-7995 3330 ADAMS MARGIE H MRS • CH1-6385 CH1-6385 CH1-6385 CH1-6385 AV INTERSECTS 161 BALES AV INTERSECTS 3600 FAUKWEEF FAITH MRS •  164 KANSAS CITY ASSN FOR THE BLIND HA1-5056 418 MODRE BETTY J MRS BA1-0006   |         | 3312 NULEN THUS J 6 BE1-6044   | 117 HALLMARK CARDS WHSE   |
| 3324 HOLLOWELL SADIE • BE1-4632 CLARK MATTIE 3327 VACANT 3328 OWENS OZELL MRS CH1-8594 3329 GODWIN ROENA MRS • CH1-7995 3330 ADAMS MARGIE H MRS • CH1-6385INDIANA AV INTERSECTS 161BALES AV INTERSECTS 3600 FAULKNER FAITH MRS • 164 418 MODRE BETTY J MRS BA1-0006  | - 8     | REAR VACANT<br>3316% VACANT<br>3317 VACANT   | WYANDOTTE INTERSECTSSOUTHWEST BLVD INTERSECTS   |
| 3329 GDWIN ROENA MRS 0 CHI-7995 3330 ADAMS MARGIE H MRS 0 CHI-6385INDIANA AV INTERSECTS BALES AV INTERSECTS 3600 FAULKNER FAITH MRS 0  310 ZAHNER MFG CO KITCHEN UTENSILS HAI-7545 316 ZAHNER          |         | 3324 HOLLOWELL SADIE 6 BE1-4632<br>CLARK MATTIE<br>3327 VACANT                             | SUPPLY CO HAI-1177  |
| CH1-6385INDIANA AV INTERSECTSBALES AV INTERSECTSBAKEW AV INTERSECTS 3600 FAULKMER-FAITH MRS 6 418 MODRE BETTY J MRS BAI-0006   |         | 3328 OWENS OZELL MRS CH1-8594<br>3329 GODWIN ROENA MRS ©<br>CH1-7995                       | VI2-0313<br>310 ZAHNER MEG CO KITCHEN   |
| BALES AV INTERSECTSASKEW AV INTERSECTS 3600 FAULKNER FAITH MRS 0 414 KANSAS CITY ASSN FOR THE BLIND HAI-5056 418 MOORE BETTY J MRS BAI-0006  |         | CH1=6385   | 316 ZAHNER MANUFACTURING CO   |
| 418 MOORE BETTY J MRS BA1-0006   |         | BALES AV INTERSECTSASKEW AV INTERSECTS   | BLIND HA1-5056  |
|  | 1       | HU3-1905   | 418 MOORE BETTY J MRS BA1-0006  |

```
424 THOMPSON LILY M MRS

HA1-5273

---WASHINGTON INTERSECTS
500 VACANT
502 VACANT
504 VACANT
506 GONZALEZ JESUS U
508 VACANT
510 VACANT
512 PRESSLEY PAUL
514 VACANT
514 VACANT
516 VACANT
                                                                                                                                                                                                        9:
---MADISON AV INTERSECTS
---WEST PENNWAY ST INTERSECTS
---BELLEVIEW AV INTERSECTS
---(NOT OPEN TO TRAFFIC BET
---BELLEVIEW AV AND JARBOE)
---JARBOE AV INTERSECTS
900 EDCOR SAFETY EQUIIPMENT CO
BAI-7680
                                                                                                                                                                                                     ---HOLLY INTERSECTS
1201 MEAD ROBT R • GR1-4159
1203 KRANTZ CARL • HAI-5148
1205 WODDARD KENNETH 474-9224
1207 TAPIA PETE •
1209 KASSACK JAMES
1210 BRAIN W JOHN
1211 NARANJO LOUIS •
1212 PIPER A CHARLES
1213 CASTRO ANTHONY
1214 RIVERA LOUIS R •
1215 RANGEL CONSUELO • BAI-8736
1217 CORTEZ JULIO JR • HAI-7832
1219 STRAHL J EDW
1221 ARCHULETA ALFRED 221-1025
1223 MORA RAFAEL GRI-7136
                                                                                                                                                                                                       20TH ST TER E -FROM 201 AGNES
AV EAST
                                                                                                                                                                                                  201 H ST TER E -FROM 201 AGNES
AV EAST

--ZIP CODE 64127
3002 SCHWITZER MARGT •
3008 ISOM SUSIE F • CH1-5161
3009 BRYANT ERIE B MRS •
CH1-4033
3012 LANE IDA B MRS • HU3-9180
TITTLE GEO JR CH1-3702
3014 CREER DAVID • BE1-5408
3015 SOIL JOHN H • CH1-3423
3016 VACANT
3017 MALONE DANIEL F • HU3-8174
3018 BUFORD FRANK • BE1-5573
3019 MC COMBS BESSIE MRS •
CH1-6219
3022 WORLEY FARIS BE1-5806
3023 VACANT
3024 CARROLL DAVID L • CH1-9666
3025 PENISTON ERNESTINE S REV
BE1-7317
3027 NANCE JAMES B • CH1-6160
3038 FOSTER ROBBIE MRS •
CH1-2491
                                                                                                                                                                                                3303 MORRIS ELLA MRS HU3-4006

3301 VACANT
3303 PATTON JEANNETTE MRS
CHI-6141
3305 LONGMYER ERA MRS HU3-0614
3315 STUCKEY LORENA E MRS •
HU3-1745
3317 REYNOLDS NETTIE M
3318 CLEMMONS EMMA MRS
3319 YOUNG JOSH C • HU3-2082
3321 LOWPY ROBERT E • CHI-6675
3326 HUDSON TYREE R • HU3-7652
3330 THOMAS CORENE MRS 241-6697
JONES JOSEPH HU3-6218
---INDIANA AV INTERSECTS
---(NOT OPEN BET INDIANA AV
---AND JACKSON AV)
                                                                                                                                                                                                 192
4200 KREGLINGEN EUGENE 
4201 JOHNSON FRANK S CH1-4081
4204 HUMPHREY WM • CH1-3288
4205 VACANT
4207 VACANT
4208 WELLS CARL
                                                                                                                                                                                                 20TH ST TER W -FROM 2010 HOLLY WEST
                                                                                                                                                                                             414 KANSAS CITY ASSN FOR THE
BLIND HA1-5056
418 MOORE BETTY J MRS BA1-0006
420 VACANT
```



BIBLES AND NEW TESTAMENTS

All Versions IMITATION LEATHER GENUINE LEATHER MOROCCO ZIPPERS

COLORS Red, White, Blue, Black, Brown, Maroon

MASONIC EASTERN STAR REBECCA PULPIT

BAPTIST **BOOK** STORE

1017-19 GRAND AVE. **Phone Victor** 2-3282

General Office 7110 WYANDOTTE JAckson 3-5090

n 3-5090 City, JAckson Kansas C

ndotte, Tel. J wift, North k 1-4730 Wyando and Swif GRand 1 RDS:

ETAIL

X



# O. T. CLEMONS REALTY CO.

— Complete Realtist Service —

Tel. WAbash 1-59<u>72</u>

19TH ST TERRACE—Contd 3024 Murray Bobbie Mrs Φ Δ CH 1-4321 3025 Fowler Leonard R Φ Δ BE 1-3330 Walrond av intersects

Walrond av interse 3101 McCallop Leon © 3102 Gray Jessle M Mrs © 3 DE 1-4685 3103 Sims Herbert B © 3107 Charles Jas Δ CH 1-5594 Charles Elza T 3108 Staples Arth © Δ CH 1-1143 3109 Vacant 3110 Evans Ruby L Mrs © Δ DE 1-5444 3111 Hunter J B © Δ DE 1-3897 3117 McKenzie Chas Ith Emma R © Δ HU 3-3657 3119 Mack Ruby Mrs © Δ DE 1-65-

Ith Emma R ⊕ △ HU 3-3657

3119 Mack Ruby Mrs ⊕ △ BE 1-6545

3120 Davis Corie ⊚ △ BE 1-1420
Rowe Emino △ BE 1-7301

3122 Waltoh Etta M Mrs ⊕
△ △ CH 1-3898

3126 Williams Bessle Mrs ⊕
△ HU 3-4169

College av intersects

3303 Gregory Edw U △ BE 1-0498

3307 Vacant

3309 Jones Betty Mrs ⊕
3310 Coats Albert B ⊕ △ CH 1-4460

3311 Sparkman Otls △ HU 3-0340
Warren Henry A

3312 Vacant

Δ BE 1-6467
3319 Taylor Chas R ⊕ Λ HU 3-5922
3320 McFarland Ella M
Hayslett Wm T
3321 Landon Louise ⊕ Λ CH 1-2964
3322 Nocilla Emanuel ⊕ Λ CH 1-2340
3323 Chamberlain Mosie Λ BE 1-3525
3323a Jordan Oble
3324 Rector Eug ⊕ Λ CH 1-5803
3326 Williams Lorraine Mrs ⊕
Λ HU 3-3397

3327 Smith Jasper D & A HU 3-2969
328 Terry Edgar A @ A BE 1-5609
3329 Shurmon Melvina A Mrs
A CH 1-7379
Indiana av intersects

39

19TH ST TERRACE W —From 1920
Wyandotte west te Broadway (formerly Goodrich pi)
209 United Upholstered Furniture
Co Δ BA 1-7687
210 Colonia Fixture Co Inc cabt mkrs
Δ VI 2-0177 Δ VI 2-0243
215 Central Brass Works & Commercial Refrigeration
Δ HA 1-0649
217 General Diaper Serv Δ VI 2-6336
218 Veterinary Laboratories Inc
Δ VI 2-0114
Central intersects
308 Hudson Truck Service
Δ VI 2-5299
Broadway intersects

20TH E — From 2000 Main east to Blue River (not open between Cherry and Tracy av, between Tracy av and Brooklyn av, between Prospect av and Agnes av and between 1/2 block east of Drury av and Blue River) Walnut intersects

215 Gate City Petroleum Cofuel oil A HA 1-4210
215 Service Heating CoA HA 1-4210
Pyramid Petroleum CoA VI 2-1072
McGee St trfwy intersects

Oak intersects

GR 1-0300 Locust intersects Cherry Intersects (Not open between Cherry and Tracy av) 122

Tracy av intersects

cor National Paper box Co Inc Δ HA 1-4530 (Not open between Tracy av and Brooklyn av) 146

2403 Steiner Brunswick D (1) Vacant 2411 Vacant

Wabash av intersects

253 Short David W Rev

A CH 1-4668

2509 Williams Willie
Eubanks Virginia Mrs

2515 Tate Louis L

2517 Upshaw Eddie

2517 Upshaw Eddle

Prospect av intersects
(Not open bet Prospect av and Agnes av)

Agnes av intersects
3003 Bridges Jas E @ A CH 1-6755
3005 Turner Janie Mrs A BE 1-5620
3006 Abercromble Audrey L Mrs @
A CH 1-5396
3007 Lister Rose Mrs @
A CH 1-5805
3008 Burton Eddle @ contr
A BE 1-0732
3009 Anderson Courtney L @
A CH 1-7915
3011 Parker John M @
3013 Freyermuth Elste Mrs @
A BE 1-5801
3014 Jenkins Nellie B Mrs @
3015 Garner Melvin @ A CH 1-7394
Jenkins Nellie B Mrs @
3015 Garner Melvin @ A CH 1-7394
3017 Sabrin Wilbert M @
3018 Thomas Andrew @ A HU 3-1400
3019 Johnson Mattle M Mrs @
3020 Tunley Jas W @ A HU 3-6900
3021 Strong Lawrence J @
3020 A CH 1-5908
Roberts Theo A CH 1-5734
3023 Ashley Morris @
3024 Vacant
3026 Washington Frank L @
A BE 1-0063
Walf Henry L
3201 Herring Melha Mrs
Walfond av intersects
3200 Wolff Henry L

3024 Vacant

Washington Frank L 

A BE 1-0063

Washington Frank L 

Walrond av intersects

3200 Wolff Henry L

3201 Herring Melba Mrs

3202 Byers Arsby 

A HU 3-3215

3203 Moss F L

3204 Hasley Robt 

A CH 1-1437

Lee Alberta Mrs

3205 Milligan Mary Mrs

A CH 1-1437

Lee Alberta Mrs

3206 Williams Stella B Mrs

Morris Chestine

3208 Guess Savannah 

A CH 1-6801

3210 Beard Gentry 

A CH 1-9749

3211 McCail Anna M Mrs

A HU 3-8177

3212 Daris Harry L 

A HU 3-1457

3212 Daris Harry L 

A HU 3-1457

3217 Gridden Sami T 

A CH 1-7893

3218 Boyd Georgia M Mrs

A HU 3-4096

Jameson Aaron

3219 Yocum Lula Mrs 

A CH 1-6559

3220 Brandon Alonzo 

A CH 1-6559

3301 McFadden Wm D

A CH 1-6559

3302 Haynes Thes 

A CH 3-6181

3302 Haynes Thes 

Morris Robt H 

A BE 1-8153

Mitchell Nathan 

A BE 1-7873

3307 Jenkin Clivses m trucking

A HU 3-5413

A Daniel Willie 

A BE 1-1376

3311 Chambers Julia A HU 3-3618

McDowell Willie 

A BE 1-1375

3312 Nolen Thos J 

A A HU 3-8151

3313 Ashford P V 

A A HU 3-8617

3314 Ammons Curtis

A HU 3-0054

A HU 3-3618

Cleveland av intersects
Mersington av intersects
Myrtie av intersects
Norton av intersects
Jackson av intersects

4203 Chartier Geo © 4209 Vacant 4217 Wilhelm Raymond E © Δ HU 3-3952

Δ CH 1-7261
4417 Straham Saml P ⊕ Δ CH 1-2901
Cypress av intersects
4510 Overman Etta M Mrs ⊕
Δ BE 1-5450
4511 Smith Jack A ⊕ Δ CH 1-1890
4512 Thompson T Earl ⊕ Δ HU 3-6057
4513 Hughes Paul L ⊕
Δ BE 1-3021

à BE 1-302Ĭ
4514 Atwood Ira R @ Λ CH 1-9836
4515 Crumpley Joe W @ Λ CH 1-8272
4516 Williams Wm M @
4517 McLaughlin Margt Mrs
Λ HU 3-7780
4517√2Nelson Marjorle M Mrs
Λ HU 3-8958
Spickler Ray L jr
Λ CH 1-0075
4519 Hinken Harry M Λ HU 3-6445
Elmwood av intersects

224

Elmwood av intersects
4604 Vernon Chas W @ Δ BE 1-8371
Lawn av intersects
Δ BE 1-6752
4703 Geren Michl A Δ HU 3-0629
4712 McDougal Floyd L @
Δ HU 3-2991
Lister av intersects

↑ CH 1-2541
4902 Vacant
4904 Fincher Lyle E ↑ CH 1-4407
4906 Holder Claudie Mrs ⊚
↑ CH 1-3881
4907 Eureka Dress Shop
↑ CH 1-2184
Arbuckle Florence Mrs ⊚
↑ CH 1-2184
4911 Delph Gladys I ⊚ ↑ CH 1-7165
4915 Vacant

Popular av Intersects

as 2206 E. 31st

5220 Public Library (East br)

\$\triangle \text{BE 1-5481}\$

\$\triangle \text{VanBrunt blvd intersects}\$

\$\triangle \text{Mardesty av intersects}\$

Drury av intersects (not open)

5502 Davis Edwin W \( \text{M} \text{AE 1-3211}\$

(Not open bet \( \text{V} \text{-2 blk east of} \)

Drury av and Blue River)

Oakley av intersects (not open)

All the state of the state

20TH W — From 2001 Main west Mercier (not open to traffic Belleview av and Jarboe)

Baltimore intersects
Wyandotte intersects
117 Lee H D Co Inc overall mfrs
A HA 1-4568

Wyandotte intersects
Southwest blvd intersects
222 Midwest Creamery & Dairy
Supply Co A HA 1-1177
300 Curt's Auto Service
A VI 2-0313
310 Zahner Mig Co ofe kitchen
utensilis A HA 1-7545
311 Vacant

11 Vacant
11 Vacant
11 Vacant
11 Vacant
11 Vacant
11 Vacant
11 Vacant
11 Vacant
11 Vacant
11 Vacant
11 Vacant
11 Vacant
11 Vacant
11 Vacant
11 Vacant
11 Vacant
11 Vacant
11 Vacant
11 Vacant
11 Vacant
11 Vacant
11 Vacant
11 Vacant
11 Vacant
11 Vacant
11 Vacant
11 Vacant
11 Vacant
11 Vacant
11 Vacant
11 Vacant
11 Vacant
11 Vacant
11 Vacant
11 Vacant
11 Vacant
11 Vacant
11 Vacant
11 Vacant
11 Vacant
11 Vacant
11 Vacant
11 Vacant
11 Vacant
11 Vacant
11 Vacant
11 Vacant
11 Vacant
11 Vacant
11 Vacant
11 Vacant
11 Vacant
11 Vacant
11 Vacant
11 Vacant
11 Vacant
11 Vacant
11 Vacant
11 Vacant
11 Vacant
11 Vacant
11 Vacant
11 Vacant
11 Vacant
11 Vacant
11 Vacant
11 Vacant
11 Vacant
11 Vacant
11 Vacant
11 Vacant
11 Vacant
11 Vacant
11 Vacant
11 Vacant
11 Vacant
11 Vacant
11 Vacant
11 Vacant
11 Vacant
11 Vacant
11 Vacant
11 Vacant
11 Vacant
11 Vacant
11 Vacant
11 Vacant
11 Vacant
11 Vacant
11 Vacant
11 Vacant
11 Vacant
11 Vacant
11 Vacant
11 Vacant
11 Vacant
11 Vacant
11 Vacant
11 Vacant
11 Vacant
11 Vacant
11 Vacant
11 Vacant
11 Vacant
11 Vacant
11 Vacant
11 Vacant
11 Vacant
11 Vacant
11 Vacant
11 Vacant
11 Vacant
11 Vacant
11 Vacant
11 Vacant
11 Vacant
11 Vacant
11 Vacant
11 Vacant
11 Vacant
11 Vacant
11 Vacant
11 Vacant
11 Vacant
11 Vacant
11 Vacant
11 Vacant
11 Vacant
11 Vacant
11 Vacant
11 Vacant
11 Vacant
11 Vacant
11 Vacant
11 Vacant
11 Vacant
11 Vacant
11 Vacant
11 Vacant
11 Vacant
11 Vacant
11 Vacant
11 Vacant
11 Vacant
11 Vacant
11 Vacant
11 Vacant
11 Vacant
11 Vacant
11 Vacant
11 Vacant
11 Vacant
11 Vacant
11 Vacant
11 Vacant
11 Vacant
11 Vacant
11 Vacant
11 Vacant
11 Vacant
11 Vacant
11 Vacant
11 Vacant
11 Vacant
11 Vacant
11 Vacant
11 Vacant
11 Vacant
11 Vacant
11 Vacant
11 Vacant
11 Vacant
11 Vacant
11 Vacant
11 Vacant
11 Vacant
11 Vacant
11 Vacant
11 Vacant
11 Vacant
11 Vacant
11 Vacant
11 Vacant
11 Vacant
11 Vacant
11 Vacant
11 Vacant
11 Vacant
11 Vacant
11 Vacant
11 Vacant
11 Vacant
11 Vacant
11 Vacant
11 Vacant
11 Vacant
11 Vacant
11 Vacant
11 Vacant
11 Vacant
11 Vacant
11 Vacant
11 Vacant
11 Vacant
11 Vac

| Sinch | Standard | Sinch |

Pennsylvania av Intersects 615 Garcia Manuel

615 Garcia Manuel

711 Vargas Jennie △ HA 1.8455

713 Goodson John H ⊕ △ HA 1.3296

715 Esquivel Bias ∅ △ HA 1.1492

717 Lopez Erie ⊚ △ GR 1.6944

719 Rudy's Confectionery

Koch Mary Mrs △ HA 1.7527

Summit intersects

93

Madison av intersects
West Pennway intersects
Belleview av intersects
(Not open to traffic between
Belleview av and Jarboe)
Jarboe av intersects

20TH ST TERRACE E — From 201
Agnes av east beyond Jackson av (net open between Indiana av and Jackson av)
3002 Schwitzer Margt ⑤
3008 Isom Suste F ⑥ Δ CH 1-5161
3009 Bryant Alonzo L ⑥ Δ CH 1-4033
3012 Lane Harvey ⑥ Δ HU 3-0091
Davis Suste Mrs
3014 Creer David ⑥ Δ BE 1-5408
Smith Carlin Δ BE 1-5057
3018 Hamlett Luther E
3017 Malone Dani F ⑥ Δ CH 3-3583



# MERCANTILE BANK & TRUST CO.

Kansas City's Convenient Bank In the Heart of the Downtown Shopping District



AVE

BALTIMORE

# Hotel LaSalle

HIGHWAYS 40 AND 71 LINWOOD BLVD. AT HARRISON

"Kansas City's Largest Apt. Hotel"

Perfect Appointment for Resident or Transient Guests

> Hotel Service

\* **PHONE** LOgan 5262 20TH E—Contd
2515 Locke Beulah T Mrs
2517 Jackson Evans T
Prospect av intersects
Agnes av intersects
3005 Bickel Anton
3006 Shannon Nellie T Mrs ③
3007ΔMays Creighton M ⑤
3007ΔMays Creighton M ⑥
3019 Pennington Audie
3011 White Jas J ⑥
3013ΔMandeville Anna Mrs
3014ΔMoore Wm P ⑥
3015 Westmoreland Jesse L ⑥
3016 Leonard Cecil M
3017ΔDowning Jennie Mrs ⑥
3018 Binns Robt E
3019 Ferril Hiram O
3021ΔPoush Clyde A
3022ΔRiley Thos F ⑥
3023 Lodge John E
3024 Whetstine Nicholas M
3026 Taylor Lonnie ⑥
Walrond av intersects
3100 Wolff Henry L ⑥

3024 Whetstine Nicholas M
3026 Taylor Lonnie

Walrond av intersects
3100 Wolff Henry L @
3102 Berry Clarence B
31044 Bullis Anna M Mrs
3106 Hamburg John A
McReynolds Benj
Williams Chas E
Nicholas Benj ir
3110 ΔNicholas Benj ir
3110 ΔNicholas Benj ir
3110 ΔNicholas Benj ir
3111 Taylor Tete
3113 Vacant
3112 Taylor Tete
3113 Vacant
3115 ΔSnyder Theo K
3117 Walrond Chas M
3118 Lalla Thos A
3120 O'Connell Wm J
Swank Randall W
Walrond av intersects
College av intersects
3301 Warren Saml C
3305 ΔCrews Silas S
3306 ΔWeedman Harvey A @
3307 Vacant
3309 Purinton Roy L @
3309 ½ Jackson Roy W
3310 Sommerhauser Lena B
rear Vacant
3311 Burton Toy L
3312 ΔLawson Henry C
313 Weinstein Lena Mrs @
ΔWeinstein Louis
3314 Riley Cyrus W
3315 Vacant
3316 ΔPowell Florist
Gladden Carrie E Mrs @
3317 McNally Mary E Mrs @
3317 McNally Mary E Mrs @
3317 Alloy Mary E Mrs @
3310 Alloy Mrs & Mrs &
3310 Alloy Mrs &
3310 Alloy

Askew av intersects
3600 Neal Jas O ®
3602 Dean Harry E
3603 Tripp Benj J
3604 ABurleson Kenneth T ®
3605 Vacant
3606 Davis Jos
3607 Vacant
3609 Grobman Barnett
Monroe av intersects
3714 Cain Edw J

Cleveland av intersects Mersington av intersects Norton av intersects Jackson av intersects

4201 Sooter Mark gro
4203 ASooter Mark gro
4209 Williamson Belle Mrs @
4212 Fergueson Mamie Mrs
4217 Harned D Esten
4219 Williamson Mary E Mrs
4221 Wood Lee O
Spruce av intersects

Spruce av intersects
4304\(Dutoit\) W Gale
4306\(Delta\) Blau Wm M \(\text{0}\)
4310 Jackson Mary E Mrs \(\text{0}\)
4311\(Delta\) Moberly Lucile M Mrs \(\text{0}\)
4315\(Delta\) Swan Paul P

Kensington av intersects

Kensington av inte 4400 Nicholas M H @ 4401 ARex Frank M 4403 Graham Garland G 4405 AGarcia Henry 4405 AGarcia Henry 4405 AN Colombia Wallace R 4408 AN Colombia Wallace R 4411 Gillette Hazel A 4415 Thomas Jas E 4417 Rogers Francis M @

4417 Rogers Francis M ②
Cypress av intersects
4510ΔOverman Edgar A
4511ΔSmith Jack A ③
4512 Jindra Frank ③
4513ΔHughes Paul L
4514 Burgard Frank S
4515 Campbell Eva Mrs ③
4516 Vacant
4517 LeVaugh Wm C
4517¼ΔWilliams Roy L
4519ΔSchaeffer E T & Sons gros
Schaeffer Thos E
4519½ Vaughn Adolphus L
Elmwood av intersects

Elmwood av intersects Lawn av intersects

### A Complete Cleaning and Dyeing Service GARMENT AND FUR STORAGE

CLEANERS & DYERS 3600 TROOST AVE.

TEL VALENTINE 3232

4604 George Eug E Lister av intersects

4604 George Eug E

4701 Vacant
4703ΔBoswell Faye H Mrs confr
4705 Boswell Robt F barber
4801ΔWilliams Pearl Mrs ③
4809 Porter W Gordon
4811 Earl Henry L ④
4815ΔDay Ernest H ④
4817 Moore Elmer J
ΔMoore Harold A
Chelsea av intersects
4900 Weaver Homer P
4902ΔHodges Jos G
4904ΔMcFarland Hiram ⑥
4906 Vacant
4907 Arbuckle Claude M ⑥
Arbuckle Florence E Mrs
ΔEureka Dress Shop
4911 Guillou Louis A
4915 Daniels Chas C

Poplar av intersects
4920 Jaggi Anna Mrs ⑥
4925ΔKirsch Herman J ⑥
4925 Vacant
4933ΔBradbury Harry

4927AHill Roy V @
4929 Vacant
4933ABradbury Harry
4937 Gaw Leonard A
4943ASeiff Harry L @
Brighton av intersects
5502ADavis Hubert P @

20TH W-From 2001 Main west to Mercier

Main intersects 5∆Davis Auto Body Repair 5ΔDavis Auto Body Repair
Co
14 Hite Florence L Mrs restr
18ΔMuzzy Marion S fill sta
Baltimore intersects
se cor WyandotteΔLee H D
Merc Co gro
Wyandotte intersects
201ΔK-B Supply Co bakers'
supplies
Southwest blvd intersects
222-24ΔPen-Jel Corp
Central intersecfs
300ΔTwenty-Four Hour Service
Garage

300 AT wenty-Four Hour Service
Garage
311 Lyle Dudley
McCoy Cleo Mrs
James Weldon H
311½ Curtis Perry
Pruitt Rosie Mrs
Dixon Clara
313 White Georgia Mrs
Strickland Arie Mrs
316 AZahner Mfg Co hotel
equip factory
318 Vacant
Broadway intersects
412 Holden John pntr
412½ Bolden Salina Mrs
414 AWilliams Arth
416 Smith Eliz Mrs
Goza Homer D
418 Basey Amanda Mrs
420 Jones Odie
422 Shelby Paul S

420 Jones Odie 422 Shelby Paul S 424 Barnes B C Washington intersects 500 Vacant

washington intersects
502 Vacant
502 Atkinson Jas G
504 Hale Geo H
506 Joy Frank
508 Ross J Belle Mrs
510 Nelson Fred
512 McKinstry Margt Mrs
AMcKinstry David
514 Vacant
516 Hunt Glenn H
518 Vacant
Pennsylvania av intersects
600 APenn Market gro
603 Vacant
604 Summers Perry A barber
605 APent Doris E Mrs
601 Vacant
601 Vacant

606 A Parrish Jos R
607 Vacant
608 McCormick Margt Mrs
608 McCormick Margt Mrs
609 McMahan Edw J
610 Nale Sterling P
611 Vacant
611b Schafer Harry F
612 Vacant
615 A Hoffman Jack gro
624 Maddock Hugh
Jefferson intersects
711 Vacant
713 A Claxton Robt W
715 A Montgomery Monty
717 Wolfgeher Frank J
719 Koch Mary restr
Summit intersects
900 Vacant

Madison av intersects
900 Vacant
900a Kissell Clara M Mrs
902 Vacant
902 Vacant
904 Vacant
904 Vacant
904 West Pennway intersects
Belleview av intersects
1015 Clark Missouri Mrs
1015 Vacant Mrs
1017 Basey John
1017 Douglas Wm

Jarboe intersects

1114 Scott Jas E
Packham Robt E

1116 Aldred John
Compton Carl

1118 Vacant
1120\(\Delta\{\text{Carlson}\) C LeRoy printer

Holly intersects
1201\(\Delta\{\text{Savernick}\) Frank J \@
1203 Jennings Lee D
1205 Pore Geo H \@
1205\(\Delta\{\text{Savernick}\) Frank J \@
1207 Hembree John L \@
1209 Vacant
1210 Veilbig Jos
Beagle Theo R
1211\(\Delta\{\text{Katskee}\) Herman \@
1212 O'Connell Wm G \@
1213 Harris Jack
1214\(\Delta\{\text{McPherson}\) Florence Mrs
1215 Gillapp Wm H
1216 Vacant
1217 Wilson Fay J
1219 Todoroff Constantine
1220 Leathers Robt G
1221\(\Delta\{\text{Brown}\}\) Rose B Mrs \@

1223 Bonar Benj C

20TH ST TER E—From 2023
Agnes av east to Indiana av
(Formerly Matthews av) and
from 2100 Jackson av east 150
feet (Formerly Wincheşter Ct)
3002 Vacant
3008Alsom Laura A Mrs ③
3009Alsom Laura A Mrs ③
30012ABruns Walter O
3014AJordan Henry Z ⑤
3016ARandall Grover O
3017AFisher Chas J ⑥
3018 Jacks Shelton A
3019APuff Michi J
3022Spaur Fannie M Mrs ③
3023 Swann Ethel B Mrs
3024 Summers Rothie H
3025Aluggins Wm A ⑥
3027 Dobes Jos S
3028 Charles Barks B ⑥

3025 Debes Jos S 3027 Debes Jos S 3028 Clarke Edw B @ 3030 Jones Virginia B Mrs @ ASumits Rosa Mrs 3031 Stufflebeam Effie F Mrs

ASumits Rosa Mrs

3031 Stufflebeam Effie F Mrs

3032 APrintz Albert N
McNew Clara V Mrs ®

3033 AThomas Wm N
Jackson Wm R
Bellefontaine intersects

3103 Ridenour Stewart J

3106 ABain E Virgil

3107 Ridenour Wm H ®

3110 Brownlee Fredk A ®

3111 ABrownlee Fredk A ®

3111 ABrownlee Fredk A ®

3112 Morris Cyril S
McCahon Clifton R

3114 Patterson Robt S

3115 AGreenberg Barney ®

3116 Higginbotham Lafayette E

3117 AGriffith Saml H ®

Walrond av intersects

3227 AYounger John F ®

College av intersects

3311 ASchrader Jos C

3311 ASchrader Jos C

3311 Rogers Chas C

3313 Warren Wm E

3319 Wooldridge Jane M

3221 Kimes Zella Mrs ®

3222 Kimes Zella Mrs ®

3232 Vacant

3330 Duby Leonard L

Indiana av intersects
Jackson av intersects

Indiana av intersects
Jackson av intersects
4200 Hartman Edwin C
4201 AWalter Frank E
4204 Combs Jess B
4205 Potter Geo V
4207 Brackenridge Jas
4208 Norvell Wm H

4208 Norvell Wm H

20TH ST TER W—From 2012
Holly west to Terrace (Formerly Reservoir pl)
1200 Eastin Jas F
1201 Nelson Wm O
1203&Givens Lenus E ®
Higgins LaVerne
1204 Burns Varenah F ®
1205 Sparks W Brody
1206Ahoran Jas F ®
1207 Elledge Wm H
Powers Arch L ®
1208 Johnson Walter A ®
1209 Schellman John C ®
1210&Stimpfel Mary Mrs ®
1211 Doyle John F ®
1211 Doyle John F ®
1212 Vacant
1213 Wallace Jas
1214 Stimpfel Fred A
1216 Larson Edna F ®
1217 Means Sarah Mrs ®
1218 Berglund Oscar R
1219ATodd Robt M ®
1220AEngelbrecht Frank E ®
1221 Dykes Noah J
1225 Myers Esther J Mrs
Velaer John E
1226 McQueen Wm T

Mercler intersects
1302 Jones Hervey W

Mercier intersects

Mercier intersects
1302 Jones Hervey W
1303∆Huestis Harry A ⊕ CSP
1305 Koelling Arth B
1306 Swaithes Alta S Mrs
1307∆Hayman Wm G ⊕
1308 Hull Arth J
1309 Cain Jas J ⊕
1310∆Wiggins Ernest E
1311 Hudson Eli S
1312 Bauer Andrew J ⊕

1313 Vajdic Jos P 1315 Sullivan Edw 1317 Wolfe Cath T Mrs

20TH AV (NKC)—From 2000
Burlington east to Swift av
216 Vacant
rear Vacant
218 Vacant
220 QCooper Cleaners
222 Givens John N billiards

21ST E—From 2101 Walnut east to Cleveland av Walnut intersects Grand av intersects McGee intersects Holmes intersects

713 Washington Ollie
Lee Sampson
715 McCullough Minnie Mrs
719 Underwood Emmett
721 Caldwell Chester
Charlotte intersects
814 Williams Artie

Charlotte intersects
814 Williams Artie
815-17AAcme Sign Hanger Co
816 Childress Kenneth
Campbell intersects
900\(^Delta Kansas City Ice Co
\(^Delta City Ice Co of K C
\(^Delta Co of K C
\(^Delta Co of K C)

Harrison intersects

Harrison intersect
1005 Vacant
1006-08\(\text{Arensing Furn Mfg Co}\)
1007 Vacant
1009 Burns Sallie Mrs
Wright Wm

Wright Wm

1011 Vacant

Troost av intersects

1110 Davis Jerry
Barnett Anna B Mrs

1112 Edwards Cornelia Mrs
Wardlow Wm

1114 Jeffries Jas J

1119 True John B @

1123 Caraham Pearl @

Forest av intersects

1211 Apartments

1119 True John B ©
1123 Graham Pearl ©
Forest av intersects

1211 Apartments

(A) Smith Chester
(B) Jenkins Curley
(C) Caldwell Arol
(D) Garrett Eunious
(E) Miller Geo
(F) Mitchell Wistaria
1212 Moore Sophia Mrs
Tracy av intersects
Fasco Intersects
1509 Jerusalem Spiritual Church
1510 Bess Robt
Arnold Trueman
1511 Jacko Edw
1512 Lacy Ted
Artis Lawrence
1513 Ewin John
1516 Thatcher Moses
Wine Highland av intersects
Woodland av intersects
Woodland av intersects
Brooklyn av intersects
Woodland av intersects
Ucoup Hattie
2208 Fox Aaron W ©
2210 Amiles Henry ©
2212 Davis Leroy
2215 Davis Leroy
2216 Davidson John I
2217 Rainbow Otis R
2219 Agarrett Blanche
2211 Thomas Mary A
Park av intersects
2414 Davis T Odell
2415 Anelson Geo W
2415 Smith Harley

24144 Davis T Odell 2414a DeFoe Richd C 2415 Anelson Geo W 2416 Smith Harley 2416 ½ Sapp Arth J 2418 Johnson Jas E 2418a Fuller Kath Mrs 2420 AWard Saml 2418a Fuller Kath Mrs
2420aΔJones Sarah Mrs
2420aΔJones Sarah Mrs
2422 Sayers Vernon
2422a Clair Lillie Mrs
2424 Chandler Evans F
2424aΔGordon Tony
Wabash av Intersects
2500 Holden Chas
2501aLombardino Louis gro
2502 Burton Geo A
2504 Johnson Sallie Mrs Φ
2505 Lombardino Louis Φ
2505 Lombardino Louis Φ
2506 Robinson Ida N Mrs Φ
2507 Monroe John
2507 Monroe John
25092Mosley Hezekiah K Φ
2511ΔBoyd Wm
Prospect av intersects
Montgall av intersects
Benton blvd intersects
2820ΔPratt Henry R

2820APratt Henry R 2822ADrake H Alex 2824 Young Herbert V @ 2825AFitten Ella J Mrs

# Clothing for Men and Women BUY ON THE MACE-RYER PLAN—Cash Prices—Easy Terms

MACE-RYER CO. GRAND AVE **BRANCH** 2421 McGEE

20TH W—Contd
se cor Wyandotte H D Lee
Merc Co gro
Wyandotte intersects
200 Atlantic Pacific & Gulf
Oil Co fill sta
201 K-B Supply Co
Southwest blvd intersects
222-24 Pen-Jel Corp
Central intersects
300 Twenty-Four Hour Service Garage
311 Carter Ida M Mrs
311 Moten Viola Mrs
313 Moten Viola Mrs
313 Moten Viola Mrs
316 Zahner Mfg Co hotel
equip factory
318 Wear-U-Well Shoe Co
Broadway intersects
414 Williams Arth
416 Stevens Sallie Mrs
418 Vacant
420 Vacant
421 Rogers Florence Mrs 3008 Isom Laura A Mrs @ 3009 Hanley Michl J @ 3012 Bruns Walter O 3008 Isom Laura A Mrs ©
3009 Hanley Michl J ©
3012 Bruns Walter O
3012A Summers Rothie H
Phillips Verna E osteo
3014 Jordan Henry Z ©
3016 Vacant
3017 McDonald Harry E
3018 Jacks Shelton A
3019 Puff Michl J
3022 Spaur Fannie M Mrs ©
3023 Davis Geo A
3024 Theiss Wm L ©
3025 Irvine Thos G
3027 Holman W Riley
3028 Clarke Edw B ©
3030 Jones Virginia B Mrs ©
3031 Center Lucy Mrs ©
3031 Center Lucy Mrs ©
3031 Thomas W N

Bellefontaine intersects
3103 Vedder Chas C ©
3106 Bain E Virgil
3107 Ridenour Wm H ©
3116 Reynolds Luther A ©
3111 Reynolds Luther A ©
3112 Phillips Jos F ©
3114 Doyle Pearl Mrs
3115 Greenberg Barney ©
3116 Upton Wm
317 Griffith Saml H ©
318 Vacant

Walrond av intersects
327 Beard Robt H ©
3316 Schrader Jos C
3315 Stansberry Thos
3316 Ross Jos
3317 Butler Jas W 420 Vacant
422 Vacant
422 Rogers Florence Mrs

Washington intersects
500 Pack Billie
502 Atkinson Jas G
504 Fowler Virgil
506 Boyd Wm H
508 Ross Belle Mrs
510 Bernard Jas T
512 McKinstry Wm J
514 Ewart Cecil
516 Collins Chas O
518 Parrish Enlow B

Pennsylvania av Intersects
600 Penn Market
602 Browner Serum Co
603 Vacant
604 Hardy Jay barber
605 Williams Champ C
606 Parrish Jos R
607 Masters Dessa Mrs
608 Raskin Saml S
609 Pripps John M
610 Boatright Walter S
611 Proctor Dale K
611B Vacant
612 Vacant
615 Hansen Albert S
624 Vacant
624 Vacant
635 Hansen Albert S
636 Rashin Saml S
637 Owings Wm
638 Roskin Saml S
649 Pripps John M
650 Boatright Walter S
6511 Proctor Dale K
6511 Broctor Dale K
6512 Brockets
652 Brockets
653 Brockets
654 Brockets
655 Brockets
655 Brockets
655 Brockets
656 Brockets
657 Brockets
657 Brockets
657 Brockets
657 Brockets
658 Brockets
658 Brockets
658 Brockets
659 Brocke 424 Rogers Florence Mrs

3315 Stansberry Thos
3316 Ross Jos
3316 Ross Jos
3317 Butler Jas W
3318 Warren Eug W ®
3318 Warren Eug W ®
3319 De Mar Paul
3321 Kimes Zella Mrs ®
3326 Hopkins Curtis C
3330 Rosen Benj
Indiana av intersects
Jackson av intersects
4200 Proctor Wm R
4201 Holland Sidney S ®
4204 Wagner Grover O
4204 Wagner Grover O
4205 Prather Edwin L
4207 Williams Everett E ®
4208 Keeler Harry F ®

2007 Williams Everett E @ 4208 Keeler Harry F @ 4208 Keeler Harry F @ 2012 Holly West to Terrace (Formerly Reservoir pl) 1200 Evans E R @ 1201 Nelson Wm O 1203 Givens L E @ 1204 Burns Varenah F @ 1204 Burns Varenah F @ 1205 Woods Russell W 1206 Horan Jas @ 1207 Powers Arch L @ 1208 Johnson Walter A @ 1208 Johnson Walter A @ 1209 Schellman John C @ 1210 Stimpfel Matthew @ 1211 Doyle John F @ 1212 Riley Michi J 1213 Chasman John J 1214 Stimpfel Fred A 1216 Shields Walter C 1217 Loughlin Edw Means Sarah Mrs 1218 Buckley Geo W 1219 Todd Robt @ 1220 Engelbrecht Frank E @ 1221 Dale Chas F 1223 Elledge Wm H 1225 Erohamer Bessie Mrs 1226 Vacant Mercier intersects 1302 Jones Hervey W 1303 Huestis Harry @ 1305 Gallagher T G @ 1306 Swaithes Alta Mrs 1307 Hayman Ellza Mrs @ 1308 Phipps Frank G 1309 Wright Jas C 1310 Plourd Jos @ 1311 Acton Robt H 1312 Crabtree Grover C 1313 Vacant 1315 Villalobos Sebastian 1317 Wolf Cath T Mrs 21ST E — From 2101 Walnut east to Cleveland av

21ST E—From 2101 Walnut
east to Cleveland av
Walnut intersects
Grand av intersects
McGee intersects
Holmes intersects
713 Halls Benj F
Edwards Donald
715 Tolliver Bessie Mrs
719 Amos Nero
721 Smith Bertha Mrs

Charlotte intersects
ne cor Charlotte Board of
Education Repair Dept
812 Hill Jas
814 Hamilton Randall M
816 Childress Kenneth
817 Vacant
Campbell intersects
904 City Ice Co of K C
Kansas City Ice Co
905 Shwaesdall Mary Mrs
907 Myers Chas J
911 Vacant
917 Vacant
917 Vacant
919-23 Heck Conard Co toilet Charlotte intersects

919-23 Heck Conard Co toilet preparation mfrs 921 Vacant Harrison intersects

1005 Vacant Vacant Vacant  $\frac{1006}{1007}$ 

1008 Rensing Furn Mfg Co 1009 Wright Wm 1011 Vacant

1011 Vacant Troost av intersects
1110 Douglas Aaron
1112 Young Jay
1114 Colton Geo E @
1119 True John B @
1123 Graham Pearl @
Forest av intersects
1211 Miller Lloyd
1211A Vacant
1211B Vacant
1211D Vacant
1212 Moore Sophia Mrs
1215 Vacant
1216 Vacant

1215 Vacant
Tracy av intersects
Paseo intersects
Flora av intersects
1509 Ethiopian Spiritual
Church
1510 Armstead Elrina Mrs
Lebrach Haraca M

Johnson Horace M Jackson Leota Mrs Harris Leola Mrs 1511 Brutchfield Oscar Mitchell Granville 1512 Chipley Geo Lewis Edw

Lewis Edw 1516 Gudger Alf Vine intersects Highland av intersects

Highland av intersects

Woodland av intersects

Brooklyn av intersects

2200 McCarthy Geo ®
2204 Malone John H
2206 Harris Arth
2208 Fox Aaron W ®
2210 Purnell G H ®
2212 Smalls Wm R
2215 Chandler Jas W
2216 Cooper Carl
2217 Rainbow Otis ®
2219 Nelson Argetrix G ® real
est

est 2221 Thomas Mary @

Park av intersects Olive intersects

Park av intersects
Olive intersects
2414 Cobb Ira
Drake Geo W
2415 Brown Edw
2415 Brown Edw
2416 Washington Dock
2418 Freeman Lee
2418A White Arth
2420 Gunn Guy
2420A Green Floyd
2422 Jones Saml R
24222 Spruell John H
2424 Chandler Evans F
24244 Winfield Wm R

Wabash av intersects
2500 Patterson David
2501 Lombardino Louis gro
2502 Fisher Wm F
2504 Johnson Sallie Mrs ®
2505 Lombardino Louis ®
2506 Robinson Ida Mrs ®
2507 Thompson Luda Mrs
2509 Beeks Jas
2511 Boyd Wm

Propect av intersects

2511 Boyd Wm
Prospect av intersects
Montgail av intersects
Benton blvd intersects
Senton blvd intersects
2820 Myers Henry J
2822 Drake H A
2824 Young Herbert V ®
2825 Duncan Cath Mrs
Kansas av intersects
2900 Bogert Wm R
2902 Kiser Saml
2904 Hochstedler Arth N
2906 Hawkins Albert F ®
2908 Mauck Walter C ®
2910 Dudley John L
2912 Friedman Saml ®
Agnes av intersects

CONTAINS A Synopsis OF THE

Banking Laws OF EACH STATE Revised to Date

Also An

Up-to-Date Map of each state as well as the

PRINCIPAL RESERVE CITIES

FOR SALE BY R. L. POLK & CO. DETROIT

CONNECTIGUT MUTUAL LIFF



HERLEY DAILY AGENCY



515 LATHROP BLDG.

VICTOR 2944

sects sects

sects

cts

rts

0

ts

902 Vacant
904 Vacant
West Pennway intersects
Belleview av intersects
1013 Bason Andrew
1013½ Vacant
1015 Clark Missouri Mrs
1015½ Vines Wm
1017 Drayton Rufus
1017½ Douglas Wm
Jurboe intersects

Jarboe intersects
and Jarboe Observation Park
1114 Miller Evan E
1116 Shelton Jas

Holly intersects

• Holly intersects

1201 Savernick Frank J ®

1203 Suiter John K

1205 Pore Geo H ®

1207 Hembrey John

1209 Cleeton J W ®

1210 Day Martha Mrs

1211 Katskee Herman ®

1212 O'Connell Wm G ®

1213 Harris Jack

1214 Askew John W

1215 Onan Jas

1216 Vacant

1217 Vacant

1219 Vacant

1219 Vacant

1220 Ereathers alkebt G

1219 Vacant 1220 Leathers Robt G 1221 Brown Rose Mrs © 1223 Brockman Baw E

20TH ST TER E From 2023
Agnes av east to Indiana av
(Formerly Matthews av),
and from 2100 Jackson av
east 150 feet
Winchester Ct)
3002 Evans Jesse L

| 318 Wear U Well Shoe Co   |  |   |  |
|---|--|---|--|
|   | 921  | Wm H Lee  | 2020 Vincent H Eimer   |
| * BROADWAY  | 922  | Paul Whyte  | 2032 Joseph T Kopp   |
| 412 Sami W K'dd   | 924  | Walter C Clay   | * WALROND  |
| 414 Arthur Williams   | 924  | Andrew Boozer   | 3200 Carvie H Brown  |
| 416 Elijah W Williams   | se c   | or Harrison Andrews & Ruston  | 0202 Chas E Embich<br>3210 Harry Corden  |
| 418 Fred R Schneider  |  | Co Barton   | 3210 John A Gordon   |
| 420 Maud E Thompson   | 1000   | Viking Refrigerators Inc  | 3214 James L McCown  |
| 424 Sami Bogard   | 1000   | Saml Moten  | 3216 Park J Morris   |
| 502 Marie A Gresham   | 1011   | Alex Stolov tin   | * COLLEGE  |
| 504 Archie N Gove   | *  | TROOST  | 3308 Henry L Martin  |
| 566 E L Cummings  | 1110   | Chas M Warfield   | 3311 Wm D Tays   |
| 503 Anna Walton   | 1110   | John Frye   | 3312 Joseph B Funkhouser   |
| 510 Frank E Thompson  | 1112   | Jacob. H. Philpot   | 3313 Elmer E Curts   |
| 514 Thos C May  | 11112  | Geo F Colton  | 3314 Cornelius Henderson   |
| 516 Sue E Scott   | 1119   | Wm A Delong   | 3316 Fred S Anderson   |
| 516 Ethel Miller  | 1123   | Pearl Graham  | 3317 Geo V Buckner   |
| 518 Harry W Nims  | 1123   | Wm P Wise   | 3317 Fred Natar  |
| * PENNSYLVANIA  | 1911   | FOREST AV   | 3318 Edw M Doninger  |
| 604 Chas R Anderson furniture   | 1211   | Orange Rose   | * INDIANA AV   |
| 605 Fred W White  | 1211   | Clarence E Jones  | 3412 J R Williams phys   |
| 607 Claude Poindexter   | 1211   | Thos Harrison   | 3414 Lewis Tucker  |
| 610 Emandia J Bush  | 1212   | Robt Cantieberry  | 3414 David Fisher  |
| 611 James D Dunton  | *  | DACEO   | 3416 J W Clemons   |
| 611 B Andrew Elder  | *  | FLORA   | 3417 John Mitchell<br>3491 Fd I Winston  |
| 6121/2 Betty Cavender bakery  | se   | cor Flora Immanuel Bantist  | * BALES  |
| 615 M D Sadler grocer   |  | Church  | * MONROE   |
| 7 JEFFERSON   | 1503   | Louise Gray   | * CLEVELAND  |
| 713 Beni Matney   | 1507   | VIII W Williams   | and Manchester Black Steel & Wire  |
| 715 Frank Floyd   | 1509   | Wm Green  | and Manchester av II S Food Mills  |
| 717 Sarah E Coombes   | 1510   | Henry Wynn  | Co   |
| 717 Aaron North   | 1510   | Allen Shepherd  | 3715 C L Brown   |
| * SUMMIT  | 1510   | Horace M Johnson  | 3717 Geo Wheeler   |
| 809 Lawrence Mahorney   | 1519   | Eva Green   | Olicin (Militaria)   |
| * MADISON   | 1512   | Geo Chinley   | zist (West)  |
| 900 Leonard Johnson   | 1516   | John Bush   | From 2101 Main w to Holly  |
| 900 Perry Schwartz confy  | *  | VINE  | W to month   |
| 902 Herman Witt   | 1611   | Chauncey S Tull transfer  | * MAIN   |
| * DELLEVIEW   | 1700   | HIGHLAND  | * CENTRAL  |
| 1010 Lizzie Morgan  | 1700   | M H Evans   | 214 Kainner-Cooning Co   |
| 1012 John Green   | 1702   | Frank P Tucker  | 217 1900 Washer Co   |
| 1013 Saml Coleman   | 1704   | Delia Irvin   | * BROADWAY   |
| 1015 Saml Young   | 1706   | Elizabeth Careathers  | * SOUTHWEST BOUL   |
| 1010-2 Felix H Baskins  | 1708   | Henry Cole  | * WASHINGTON   |
| 1017 % Rosa Caldwell  | 1710   | Oscar Harrison  | * PENNSYLVANIA<br>* SUMMUT   |
| * JARBOE  | *  | WOODLAND  | 809-19 Jasper Ants   |
| 1114 Wm Scantling   | *  | BROOKLYN  | 809 James Jackson  |
| 1114 Ernest Kirk  | 2200   | Michl Shimack   | 809 Christy Young  |
| 1116 E0 McGlinis  | 2200   | James M McVay   | S11 Archie Luton   |
| 1118 Ad Bulletin Press  | 2206   | Robt L. Balahan   | 511 Lesne F Ranger<br>813 Nine Poberts   |
| * MERCIER   | 2208   | Howard L Ward   | 813 F G Mimoz Chacon phys  |
| 1201 Wm L Graham  | 2210   | Danl A Hanley   | 813 Wm J Minges  |
| 1203 Thomas Berrigan  | 2212   | Abner W Hamilton  | 815 J L Phillips   |
| 1200 Sylvia Pore<br>1207 Wm H Gillagov  | 9916   | Willert Taggart   | 815 Clarence A Harvey  |
| 1207 John L. Hembree  | 2217   | Fred Shipman  | 817 Jannia Franc   |
| 1209 John W Cleeton   | 2219   | V Tenhoff   | 817 Randa Peterson   |
| 1209 Beulah E Gann  | 2221   | Michl Lillis  | 819 Rafael Ruiz  |
| 1210 James J Day  | *  | PARK  | 819A Mary M Walters  |
| 1212 Kate E O'Connell   | 2414   | Clide H. Dowler   | * MADISON AV   |
| 1213 Henry H Roark  | 2414   | Fred Former   |  |
| 1214 Walter Planed  |  |   | 906 Frank E Poux   |
| Table 1 Iodia   | 2415   | Alex Margolis   | 906 Frank E Poux<br>908 Belle Gardner  |
| 1215 Clarence E Sharp   | 2415   | Alex Margolis<br>Harry Rubin  | 906 Frank E Poux<br>908 Belle Gardner<br>909 B H Batcheler   |
| 1215 Clarence E Sharp<br>1216 Gilbert W Hall  | 2416<br>2416<br>2416<br>2418   | Alex Marcelis Harry Rubin M Bramble   | 906 Frank E Poux<br>908 Belle Gardner<br>909 B H Batcheler<br>910 Simon Keene  |
| 1215 Clarence E Sharp<br>1216 Gilbert W Hall<br>1217 Jerome E Holtzman<br>1219 Cornelius D Blytha   | 2415<br>2416<br>2416<br>2418<br>2420   | Alex Marcolis Harry Rubin M Bramble John Corcoran Albert Philpott   | 906 Frank E Poux 908 Belle Gardner 909 B H Batcheler 910 Simon Keene 911 Wilford Rogers 911 Rose M Duncan  |
| 1215 Clarence E Sharp<br>1216 Gilbert W Hall<br>1217 Jerone E Holtzman<br>1219 Cornelius D Blythe<br>1221 Elmer Norman  | 2416<br>2416<br>2416<br>2418<br>2420<br>2420   | Alex Marcolis Harry Rubin M Bramble John Corcoran Albert Philpott C McShane   | 906 Frank E Poux<br>908 Belle Gardner<br>909 B H Batcheler<br>910 Simon Keene<br>911 Wilford Rogers<br>911 Ross M Duncan<br>911 Austin Cummings  |
| 1215 Clarence E Sharp 1216 Gilbert W Hall 1217 Jerome E Holtzman 1219 Cornelius D Blythe 1221 Elmer Norman 1223 Louis Hadley  | 2415<br>2416<br>2416<br>2418<br>2420<br>2420<br>2422   | Alex Marcolis Harry Rubin M Bramble John Corcoran Albert Philpott C McShane A P. McGuire  | 906 Frank E Poux 908 Belle Gardner 909 B H Batcheler 910 Simon Keene 911 Wilford Rogers 911 Ross M Duncan 911 Austin Cummings 912 Saml M Johnson   |
| 1215 Clarence E Sharp 1216 Gilbert W Hall 1217 Jerome E Holtzman 1219 Cornelius D Blythe 1221 Elmer Norman 1223 Louis Hadley 1223 Theo E Hadley   | 2415<br>2416<br>2416<br>2418<br>2420<br>2420<br>2422<br>2424<br>2494   | Alex Marcolis Harry Rubin M Bramble John Corcoran Albert Philpott C McShane A P McGuire G Schmidt Bot H Harr  | 906 Frank E Poux 908 Belle Gardner 909 B H Batcheler 910 Simon Keene 911 Wilford Rogers 911 Ross M Duncan 911 Austin Cummings 912 Saml M Johnson 914 Irvin White   |
| 1215 Clarence E Sharp 1216 Gilbert W Hall 1217 Jerone E Holtzman 1219 Cornelius D Blythe 1221 Elmer Norman 1223 Louis Hadley 1223 Theo E Hadley   | 2415<br>2416<br>2416<br>2418<br>2420<br>2420<br>2422<br>2424<br>2424   | Alex Marcolis Harry Rubin M Bramble John Corcoran Albert Philpott C McShane A P McGuire G Schmidt Pov H Hunn WABASH   | 906 Frank E Poux 908 Belle Gardner 909 B H Batcheler 910 Simon Keene 911 Wilford Rogers 911 Ross M Duncan 911 Austin Cummings 912 Saml M Johnson 914 Irvin White 916 Ben H Luton * BELLEVIEW   |
| 1215 Clarence E Sharp 1216 Gilbert W Hall 1217 Jerome E Holtzman 1219 Cornelius D Blythe 1221 Elmer Norman 1223 Louis Hadley 1223 Theo E Hadley  21ST (EAST)  | 2415<br>2416<br>2416<br>2418<br>2420<br>2420<br>2422<br>2424<br>2424<br>*  | Alex Marrolis Harry Rubin M Bramble John Corcoran Albert Philipott C McShane A P McGuire G Schmidt Por H Hunn WABASH David H Butler   | 906 Frank E Poux 908 Belle Gardner 909 B H Batcheler 910 Simon Keene 911 Wilford Rogers 911 Ross M Duncan 911 Austin Cummings 912 Saml M Johnson 914 Irvin White 916 Ben H Luton * BELLEVIEW 1012 Cornelius Shay   |
| 1215 Clarence E Sharp 1216 Gilbert W Hall 1217 Jerome E Holtzman 1219 Cornelius D Blythe 1221 Elmer Norman 1223 Louis Hadley 1223 Theo E Hadley  21ST (EAST) From 2101 Main e to Cleveland  |  |   | 916 Ben H Luton * BELLEVIEW  |
| From 2101 Main e to Cleveland   | 2502   | Geo D Harver  | 906 Frank E Poux 908 Belle Gardner 909 B H Batcheler 910 Simon Keene 911 Wilford Rogers 911 Ross M Duncan 911 Austin Cummings 912 Saml M Johnson 914 Irvin White 916 Ben H Luton * BELLEVIEW 1012 Cornelius Shay 1014 Milton T Harper 1015 Sterling Johnson  |
| * MAIN<br>* WALNUT  | 2501<br>2502<br>2504   | Geo D Harvey Geo W Polynor  | 1014 Milton T Harper<br>1015 Sterling Johnson<br>1016 Chas D Dobbins   |
| * MAIN * WALNUT * GRAND   | 2502<br>2504<br>2504<br>2505<br>2506   | Geo D Harvey Geo W Palmer Lovis Lombardino Andrew W Galler  | 1014 Milton T Harper<br>1015 Sterling Johnson<br>1016 Chas D Dobbins   |
| * MAIN  * WALNUT  * GRAND  * MGEE   | 2502<br>2504<br>2505<br>2506<br>2507   | Geo D Harvey Geo W Palmer Lovis Lombardino Andrew W Galler  | 1014 Milton T Harper<br>1015 Sterling Johnson<br>1016 Chas D Dobbins<br>1017 Patk Allen<br>1020 Geo Washington<br>1022 Rena Whittaker  |
| * MAIN  * WALNUT  * GRAND  * McGEE  and McGee Globe Coal Co   | 2502<br>2504<br>2504<br>2505<br>2506   | John M Stokley  John M Stokley  John M Stokley  | 1014 Milton T Harper<br>1015 Sterling Johnson<br>1016 Chas D Dobbins<br>1017 Patk Allen<br>1020 Geo Washington<br>1022 Rena Whittaker<br>* JARBOE  |
| * MAIN  * WALNUT  * GRAND  * McGEE  and McGee Globe Coal Co  * HOLMES  713 Awanda Cleartes  | 2502<br>2504<br>2505<br>2506<br>2507<br>2511   | Jonis Torbardino grocer Geo D Harvey Geo W Palmer Louis Lombardino Andrew W Galler A B Nance John M Stokley PROSPECT  | 1014 Milton T Harper<br>1015 Sterling Johnson<br>1016 Chas D Dobbins<br>1017 Patk Allen<br>1020 Geo Washington<br>1022 Rena Whittaker  |
| * MAIN  * WALNUT  * GRAND  * McGEE  and McGee Globe Coal Co  * HOLMES  713 Awanda Cleartes  | 2502<br>2504<br>2505<br>2506<br>2507<br>2511<br>*  | John Stokley  Goo W Palmer Lovis Lombardino Andrew W Galler A B Nance John M Stokley  PROSPECT  SCOTT   | 1014 Milton T Harper 1015 Sterling Johnson 1016 Chas D Dobbins 1017 Patk Allen 1020 Geo Washington 1022 Rena Whittaker  JARBOE  HOLLY  |
| * MAIN  * WALNUT  * GRAND  * McGEE  and McGee Globe Coal Co  * HOLMES  713 Awanda Cleartes  | 2502<br>2504<br>2505<br>2506<br>2507<br>2511<br>*  | Jouis Joubardino grocer Geo D Harvey Geo W Palmer Lovis Lombardino Andrew W Galler A B Nance John M Stokley PROSPECT SCOTT MONTGALL BENTON BOUL   | 1014 Milton T Harper 1015 Sterling Johnson 1016 Chas D Dobbins 1017 Patk Allen 1020 Geo Washington 1022 Rena Whittaker  JARBOE  HOLLY  22D (EAST)  |
| * MAIN  * WALNUT  * GRAND  * McGeE  and McGee Globe Coal Co  * HOLMES  713 Amanda Cleayton  715 Albert Brecheisen  715 George Holman  721 Marie Gray  | 2501<br>2502<br>2504<br>2505<br>2506<br>2507<br>2511<br>*<br>*<br>*  | Jonis Jordardino grocer Geo D Harvey Geo W Palmer Lovis Lombardino Andrew W Galler A B Nance John M Stokley PROSPECT SCOTT MONTGALL BENTON BOUL Edw D Cavender  | 1014 Milton T Harper 1015 Sterling Johnson 1016 Chas D Dobbins 1017 Patk Allen 1020 Geo Washington 1022 Rena Whittaker  JARBOE  HOLLY  |
| * MAIN  * WALNUT  * GRAND  * McGEE and McGee Globe Coal Co  * HOLMES  713 Amanda Cleavton 715 Albert Brecheisen 715 George Holman 721 Marie Gray  * CHARLOTTE   | 2501<br>2502<br>2504<br>2505<br>2506<br>2507<br>2511<br>*<br>*<br>*<br>2520<br>2520  | Jouns Jouhardino grocer Geo D Harvey Geo W Palmer Lovis Lombardino Andrew W Galler A B Nance John M Stokley PROSPECT SCOTT MONTGALL BENTON BOUL Edw D Cavender Geo F McFall   | 1014 Milton T Harper 1015 Sterling Johnson 1016 Chas D Dobbins 1017 Patk Allen 1020 Geo Washington 1022 Rena Whittaker  JARBOE  HOLLY  22D (EAST)  From 2201 Locust e to Hardesty av   |
| * MAIN  * WALNUT  * GRAND  * McGEE and McGee Globe Coal Co  * HOLMES  713 Amanda Cleayton 715 Albert Brechelsen 715 Gorze Holman 721 Marie Gray  * CHARLOTTE ne cor Charlotte Pond of Education   | 2501<br>2502<br>2504<br>2505<br>2506<br>2507<br>2511<br>*<br>*<br>*  | Jouns Jouhardino grocer Geo D Harvey Geo W Palmer Lovis Lombardino Andrew W Galler A B Nance John M Stokley PROSPECT SCOTT MONTGALL BENTON BOUL Edw D Cavender Geo F McFall   | 1014 Milton T Harper 1015 Sterling Johnson 1016 Chas D Dobbins 1017 Patk Allen 1020 Geo Washington 1022 Rena Whittaker  JARBOE  HOLLY  22D (EAST)  From 2201 Locust e to Hardesty av se cor Grand av Carnie-Goudie Mig   |
| * MAIN  * WALNUT  * GRAND  * McGEE  and McGee Globe Coal Co  * HOLMES  713 Amanda Cleayton  715 George Holman  721 Marie Gray  * CHARLOTTE  ne or Charlotte Ponard of Education  Renair Department  | 25001<br>25004<br>2505<br>2506<br>2507<br>2511<br>*<br>*<br>2520<br>2522<br>2524<br>2825   | Goo B I forbardino grocer Goo D Harvey Goo W Palmer Lovis Lombardino Andrew W Galler A B Nance John M Stokley PROSPECT ROOTT MONTGALL, BENTON BOUL Edw D Cavender Geo F McFall Herbert V Young Roht J Johnston KANSAS AV  | 1014 Milton T Harper 1015 Sterling Johnson 1016 Chas D Dobbins 1017 Patk Allen 1020 Geo Washington 1022 Rena Whittaker  JARBOE  HOLLY  22D (EAST)  From 2201 Locust e to Hardesty av se cor Grand av Carnie-Goudie Mig Co tents  |
| * MAIN  * WALNUT  * GRAND  * McGEE and McGee Globe Coal Co  * HOLMES  713 Amanda Cleayton 715 Albert Brechelsen 715 Georre Holman 721 Marie Gray  * CHARLOTTE ne cor Charlotte Poard of Education Ronair Department 812 Geo Goodrich 814 Chas Williamson  | 2502<br>2504<br>2505<br>2506<br>2507<br>2511<br>*<br>*<br>2520<br>2522<br>2524<br>2825<br>2900   | Jonis Jorbardino grocer Geo D Harvey Geo W Palmer Lovis Lombardino Andrew W Galler A B Nance John M Stokley PROSPECT SCOTT MONTGALL BENTON BOUL Edw D Cavender Geo F McFall Herbert V Young Robt J Johnston KANSAS AV Walls Leviston  | 1014 Milton T Harper 1015 Sterling Johnson 1016 Chas D Dobbins 1017 Patk Allen 1020 Geo Washington 1022 Rena Whittaker  * JARBOE  * HOLLY  22D (EAST)  From 2201 Locust e to Hardesty av se cor Grand av Carnie-Goudie Mig Co tents 207 J R Scott restr  |
| * MAIN  * WALNUT  * GRAND  * McGEE and McGee Globe Coal Co  * HOLMES  713 Amanda Cleavton 715 Albert Brecheisen 715 George Holman 721 Marie Gray  * CHARLOTTE ne cor Charlotte Poard of Education Record Holman  812 Geo Goodrich 814 Chas Williamson 815-23 Golden Star Polish Mfc Co  | 2502<br>2504<br>2505<br>2506<br>2507<br>2511<br>*<br>*<br>2520<br>2522<br>2524<br>2825<br>2900   | Jonis Jorbardino grocer Geo D Harvey Geo W Palmer Lovis Lombardino Andrew W Galler A B Nance John M Stokley PROSPECT SCOTT MONTGALL BENTON BOUL Edw D Cavender Geo F McFall Herbert V Young Robt J Johnston KANSAS AV Walls Leviston  | 1014 Milton T Harper 1015 Sterling Johnson 1016 Chas D Dobbins 1017 Patk Allen 1020 Geo Washington 1022 Rena Whittaker  * JARBOE  * HOLLY  22D (EAST)  From 2201 Locust e to Hardesty av se cor Grand av Carnie-Goudie Mig Co tents 207 J R Scott restr  |
| * MAIN  * WALNUT  * GRAND  * McGEE and McGee Globe Coal Co  * HOLMES  713 Amanda Cleavton 715 Albert Brecheisen 715 George Holman 721 Marie Gray  * CHARLOTTE ne cor Charlotte Poard of Education Recheisen 812 Geo Goodrich 814 Chas Williamson 815-23 Golden Star Polish Mfg Co 816 Alten Robinson  * CAMPBELL  | 2504<br>2504<br>2505<br>2506<br>2507<br>2511<br>*<br>*<br>2°20<br>2°24<br>2825<br>*<br>2900<br>2902<br>2904                            | Jouis Jorbardino grocer Geo D Harvey Geo W Palmer Lovis Lombardino Andrew W Galler A B Nance John M Stokley PROSPECT SCOTT MONTGALL BENTON BOUL Edw D Cavender Geo F McFall Herbert V Young Robt J Johnston KANSAS AV Walla Leviston Stephen B Hutchings Cerl A Hallen  | 1014 Milton T Harper 1015 Sterling Johnson 1016 Chas D Dobbins 1017 Patk Allen 1020 Geo Washington 1022 Rena Whittaker  * JARBOE  * HOLLY  22D (EAST)  From 2201 Locust e to Hardesty av se cor Grand av Carnie-Goudie Mfg Co tents 207 J R Scott restr 211 W J Birrell used cars se cor Oak Journal Post se cor Oak Kansas City Janual  |
| * MAIN  * WALNUT  * GRAND  * McGEE and McGee Globe Coal Co  * HOLMES  713 Amanda Cleavton 715 George Holman 721 Marie Gray  * CHARLOTTE ne cor Charlotte Poard of Education Romain Department 812 Geo Goodrich 814 Chas Williamson 815-23 Golden Star Polish Mfg Co 816 Alten Robinson  * CAMPBELL CO Campbell City Lee & Storage Co  | 2501<br>2502<br>2504<br>2505<br>2507<br>2511<br>*<br>*<br>*<br>2°20<br>2°24<br>2825<br>*<br>2900<br>2902<br>2904<br>2906<br>2108       | Jouis Jorbardino grocer Geo D Harvey Geo W Palmer Lovis Lombardino Andrew W Galler A B Nance John M Stokley PROSPECT SCOTT MONTGALL BENTON BOUL Edw D Cavender Geo F McFall Herbert V Young Robt J Johnston KANSAS AV Walla Leviston Stephen B Hutchings Cerl A Hallen  | 1014 Milton T Harper 1015 Sterling Johnson 1016 Chas D Dobbins 1017 Patk Allen 1020 Geo Washington 1022 Rena Whittaker  * JARBOE  * HOLLY  22D (EAST)  From 2201 Locust e to Hardesty av se cor Grand av Carnie-Goudie Mfg Co tents 207 J R Scott restr 211 W J Birrell used cars se cor Oak Journal Post se cor Oak Kansas City Janual  |
| * MAIN  * WALNUT  * GRAND  * McGEE and McGee Globe Coal Co  * HOLMES  713 Amanda Cleavton 715 George Holman 721 Marie Gray  * CHARLOTTE ne cor Charlotte Poard of Education Romain Department 812 Geo Goodrich 814 Chas Williamson 815-23 Golden Star Polish Mfg Co 816 Alten Robinson  * CAMPBELL CO Campbell City Lee & Storage Co  | 2502<br>2504<br>2505<br>2506<br>2507<br>2511<br>*<br>*<br>2820<br>2822<br>2824<br>2825<br>2900<br>2902<br>2904<br>2906<br>2108<br>2910 | Jouis Jorbardino grocer Geo D Harvey Geo W Palmer Lovis Lombardino Andrew W Galler A B Nance John M Stokley PROSPECT SCOTT MONTGALL BENTON BOUL Edw D Cavender Geo F McFall Herbert V Young Robt J Johnston KANSAS AV Walla Leviston Stephen B Hutchings Cerl A Hallen  | 1014 Milton T Harper 1015 Sterling Johnson 1016 Chas D Dobbins 1017 Patk Allen 1020 Geo Washington 1022 Rena Whittaker  * JARBOE  * HOLLY  22D (EAST)  From 2201 Locust e to Hardesty av se cor Grand av Carnie-Goudie Mfg Co tents 207 J R Scott restr 211 W J Birrell used cars se cor Oak Journal Post se cor Oak Kansas City Janual  |
| * MAIN  * WALNUT  * GRAND  * McGEE and McGee Globe Coal Co  * HOLMES  713 Amanda Cleavton 715 Albert Brecheisen 715 Georre Holman 721 Marie Grav  * CHARLOTTE ne cor Charlotte Poard of Education Remair Department 812 Geo Goodrich 814 Chas Williamson 815-23 Golden Star Polish Mfg Co 816 Alten Robinson  * CAMPBELL cor Campbell Civ Ice & Storage Co 907 Arthur Campbell 911 John A Kennedy   | 2502<br>2504<br>2505<br>2506<br>2507<br>2511<br>*<br>*<br>2°20<br>2°24<br>2825<br>*<br>2900<br>2906<br>2906<br>2906<br>2916            | Jouis Jowhardino grocer Geo D Harvey Geo W Palmer Lovis Lombardino Andrew W Galler A B Nance John M Stokley PROSPECT SCOTT MONTGALL BENTON BOUL Edw D Cavender Geo F McFall Herbert V Young Robt J Johnston KANSAS AV Walla Leviston Stenhen B Hutchings Cvrl A Hallen Albert F Hawkins Walter C Manck Arthur Hanneman                            | 1014 Milton T Harper 1015 Sterling Johnson 1016 Chas D Dobbins 1017 Patk Allen 1020 Geo Washington 1022 Rena Whittaker * JARBOE * HOLLY  22D (EAST)  From 2201 Locust e to Hardesty av se cor Grand av Carnie-Goudie Mfg Co tents 207 J R Scott restr 211 W J Birrell used cars se cor Oak Journal Post se cor Oak Journal Post se cor Oak Journal Post 608 Sherman Cohn 610 James Adams |
| * MAIN  * WALNUT  * GRAND  * McGEE and McGee Globe Coal Co  * HOLMES  713 Amanda Cleayton  715 Ceorre Holman  721 Marie Gray  * CHARLOTTE ne cor Charlotte Poard of Education  812 Geo Goodrich  \$14 Chas Williamson  \$15-23 Golden Star Polish Mfg Co  \$16 Alten Rebinson  * CAMPBELL  cor Cannobell City Ice & Storage Co  907 Arthur Campbell  911 John A Kennedy  914 Ora Davis  | 2502<br>2504<br>2505<br>2506<br>2507<br>2511<br>*<br>*<br>2°20<br>2°24<br>2825<br>*<br>2900<br>2906<br>2906<br>2906<br>2916            | Jouis Jowhardino grocer Geo D Harvey Geo W Palmer Lovis Lombardino Andrew W Galler A B Nance John M Stokley PROSPECT SCOTT MONTGALL BENTON BOUL Edw D Cavender Geo F McFall Herbert V Young Robt J Johnston KANSAS AV Walla Leviston Stenhen B Hutchings Cvrl A Hallen Albert F Hawkins Walter C Manck Arthur Hanneman                            | 1014 Milton T Harper 1015 Sterling Johnson 1016 Chas D Dobbins 1017 Patk Allen 1020 Geo Washington 1022 Rena Whittaker * JARBOE * HOLLY  22D (EAST)  From 2201 Locust e to Hardesty av se cor Grand av Carnie-Goudie Mfg Co tents 207 J R Scott restr 211 W J Birrell used cars se cor Oak Journal Post se cor Oak Journal Post se cor Oak Journal Post 608 Sherman Cohn 610 James Adams |
| * MAIN  * WALNUT  * GRAND  * McGEE and McGee Globe Coal Co  * HOLMES  713 Almanda Cleavton 715 Albert Brecheisen 715 George Holman 721 Marie Gray  * CHARLOTTE ne cor Charlotte Poard of Education Remair Department 812 Geo Goodrich 814 Chas Williamson 815-23 Golden Star Polish Mfg Co 816 Alten Robinson  * CAMPBELL cor Campbell City Ice & Storage Co 907 Arthur Campbell 911 John A Kennedy 914 Ora Davis 914 Chas Obannon  | 2502<br>2504<br>2505<br>2506<br>2507<br>2511<br>*<br>*<br>2°20<br>2°24<br>2825<br>*<br>2900<br>2906<br>2906<br>2906<br>2916            | Jouis Jowhardino grocer Geo D Harvey Geo W Palmer Lovis Lombardino Andrew W Galler A B Nance John M Stokley PROSPECT SCOTT MONTGALL BENTON BOUL Edw D Cavender Geo F McFall Herbert V Young Robt J Johnston KANSAS AV Walla Leviston Stenhen B Hutchings Cvrl A Hallen Albert F Hawkins Walter C Manck Arthur Hanneman                            | 1014 Milton T Harper 1015 Sterling Johnson 1016 Chas D Dobbins 1017 Patk Allen 1020 Geo Washington 1022 Rena Whittaker * JARBOE * HOLLY  22D (EAST)  From 2201 Locust e to Hardesty av se cor Grand av Carnie-Goudie Mfg Co tents 207 J R Scott restr 211 W J Birrell used cars se cor Oak Journal Post se cor Oak Journal Post se cor Oak Journal Post 608 Sherman Cohn 610 James Adams |
| * MAIN  * WALNUT  * GRAND  * McGEE and McGee Globe Coal Co  * HOLMES  713 Amanda Cleavton 715 Albert Brecheisen 715 George Holman 721 Marie Gray  * CHARLOTTE ne cor Charlotte Poard of Education Romair Pepartment 812 Geo Goodrich 814 Chas Williamson 815-23 Golden Star Polish Mfg Co 816 Alten Robinson  * CAMPBELL cor Cammbell City Ice & Storage Co 907 Arthur Campbell 911 John A Kennedy 914 Ora Davis 914 Chas Obannon 916 Anna Parr 917 Dauglas W Moad restr  | 2502<br>2504<br>2505<br>2506<br>2507<br>2511<br>*<br>*<br>2°20<br>2°24<br>2825<br>*<br>2900<br>2906<br>2906<br>2906<br>2916            | Jouis Jowhardino grocer Geo D Harvey Geo W Palmer Lovis Lombardino Andrew W Galler A B Nance John M Stokley PROSPECT SCOTT MONTGALL BENTON BOUL Edw D Cavender Geo F McFall Herbert V Young Robt J Johnston KANSAS AV Walla Leviston Stenhen B Hutchings Cvrl A Hallen Albert F Hawkins Walter C Manck Arthur Hanneman                            | 1014 Milton T Harper 1015 Sterling Johnson 1016 Chas D Dobbins 1017 Patk Allen 1020 Geo Washington 1022 Rena Whittaker * JARBOE * HOLLY  22D (EAST)  From 2201 Locust e to Hardesty av se cor Grand av Carnie-Goudie Mfg Co tents 207 J R Scott restr 211 W J Birrell used cars se cor Oak Journal Post se cor Oak Journal Post se cor Oak Journal Post 608 Sherman Cohn 610 James Adams |
| * MAIN  * WALNUT  * GRAND  * McGEE  and McGee Globe Coal Co  * HOLMES  713 Amanda Cleavton  715 Cleare Holman  721 Marie Gray  * CHARLOTTE  ne cor Charlotte Pound of Education  Romair Department  812 Geo Goodrich  \$14 Chas Williamson  \$15-23 Golden Star Polish Mfg Co  \$16 Alten Robinson  * CAMPBELL  cor Campbell City Ice & Storage Co  907 Arthur Campbell  911 John A Kennedy  914 Chas Obannon  916 Anna Parr  917 Dauglas W Moad restr  918 Louise Robinson   | 2502<br>2504<br>2505<br>2506<br>2507<br>2511<br>*<br>*<br>2°20<br>2°24<br>2825<br>*<br>2900<br>2906<br>2906<br>2906<br>2916            | Jouis Jowhardino grocer Geo D Harvey Geo W Palmer Lovis Lombardino Andrew W Galler A B Nance John M Stokley PROSPECT SCOTT MONTGALL BENTON BOUL Edw D Cavender Geo F McFall Herbert V Young Robt J Johnston KANSAS AV Walla Leviston Stenhen B Hutchings Cvrl A Hallen Albert F Hawkins Walter C Manck Arthur Hanneman                            | 1014 Milton T Harper 1015 Sterling Johnson 1016 Chas D Dobbins 1017 Patk Allen 1020 Geo Washington 1022 Rena Whittaker * JARBOE * HOLLY  22D (EAST)  From 2201 Locust e to Hardesty av se cor Grand av Carnie-Goudie Mfg Co tents 207 J R Scott restr 211 W J Birrell used cars se cor Oak Journal Post se cor Oak Journal Post se cor Oak Journal Post 608 Sherman Cohn 610 James Adams |
| * MAIN  * WALNUT  * GRAND  * McGEE  and McGee Globe Coal Co  * HOLMES  713 Amanda Cleayton  715 Albert Brecheisen  715 George Holman  721 Marie Gray  * CHARLOTTE  ne cor Charlotte Poard of Education  Renair Denartment  812 Geo Goodrich  \$14 Chas Williamson  \$15-23 Golden Star Polish Mfg Co  \$16 Alten Rob'nson  * CAMPBELL  cor Cammbell City Ice & Storage Co  907 Arthur Campbell  911 John A Kennedy  914 Ora Davis  914 Chas Obannon  916 Anna Parr  917 Dauglas W Moad restr  918 Louise Robinson  919 D W Moad | 2502<br>2504<br>2505<br>2506<br>2507<br>2511<br>*<br>*<br>2°20<br>2°24<br>2825<br>*<br>2900<br>2906<br>2906<br>2906<br>2916            | Jouis Jowhardino grocer Geo D Harvey Geo W Palmer Lovis Lombardino Andrew W Galler A B Nance John M Stokley PROSPECT SCOTT MONTGALL BENTON BOUL Edw D Cavender Geo F McFall Herbert V Young Robt J Johnston KANSAS AV Walla Leviston Stenhen B Hutchings Cvrl A Hallen Albert F Hawkins Walter C Manck Arthur Hanneman                            | 1014 Milton T Harper 1015 Sterling Johnson 1016 Chas D Dobbins 1017 Patk Allen 1020 Geo Washington 1022 Rena Whittaker * JARBOE * HOLLY  22D (EAST)  From 2201 Locust e to Hardesty av se cor Grand av Carnie-Goudie Mfg Co tents 207 J R Scott restr 211 W J Birrell used cars se cor Oak Journal Post se cor Oak Journal Post se cor Oak Journal Post 608 Sherman Cohn 610 James Adams |
| * MAIN  * WALNUT  * GRAND  * McGEE  and McGee Globe Coal Co  * HOLMES  713 Amanda Cleavton  715 Cleare Holman  721 Marie Gray  * CHARLOTTE  ne cor Charlotte Pound of Education  Romair Department  812 Geo Goodrich  \$14 Chas Williamson  \$15-23 Golden Star Polish Mfg Co  \$16 Alten Robinson  * CAMPBELL  cor Campbell City Ice & Storage Co  907 Arthur Campbell  911 John A Kennedy  914 Chas Obannon  916 Anna Parr  917 Dauglas W Moad restr  918 Louise Robinson   | 2502<br>2504<br>2505<br>2506<br>2507<br>2511<br>*<br>*<br>2°20<br>2°24<br>2825<br>*<br>2900<br>2906<br>2906<br>2906<br>2916            | Goo B Harvey Goo W Palmer Lovis Lombardino Andrew W Galler A B Nance John M Stokley PROSPECT SCOTT MONTGALL BENTON BOUL Edw D Cavender Geo F McFall Herbert V Young Roht J Johnston KANSAS AV Walla Leviston Stenhen B Hutchings Carl A Hallen Albert F Hawkins Walter C Manck Arthur Hannemann Sami Priedman AGNES PELLEFONTAINE Harvey Larrison | 1014 Milton T Harper 1015 Sterling Johnson 1016 Chas D Dobbins 1017 Patk Allen 1020 Geo Washington 1022 Rena Whittaker * JARBOE * HOLLY  22D (EAST)  From 2201 Locust e to Hardesty av se cor Grand av Carnie-Goudie Mfg Co tents 207 J R Scott restr 211 W J Birrell used cars se cor Oak Journal Post se cor Oak Journal Post se cor Oak Journal Post 608 Sherman Cohn 610 James Adams |



# APPENDIX D ASSESSOR AND ENVIRONMENTAL PROFESSIONAL RESUMES





### Heather K. Wood, R.G. Hydrogeologist Tetra Tech EM Inc.

### **QUALIFICATIONS**

Ms. Wood has a master's degree in geology and more than 10 years of consulting experience, including more than 4 years as an environmental consultant and more than 5 years as an information-systems consultant to state agencies. She has technical expertise related to groundwater quality evaluation, RCRA corrective action, RCRA compliance, RCRA and Superfund site assessment, Superfund hazard ranking documentation, hazardous waste management, and guidance and training development. Ms. Wood's experience as a consultant includes design and implementation of large systems, interviewing and training technical and non-technical personnel, and performing quality control reviews.

### RELEVANT EXPERIENCE

### **EPA Experience**

### **RCRA Environmental Indicators Evaluation**

Environmental Indicators (EI) evaluations measure a RCRA corrective action facility's near-term progress toward annual cleanup targets for getting current human exposures controlled (form CA725) and migration of contaminated groundwater under control to minimize risk (form CA750). Completed CA725s and CA750s for facilities in Kansas, Missouri, Nebraska, and Iowa. Managed the work assignment. Reviewed CA725 and CA750 EIs completed by the facility for the Amoco refinery in Sugar Creek, Missouri. Reviewed documentation to establish levels and kinds of contamination, analyzed intensity and types of human exposures, and evaluated available groundwater gradient information. Oversaw development of EI reports for a military facility in EPA Region 5.

### Compliance Evaluation Inspections of Hazardous Waste Facilities, Iowa

Under the REPA contract, Tetra Tech assists EPA Region 7 hazardous waste enforcement efforts across the state of Iowa. Generator, treatment, storage, and disposal facilities are inspected during unannounced site visits. Reviewed EPA files to prepare for site visit. Interviewed owners, operators, and facility representatives. Observed and documented facility operations, with a focus on waste management practices. Prepared reports of potential violations for EPA review.

### Hazard Ranking, Kansas

A former smelting facility in Kansas was the subject of an ongoing hazard ranking assessment for inclusion on the National Priorities List. Collected and assessed a range of related documents, including previous EPA and Kansas Department of Health and Environment assessments, private evaluations sponsored by the facility, and discovery documents generated by potential responsible parties. Wrote descriptions of the nature and extent of contamination and quantified the number of targets and the intensity of their exposure. Calculated a preliminary hazard ranking score.

### Spill Prevention Control and Countermeasures Inspections, western Nebraska

The Spill Prevention Control and Countermeasures (SPCC) act regulates the activities of petroleum storage and production facilities, with the goal of preventing contamination of rivers and streams. Thirty-two facilities in western Nebraska were inspected by three teams over a week. Photographed and documented violations of SPCC regulations. Interviewed facility owners and operators. Reviewed SPCC plans. Prepared reports and photographic logs documenting inspections.

Heather K. Wood, Tetra Tech EM Inc.

### **Other Government Experience**

### Site Investigations, Nebraska

Nebraska Department of Environmental Quality has tasked Tetra Tech with investigation of a number of groundwater contamination sites in the state. Prepared work plans, cost estimates, and sampling plans for the site investigation. Supervised mobile laboratories and Geoprobe crews. Collected soil and groundwater samples from Geoprobe sample points and groundwater samples from drinking water wells. Collected access agreements from property owners. Interpreted analytical results and other documentation to develop recommendations for future action. Prepared preliminary hazard ranking system score for the site.

### **Comprehensive Monitoring Evaluation, Nebraska**

The Comprehensive Monitoring Evaluation (CME) is a part of ongoing RCRA corrective action at a facility. The CME for Behlen Manufacturing in Columbus, Nebraska, was prepared for Nebraska Department of Environmental Quality. Oversaw sampling events. Evaluated groundwater sampling and analysis plan, field procedures, documentation, and quality control measures. Reviewed previous reports and descriptions of groundwater contamination. Compared procedures to accepted professional guidelines. Evaluated the adequacy of Behlen's characterization of groundwater contamination and its ability to contain contaminated groundwater on its property.

### Voluntary Cleanup Guidance, Nebraska

Nebraska Department of Environmental Quality is developing guidance materials for its voluntary cleanup program. The guidance will include information to help facility owners and operators and their consultants conduct investigations and cleanup their properties. Reviewed federal and state guidance documents. Assembled investigation and cleanup checklists from variety of sources. Prepared an annotated bibliography of relevant sources. Wrote guidance material for investigation and remedial action.

### **Private Client Experience**

### Phase I ESAs and Visual Site Inspections, Verizon, locations nationwide

These sites were potential locations for Verizon cellular telephone antennae. The antennae would be located on a variety of pre-existing structures or constructed on undeveloped land. Phase I ESAs were conducted at locations where new antennas or equipment sheds were to be built. Visual Site Inspections were conducted in locations where equipment sheds were to be expanded. Researched local geology, hydrogeology, and hydrology, interviewed site users and adjacent property managers, and investigated any possible recognized environmental conditions.

### Phase II ESA, Verizon, locations nationwide

This site was the potential location for a new cellular antenna to be constructed by Verizon Communications. Because it was also the location of potential soil contamination, a Phase II ESA was conducted at the site. Selected soil sampling locations, collected surface soil samples, reviewed data quality, and wrote the ESA.

### Permit Support, Delta Airlines, Georgia

Delta Airlines operates a large maintenance facility at the Hartsfield-Jackson International Airport and is in the process of closing its hazardous waste storage facility. Prepared a closure sampling plan. Documented already completed closure activities.

### Groundwater Corrective Action Reports, Missouri Pressed Metals, Sedalia, Missouri

Missouri Pressed Metals produces bushings and bearings of sintered metal. Under the conditions of its Missouri Hazardous Waste Management Facility Permit, the facility is required to prepare an annual groundwater corrective action report based on semi-annual groundwater monitoring. Evaluated analytical and piezometric data, created contour maps of potentiometric surfaces, and wrote the resulting annual reports.

### **EMPLOYMENT HISTORY**

2001 - Present Tetra Tech, EM Inc.

8030 Flint

Lenexa, KS 66214

1998 – 2001 University of Kansas

120 Lindley Hall Lawrence, KS 66044

1997 – 1997 Andersen Consulting

Austin, TX

### EDUCATION/SPECIAL TRAINING

M.S., Geology, University of Kansas, Lawrence, Kansas, 2001 Postgraduate study, Geology, University of Texas, Austin, Texas, 1995-1997 B.A., History, Trinity University, San Antonio, Texas, 1991

40-hour OSHA health and safety training for hazardous waste operations (2001, 8-hour refresher as of 2006)

RCRA Corrective Action (2002)

Planning for Quality Project Management Training (2002)

Technical Writing (2003)

EPA Confidential Business Information Training (2005)

### REGISTRATIONS/CERTIFICATIONS

2007, Registered Geologist, Missouri (License No. 2007006640) 2006, Water Well Monitoring Technician, Nebraska (Certificate No. 79492)



### Jeffrey Mitchell Agronomist/ Environmental Scientist Tetra Tech EM Inc.

### PROFESSIONAL EXPERIENCE

Mr. Mitchell is an Agronomist/Environmental Scientist, with a wide range of relevant professional experience. He has worked in the private sector as an environmental assessor for livestock facilities throughout the county, consulting with producers on environmental issues. He has experience with scientific data collection including sampling of water and soil. He is able to develop environmental management plans and provide technical support to livestock producers.

Environmental Site Assessments - Mr. Mitchell has numerous performed Phase I and II Environmental Site Assessments (ESA's) for various private and municipal clients including Verizon Wireless, local city governments, and real estate development companies. Mr. Mitchell has assisted in the projects by soil screening via XRF Niton or Photoionization Detector (PID), and soil and groundwater collection via GeoProbe<sup>®</sup>. He recently participated in the KC Live development project in downtown Kansas City, Missouri where he completed oversight requirements of the contract. Mr. Mitchell has experience in completing National Environmental Policy Act (NEPA) reports that identify native endangered or threatened species in sensitive areas.

Site Clearing, Demolition and Soil Remediation - Mr. Mitchell assisted the Project Manager at the KC Live Redevelopment District, a nine-square city block area undergoing massive site clearing initiatives to prepare the sites for the developers. The dynamic nine-block mixed-use development will include more than 3-million square feet of destination entertainment and shopping, in addition to office, residential, and parking facilities. The teams where responsible for performing all environmental consulting work at the KC Live project site, including demolition, and environmental abatement in the existing buildings and parking lots including the remediation of any contaminated soils. His responsibilities included oversight on active blocks during remediation and demolition for all active blocks, coordination between multiple contractors and the City Managers office. The team recently won an environmental achievement award from the City of Kansas City, Missouri.

Agricultural Site Assessments - Mr. Mitchell has delineated the extent of groundwater and surface water contamination from seeping multi-staged lagoons for a large livestock producer in central Kansas. Mr. Mitchell participated in a third-party verification program for the national On-Farm Assessment and Environmental Review (OFAER) Program. He has provided oversight/verification for more than 200 OFAER assessments and implemented over 400 follow-ups to verify correct implementation of the program and gather program impact data. Mr. Mitchell also assisted in development of training programs, standard operating procedures, and quarterly verification statements in support of the program.

**Geotechnical Assessment** - Mr. Mitchell has assisted a Geotechnical driller on various sites throughout the Kansas City metro area, logging soil and bedrock samples, and installing temporary monitoring wells. Mr. Mitchell has obtained sampling data from a multitude of monitoring wells and soil samples. Mr. Mitchell delineated the extent of groundwater and surface water contamination from seeping multi-staged lagoons for a large livestock producer in central Kansas.

Agricultural Management Plans - Mr. Mitchell worked with the Nebraska Department of Environmental Quality to develop Catastrophic Mortality Management plans for livestock producers across the state. Including development of a ranking system for all soil types in state for their

suitability of disposal of deceased livestock. Using this ranking system Mr. Mitchell identified burial plots for 45 poultry CAFO's in the state of Nebraska, based on flock size. Mr. Mitchell has experience in developing Comprehensive Nutrient Management Plans for livestock producers in the State of Missouri.

*Oder Management* - Mr. Mitchell helped design and maintain an oil-sprinkling system for Premium Standard Farms in Missouri as part of a pilot program to help reduce dust and odor emissions from hog finishing operations. Mr. Mitchell has prepared parts of an Environmental Work Plan for Premium Standard Farms, Inc. (PSF), specifically dealing with alternative cropping strategies to increase nutrient uptake.

Foreign Animal Disease Planning - Mr. Mitchell worked on a Foreign Animal Disease (FAD) plan for the Kansas Animal Health Department. This effort included the development of a Standard Operating Guide for a FAD event and an accompanying annex with detailed information on stopping the spread of a FAD. Through planning sessions and a web based database (WebEOC), all 105 Kansas counties were provided with a FAD plan.

Nutrient Management Planning - Mr. Mitchell assisted the project manager in a project for the Texas Department of Criminal Justice (TDCJ) involving work on 13 prison farms. Description of work includes designing nutrient management plans (NMP) for 10 confined animal feeding operations (CAFOs) and 3 animal feeding operations (AFOs); designing pollution prevention plans (PPP) and obtaining air quality authorization for the 3 AFOs; surveying lagoons of the 3 AFOs; reviewing existing CAFO permits and PPPs to determine maximum capacity; and amending 10 CAFO permits to increase head counts by 49%.

Hazardous Materials Surveys - Mr. Mitchell is certified in Hawaii, Nebraska and Missouri to perform asbestos inspections and is certified in Kansas, Missouri and Nebraska to perform lead based paint inspections. Mr. Mitchell has performed numerous hazardous materials surveys for American Airlines, the City of Kansas City, Missouri and other municipalities, the University of Missouri – Kansas City (UMKC), Verizon Wireless, commercial property owners throughout the country and on United States Air Force and Naval bases in Hawaii and California. Specific Hazardous Materials Survey's Mr. Mitchell has participated and/or lead include 150 single family homes damaged by tornados in Caruthersville, Missouri, the 4-story 175,000 square foot Miller-Nichols Library on the UMKC Campus, a 280,000 square foot, 27 building apartment complex in Phoenix, Arizona, a 9-story and 3 story, temporary housing structure on the United States Coronado Naval Base in San Diego, California and 70 single and multi-family homes on the United States Hickam Air force Base in Honolulu, Hawaii. He has worked with these clients to achieve compliance in order to avoid future litigation and the safety of personnel at these locations. He is experienced with calibrating equipment use in detecting lead and assessing these contaminants. Mr. Mitchell has sampled outdoor and indoor air for the presence of contaminants, including mold.

Resource Conservation and Recovery Act (RCRA) Inspections – Mr. Mitchell has performed a variety of RCRA compliance inspections and evaluations for EPA under the REPA contract, including compliance assistance visits (CAV) for Region 7 in the state of Iowa and Missouri. The CAVs provide assistance to junior and senior high schools throughout Iowa and Missouri on compliance with generator requirements. The inspections included on-site record reviews and interviews with facility personnel, and visual inspections of the hazardous waste management areas. Following the CAVs, Mr. Mitchell prepared reports for EPA detailing the inspection activities and issues of concern and non-compliance.

Superfund Technical Assessment and Response Team (START) – Mr. Mitchell has been involved in START projects, working on sites involving lead removal, and groundwater, soil, and private well sampling. Furthermore, Mr. Mitchell has participated in START Hurricane Katrina Response activities in the impacted Gulf Region. Mr. Mitchell's primary Hurricane Response duties consisted of hazardous waste and site reconnaissance.

### EMPLOYMENT HISTORY

2003 to present - Tetra Tech EM Inc., Environmental Scientist 2003 to 2003 - Kruger Technologies, Lab Technician & Geotechnical Driller's Assistant 2000 to 2003 - SES Inc., Environmental Scientist/Agronomist

### **EDUCATION**

B.S. Agriculture - Soil and Water Conservation, Kansas State University, 2000. Secondary Major in Natural Resources & Environmental Science, December 1999.

### **CERTIFICATIONS/TRAINING**

Certified Asbestos Inspector in Hawaii, Missouri and Nebraska
Certified Lead Inspector in Kansas, Missouri and Nebraska
The American Heart Association CPR/AED/First Aid Certification
Department of Homeland Security Emergency Management Institute ISO-100 and 200
Agroterrorism Extension Level Training, Kentucky Department of Agriculture
USEPA 40 CFR 763 (AHERA) Asbestos Inspector Training
OSHA 29 CFR 1910.120 40-Hr Safety Training & OSHA 29 CFR 1910.120 8-Hr Refresher Training
OSHA 29 CFR 1910 Level A Personnel Protective Equipment

### **MEMBERSHIPS**

Soil and Water Conservation Society



### Rachel R. Treanor Environmental Scientist/Project Manager Tetra Tech EM Inc.

### PROFESSIONAL EXPERIENCE

Ms. Treanor is a Project Manager and an Emergency Responder with a wide range of professional and technical experience. Her technical skills come from her attendance at numerous training sessions and her extensive fieldwork experience. She has received certificates of completion and proficiency in Level-A Personal Protective Equipment (PPE), the HazMat ID Portable Instrument, the Department of Homeland Security-IS-200 Incident Command System Training for Federal Disaster Workers, and the Tetra Tech EMI Mold Assessment Workshop. Ms. Treanor has attended training sessions related to municipal water supply systems and related water quality and system security issues at the Midwest Security and Preparedness conference in 2004. She is trained in emergency response activities for chemical, biological or radiological agents. Ms. Treanor is qualified to collect a variety of media including air, water, soil and mold and can effectively interpret critical analytical data to clients. She is able to develop environmental management plans and provide technical support to environmental policy development initiatives.

### **Environmental Analysis and Permitting**

- Environmental Site Assessments- Ms. Treanor has performed numerous Phase I and Phase II Environmental Site Assessments (ESA's) for various private and municipal clients including local Brownfield's task groups, the National Parks Service, Verizon Wireless, local city governments, and real estate development companies. She recently participated in the KC Live development project in downtown Kansas City, Missouri where she completed oversight requirements of the contract. Ms. Treanor has experience in completing National Environmental Policy Act (NEPA) reports that identify native endangered or threatened species in sensitive areas. She has researched, completed, and implemented an Environmental Impact Statement (EIS) at a public airport in Virginia.
- Environmental Compliance- Ms. Treanor was responsible for bringing a private company into a compliance status with the creation and implementation of a company wide Storm Water Pollution Prevention Plan. Local, state and federal regulations were researched and addressed to cover manufacturing processes in place at the facility. Knowledge of state and local environmental regulations was shared with maintenance and truck garage staff to encourage compliance and reduction of hazardous substances. She was responsible for federal and state annual chemical inventory reporting including Form R and Tier II, Material Safety Data Sheet (MSDS) categorization, and permit renewal for Underground Storage Tanks (UST) and boilers.

### **Hazardous Waste Programs**

■ *Hazardous Waste Technician* — Ms. Treanor is a volunteer technician at the Household Hazardous Waste Programs in Lawrence, Kansas, Kansas City, Missouri and Kansas City, Kansas. She is responsible for sorting like chemicals, and preparing numerous lab-packs to be shipped off site for disposal or reclamation.

### Site Clearing, Demolition and Soil Remediation

■ *Project Manager* - Ms. Treanor is the Project Manager at the KC Live Redevelopment District, a nine-square city block area undergoing massive site clearing initiatives to prepare the sites for the developers. The dynamic nine-block mixed-use development will include more than 3-million square feet of destination entertainment and shopping, in addition to office, residential, and parking facilities. She and her teams are responsible for performing all environmental consulting work at the KC Live project site, including demolition, and environmental abatement in the existing buildings and parking lots including the remediation of any contaminated soils. Her responsibilities include providing a point of contact to city project managers for any and all work occurring in the field, securing state tax-credits for buildings participating in the Missouri Department of Natural Resources (MDNR) Brownfield's / Voluntary Clean-up Program (BVCP), defining specifications and scope of work and overall oversight for all active blocks. Her team recently won an environmental achievement award from the City of Kansas City, Missouri.

### **Environmental Sampling**

- Asbestos, Lead and Mold Inspections and Reporting- Ms. Treanor is certified in Kansas, and Missouri to perform asbestos inspections and to publish asbestos management plans. Ms. Treanor has performed numerous asbestos inspections for local municipalities, Verizon Wireless, local government agencies, school districts, property owners and local housing authorities. She is certified in Kansas and Missouri to perform lead inspections and to publish lead risk assessments. She has performed numerous lead inspections for property owners, local housing authorities and the MDNR BVCP. She has worked with property owners to achieve compliance to ensure tenant safety. She is experienced with calibrating equipment and assessing contaminants. She continues to implement safety protocols and derives at compliance solutions for municipal and private industry clients. Ms. Treanor has sampled outdoor and indoor air for the presence of contaminants, including mold. Ms. Treanor has assessed and sampled various dwelling units for the presence of mold and mold contaminants. Ms. Treanor performed air monitoring and tape sampling, to identify the presence of mold in individual residents. Ms. Treanor has also collected and interpreted samples for the presence of carbon black; petroleum based carcinogenic dust.
- Carbon Black- Ms. Treanor led a team of sampling professionals on a multi-location sampling event to identify the presence of Carbon Black. The sampling event was executed to obtain representative particulate samples from several commercial, residential, and government locations in Ponca City, Oklahoma. The samples were characterized for carbon black (a submicron black carbon powder commercially produced under controlled conditions by burning hydrocarbons in insufficient air utilizing Transmission Electron Microscopy [TEM] and Energy Dispersive X-ray [EDX]). The overall goals of particulate sampling were to collect samples that were representative of the contaminated area. To achieve this goal, areas that appeared to contain black particulates were sampled. The purpose of collecting black particulate was to identify if these samples contained materials consistent or inconsistent with manufactured carbon black

### **Emergency Response and Preparedness**

■ Graniteville Train Collision and Chlorine Release - In 2005, Ms. Treanor assisted the Environmental Protection Agency (EPA) as a Superfund Technical Assessment and Response Team (START) member at the Graniteville Train Collision and Chlorine Release in Graniteville, South Carolina. She was responsible for implementing the FAST technology at the site for the rapid transmission of air monitoring data. She worked to establish evacuation and re-occupation zones for

### Rachel R Treanor, Tetra Tech EM Inc.

displaced residents. Ms. Treanor was responsible for calibrating, maintaining, and compiling airmonitoring data from the mobile Area REAS units. She was also responsible for the inventory, calibration and maintenance of all monitoring and personal protective equipment at the site. Ms. Treanor was able to quickly interpret air-monitoring results to derive the acceptable PPE (Level B or C) for the job at hand.

- Space Shuttle Columbia Disaster, START Team Member Ms. Treanor participated in the N.A.S.A Space Shuttle Columbia STS 107 Mission Recovery Project. Ms. Treanor worked in central Texas as an EPA S.T.A.R.T team member and directly supervised up to 42 individuals on a daily basis. She participated in grueling physical activities required in the field. Ms. Treanor was directly responsible for digital photographic documentation, GPS coordinates, entering field data into a Personal Digital Assistant, and assigning sample identification numbers to recovered shuttle materials. Ms. Treanor worked closely with representatives from the National Forest Service, EPA, the Tennessee Valley Authority and N.A.S.A for the duration of the project
- *Mercury Response-* Ms. Treanor keeps current on the latest emergency response training techniques; exercises and equipment expertise pertaining to mercury clean up efforts. She is trained and proficient in operation mercury detection devices including the Lumex and Jerome models. She has participated in residential mercury clean-up projects and has participated in numerous mock mercury spill response scenarios.
- **Bioterrorism and Homeland Security-** Ms. Treanor worked extensively on a statewide Bioterrorism Needs Assessment Survey for the State of Iowa Department of Public Health. Her duties included researching relevant terms and equipment utilized during a bioterrorism attack. She worked closely with numerous health care facilities across the state to validate information and to relay the importance of accurate facility reporting. This high profile project required technical competency to complete tasks and adhere to strict time constraints.
- **Emergency Response Directory-** Ms. Treanor was the project manager tasked to complete a telephone and informational directory of emergency response agencies and associated contacts across the nation. The directory included detailed contact information for emergency response agencies such as local emergency planning committees; state emergency management agencies, poison control centers and the United States Coast Guard.

### PROFESSIONAL ORGANIZATIONS/ASSOCIATIONS

"Environmental Management Commission", City of Kansas City, Missouri, Compliance Committee Chair (pending), October 27<sup>th</sup> to Present

"Friends of the Kaw", Protecting the Kansas River. Secretary, 2003 to January 1, 2007 Recycling and Resource Conservation Advisory Board, the City of Lawrence, Secretary, 2000 to 2003 "Bridging the Gap", Environmental Excellence Business Network, Kansas City, Missouri

"Household Hazardous Waste", Waste Reduction and Recycling, the City of Lawrence, Kansas City, Kansas and Missouri.

Member, Society of American Military Engineers, Kansas City, Missouri chapter, 2001 to Present

### **EMPLOYMENT HISTORY**

2002 to present Tetra Tech EM Incorporated 8030 Flint Street

Lenexa, Kansas 66214

2001 to 2002 BRAL Environmental Services, Incorporated

12411 Wornall Road Kansas City, Missouri

1999 to 2001 the Lawrence Paper Company

Lawrence, Kansas

1998 to 1999 PSI, Incorporated

Lawrence, Kansas

### PROFESSIONAL REFERENCES

Mr. Gregory Sharp, Tetra Tech EMI. Direct supervisor at Tetra Tech. Phone number (office) 913-495-3963

Mr. Douglas Dreiling, Bucher, Willis & Ratliff. Worked together at the KC Live re-development project in Kansas City Missouri. (Cell) 913-710-0259

Mr. Michael Odrowski, MWH Global, Capital Improvements Managements Office (CIMO), project manager for work at the KC Live re-development project

### **SECURITY CLEARANCES**

General Services Administration (GSA), Heartland, Region 6 (as of 2002) DOD "L" security clearance (as of 2000)



### Michelle Nicholson Environmental Assessor/Hazardous Materials Inspector Tetra Tech EM Inc.

### PROFESSIONAL EXPERIENCE

Ms. Nicholson is an Environmental Assessor and Hazardous Materials Inspector, with a wide range of professional and technical experience. Her technical skills come from her attendance at numerous training sessions and his extensive fieldwork experience. She has worked in the private sector as an environmental assessor for clients throughout the county, consulting on environmental issues. She has experience with scientific data collection including sampling of air, water, soil and hazardous materials. She is able to develop environmental management plans and provide technical support to environmental policy development initiatives.

Environmental Site Assessments - Ms. Nicholson has performed Phase I and II Environmental Site Assessments (ESA's) for various private and municipal clients including Verizon Wireless, local city governments, and real estate development companies. Ms. Nicholson has assisted in the projects by collecting soil and groundwater samples. She has experience in completing National Environmental Policy Act (NEPA) ESA's and reports that identify native endangered or threatened species in sensitive areas.

Hazardous Materials Surveys – Ms. Nicholson is certified in Hawaii and Missouri to perform asbestos inspections. She has performed numerous hazardous materials surveys for American Airlines, the City of Kansas City, Missouri and other municipalities, the University of Missouri – Kansas City (UMKC), the U.S. Environmental Protection Agency, Verizon Wireless, commercial property owners throughout the country and on United States Air Force and Naval bases in Hawaii and California. Specific Hazardous Materials Survey's Ms. Nicholson has participated and/or lead include 33 buildings on the Chillicothe Corrections Center in Chillicothe, Missouri, the 4-story 175,000 square foot Miller-Nichols Library on the UMKC Campus, a 280,000 square foot, 27 building apartment complex in Phoenix, Arizona, a 9-story and 3 story, temporary housing structure on the United States Coronado Naval Base in San Diego, California and 70 single and multi-family homes on the United States Hickam Air force Base in Honolulu, Hawaii. She has worked with these clients to achieve compliance in order to avoid future litigation and the safety of personnel at these locations. She is experienced with calibrating equipment use in detecting lead and assessing these contaminants.

Homeland Security Software Development - Ms. Nicholson serves as the system analyst for the development effort of the web based Electronic Grants Management System (EGMS). This has included the collection, documentation and design of business and system requirements using the Rational Unified Process, Joint Application Development Sessions and the Unified Modeling Language. She has been a part of the project both from an internal development perspective and directly with the client. She leads the development effort and design of the Ad Hoc Reporting Wizard in EGMS. This includes requirement gathering with the client, design and layout of the module, testing, delivery and training the client on the final product. Ms. Nicholson has also designed and customized the Quality Website in Microsoft SharePoint to enhance company communications for 8,500 employees.

Homeland Security Consulting Services - Ms. Nicholson is part of the team who has designed, assembled and hosted Homeland Security full-scale exercises relating to Urban Search and Rescue, HazMat Response teams and Earthquakes across the nation. Ms. Nicholson has provided professional consulting services to the Missouri's State Emergency Management Agency (SEMA) and Office of Homeland Security. She was part of a team that designed a detailed project approach for the creation of a 5 year Homeland Security Plan. She has also aided SEMA in writing numerous Federal Grants, Federal Reporting, Business Process Improvement and writing and submission of Investment Justifications.

### EMPLOYMENT HISTORY

2006 to present - Tetra Tech EM Inc., Environmental Assessor 1998 to 2006 – Shook, Hardy & Bacon

### **CERTIFICATIONS/TRAINING**

Certified Asbestos Inspector in Hawaii and Missouri
The American Heart Association CPR/AED/First Aid Certification
Department of Homeland Security Emergency Management Institute ISO-100 and 200
USEPA 40 CFR 763 (AHERA) Asbestos Inspector Training
OSHA 29 CFR 1910.120 40-Hr Safety Training & OSHA 29 CFR 1910.120 8-Hr Refresher Training
OSHA 29 CFR 1910 Level A Personnel Protective Equipment

### APPENDIX E SITE PHOTOGRAPHS





| TETRA TECH<br>PROJECT NO. | DESCRIPTION  | This photograph shows the eastern entrance side of the Switzer Complex building and the eastern parking lot. | 1       |
|---------------------------|--------------|--|---------|
| 103S0684.02               | CLIENT       | School District of Kansas City, Missouri   | Date    |
| Direction: West           | PHOTOGRAPHER | Heather Wood   | 10/2/08 |



| TETRA TECH PROJECT NO. 103S0684.02 | DESCRIPTION  | This photograph shows the eastern side of the southern portion of the Switzer Complex building. The open area in the foreground is a playground. | 2       |
|------------------------------------|--------------|--|---------|
| 10350001.02                        | CLIENT       | KCMSD  | Date    |
| Direction: West                    | PHOTOGRAPHER | Heather Wood   | 10/2/08 |



TETRA TECH PROJECT NO. 103S0684.02

Direction: North

| DESCRIPTION  | This photograph shows the ground level of the southern structures of the Switzer Complex building. Note the pole-mounted transformers (see arrow). | 3       |
|--------------|--|---------|
| CLIENT       | KCMSD  | Date    |
| PHOTOGRAPHER | Heather Wood   | 10/2/08 |



| TETRA TECH  |  |
|-------------|--|
| PROJECT NO. |  |
| 103S0684.02 |  |

Direction: North

| DESCRIPTION  | This photograph shows the western side of the southern structures of the Switzer Complex building. The street is Madison Avenue. | 4       |
|--------------|--|---------|
| CLIENT       | KCMSD  | Date    |
| PHOTOGRAPHER | Heather Wood   | 10/2/08 |



| TETRA TECH<br>PROJECT NO. | DESCRIPTION  | This photograph shows the western entrance of the oldest structure of the Switzer Complex building. | 5       |
|---------------------------|--------------|---|---------|
| 103S0684.02               | CLIENT       | KCMSD   | Date    |
| Direction: East           | PHOTOGRAPHER | Heather Wood  | 10/2/08 |



| TETRA TECH<br>PROJECT NO.<br>103S0684.02 | DESCRIPTION  | This photograph shows the northwestern corner of the Switzer Complex building. The wooded strip is the northern boundary of the eastern half of the subject property. | 6       |
|--|--------------|---|---------|
| Direction: Northeast                     | CLIENT       | KCMSD   | Date    |
| Breetion. Northeast                      | PHOTOGRAPHER | Heather Wood  | 10/2/08 |



| TETRA TECH<br>PROJECT NO. | DESCRIPTION  | This photograph shows the western face of the Switzer Complex building. The street is Madison Avenue. | 7       |
|---------------------------|--------------|---|---------|
| 103S0684.02               | CLIENT       | KCMSD   | Date    |
| Direction: Southeast      | PHOTOGRAPHER | Heather Wood  | 10/2/08 |



| TETRA TECH<br>PROJECT NO.<br>103S0684.02 | DESCRIPTION  | This photograph shows the southern side of the Switzer Annex building. The open area on the left is a playground. | 8       |
|--|--------------|---|---------|
|  | CLIENT       | KCMSD   | Date    |
| Direction: Northwest                     | PHOTOGRAPHER | Heather Wood  | 10/2/08 |



TETRA TECH PROJECT NO. 103S0684.02

Direction: South

| DESCRIPTION  | This photograph shows the southwestern corner of the Switzer Annex and its associated outbuilding. The open area is a playground. | 9       |
|--------------|---|---------|
| CLIENT       | KCMSD   | Date    |
| PHOTOGRAPHER | Heather Wood  | 10/2/08 |



| TETRA TECH  |
|-------------|
| PROJECT NO. |
| 103S0684.02 |

Direction: Southwest

| DESCRIPTION  | This photograph shows the western side of the Switzer Annex building. The tree line is the northern boundary of the western half of the subject property. | 10      |
|--------------|---|---------|
| CLIENT       | KCMSD   | Date    |
| PHOTOGRAPHER | Heather Wood  | 10/2/08 |




| TETRA TECH<br>PROJECT NO. | DESCRIPTION  | This photograph shows the southern portion of the Switzer Annex Building and the associated playground. | 11      |
|---------------------------|--------------|---|---------|
| 103S0684.02               | CLIENT       | KCMSD   | Date    |
| Direction: South          | PHOTOGRAPHER | Heather Wood  | 10/2/08 |



| TETRA TECH<br>PROJECT NO. | DESCRIPTION  | This photograph shows a residential property east of the subject property. | 12      |
|---------------------------|--------------|--|---------|
| 103S0684.02               | CLIENT       | KCMSD  | Date    |
| Direction: Northeast      | PHOTOGRAPHER | Heather Wood   | 10/2/08 |



| TETRA TECH<br>PROJECT NO. | DESCRIPTION  | This photograph shows the West Side Library building south of the subject property. | 13      |
|---------------------------|--------------|---|---------|
| 103S0684.02               | CLIENT       | KCMSD   | Date    |
| Direction: South          | PHOTOGRAPHER | Heather Wood  | 10/2/08 |



| TETRA TECH<br>PROJECT NO.<br>103S0684.02 | DESCRIPTION  | This photograph shows a small park south of the subject property. The building in the background is the Tony Aguirre Community Center. | 14      |
|--|--------------|--|---------|
|  | CLIENT       | KCMSD  | Date    |
| Direction: South                         | PHOTOGRAPHER | Heather Wood   | 10/2/08 |



| TETRA TECH<br>PROJECT NO. | DESCRIPTION  | This photograph shows a small park and residences west of the subject property. | 15      |
|---------------------------|--------------|---|---------|
| 103S0684.02               | CLIENT       | KCMSD   | Date    |
| Direction: South          | PHOTOGRAPHER | Heather Wood  | 10/2/08 |



| TETRA TECH PROJECT NO. 103S0684.02 | DESCRIPTION  | This photograph shows a residence and a church north and northwest of the subject property. The open area in the foreground is a Switzer Annex playground. | 16      |
|------------------------------------|--------------|--|---------|
|                                    | CLIENT       | KCMSD  | Date    |
| Direction: Northwest               | PHOTOGRAPHER | Heather Wood   | 10/2/08 |



| TETRA TECH PROJECT NO. | DESCRIPTION  | This photograph shows the treeline north of the western portion of the subject property. | 17      |
|------------------------|--------------|--|---------|
| 103S0684.02            | CLIENT       | KCMSD  | Date    |
| Direction: Northeast   | PHOTOGRAPHER | Heather Wood   | 10/2/08 |



| TETRA TECH<br>PROJECT NO. | DESCRIPTION  | This photograph shows the wooded area north of the eastern portion of the subject property. | 18      |
|---------------------------|--------------|---|---------|
| 103S0684.02               | CLIENT       | KCMSD   | Date    |
| Direction: Northeast      | PHOTOGRAPHER | Heather Wood  | 10/2/08 |



| TETRA TECH<br>PROJECT NO. | DESCRIPTION  | This photograph shows old computer monitors located throughout the Switzer Complex. | 19      |
|---------------------------|--------------|---|---------|
| 103S0684.02               | CLIENT       | KCMSD   | Date    |
| Direction: Interior       | PHOTOGRAPHER | Heather Wood  | 10/2/08 |



| TETRA TECH<br>PROJECT NO. | DESCRIPTION  | This photograph shows old computer monitors located throughout the Switzer Complex. | 20      |
|---------------------------|--------------|---|---------|
| 103S0684.02               | CLIENT       | KCMSD   | Date    |
| Direction: Interior       | PHOTOGRAPHER | Heather Wood  | 10/2/08 |



| TETRA TECH<br>PROJECT NO. | DESCRIPTION  | This photograph shows old computer monitors located throughout the Switzer Complex. | 21      |
|---------------------------|--------------|---|---------|
| 103S0684.02               | CLIENT       | KCMSD   | Date    |
| Direction: Interior       | PHOTOGRAPHER | Heather Wood  | 10/2/08 |



| TETRA TECH<br>PROJECT NO. | DESCRIPTION  | This photograph shows old computer monitors located throughout the Switzer Complex. | 22      |
|---------------------------|--------------|---|---------|
| 103S0684.02               | CLIENT       | KCMSD   | Date    |
| Direction: Interior       | PHOTOGRAPHER | Heather Wood  | 10/2/08 |



| TETRA TECH<br>PROJECT NO. | DESCRIPTION  | This photograph shows old computer monitors located throughout the Switzer Complex. | 23      |
|---------------------------|--------------|---|---------|
| 103S0684.02               | CLIENT       | KCMSD   | Date    |
| Direction: Interior       | PHOTOGRAPHER | Heather Wood  | 10/2/08 |



| TETRA TECH<br>PROJECT NO. | DESCRIPTION  | This photograph shows old computer monitors located throughout the Switzer Complex. | 24      |
|---------------------------|--------------|---|---------|
| 103S0684.02               | CLIENT       | KCMSD   | Date    |
| Direction: Interior       | PHOTOGRAPHER | Heather Wood  | 10/2/08 |



| TETRA TECH<br>PROJECT NO. | DESCRIPTION  | This photograph shows waste-like cleaning chemicals observed in rooms throughout the Switzer facility | 25      |
|---------------------------|--------------|---|---------|
| 103S0684.02               | CLIENT       | KCMSD   | Date    |
| Direction: Interior       | PHOTOGRAPHER | Heather Wood  | 10/2/08 |



| TETRA TECH<br>PROJECT NO. | DESCRIPTION  | This photograph shows waste-like cleaning chemicals observed in rooms throughout the Switzer facility | 26      |
|---------------------------|--------------|---|---------|
| 103S0684.02               | CLIENT       | KCMSD   | Date    |
| Direction: Interior       | PHOTOGRAPHER | Heather Wood  | 10/2/08 |



| TETRA TECH<br>PROJECT NO. | DESCRIPTION  | This photograph shows waste-like cleaning chemicals observed in rooms throughout the Switzer facility | 27      |
|---------------------------|--------------|---|---------|
| 103S0684.02               | CLIENT       | KCMSD   | Date    |
| Direction: Interior       | PHOTOGRAPHER | Heather Wood  | 10/2/08 |



| TETRA TECH<br>PROJECT NO. | DESCRIPTION  | This photograph shows waste-like cleaning chemicals observed in rooms throughout the Switzer facility | 28      |
|---------------------------|--------------|---|---------|
| 103S0684.02               | CLIENT       | KCMSD   | Date    |
| Direction: Interior       | PHOTOGRAPHER | Heather Wood  | 10/2/08 |



| TETRA TECH<br>PROJECT NO. | DESCRIPTION  | This photograph shows ice melt observed in rooms throughout the Switzer facility | 29      |
|---------------------------|--------------|--|---------|
| 103S0684.02               | CLIENT       | KCMSD  | Date    |
| Direction: Interior       | PHOTOGRAPHER | Heather Wood   | 10/2/08 |



| TETRA TECH<br>PROJECT NO. | DESCRIPTION  | This photograph shows waste-like cleaning chemicals observed in rooms throughout the Switzer facility | 30      |
|---------------------------|--------------|---|---------|
| 103S0684.02               | CLIENT       | KCMSD   | Date    |
| Direction: Interior       | PHOTOGRAPHER | Heather Wood  | 10/2/08 |



| TETRA TECH PROJECT NO. 103S0684.02 | DESCRIPTION  | This photograph shows waste-like cleaning chemicals observed in rooms throughout the Switzer facility.  Antimicrobial soap can be seen here. | 31      |
|------------------------------------|--------------|--|---------|
| 10350004.02                        | CLIENT       | KCMSD  | Date    |
| Direction: Interior                | PHOTOGRAPHER | Heather Wood   | 10/2/08 |



| TETRA TECH PROJECT NO. 103S0684.02 | DESCRIPTION  | This photograph shows waste-like cleaning chemicals observed in rooms throughout the Switzer facility.  Antimicrobial soap can be seen here. | 32      |
|------------------------------------|--------------|--|---------|
| 1035000 1.02                       | CLIENT       | KCMSD  | Date    |
| Direction: Interior                | PHOTOGRAPHER | Heather Wood   | 10/2/08 |



| TETRA TECH<br>PROJECT NO.<br>103S0684.02 | DESCRIPTION  | This photograph shows waste-like cleaning chemicals observed in rooms throughout the Switzer facility. Citric acid can be seen here. | 33      |
|--|--------------|--|---------|
| 10350001.02                              | CLIENT       | KCMSD  | Date    |
| Direction: Interior                      | PHOTOGRAPHER | Heather Wood   | 10/2/08 |



| TETRA TECH<br>PROJECT NO.<br>103S0684.02 | DESCRIPTION  | This photograph shows waste-like cleaning chemicals observed in rooms throughout the Switzer facility. Citric acid can be seen here. | 34      |
|--|--------------|--|---------|
| 10350001.02                              | CLIENT       | KCMSD  | Date    |
| Direction: Interior                      | PHOTOGRAPHER | Heather Wood   | 10/2/08 |



| TETRA TECH<br>PROJECT NO.<br>103S0684.02 | DESCRIPTION  | This photograph shows waste-like cleaning chemicals observed in rooms throughout the Switzer facility. Old paints can be seen here. | 35      |
|--|--------------|---|---------|
| 100000002                                | CLIENT       | KCMSD   | Date    |
| Direction: Interior                      | PHOTOGRAPHER | Heather Wood  | 10/2/08 |



| TETRA TECH PROJECT NO. 103S0684.02 | DESCRIPTION  | This photograph shows waste-like cleaning chemicals observed in rooms throughout the Switzer facility. A 55-gallon drum of antifreeze can be seen here. | 36      |
|------------------------------------|--------------|---|---------|
| 1035000 1.02                       | CLIENT       | KCMSD   | Date    |
| Direction: Interior                | PHOTOGRAPHER | Heather Wood  | 10/2/08 |



| TETRA TECH<br>PROJECT NO. | DESCRIPTION  | This photograph shows waste-like cleaning chemicals observed in rooms throughout the Switzer facility. | 37      |
|---------------------------|--------------|--|---------|
| 103S0684.02               | CLIENT       | KCMSD  | Date    |
| Direction: Interior       | PHOTOGRAPHER | Heather Wood   | 10/2/08 |



| TETRA TECH<br>PROJECT NO. | DESCRIPTION  | This photograph shows waste-like cleaning chemicals observed in rooms throughout the Switzer facility. | 38      |
|---------------------------|--------------|--|---------|
| 103S0684.02               | CLIENT       | KCMSD  | Date    |
| Direction: Interior       | PHOTOGRAPHER | Heather Wood   | 10/2/08 |



| TETRA TECH<br>PROJECT NO. | DESCRIPTION  | This photograph shows significant amounts of waste-like educational supplies that remain in the Switzer complex. | 39      |
|---------------------------|--------------|--|---------|
| 103S0684.02               | CLIENT       | KCMSD  | Date    |
| Direction: Interior       | PHOTOGRAPHER | Heather Wood   | 10/2/08 |



| TETRA TECH<br>PROJECT NO. | DESCRIPTION  | This photograph shows significant amounts of waste-like educational supplies that remain in the Switzer complex. | 40      |
|---------------------------|--------------|--|---------|
| 103S0684.02               | CLIENT       | KCMSD  | Date    |
| Direction: Interior       | PHOTOGRAPHER | Heather Wood   | 10/2/08 |



| TETRA TECH<br>PROJECT NO. | DESCRIPTION  | This photograph shows significant amounts of waste-like educational supplies that remain in the Switzer complex | 41      |
|---------------------------|--------------|---|---------|
| 103S0684.02               | CLIENT       | KCMSD   | Date    |
| Direction: Interior       | PHOTOGRAPHER | Heather Wood  | 10/2/08 |



| TETRA TECH PROJECT NO. 103S0684.02 | DESCRIPTION  | This photograph shows significant amounts of waste-like educational supplies that remain in the Switzer complex. Projectors can be seen here. | 42      |
|------------------------------------|--------------|---|---------|
| 10350001.02                        | CLIENT       | KCMSD   | Date    |
| Direction: Interior                | PHOTOGRAPHER | Heather Wood  | 10/2/08 |



| TETRA TECH<br>PROJECT NO. | DESCRIPTION  | This photograph shows significant amounts of waste-like educational supplies that remain in the Switzer complex. | 43      |
|---------------------------|--------------|--|---------|
| 103S0684.02               | CLIENT       | KCMSD  | Date    |
| Direction: Interior       | PHOTOGRAPHER | Heather Wood   | 10/2/08 |



| TETRA TECH<br>PROJECT NO. | DESCRIPTION  | This photograph shows significant amounts of waste-like educational supplies that remain in the Switzer complex. | 44      |
|---------------------------|--------------|--|---------|
| 103S0684.02               | CLIENT       | KCMSD  | Date    |
| Direction: Interior       | PHOTOGRAPHER | Heather Wood   | 10/2/08 |



| TETRA TECH<br>PROJECT NO. | DESCRIPTION  | This photograph shows significant amounts of waste-like educational supplies that remain in the Switzer complex. | 45      |
|---------------------------|--------------|--|---------|
| 103S0684.02               | CLIENT       | KCMSD  | Date    |
| Direction: Interior       | PHOTOGRAPHER | Heather Wood   | 10/2/08 |



| TETRA TECH PROJECT NO. 103S0684.02 | DESCRIPTION  | This photograph shows utility poles on the south side of the building that had four electric transformers. The transformers were all labeled "non-PCB" (see arrow) | 46      |
|------------------------------------|--------------|--|---------|
| 1035000 1.02                       | CLIENT       | KCMSD  | Date    |
| Direction: Southwest               | PHOTOGRAPHER | Heather Wood   | 10/2/08 |



| TETRA TECH PROJECT NO. 103S0684.02 | DESCRIPTION  | This photograph shows a utility pole on the south side of the building. The transformer was labeled "non-PCB" (see arrow). | 47      |
|------------------------------------|--------------|--|---------|
| 1035000 1.02                       | CLIENT       | KCMSD  | Date    |
| Direction: South                   | PHOTOGRAPHER | Heather Wood   | 10/2/08 |



| TETRA TECH<br>PROJECT NO. | DESCRIPTION  | This photograph shows a utility pole on the south side of the building. | 48      |
|---------------------------|--------------|---|---------|
| 103S0684.02               | CLIENT       | KCMSD   | Date    |
| Direction: Southwest      | PHOTOGRAPHER | Heather Wood  | 10/2/08 |



| TETRA TECH<br>PROJECT NO. | DESCRIPTION  | This photograph shows the location of the former Edcor Safety Equipment building. | 49      |
|---------------------------|--------------|---|---------|
| 103S0684.02               | CLIENT       | KCMSD   | Date    |
| Direction: West           | PHOTOGRAPHER | Heather Wood  | 10/2/08 |



| TETRA TECH<br>PROJECT NO. | DESCRIPTION  | This photograph shows the location of the former Edcor Safety Equipment building. | 50      |
|---------------------------|--------------|---|---------|
| 103S0684.02               | CLIENT       | KCMSD   | Date    |
| Direction: South          | PHOTOGRAPHER | Heather Wood  | 10/2/08 |



# APPENDIX F HAZARDOUS MATERIALS ASSESSMENT TABLES



#### **TABLE F-1A**

|      |              |                  |                  | Condition                              |          |
|------|--------------|------------------|------------------|--|----------|
|      |              | Paint Color and  | Location in Room | Assessment                             |          |
| Room | Floor        | Characteristics  | (N,E,S,W)        | $(\mathbf{I}, \mathbf{F}, \mathbf{P})$ | Comments |
| A-1  | Attic        | No paint         |                  |  |          |
| A-2  | Attic        | No paint         |                  |  |          |
| A-3  | Attic        | No paint         |                  |  |          |
| 200  | Second Floor | Cream walls      | All              | Intact                                 |          |
| 200A | Second Floor | Cream walls      | All              | Intact                                 |          |
| 201  | Second Floor | Cream walls      | All              | Intact                                 |          |
| 201A | Second Floor | Blue brown walls | All              | Intact                                 |          |
| 201B | Second Floor | Cream walls      | All              | Intact                                 |          |
| 201C | Second Floor | Cream walls      | All              | Intact                                 |          |
| 201D | Second Floor | Cream walls      | All              | Intact                                 |          |
| 202  | Second Floor | Cream walls      | All              | Intact                                 |          |
| 202A | Second Floor | Blue and brown   | All              | Intact                                 |          |
|      |              | walls            |                  |  |          |
| 202B | Second Floor | Cream walls      | All              | Intact                                 |          |
| 202C | Second Floor | Cream walls      | All              | Intact                                 |          |
| 202D | Second Floor | Cream walls      | All              | Intact                                 |          |
| 203  | Second Floor | Cream walls      | All              | Intact                                 |          |
| 203A | Second Floor | Not accessible   |                  |  |          |
| 203B | Second Floor | Cream walls      | All              | Intact                                 |          |
| 203C | Second Floor | Cream walls      | All              | Intact                                 |          |
| 203D | Second Floor | Cream walls      | All              | Intact                                 |          |
| 204  | Second Floor | Cream walls      | All              | Intact                                 |          |
| 204A | Second Floor | Not accessible   |                  |  |          |
| 204B | Second Floor | Cream walls      | All              | Intact                                 |          |
| 204C | Second Floor | Cream walls      | All              | Intact                                 |          |
| 204D | Second Floor | Cream walls      | All              | Intact                                 |          |
| 205  | Second Floor | Cream walls      | All              | Intact                                 |          |
| 205A | Second Floor | Blue walls       | All              | Intact                                 |          |
| 205B | Second Floor | Cream walls      | All              | Intact                                 |          |
| 205C | Second Floor | Cream walls      | All              | Intact                                 |          |
| 205D | Second Floor | Cream walls      | All              | Intact                                 |          |
| 206  | Second Floor | No paint         |                  |  |          |
| 207  | Second Floor | Cream walls      | All              | Intact                                 |          |
| 208  | Second Floor | Cream walls      | All              | Intact                                 |          |
| 209  | Second Floor | Cream walls      | All              | Intact                                 |          |
| 210  | Second Floor | No paint         |                  |  |          |
| 211  | Second Floor | Cream walls      | All              | Intact                                 |          |
| 212  | Second Floor | No paint         |                  |  |          |
| S-1  | Second Floor | No paint         |                  |  |          |
| S-2  | Second Floor | No paint         |                  |  |          |
| 100  | First Floor  | Cream walls      | All              | Intact                                 |          |
| 100A | First Floor  | Cream walls      | All              | Intact                                 |          |
| 100B | First Floor  | Cream walls      | All              | Intact                                 |          |

#### **TABLE F-1A**

|         |             |                          |                  | Condition  |          |
|---------|-------------|--------------------------|------------------|------------|----------|
|         |             | Paint Color and          | Location in Room | Assessment |          |
| Room    | Floor       | Characteristics          | (N,E,S,W)        | (I, F, P)  | Comments |
| 101     | First Floor | Cream walls              | All              | Intact     | Comments |
| 101A    | First Floor | Cream walls              | All              | Intact     |          |
| 101B    | First Floor | Cream walls              | All              | Intact     |          |
| 102     | First Floor | Cream walls              | All              | Intact     |          |
| 102A    | First Floor | Cream walls              | All              | Intact     |          |
| 102B    | First Floor | Cream walls              | All              | Intact     |          |
| 102C    | First Floor | Cream walls              | All              | Intact     |          |
| 102D    | First Floor | Cream walls              | All              | Intact     |          |
| 103     | First Floor | Cream walls              | All              | Intact     |          |
| 103A    | First Floor | Blue walls               | All              | Intact     |          |
| 103B    | First Floor | Cream walls              | All              | Intact     |          |
| 103C    | First Floor | Cream walls              | All              | Intact     |          |
| 103D    | First Floor | Cream walls              | All              | Intact     |          |
| 104     | First Floor | Cream walls              | All              | Intact     |          |
| 104A    | First Floor | Dk cream and green walls | All              | Intact     |          |
| 104B    | First Floor | Cream walls              | All              | Intact     |          |
| 104C    | First Floor | Cream walls              | All              | Intact     |          |
| 104D    | First Floor | Cream walls              | All              | Intact     |          |
| 105     | First Floor | Cream walls              | All              | Intact     |          |
| 105A    | First Floor | Cream walls              | All              | Intact     |          |
| 105B    | First Floor | Cream walls              | All              | Intact     |          |
| 105C    | First Floor | Cream walls              | All              | Intact     |          |
| 105D    | First Floor | Cream walls              | All              | Intact     |          |
| 106     | First Floor | Cream walls              | All              | Intact     |          |
| 106A    | First Floor | Cream walls              | All              | Intact     |          |
| 106B    | First Floor | Cream walls              | All              | Intact     |          |
| 106C    | First Floor | Cream walls              | All              | Intact     |          |
| 106D    | First Floor | Cream walls              | All              | Intact     |          |
| 107     | First Floor | No paint                 |                  |            |          |
| 107A    | First Floor | No paint                 |                  |            |          |
| 107B    | First Floor | White ceilings           | NA               | Intact     |          |
| 108     | First Floor | No paint                 |                  |            |          |
| 109     | First Floor | Not accessible           |                  |            |          |
| 110     | First Floor | Cream walls              | All              | Intact     |          |
| 111     | First Floor | Cream walls              | All              | Intact     |          |
| 112     | First Floor | Cream walls              | All              | Intact     |          |
| 113     | First Floor | Cream walls              | All              | Intact     |          |
| 114     | First Floor | No paint                 |                  |            |          |
| 115     | First Floor | No paint                 |                  |            |          |
| 116     | First Floor | White ceilings           | NA               | Intact     |          |
| S-3     | First Floor | No paint                 |                  |            |          |
| Tunnels |             | No paint                 |                  |            |          |

#### **Notes:**

Dk Dark E East Lt

NA

Light
Not Applicable
North
South N S  $\mathbf{W}$ West

|   |             | Doint Colon And                              | Location in       | Condition                               |   |
|---|-------------|--|-------------------|---|---|
| Room                                    | Floor       | Paint Color And<br>Characteristics           | Room<br>(N,E,S,W) | Assessment (I, F, P)                    | Comments                                    |
| WA001                                   | Attic       | White metal on roof, no                      | All               | Poor                                    | Comments                                    |
| *************************************** | 7 ttile     | paint in attic                               | 7 111             | 1 001                                   |   |
| WA002                                   | Attic       | No paint                                     |                   |   |   |
| WA-3                                    | Attic       | No paint                                     |                   |   |   |
| 301                                     | Third Floor | Cream and beige walls                        | All, N            | Fair                                    |   |
| 301A                                    | Third Floor | No paint                                     | ŕ                 |   |   |
| 302                                     | Third Floor | Cream walls                                  | All               | Fair                                    |   |
| 303                                     | Third Floor | Cream walls and white                        | All, NA           | Cream Fair and                          |   |
|   |             | ceilings                                     |                   | White is Poor                           |   |
| 304                                     | Third Floor | Cream walls and white                        | All, NA           | Fair                                    |   |
|   |             | ceilings                                     |                   |   |   |
| 305                                     | Third Floor | Green and cream walls,                       | All, All, NA      | Green and Cream is                      |   |
|   |             | white ceilings                               |                   | Poor, White is Fair                     |   |
| 306                                     | Third Floor | Cream walls                                  | All               | Fair to Poor                            |   |
| 307                                     | Third Floor | Cream walls and white                        | All, NA           | Cream is Intact,                        |   |
|   |             | ceilings                                     |                   | White is Fair                           |   |
| 308                                     | Third Floor | Cream walls and white                        | All, NA           | Cream is Intact,                        |   |
| 200                                     | 771 : 1 F1  | ceilings                                     | A 11 - 3 Y A      | White is Fair                           |   |
| 309                                     | Third Floor | Cream walls and white ceilings               | All, NA           | Fair to Poor                            |   |
| 310                                     | Third Floor | Cream walls and white ceilings               | All, NA           | Fair to Poor                            |   |
| 311                                     | Third Floor | Green and cream walls, cream ceilings        | All, All, NA      | Fair                                    |   |
| 312                                     | Third Floor | Cream walls and ceilings                     | All, NA           | Fair                                    |   |
| 312A                                    | Third Floor | Cream walls and ceilings                     | All, NA           | Fair                                    |   |
| 313                                     | Third Floor | Cream walls and white ceilings               | All, NA           | Intact                                  |   |
| 313A                                    | Third Floor | Cream walls and ceilings                     | All               | Intact                                  |   |
| 314                                     | Third Floor | Cream walls                                  | All               | Fair                                    | Painted surfaces<br>appear to be<br>layered |
| 314A                                    | Third Floor | Lt green walls and white ceilings            | All, NA           | Lt Green is Fair and<br>White is Intact | Painted surfaces<br>appear to be<br>layered |
| 315                                     | Third Floor | Cream walls and white ceilings               | All, NA           | Fair                                    |   |
| 315A                                    | Third Floor | Cream walls and ceilings                     | All, NA           | Intact to Fair                          |   |
| 316                                     | Third Floor | Cream walls and ceilings with purple molding | All, NA, All      | Fair                                    |   |
| SA-1                                    | Third Floor | No paint                                     |                   |   |   |
| SA-2                                    | Third Floor | No paint                                     |                   |   |   |
| SA-3                                    | Third Floor | Not accessible                               |                   |   |   |

| Room | Floor           | Paint Color And<br>Characteristics    | Location in<br>Room<br>(N,E,S,W) | Condition<br>Assessment<br>(I, F, P)                           | Comments                                    |
|------|-----------------|---------------------------------------|----------------------------------|--|---|
| WA-2 | Third Floor     | Not paint                             | (= 1,—,~, 1)                     | (-, - , - )  |   |
| SA-4 | Third Floor     | No paint                              |                                  |  |   |
| FA-2 | Third Floor     | Not accessible                        |                                  |  |   |
| 317  | Third Floor     | Cream walls                           | All                              | Fair   |   |
| 319  | Third Floor     | Blue walls                            | All                              | Intact   |   |
| S-8  | Third Floor     | Cream walls with black and red stairs | All, NA                          | Fair   |   |
| 9    | Second<br>Floor | Cream walls                           | All                              | Poor   | Painted surfaces<br>appear to be<br>layered |
| 9A   | Second<br>Floor | Cream walls                           | All                              | Poor   | Painted surfaces<br>appear to be<br>layered |
| 9B   | Second<br>Floor | Cream walls                           | All                              | Poor   | Painted surfaces<br>appear to be<br>layered |
| 10   | Second<br>Floor | Blue walls                            | All                              | Fair   |   |
| 10A  | Second<br>Floor | Blue walls                            | All                              | Fair   |   |
| 11   | Second<br>Floor | Lt green walls                        | All                              | Fair   |   |
| 11A  | Second<br>Floor | Lt green walls                        | All                              | Fair   |   |
| 11B  | Second<br>Floor | Lt green walls                        | All                              | Fair   |   |
| 12   | Second<br>Floor | Dk. Cream walls                       | All                              | Intact to Fair   |   |
| 12A  | Second<br>Floor | Dk. Cream walls and white ceilings    | All, NA                          | Intact   |   |
| 13   | Second<br>Floor | Dk. Creams and white ceilings         | All, NA                          | Fair to Poor   |   |
| 13A  | Second<br>Floor | Dk. Creams and white ceilings         | All, NA                          | Fair to Poor   |   |
| 14   | Second<br>Floor | Cream walls and white ceilings        | All, NA                          | Intact   |   |
| 14A  | Second<br>Floor | Cream walls and white ceilings        | All, NA                          | Intact   |   |
| 15   | Second<br>Floor | Blue walls and white ceilings         | All, NA                          | Blue walls are Intact<br>to Fair, White<br>ceilings are Intact |   |
| 15A  | Second<br>Floor | Blue walls and white ceilings         | All, NA                          | Blue walls are Intact<br>to Fair, White<br>ceilings are Intact |   |

| Room | Floor           | Paint Color And<br>Characteristics                                   | Location in<br>Room<br>(N,E,S,W) | Condition<br>Assessment<br>(I, F, P)                           | Comments |
|------|-----------------|--|----------------------------------|--|----------|
| 16   | Second<br>Floor | Blue walls and white ceilings  | All, NA                          | Blue walls are Intact<br>to Fair, White<br>ceilings are Intact |          |
| 16A  | Second<br>Floor | Blue walls and white ceilings  | All, NA                          | Blue walls are Intact<br>to Fair, White<br>ceilings are Intact |          |
| 17   | Second<br>Floor | Dk. Cream walls and white ceilings                                   | All, NA                          | Intact to Fair   |          |
| 17A  | Second<br>Floor | Dk. Cream walls and white ceilings                                   | All, NA                          | Intact to Fair   |          |
| 18   | Second<br>Floor | Lt green walls and white ceilings                                    | All, NA                          | Intact to Fair   |          |
| 18A  | Second<br>Floor | Lt green walls and white ceilings                                    | All, NA                          | Intact to Fair   |          |
| 19   | Second<br>Floor | Cream walls and white ceilings                                       | All, NA                          | Cream walls are<br>Intact and the<br>Ceilings are Fair         |          |
| 20   | Second<br>Floor | Lt yellow and white ceilings   | All, NA                          | Intact   |          |
| 20A  | Second<br>Floor | White walls  | All                              | Fair   |          |
| 21   | Second<br>Floor | Lt yellow and white ceilings   | All, NA                          | Intact   |          |
| 21A  | Second<br>Floor | Blue walls   | All                              | Intact   |          |
| SS-1 | Second<br>Floor | Blue walls and white ceilings  | All, NA                          | Blue walls are Fair to<br>Poor and Ceilings are<br>Fair        |          |
| SS-3 | Second<br>Floor | Cream walls and white ceilings                                       | All, NA                          | Walls are Fair to Poor and Ceilings are Fair                   |          |
| SS-4 | Second<br>Floor | Cream and blue walls,<br>white ceilings and multi-<br>colored floors | All, NA, NA                      | Walls and Ceilings<br>are Fair and the<br>Floors are Intact    |          |
| SS-5 | Second<br>Floor | Cream walls and white ceilings                                       | All, NA                          | Fair   |          |
| 201  | Second<br>Floor | Cream walls and ceilings   | All, NA                          | Intact to Fair   |          |
| 201A | Second<br>Floor | Cream walls and ceilings   | All, NA                          | Intact to Fair   |          |
| 202  | Second<br>Floor | Cream walls and ceilings   | All, NA                          | Intact to Fair   |          |
| 203  | Second<br>Floor | Cream walls and ceilings   | All, NA                          | Intact to Fair   |          |

| Room | Floor           | Paint Color And<br>Characteristics                                    | Location in<br>Room<br>(N,E,S,W) | Condition<br>Assessment<br>(I, F, P)    | Comments |
|------|-----------------|---|----------------------------------|---|----------|
| 204  | Second<br>Floor | Cream walls and ceilings  | All, NA                          | Intact to Fair                          |          |
| 205  | Second<br>Floor | Cream walls and white ceilings  | All, NA                          | Intact to Fair                          |          |
| 206  | Second<br>Floor | Cream walls and ceilings  | All, NA                          | Intact to Fair                          |          |
| 207  | Second<br>Floor | Cream walls and ceilings  | All, NA                          | Intact to Fair                          |          |
| 208  | Second<br>Floor | Cream walls and ceilings  | All, NA                          | Intact                                  |          |
| 209  | Second<br>Floor | Cream walls and ceilings  | All, NA                          | Fair                                    |          |
| 209A | Second<br>Floor | Cream walls and ceilings  | All, NA                          | Fair                                    |          |
| 210  | Second<br>Floor | Cream walls   | All                              | Fair                                    |          |
| 211  | Second<br>Floor | Blue walls  | All                              | Fair                                    |          |
| 212  | Second<br>Floor | Cream and black walls and white ceilings                              | All, NA                          | Intact                                  |          |
| 212A | Second<br>Floor | Cream and black walls and white ceilings                              | All, NA                          | Intact                                  |          |
| 213  | Second<br>Floor | Blue walls and white ceilings   | All, NA                          | Intact                                  |          |
| 213A | Second<br>Floor | Blue walls and white ceilings   | All, NA                          | Intact                                  |          |
| 214  | Second<br>Floor | Cream walls and ceilings,<br>beige walls and red and<br>orange floors | All, NA                          | Walls are Fair and Floors are Intact    |          |
| 215  | Second<br>Floor | Cream walls and ceilings  | All, NA                          | Fair to Poor                            |          |
| 215A | Second<br>Floor | Cream walls and ceilings  | All, NA                          | Fair to Poor                            |          |
| 216  | Second<br>Floor | Cream walls and ceilings  | All, NA                          | Fair to Poor                            |          |
| 217  | Second<br>Floor | Cream walls and white ceilings  | All                              | Fair to Poor                            |          |
| 217A | Second<br>Floor | Black and gray walls  | All                              | Fair                                    |          |
| 218  | Second<br>Floor | Cream walls   | All                              | Poor                                    |          |
| S-8  | Second<br>Floor | Cream walls and ceilings,<br>beige walls and red and<br>orange floors | All, NA                          | Walls are Fair and<br>Floors are Intact |          |

| Room | Floor           | Paint Color And<br>Characteristics                                    | Location in<br>Room<br>(N,E,S,W) | Condition<br>Assessment<br>(I, F, P)                   | Comments |
|------|-----------------|---|----------------------------------|--|----------|
| S-4  | Second<br>Floor | Cream walls and ceilings,<br>beige walls and red and<br>orange floors | All, NA                          | Walls are Fair and<br>Floors are Intact                |          |
| 001  | First Floor     | Pink walls  | All                              | Intact   |          |
| 001A | First Floor     | Cream walls   | All                              | Fair   |          |
| 002  | First Floor     | Yellow walls and white trim   | All                              | Intact   |          |
| 003  | First Floor     | White walls   | All                              | Intact   |          |
| 003A | First Floor     | Blue walls  | All                              | Intact   |          |
| 004  | First Floor     | Lt green walls and white ceilings                                     | All, NA                          | Intact   |          |
| 004A | First Floor     | Lt green walls and white ceilings                                     | All, NA                          | Intact   |          |
| 005  | First Floor     | Cream walls   | All                              | Intact   |          |
| 005A | First Floor     | Cream walls   | All                              | Intact   |          |
| 006  | First Floor     | Cream walls   | All                              | Intact   |          |
| 006A | First Floor     | Cream walls   | All                              | Intact   |          |
| 007  | First Floor     | Cream walls   | All                              | Intact   |          |
| 007A | First Floor     | Blue walls  | All                              | Intact   |          |
| 008  | First Floor     | Cream walls and ceilings  | All                              | Fair   |          |
| 008A | First Floor     | Cream walls and ceilings  | All                              | Fair   |          |
| 009  | First Floor     | Cream walls   | All                              | Fair   |          |
| 009A | First Floor     | Blue walls  | All                              | Fair   |          |
| 010  | First Floor     | Blue walls and white ceilings   | All, NA                          | Intact   |          |
| 011  | First Floor     | Blue walls  | All                              | Intact   |          |
| 012  | First Floor     | Dk cream walls  | All                              | Intact   |          |
| 013  | First Floor     | Pink walls  | All                              | Intact   |          |
| 014  | First Floor     | Pink walls  | All                              | Intact   |          |
| 015  | First Floor     | Blue walls  | All                              | Intact   |          |
| 016  | First Floor     | White and black walls   | All                              | Fair to Poor   |          |
| 017  | First Floor     | Blue walls and white ceilings   | All, NA                          | Intact   |          |
| 018  | First Floor     | Beige walls   | All                              | Intact   |          |
| 019  | First Floor     | Multiple colored walls  | All                              | Intact   |          |
| 020  | First Floor     | Pink walls  | All                              | Intact   |          |
| 021  | First Floor     | Lt yellow and white ceilings  | All, NA                          | Walls are Intact to<br>Fair and Ceilings are<br>Intact |          |
| 022  | First Floor     | Blue walls and white ceilings   | All, NA                          | Intact to Fair   |          |
| 023  | First Floor     | Gray walls and white ceilings   | All, NA                          | Walls were Intact and<br>Ceilings are Fair             |          |
| 024  | First Floor     | Cream walls   | All                              | Intact   |          |

| Room | Floor       | Paint Color And<br>Characteristics       | Location in<br>Room<br>(N,E,S,W) | Condition<br>Assessment<br>(I, F, P)                 | Comments                                    |
|------|-------------|--|----------------------------------|--|---|
| 025  | First Floor | Pink walls                               | All                              | Intact   |   |
| 026  | First Floor | Lt blue walls                            | All                              | Intact   |   |
| 027  | First Floor | Lt green walls                           | All                              | Intact   |   |
| 027A | First Floor | Lt green walls                           | All                              | Intact   |   |
| 027B | First Floor | Lt green walls                           | All                              | Intact   |   |
| 028  | First Floor | Cream walls                              | All                              | Intact to Fair                                       |   |
| 029  | First Floor | Cream walls                              | All                              | Intact to Fair                                       |   |
| 030  | First Floor | Cream walls                              | All                              | Fair   |   |
| 031  | First Floor | Cream walls                              | All                              | Fair   |   |
| 103  | First Floor | Cream walls and white ceilings           | All, NA                          | Walls are Intact to<br>Fair and Ceilings are<br>Fair |   |
| 103A | First Floor | Lt green walls and white ceilings        | All, NA                          | Intact   |   |
| 103B | First Floor | Lt green walls and white ceilings        | All, NA                          | Intact   |   |
| 104  | First Floor | Lt green walls and white ceilings        | All, NA                          | Intact   |   |
| 105  | First Floor | Cream walls and white ceilings           | All                              | Fair to Poor   |   |
| 106  | First Floor | Cream walls                              | All                              | Fair   |   |
| 107  | First Floor | Cream walls and white ceilings           | All, NA                          | Fair   |   |
| 107A | First Floor | Cream walls and white ceilings           | All, NA                          | Fair   |   |
| 108  | First Floor | Cream walls and white ceilings           | All, NA                          | Walls are Fair and<br>Ceilings are Intact            |   |
| 109  | First Floor | Black walls and white ceilings           | All, NA                          | Walls are Intact and<br>Ceilings are Fair            |   |
| 110  | First Floor | Cream walls                              | All                              | Intact   |   |
| 111  | First Floor | Blue walls and ceilings                  | All                              | Intact   |   |
| 112  | First Floor | Cream walls                              | All                              | Intact   |   |
| 112A | First Floor | Cream walls                              | All                              | Intact   |   |
| 114  | First Floor | Cream walls and white ceilings           | All                              | Fair   |   |
| 115  | First Floor | Cream walls and white ceilings           | All                              | Fair   |   |
| 116  | First Floor | Cream walls and ceilings and grey floors | All                              | Fair to Poor   |   |
| 117  | First Floor | Cream walls and gray floors              | All                              | Walls are Fair and<br>Floors are Intact              | Painted surfaces<br>appear to be<br>layered |
| 118  | First Floor | Cream walls and white ceilings           | All, NA                          | Fair   |   |

| Room  | Floor           | Paint Color And<br>Characteristics | Location in<br>Room<br>(N,E,S,W) | Condition<br>Assessment<br>(I, F, P)                   | Comments |
|-------|-----------------|------------------------------------|----------------------------------|--|----------|
| 119   | First Floor     | Cream walls and white ceilings     | All, NA                          | Intact to Fair   |          |
| 120   | First Floor     | Cream walls and white ceilings     | All, NA                          | Intact to Fair   |          |
| 120A  | First Floor     | Cream walls and white ceilings     | All, NA                          | Fair   |          |
| 121   | First Floor     | Cream walls and white ceilings     | All, NA                          | Intact to Fair   |          |
| 122   | First Floor     | Cream walls and white ceilings     | All, NA                          | Intact to Fair   |          |
| 123   | First Floor     | Cream walls                        | All                              | Intact   |          |
| 124   | First Floor     | Cream walls                        | All                              | Intact   |          |
| 125   | First Floor     | Cream walls                        | All                              | Intact   |          |
| 126   | First Floor     | Cream walls                        | All                              | Intact   |          |
| 127   | First Floor     | Cream walls                        | All                              | Fair   |          |
| 128   | First Floor     | Blue walls                         | All                              | Intact   |          |
| 129   | First Floor     | Cream walls and white ceilings     | All, NA                          | Intact to Fair   |          |
| 130   | First Floor     | Black walls and white ceilings     | All, NA                          | Fair   |          |
| 131   | First Floor     | Cream walls and white ceilings     | All, NA                          | Fair to Poor   |          |
| 132   | First Floor     | Black walls and white ceilings     | All, NA                          | Poor   |          |
| 133   | First Floor     | Black walls and white ceilings     | All, NA                          | Poor   |          |
| WA-1  | First Floor     | No paint                           |                                  |  |          |
| SG-1  | Ground<br>Floor | Blue walls and white ceilings      | All, NA                          | Walls are Intact to<br>Fair and Ceilings are<br>Intact |          |
| SG-1A | Ground<br>Floor | Blue walls and white ceilings      | All, NA                          | Walls are Intact to<br>Fair and Ceilings are<br>Intact |          |
| SG-2  | Ground<br>Floor | Blue, gray and white walls         | All                              | Fair   |          |
| SG-3  | Ground<br>Floor | Blue, gray and white walls         | All                              | Fair   |          |
| SG-4  | Ground<br>Floor | Blue and gray walls                | All                              | Fair to Poor   |          |
| SG-5  | Ground<br>Floor | Green walls                        | All                              | Poor   |          |
| SG-5A | Ground<br>Floor | Not accessible                     |                                  |  |          |

| Room       | Floor           | Paint Color And<br>Characteristics | Location in<br>Room<br>(N,E,S,W) | Condition<br>Assessment<br>(I, F, P) | Comments |
|------------|-----------------|------------------------------------|----------------------------------|--------------------------------------|----------|
| SG-6       | Ground<br>Floor | No paint                           |                                  |                                      |          |
| SG-7       | Ground<br>Floor | No paint                           |                                  |                                      |          |
| SG-8       | Ground<br>Floor | Green and yellow walls             | All                              | Poor                                 |          |
| SG-8A      | Ground<br>Floor | Green and yellow walls             | All                              | Poor                                 |          |
| SG-8B      | Ground<br>Floor | Green and yellow walls             | All                              | Poor                                 |          |
| SG-9       | Ground<br>Floor | No paint                           |                                  |                                      |          |
| SG-10      | Ground<br>Floor | Blue and gray walls                | All                              | Fair to Poor                         |          |
| SG-11      | Ground<br>Floor | Cream walls                        | All                              | Poor                                 |          |
| SG-12      | Ground<br>Floor | Blue walls and white ceilings      | All, NA                          | Fair to Poor                         |          |
| SG-13      | Ground<br>Floor | Not accessible                     |                                  |                                      |          |
| SG-14      | Ground<br>Floor | No paint                           |                                  |                                      |          |
| SG-15      | Ground<br>Floor | No paint                           |                                  |                                      |          |
| SG-16      | Ground<br>Floor | Not accessible                     |                                  |                                      |          |
| SG-<br>16A | Ground<br>Floor | Not accessible                     |                                  |                                      |          |
| SG-<br>16B | Ground<br>Floor | Not accessible                     |                                  |                                      |          |
| SG-<br>16C | Ground<br>Floor | Not accessible                     |                                  |                                      |          |
| SG-17      | Ground<br>Floor | Green and blue walls               | All                              | Poor                                 |          |
| SG-<br>17A | Ground<br>Floor | No paint                           |                                  |                                      |          |
| SG-<br>17B | Ground<br>Floor | No paint                           |                                  |                                      |          |
| B-2        | Ground<br>Floor | No paint                           |                                  |                                      |          |
| G-1        | Ground<br>Floor | Cream walls                        | All                              | Intact                               |          |
| G-4        | Ground<br>Floor | Cream walls                        | All                              | Intact                               |          |

| Room  | Floor           | Paint Color And<br>Characteristics | Location in<br>Room<br>(N,E,S,W) | Condition<br>Assessment<br>(I, F, P) | Comments                                    |
|-------|-----------------|------------------------------------|----------------------------------|--------------------------------------|---|
| WG-1  | Ground<br>Floor | White walls                        | All                              | Poor                                 |   |
| WG-2  | Ground<br>Floor | White walls                        | All                              | Poor                                 |   |
| WG-3  | Ground<br>Floor | White walls                        | All                              | Poor                                 |   |
| WG-4  | Ground<br>Floor | White walls                        | All                              | Poor                                 |   |
| WG-5  | Ground<br>Floor | White walls                        | All                              | Poor                                 |   |
| WG-6  | Ground<br>Floor | No paint                           |                                  |                                      |   |
| WG-6A | Ground<br>Floor | Multiple colored walls             | All                              | Fair                                 |   |
| WG-7  | Ground<br>Floor | White walls                        | All                              | Fair                                 |   |
| WG-8  | Ground<br>Floor | White walls                        | All                              | Fair                                 |   |
| WG-9  | Ground<br>Floor | White walls                        | All                              | Fair                                 |   |
| WG-10 | Ground<br>Floor | White walls                        | All                              | Fair                                 |   |
| WG-11 | Ground<br>Floor | Cream walls and ceilings           | All                              | Intact to Fair                       | Painted surfaces<br>appear to be<br>layered |
| WG-12 | Ground<br>Floor | Multiple colored walls             | All                              | Intact                               |   |
| WG-13 | Ground<br>Floor | Cream walls                        | All                              | Poor                                 |   |
| WG-14 | Ground<br>Floor | No paint                           |                                  |                                      |   |
| WG-15 | Ground<br>Floor | No paint                           |                                  |                                      |   |
| WG-16 | Ground<br>Floor | White ceilings                     | NA                               | Intact                               |   |
| WG-17 | Ground<br>Floor | White ceilings                     | NA                               | Poor                                 |   |
| WG-18 | Ground<br>Floor | White ceilings                     | NA                               | Intact                               |   |
| WG-19 | Ground<br>Floor | White ceilings                     | NA                               | Poor                                 |   |
| WG-20 | Ground<br>Floor | White ceilings                     | NA                               | Poor                                 |   |
| WG-21 | Ground<br>Floor | White ceilings                     | NA                               | Poor                                 |   |

| WG-22   Ground   White ceilings   NA   Poor  | Room  | Floor     | Paint Color And<br>Characteristics | Location in<br>Room<br>(N,E,S,W) | Condition<br>Assessment<br>(I, F, P) | Comments |
|--|-------|-----------|------------------------------------|----------------------------------|--------------------------------------|----------|
| Floor   WG-24   Ground   Floor   Fe-2   Ground   Floor   Flo |       | Ground    |                                    |                                  |                                      |          |
| Floor   WG-25   Ground   Floor   Floor   Ground   Floor   Fl | WG-23 |           | No paint                           |                                  |                                      |          |
| Floor   Blue walls   All   Poor   P | WG-24 |           | Cream ceilings                     | NA                               | Intact                               |          |
| Floor   Ground   Cream walls and white   All, NA   Fair to Poor  | WG-25 |           | No paint                           |                                  |                                      |          |
| Floor   Cream walls   All   Fair   | WG-26 |           | Blue walls                         | All                              | Poor                                 |          |
| Floor   WG-29   Ground   Yellow walls   S   Fair   Floor   | WG-27 |           |                                    | All, NA                          | Fair to Poor                         |          |
| Floor   WG-30   Ground   Cream walls   S   Fair  | WG-28 |           | Cream walls                        | All                              | Fair                                 |          |
| Floor   Ground   Floor   FE-1   Ground   Floor   FE-2   Ground   Floor   FE-2   Ground   Floor   FIOOR   FIO | WG-29 |           | Yellow walls                       | S                                | Fair                                 |          |
| Floor FE-1 Ground Floor FE-2 Ground Not accessible Floor S-2 Ground Floor S-6 Ground Floor S-7 Ground Floor S-7 Ground Floor S-8-2 Ground Floor S-9 Ground Floor S-9 Ground Floor S-1 Ground Cream walls All Intact Floor S-1 Ground Cream walls All Fair S-1 Ground Cream walls All Fair S-2 Ground Cream walls All Intact Floor S-1 Ground Cream walls All Fair S-1 Gymnasium Cream walls All Fair S-1 G-2 Gymnasium Cream walls All Fair S-2 Gymnasium Cream walls All Fair to Poor S-2 Gymnasium Cream walls All Fair to Poor S-3 Gymnasium Cream walls All Fair   | WG-30 |           | Cream walls                        | S                                | Fair                                 |          |
| Floor FE-2 Ground Floor S-2 Ground Cream walls All Fair S-6 Ground Floor S-7 Ground Cream walls All Fair Floor SS-2 Ground Cream walls All Fair Floor SS-7 Ground Cream walls All Fair Floor SS-2 Ground Cream walls and white Floor SS-2 Ground Cream walls All Intact to Fair G-1A Gymnasium Cream walls All Fair G-1B Gymnasium Cream walls All Fair G-1C Gymnasium Cream walls All Intact G-2 Gymnasium Cream walls All Fair to Poor G-2A Gymnasium Cream walls All Fair to Poor G-2B Gymnasium Cream walls All Fair to Poor G-3 Gymnasium Cream walls All Fair to Poor  | WG-31 |           | Gray and white walls               | All                              | Intact                               |          |
| Floor S-2 Ground Cream walls All Fair S-6 Ground Floor S-7 Ground Floor S-7 Ground Floor SS-2 Ground Cream walls All Fair Floor SS-2 Ground Floor SS-2 Ground Cream walls and white ceilings B-1 Gymnasium Cream walls All Intact to Fair G-1A Gymnasium Cream walls All Fair G-1B Gymnasium Cream walls All Fair G-1C Gymnasium Cream walls All Intact G-2 Gymnasium Cream walls All Fair to Poor G-2A Gymnasium Cream walls All Fair to Poor G-2B Gymnasium Cream walls All Fair to Poor G-3 Gymnasium Cream walls All Fair to Poor G-3A Gymnasium Cream walls All Fair to Poor G-3B Gymnasium Cream walls All Fair to Poor G-3A Gymnasium Cream walls All Fair to Poor G-3B Gymnasium Cream walls All Fair to Poor G-3A Gymnasium Cream walls All Fair to Poor G-3B Gymnasium Cream walls All Fair to Poor  | FE-1  |           | Not accessible                     |                                  |                                      |          |
| Floor  S-6 Ground Multiple colored walls All Intact Floor  S-7 Ground Cream walls All Fair Floor  SS-2 Ground Cream walls and white Floor ceilings  B-1 Gymnasium Cream walls All Intact to Fair G-1A Gymnasium Cream walls All Fair G-1B Gymnasium Cream walls All Fair G-1C Gymnasium Cream walls All Intact G-2 Gymnasium Cream walls All Fair to Poor G-2A Gymnasium Cream walls All Fair to Poor G-3 Gymnasium Cream walls All Fair to Poor G-3 Gymnasium Cream walls All Fair to Poor G-3A Gymnasium Cream walls All Fair G-3B Gymnasium Cream walls All Fair to Poor G-3A Gymnasium Cream walls All Fair to Poor G-3B Gymnasium Cream walls All Fair to Poor G-3B Gymnasium Cream walls All Fair to Poor G-3B Gymnasium Cream walls All Fair to Poor  | FE-2  |           | Not accessible                     |                                  |                                      |          |
| Floor S-7 Ground Cream walls All Fair  SS-2 Ground Cream walls and white Floor B-1 Gymnasium Cream walls All Intact to Fair G-1A Gymnasium Cream walls All Fair G-1B Gymnasium Cream walls All Fair G-1C Gymnasium Cream walls All Intact G-2 Gymnasium Cream walls All Fair to Poor G-2A Gymnasium Cream walls All Fair to Poor G-2B Gymnasium Cream walls All Fair to Poor G-3 Gymnasium Cream walls All Fair to Poor G-3A Gymnasium Cream walls All Fair to Poor G-3B Gymnasium Cream walls All Fair to Poor G-3B Gymnasium Cream walls All Fair to Poor G-3B Gymnasium Cream walls All Fair  | S-2   |           | Cream walls                        | All                              | Fair                                 |          |
| Floor  SS-2 Ground Cream walls and white Floor ceilings  B-1 Gymnasium Cream walls All Intact to Fair  G-1A Gymnasium Cream walls All Fair  G-1B Gymnasium Cream walls All Fair  G-1C Gymnasium Cream walls All Intact  G-2 Gymnasium Cream walls All Fair to Poor  G-2A Gymnasium Cream walls All Fair to Poor  G-2B Gymnasium Cream walls All Fair to Poor  G-3 Gymnasium Cream walls All Fair to Poor  G-3 Gymnasium Cream walls All Fair to Poor  G-3A Gymnasium Cream walls All Fair to Poor  G-3B Gymnasium Cream walls All Fair  G-3B Gymnasium Cream walls All Fair  | S-6   |           | Multiple colored walls             | All                              | Intact                               |          |
| Floor ceilings  B-1 Gymnasium Cream walls  G-1A Gymnasium Cream walls  G-1B Gymnasium Cream walls  G-1C Gymnasium Cream walls  G-2 Gymnasium Cream walls  G-2A Gymnasium Cream walls  G-2B Gymnasium Cream walls  G-3 Gymnasium Cream walls  All Fair  G-3B Gymnasium Cream walls  All Fair   | S-7   |           | Cream walls                        | All                              | Fair                                 |          |
| G-1AGymnasiumCream wallsAllFairG-1BGymnasiumCream wallsAllFairG-1CGymnasiumCream wallsAllIntactG-2GymnasiumCream wallsAllFair to PoorG-2AGymnasiumCream wallsAllFair to PoorG-2BGymnasiumCream wallsAllFair to PoorG-3GymnasiumCream wallsAllPoorG-3AGymnasiumCream wallsAllFairG-3BGymnasiumCream wallsAllFair  | SS-2  |           |                                    | All, NA                          | Fair                                 |          |
| G-1B Gymnasium Cream walls All Fair G-1C Gymnasium Cream walls All Intact G-2 Gymnasium Cream walls All Fair to Poor G-2A Gymnasium Cream walls All Fair to Poor G-2B Gymnasium Cream walls All Fair to Poor G-3 Gymnasium Cream walls All Fair to Poor G-3A Gymnasium Cream walls All Poor G-3B Gymnasium Cream walls All Fair G-3B Gymnasium Cream walls All Fair  |       | Gymnasium | Cream walls                        | All                              | Intact to Fair                       |          |
| G-1CGymnasiumCream wallsAllIntactG-2GymnasiumCream wallsAllFair to PoorG-2AGymnasiumCream wallsAllFair to PoorG-2BGymnasiumCream wallsAllFair to PoorG-3GymnasiumCream wallsAllPoorG-3AGymnasiumCream wallsAllFairG-3BGymnasiumCream wallsAllFair  |       | Gymnasium |                                    |                                  |                                      |          |
| G-2GymnasiumCream wallsAllFair to PoorG-2AGymnasiumCream wallsAllFair to PoorG-2BGymnasiumCream wallsAllFair to PoorG-3GymnasiumCream wallsAllPoorG-3AGymnasiumCream wallsAllFairG-3BGymnasiumCream wallsAllFair   |       | •         |                                    |                                  |                                      |          |
| G-2AGymnasiumCream wallsAllFair to PoorG-2BGymnasiumCream wallsAllFair to PoorG-3GymnasiumCream wallsAllPoorG-3AGymnasiumCream wallsAllFairG-3BGymnasiumCream wallsAllFair   |       |           |                                    |                                  |                                      |          |
| G-2BGymnasiumCream wallsAllFair to PoorG-3GymnasiumCream wallsAllPoorG-3AGymnasiumCream wallsAllFairG-3BGymnasiumCream wallsAllFair  |       | -         |                                    |                                  |                                      |          |
| G-3GymnasiumCream wallsAllPoorG-3AGymnasiumCream wallsAllFairG-3BGymnasiumCream wallsAllFair   |       | •         |                                    |                                  |                                      |          |
| G-3A Gymnasium Cream walls All Fair G-3B Gymnasium Cream walls All Fair  |       | _ ·       |                                    |                                  |                                      |          |
| G-3B Gymnasium Cream walls All Fair  |       | •         |                                    |                                  |                                      |          |
|  |       | _ ·       |                                    |                                  |                                      |          |
| U-4   Cynniasium   Cleam wans   An   Intact to Fair  |       |           |                                    |                                  |                                      |          |
| G-4A Gymnasium Cream walls All Intact to Fair  |       | •         |                                    |                                  |                                      |          |

|       |           |                              | Location in | Condition                                 |   |
|-------|-----------|------------------------------|-------------|---|---|
|       |           | Paint Color And              | Room        | Assessment                                |   |
| Room  | Floor     | Characteristics              | (N,E,S,W)   | $(\mathbf{I}, \mathbf{F}, \mathbf{P})$    | Comments                                    |
| G-5   | Gymnasium | White walls                  | All         | Fair                                      |   |
| G-5A  | Gymnasium | White walls                  | All         | Fair                                      |   |
| G-5B  | Gymnasium | Cream walls                  | All         | Fair                                      |   |
| G-6   | Gymnasium | Cream walls and ceilings     | All, NA     | Fair                                      |   |
| G-6A  | Gymnasium | Cream walls and ceilings     | All, NA     | Fair                                      |   |
| G-7   | Gymnasium | White walls                  | All         | Poor                                      |   |
| G-7A  | Gymnasium | White walls                  | All         | Fair                                      |   |
| G-8   | Gymnasium | White walls                  | All         | Poor                                      |   |
| G-9   | Gymnasium | Red walls and white ceilings | All, NA     | Walls are Intact and<br>Ceilings are Fair |   |
| G-10  | Gymnasium | Red walls and white ceilings | All, NA     | Fair                                      |   |
| G-10A | Gymnasium | Red walls and white ceilings | All, NA     | Fair to Poor                              |   |
| G-11  | Gymnasium | Red walls and white ceilings | All, NA     | Intact                                    |   |
| SC-7  | Gymnasium | Cream walls                  | All         | Fair                                      | Painted surfaces<br>appear to be<br>layered |
| B-1   | Basement  | Gray and cream walls         | All         | Poor                                      | Painted surfaces<br>appear to be<br>layered |
| B-1A  | Basement  | Gray and cream walls         | All         | Poor                                      | Painted surfaces<br>appear to be<br>layered |
| B-3   | Basement  | Gray and cream walls         | All         | Poor                                      | Painted surfaces<br>appear to be<br>layered |
| B-4   | Basement  | Cream walls                  | All         | Poor                                      | Painted surfaces<br>appear to be<br>layered |
| B-4A  | Basement  | Cream walls                  | All         | Fair to Poor                              | Painted surfaces<br>appear to be<br>layered |
| B-5   | Basement  | Cream walls                  | All         | Fair                                      | Painted surfaces<br>appear to be<br>layered |
| B-5A  | Basement  | Cream and gray walls         | All         | Fair                                      | Painted surfaces<br>appear to be<br>layered |
| B-5B  | Basement  | Cream walls                  | All         | Fair to Poor                              | Painted surfaces<br>appear to be<br>layered |

| Room  | Floor    | Paint Color And<br>Characteristics | Location in<br>Room<br>(N,E,S,W) | Condition<br>Assessment<br>(I, F, P)                   | Comments                                    |
|-------|----------|------------------------------------|----------------------------------|--|---|
| B-6   | Basement | Cream and gray walls               | All                              | Fair to Poor   | Painted surfaces<br>appear to be<br>layered |
| B-6A  | Basement | Cream and gray walls               | All                              | Fair to Poor   | Painted surfaces<br>appear to be<br>layered |
| B-6B  | Basement | Cream and gray walls               | All                              | Fair to Poor   | Painted surfaces<br>appear to be<br>layered |
| B-7   | Basement | Multiple colored walls             | All                              | Poor   | Painted surfaces<br>appear to be<br>layered |
| B-8   | Basement | Cream walls                        | All                              | Fair   | Painted surfaces<br>appear to be<br>layered |
| B-8A  | Basement | Cream walls                        | All                              | Fair   | Painted surfaces<br>appear to be<br>layered |
| B-8B  | Basement | Cream walls                        | All                              | Fair   | Painted surfaces<br>appear to be<br>layered |
| B-8C  | Basement | Cream walls                        | All                              | Fair   | Painted surfaces<br>appear to be<br>layered |
| B-9   | Basement | Cream walls                        | All                              | Fair   | Painted surfaces<br>appear to be<br>layered |
| B-10  | Basement | Cream walls and white ceilings     | All, NA                          | Fair   | Painted surfaces<br>appear to be<br>layered |
| B-11  | Basement | No paint                           |                                  |  |   |
| B-12  | Basement | Blue walls and white ceilings      | All, NA                          | Walls are Fair and<br>Ceilings are Intact              |   |
| B-12A | Basement | White ceilings                     | NA                               | Intact   |   |
| B-13  | Basement | Blue walls                         | All                              | Intact to Fair   |   |
| B-13A | Basement | White ceilings                     | NA                               | Intact to Fair   |   |
| B-13B | Basement | Blue walls                         | All                              | Intact   |   |
| B-14  | Basement | Blue walls and white ceilings      | All, NA                          | Walls are Intact to<br>Fair and Ceilings are<br>Intact |   |
| B-14A | Basement | Blue walls                         | All                              | Intact   |   |
| B-14B | Basement | Cream walls                        | All                              | Intact   |   |
| B-14C | Basement | Cream walls                        | All                              | Intact   |   |
| B-15  | Basement | Cream walls and ceilings           | All, NA                          | Fair   |   |
| B-16  | Basement | No paint                           |                                  |  |   |

### **TABLE F-1B**

# LEAD-BASED PAINT VISUAL ASSESSMENT SWITZER COMPLEX BUILDING

| Room    | Floor    | Paint Color And<br>Characteristics | Location in<br>Room<br>(N,E,S,W) | Condition<br>Assessment<br>(I, F, P) | Comments |
|---------|----------|------------------------------------|----------------------------------|--------------------------------------|----------|
| B-17    | Basement | Cream walls                        | All                              | Fair to Poor                         |          |
| B-17A   | Basement | Cream walls                        | All                              | Fair to Poor                         |          |
| B-17B   | Basement | Cream walls                        | All                              | Fair to Poor                         |          |
| B-17C   | Basement | Cream walls                        | All                              | Fair to Poor                         |          |
| S-1     | Basement | No paint                           |                                  |                                      |          |
| Tunnels | Tunnel   | No paint                           |                                  |                                      |          |

#### **Notes:**

Dk Dark E East Lt Light

Lt Light
NA Not Applicable
N North

N North S South W West

TABLE F-2A
ASBESTOS-CONTAINING BUILDING MATERIALS VISUAL ASSESSMENT SWITZER ANNEX

|      |               |            |                       | <b>Condition Assessment</b> |                   |
|------|---------------|------------|-----------------------|-----------------------------|-------------------|
| Room | Floor         | Area       | Suspect Material Code | (S, D, G)                   | Comments          |
| A-1  | Attic         | 11100      | TSI                   | Unknown                     | Elbows            |
| A-2  | Attic         |            | TSI                   | Unknown                     | Elbows            |
| A-3  | Attic         |            | TSI                   | Unknown                     | Elbows            |
| 200  | Second Floor  | Classroom  | CT                    | G                           | 12x12 Floor tile  |
| 200  | Second 1 1001 | Classiooni | CBM                   | D                           | 12X12 1 1001 tile |
|      |               |            | FT                    | D                           |                   |
|      |               |            | WG                    | D                           |                   |
|      |               |            | DW                    | D                           |                   |
|      |               |            | JC                    | D                           |                   |
| 200A | Second Floor  | Bathroom   | CT                    | G                           | 12x12 Floor tile  |
|      |               |            | CBM                   | D                           |                   |
|      |               |            | FT                    | D                           |                   |
|      |               |            | DW                    | D                           |                   |
|      |               |            | JC                    | D                           |                   |
| 201  | Second Floor  | Classroom  | PL                    | G                           | 12x12 Floor tile  |
|      |               |            | PLSC                  | D                           |                   |
|      |               |            | CT                    | G                           |                   |
|      |               |            | CBM                   | D                           |                   |
|      |               |            | FT                    | D                           |                   |
|      |               |            | СНВ                   | G                           |                   |
|      |               |            | WG                    | D                           |                   |
|      |               |            | SV                    | G                           |                   |
| 201A | Second Floor  | Storage    | PL                    | G                           | 12x12 Floor tile  |
|      |               |            | PLSC                  | D                           |                   |
|      |               |            | CBM                   | G                           |                   |
|      |               |            | FT                    | G                           |                   |
| 201B | Second Floor  | Bathroom   | PL                    | G                           |                   |
|      |               |            | PLSC                  | D                           |                   |
|      |               |            | CBM                   | G                           |                   |
|      |               |            | LIN                   | G                           |                   |
| 201C | Second Floor  | Bathroom   | PL                    | G                           |                   |
|      |               |            | PLSC                  | D                           |                   |
|      |               |            | CBM                   | G                           |                   |
|      |               |            | LIN                   | G                           |                   |
| 201D | Second Floor  | Closet     | None                  |                             |                   |
| 202  | Second Floor  | Classroom  | PL                    | G                           |                   |
|      |               |            | PLSC                  | D                           |                   |
|      |               |            | CT                    | G                           |                   |
|      |               |            | CBM                   | D                           |                   |
|      |               |            | FT                    | D                           |                   |
|      |               |            | CHB                   | G                           |                   |
|      |               |            | WG                    | D                           |                   |
|      |               |            | SU                    | G                           |                   |

TABLE F-2A
ASBESTOS-CONTAINING BUILDING MATERIALS VISUAL ASSESSMENT SWITZER ANNEX

|         |               |           |                       | <b>Condition Assessment</b> |          |
|---------|---------------|-----------|-----------------------|-----------------------------|----------|
| Room    | Floor         | Area      | Suspect Material Code | (S, D, G)                   | Comments |
| 202A    | Second Floor  | Storage   | PL                    | G                           | Comments |
| 202A    | Second 1 1001 | Storage   | PLSC                  | D                           |          |
|         |               |           | CBM                   | G                           |          |
|         |               |           | FT                    | G                           |          |
| 202B    | Second Floor  | Bathroom  | PL                    | G                           |          |
| 2021    | Second Pioor  | Daumoom   | PLSC                  | D                           |          |
|         |               |           | CBM                   | G                           |          |
|         |               |           | LIN                   | G                           |          |
| 202C    | Second Floor  | Bathroom  | PL                    | G                           |          |
| 202C    | Second Floor  | Daumoom   | PLSC                  | D                           |          |
|         |               |           |                       | G                           |          |
|         |               |           | CBM<br>LIN            | G                           |          |
| 202D    | Cassad Elasa  | Classt    |                       |                             |          |
| 202D    | Second Floor  | Closet    | PL SC                 | G                           |          |
|         |               |           | PLSC                  | D                           |          |
|         |               |           | CT                    | G                           |          |
|         |               |           | CBM                   | G                           |          |
| 202     | C LEI         | CI        | FT                    | G                           |          |
| 203     | Second Floor  | Classroom | PL                    | G                           |          |
|         |               |           | PLSC                  | D                           |          |
|         |               |           | CT                    | G                           |          |
|         |               |           | CBM                   | D                           |          |
|         |               |           | FT                    | D                           |          |
|         |               |           | CHB                   | G                           |          |
|         |               |           | WG                    | D                           |          |
| 2021    | G 1.77        |           | SU                    | G                           |          |
| 203A    | Second Floor  | Storage   | PL                    | G                           |          |
|         |               |           | PLSC                  | D                           |          |
|         |               |           | CBM                   | G                           |          |
| 2020    | G 1.77        | D 1       | FT                    | G                           |          |
| 203B    | Second Floor  | Bathroom  | PL                    | G                           |          |
|         |               |           | PLSC                  | D                           |          |
|         |               |           | CBM                   | G                           |          |
| • • • • |               |           | LIN                   | G                           |          |
| 203C    | Second Floor  | Bathroom  | PL                    | G                           |          |
|         |               |           | PLSC                  | D                           |          |
|         |               |           | CBM                   | G                           |          |
|         |               | ~-        | LIN                   | G                           |          |
| 203D    | Second Floor  | Closet    | PL                    | G                           |          |
|         |               |           | PLSC                  | D                           |          |
|         |               |           | CT                    | G                           |          |
|         |               |           | CBM                   | G                           |          |
|         |               |           | FT                    | G                           |          |

TABLE F-2A
ASBESTOS-CONTAINING BUILDING MATERIALS VISUAL ASSESSMENT SWITZER ANNEX

|      |              |           |                       | <b>Condition Assessment</b> |                  |
|------|--------------|-----------|-----------------------|-----------------------------|------------------|
| Room | Floor        | Area      | Suspect Material Code |                             | Comments         |
| 204  | Second Floor | Classroom | PL                    | G                           | 12x12 Floor tile |
|      |              |           | PLSC                  | D                           |                  |
|      |              |           | CT                    | G                           |                  |
|      |              |           | CBM                   | D                           |                  |
|      |              |           | FT                    | D                           |                  |
|      |              |           | СНВ                   | G                           |                  |
|      |              |           | WG                    | D                           |                  |
|      |              |           | SU                    | G                           |                  |
| 204A | Second Floor | Storage   | PL                    | G                           | 12x12 Floor tile |
|      |              |           | PLSC                  | D                           |                  |
|      |              |           | CBM                   | G                           |                  |
|      |              |           | FT                    | G                           |                  |
| 204B | Second Floor | Bathroom  | PL                    | G                           |                  |
|      |              |           | PLSC                  | D                           |                  |
|      |              |           | CBM                   | G                           |                  |
|      |              |           | LIN                   | G                           |                  |
| 204C | Second Floor | Bathroom  | PL                    | G                           |                  |
|      |              |           | PLSC                  | D                           |                  |
|      |              |           | CBM                   | G                           |                  |
|      |              |           | LIN                   | G                           |                  |
| 204D | Second Floor | Closet    | PL                    | G                           |                  |
|      |              |           | PLSC                  | D                           |                  |
|      |              |           | CT                    | G                           |                  |
|      |              |           | CBM                   | G                           |                  |
|      |              |           | FT                    | G                           |                  |
| 205  | Second Floor | Classroom | PL                    | G                           | 12x12 Floor tile |
|      |              |           | PLSC                  | D                           |                  |
|      |              |           | CT                    | G                           |                  |
|      |              |           | CBM                   | D                           |                  |
|      |              |           | FT                    | D                           |                  |
|      |              |           | CHB                   | G                           |                  |
|      |              |           | WG                    | D                           |                  |
|      |              |           | SU                    | G                           |                  |
| 205A | Second Floor | Storage   | PL                    | G                           | 12x12 Floor tile |
|      |              |           | PLSC                  | D                           |                  |
|      |              |           | CBM                   | G                           |                  |
|      |              |           | FT                    | G                           |                  |
| 205B | Second Floor | Bathroom  | PL                    | G                           |                  |
|      |              |           | PLSC                  | D                           |                  |
|      |              |           | CBM                   | G                           |                  |
|      |              |           | LIN                   | G                           |                  |
| 205C | Second Floor | Bathroom  | PL                    | G                           |                  |
|      |              |           | PLSC                  | D                           |                  |
|      |              |           | CBM                   | G                           |                  |
|      |              |           | LIN                   | G                           |                  |

### ASBESTOS-CONTAINING BUILDING MATERIALS VISUAL ASSESSMENT

**TABLE F-2A** 

**SWITZER ANNEX** 

#### **Condition Assessment** Area **Suspect Material Code** Room Floor (S, D, G)Comments 205D Second Floor G Closet PL **PLSC** D CT2 G G **CBM** G FT 206 Second Floor Corridor None 207 Second Floor Office None 208 Second Floor Office None 209 Second Floor Bathroom None 210 Second Floor Closet None Second Floor Office 211 None 212 Second Floor Corridor None S-1 Second Floor Stairs None Second Floor Stairs None S-2 100 First Floor Classroom PL G **PLSC** D CTG **CBM** D FT D G **CHB** WG D SU G 100A First Floor Closet None 100B First Floor Bathroom None 101 First Floor Classroom PLG **PLSC** D CTG D **CBM** FT D **CHB** G WG D SU G 101A First Floor Closet None 101B First Floor Bathroom None 102 First Floor Classroom PL G 12x12 Floor tile **PLSC** D CT G **CBM** D FT D **CHB** G WG D G SU 102A G 12x12 Floor tile First Floor Storage PL**PLSC** D

CBM

FT

G

G

TABLE F-2A
ASBESTOS-CONTAINING BUILDING MATERIALS VISUAL ASSESSMENT SWITZER ANNEX

|      |                |           |                       | <b>Condition Assessment</b> |                  |
|------|----------------|-----------|-----------------------|-----------------------------|------------------|
| Room | Floor          | Area      | Suspect Material Code | (S, D, G)                   | Comments         |
| 102B | First Floor    | Bathroom  | PL                    | G (S, D, G)                 | Comments         |
| 102D | THSt Ploof     | Datinooni | PLSC                  | D                           |                  |
|      |                |           | CBM                   | G                           |                  |
|      |                |           | LIN                   | G                           |                  |
| 102C | First Floor    | Bathroom  | PL                    | G                           |                  |
| 102C | 1 1130 1 1001  | Datinoon  | PLSC                  | D                           |                  |
|      |                |           | CBM                   | G                           |                  |
|      |                |           | LIN                   | G                           |                  |
| 102D | First Floor    | Closet    | PL                    | G                           |                  |
| 1022 | 1 1150 1 10 01 | 010500    | PLSC                  | D                           |                  |
|      |                |           | CT                    | G                           |                  |
|      |                |           | CBM                   | G                           |                  |
|      |                |           | FT                    | G                           |                  |
| 103  | First Floor    | Classroom | PL                    | G                           |                  |
|      |                |           | PLSC                  | D                           |                  |
|      |                |           | CT                    | G                           |                  |
|      |                |           | CBM                   | D                           |                  |
|      |                |           | FT                    | D                           |                  |
|      |                |           | СНВ                   | G                           |                  |
|      |                |           | WG                    | D                           |                  |
|      |                |           | SU                    | G                           |                  |
| 103A | First Floor    | Storage   | PL                    | G                           |                  |
|      |                |           | PLSC                  | D                           |                  |
|      |                |           | CBM                   | G                           |                  |
|      |                |           | FT                    | G                           |                  |
| 103B | First Floor    | Bathroom  | PL                    | G                           |                  |
|      |                |           | PLSC                  | D                           |                  |
|      |                |           | CBM                   | G                           |                  |
|      |                |           | LIN                   | G                           |                  |
| 103C | First Floor    | Bathroom  | PL                    | G                           |                  |
|      |                |           | PLSC                  | D                           |                  |
|      |                |           | CBM                   | G                           |                  |
|      |                |           | LIN                   | G                           |                  |
| 103D | First Floor    | Closet    | PL                    | G                           |                  |
|      |                |           | PLSC                  | D                           |                  |
|      |                |           | CT                    | G                           |                  |
|      |                |           | CBM                   | G                           |                  |
|      |                |           | FT                    | G                           |                  |
| 104  | First Floor    | Classroom | PL                    | G                           | 12x12 Floor tile |
|      |                |           | PLSC                  | D                           |                  |
|      |                |           | CT                    | G                           |                  |
|      |                |           | CBM                   | D                           |                  |
|      |                |           | FT                    | D                           |                  |
|      |                |           | CHB                   | G                           |                  |
|      |                |           | WG                    | D                           |                  |
|      |                |           | SU                    | G                           |                  |

TABLE F-2A
ASBESTOS-CONTAINING BUILDING MATERIALS VISUAL ASSESSMENT SWITZER ANNEX

|       |               |             |                       | <b>Condition Assessment</b> |                  |
|-------|---------------|-------------|-----------------------|-----------------------------|------------------|
| Room  | Floor         | Area        | Suspect Material Code | (S, D, G)                   | Comments         |
| 104A  | First Floor   | Storage     | PL                    | G                           | 12x12 Floor tile |
| 104/1 | 1 1130 1 1001 | Storage     | PLSC                  | D                           | 12X12 1 1001 the |
|       |               |             | CBM                   | G                           |                  |
|       |               |             | FT                    | G                           |                  |
| 104B  | First Floor   | Bathroom    | PL                    | G                           |                  |
| 1040  | 1415014001    | Datinooni   | PLSC                  | D                           |                  |
|       |               |             | CBM                   | G                           |                  |
|       |               |             | LIN                   | G                           |                  |
| 104C  | First Floor   | Bathroom    | PL                    | G                           |                  |
| 1040  | 1415014001    | Datinooni   | PLSC                  | D                           |                  |
|       |               |             | CBM                   | G                           |                  |
|       |               |             | LIN                   | G                           |                  |
| 104D  | First Floor   | Closet      | PL                    | G                           |                  |
| 104D  | First Floor   | Closet      | PLSC                  | D                           |                  |
|       |               |             | CT                    | G                           |                  |
|       |               |             | CBM                   | G                           |                  |
|       |               |             | FT                    | G                           |                  |
| 105   | First Floor   | Classroom   | PL                    | G                           | 12x12 Floor tile |
| 103   | First Floor   | Ciassiooiii | PLSC                  | D                           | 12X12 F1001 tile |
|       |               |             | CT                    | G                           |                  |
|       |               |             | CBM                   | D                           |                  |
|       |               |             | FT                    | D                           |                  |
|       |               |             | CHB                   | G                           |                  |
|       |               |             | WG                    | D                           |                  |
|       |               |             | SU                    | G                           |                  |
| 105A  | First Floor   | Storage     | PL                    | G                           | 12x12 Floor tile |
| 103A  | First Floor   | Storage     | PLSC                  | D                           | 12X12 F1001 tile |
|       |               |             | CBM                   | G                           |                  |
|       |               |             | FT                    | G                           |                  |
| 105B  | First Floor   | Bathroom    | PL                    | G                           |                  |
| 1030  | 1 1130 1 1001 | Datinooni   | PLSC                  | D                           |                  |
|       |               |             | CBM                   | G                           |                  |
|       |               |             | LIN                   | G                           |                  |
| 105C  | First Floor   | Bathroom    | PL                    | G                           |                  |
| 1030  | 1 1150 1 1001 | Daniiooni   | PLSC                  | D                           |                  |
|       |               |             | CBM                   | G                           |                  |
|       |               |             | LIN                   | G                           |                  |
| 105D  | First Floor   | Closet      | PL                    | G                           |                  |
| 103D  | 1 115t 1 1001 | Closet      | PLSC                  | D                           |                  |
|       |               |             | CT                    | G                           |                  |
|       |               |             | CBM                   | G                           |                  |
|       |               |             | FT                    | G                           |                  |
|       | 1             |             | 1 1                   | U                           |                  |

TABLE F-2A
ASBESTOS-CONTAINING BUILDING MATERIALS VISUAL ASSESSMENT SWITZER ANNEX

|      |               |             |                       | <b>Condition Assessment</b> |                  |
|------|---------------|-------------|-----------------------|-----------------------------|------------------|
| Room | Floor         | Area        | Suspect Material Code | (S, D, G)                   | Comments         |
| 106  | First Floor   | Classroom   | PL                    | G                           | 12x12 Floor tile |
| 100  | 1 113t 1 1001 | Classicolli | PLSC                  | D                           | 12X12 1 1001 the |
|      |               |             | CT                    | G                           |                  |
|      |               |             | CBM                   | D                           |                  |
|      |               |             | FT                    | D                           |                  |
|      |               |             | СНВ                   | G                           |                  |
|      |               |             | WG                    | D                           |                  |
|      |               |             | SU                    | G                           |                  |
| 106A | First Floor   | Storage     | PL                    | G                           | 12x12 Floor tile |
|      |               | 2111181     | PLSC                  | D                           |                  |
|      |               |             | CBM                   | G                           |                  |
|      |               |             | FT                    | G                           |                  |
| 106B | First Floor   | Bathroom    | PL                    | G                           |                  |
|      |               |             | PLSC                  | D                           |                  |
|      |               |             | CBM                   | G                           |                  |
|      |               |             | LIN                   | G                           |                  |
| 106C | First Floor   | Bathroom    | PL                    | G                           |                  |
|      |               |             | PLSC                  | D                           |                  |
|      |               |             | CBM                   | G                           |                  |
|      |               |             | LIN                   | G                           |                  |
| 106D | First Floor   | Closet      | PL                    | G                           |                  |
|      |               |             | PLSC                  | D                           |                  |
|      |               |             | CT2                   | G                           |                  |
|      |               |             | CBM                   | G                           |                  |
|      |               |             | FT                    | G                           |                  |
| 107  | First Floor   | Corridor    | FT (9x9)              | G                           | 9x9 Floor tile   |
|      |               |             | FT (12x12)            | G                           | 12x12 Floor tile |
|      |               |             | CT                    | G                           |                  |
| 107A | First Floor   | Corridor    | CT                    | G                           |                  |
| 107B | First Floor   | Storage     | FT                    | G                           | 9x9 Floor tile   |
|      |               |             | DW                    | G                           |                  |
|      |               |             | JC                    | G                           |                  |
| 108  | First Floor   | Storage     | CM                    | D                           | Elbows           |
|      |               |             | TSI                   | D                           |                  |
| 109  | First Floor   | Workroom    | None                  |                             | No access        |
| 110  | First Floor   | Conference  | FT                    | G                           | 12x12 Floor tile |
|      |               |             | CBM                   | G                           |                  |
|      |               |             | PL                    | G                           |                  |
|      |               |             | PLSC                  | D                           |                  |
| 111  | First Floor   | Office      | FT                    | G                           | 9x9 Floor tile   |
|      |               |             | CBM                   | G                           |                  |
|      |               |             | PL                    | G                           |                  |
|      |               |             | PLSC                  | D                           |                  |

#### **TABLE F-2A**

#### ASBESTOS-CONTAINING BUILDING MATERIALS VISUAL ASSESSMENT **SWITZER ANNEX**

|         |             |           |                       | <b>Condition Assessment</b> |                  |
|---------|-------------|-----------|-----------------------|-----------------------------|------------------|
| Room    | Floor       | Area      | Suspect Material Code | (S, D, G)                   | Comments         |
| 112     | First Floor | Bathroom  | FT                    | G                           | 9x9 Floor tile   |
|         |             |           | CBM                   | G                           |                  |
|         |             |           | PL                    | G                           |                  |
|         |             |           | PLSC                  | D                           |                  |
| 113     | First Floor | Corridor  | CT                    | Unknown                     | 12x12 Floor tile |
|         |             |           | FT                    | Unknown                     |                  |
| 114     | First Floor | Furnace   | CM                    | D                           | Elbows           |
|         |             |           | TSI                   | D                           |                  |
| 115     | First Floor | Custodian | CM                    | D                           | Elbows           |
|         |             |           | TSI                   | D                           |                  |
| 116     | First Floor | Storage   | CM                    | D                           | Elbows           |
|         |             |           | TSI                   | D                           |                  |
| S-1     | First Floor | Stairs    | None                  |                             |                  |
| S-2     | First Floor | Stairs    | None                  |                             |                  |
| S-3     | First Floor | Stairs    | None                  |                             |                  |
| Tunnels |             |           | None                  |                             |                  |

#### **Notes:**

G Good condition Damaged condition D

S Severely damaged condition

None No

CBM Cove Base Mastic CHB Chalkboard

CM Cementiteous Material

CT Ceiling Tile Drywall DW

Joint Compound Sheet vinyl w/ Backing JC

LIN

PLPlaster

PLSC Plaster Skim Coat Sheet Vinyl SV

Thermal System Insulation Window Glazing TSI

WG

TABLE F-2B

|       |         |           | Suspect    | Condition<br>Assessme |  |
|-------|---------|-----------|------------|-----------------------|--|
|       |         |           | Material   | nt                    |  |
| Room  | Floor   | Area      | Code       | (S, D, G)             | Comments   |
|       | Roof    |           | RC         | G                     | South Building                                       |
|       |         |           | RP         | G                     |  |
|       | Deec    |           | RT<br>RC   | G<br>G                | Milli Dillia Namada a Camada la in                   |
|       | Roof    |           | RP RP      | G                     | Middle Building, No access to roof, appears to be in |
|       |         |           | RS         | G                     | good condition                                       |
|       |         |           | Black Tile |                       |  |
|       | Roof    |           | RC         | D                     | North Building                                       |
|       | 11001   |           | RP         | S                     | Troitin Bunding                                      |
|       |         |           | RT         | S                     |  |
| WA00  | Attic   |           | Gaskets    | D                     | Elbows   |
| 1     |         |           | WG         | G                     |  |
|       |         |           | WC         | G                     |  |
|       |         |           | CM         | D                     |  |
|       |         |           | TSI        | D                     |  |
| WA00  | Attic   |           | Gaskets    | D                     | Elbows   |
| 2     |         |           | WG         | G                     |  |
|       |         |           | WC<br>CM   | G<br>D                |  |
|       |         |           | TSI        | D                     |  |
| WA-3  | Attic   |           | Gaskets    | D                     | Elbows   |
| 11113 | 7 Ittie |           | WG         | G                     | Libows   |
|       |         |           | WC         | G                     |  |
|       |         |           | CM         | D                     |  |
|       |         |           | TSI        | D                     |  |
| 301   | Third   | Classroom | PL         | D                     | 9x9 Floor tile                                       |
|       | Floor   |           | PLSC       | S                     |  |
|       |         |           | FT         | D                     |  |
|       |         |           | CT         | D                     |  |
| 201 4 | Third   | 3714      | CHB        | G                     |  |
| 301A  | Floor   | Vault     | N/A        |                       |  |
| 302   | Third   | Classroom | PL         | D                     | 9x9 Floor tile                                       |
|       | Floor   |           | PLSC       | S                     |  |
|       |         |           | FTB        | D                     |  |
|       |         |           | CT         | D                     |  |
|       |         |           | CHB        | G                     |  |
|       |         |           | DW         | D                     |  |
|       |         |           | JC         | D                     |  |
| 202   | 771 : 1 | CI        | SV         | G                     |  |
| 303   | Third   | Classroom | PL         | S                     |  |
|       | Floor   |           | PLSC       | S<br>G                |  |
|       |         |           | CHB        | U                     |  |

TABLE F-2B
ASBESTOS-CONTAINING BUILDING MATERIALS VISUAL ASSESSMENT SWITZER COMPLEX

|      |         |            | G                   | Condition      |                |
|------|---------|------------|---------------------|----------------|----------------|
|      |         |            | Suspect<br>Material | Assessme<br>nt |                |
| Room | Floor   | Area       | Code                | (S, D, G)      | Comments       |
| 304  | Third   | Classroom  | PL                  | S              |                |
|      | Floor   |            | PLSC                | S              |                |
|      |         |            | CHB                 | G              |                |
| 305  | Third   | Classroom  | PL                  | S              |                |
|      | Floor   |            | PLSC                | S              |                |
| 20.6 | 7D1 : 1 | CI         | CHB                 | G              |                |
| 306  | Third   | Classroom  | PL<br>PLSC          | D              |                |
|      | Floor   |            | CT1                 | S<br>S         |                |
|      |         |            | CT2                 | S              |                |
|      |         |            | CA                  | D              |                |
|      |         |            | CHB                 | G              |                |
| 307  | Third   | Classroom  | PL                  | D              |                |
|      | Floor   |            | PLSC                | S              |                |
|      |         |            | CHB                 | G              |                |
| 308  | Third   | Classroom  | PL                  | D              |                |
|      | Floor   |            | PLSC                | S              |                |
|      |         |            | CHB                 | G              |                |
| 309  | Third   | Classroom  | PL                  | D              | 9x9 Floor tile |
|      | Floor   |            | PLSC                | S              |                |
|      |         |            | CHB<br>FT           | G<br>D         |                |
| 310  | Third   | Classroom  | PL                  | D              |                |
| 310  | Floor   | Classiooni | PLSC                | S              |                |
|      | 11001   |            | CHB                 | G              |                |
| 311  | Third   | Storage    | PL                  | S              |                |
|      | Floor   |            | PLSC                | S              |                |
| 312  | Third   | Bathroom   | PL                  | D              | Hexagon tile   |
|      | Floor   |            | PLSC                | S              |                |
|      |         |            | CRT                 | D              |                |
| 312A | Third   | Corridor   | PL                  | D              |                |
|      | Floor   |            | PLSC                | S              |                |
| 212  | 701 · 1 | D .1       | CM                  | D              |                |
| 313  | Third   | Bathroom   | PL                  | D              | Hexagon tile   |
|      | Floor   |            | PLSC<br>CRT         | S<br>D         |                |
| 313A | Third   | Corridor   | PL                  | D              |                |
| 313A | Floor   | Corridor   | PLSC                | S              |                |
|      | _ 1001  |            | CM                  | D              |                |
| 314  | Third   | Corridor   | PL                  | D              |                |
|      | Floor   |            | PLSC                | S              |                |
|      |         |            | CM                  | D              |                |
|      |         |            | CT                  | D              |                |

ASBESTOS-CONTAINING BUILDING MATERIALS VISUAL ASSESSMENT SWITZER COMPLEX

|       |                |           |                     | Condition      |                    |
|-------|----------------|-----------|---------------------|----------------|--------------------|
|       |                |           | Suspect<br>Material | Assessme<br>nt |                    |
| Room  | Floor          | Area      | Code                | (S, D, G)      | Comments           |
| 314A  | Third          | Custodian | PL                  | D              | Pyro-bar in closet |
|       | Floor          |           | PLSC                | S              |                    |
| 315   | Third          | Darkroom  | CM<br>PL            | D<br>D         | 12x12 Floor tile   |
| 313   | Floor          | Darkroom  | PLSC                | S              | 12x12 Floor tile   |
|       | 1 1001         |           | FT                  | D              |                    |
| 315A  | Third          | Bathroom  | PL                  | D              | Hexagon tile       |
|       | Floor          |           | PLSC                | S              | ,                  |
|       |                |           | CRT                 | D              |                    |
| 316   | Third          | Corridor  | PL                  | D              |                    |
|       | Floor          |           | PLSC<br>CM          | S<br>D         |                    |
| SA-1  | Third          | Attic     | WC                  | D              | All wood           |
| 571 1 | Floor          | 7 Kitic   | WG                  | D              | 711 WOOd           |
| SA-2  | Third          | Attic     | WC                  | D              | All wood           |
|       | Floor          |           | WG                  | D              |                    |
| SA-3  | Third          | Attic     |                     |                | Not accessible     |
|       | Floor          | <u> </u>  | ****                |                |                    |
| WA-2  | Third          | Attic     | WC<br>WG            | D<br>D         | All wood           |
| SA-4  | Floor<br>Third | Attic     | WC                  | D              | All wood           |
| 5A-4  | Floor          | Attic     | WG                  | D              | All wood           |
| FA-2  | Third          | Elevator  | WC                  | D              | All wood           |
|       | Floor          |           | WG                  | D              |                    |
| 317   | Third          | Corridor  | PL                  | D              |                    |
|       | Floor          |           | PLSC                | S              |                    |
|       |                |           | CM<br>CT            | D              |                    |
| 319   | Third          | Corridor  | PL                  | D<br>D         |                    |
| 319   | Floor          | Conidor   | PLSC                | S              |                    |
|       | 11001          |           | CM                  | D              |                    |
|       |                |           | CT                  | D              |                    |
|       |                |           | CBM                 | D              |                    |
| S-8   | Third          | Stairs    | PL                  | D              |                    |
|       | Floor          |           | PLSC<br>CM          | S              |                    |
|       |                |           | CM<br>CT            | D<br>D         |                    |
| 9     | Second         | Classroom | PL                  | D              |                    |
|       | Floor          |           | PLSC                | S              |                    |
|       |                |           | CHB                 | G              |                    |
|       |                |           | CT                  | D              |                    |
| 9A    | Second         | Storage   | PL CC               | D              |                    |
|       | Floor          |           | PLSC                | S              |                    |

|      |                 |             | G                   | Condition      |                  |
|------|-----------------|-------------|---------------------|----------------|------------------|
|      |                 |             | Suspect<br>Material | Assessme<br>nt |                  |
| Room | Floor           | Area        | Code                | (S, D, G)      | Comments         |
| 9B   | Second          | Storage     | PL                  | D              |                  |
|      | Floor           |             | PLSC                | S              |                  |
| 10   | Second          |             | PL                  | D              |                  |
|      | Floor           |             | PLSC                | S              |                  |
|      |                 |             | CHB                 | G              |                  |
| 10.4 | G 1             | a.          | CT                  | D              |                  |
| 10A  | Second          | Storage     | PL                  | D              |                  |
| 11   | Floor           | Classes     | PLSC<br>PL          | S<br>D         |                  |
| 11   | Second<br>Floor | Classroom   | PL<br>PLSC          | S              |                  |
|      | F1001           |             | CHB                 | G              |                  |
|      |                 |             | CT                  | D              |                  |
| 11A  | Second          | Storage     | PL                  | D              |                  |
| 1111 | Floor           | Storage     | PLSC                | D              |                  |
| 11B  | Second          | Storage     | PL                  | D              |                  |
|      | Floor           |             | PLSC                | S              |                  |
| 12   | Second          | Classroom   | PL                  | D              | 12x12 Floor tile |
|      | Floor           |             | PLSC                | S              |                  |
|      |                 |             | CHB                 | G              |                  |
|      |                 |             | FT                  | D              |                  |
| 12A  | Second          | Storage     | PL                  | D              |                  |
|      | Floor           |             | PLSC                | S              |                  |
| 13   | Second          | Classroom   | PL                  | D              |                  |
|      | Floor           |             | PLSC                | S              |                  |
|      |                 |             | CHB<br>CT           | G<br>D         |                  |
| 13A  | Second          | Stomage     | PL                  | D              |                  |
| 13A  | Floor           | Storage     | PLSC                | S              |                  |
| 14   | Second          | Classroom   | PL                  | D              | 9x9 Floor tile   |
| 17   | Floor           | Ciassiooili | PLSC                | S              | ZZZ I IOOI UIC   |
|      | 11001           |             | CHB                 | G              |                  |
|      |                 |             | CT                  | D              |                  |
|      |                 |             | FT                  | D              |                  |
| 14A  | Second          | Storage     | PL                  | D              | 9x9 Floor tile   |
|      | Floor           |             | PLSC                | S              |                  |
|      |                 |             | FT                  | D              |                  |
|      |                 |             | CT                  | D              |                  |
| 15   | Second          | Classroom   | PL                  | D              | 9x9 Floor tile   |
|      | Floor           |             | PLSC                | S              |                  |
|      |                 |             | CHB                 | G              |                  |
|      |                 |             | CT                  | D              |                  |
|      | <u> </u>        |             | FT                  | D              |                  |

|      |        |             |                     | G 194          |                |
|------|--------|-------------|---------------------|----------------|----------------|
|      |        |             | g ,                 | Condition      |                |
|      |        |             | Suspect<br>Material | Assessme<br>nt |                |
| Room | Floor  | Area        | Code                | (S, D, G)      | Comments       |
| 15A  | Second | Storage     | PL                  | D              | 9x9 Floor tile |
| 13/1 | Floor  | Storage     | PLSC                | S              | 9X9 1 1001 the |
|      | 11001  |             | FT                  | D              |                |
|      |        |             | CT                  | D              |                |
| 16   | Second | Classroom   | PL                  | D              |                |
| 10   | Floor  | 01465100111 | PLSC                | S              |                |
|      |        |             | CHB                 | G              |                |
|      |        |             | CT                  | D              |                |
| 16A  | Second | Storage     | PL                  | D              |                |
|      | Floor  |             | PLSC                | S              |                |
|      |        |             | CT                  | D              |                |
| 17   | Second | Classroom   | PL                  | D              |                |
|      | Floor  |             | PLSC                | S              |                |
|      |        |             | CHB                 | G              |                |
|      |        |             | CT                  | D              |                |
| 17A  | Second | Storage     | PL                  | D              |                |
|      | Floor  |             | PLSC                | S              |                |
|      |        |             | CHB                 | G              |                |
|      |        |             | CT2                 | D              |                |
| 18   | Second | Classroom   | PL                  | D              |                |
|      | Floor  |             | PLSC                | S              |                |
|      |        |             | CHB                 | G              |                |
|      |        |             | CT                  | D              |                |
| 18A  | Second | Storage     | PL                  | D              |                |
|      | Floor  |             | PLSC                | S              |                |
| - 10 |        | 1_          | CT                  | D              |                |
| 19   | Second | Space       | PL                  | D              |                |
|      | Floor  |             | PLSC<br>CHB         | S              |                |
|      |        |             | CHB<br>CT           | G              |                |
| 20   | Second | Corridor    | PL                  | D<br>D         |                |
| 20   | Floor  | Corridor    | PLSC                | S              |                |
|      | F1001  |             | CM                  | D              |                |
|      |        |             | CT                  | D              |                |
| 20A  | Second | Bathroom    | DW                  | D              |                |
| 2011 | Floor  | Damiloom    | JC                  | D              |                |
|      | 11001  |             | CM                  | D              |                |
|      |        |             | CBM                 | D              |                |
| 21   | Second | Corridor    | PL                  | D              |                |
|      | Floor  |             | PLSC                | S              |                |
|      |        |             | CM                  | D              |                |
| 21A  | Second | Custodian   | PL                  | D              |                |
|      | Floor  |             | PLSC                | S              |                |
|      |        |             | CM                  | D              |                |

ASBESTOS-CONTAINING BUILDING MATERIALS VISUAL ASSESSMENT SWITZER COMPLEX

|       |        |             | 1        | 1         |  |
|-------|--------|-------------|----------|-----------|--|
|       |        |             |          | Condition |  |
|       |        |             | Suspect  | Assessme  |  |
|       |        |             | Material | nt        |  |
| Room  | Floor  | Area        | Code     | (S, D, G) | Comments   |
| SS-1  | Second | Stairs      | PL       | D         |  |
|       | Floor  |             | PLSC     | S         |  |
|       |        |             | CT       | D         |  |
| SS-3  | Second | Stairs      | CT       | D         |  |
|       | Floor  |             |          |           |  |
| SS-4  | Second | Stairs      | CT       | D         |  |
|       | Floor  |             |          |           |  |
| SS-5  | Second | Stairs      | CT       | D         |  |
|       | Floor  |             |          |           |  |
| 201   | Second | Lab         | PL       | D         | 9x9 Floor tile   |
|       | Floor  |             | PLSC     | S         | 12x12 Floor tile   |
|       |        |             | FTB      | D         | Granite counter tops   |
|       |        |             | CT       | G         | Committee of the commit |
|       |        |             | CBM      | D         |  |
|       |        |             | SV       | G         |  |
| 201A  | Second | Storage     | PL       | D         | 9x9 Floor tile   |
| 20111 | Floor  | Storage     | PLSC     | S         | Thou the   |
|       | 1 1001 |             | FTB      | D         |  |
| 202   | Second | Classroom   | PL       | D         |  |
| 202   | Floor  | Classioom   | PLSC     | S         |  |
|       | 1 1001 |             | CHB      | G         |  |
|       |        |             | CT       | G         |  |
| 203   | Second | Classroom   | PL       | D         |  |
| 203   | Floor  | Classicolli | PLSC     | S         |  |
|       | F1001  |             | CHB      | G         |  |
| 204   | Second | Classroom   | PL       | D         |  |
| 204   | Floor  | Classicolli | PLSC     | S         |  |
|       | FIOOL  |             | CHB      | G         |  |
| 205   | Second | Classia     |          |           |  |
| 205   |        | Classroom   | PL       | D         |  |
|       | Floor  |             | PLSC     | S         |  |
| 20.5  |        | - CI        | CHB      | S         | 10 10 77   |
| 206   | Second | Classroom   | PL       | D         | 12x12 Floor tile   |
|       | Floor  |             | PLSC     | S         |  |
|       |        |             | FT       | D         |  |
|       |        |             | CHB      | G         |  |
|       |        |             | SV       | G         |  |
| 207   | Second | Classroom   | PL       | D         |  |
|       | Floor  |             | PLSC     | S         |  |
|       |        |             | CHB      | G         |  |
| 208   | Second | Classroom   | PL       | D         |  |
|       | Floor  |             | PLSC     | S         |  |
|       |        |             | CHB      | G         |  |

ASBESTOS-CONTAINING BUILDING MATERIALS VISUAL ASSESSMENT SWITZER COMPLEX

|       |                 |           |                     | G 194          |                |
|-------|-----------------|-----------|---------------------|----------------|----------------|
|       |                 |           | C                   | Condition      |                |
|       |                 |           | Suspect<br>Material | Assessme<br>nt |                |
| Room  | Floor           | Area      | Code                | (S, D, G)      | Comments       |
| 209   | Second          | Nurse     | PL                  | D              | Comments       |
| 207   | Floor           | room      | PLSC                | S              |                |
|       | 1 1001          | Toom      | CHB                 | G              |                |
| 209A  | Second          | Storage   | PL                  | D              |                |
| 20711 | Floor           | Storage   | PLSC                | S              |                |
| 210   | Second          | Classroom | PL                  | D              | 9x9 Floor tile |
|       | Floor           |           | PLSC                | S              |                |
|       |                 |           | CHB                 | G              |                |
|       |                 |           | CT                  | G              |                |
|       |                 |           | FT                  | D              |                |
| 211   | Second          | Storage   | PL                  | D              |                |
|       | Floor           |           | PLSC                | S              |                |
|       |                 |           | CM                  | D              |                |
|       |                 |           | CT                  | D              |                |
| 212   | Second          | Bathroom  | PL                  | D              | Hexagon tile   |
|       | Floor           |           | PLSC                | S              |                |
| 2124  | G 1             | G :1      | CRT                 | D              | TT (1)         |
| 212A  | Second<br>Floor | Corridor  | PL<br>PLSC          | D<br>S         | Hexagon tile   |
|       | F1001           |           | CRT                 | D              |                |
| 213   | Second          | Bathroom  | PL                  | D              | Hexagon tile   |
| 213   | Floor           | Daumoom   | PLSC                | S              | Tickagon the   |
|       | 11001           |           | CRT                 | D              |                |
| 213A  | Second          | Corridor  | PL                  | D              | Hexagon tile   |
|       | Floor           |           | PLSC                | S              |                |
|       |                 |           | CRT                 | D              |                |
| 214   | Second          | Corridor  | PL                  | D              |                |
|       | Floor           |           | PLSC                | S              |                |
|       |                 |           | CM                  | D              |                |
|       |                 |           | CT                  | D              |                |
| 215   | Second          | Lounge    | PL                  | D              | 9x9 Floor tile |
|       | Floor           |           | PLSC                | S              |                |
|       |                 |           | FT                  | D              |                |
| 215A  | Second          | Bathroom  | PL                  | D              | Hexagon tile   |
|       | Floor           |           | PLSC                | S              |                |
| 216   | g .             |           | CRT                 | D              |                |
| 216   | Second          | Nurse     | PL                  | D              |                |
|       | Floor           | room      | PLSC                | S              |                |
| 217   | Cassard         | Balcony   | CHB<br>PL           | G<br>D         |                |
| 217   | Second<br>Floor | Баісопу   | PL<br>PLSC          | S              |                |
|       | LIOOL           |           | CM                  | D              |                |
|       |                 |           | CM                  | D<br>D         |                |
|       | <u> </u>        |           | CI                  | ען             |                |

|       |                 |            |                  | Condition       |                  |
|-------|-----------------|------------|------------------|-----------------|------------------|
|       |                 |            | Suspect          | Assessme        |                  |
| Room  | Floor           | Area       | Material<br>Code | nt<br>(S, D, G) | Comments         |
| 217A  | Second          | Projection | PL               | D               | Comments         |
| 21/11 | Floor           | riojection | PLSC             | S               |                  |
|       |                 |            | CM               | D               |                  |
| S-8   | Second          | Stairs     | PL               | D               |                  |
|       | Floor           |            | PLSC             | S               |                  |
|       |                 |            | CM               | D               |                  |
| S-4   | Second          | Stairs     | PL               | D               |                  |
|       | Floor           |            | PLSC             | S               |                  |
| 001   | E' and Elana    | T          | CM<br>PL         | D               |                  |
| 001   | First Floor     | Lounge     | PL<br>PLSC       | D<br>S          |                  |
|       |                 |            | FT               | D               |                  |
|       |                 |            | CT               | D               |                  |
|       |                 |            | CHB              | G               |                  |
| 001A  | First Floor     | Storage    | PL               | D               | 12x12 Floor tile |
|       |                 |            | PLSC             | S               |                  |
|       |                 |            | FT               | D               |                  |
| 002   | First Floor     | Classroom  | PL               | D               | 9x9 Floor tile   |
|       |                 |            | PLSC             | S               |                  |
|       |                 |            | FT               | D               |                  |
|       |                 |            | CT<br>CHB        | D               |                  |
| 003   | First Floor     | Classroom  | PL PL            | G<br>D          |                  |
| 003   | First Floor     | Classiooni | PLSC             | S               |                  |
|       |                 |            | CT2              | D               |                  |
|       |                 |            | CHB              | G               |                  |
| 003A  | First Floor     | Storage    | PL               | D               |                  |
|       |                 |            | PLSC             | S               |                  |
|       |                 |            | CT               | D               |                  |
|       |                 |            | СНВ              | G               |                  |
| 004   | First Floor     | Classroom  | PL               | D               |                  |
|       |                 |            | PLSC             | S               |                  |
|       |                 |            | CT2              | D               |                  |
|       |                 |            | CHB              | G<br>D          |                  |
| 004A  | First Floor     | Storage    | CA<br>PL         | D               |                  |
| 00+A  | 1/11/51 1/10/01 | Siorage    | PLSC             | S               |                  |
|       |                 |            | CT               | D               |                  |
|       |                 |            | CHB              | G               |                  |
| 005   | First Floor     | Classroom  | PL               | D               |                  |
|       |                 |            | PLSC             | S               |                  |
|       |                 |            | CT2              | G               |                  |
|       |                 |            | СНВ              | G               |                  |

|       |                   |            |            | G 1141    |           |
|-------|-------------------|------------|------------|-----------|-----------|
|       |                   |            | a .        | Condition |           |
|       |                   |            | Suspect    | Assessme  |           |
| D     | 171               | A          | Material   | nt        | Comments. |
| Room  | Floor First Floor | Area       | Code<br>PL | (S, D, G) | Comments  |
| 005A  | First Floor       | Storage    | PL<br>PLSC | D         |           |
|       |                   |            | CT         | S<br>D    |           |
|       |                   |            |            |           |           |
| 006   | First Floor       | Classroom  | CHB<br>PL  | G<br>D    |           |
| 000   | First Floor       | Ciassiooni | PLSC       | S         |           |
|       |                   |            | CT         | D         |           |
|       |                   |            | CHB        | G         |           |
| 006A  | First Floor       | Storage    | PL         | D         |           |
| UUUA  | THIST PHOOF       | Storage    | PLSC       | S         |           |
|       |                   |            | CT         | D         |           |
|       |                   |            | CHB        | G         |           |
| 007   | First Floor       | Classroom  | PL         | D         |           |
| 007   | 1 113t 1 1001     | Classicom  | PLSC       | S         |           |
|       |                   |            | CT         | D         |           |
|       |                   |            | CHB        | G         |           |
| 007A  | First Floor       | Storage    | PL         | D         |           |
| 00/11 | 1 1150 1 1001     | Storage    | PLSC       | S         |           |
|       |                   |            | CT         | D         |           |
|       |                   |            | СНВ        | G         |           |
| 008   | First Floor       | Classroom  | PL         | D         |           |
|       |                   |            | PLSC       | S         |           |
|       |                   |            | CT         | D         |           |
|       |                   |            | CHB        | G         |           |
| 008A  | First Floor       | Storage    | PL         | D         |           |
|       |                   |            | PLSC       | S         |           |
|       |                   |            | CT         | D         |           |
|       |                   |            | CHB        | G         |           |
| 009   | First Floor       | Corridor   | PL         | D         |           |
|       |                   |            | PLSC       | S         |           |
|       |                   |            | CT         | D         |           |
|       |                   |            | CM         | D         |           |
| 009A  | First Floor       | Bathroom   | DW         | D         |           |
|       |                   |            | JC         | D         |           |
|       |                   |            | CM         | D         |           |
| 010   | First Floor       | Corridor   | PL         | D         |           |
|       |                   |            | PLSC       | S         |           |
|       |                   |            | CM         | D         |           |
| 011   | First Floor       | Office     | PL         | D         |           |
|       |                   |            | PLSC       | S         |           |
|       |                   |            | CT         | D         |           |
|       |                   |            | FTW        | D         |           |

ASBESTOS-CONTAINING BUILDING MATERIALS VISUAL ASSESSMENT SWITZER COMPLEX

|      |               |          | Suspect    | Condition<br>Assessme |                       |
|------|---------------|----------|------------|-----------------------|-----------------------|
|      |               |          | Material   | nt                    |                       |
| Room | Floor         | Area     | Code       | (S, D, G)             | Comments              |
| 012  | First Floor   | Bathroom | PL         | D                     | 12x12 Floor tile      |
|      |               |          | PLSC       | S                     |                       |
|      |               |          | CT         | D                     |                       |
|      |               |          | FTW        | D                     |                       |
|      |               |          | DW<br>JC   | D<br>D                |                       |
| 013  | First Floor   | Office   | DW         | D                     | 12x12 Floor tile      |
| 013  | 1 1150 1 1001 |          | JC         | D                     | 12.172 1 1001 tile    |
|      |               |          | FTW        | D                     |                       |
| 014  | First Floor   | Bathroom | DW         | D                     | 12x12 Floor tile      |
|      |               |          | JC         | D                     |                       |
|      |               |          | FTW        | D                     |                       |
| 015  | First Floor   | Bathroom | DW         | D                     | 12x12 Floor tile      |
|      |               |          | JC         | D                     |                       |
| 016  | First Floor   | Corridor | FTW<br>PL  | D<br>D                |                       |
| 016  | First Floor   | Corridor | PLSC       | S                     |                       |
|      |               |          | CM         | D                     |                       |
| 017  | First Floor   | Storage  | PL         | D                     | 12x12 Floor tile      |
| 017  | 1115011001    | Storage  | PLSC       | S                     | 12.11.2 1 10.01 1.110 |
|      |               |          | FT         | D                     |                       |
| 018  | First Floor   | Bathroom | PL         | D                     | 12x12 Floor tile      |
|      |               |          | PLSC       | S                     |                       |
|      |               |          | FTW        | D                     |                       |
| 019  | First Floor   | Corridor | PL         | D                     |                       |
|      |               |          | PLSC       | S                     |                       |
| 020  | First Floor   | Corridor | CM<br>PL   | D<br>D                | 12x12 Floor tile      |
| 020  | Trist Proof   | Comuon   | PLSC       | S                     | 12x12 1 1001 the      |
|      |               |          | CT         | D                     |                       |
|      |               |          | FTW        | D                     |                       |
| 021  | First Floor   | Corridor | PL         | D                     |                       |
|      |               |          | PLSC       | S                     |                       |
|      |               |          | CM         | D                     |                       |
| 022  | First Floor   | Corridor | PL         | D                     |                       |
|      |               |          | PLSC       | S                     |                       |
| 022  | Einst El.     | Ctono    | CM         | D                     |                       |
| 023  | First Floor   | Storage  | PL<br>PLSC | D<br>S                |                       |
| 024  | First Floor   | Office   | CT         | D                     |                       |
| 024  | 1 1131 11001  | Jine     | FT         | D                     |                       |
| 025  | First Floor   | Office   | CT         | D                     | 12x12 Floor tile      |
|      | _ 115.11001   |          | FT         | D                     |                       |

ASBESTOS-CONTAINING BUILDING MATERIALS VISUAL ASSESSMENT SWITZER COMPLEX

|      |               |            |            | Condition |                  |
|------|---------------|------------|------------|-----------|------------------|
|      |               |            | Suspect    | Assessme  |                  |
|      |               |            | Material   | nt        |                  |
| Room | Floor         | Area       | Code       | (S, D, G) | Comments         |
| 026  | First Floor   | Office     | CT         | G         | 12x12 Floor tile |
| 020  | 1 1131 1 1001 | Office     | FT         | D         | 12X12 I foot the |
| 027  | First Floor   | Storage    | PL         | D         | 12x12 Floor tile |
| 027  | 1 1131 1 1001 | Storage    | PLSC       | S         | 12X12 I foot the |
|      |               |            | CT         | D         |                  |
|      |               |            | FT         | D         |                  |
| 027A | First Floor   | Bathroom   | PL         | D         | 12x12 Floor tile |
|      |               |            | PLSC       | S         |                  |
|      |               |            | CT         | D         |                  |
|      |               |            | FT         | D         |                  |
| 027B | First Floor   | Office     | PL         | D         | 12x12 Floor tile |
|      |               |            | PLSC       | S         |                  |
|      |               |            | CT         | D         |                  |
|      |               |            | FT         | D         |                  |
| 028  | First Floor   | Bathroom   | PL         | D         | 12x12 Floor tile |
|      |               |            | PLSC       | S         |                  |
|      |               |            | CT         | D         |                  |
|      |               |            | FT         | D         |                  |
| 029  | First Floor   | Corridor   | PL         | D         | 12x12 Floor tile |
|      |               |            | PLSC       | S         |                  |
|      |               |            | CT         | D         |                  |
|      |               |            | FT         | D         |                  |
| 030  | First Floor   | Storage    | PL         | D         | 12x12 Floor tile |
|      |               |            | PLSC       | S         |                  |
|      |               |            | CT         | D         |                  |
| 021  | P! P!         | <b>a</b> . | FT         | D         | 10 10 77         |
| 031  | First Floor   | Storage    | PL         | D         | 12x12 Floor tile |
|      |               |            | PLSC       | S         |                  |
|      |               |            | CT<br>FT   | D         |                  |
| 102  | E' and El ann | Office     | PL         | D         |                  |
| 103  | First Floor   | Office     | PL<br>PLSC | D         |                  |
|      |               |            | CA         | S<br>D    |                  |
|      |               |            | DW         | D<br>D    |                  |
|      |               |            | JC         | D         |                  |
| 103A | First Floor   | Storage    | PL         | D         | 9x9 Floor tile   |
| 103A | 1/1131 1/1001 | Siorage    | PLSC       | S         | 7A7 1 1001 tile  |
|      |               |            | FT         | D         |                  |
| 103B | First Floor   | Storage    | PL         | D         | 9x9 Floor tile   |
| 1000 | 1113011001    | Storage    | PLSC       | S         | AN THOU the      |
|      |               |            | FT         | D         |                  |
|      |               | 1          | 1 * *      | 1 2       | I .              |

TABLE F-2B

ASBESTOS-CONTAINING BUILDING MATERIALS VISUAL ASSESSMENT SWITZER COMPLEX

|      |             |           |                   | Condition |                |
|------|-------------|-----------|-------------------|-----------|----------------|
|      |             |           | Suspect           | Assessme  |                |
|      |             |           | Material Material | nt        |                |
| Room | Floor       | Area      | Code              | (S, D, G) | Comments       |
| 104  | First Floor | Office    | PL                |           | Comments       |
| 104  | First Floor | Office    | PL<br>PLSC        | D         |                |
|      |             |           |                   | S<br>D    |                |
|      |             |           | CA                |           |                |
|      |             |           | CT                | G         |                |
|      |             |           | CHB               | G         |                |
|      |             |           | DW                | D         |                |
| 107  | T. T.       | G1        | JC                | D         |                |
| 105  | First Floor | Classroom | PL                | D         |                |
|      |             |           | PLSC              | S         |                |
|      |             |           | CA                | S         |                |
| 106  | First Floor | Classroom | PL                | D         |                |
|      |             |           | PLSC              | S         |                |
|      |             |           | CT                | G         |                |
|      |             |           | CA                | D         |                |
|      |             |           | СНВ               | D         |                |
| 107  | First Floor | Storage   | PL                | D         |                |
|      |             |           | PLSC              | S         |                |
|      |             |           | CA                | D         |                |
| 107A | First Floor | Storage   | PL                | D         |                |
|      |             |           | PLSC              | S         |                |
|      |             |           | CA                | D         |                |
| 108  | First Floor | Library   | PL                | D         |                |
|      |             |           | PLSC              | S         |                |
|      |             |           | CA                | D         |                |
|      |             |           | FT                | D         |                |
| 109  | First Floor | Storage   | PL                | D         |                |
|      |             |           | PLSC              | S         |                |
|      |             |           | CM                | D         |                |
| 110  | First Floor | Office    | PL                | D         | 9x9 Floor tile |
|      |             |           | PLSC              | S         |                |
|      |             |           | CA                | D         |                |
|      |             |           | CT2               | G         |                |
|      |             |           | FTB               | G         |                |
|      |             |           | DW                | D         |                |
|      |             |           | JC                | D         |                |
| 111  | First Floor | Storage   | DW                | G         |                |
|      |             |           | JC                | G         |                |
|      |             |           | CA                | D         |                |
|      |             |           | FTB               | D         |                |

TABLE F-2B

ASBESTOS-CONTAINING BUILDING MATERIALS VISUAL ASSESSMENT SWITZER COMPLEX

|       |               |          |          | Condition |                  |
|-------|---------------|----------|----------|-----------|------------------|
|       |               |          | Suspect  | Assessme  |                  |
|       |               |          | Material | nt        |                  |
| Room  | Floor         | Area     | Code     | (S, D, G) | Comments         |
| 112   | First Floor   | Corridor | PL       | D         | 9x9 Floor tile   |
| 112   | 1 1130 1 1001 | Comidor  | PLSC     | S         | 7X) 1 1001 the   |
|       |               |          | CA       | D         |                  |
|       |               |          | CT2      | G         |                  |
|       |               |          | FTB      | G         |                  |
|       |               |          | DW       | D         |                  |
|       |               |          | JC       | D         |                  |
| 112A  | First Floor   | Corridor | PL       | D         |                  |
| 11211 | 1 1131 1 1001 | Comaon   | PLSC     | S         |                  |
|       |               |          | CA       | D         |                  |
|       |               |          | FT       | D         |                  |
|       |               |          | DW       | D         |                  |
|       |               |          | JC       | D         |                  |
| 114   | First Floor   | Bathroom | PL       | D         | Hexagon tile     |
|       | 1 1130 1 1001 | 2 um oom | PLSC     | S         | 110mgon und      |
|       |               |          | CRT      | D         |                  |
| 115   | First Floor   | Corridor | PL       | D         | Hexagon tile     |
| 110   | 1 1130 1 1001 | 00111001 | PLSC     | S         | 110mgon und      |
|       |               |          | CRT      | D         |                  |
| 116   | First Floor   | Corridor | PL       | D         | 9x9 Floor tile   |
|       |               |          | PLSC     | S         | 7137 - 2000 1000 |
|       |               |          | CM       | D         |                  |
|       |               |          | FT       | D         |                  |
| 117   | First Floor   | Corridor | PL       | D         |                  |
|       |               |          | PLSC     | S         |                  |
|       |               |          | CM       | D         |                  |
|       |               |          | CT       | D         |                  |
| 118   | First Floor   | Bathroom | PL       | D         | Hexagon tile     |
|       |               |          | PLSC     | S         | -                |
|       |               |          | CRT      | D         |                  |
| 119   | First Floor   | Office   | PL       | D         | 6x6 Floor tile   |
|       |               |          | PLSC     | S         |                  |
|       |               |          | FT       | D         |                  |
| 120   | First Floor   | Bathroom | PL       | D         | Hexagon tile     |
|       |               |          | PLSC     | S         |                  |
|       |               |          | CRT      | D         |                  |
| 120A  | First Floor   | Bathroom | PL       | D         | Hexagon tile     |
|       |               |          | PLSC     | S         |                  |
|       |               |          | CRT      | D         |                  |
| 121   | First Floor   | Storage  | PL       | D         |                  |
|       |               |          | PLSC     | S         |                  |
|       |               |          | CM       | D         |                  |

ASBESTOS-CONTAINING BUILDING MATERIALS VISUAL ASSESSMENT SWITZER COMPLEX

|      |               |          |          | Condition |                  |
|------|---------------|----------|----------|-----------|------------------|
|      |               |          | Suspect  | Assessme  |                  |
|      |               |          | Material | nt        |                  |
| Room | Floor         | Area     | Code     | (S, D, G) | Comments         |
| 122  | First Floor   | Bathroom | PL       | D         | Hexagon tile     |
| 122  | 1 115t 1 1001 | Daimoom  | PLSC     | S         | Tiexagon the     |
|      |               |          | CRT      | D         |                  |
| 123  | First Floor   | Corridor | PL       | D         | 9x9 Floor tile   |
| 123  | 1 1130 1 1001 | Contact  | PLSC     | S         | yky i loor the   |
|      |               |          | CA       | D         |                  |
|      |               |          | FT       | D         |                  |
|      |               |          | CT       | D         |                  |
| 124  | First Floor   | Office   | PL       | D         | 9x9 Floor tile   |
|      |               |          | PLSC     | S         | 7137 - 2000 1000 |
|      |               |          | CA       | D         |                  |
|      |               |          | FT       | D         |                  |
|      |               |          | CT       | D         |                  |
| 125  | First Floor   | Office   | PL       | D         | 9x9 Floor tile   |
|      |               |          | PLSC     | S         |                  |
|      |               |          | CA       | D         |                  |
|      |               |          | FT       | D         |                  |
|      |               |          | CT       | G         |                  |
| 126  | First Floor   | Vault    | PL       | D         | 9x9 Floor tile   |
|      |               |          | PLSC     | S         |                  |
|      |               |          | CA       | D         |                  |
|      |               |          | FT       | D         |                  |
| 127  | First Floor   | Office   | PL       | D         | 9x9 Floor tile   |
|      |               |          | PLSC     | S         |                  |
|      |               |          | CA       | D         |                  |
|      |               |          | FT       | D         |                  |
|      |               |          | CT       | D         |                  |
| 128  | First Floor   | Bathroom | PL       | D         | Hexagon tile     |
|      |               |          | PLSC     | S         |                  |
|      |               |          | CRT      | D         |                  |
| 129  | First Floor   | Library  | PL       | D         | 9x9 Floor tile   |
|      |               |          | PLSC     | S         |                  |
|      |               |          | CA       | D         |                  |
|      |               |          | FT       | D         |                  |
|      |               | 1        | CT       | D         |                  |
| 130  | First Floor   | Corridor | PL       | D         |                  |
|      |               |          | PLSC     | S         |                  |
|      |               | <b> </b> | CM       | D         |                  |
| 131  | First Floor   | Theater  | PL       | D         |                  |
|      |               |          | PLSC     | S         |                  |
|      |               |          | CM       | D         |                  |
|      |               | l        | CT       | S         |                  |

# ASBESTOS-CONTAINING BUILDING MATERIALS VISUAL ASSESSMENT SWITZER COMPLEX

|      |             | 1          |          |           |          |
|------|-------------|------------|----------|-----------|----------|
|      |             |            |          | Condition |          |
|      |             |            | Suspect  | Assessme  |          |
|      |             |            | Material | nt        |          |
| Room | Floor       | Area       | Code     | (S, D, G) | Comments |
| 132  | First Floor | Stage      | PL       | D         |          |
|      |             |            | PLSC     | S         |          |
|      |             |            | CM       | D         |          |
|      |             |            | Fire     | D         |          |
|      |             |            | Curtain  |           |          |
| 133  | First Floor | Corridor   | PL       | D         |          |
|      |             |            | PLSC     | S         |          |
|      |             |            | CM       | D         |          |
| S-4  | First Floor | Stairs     | PL       | D         |          |
|      |             |            | PLSC     | S         |          |
|      |             |            | CM       | D         |          |
| S-8  | First Floor | Stairs     | PL       | D         |          |
|      |             |            | PLSC     | S         |          |
|      |             |            | CM       | D         |          |
| SG-1 | Ground      | Lab        | CM       | D         |          |
|      | Floor       |            | CT       | D         |          |
| SG-  | Ground      | Storage    | CM       | D         |          |
| 1A   | Floor       |            |          |           |          |
| SG-2 | Ground      | Corridor   | PL       | D         |          |
|      | Floor       |            | PLSC     | S         |          |
|      |             |            | CM       | D         |          |
| SG-3 | Ground      | Corridor   | PL       | D         |          |
|      | Floor       |            | PLSC     | S         |          |
|      |             |            | CM       | D         |          |
| SG-4 | Ground      | Storage    | CM       | D         |          |
|      | Floor       |            |          |           |          |
| SG-5 | Ground      | Mechanic   | CM       |           | Elbows   |
|      | Floor       | al         | TSI      |           |          |
| SG-  | Ground      | Storage    | CM       |           | Elbows   |
| 5A   | Floor       |            | TSI      |           |          |
| SG-6 | Ground      | Fan        | CM       | D         |          |
|      | Floor       |            |          |           |          |
| SG-7 | Ground      | Fan        | CM       | D         |          |
|      | Floor       |            |          |           |          |
| SG-8 | Ground      | Interventi | PL       | D         |          |
|      | Floor       | on         | PLSC     | S         |          |
|      |             |            | CM       | D         |          |
|      |             |            | CA       | D         |          |
| SG-  | Ground      | Corridor   | CM       | D         |          |
| 8A   | Floor       |            |          |           |          |
| SG-  | Ground      | Elevator   | CM       | D         |          |
| 8B   | Floor       | Equip      |          |           |          |
| SG-9 | Ground      | Tunnel     | TSI      | D         | Elbows   |
|      | Floor       |            |          |           |          |

# ASBESTOS-CONTAINING BUILDING MATERIALS VISUAL ASSESSMENT SWITZER COMPLEX

|            |                 |          |                     | C 1'4'         |                |
|------------|-----------------|----------|---------------------|----------------|----------------|
|            |                 |          | G                   | Condition      |                |
|            |                 |          | Suspect<br>Material | Assessme<br>nt |                |
| Room       | Floor           | Area     | Code                | (S, D, G)      | Comments       |
| SG-10      | Ground          | Corridor | PL                  | D              | Comments       |
| 30-10      | Floor           | Comuoi   | PLSC                | S              |                |
|            | 1/1001          |          | CM                  | D              |                |
| SG-11      | Ground          | Office   | CM                  | D              |                |
|            | Floor           |          |                     |                |                |
| SG-12      | Ground          | Corridor | PL                  | D              |                |
|            | Floor           |          | PLSC                | S              |                |
|            |                 |          | CM                  | D              |                |
| SG-13      | Ground<br>Floor | Storage  |                     |                | Not accessible |
| SG-14      | Ground          | Crawl    | CM                  | D              |                |
|            | Floor           | Space    |                     |                |                |
| SG-15      | Ground          | Storage  | CM                  | D              |                |
|            | Floor           |          |                     |                |                |
| SG-16      | Ground          | Bathroom |                     |                | Not accessible |
| 0.0        | Floor           | G:       |                     |                | N              |
| SG-        | Ground          | Storage  |                     |                | Not accessible |
| 16A<br>SG- | Floor<br>Ground | Chase    |                     |                | Not accessible |
| 16B        | Floor           | Chase    |                     |                | Not accessible |
| SG-        | Ground          | Chase    |                     |                | Not accessible |
| 16C        | Floor           | Chase    |                     |                | Not accessible |
| SG-17      | Ground          | Bathroom | PL                  | D              |                |
| 50 17      | Floor           | Bumoom   | PLSC                | S              |                |
|            | 11001           |          | CM                  | D              |                |
|            |                 |          | CRT                 | D              |                |
| SG-        | Ground          | Storage  | CM                  | D              |                |
| 17A        | Floor           |          |                     |                |                |
| SG-        | Ground          | Chase    | CM                  | D              |                |
| 17B        | Floor           |          |                     |                |                |
| B-2        | Ground          | Boiler   | CM                  | D              | Elbows         |
|            | Floor           |          | Gaskets             | D              |                |
|            |                 |          | D                   | S              |                |
|            |                 |          | Firedoor            | D              |                |
|            |                 |          | TSI                 | D              |                |
|            | g .             |          | C                   | D              |                |
| G-1        | Ground          | Gym      | PL                  | D              |                |
| G (        | Floor           |          | PLSC                | S              |                |
| G-4        | Ground          | Gym      |                     |                |                |
| WC 1       | Floor           | Chamain  | CIID                | - C            |                |
| WG-1       | Ground          | Storage  | СНВ                 | G              |                |
|            | Floor           |          |                     |                |                |

ASBESTOS-CONTAINING BUILDING MATERIALS VISUAL ASSESSMENT

**SWITZER COMPLEX** 

#### Condition Suspect Assessme Material nt Area Room Floor Code (S, D, G)**Comments** WG-2 Ground Corridor PLD 20 Monitors **PLSC** Floor S D CM CRT D WG-3 PL D Ground Bathroom Floor **PLSC** S CM D D **CRT** WG-4 G Ground Corridor **CHB** Floor WG-5 Office Ground Floor WG-6 Ground Corridor CT D 9x9 Floor tile FT Floor D CMD WG-CM D Ground Storage 6A Floor WG-7 S Ground Classroom PL9x9 Floor tile S Floor **PLSC** $\mathbf{S}$ CTS FT WG-8 PL D Ground Balcony PLSC S Floor CMD WG-9 Ground Balcony PLD Floor **PLSC** S CMD WG-Ground Storage PLD Floor **PLSC** S 10 CM D WG-PL D Ground Corridor **PLSC** Floor S 11 CMD WG-PL S 9x9 Floor tile Ground Corridor 12 Floor **PLSC** S S CTS FT D 9x9 Floor tile WG-PLGround Food **PLSC** S 13 Floor Storage FT D WG-Ground Corridor CTD 9x9 Floor tile 14 Floor FT D CRT D

ASBESTOS-CONTAINING BUILDING MATERIALS VISUAL ASSESSMENT SWITZER COMPLEX

|          |        |           |          | C 1'4'    |                |
|----------|--------|-----------|----------|-----------|----------------|
|          |        |           |          | Condition |                |
|          |        |           | Suspect  | Assessme  |                |
| <b>D</b> | T.11   |           | Material | nt        |                |
| Room     | Floor  | Area      | Code     | (S, D, G) | Comments       |
| WG-      | Ground | Corridor  | CT       | D         | 9x9 Floor tile |
| 15       | Floor  |           | FT       | D         |                |
| WG-      | Ground | Food      | PL       | D         | 9x9 Floor tile |
| 16       | Floor  | Storage   | PLSC     | S         | Can lights     |
|          |        |           | CRT      | D         |                |
|          |        |           | FT       | S         |                |
|          |        |           | CT       | S         |                |
| WG-      | Ground | Kitchen   | PL       | D         | 9x9 Floor tile |
| 17       | Floor  |           | PLSC     | S         |                |
|          |        |           | CRT      | D         |                |
|          |        |           | FT       | S         |                |
|          |        |           | CT       | S         |                |
| WG-      | Ground | Food      | PL       | D         | 9x9 Floor tile |
| 18       | Floor  | Service   | PLSC     | S         |                |
|          |        |           | CRT      | D         |                |
|          |        |           | FT       | S         |                |
|          |        |           | CT       | S         |                |
| WG-      | Ground | Corridor  | PL       | D         | 9x9 Floor tile |
| 19       | Floor  |           | PLSC     | S         |                |
|          |        |           | CRT      | D         |                |
|          |        |           | FT       | S         |                |
|          |        |           | CT       | S         |                |
| WG-      | Ground | Office    | PL       | D         | 9x9 Floor tile |
| 20       | Floor  |           | PLSC     | S         |                |
|          |        |           | CRT      | D         |                |
|          |        |           | FT       | S         |                |
|          |        |           | CT       | S         |                |
| WG-      | Ground | Corridor  | PL       | D         | 9x9 Floor tile |
| 21       | Floor  |           | PLSC     | S         |                |
|          |        |           | CRT      | D         |                |
|          |        |           | FT       | S         |                |
|          |        |           | CT       | S         |                |
| WG-      | Ground | Freezer   |          |           | Not accessible |
| 22       | Floor  |           |          |           |                |
| WG-      | Ground | Corridor  | CT       | S         | 9x9 Floor tile |
| 23       | Floor  |           | FT       | S         |                |
| WG-      | Ground | Hot Water | TSI      | D         | Elbows         |
| 24       | Floor  | Tank      | FT       | D         | 9x9 Floor tile |
| WG-      | Ground | Washer    | CM       | D         |                |
| 25       | Floor  |           |          |           |                |
| WG-      | Ground | Corridor  | CT       | D         | 5 Monitors     |
| 26       | Floor  |           | FT       | D         | 9x9 Floor tile |

|           |                 |  |            | Condition |                  |
|-----------|-----------------|--|------------|-----------|------------------|
|           |                 |  | Suspect    | Assessme  |                  |
|           |                 |  | Material   | nt        |                  |
| Room      | Floor           | Area   | Code       | (S, D, G) | Comments         |
| WG-       | Ground          | Lounge                                       | PL         | D         | 9x9 Floor tile   |
| 27        | Floor           |  | PLSC       | S         |                  |
|           |                 |  | CBM        | S         |                  |
|           |                 |  | FT         | S         |                  |
| WG-       | Ground          | Bathroom                                     | FT         | S         | 9x9 Floor tile   |
| 28        | Floor           | G.C.   | CT         | C         | 0.05             |
| WG-<br>29 | Ground<br>Floor | Cafeteria                                    | CT<br>FT   | S<br>S    | 9x9 Floor tile   |
| WG-       | Ground          | Lounge                                       | CT         | S         | 9x9 Floor tile   |
| 30        | Floor           | Louinge                                      | FT         | S         | 9x9 Floor the    |
| WG-       | Ground          | Corridor                                     | CT         | S         | 9x9 Floor tile   |
| 31        | Floor           | Collidor                                     | FT         | S         | 7.15 1 1001 till |
| FE-1      | Ground          | Elevator                                     |            |           | Not accessible   |
|           | Floor           |  |            |           |                  |
| FE-2      | Ground          | Elevator                                     | CT         | D         |                  |
|           | Floor           |  | CM         | D         |                  |
| G-1       | Gymnasiu        | Dance  | PL         | D         | Elbows           |
|           | m               |  | PLSC       | S         |                  |
|           |                 |  | WG<br>CHB  | D         |                  |
|           |                 |  | TSI        | G<br>D    |                  |
| G-1A      | Gymnasiu        | Office                                       | PL         | D         | 9x9 Floor tile   |
| 0 171     | m               | Office                                       | PLSC       | S         | 7X7 1 1001 the   |
|           |                 |  | FT         | D         |                  |
| G-1B      | Gymnasiu        | Bathroom                                     | PL         | D         |                  |
|           | m               |  | PLSC       | S         |                  |
|           |                 |  | CRT        | D         |                  |
| G-1C      | Gymnasiu        | Storage                                      | PL         | D         |                  |
|           | m               |  | PLSC       | S         |                  |
| G-2       | Communication   | Corridor                                     | CM<br>PL   | D         |                  |
| G-2       | Gymnasiu<br>m   | Corridor                                     | PLSC       | D<br>S    |                  |
|           | 111             |  | CM         | D         |                  |
| G-2A      | Gymnasiu        | Storage                                      | PL         | D         | Elbows           |
|           | m               |  | PLSC       | S         |                  |
|           |                 |  | CM         | D         |                  |
|           |                 |  | TSI        | D         |                  |
| G-2B      | Gymnasiu        | Supply                                       | PL         | D         |                  |
|           | m               |  | PLSC       | S         |                  |
| G 6       |                 | G  | CM         | D         |                  |
| G-3       | Gymnasiu        | Corridor                                     | PL         | D         |                  |
|           | m               |  | PLSC<br>CM | S<br>D    |                  |
|           | <u>i</u>        | <u> 1                                   </u> | CIVI       | ען        |                  |

TABLE F-2B
ASBESTOS-CONTAINING BUILDING MATERIALS VISUAL ASSESSMENT

SWITZER COMPLEX

|      |               |           | Suspect    | Condition<br>Assessme |                  |
|------|---------------|-----------|------------|-----------------------|------------------|
|      |               |           | Material   | nt                    |                  |
| Room | Floor         | Area      | Code       | (S, D, G)             | Comments         |
| G-3A | Gymnasiu      | Storage   | PL         | D                     |                  |
|      | m             |           | PLSC       | S                     |                  |
| C an |               | D 4       | CM         | D                     |                  |
| G-3B | Gymnasiu      | Bathroom  | PL<br>PLSC | D<br>S                |                  |
|      | m             |           | CRT        | D                     |                  |
| G-4  | Gymnasiu      | Dance     | PL         | D                     | Elbows           |
| 0 1  | m             | Bunce     | PLSC       | S                     | Lioows           |
|      |               |           | CHB        | G                     |                  |
|      |               |           | TSI        | D                     |                  |
| G-4A | Gymnasiu      | Storage   | PL         | D                     |                  |
|      | m             |           | PLSC       | S                     |                  |
|      |               |           | CM         | D                     |                  |
| G-5  | Gymnasiu      | Band      | CT         | S                     | Elbows           |
|      | m             |           | CA         | S                     |                  |
|      |               |           | CHB        | S                     |                  |
| G-5A | Gymnasiu      | Storogo   | TSI<br>PL  | S<br>S                |                  |
| G-3A | m             | Storage   | PLSC       | S                     |                  |
|      | ""            |           | TSI        | S                     |                  |
| G-5B | Gymnasiu      | Office    | CT         | S                     |                  |
|      | m             |           | CA         | S                     |                  |
| G-6  | Gymnasiu      | Storage   | CT         | S                     | 12x12 Floor tile |
|      | m             | _         | FT         | S                     |                  |
| G-6A | Gymnasiu      | Storage   | CT         | S                     | 12x12 Floor tile |
|      | m             |           | FT         | S                     |                  |
| G-7  | Gymnasiu      | Music     | CT         | S                     | 12x12 Floor tile |
|      | m             |           | FT         | S                     |                  |
| C 7A | Communica     | Classt    | CM         | S<br>S                |                  |
| G-7A | Gymnasiu<br>m | Closet    | CM         | 3                     |                  |
| G-8  | Gymnasiu      | Bathroom  | PL         | D                     |                  |
|      | m             | Danifooni | PLSC       | S                     |                  |
|      | 1             |           | CM         | D                     |                  |
| G-9  | Gymnasiu      | Corridor  | PL         | S                     | 12x12 Floor tile |
|      | m             |           | PLSC       | S                     |                  |
|      |               |           | CBM        | S                     |                  |
|      |               |           | FTW        | S                     |                  |
| G-10 | Gymnasiu      | Office    | PL         | S                     | 12x12 Floor tile |
|      | m             |           | PLSC       | S                     | Elbows           |
|      |               |           | CBM        | S                     |                  |
|      |               |           | FTW        | S<br>S                |                  |
|      |               |           | TSI        | <u>s</u>              |                  |

ASBESTOS-CONTAINING BUILDING MATERIALS VISUAL ASSESSMENT SWITZER COMPLEX

|            |                          |                 | Suspect    | Condition<br>Assessme |  |
|------------|--------------------------|-----------------|------------|-----------------------|--|
| D          | T21                      | A               | Material   | nt                    | G                                      |
| Room<br>G- | <b>Floor</b><br>Gymnasiu | Area<br>Costume | Code<br>PL | (S, D, G)<br>S        | Comments 12x12 Floor tile              |
| 10A        | m                        | Costume         | PLSC       | S                     | 12x12 Floor tile                       |
| 10/1       | 111                      |                 | CBM        | S                     |  |
|            |                          |                 | FTW        | S                     |  |
|            |                          |                 | TSI        | S                     |  |
| B-1        | Basement                 | Storage         | FT         | D to S                | Various Colors and Sizes of Floor tile |
| B-1A       | Basement                 | Storage         | CM         |                       | Elbows                                 |
| B-2        | Basement                 | Boiler          | PL         |                       |  |
| B-3        | Basement                 | Fan             | PLSC       |                       |  |
| B-4        | Basement                 | Storage         | TSI        |                       |  |
| B-4A       | Basement                 | Storage         |            |                       |  |
| B-5        | Basement                 | Locker          | 1          |                       |  |
| B-5A       | Basement                 | Bathroom        |            |                       |  |
| B-5B       | Basement                 | Shower          | 1          |                       |  |
| B-6        | Basement                 | Corridor        |            |                       |  |
| B-6A       | Basement                 | Corridor        |            |                       |  |
| B-6B       | Basement                 | Custodian       |            |                       |  |
| B-7        | Basement                 | Corridor        |            |                       |  |
| B-8        | Basement                 | Locker          |            |                       |  |
| B-8A       | Basement                 | Bathroom        |            |                       |  |
| B-8B       | Basement                 | Drying          |            |                       |  |
| B-8C       | Basement                 | Shower          |            |                       |  |
| B-9        | Basement                 | Balcony         |            |                       |  |
| B-10       | Basement                 | Pool            |            |                       |  |
| B-11       | Basement                 | Corridor        | CT         | S                     | 12x12 Floor tile                       |
| D 10       | D .                      | G 11            | FT         | D                     |  |
| B-12       | Basement                 | Corridor        | PL<br>PLSC | D                     |  |
|            |                          |                 | CBM        | S<br>D                |  |
| B-12A      | Basement                 | Storage         | PL         | D                     |  |
| D-12A      | Dasement                 | Storage         | PLSC       | S                     |  |
|            |                          |                 | CM         | D                     |  |
| B-12A      | Basement                 | Storage         | PL         | D                     |  |
| D 12/1     | Basement                 | Storage         | PLSC       | S                     |  |
|            |                          |                 | CM         | D                     |  |
| B-13       | Basement                 | Corridor        | PL         | D                     | 12x12 Floor tile                       |
|            |                          |                 | PLSC       | S                     |  |
|            |                          |                 | CBM        | D                     |  |
|            |                          |                 | CT         | S                     |  |
|            |                          |                 | FT         | S                     |  |
| B-13A      | Basement                 | Electrical      | PL         | D                     |  |
|            |                          |                 | PLSC       | S                     |  |
|            |                          |                 | CM         | D                     |  |

**TABLE F-2B** 

|       |          |          |                     | Condition |                  |
|-------|----------|----------|---------------------|-----------|------------------|
|       |          |          | C a a a4            | Assessme  |                  |
|       |          |          | Suspect<br>Material | nt        |                  |
| Room  | Floor    | Area     | Code                | (S, D, G) | Comments         |
| B-13B | Basement | Storage  | CM                  | D         | Comments         |
| B-13B |          |          | CM                  | D         | 20 Monitors      |
| B-14  | Basement | Shop     | CBM                 |           |                  |
|       |          |          | CBM                 | D<br>D    | Elbows           |
|       |          |          | TSI                 | D         |                  |
| D 144 | D        | Office   | CM                  | D         | 10 M - 1'4 - 11  |
| B-14A | Basement |          |                     |           | 10 Monitors      |
| B-14B | Basement | Storage  | CM                  | D         | 10 10 77         |
| B-14C | Basement | Storage  | CM                  | D         | 12x12 Floor tile |
|       |          |          | CBM                 | D         |                  |
|       |          |          | FTW                 | D         |                  |
| B-15  | Basement | Bathroom | PL                  | D         |                  |
|       |          |          | PLSC                | S         |                  |
|       |          |          | CM                  | D         |                  |
| B-16  | Basement | Corridor | CM                  | D         | Elbows           |
|       |          |          | TSI                 | D         |                  |
| B-17  | Basement | Clay     | CT                  | S         | 12x12 Floor tile |
|       |          |          | DW                  | S         |                  |
|       |          |          | JC                  | S         |                  |
|       |          |          | FT                  | S         |                  |
| B-17A | Basement | Storage  | PL                  | D         | 12x12 Floor tile |
|       |          |          | PLSC                | S         |                  |
|       |          |          | FT                  | D         |                  |
|       |          |          | CA                  | D         |                  |
| B-17B | Basement | Storage  | PL                  | D         | 12x12 Floor tile |
|       |          | _        | PLSC                | S         |                  |
|       |          |          | FT                  | D         |                  |
| B-17C | Basement | Kiln     | PL                  | D         | 12x12 Floor tile |
|       |          |          | PLSC                | S         |                  |
|       |          |          | FT                  | D         |                  |
| Tunne | Tunnel   | Tunnel   | CM                  | D         | Elbows           |
| ls    |          |          | TSI                 | D         |                  |

#### **Notes:**

CA Carpet Adhesive CBM Cove Base Mastic CHB Chalkboard

CM Cementiteous Material

CRT Ceramic Tile
CT Ceiling Tile
D Debris
DW Drywall

JC Joint Compound

PL Plaster

Plaster
Plaster Skim Coat
Roof Caulking
Roof Paper
Roof Tar
Sheet Vinyl
Thermal System Insulation
Window Caulking
Window Glazing PLSC RC RP RT SV

TSI

WC WG

### **TABLE F-3A**

# MOLD-IMPACTED MATERIALS VISUAL ASSESSMENT SWITZER ANNEX

|      |              | Visible Mold | Location in Room | Condition  |          |
|------|--------------|--------------|------------------|------------|----------|
| Room | Floor        | Y/NO         | (N,E,S,W)        | Assessment | Comments |
| A-1  | Attic        | NO           |                  |            |          |
| A-2  | Attic        | NO           |                  |            |          |
| A-3  | Attic        | NO           |                  |            |          |
| 200  | Second Floor | NO           |                  |            |          |
| 200A | Second Floor | NO           |                  |            |          |
| 201  | Second Floor | NO           |                  |            |          |
| 201A | Second Floor | NO           |                  |            |          |
| 201B | Second Floor | NO           |                  |            |          |
| 201C | Second Floor | NO           |                  |            |          |
| 201D | Second Floor | NO           |                  |            |          |
| 202  | Second Floor | NO           |                  |            |          |
| 202A | Second Floor | NO           |                  |            |          |
| 202B | Second Floor | NO           |                  |            |          |
| 202C | Second Floor | NO           |                  |            |          |
| 202D | Second Floor | NO           |                  |            |          |
| 203  | Second Floor | NO           |                  |            |          |
| 203A | Second Floor | NO           |                  |            |          |
| 203B | Second Floor | NO           |                  |            |          |
| 203C | Second Floor | NO           |                  |            |          |
| 203D | Second Floor | NO           |                  |            |          |
| 204  | Second Floor | NO           |                  |            |          |
| 204A | Second Floor | NO           |                  |            |          |
| 204B | Second Floor | NO           |                  |            |          |
| 204C | Second Floor | NO           |                  |            |          |
| 204D | Second Floor | NO           |                  |            |          |
| 205  | Second Floor | NO           |                  |            |          |
| 205A | Second Floor | NO           |                  |            |          |
| 205B | Second Floor | NO           |                  |            |          |
| 205C | Second Floor | NO           |                  |            |          |
| 205D | Second Floor | NO           |                  |            |          |
| 206  | Second Floor | NO           |                  |            |          |
| 207  | Second Floor | NO           |                  |            |          |
| 208  | Second Floor | NO           |                  |            |          |
| 209  | Second Floor | NO           |                  |            |          |
| 210  | Second Floor | NO           |                  |            |          |
| 211  | Second Floor | NO           |                  |            |          |
| 212  | Second Floor | NO           |                  |            |          |
| S-1  | Second Floor | NO           |                  |            |          |
| S-2  | Second Floor | NO           |                  |            |          |
| 100  | First Floor  | NO           |                  |            |          |
| 100A | First Floor  | NO           |                  |            |          |
| 100B | First Floor  | NO           |                  |            |          |
| 101  | First Floor  | NO           |                  |            |          |

#### **TABLE F-3A**

### MOLD-IMPACTED MATERIALS VISUAL ASSESSMENT SWITZER ANNEX

|         |             | Visible Mold | Location in Room | Condition  |          |
|---------|-------------|--------------|------------------|------------|----------|
| Room    | Floor       | Y/NO         | (N,E,S,W)        | Assessment | Comments |
| 101A    | First Floor | NO           | ( ) ) ( ) ( )    |            |          |
| 101B    | First Floor | NO           |                  |            |          |
| 102     | First Floor | NO           |                  |            |          |
| 102A    | First Floor | NO           |                  |            |          |
| 102B    | First Floor | NO           |                  |            |          |
| 102C    | First Floor | NO           |                  |            |          |
| 102D    | First Floor | NO           |                  |            |          |
| 103     | First Floor | NO           |                  |            |          |
| 103A    | First Floor | NO           |                  |            |          |
| 103B    | First Floor | NO           |                  |            |          |
| 103C    | First Floor | NO           |                  |            |          |
| 103D    | First Floor | NO           |                  |            |          |
| 104     | First Floor | NO           |                  |            |          |
| 104A    | First Floor | NO           |                  |            |          |
| 104B    | First Floor | NO           |                  |            |          |
| 104C    | First Floor | NO           |                  |            |          |
| 104D    | First Floor | NO           |                  |            |          |
| 105     | First Floor | NO           |                  |            |          |
| 105A    | First Floor | NO           |                  |            |          |
| 105B    | First Floor | NO           |                  |            |          |
| 105C    | First Floor | NO           |                  |            |          |
| 105D    | First Floor | NO           |                  |            |          |
| 106     | First Floor | NO           |                  |            |          |
| 106A    | First Floor | NO           |                  |            |          |
| 106B    | First Floor | NO           |                  |            |          |
| 106C    | First Floor | NO           |                  |            |          |
| 106D    | First Floor | NO           |                  |            |          |
| 107     | First Floor | NO           |                  |            |          |
| 107A    | First Floor | NO           |                  |            |          |
| 107B    | First Floor | NO           |                  |            |          |
| 108     | First Floor | NO           |                  |            |          |
| 109     | First Floor | NO           |                  |            |          |
| 110     | First Floor | NO           |                  |            |          |
| 111     | First Floor | NO           |                  |            |          |
| 112     | First Floor | NO           |                  |            |          |
| 113     | First Floor | NO           |                  |            |          |
| 114     | First Floor | NO           |                  |            |          |
| 115     | First Floor | NO           |                  |            |          |
| 116     | First Floor | NO           |                  |            |          |
| S-1     | First Floor | NO           |                  |            |          |
| S-2     | First Floor | NO           |                  |            |          |
| S-3     | First Floor | NO           |                  |            |          |
| Tunnels |             | NO           |                  |            |          |

#### **Notes:**

E East

Not Applicable North South NA

N S W West

#### **TABLE F-3B**

# MOLD-IMPACTED MATERIALS VISUAL ASSESSMENT SWITZER COMPLEX

|                       |              | Visible     | Location in Doom           | Condition  |                      |
|-----------------------|--------------|-------------|----------------------------|------------|----------------------|
| Room                  | Floor        | Mold<br>Y/N | Location in Room (N,E,S,W) | Assessment | Comments             |
| WA001                 | Attic        | NO          | (11,12,0, 11)              | Assessment | Comments             |
| WA001<br>WA002        | Attic        | NO          |                            |            |                      |
| WA-3                  | Attic        | NO          |                            |            |                      |
| 301                   | Third Floor  | NO          |                            |            |                      |
| 301A                  | Third Floor  | NO          |                            |            |                      |
| 302                   | Third Floor  | NO          |                            |            |                      |
| 303                   | Third Floor  | NO          |                            |            |                      |
| 304                   | Third Floor  | NO          |                            |            |                      |
| 305                   | Third Floor  | NO          |                            |            |                      |
| 306                   | Third Floor  | NO          |                            |            |                      |
| 307                   | Third Floor  | NO          |                            |            |                      |
| 308                   | Third Floor  | NO          |                            |            |                      |
| 309                   | Third Floor  | NO          |                            |            |                      |
| 310                   | Third Floor  | NO          |                            |            |                      |
| 311 - property room   | Third Floor  | NO          |                            |            |                      |
| 312 - bathroom        | Third Floor  | NO          |                            |            |                      |
| 312A - bathroom entry | Third Floor  | NO          |                            |            |                      |
| 313                   | Third Floor  | NO          |                            |            |                      |
| 313A                  | Third Floor  | NO          |                            |            |                      |
| 314                   | Third Floor  | NO          |                            |            |                      |
| 314A                  | Third Floor  | NO          |                            |            |                      |
| 315                   | Third Floor  | NO          |                            |            |                      |
| 315A                  | Third Floor  | NO          |                            |            |                      |
| 316                   | Third Floor  | NO          |                            |            |                      |
| SA-1                  | Third Floor  | N/A         |                            |            |                      |
| SA-2                  | Third Floor  | N/A         |                            |            |                      |
| SA-3                  | Third Floor  | N/A         |                            |            |                      |
| WA-2                  | Third Floor  | N/A         |                            |            |                      |
| SA-4                  | Third Floor  | NO          |                            |            |                      |
| FA-2                  | Third Floor  | NO          |                            |            |                      |
| 317 - Main Hall       | Third Floor  | NO          |                            |            |                      |
| 319 - storage room    | Third Floor  | NO          |                            |            |                      |
| S-8 - stairwell       | Third Floor  | NO          |                            |            |                      |
| 9                     | Second Floor | NO          |                            |            |                      |
| 9A                    | Second Floor | NO          |                            |            |                      |
| 9B                    | Second Floor | NO          |                            |            |                      |
| 10                    | Second Floor | NO          |                            |            |                      |
| 10A                   | Second Floor | NO          |                            |            |                      |
| 11                    | Second Floor | NO          |                            |            |                      |
| 11A                   | Second Floor | NO          |                            |            |                      |
| 11B                   | Second Floor | NO          |                            |            |                      |
| 12                    | Second Floor | Y           | All walls                  | light      | gray growth observed |

|      |              | Visible     |                            |                         |                      |
|------|--------------|-------------|----------------------------|-------------------------|----------------------|
| Room | Floor        | Mold<br>Y/N | Location in Room (N,E,S,W) | Condition<br>Assessment | Comments             |
| 12A  | Second Floor | Y           | All walls                  | light                   | gray growth observed |
| 13   | Second Floor | NO          | 7 HI Walls                 | light                   | gray growar observed |
| 13A  | Second Floor | NO          |                            |                         |                      |
| 14   | Second Floor | Y           | All walls                  | light                   | gray growth observed |
| 14A  | Second Floor | Y           | All walls                  | light                   | gray growth observed |
| 15   | Second Floor | Y           | All walls                  | light                   | gray growth observed |
| 15A  | Second Floor | Y           | All walls                  | light                   | gray growth observed |
| 16   | Second Floor | Y           | All walls                  | light                   | gray growth observed |
| 16A  | Second Floor | Y           | All walls                  | light                   | gray growth observed |
| 17   | Second Floor | NO          |                            |                         |                      |
| 17A  | Second Floor | NO          |                            |                         |                      |
| 18   | Second Floor | Y           | All walls                  | light                   | gray growth observed |
| 18A  | Second Floor | Y           | All walls                  | light                   | gray growth observed |
| 19   | Second Floor | Y           | All walls                  | light                   | gray growth observed |
| 20   | Second Floor | Y           | All walls                  | light                   | gray growth observed |
| 20A  | Second Floor | Y           | All walls                  | light                   | gray growth observed |
| 21   | Second Floor | NO          |                            |                         |                      |
| 21A  | Second Floor | NO          |                            |                         |                      |
| SS-1 | Second Floor | Y           | All walls                  | light                   | gray growth observed |
| SS-3 | Second Floor | NO          |                            |                         |                      |
| SS-4 | Second Floor | NO          |                            |                         |                      |
| SS-5 | Second Floor | NO          |                            |                         |                      |
| 131  | Second Floor | NO          |                            |                         |                      |
| 132  | Second Floor | NO          |                            |                         |                      |
| 201  | Second Floor | NO          |                            |                         |                      |
| 201A | Second Floor | NO          |                            |                         |                      |
| 202  | Second Floor | NO          |                            |                         |                      |
| 203  | Second Floor | NO          |                            |                         |                      |
| 204  | Second Floor | NO          |                            |                         |                      |
| 205  | Second Floor | NO          |                            |                         |                      |
| 206  | Second Floor | NO          |                            |                         |                      |
| 207  | Second Floor | NO          |                            |                         |                      |
| 208  | Second Floor | NO          |                            |                         |                      |
| 209  | Second Floor | NO          |                            |                         |                      |
| 209A | Second Floor | NO          |                            |                         |                      |
| 210  | Second Floor | NO          |                            |                         |                      |
| 211  | Second Floor | NO          |                            | <del> </del>            |                      |
| 212  | Second Floor | NO          |                            |                         |                      |
| 212A | Second Floor | NO          |                            | <del> </del>            |                      |
| 213  | Second Floor | NO          |                            | <del> </del>            |                      |
| 213A | Second Floor | NO          |                            |                         |                      |
| 214  | Second Floor | NO          |                            |                         |                      |
| 215  | Second Floor | NO          |                            |                         |                      |

|                 |                            | Visible  |                  |              |                      |
|-----------------|----------------------------|----------|------------------|--------------|----------------------|
|                 |                            | Mold     | Location in Room | Condition    |                      |
| Room            | Floor                      | Y/N      | (N,E,S,W)        | Assessment   | Comments             |
| 215A            | Second Floor               | NO       | (11,25,5,11)     | TISSESSITEIT | Comments             |
| 216             | Second Floor               | NO       |                  |              |                      |
| 217             | Second Floor               | NO       |                  |              |                      |
| 217A            | Second Floor               | NO       |                  |              |                      |
| 218             | Second Floor               | NO       |                  |              |                      |
| S-8 - stairwell | Second Floor               | NO       |                  |              |                      |
| S-4 -stairwell  | Second Floor               | NO       |                  |              |                      |
| 001             | First Floor                | NO       |                  |              |                      |
| 001A            | First Floor                | NO       |                  |              |                      |
| 002             | First Floor                | NO       |                  |              |                      |
| 003             | First Floor                | NO       |                  |              |                      |
| 003A            | First Floor                | NO       |                  |              |                      |
| 004             | First Floor                | NO       |                  |              |                      |
| 004A            | First Floor                | NO       |                  |              |                      |
| 005             | First Floor                | NO       |                  |              |                      |
| 005A            | First Floor                | NO       |                  |              |                      |
| 006             | First Floor                | NO       |                  |              |                      |
| 006A            | First Floor                | NO       |                  |              |                      |
| 007             | First Floor                | Y        | All walls        | light        | gray growth observed |
| 007<br>007A     | First Floor                | Y        | All walls        | light        | gray growth observed |
| 008             | First Floor                | Y        | All walls        | light        | gray growth observed |
| 008<br>008A     | First Floor                | Y        | All walls        | light        | gray growth observed |
| 009             | First Floor                | NO       | All walls        | light        | gray growth observed |
| 009<br>009A     | First Floor                | NO       |                  |              |                      |
| 010             | First Floor                | NO       |                  |              |                      |
| 011             | First Floor                | NO       |                  |              |                      |
| 012             | First Floor                | NO       |                  |              |                      |
| 013             | First Floor                | NO       |                  |              |                      |
| 014             | First Floor                | NO       |                  |              |                      |
| 015             | First Floor                | NO       |                  |              |                      |
| 016             | First Floor                | NO       |                  |              |                      |
| 017             | First Floor                | NO       |                  |              |                      |
| 018             | First Floor                | NO       |                  |              |                      |
| 019             | First Floor                | NO       |                  |              |                      |
| 020             | First Floor                | NO       |                  |              |                      |
| 020             | First Floor                | NO       |                  |              |                      |
| 021             | First Floor                | NO       |                  |              |                      |
| 023             | First Floor First Floor    | NO       |                  | +            |                      |
| 023             | First Floor<br>First Floor | NO       |                  |              |                      |
| 024             |                            | NO       |                  |              |                      |
|                 | First Floor                |          |                  |              |                      |
| 026             | First Floor                | NO<br>NO |                  |              |                      |
| 027             | First Floor                | NO       |                  |              |                      |
| 027A            | First Floor                | NO       |                  |              |                      |

|                         |             | Visible |                  |            |                      |
|-------------------------|-------------|---------|------------------|------------|----------------------|
|                         |             | Mold    | Location in Room | Condition  |                      |
| Room                    | Floor       | Y/N     | (N,E,S,W)        | Assessment | Comments             |
| 027B                    | First Floor | NO      |                  |            |                      |
| 028                     | First Floor | NO      |                  |            |                      |
| 029                     | First Floor | NO      |                  |            |                      |
| 030                     | First Floor | NO      |                  |            |                      |
| 031                     | First Floor | NO      |                  |            |                      |
| SS-1                    | First Floor | Y       | All walls        | light      | gray growth observed |
| SS-3                    | First Floor | NO      |                  |            |                      |
| SS-4                    | First Floor | NO      |                  |            |                      |
| SS-5                    | First Floor | NO      |                  |            |                      |
| 103                     | First Floor | NO      |                  |            |                      |
| 103A                    | First Floor | NO      |                  |            |                      |
| 103B                    | First Floor | NO      |                  |            |                      |
| 104                     | First Floor | NO      |                  |            |                      |
| 105                     | First Floor | NO      |                  |            |                      |
| 106                     | First Floor | NO      |                  |            |                      |
| 107                     | First Floor | Y       | All walls        | light      | gray growth observed |
| 107A                    | First Floor | Y       | All walls        | light      | gray growth observed |
| 108                     | First Floor | Y       | All walls        | light      | gray growth observed |
| 109                     | First Floor | NO      |                  |            |                      |
| 110                     | First Floor | NO      |                  |            |                      |
| 111                     | First Floor | NO      |                  |            |                      |
| 112                     | First Floor | NO      |                  |            |                      |
| 112A                    | First Floor | NO      |                  |            |                      |
| 114 - bathroom          | First Floor | NO      |                  |            |                      |
| 115 - entry to bathroom | First Floor | NO      |                  |            |                      |
| 116                     | First Floor | NO      |                  |            |                      |
| 117                     | First Floor | NO      |                  |            |                      |
| 118                     | First Floor | NO      |                  |            |                      |
| 119                     | First Floor | NO      |                  |            |                      |
| 120                     | First Floor | NO      |                  |            |                      |
| 120A                    | First Floor | NO      |                  |            |                      |
| 121                     | First Floor | NO      |                  |            |                      |
| 122                     | First Floor | NO      |                  |            |                      |
| 123                     | First Floor | NO      |                  |            |                      |
| 124                     | First Floor | NO      |                  |            |                      |
| 125                     | First Floor | NO      |                  |            |                      |
| 126                     | First Floor | NO      |                  |            |                      |
| 127                     | First Floor | NO      |                  |            |                      |
| 128                     | First Floor | NO      |                  |            |                      |
| 129                     | First Floor | NO      |                  |            |                      |
| 130                     | First Floor | NO      |                  |            |                      |

| Room            | Floor                     | Visible<br>Mold<br>Y/N | Location in Room<br>(N,E,S,W) | Condition<br>Assessment  | Comments  |
|-----------------|---------------------------|------------------------|-------------------------------|--------------------------|---|
| 131             | First Floor               | Y                      | East wall and ceiling         | moderate<br>black growth | ceiling tiles that have collapsed to the floor have moderate black growth |
| 132             | First Floor               | Y                      | Ceiling                       | light                    | light rust  |
| 133             | First Floor               | Y                      | Ceiling                       | light                    | light rust  |
| WA-1            | First Floor               | NO                     |                               |                          |   |
| S-4             | First Floor               | Y                      | All walls                     | heavy                    | gray growth observed on all painted walls                                 |
| S-8 - stairwell | First Floor               | Y                      | All walls                     | heavy                    | gray growth observed on all painted walls                                 |
| SG-1            | Ground Floor              | Y                      | All walls                     | heavy                    | gray growth observed on all painted walls                                 |
| SG-1A           | Ground Floor              | Y                      | All walls                     | heavy                    | gray growth observed on all painted walls                                 |
| SG-2            | Ground Floor              | NO                     |                               |                          |   |
| SG-3            | Ground Floor              | NO                     |                               |                          |   |
| SG-4            | Ground Floor              | NO                     |                               |                          |   |
| SG-5            | Ground Floor              | NO                     |                               |                          |   |
| SG-5A           | Ground Floor              | NO                     |                               |                          |   |
| SG-6            | Ground Floor              | NO                     |                               |                          |   |
| SG-7            | Ground Floor              | NO                     |                               |                          |   |
| SG-8            | Ground Floor              | NO                     |                               |                          |   |
| SG-8A           | Ground Floor              | Y                      | All walls                     | light                    | gray growth observed  |
| SG-8B           | Ground Floor              | Y                      | All walls                     | light                    | gray growth observed  |
| SG-9            | Ground Floor              | NO                     |                               |                          |   |
| SG-10           | Ground Floor              | NO                     |                               |                          |   |
| SG-11           | Ground Floor              | NO                     |                               |                          |   |
| SG-12<br>SG-13  | Ground Floor Ground Floor | NO<br>NO               |                               |                          |   |
| SG-13<br>SG-14  | Ground Floor Ground Floor | NO                     |                               |                          |   |
| SG-14<br>SG-15  | Ground Floor              | NO                     |                               |                          |   |
| SG-16           | Ground Floor              | NO                     |                               |                          |   |
| SG-16A          | Ground Floor              | NO                     |                               |                          |   |
| SG-16B          | Ground Floor              | NO                     |                               |                          |   |
| SG-16C          | Ground Floor              | NO                     |                               |                          |   |
| SG-17           | Ground Floor              | NO                     |                               |                          |   |
| SG-17A          | Ground Floor              | NO                     |                               |                          |   |
| SG-17B          | Ground Floor              | NO                     |                               |                          |   |
| B-2             | Ground Floor              | Y                      | Ceiling                       | light                    | peg board   |
| G-1             | Ground Floor              | Y                      | East and south walls          | heavy                    | black growth observed<br>on walls   |
| G-4             | Ground Floor              | Y                      | All walls                     | heavy                    | black growth observed on walls  |

|                      |              | Visible<br>Mold | Location in Room           | Condition  |                                |
|----------------------|--------------|-----------------|----------------------------|------------|--------------------------------|
| Room                 | Floor        | Y/N             | (N,E,S,W)                  | Assessment | Comments                       |
| WG-1                 | Ground Floor | Y               | All walls                  | heavy      | black growth observed on walls |
| WG-2                 | Ground Floor | Y               | All walls                  | heavy      | black growth observed on walls |
| WG-3                 | Ground Floor | Y               | All walls                  | heavy      | black growth observed on walls |
| WG-4                 | Ground Floor | Y               | All walls                  | heavy      | black growth observed on walls |
| WG-5                 | Ground Floor | Y               | All walls                  | heavy      | black growth observed on walls |
| WG-6                 | Ground Floor | Y               | All walls                  | heavy      | black growth observed on walls |
| WG-6A - under stairs | Ground Floor | Y               | All walls                  | heavy      | black growth observed on walls |
| WG-7                 | Ground Floor | Y               | East and center of ceiling | heavy      | black growth observed on walls |
| WG-8                 | Ground Floor | NO              |                            |            |                                |
| WG-9                 | Ground Floor | NO              |                            |            |                                |
| WG-10                | Ground Floor | NO              |                            |            |                                |
| WG-11                | Ground Floor | NO              |                            |            |                                |
| WG-12                | Ground Floor | NO              |                            |            |                                |
| WG-13                | Ground Floor | NO              |                            |            |                                |
| WG-14                | Ground Floor | NO              |                            |            |                                |
| WG-15                | Ground Floor | NO              |                            |            |                                |
| WG-16                | Ground Floor | NO              |                            |            |                                |
| WG-17                | Ground Floor | NO              |                            |            |                                |
| WG-18                | Ground Floor | NO              |                            |            |                                |
| WG-19                | Ground Floor | NO              |                            |            |                                |
| WG-20                | Ground Floor | NO              |                            |            |                                |
| WG-21                | Ground Floor | NO              |                            |            |                                |
| WG-22                | Ground Floor | NO              |                            |            |                                |
| WG-23                | Ground Floor | Y               | All walls                  | heavy      | black growth observed on walls |
| WG-24                | Ground Floor | NO              |                            |            |                                |
| WG-25                | Ground Floor | NO              |                            |            |                                |
| WG-26                | Ground Floor | Y               | All walls                  | heavy      | black growth observed on walls |
| WG-27                | Ground Floor | NO              |                            |            |                                |
| WG-28                | Ground Floor | NO              |                            |            |                                |
| WG-29                | Ground Floor | Y               | All walls                  | heavy      | black growth observed on walls |
| WG-30                | Ground Floor | Y               | All walls                  | heavy      | black growth observed on walls |
| WG-31                | Ground Floor | NO              |                            |            |                                |

|      |              | Visible |                                |            |   |
|------|--------------|---------|--------------------------------|------------|---|
|      |              | Mold    | Location in Room               | Condition  |   |
| Room | Floor        | Y/N     | (N,E,S,W)                      | Assessment | Comments  |
| FE-1 | Ground Floor | NO      |                                |            |   |
| FE-2 | Ground Floor | NO      |                                |            |   |
| S-2  | Ground Floor | NO      |                                |            |   |
| S-4  | Ground Floor | NO      |                                |            |   |
| S-6  | Ground Floor | NO      |                                |            |   |
| S-7  | Ground Floor | NO      |                                |            |   |
| S-8  | Ground Floor | NO      |                                |            |   |
| SS-1 | Ground Floor | NO      |                                |            |   |
| SS-2 | Ground Floor | NO      |                                |            |   |
| SS-3 | Ground Floor | NO      |                                |            |   |
| SS-4 | Ground Floor | NO      |                                |            |   |
| SS-5 | Ground Floor | NO      |                                |            |   |
| B-1  | Gymnasium    | NO      |                                |            |   |
| B-2  | Gymnasium    | NO      |                                |            |   |
| G-1  | Gymnasium    | Y       | Wooden Doors - at ground level | moderate   | gray growth observed<br>on all painted walls, of<br>gymnasium |
| G-1A | Gymnasium    | Y       | All walls                      | heavy      | gray growth observed on all painted walls                     |
| G-1B | Gymnasium    | Y       | All walls                      | heavy      | gray growth observed on all painted walls                     |
| G-1C | Gymnasium    | Y       | All walls                      | heavy      | gray growth observed<br>on all drywall walls                  |
| G-2  | Gymnasium    | Y       | on handrail                    | heavy      | white growth observed   |
| G-2A | Gymnasium    | Y       | on door                        | heavy      | gray growth observed  |
| G-2B | Gymnasium    | Y       | All walls                      | moderate   | gray growth observed  |
| G-3  | Gymnasium    | NO      |                                |            |   |
| G-3A | Gymnasium    | NO      |                                |            |   |
| G-3B | Gymnasium    | Y       | All walls                      | moderate   | black growth observed on walls                                |
| G-4  | Gymnasium    | NO      |                                |            |   |
| G-4A | Gymnasium    | NO      |                                |            |   |
| G-5  | Gymnasium    | Y       | All walls                      | heavy      | extreme black growth observed on walls                        |
| G-5A | Gymnasium    | Y       | All walls                      | heavy      | extreme black growth observed on walls                        |
| G-5B | Gymnasium    | Y       | All walls                      | heavy      | extreme black growth observed on walls                        |
| G-6  | Gymnasium    | Y       | All walls                      | heavy      | extreme black growth observed on walls                        |
| G-6A | Gymnasium    | Y       | All walls                      | heavy      | extreme black growth observed on walls                        |
| G-7  | Gymnasium    | Y       | All walls                      | heavy      | extreme black growth observed on walls                        |

TABLE F-3B

| Room  | Floor     | Visible<br>Mold<br>Y/N | Location in Room | Condition<br>Assessment | Comments                               |
|-------|-----------|------------------------|------------------|-------------------------|--|
| Room  | F1001     | 1/1                    | (N,E,S,W)        | Assessment              |  |
| G-7A  | Gymnasium | Y                      | All walls        | heavy                   | extreme black growth observed on walls |
| G-8   | Gymnasium | Y                      | All walls        | heavy                   | extreme black growth observed on walls |
| G-9   | Gymnasium | Y                      | All walls        | heavy                   | extreme black growth observed on walls |
| G-10  | Gymnasium | Y                      | All walls        | heavy                   | extreme black growth observed on walls |
| G-10A | Gymnasium | Y                      | All walls        | heavy                   | extreme black growth observed on walls |
| G-11  | Gymnasium | Y                      | All walls        | heavy                   | extreme black growth observed on walls |
| S-2   | Gymnasium | Y                      | All walls        | heavy                   | extreme black growth observed on walls |
| S-3   | Gymnasium | Y                      | All walls        | heavy                   | gray growth observed on walls          |
| S-4   | Gymnasium | Y                      | All walls        | heavy                   | gray growth observed on walls          |
| S-5   | Gymnasium | Y                      | All walls        | heavy                   | gray growth observed on walls          |
| S-6   | Gymnasium | Y                      | All walls        | heavy                   | gray growth observed on walls          |
| S-7   | Gymnasium | Y                      | All walls        | heavy                   | gray growth observed on walls          |
| SC-7  | Gymnasium | Y                      | All walls        | heavy                   | gray growth observed on walls          |
| B-1   | Basement  | NO                     |                  |                         |  |
| B-1A  | Basement  | NO                     |                  |                         |  |
| B-2   | Basement  | NO                     |                  |                         |  |
| B-3   | Basement  | Y                      | All walls        | heavy                   | gray growth observed on walls          |
| B-4   | Basement  | Y                      | All walls        | heavy                   | gray growth observed on walls          |
| B-4A  | Basement  | Y                      | All walls        | heavy                   | gray growth observed on walls          |
| B-5   | Basement  | Y                      | All walls        | heavy                   | gray growth observed on walls          |
| B-5A  | Basement  | Y                      | All walls        | heavy                   | gray growth observed on walls          |
| B-5B  | Basement  | Y                      | All walls        | heavy                   | gray growth observed on walls          |
| B-6   | Basement  | Y                      | All walls        | heavy                   | gray growth observed on walls          |

TABLE F-3B

| Room  | Floor    | Visible<br>Mold<br>Y/N | Location in Room<br>(N,E,S,W) | Condition<br>Assessment | Comments                               |
|-------|----------|------------------------|-------------------------------|-------------------------|--|
| B-6A  | Basement | Y                      | All walls                     | heavy                   | gray growth observed on walls          |
| B-6B  | Basement | Y                      | All walls                     | heavy                   | gray growth observed on walls          |
| B-7   | Basement | Y                      | All walls                     | heavy                   | gray growth observed on walls          |
| B-8   | Basement | Y                      | All walls                     | heavy                   | gray growth observed on walls          |
| B-8A  | Basement | Y                      | All walls                     | heavy                   | gray growth observed on walls          |
| B-8B  | Basement | Y                      | All walls                     | heavy                   | gray growth observed on walls          |
| B-8C  | Basement | Y                      | All walls                     | heavy                   | gray growth observed on walls          |
| B-9   | Basement | Y                      | All walls                     | heavy                   | gray growth observed on walls          |
| B-10  | Basement | Y                      | All walls                     | heavy                   | gray growth observed on walls          |
| B-11  | Basement | Y                      | All walls                     | heavy                   | extreme black growth observed on walls |
| B-12  | Basement | Y                      | All walls                     | heavy                   | extreme black growth observed on walls |
| B-12A | Basement | Y                      | All walls                     | heavy                   | extreme black growth observed on walls |
| B-13  | Basement | Y                      | All walls                     | heavy                   | extreme black growth observed on walls |
| B-13A | Basement | Y                      | All walls                     | heavy                   | extreme black growth observed on walls |
| B-13B | Basement | Y                      | All walls                     | heavy                   | extreme black growth observed on walls |
| B-14  | Basement | Y                      | All walls                     | heavy                   | extreme black growth observed on walls |
| B-14A | Basement | Y                      | All walls                     | heavy                   | extreme black growth observed on walls |
| B-14B | Basement | Y                      | All walls                     | heavy                   | extreme black growth observed on walls |
| B-14C | Basement | Y                      | All walls                     | heavy                   | extreme black growth observed on walls |
| B-15  | Basement | Y                      | All walls                     | heavy                   | extreme black growth observed on walls |
| B-16  | Basement | Y                      | All walls                     | heavy                   | extreme black growth observed on walls |
| B-17  | Basement | Y                      | All walls                     | heavy                   | extreme black growth observed on walls |

# MOLD-IMPACTED MATERIALS VISUAL ASSESSMENT SWITZER COMPLEX

| Room    | Floor    | Visible<br>Mold<br>Y/N | Location in Room<br>(N,E,S,W) | Condition<br>Assessment | Comments                               |
|---------|----------|------------------------|-------------------------------|-------------------------|--|
| B-17A   | Basement | Y                      | All walls                     | heavy                   | extreme black growth observed on walls |
| B-17B   | Basement | Y                      | All walls                     | heavy                   | extreme black growth observed on walls |
| B-17C   | Basement | Y                      | All walls                     | heavy                   | extreme black growth observed on walls |
| S-1     | Basement | Y                      | All walls                     | heavy                   | gray growth observed on walls          |
| S-2     | Basement | Y                      | All walls                     | heavy                   | gray growth observed on walls          |
| S-3     | Basement | Y                      | All walls                     | heavy                   | gray growth observed on walls          |
| S-4     | Basement | Y                      | All walls                     | heavy                   | gray growth observed on walls          |
| S-5     | Basement | Y                      | All walls                     | heavy                   | gray growth observed on walls          |
| S-6     | Basement | Y                      | All walls                     | heavy                   | gray growth observed on walls          |
| S-7     | Basement | Y                      | All walls                     | heavy                   | gray growth observed on walls          |
| Tunnels | Tunnel   | NO                     |                               |                         |  |

#### **Notes:**

E East

NA Not Applicable N North

N North S South W West

# APPENDIX G INTERVIEW DOCUMENTATION



Name: Gil Mont, Facilities Director

Company: School District of Kansas City, Missouri (KCMSD)

Phone: 816-418-8182 Email: gmont@kcmsd.net

Interview Date: September 29, 2008

Name: Jim Bowes, Lead Project Manager-Engineering Department

Company: KCMSD Phone: (816)-418-8017

Interview Date: September 29, 2008

Name: Julie Johnson, Staff Attorney-Legal Department

Company: KCMSD Phone: (816) 418-7610 Email: jujohnso@kcmsd.net Interview Date: October 2, 2008

Name: Sherri Lewis

Company: City of Kansas City, Missouri, (KCMO) Office of Environmental Quality

Phone: (816) 513-1408

Interview Date: October 2, 2008



# APPENDIX H EDR RADIUS MAP WITH GEOCHECK® REPORT



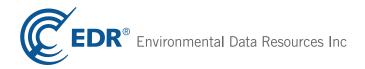
**Switzer Complex** 

1829 Madison Avenue Kansas City, MO 64108

Inquiry Number: 2317254.1s

September 15, 2008

# The EDR Radius Map™ Report with GeoCheck®



## **TABLE OF CONTENTS**

| SECTION  | PAGE       |
|--|------------|
| Executive Summary                                  | ES1        |
| Overview Map.                                      | <b>2</b>   |
| Detail Map.  | <b> 3</b>  |
| Map Findings Summary.                              | <b>4</b>   |
| Map Findings                                       | 6          |
| Orphan Summary                                     |            |
| Government Records Searched/Data Currency Tracking | GR-1       |
| GEOCHECK ADDENDUM                                  | •          |
| Physical Setting Source Addendum                   | <b>A-1</b> |
| Physical Setting Source Summary                    | A-2        |
| Physical Setting SSURGO Soil Map.                  | A-5        |
| Physical Setting Source Map                        | A-8        |
| Physical Setting Source Map Findings               | <b>A-9</b> |
| Physical Setting Source Records Searched           | A-40       |

Thank you for your business.
Please contact EDR at 1-800-352-0050
with any questions or comments.

#### **Disclaimer - Copyright and Trademark Notice**

This Report contains certain information obtained from a variety of public and other sources reasonably available to Environmental Data Resources, Inc. It cannot be concluded from this Report that coverage information for the target and surrounding properties does not exist from other sources. NO WARRANTY EXPRESSED OR IMPLIED, IS MADE WHATSOEVER IN CONNECTION WITH THIS REPORT. ENVIRONMENTAL DATA RESOURCES, INC. SPECIFICALLY DISCLAIMS THE MAKING OF ANY SUCH WARRANTIES, INCLUDING WITHOUT LIMITATION, MERCHANTABILITY OR FITNESS FOR A PARTICULAR USE OR PURPOSE. ALL RISK IS ASSUMED BY THE USER. IN NO EVENT SHALL ENVIRONMENTAL DATA RESOURCES, INC. BE LIABLE TO ANYONE, WHETHER ARISING OUT OF ERRORS OR OMISSIONS, NEGLIGENCE, ACCIDENT OR ANY OTHER CAUSE, FOR ANY LOSS OF DAMAGE, INCLUDING, WITHOUT LIMITATION, SPECIAL, INCIDENTAL, CONSEQUENTIAL, OR EXEMPLARY DAMAGES. ANY LIABILITY ON THE PART OF ENVIRONMENTAL DATA RESOURCES, INC. IS STRICTLY LIMITED TO A REFUND OF THE AMOUNT PAID FOR THIS REPORT. Purchaser accepts this Report "AS IS". Any analyses, estimates, ratings, environmental risk levels or risk codes provided in this Report are provided for illustrative purposes only, and are not intended to provide, nor should they be interpreted as providing any facts regarding, or prediction or forecast of, any environmental risk for any property. Only a Phase I Environmental Site Assessment performed by an environmental professional can provide information regarding the environmental risk for any property. Additionally, the information provided in this Report is not to be construed as legal advice.

Copyright 2008 by Environmental Data Resources, Inc. All rights reserved. Reproduction in any media or format, in whole or in part, of any report or map of Environmental Data Resources, Inc., or its affiliates, is prohibited without prior written permission.

EDR and its logos (including Sanborn and Sanborn Map) are trademarks of Environmental Data Resources, Inc. or its affiliates. All other trademarks used herein are the property of their respective owners.

A search of available environmental records was conducted by Environmental Data Resources, Inc (EDR). The report was designed to assist parties seeking to meet the search requirements of EPA's Standards and Practices for All Appropriate Inquiries (40 CFR Part 312), the ASTM Standard Practice for Environmental Site Assessments (E 1527-05) or custom requirements developed for the evaluation of environmental risk associated with a parcel of real estate.

#### TARGET PROPERTY INFORMATION

#### **ADDRESS**

1829 MADISON AVENUE KANSAS CITY, MO 64108

#### **COORDINATES**

Latitude (North): 39.090150 - 39° 5' 24.5" Longitude (West): 94.594280 - 94° 35' 39.4"

Universal Tranverse Mercator: Zone 15 UTM X (Meters): 362116.6 UTM Y (Meters): 4327782.5

Elevation: 870 ft. above sea level

#### USGS TOPOGRAPHIC MAP ASSOCIATED WITH TARGET PROPERTY

Target Property Map: 39094-A5 KANSAS CITY, MO

Most Recent Revision: 1996

#### TARGET PROPERTY SEARCH RESULTS

The target property was not listed in any of the databases searched by EDR.

#### **DATABASES WITH NO MAPPED SITES**

No mapped sites were found in EDR's search of available ("reasonably ascertainable ") government records either on the target property or within the search radius around the target property for the following databases:

#### **FEDERAL RECORDS**

NPL..... National Priority List

RCRA-TSDF...... RCRA - Transporters, Storage and Disposal

RCRA-LQG..... RCRA - Large Quantity Generators

RCRA-CESQG...... RCRA - Conditionally Exempt Small Quantity Generator

US ENG CONTROLS..... Engineering Controls Sites List

US INST CONTROL..... Sites with Institutional Controls

ERNS..... Emergency Response Notification System

HMIRS..... Hazardous Materials Information Reporting System

DOT OPS...... Incident and Accident Data US CDL..... Clandestine Drug Labs DOD...... Department of Defense Sites FUDS...... Formerly Used Defense Sites

LUCIS.....Land Use Control Information System CONSENT...... Superfund (CERCLA) Consent Decrees

ROD...... Records Of Decision UMTRA..... Uranium Mill Tailings Sites ODI...... Open Dump Inventory

DEBRIS REGION 9........... Torres Martinez Reservation Illegal Dump Site Locations

MINES..... Mines Master Index File

TRIS...... Toxic Chemical Release Inventory System

TSCA..... Toxic Substances Control Act

Act)/TSCA (Toxic Substances Control Act)

HIST FTTS..... FIFRA/TSCA Tracking System Administrative Case Listing

SSTS..... Section 7 Tracking Systems

ICIS...... Integrated Compliance Information System

PADS...... PCB Activity Database System MLTS..... Material Licensing Tracking System RADINFO...... Radiation Information Database

#### STATE AND LOCAL RECORDS

KS SHWS..... Identified Sites List

MO DEL SHWS..... Registry Sites Withdrawn or Deleted

MO SWF/LF..... Permitted Facility List

KS SWF/LF..... Directory of Sanitary Landfills, Solid Waste Transfer Stations and Collector in

Kansas

MO HIST LF..... Solid Waste Facility Database List

KS LUST..... Leaking Underground Storage Tank Data

KS AOCONCERN..... Area of Concern

KS UST...... Underground Storage Tank Data MO LAST.....Leaking Aboveground Storage Tanks KS LAST..... Leaking Aboveground Storage Tanks MO AST..... Aboveground Petroleum Storage Tanks

KS AST..... Aboveground Storage Tank Data

KS SPILLS..... Kansas Spills Database MO AUL..... Sites with Controls

KS INST CONTROL..... Institutional Controls Information

KS VCP......Identified Sites List
KS DRYCLEANERS......Registered Drycleaning Facilities

MO BROWNFIELDS..... Brownfields Site List KS BROWNFIELDS..... Identified Sites List

MO CDL..... Environmental Emergency Response System

KS CDL..... Clandestine Laboratory Data

MO RRC..... Certified Hazardous Waste Resource Recovery Facilities

MO NPDES..... Permitted Facility Listing MO AIRS..... Permit Facility Listing

#### TRIBAL RECORDS

INDIAN RESERV....... Indian Reservations
INDIAN ODI.......... Report on the Status of Open Dumps on Indian Lands
INDIAN LUST........ Leaking Underground Storage Tanks on Indian Land
INDIAN UST........ Underground Storage Tanks on Indian Land
INDIAN VCP......... Voluntary Cleanup Priority Listing

#### **SURROUNDING SITES: SEARCH RESULTS**

Surrounding sites were identified in the following databases.

Elevations have been determined from the USGS Digital Elevation Model and should be evaluated on a relative (not an absolute) basis. Relative elevation information between sites of close proximity should be field verified. Sites with an elevation equal to or higher than the target property have been differentiated below from sites with an elevation lower than the target property.

Page numbers and map identification numbers refer to the EDR Radius Map report where detailed data on individual sites can be reviewed.

Sites listed in **bold italics** are in multiple databases.

Unmappable (orphan) sites are not considered in the foregoing analysis.

#### **FEDERAL RECORDS**

CERCLIS: The Comprehensive Environmental Response, Compensation and Liability Information System contains data on potentially hazardous waste sites that have been reported to the USEPA by states, municipalities, private companies and private persons, pursuant to Section 103 of the Comprehensive Environmental Response, Compensation and Liability Act (CERCLA). CERCLIS contains sites which are either proposed to or on the National Priorities List (NPL) and sites which are in the screening and assessment phase for possible inclusion on the NPL.

A review of the CERCLIS list, as provided by EDR, and dated 07/09/2008 has revealed that there are 2 CERCLIS sites within approximately 0.5 miles of the target property.

| Lower Elevation            | Address             | Dist / Dir    | Map ID     | Page |
|----------------------------|---------------------|---------------|------------|------|
| BIRCH TELECOM STYRENE ODOR | 2115 CENTRAL AVENUE | 1/4 - 1/2 ESE | <b>-</b> · | 81   |
| PCB INC - MISSOURI         | 2100 WYANDOTTE ST   | 1/4 - 1/2 ESE |            | 110  |

CERC-NFRAP: Archived sites are sites that have been removed and archived from the inventory of CERCLIS sites. Archived status indicates that, to the best of EPA's knowledge, assessment at a site has been completed and that EPA has determined no further steps will be taken to list this site on the National Priorities List (NPL), unless information indicates this decision was not appropriate or other considerations require a recommendation for listing at a later time. This decision does not necessarily mean that there is no hazard associated with a given site; it only means that, based upon available information, the location is not judged to be a potential NPL site.

A review of the CERC-NFRAP list, as provided by EDR, and dated 12/03/2007 has revealed that there are 5 CERC-NFRAP sites within approximately 0.5 miles of the target property.

| Equal/Higher Elevation | Address        | Dist / Dir    | Map ID   | Page |
|------------------------|----------------|---------------|----------|------|
| KANTEX CORPORATION     | 1009 W 17TH ST | 1/8 - 1/4 NNW | <i>4</i> | 9    |

| Equal/Higher Elevation  | Address   | Dist / Dir  | Map ID                        | Page                           |  |
|---|---|---|-------------------------------|--------------------------------|--|
| HOLLY STREET DRUM SITE  | 1800 HOLLY ST   | 1/8 - 1/4W  | 5                             | 12                             |  |
| Lower Elevation   | Address   | Dist / Dir  | Map ID                        | Page                           |  |
| INDEPENDENT ELECTRIC MACHINERY MANLEY INC CARTER WATERS CORP. THE | 300 SOUTHWEST BLVD<br>1920 WYANDOTTE ST<br>2440 PENNWAY | <b>1/4 - 1/2 E</b><br><b>1/4 - 1/2 E</b><br>1/4 - 1/2 SSE | <b>22</b><br><b>31</b><br>E37 | <b>77</b><br><b>109</b><br>122 |  |

RCRA-SQG: RCRAInfo is EPA's comprehensive information system, providing access to data supporting the Resource Conservation and Recovery Act (RCRA) of 1976 and the Hazardous and Solid Waste Amendments (HSWA) of 1984. The database includes selective information on sites which generate, transport, store, treat and/or dispose of hazardous waste as defined by the Resource Conservation and Recovery Act (RCRA). Small quantity generators (SQGs) generate between 100 kg and 1,000 kg of hazardous waste per month.

A review of the RCRA-SQG list, as provided by EDR, and dated 08/20/2008 has revealed that there is 1 RCRA-SQG site within approximately 0.25 miles of the target property.

| Equal/Higher Elevation | Address       | Dist / Dir   | Map ID | Page |
|------------------------|---------------|--------------|--------|------|
| QUALITY HILLS CLEANERS | 606 W 17TH ST | 1/8 - 1/4 NE | 9      | 24   |

RCRA-NonGen: RCRAInfo is EPA's comprehensive information system, providing access to data supporting the Resource Conservation and Recovery Act (RCRA) of 1976 and the Hazardous and Solid Waste Amendments (HSWA) of 1984. The database includes selective information on sites which generate, transport, store, treat and/or dispose of hazardous waste as defined by the Resource Conservation and Recovery Act (RCRA). Non-Generators do not presently generate hazardous waste.

A review of the RCRA-NonGen list, as provided by EDR, and dated 08/20/2008 has revealed that there are 8 RCRA-NonGen sites within approximately 0.25 miles of the target property.

| Equal/Higher Elevation                  | Address                                | Dist / Dir                           | Map ID           | Page            |
|---|--|--------------------------------------|------------------|-----------------|
| WEST HIGH SCHOOL                        | 1810 MADISON                           | 0 - 1/8 N                            | 1                | 6               |
| KANTEX CORPORATION                      | 1009 W 17TH ST                         | 1/8 - 1/4NNW                         | 4                | 9               |
| JOSEPH MANGIARACINA                     | 712 W 17TH                             | 1/8 - 1/4NNE                         | 6                | 13              |
| TESTING LABORATORY INC                  | 1669 JEFFERSON                         | 1/8 - 1/4 NNE                        | 10               | 26              |
| ELECTROSATIC EQUIPMENT CO INC           | 1665 JARBOE                            | 1/8 - 1/4NNW                         | 12               | 28              |
| SMITH GRIEVES COMPANY                   | 1717 WASHINGTON ST                     | 1/8 - 1/4 ENE                        | C15              | 35              |
| Lower Elevation                         | Address                                | Dist / Dir                           | Map ID           | Page            |
| YORK INTERNATIONAL<br>BOATMENS TRUST CO | <i>520 W PENNWAY</i><br>2130 JEFFERSON | <b>1/8 - 1/4 SE</b><br>1/8 - 1/4 SSE | <b>11</b><br>B13 | <b>27</b><br>29 |

US BROWNFIELDS: The EPA's listing of Brownfields properites addressed by Cooperative Agreement Recipients and Brownfields properties addressed by Targeted Brownfields Assessments

A review of the US BROWNFIELDS list, as provided by EDR, and dated 07/01/2008 has revealed that there is 1 US BROWNFIELDS site within approximately 0.5 miles of the target property.

| Lower Elevation   | Address                 | Dist / Dir | Map ID | Page |
|-------------------|-------------------------|------------|--------|------|
| WEST SIDE LIBRARY | 2017 WEST PENNWAY BLVD. | 0 - 1/8 S  | 2      | 7    |

#### STATE AND LOCAL RECORDS

MO LUST: Leaking Underground Storage Tanks.

A review of the MO LUST list, as provided by EDR, and dated 07/01/2008 has revealed that there are 17 MO LUST sites within approximately 0.5 miles of the target property.

| Equal/Higher Elevation  | Address  | Dist / Dir   | Map ID         | Page   |  |
|---|--|--|----------------|--|--|
| OFFICE/WAREHOUSE  | 1710 WASHINGTON  | 1/8 - 1/4 ENE  | C16            | 36   |  |
| Lower Elevation   | Address  | Dist / Dir   | Map ID         | Page   |  |
| J M FORREST TRUSTEE BOATMEN'<br>SARRAN AUTO LEASING (FRANK MOL<br>Date Of NFA Letter From DNR: 7/19/2002  | 2130 JEFFERSON<br>400 SOUTHWEST BLVD   | 1/8 - 1/4 SSE<br>1/4 - 1/2 ESE   | B14<br>18      | 31<br>46   |  |
| H & S SERVICE CO FAULTLESS LAUNDRY CO WEST 23RD CORPORATION PROPERTY CRAMER & CRUMLEY CLOSED BUSINESS AUTOBAHN MOTORWORKS ROTO-ROOTER SEWER DRAIN SERVIC LEE FOOD & VENDING SERVICE, IN SIX FIFTEEN INC PROPERTY Date Of NFA Letter From DNR: 8/13/1999 | 700 SW BLVD<br>330 W 19TH TERRACE<br>505-515 WEST 23RD ST<br>1800 CENTRAL<br>1704 CENTRAL<br>216 SW BLVD<br>214 W 18TH ST<br>1105 W 24TH ST<br>2437 SUMMIT | 1/4 - 1/2 S<br>1/4 - 1/2 E<br>1/4 - 1/2 SE<br>1/4 - 1/2 ENE<br>1/4 - 1/2 ENE<br>1/4 - 1/2 E<br>1/4 - 1/2 E<br>1/4 - 1/2 SSW<br>1/4 - 1/2 S | 25<br>26<br>27 | 54<br>62<br>70<br>80<br>82<br>85<br>90<br>93<br>98 |  |
| ASSOCIATED BEARINGS COMPANY VIACOM OUTDOOR Date Of NFA Letter From DNR: 1/30/2006   | 2029 WYANDOTTE ST<br>2459 SUMMIT ST  | 1/4 - 1/2E<br>1/4 - 1/2S   | 30<br>34       | 105<br>116   |  |
| CARTER-WATERS (JEFFREY B. HANE<br>Date Of NFA Letter From DNR: 2/5/2003   | 2425 JEFFERSON STREET (  | 1/4 - 1/2S   | 35             | 121  |  |
| BALTIMORE BUILDING<br>FORMER RAIL STATION AREA  | 1911 BALTIMORE<br>100 W 22ND STREET  | 1/4 - 1/2E<br>1/4 - 1/2ESE   | 38<br>39       | 123<br>124   |  |

MO UST: Underground Storage Tank Information.

A review of the MO UST list, as provided by EDR, and dated 07/01/2008 has revealed that there are 5 MO UST sites within approximately 0.25 miles of the target property.

| Equal/Higher Elevation  | Address   | Dist / Dir   | Map ID                       | Page                        |  |
|---|---|--|------------------------------|-----------------------------|--|
| OFFICE/WAREHOUSE  | 1710 WASHINGTON   | 1/8 - 1/4 ENE  | C16                          | 36                          |  |
| Lower Elevation   | Address   | Dist / Dir   | Map ID                       | Page                        |  |
| BILLY J. BEAVER<br>CSC 55<br><i>J M FORREST TRUSTEE BOATMEN'</i><br>BOULEVARD MUFFLER & BRAKE | 2101 PENNWAY<br>2101 WEST PENNWAY<br><b>2130 JEFFERSON</b><br>520 SW BLVD | 1/8 - 1/4 SE<br>1/8 - 1/4 SE<br><b>1/8 - 1/4 SSE</b><br>1/8 - 1/4 SE | A7<br>A8<br><b>B14</b><br>17 | 14<br>19<br><b>31</b><br>41 |  |

MO VCP: Voluntary Cleanup Program Site Listing.

A review of the MO VCP list, as provided by EDR, and dated 05/28/2008 has revealed that there are 3 MO VCP sites within approximately 0.5 miles of the target property.

| Equal/Higher Elevation  | Address            | Dist / Dir | Map ID | Page |  |
|-------------------------|--------------------|------------|--------|------|--|
| DAVE DAMON PROPERTY     | 821 W. 17TH STREET | 1/8 - 1/4N | 3      | 8    |  |
| Lower Elevation Address |                    |            |        | _    |  |
| Lower Elevation         | Address            | Dist / Dir | Map ID | Page |  |

MO DRYCLEANERS: A listing of drycleaner facilities that are potentially eligible for reimbursement of department approved cleanup costs under the Drycleaning Environmental Response Trust Fund.

A review of the MO DRYCLEANERS list, as provided by EDR, and dated 08/11/2008 has revealed that there is 1 MO DRYCLEANERS site within approximately 0.25 miles of the target property.

| Equal/Higher Elevation | Address       | Dist / Dir   | Map ID | Page |
|------------------------|---------------|--------------|--------|------|
| QUALITY HILLS CLEANERS | 606 W 17TH ST | 1/8 - 1/4 NE | 9      | 24   |

#### **EDR PROPRIETARY RECORDS**

Manufactured Gas Plants: The EDR Proprietary Manufactured Gas Plant Database includes records of coal gas plants (manufactured gas plants) compiled by EDR's researchers. Manufactured gas sites were used in the United States from the 1800's to 1950's to produce a gas that could be distributed and used as fuel. These plants used whale oil, rosin, coal, or a mixture of coal, oil, and water that also produced a significant amount of waste. Many of the byproducts of the gas production, such as coal tar (oily waste containing volatile and non-volatile chemicals), sludges, oils and other compounds are potentially hazardous to human health and the environment. The byproduct from this process was frequently disposed of directly at the plant site and can remain or spread slowly, serving as a continuous source of soil and groundwater contamination.

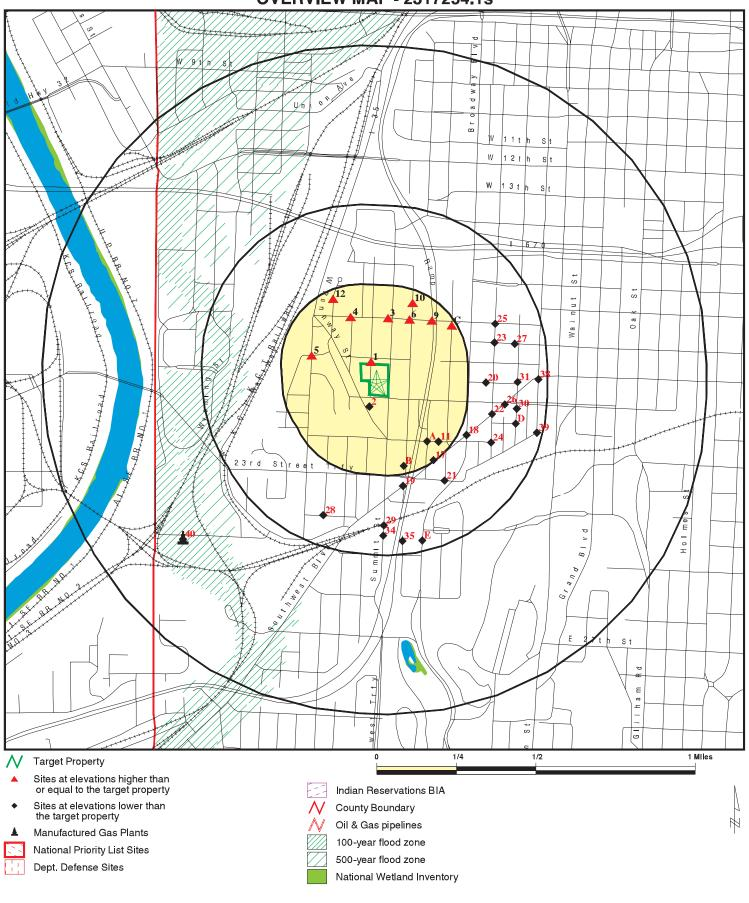
A review of the Manufactured Gas Plants list, as provided by EDR, has revealed that there is 1 Manufactured Gas Plants site within approximately 1 mile of the target property.

| Lower Elevation     | Address                 | Dist / Dir | Map ID | Page |  |
|---------------------|-------------------------|------------|--------|------|--|
| KANSAS CITY FMGP #5 | SOUTHWEST STATION (SOUT | 1/2 - 1 SW | 40     | 125  |  |

Due to poor or inadequate address information, the following sites were not mapped:

| Site Name  | Database(s)   |
|--|---|
| HOPKINS ROBT. L, CLEANER, MITCHELL'S CLEANERS, HAR POWELL CLEANERS CROSS TOWN CLEANERS, H & A CLEANERS & MERCHANDISE GOLDEN GEO CLEANER, GOLDEN CLEANERS, BROOKERS CLEA WAYNE BOB UNIFORM COMPANY, PARIS CLEANERS, COIN OP FERN LAUNDRY AND DRY CLEANERS, GOLDEN CLEANERS, MI UNIPRESS CO INC, COLUMBIA LAUNDRY, FULTON HAND LAU KANSAS CITY   | MO DRYCLEANERS MO LUST, MO SPILLS, MO CDL  |
| PBI - GORDON CORPORATION TOBIN, J A NORTHTOWN DEVELOPMENT CO LEO EISENBERG SITE COURTNEY RIDGE LANDFILL RUMBLE SLF NO. 2 PHASE IV EXPANSION NATHANIEL, LTD TIRE DIVISION ABC TIRE LLC DOUBLE O. MARKETING BAMBOO HUT CAMPER'S CORNER HALE TRAILER PARK CARTER-WATERS (JEFFREY B. HANES) AMOCO PIPELINE OUTERBELT JUNCTION MISSOURI GAS ENERGY NATURAL GAS STORAGE FACILITY 21ST AND VINE QUALITY HILL TOWERS LARRISON CONSTRUCTION KEN DAVIS REALTY NORTH BLDG. OF TWIN OAKS COMPLEX TUBE THAT ALLOWS SEWAGE & H2O AT THE COMPLEX TO COLLECT IN A 47 USTFIELDS FEASIBILITY STUDY PROPERTIES PARCEL PIN 46504 | KS SHWS KS SHWS, KS VCP MO VCP, MO AUL MO SWF/LF, MO HIST LF MO SWF/LF, MO HIST LF KS SWF/LF KS SWF/LF KS SWF/LF MO UST MO UST MO UST MO UST MO VCP MO VCP MO VCP MO VCP MO VCP RCRA-NonGen RCRA-NonGen ERNS ERNS US BROWNFIELDS US BROWNFIELDS |

# **OVERVIEW MAP - 2317254.1s**

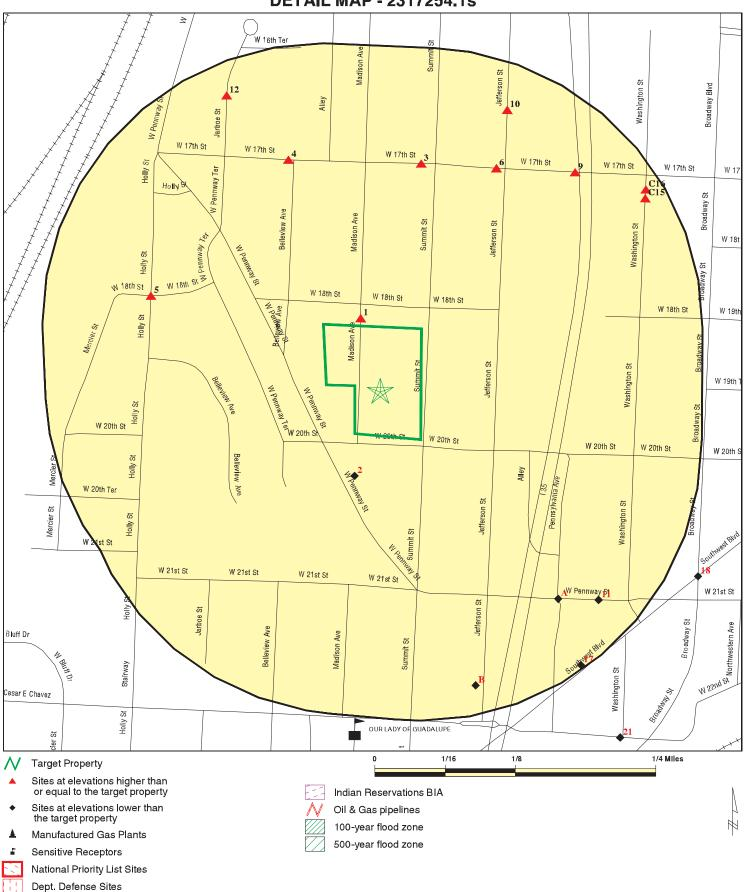


SITE NAME: Switzer Complex
ADDRESS: 1829 Madison Avenue
Kansas City MO 64108
LAT/LONG: 39.0902 / 94.5943

CLIENT: Tetra Tech Division CONTACT: Patrick Leiker INQUIRY #: 2317254.1s

DATE: September 15, 2008 7:29 am

# **DETAIL MAP - 2317254.1s**



SITE NAME: Switzer Complex
ADDRESS: 1829 Madison Avenue
Kansas City MO 64108
LAT/LONG: 39.0902 / 94.5943

CLIENT: Tetra Tech Division CONTACT: Patrick Leiker INQUIRY #: 2317254.1s

DATE: September 15, 2008 7:29 am

# **MAP FINDINGS SUMMARY**

| Database   | Target<br>Property | Search<br>Distance<br>(Miles)  | < 1/8                                   | 1/8 - 1/4   | 1/4 - 1/2   | 1/2 - 1  | > 1                                   | Total<br>Plotted   |
|--|--------------------|--|---|---|---|--|---------------------------------------|--|
| FEDERAL RECORDS  |                    |  |   |   |   |  |                                       |  |
| NPL Proposed NPL Delisted NPL NPL LIENS CERCLIS CERC-NFRAP LIENS 2 CORRACTS RCRA-TSDF RCRA-LQG RCRA-SQG RCRA-CESQG RCRA-NonGen US ENG CONTROLS US INST CONTROL ERNS HMIRS DOT OPS US CDL US BROWNFIELDS DOD FUDS LUCIS CONSENT ROD UMTRA ODI DEBRIS REGION 9 MINES TRIS TSCA FTTS HIST FTTS SSTS ICIS PADS MLTS RADINFO FINDS RAATS SCRD DRYCLEANERS |                    | 1.000 1.000 1.000 TP 0.500 0.500 TP 1.000 0.250 0.250 0.250 0.250 0.500 TP TP TP TP TP TP 0.500 1.000 1.000 0.500 0.500 0.500 0.500 TP | 000R00R00000100RRRRR10000000000RRRRRRRR | 0 0 0 R 0 2 R 0 0 0 1 0 7 0 0 R R R R 0 0 0 0 0 0 0 0 0 0 R | 0 0 0 R 2 3 R 0 0 R R R R 0 0 R R R R 0 0 0 0 0 0 | 000 RR R R O R R R R R R R R R R R O O R O O R | N N N N N N N N N N N N N N N N N N N | 0<br>0<br>0<br>0<br>0<br>0<br>1<br>0<br>8<br>0<br>0<br>0<br>0<br>0<br>0<br>0<br>0<br>0<br>0<br>0 |
| STATE AND LOCAL RECOR  | <u>DS</u>          |  |   |   |   |  |                                       |  |
| MO SHWS<br>KS SHWS<br>MO DEL SHWS<br>MO SWF/LF   |                    | 1.000<br>1.000<br>1.000<br>0.500   | 0<br>0<br>0                             | 0<br>0<br>0<br>0  | 0<br>0<br>0<br>0                                  | 0<br>0<br>0<br>NR  | NR<br>NR<br>NR<br>NR                  | 0<br>0<br>0  |

# **MAP FINDINGS SUMMARY**

| Database                         | Target<br>Property | Search<br>Distance<br>(Miles) | < 1/8  | 1/8 - 1/4 | 1/4 - 1/2 | 1/2 - 1  | > 1      | Total<br>Plotted |
|----------------------------------|--------------------|-------------------------------|--------|-----------|-----------|----------|----------|------------------|
| KS SWF/LF                        |                    | 0.500                         | 0      | 0         | 0         | NR       | NR       | 0                |
| MO HIST LF                       |                    | 0.500                         | Ö      | Ö         | Ö         | NR       | NR       | Ö                |
| MO LUST                          |                    | 0.500                         | 0      | 2         | 15        | NR       | NR       | 17               |
| KS LUST                          |                    | 0.500                         | 0      | 0         | 0         | NR       | NR       | 0                |
| KS AOCONCERN                     |                    | 1.000                         | 0      | 0         | 0         | 0        | NR       | 0                |
| MO UST                           |                    | 0.250                         | 0      | 5         | NR        | NR       | NR       | 5                |
| KS UST                           |                    | 0.250                         | 0      | 0         | NR        | NR       | NR       | 0                |
| MO LAST                          |                    | 0.500                         | 0      | 0         | 0         | NR       | NR       | 0                |
| KS LAST                          |                    | 0.500                         | 0      | 0         | 0         | NR       | NR       | 0                |
| MO AST                           |                    | 0.250                         | 0      | 0         | NR        | NR       | NR       | 0                |
| KS AST                           |                    | 0.250                         | 0      | 0         | NR        | NR       | NR       | 0                |
| MO SPILLS                        |                    | TP                            | NR     | NR        | NR        | NR       | NR       | 0                |
| KS SPILLS                        |                    | TP                            | NR     | NR        | NR        | NR       | NR       | 0                |
| MO AUL                           |                    | 0.500                         | 0      | 0         | 0         | NR       | NR       | 0                |
| KS INST CONTROL                  |                    | 0.500                         | 0      | 0         | 0         | NR       | NR       | 0                |
| MO VCP                           |                    | 0.500                         | 0      | 1         | 2         | NR       | NR       | 3                |
| KS VCP                           |                    | 0.500                         | 0      | 0         | 0         | NR       | NR       | 0                |
| MO DRYCLEANERS                   |                    | 0.250                         | 0      | 1         | NR        | NR       | NR       | 1                |
| KS DRYCLEANERS<br>MO BROWNFIELDS |                    | 0.250<br>0.500                | 0<br>0 | 0<br>0    | NR<br>0   | NR<br>NR | NR<br>NR | 0<br>0           |
| KS BROWNFIELDS                   |                    | 0.500                         | 0      | 0         | 0         | NR       | NR       | 0                |
| MO CDL                           |                    | TP                            | NR     | NR        | NR        | NR       | NR       | 0                |
| KS CDL                           |                    | TP                            | NR     | NR        | NR        | NR       | NR       | 0                |
| MO RRC                           |                    | TP                            | NR     | NR        | NR        | NR       | NR       | 0                |
| MO NPDES                         |                    | TP                            | NR     | NR        | NR        | NR       | NR       | 0                |
| MO AIRS                          |                    | TP                            | NR     | NR        | NR        | NR       | NR       | Ö                |
| TRIBAL RECORDS                   |                    |                               |        |           |           |          |          | · ·              |
|                                  |                    |                               |        |           |           |          |          |                  |
| INDIAN RESERV                    |                    | 1.000                         | 0      | 0         | 0         | 0        | NR       | 0                |
| INDIAN ODI                       |                    | 0.500                         | 0      | 0         | 0         | NR       | NR       | 0                |
| INDIAN LUST                      |                    | 0.500                         | 0      | 0         | 0         | NR       | NR       | 0                |
| INDIAN UST                       |                    | 0.250                         | 0      | 0         | NR        | NR       | NR       | 0                |
| INDIAN VCP                       |                    | 0.500                         | 0      | 0         | 0         | NR       | NR       | 0                |
| EDR PROPRIETARY RECOR            | RDS                |                               |        |           |           |          |          |                  |
| Manufactured Gas Plants          |                    | 1.000                         | 0      | 0         | 0         | 1        | NR       | 1                |
|                                  |                    |                               |        |           |           |          |          |                  |

#### NOTES:

TP = Target Property

NR = Not Requested at this Search Distance

Sites may be listed in more than one database

MAP FINDINGS Map ID

Direction Distance

**EDR ID Number** Elevation Site Database(s) **EPA ID Number** 

**WEST HIGH SCHOOL RCRA-NonGen** 1007107321 MOP00005900

North 1810 MADISON

KANSAS CITY, MO 64108 < 1/8

0.007 mi. 37 ft.

Actual:

908 ft.

RCRA-NonGen: Relative:

Date form received by agency: 07/08/1997 Higher

WEST HIGH SCHOOL Facility name: Facility address: 1810 MADISON

KANSAS CITY, MO 64108

EPA ID: MOP00005900 Mailing address: **MADISON** 

KANSAS CITY, MO 64108

Contact: JOSEPH LAUER Contact address: 2121 CHAROLETTE

KANSAS CITY, MO 64108

Contact country:

Contact telephone: (816) 418-8053 Contact email: Not reported

EPA Region: 07

Classification: Non-Generator

Description: Handler: Non-Generators do not presently generate hazardous waste

Owner/Operator Summary:

Owner/operator name: KANSAS CITY MISSOURI SCHOOL DIST

**1211 MCGEE** Owner/operator address:

KANSAS CITY, MO 64106

Owner/operator country: Not reported Owner/operator telephone: (816) 418-7000 Legal status: Municipal Owner/Operator Type: Owner Owner/Op start date: Not reported Owner/Op end date: Not reported

Handler Activities Summary:

U.S. importer of hazardous waste: Unknown Mixed waste (haz. and radioactive): Unknown Recycler of hazardous waste: No Transporter of hazardous waste: No Treater, storer or disposer of HW: No Underground injection activity: No On-site burner exemption: Unknown Furnace exemption: Unknown Used oil fuel burner: No Used oil processor: No User oil refiner: No Used oil fuel marketer to burner: No Used oil Specification marketer: No

Used oil transfer facility: No Used oil transporter: Nο

Off-site waste receiver: Commercial status unknown

Hazardous Waste Summary:

NONE Waste code: Waste name: None

No violations found Violation Status:

MAP FINDINGS Map ID

Direction Distance

Elevation Site Database(s) **EPA ID Number** 

2 **WEST SIDE LIBRARY US BROWNFIELDS** 1008376798 South 2017 WEST PENNWAY BLVD. N/A

< 1/8 KANSAS CITY, MO

0.037 mi. 197 ft.

Lower

Actual:

831 ft.

**US BROWNFIELDS:** Relative:

Kansas City Office of Environmental Management Recipient name:

Kansas City, KS/MO Project name: West Side Library Property name:

Parcel #: Not reported Parcel size: 0.00000 39.08905 Latitude: Longitude: -94.59470

Region:

HCM label: Address Matching-House Number

Map scale: Not reported

Entrance Point of a Facility or Station Point of reference: North American Datum of 1983 Datum:

ACRES property ID: 14013 Start date: 6/30/2000 6/30/2000 Completed date:

Accomplishment type: Phase I Environmental Assessment

Not reported

Not reported

Not reported Not reported

Not reported

Not reported Not reported

Not reported

0.00000 Accomplishment (acres): Not reported Ownership entity: Current use: Not reported Current owner: Not reported Not reported Past use flag: Future use flag: Not reported

Drinking water affected:

Drinking water cleaned: Groundwater affected:

Groundwater cleaned:

None found: None cleaned up:

Lead contaminant found: Lead cleaned up:

Cleanup required: No Proprietary controls: Not reported Gov. control: Not reported Not reported Enforcement permit tools: Info. devices: Not reported Video available: Not reported Photo available: Not reported Not reported Usage type: Not in state/tribal program: Not reported Not reported IC data address: IC in place date: Not reported IC in place flag: Unknown IC required flag: Not reported NFA issue date: Not reported State and tribal program date: Not reported State and tribal program ID: Not reported Air contaminated: Not reported Not reported Air cleaned: Asbestos found: Not reported Asbestos cleaned: Not reported Controled substance found: Not reported Controled substance cleaned: Not reported **EDR ID Number** 

Map ID MAP FINDINGS

Direction Distance

Elevation Site Database(s) EPA ID Number

#### WEST SIDE LIBRARY (Continued)

1008376798

**EDR ID Number** 

No media found: Not reported Not reported No media cleaned up: Not reported Other found: Other cleaned up: Not reported Other metals found: Not reported Not reported Other metals cleaned: Not reported PAHs found: Not reported PAHs cleaned up: PCBs found: Not reported PCBs cleaned up: Not reported Not reported Petro products found: Petro products cleaned: Not reported Sediments found: Not reported Sediments cleaned: Not reported Soil affected: Not reported Soil cleaned up: Not reported Not reported Surface water affected: Surface water cleaned: Not reported Unknown found: Not reported Not reported Unknwon cleaned: Not reported Unknown media: Unknown media cleaned: Not reported Not reported VOCs found: VOCs cleaned: Not reported

3 DAVE DAMON PROPERTY MO VCP \$105122009
North 821 W. 17TH STREET N/A

1/8-1/4 0.147 mi. 776 ft.

Relative: MO VCP:

Higher Facility Status: Cert. of Completion Issued

Activity Use: Not reported

Actual: Manager: Eric Tse

936 ft. Cert. of completion issued: 12/20/1996

Application Received: 07/03/4006

KANSAS CITY, MO 64108

Application Received: 07/02/1996
State Funded: Not reported
Federal Funded: Not reported
Acreage: 0.15
Northing: 4328310.336

Easting: 362110.2088
Operable Unit: Dave Damon Property

Site Description: This site was developed by the Red Star Yeast Company in 1932 as a yeast

manufacturing facility. In the late 1950s' Red Star sold the property, and it was subsequently used as a security systems commercial facility and later for

storage. The primary env

Contaminant: Not reported

Map ID MAP FINDINGS

Direction Distance

**EDR ID Number** Elevation Site **EPA ID Number** Database(s)

**KANTEX CORPORATION FINDS** 1000868368 NNW 1009 W 17TH ST **CERC-NFRAP** MO0000034876 KANSAS CITY, MO 64108

RCRA-NonGen

1/8-1/4 0.150 mi. 790 ft.

FINDS: Relative:

Higher Other Pertinent Environmental Activity Identified at Site

Actual: The MO-DNR (Missouri Department of Natural Resources) program involves 908 ft.

a Resource Assessment and Monitoring Program, biological criteria development, monitoring of targeted sites to determine compliance with

the designated use of aquatic life protection in the standards, monitoring for 303(3) purposes, and the development of a stream

classification framework

RCRAInfo is a national information system that supports the Resource Conservation and Recovery Act (RCRA) program through the tracking of events and activities related to facilities that generate, transport, and treat, store, or dispose of hazardous waste. RCRAInfo allows RCRA program staff to track the notification, permit, compliance, and corrective action activities required under RCRA.

ICIS (Integrated Compliance Information System) is the Integrated Compliance Information System and provides a database that, when complete, will contain integrated Enforcement and Compliance information across most of EPA's programs. The vision for ICIS is to replace EPA's independent databases that contain Enforcement data with a single repository for that information. Currently, ICIS contains all Federal Administrative and Judicial enforcement actions. This information is maintained in ICIS by EPA in the Regional offices and its Headquarters. A future release of ICIS will replace the Permit Compliance System (PCS) which supports the NPDES and will integrate that information with Federal actions already in the system. ICIS also has the capability to track other activities occurring in the Region that support Compliance and Enforcement programs. These include; Incident Tracking, Compliance Assistance, and Compliance Monitoring.

CERC-NFRAP:

Site ID: 0702809

Federal Facility: Not a Federal Facility NPL Status: Not on the NPL Non NPL Status: **NFRAP** 

CERCLIS-NFRAP Site Contact Name(s):

JEFF WEATHERFORD Contact Name:

Contact Tel: (913) 551-7695

Contact Title: On-Scene Coordinator (OSC)

CERCLIS-NFRAP Site Alias Name(s):

TIRE & WHEEL SERVICE Alias Name:

Alias Address: Not reported

MO

Site Description: ILLEGAL STORAGE OF PLATING WASTES.ILLEGAL STORAGE OF PLATING WASTES.

CERCLIS-NFRAP Assessment History:

DISCOVERY Action:

Map ID MAP FINDINGS

Direction Distance

Elevation Site Database(s) EPA ID Number

#### KANTEX CORPORATION (Continued)

1000868368

**EDR ID Number** 

Date Started: Not reported
Date Completed: 04/01/1993
Priority Level: Not reported

Action: REMOVAL ASSESSMENT

Date Started: 10/21/1993
Date Completed: 11/19/1993
Priority Level: Not reported

Action: UNILATERAL ADMIN ORDER

Date Started: Not reported
Date Completed: 11/19/1993
Priority Level: Not reported

Action: REMOVAL
Date Started: 11/24/1993
Date Completed: 03/31/1994
Priority Level: Cleaned up

Action: PRELIMINARY ASSESSMENT

Date Started: 01/16/1997 Date Completed: 06/17/1997

Priority Level: NFRAP (No Futher Remedial Action Planned

Action: ARCHIVE SITE
Date Started: Not reported
Date Completed: 04/28/1999
Priority Level: Not reported

RCRA-NonGen:

Date form received by agency: 11/02/1993

Facility name: KANTEX CORPORATION

Facility address: 1009 W 17TH ST

KANSAS CITY, MO 64108

EPA ID: MO0000034876

Mailing address: W 143RD

OLATHE, KS 66062

Contact: Not reported Contact address: Not reported

Not reported Not reported

Contact country: Not reported
Contact telephone: Not reported
Contact email: Not reported

EPA Region: 07

Land type: Facility is not located on Indian land. Additional information is not known.

Classification: Non-Generator

Description: Handler: Non-Generators do not presently generate hazardous waste

Owner/Operator Summary:

Owner/operator name: UNKNOWN

Owner/operator address: NA

NA, MO NA

Owner/operator country: Not reported Owner/operator telephone: Not reported Legal status: Other Owner/Operator Type: Owner

MAP FINDINGS Map ID

Direction Distance

**EDR ID Number** Elevation Site Database(s) **EPA ID Number** 

#### **KANTEX CORPORATION (Continued)**

1000868368

Owner/Op start date: Not reported Not reported Owner/Op end date:

Handler Activities Summary:

U.S. importer of hazardous waste: Unknown Mixed waste (haz. and radioactive): Unknown Recycler of hazardous waste: No Transporter of hazardous waste: No Treater, storer or disposer of HW: Yes Underground injection activity: No On-site burner exemption: Unknown Unknown Furnace exemption: Used oil fuel burner: No Used oil processor: No User oil refiner: No Used oil fuel marketer to burner: No Used oil Specification marketer: No Used oil transfer facility: No

Off-site waste receiver: Commercial status unknown

No

Hazardous Waste Summary:

Used oil transporter:

Waste code: NONE Waste name: None

Facility Has Received Notices of Violations:

Regulation violated: Not reported

Area of violation: Generators - General

08/02/1993 Date violation determined: Date achieved compliance: 02/25/1994

Violation lead agency: State

WRITTEN INFORMAL Enforcement action:

08/02/1993 Enforcement action date: Enf. disposition status: Not reported Not reported Enf. disp. status date: Enforcement lead agency: State Proposed penalty amount: Not reported

Final penalty amount: Not reported Paid penalty amount: Not reported

Regulation violated: Not reported Area of violation: Generators - General

Date violation determined: 08/02/1993 Date achieved compliance: 02/25/1994 Violation lead agency: State

WRITTEN INFORMAL Enforcement action:

11/01/1993 Enforcement action date: Enf. disposition status: Not reported Enf. disp. status date: Not reported Enforcement lead agency: State Proposed penalty amount: Not reported Final penalty amount: Not reported

Paid penalty amount: Not reported

**Evaluation Action Summary:** 

Map ID MAP FINDINGS

Direction Distance

Distance Elevation Site EDR ID Number

EDR ID Number

EPA ID Number

KANTEX CORPORATION (Continued)

1000868368

Evaluation date: 04/06/1993

Evaluation: COMPLIANCE EVALUATION INSPECTION ON-SITE

Area of violation: Generators - General

Date achieved compliance: 02/25/1994 Evaluation lead agency: State

5 HOLLY STREET DRUM SITE CERC-NFRAP
West 1800 HOLLY ST

AP 1000293519 MOD980688626

1/8-1/4 0.155 mi. KANSAS CITY, MO 64108

0.155 mi. 821 ft.

Relative: CERC-NFRAP:

**Higher** Site ID: 0701338

Federal Facility: Not a Federal Facility

Actual: NPL Status: Not on the NPL

896 ft. Non NPL Status: Referred to Removal - NFRAP

CERCLIS-NFRAP Site Contact Name(s):

Contact Name: JAMIE BERNARD DRAKEY

Contact Tel: (913) 551-7400

Contact Title: Site Assessment Manager (SAM)

Site Description: Not reported

CERCLIS-NFRAP Assessment History:

Action: DISCOVERY
Date Started: Not reported
Date Completed: 03/01/1983
Priority Level: Not reported

Action: PRELIMINARY ASSESSMENT

Date Started: 10/01/1983
Date Completed: 10/01/1983
Priority Level: Low

Action: SITE INSPECTION
Date Started: 10/01/1983
Date Completed: 11/01/1983

Priority Level: Referred to Removal, no further Remedial

Action: REMOVAL
Date Started: 01/10/1984
Date Completed: 06/29/1984
Priority Level: Cleaned up

Action: ARCHIVE SITE
Date Started: Not reported
Date Completed: 04/11/2002
Priority Level: Not reported

MAP FINDINGS Map ID

Direction Distance

**EDR ID Number** Elevation Site Database(s) **EPA ID Number** 

JOSEPH MANGIARACINA **RCRA-NonGen** 1008403760

NNE 712 W 17TH

1/8-1/4 KANSAS CTY, MO 64108

0.158 mi. 832 ft.

RCRA-NonGen: Relative:

Date form received by agency: 07/27/1987 Higher

JOSEPH MANGIARACINA Facility name:

Actual: Facility address: 712 W 17TH 916 ft.

KANSAS CTY, MO 64108

EPA ID: MOP000000212

Mailing address: **W 17TH** 

KANSAS CITY, MO 64108

JOE MANGIARACINA Contact:

Contact address: 712 W 17TH

KANSAS CITY, MO 64108

Contact country:

Contact telephone: (816) 452-2989 Contact email: Not reported

EPA Region: 07

Classification: Non-Generator

Description: Handler: Non-Generators do not presently generate hazardous waste

Owner/Operator Summary:

JOSEPH MANGIARACINA Owner/operator name:

Owner/operator address: 712 W 17TH

KANSAS CITY, MO 64108

Owner/operator country:

Owner/operator telephone: (816) 452-3989

Legal status: Private Owner/Operator Type: Owner

Owner/Op start date: 07/27/1987 Owner/Op end date: Not reported

Owner/operator name: JOSEPH MANGIARACINA

Owner/operator address: 712 W 17TH

KANSAS CITY, MO 64108

Owner/operator country: US

Owner/operator telephone: (816) 452-3989 Legal status: Private

Operator Owner/Operator Type: Owner/Op start date: 07/27/1987 Owner/Op end date: Not reported

Handler Activities Summary:

U.S. importer of hazardous waste: No Mixed waste (haz. and radioactive): No Recycler of hazardous waste: No Transporter of hazardous waste: No No Treater, storer or disposer of HW: Underground injection activity: No On-site burner exemption: No Furnace exemption: No Used oil fuel burner: No Used oil processor: No User oil refiner: No Used oil fuel marketer to burner: No

MOP000000212

Direction Distance

Elevation Site Database(s) **EPA ID Number** 

**JOSEPH MANGIARACINA (Continued)** 

1008403760

**EDR ID Number** 

Used oil Specification marketer: No Used oil transfer facility: No Used oil transporter: No

Off-site waste receiver: Commercial status unknown

Violation Status: No violations found

Α7 **BILLY J. BEAVER** MO UST U003555832 SE 2101 PENNWAY N/A

KANSAS CITY, MO 64108 1/8-1/4

0.187 mi.

Site 1 of 2 in cluster A 988 ft.

UST: Relative:

Lower

Facility ID: ST0001951 Facility Addr2: Not reported

Actual: 798 ft.

Facility Cnty:

Contact: **BILLY J BEAVER** 

Contact Title: **OWNER** 

Signer: BILLY J. BEAVER

**OWNER** Signer's Title: UserName: Not reported

Region: KC

39.08555 / -94.58385 Lat/Long: Lat/Long (dms): Not reported Easting: 363013.342995 Northina: 4327464.1409

Number Of Tanks Upgraded:

Method Data Was Obtained: Zip Code Centroid

Accuracy Of Geospatial Data: 8

Owner Of Geospatial Data: Hazardous Waste Program

Amount Of Deviation In Accuracy: Not reported

Amount Due: 0 Amount Paid: 0 Deviation In Meters; Feet; Pdop; Score:

Not reported Geospatial Point Line Area Indicator: Not reported Geospatial Horizontal Reference Datum: Not reported Where Geospatial Data Collected On Site: Not reported Geospatial Source Data Location: Not reported Geospatial Data Collected By: Not reported Geospatial Elevation Method: Not reported Geospatial Elevation Refernce Datum: Not reported Date Gis Data Collected: Not reported

Active: No Facility Type: U

Registration Start: Not reported Registration End Date: Not reported 6/30/1995 Date Added: Date Edited: 12/15/1995 Certificate Printed: No

Dt Certificate Printed: Not reported

Create Invoice: No Receipt: No Archive: Yes House Bill: No Label Printed: No

Registered **Facility Status:** 

Moratorium: No

Archive Date: Not reported

Direction Distance Elevation

on Site Database(s) EPA ID Number

# **BILLY J. BEAVER (Continued)**

U003555832

**EDR ID Number** 

Resp Party:
RP Contact:
Resp Party Addr:
Resp Party City,St,Zip:
RP Area Code:
RP Telephone Prefix:
RP Telephone Suffix:
Not reported

RP Undeliverable: No
Area Code: 573
Telephone Prefix: 221
Telephone Suffix: 9490
Date Received: 5/8/1986
New Facility: No

Owner:

Owner ID: OW01698
Owner Name: BILLY J. BEAVER
Owner Address: 527 SW BLVD

Owner City, St, Zip: KANSAS CITY, MO 64108

Owner County Code: 95 Owner Phone: 2219490

Mail Was Not Deliverable: No

Is Owner Active?: No

Date Registration Received: Not reported

Date Record Added: 6/30/1995
Date Record Edited: Not reported

Name of Person Editing Record: Not reported

Comments: 2-4000 GAL GAS, 1-10,000 GAL GAS

Tank ID: 1
Tank Double Wall: 0

Tank Type: Below Ground
Tank Status: Removed
Meet 98 Update Requirements: No

Date Tank Installed: Not reported Tank Material: Steel

Other Type Of Tank Material: Not reported Tank Internal Protection: No Other Tank Internal Protection: Not reported Tank Internal Protection Date: Not reported Tank External Protection: Unknown Other Type Tank Extrn Protec: Not reported Tank External Protec Date: Not reported 11/23/1993 Date Tank Last Used:

Date Tank Permanently Closed/ Removed: 11/18/1993
Tank Fees Waived: No
Expedite Closure On Tank?: No

Responsible Person Expediting Closure:
Temporary Status Verified Date:
Admin Fee 585:
Date Administratively Closed:
Not reported
Not reported
Not reported

Registration Fee 586: 0

Date Record Added: 6/30/1995
Date Record Edited: Not reported
Person Adding/Editing Record: Not reported

Amt Assessed By Current Cycle: 0
Amount Curently Due: 0

Direction Distance

Elevation Site Database(s) **EPA ID Number** 

# **BILLY J. BEAVER (Continued)**

U003555832

**EDR ID Number** 

Date Of NFA Letter: 11/18/1993 Is Tank Used For Emergency Generator: No Date Closure Notice Received: 7/6/1993 Date Of Aprroval Letter: 11/18/1993

**CHERRY & ASSOCIATES** Firm Closing Tank:

Date Closure Report Received: 11/12/1993 Registration End Date: Not reported LockOut Flag: No

Site Useage: Not reported Risk Type: Not reported Soil Type: Not reported GW Flow: Not reported Offsite Impact: Not reported Free Product: Not reported **Drinking Water:** Not reported

Tank Compartment:

Tank Compartment PK: 4858 Tank PK: 4858 Compartment No:

Compartment Status: Removed Not reported Compartment Temp Verified Dt: Capacity: 10000 Pipe Installation Dt: Not reported Pipe System: Not reported

Pipe Material:

Pipe Material Other: Not reported Pipe Protection: Not reported Pipe Protection Dt: Not reported

Pipe Double Wall:

Substance: Gasoline, Including Blends

Substance Other: Not reported Hazardous Substance: Not reported Case Number: Not reported Mixture: 0

Date of Last Use: 11/23/1993

Spill Protection: Tanks Use: 0

Tank ID: 2 Tank Double Wall:

Tank Type: Below Ground Tank Status: Removed Meet 98 Update Requirements: No Date Tank Installed: Not reported

Tank Material: Steel

Other Type Of Tank Material: Not reported

Tank Internal Protection: No

Other Tank Internal Protection: Not reported Tank Internal Protection Date: Not reported Tank External Protection: Unknown Other Type Tank Extrn Protec: Not reported Tank External Protec Date: Not reported 11/23/1993 Date Tank Last Used: Date Tank Permanently Closed/ Removed: 11/18/1993 Tank Fees Waived: No

Direction Distance Elevation

tance EDR ID Number vation Site Database(s) EPA ID Number

#### **BILLY J. BEAVER (Continued)**

U003555832

Expedite Closure On Tank?: No

Responsible Person Expediting Closure:
Temporary Status Verified Date:
Admin Fee 585:
Date Administratively Closed:
Not reported
Not reported
Not reported

Registration Fee 586: 0

Date Record Added: 6/30/1995
Date Record Edited: Not reported
Person Adding/Editing Record: Not reported

Amt Assessed By Current Cycle: 0
Amount Curently Due: 0

Date Of NFA Letter: 11/18/1993 Is Tank Used For Emergency Generator: No Date Closure Notice Received: 7/6/1993 Date Of Aprroval Letter: 11/18/1993

Firm Closing Tank: CHERRY & ASSOCIATES

Date Closure Report Received: 11/12/1993
Registration End Date: Not reported
LockOut Flag: No

Site Useage: Not reported Risk Type: Not reported Soil Type: Not reported GW Flow: Not reported Offsite Impact: Not reported Free Product: Not reported Drinking Water: Not reported

Tank Compartment:

Tank Compartment PK: 4859
Tank PK: 4859
Compartment No: 1

Compartment Status: Removed
Compartment Temp Verified Dt: Not reported
Capacity: 5000

Pipe Installation Dt:
Pipe System:
Not reported
Pipe Material:
O
Pipe Material Other:
Not reported
Not reported

Pipe Material Other: Not reported
Pipe Protection: Not reported
Pipe Protection Dt: Not reported

Pipe Double Wall: 0

Substance: Gasoline, Including Blends

Substance Other: Not reported Hazardous Substance: Not reported Case Number: Not reported

Mixture: 0

Date of Last Use: 11/23/1993

Spill Protection: 0
Tanks Use: 0

Tank ID: 3
Tank Double Wall: 0

Tank Type: Below Ground

Tank Status: Removed

Meet 98 Update Requirements: No

Date Tank Installed: Not reported

Direction Distance

**EDR ID Number** Elevation Site Database(s) **EPA ID Number** 

# **BILLY J. BEAVER (Continued)**

U003555832

Tank Material: Steel

Not reported Other Type Of Tank Material:

Tank Internal Protection: No

Other Tank Internal Protection: Not reported Tank Internal Protection Date: Not reported Unknown Tank External Protection: Other Type Tank Extrn Protec: Not reported Tank External Protec Date: Not reported Date Tank Last Used: 11/23/1993 Date Tank Permanently Closed/ Removed: 11/18/1993

Tank Fees Waived: No Expedite Closure On Tank?: No

Responsible Person Expediting Closure: Not reported Temporary Status Verified Date: Not reported Admin Fee 585: Not reported Date Administratively Closed: Not reported

Registration Fee 586:

6/30/1995 Date Record Added: Date Record Edited: Not reported Not reported Person Adding/Editing Record:

Amt Assessed By Current Cycle: 0 Amount Curently Due: 0 Date Of NFA Letter: 11/18/1993 Is Tank Used For Emergency Generator: No Date Closure Notice Received: 7/6/1993 Date Of Aprroval Letter: 11/18/1993

Firm Closing Tank: **CHERRY & ASSOCIATES** 

Date Closure Report Received: 11/12/1993 Registration End Date: Not reported

LockOut Flag: No

Site Useage: Not reported Risk Type: Not reported Soil Type: Not reported GW Flow: Not reported Not reported Offsite Impact: Free Product: Not reported Drinking Water: Not reported

Tank Compartment:

Tank Compartment PK: 4860 4860 Tank PK: Compartment No: Compartment Status: Removed Compartment Temp Verified Dt: Not reported

Capacity: 2000 Pipe Installation Dt: Not reported Pipe System: Not reported

Pipe Material:

Not reported Pipe Material Other: Not reported Pipe Protection: Not reported Pipe Protection Dt:

Pipe Double Wall: Substance: Diesel Substance Other: Not reported Not reported Hazardous Substance: Case Number: Not reported

Mixture:

11/23/1993 Date of Last Use:

Direction Distance

Distance Elevation Site EDR ID Number

EDR ID Number

EPA ID Number

BILLY J. BEAVER (Continued) U003555832

Spill Protection: 0
Tanks Use: 0

A8 CSC 55 MO UST U003555943 SE 2101 WEST PENNWAY N/A

SE 2101 WEST PENNWAY 1/8-1/4 KANSAS CITY, MO 64108

0.187 mi.

988 ft. Site 2 of 2 in cluster A

Relative: UST:

Lower Facility ID: ST0008695
Facility Addr2: Not reported

Actual: Facility Cnty: 95 798 ft. Contact: CHI

Contact: CHUCK CARR
Contact Title: SALESMAN
Signer: EDWARD J ROITZ
Signer's Title: PRESIDENT
UserName: DOGGETT, T

Region: KC

 Lat/Long:
 39.0819 / -94.5738

 Lat/Long (dms):
 Not reported

 Easting:
 363875.592867

 Northing:
 4327043.95317

Number Of Tanks Upgraded: 3

Method Data Was Obtained: GPS, Carrier Phase, Static Mode (SA Off

Accuracy Of Geospatial Data: 8

Owner Of Geospatial Data: Hazardous Waste Program

Amount Of Deviation In Accuracy: 6 Amount Due: 0 Amount Paid: 225 Deviation In Meters; Feet; Pdop; Score: Feet Geospatial Point Line Area Indicator: 001 Geospatial Horizontal Reference Datum: WGS84 Where Geospatial Data Collected On Site: Not reported KCRO Geospatial Source Data Location: Geospatial Data Collected By: patrick peltz Geospatial Elevation Method: Not reported Geospatial Elevation Refernce Datum: Not reported Date Gis Data Collected: Not reported

Active: Yes Facility Type: U Registration Start: 10/1/2003 Registration End Date: 9/30/2008 6/30/1995 Date Added: Date Edited: 4/20/2007 Certificate Printed: Yes Dt Certificate Printed: 6/28/2001 Create Invoice: No Receipt: No Archive: No House Bill: No Label Printed: No

Facility Status: Registered

Moratorium: No

Archive Date: Not reported Resp Party: Not reported RP Contact: Not reported

Direction Distance

Elevation Site Database(s) EPA ID Number

CSC 55 (Continued) U003555943

Resp Party Addr: Not reported
Resp Party City,St,Zip: Not reported
RP Area Code: Not reported
RP Telephone Prefix: Not reported
RP Telephone Suffix: Not reported

RP Undeliverable: No
Area Code: 620
Telephone Prefix: 331
Telephone Suffix: 2850
Date Received: 1/14/1994
New Facility: No

Owner:

Owner ID: OW21178

Owner Name: C-STORE INVESTORS TOO, LLC C/O BLOCK & CO

Owner Address: P O BOX 667 - 116 W MYRTLE Owner City,St,Zip: INDEPENDENCE, MO 67301

Owner County Code: Not reported Owner Phone: 3312850

Mail Was Not Deliverable: No

Is Owner Active?: Yes

Date Registration Received: 6/28/2007

Date Record Added: 7/16/2007 Date Record Edited: 7/16/2007

Name of Person Editing Record: MASCHLER, H.

Comments: Not reported

Tank ID: 1
Tank Double Wall: 0

Tank Type: Below Ground

**Tank Status:** Curently in use
Meet 98 Update Requirements: Yes

Date Tank Installed: 11/15/1993 Tank Material: Fiberglass

Other Type Of Tank Material: Not reported Tank Internal Protection: No Other Tank Internal Protection: Not reported Tank Internal Protection Date: Not reported Not reported Tank External Protection: Not reported Other Type Tank Extrn Protec: Not reported Tank External Protec Date: Date Tank Last Used: Not reported Date Tank Permanently Closed/ Removed: Not reported

Tank Fees Waived: No Expedite Closure On Tank?: No

Responsible Person Expediting Closure:
Temporary Status Verified Date:
Admin Fee 585:
Date Administratively Closed:
Registration Fee 586:
Not reported
Not reported
Not reported
Not reported

Date Record Added: 6/30/1995
Date Record Edited: 7/16/2007
Person Adding/Editing Record: MASCHLER, H.

Amt Assessed By Current Cycle: 75
Amount Curently Due: 0

Date Of NFA Letter: Not reported

Is Tank Used For Emergency Generator: No

**EDR ID Number** 

Direction Distance

**EDR ID Number** Elevation Site Database(s) **EPA ID Number** 

CSC 55 (Continued) U003555943

Date Closure Notice Received: Not reported Not reported Date Of Aprroval Letter: Firm Closing Tank: Not reported Date Closure Report Received: Not reported 9/30/2008 Registration End Date: LockOut Flag: No

Site Useage: Not reported Risk Type: Not reported Soil Type: Not reported GW Flow: Not reported Offsite Impact: Not reported Free Product: Not reported Drinking Water: Not reported

Tank Compartment:

Tank Compartment PK: 21702 Tank PK: 21702 Compartment No:

Compartment Status: Curently in use Compartment Temp Verified Dt: Not reported 10000 Capacity: Pipe Installation Dt: 11/15/1993

Pipe System: Pipe Material:

Pipe Material Other: Not reported Pipe Protection: Not reported Pipe Protection Dt: Not reported

Pipe Double Wall:

Substance: Gasoline, Including Blends

Substance Other: Not reported Not reported Hazardous Substance: Not reported Case Number:

Mixture:

Date of Last Use: Not reported

Spill Protection: Tanks Use: 0

Tank ID: 2 Tank Double Wall: 0

**Below Ground** Tank Type: **Tank Status:** Curently in use Meet 98 Update Requirements: Yes

Date Tank Installed: 11/15/1993 Tank Material: **Fiberglass** 

Other Type Of Tank Material: Not reported

Tank Internal Protection: No

Not reported Other Tank Internal Protection: Tank Internal Protection Date: Not reported Tank External Protection: Not reported Other Type Tank Extrn Protec: Not reported Tank External Protec Date: Not reported Not reported Date Tank Last Used: Date Tank Permanently Closed/ Removed: Not reported

Tank Fees Waived: No Expedite Closure On Tank?: No

Responsible Person Expediting Closure: Not reported

Direction Distance

**EDR ID Number** Elevation Site Database(s) **EPA ID Number** 

CSC 55 (Continued) U003555943

Temporary Status Verified Date: Not reported Admin Fee 585: Not reported Date Administratively Closed: Not reported Registration Fee 586: 75

Date Record Added: 6/30/1995 Date Record Edited: 7/16/2007 MASCHLER, H. Person Adding/Editing Record:

Amt Assessed By Current Cycle: 75 Amount Curently Due: 0

Date Of NFA Letter: Not reported

Is Tank Used For Emergency Generator: No

Date Closure Notice Received: Not reported Date Of Aprroval Letter: Not reported Firm Closing Tank: Not reported Date Closure Report Received: Not reported 9/30/2008 Registration End Date: LockOut Flag: No

Site Useage: Not reported Risk Type: Not reported Soil Type: Not reported GW Flow: Not reported Offsite Impact: Not reported Free Product: Not reported Drinking Water: Not reported

Tank Compartment:

Tank Compartment PK: 21703 Tank PK: 21703 Compartment No:

Compartment Status: Curently in use Compartment Temp Verified Dt: Not reported 10000 Capacity: Pipe Installation Dt: 11/15/1993 Pipe System:

Pipe Material: 2

Pipe Material Other: Not reported Pipe Protection: Not reported Pipe Protection Dt: Not reported

Pipe Double Wall:

Substance: Gasoline, Including Blends

Not reported Substance Other: Not reported Hazardous Substance: Case Number: Not reported

Mixture:

Date of Last Use: Not reported

Spill Protection: -1 0 Tanks Use:

Tank ID: 3 Tank Double Wall:

Tank Type: Below Ground Tank Status: Curently in use Meet 98 Update Requirements: Yes

Date Tank Installed: 11/15/1993 Tank Material: Fiberglass

Other Type Of Tank Material: Not reported

Direction Distance Elevation

vation Site Database(s) EPA ID Number

CSC 55 (Continued) U003555943

Tank Internal Protection: No

Other Tank Internal Protection:

Tank Internal Protection Date:

Not reported
Tank External Protection:

Other Type Tank Extrn Protec:

Tank External Protec Date:

Date Tank Last Used:

Not reported

Tank Fees Waived: No Expedite Closure On Tank?: No

Responsible Person Expediting Closure:
Temporary Status Verified Date:
Admin Fee 585:
Date Administratively Closed:
Not reported
Not reported
Not reported

Registration Fee 586: 75
Date Record Added: 6/30/1995
Date Record Edited: 7/16/2007
Person Adding/Editing Record: MASCHLER, H.

Amt Assessed By Current Cycle: 75
Amount Curently Due: 0

Date Of NFA Letter: Not reported

Is Tank Used For Emergency Generator: No

Date Closure Notice Received:

Date Of Aprroval Letter:

Firm Closing Tank:

Date Closure Report Received:

Registration End Date:

LockOut Flag:

Not reported

Not repor

Site Useage: Not reported Risk Type: Not reported Soil Type: Not reported GW Flow: Not reported Offsite Impact: Not reported Free Product: Not reported Drinking Water: Not reported

Tank Compartment:

Tank Compartment PK: 21704
Tank PK: 21704
Compartment No: 1

Compartment Status: Curently in use
Compartment Temp Verified Dt: Not reported
Capacity: 12000
Pipe Installation Dt: 11/15/1993
Pipe System: 1

Pipe System: 1
Pipe Material: 2

Pipe Material Other:
Pipe Protection:
Not reported
Pipe Protection Dt:
Not reported

Pipe Double Wall:

Substance:

Substance Other:

Hazardous Substance:

Case Number:

O

Diesel

Not reported

Not reported

Not reported

Mixture: 0

Date of Last Use: Not reported

Spill Protection: -1
Tanks Use: 0

**EDR ID Number** 

Direction Distance

Distance Elevation Site EDR ID Number

EDR ID Number

EPA ID Number

9 QUALITY HILLS CLEANERS RCRA-SQG 1007110515
NE 606 W 17TH ST MO DRYCLEANERS MOR000033142

1/8-1/4 0.195 mi. 1030 ft.

Relative: RCRA-SQG:

Higher Date form received by agency: 04/23/2007

Facility name: QUALITY HILLS CLEANERS

Actual: Facility address: 606 W 17TH ST 899 ft.

KANSAS CITY, MO 64108

KANSAS CITY, MO 641081128 EPA ID: MOR000033142

Mailing address: S ARLINGTON

INDEPENDENCE, MO 64052

Contact: NORMA STEINER
Contact address: S ARLINGTON

INDEPENDENCE, MO 64052

Contact country: US

Contact telephone: (816) 304-4847 Contact email: Not reported

EPA Region: 07 Land type: Private

Classification: Small Small Quantity Generator

Description: Handler: generates more than 100 and less than 1000 kg of hazardous

waste during any calendar month and accumulates less than 6000 kg of hazardous waste at any time; or generates 100 kg or less of hazardous waste during any calendar month, and accumulates more than 1000 kg of

hazardous waste at any time

Owner/Operator Summary:

Owner/operator name: QUALITY HILLS CLEANERS/NORMA STEINER

Owner/operator address: 606 W 17TH ST

KANSAS CITY, MO 64108

Owner/operator country: US

Owner/operator telephone: (816) 304-4847
Legal status: Private
Owner/Operator Type: Owner
Owner/Op start date: 01/01/0001

Owner/Op start date: 01/01/0001
Owner/Op end date: Not reported

Owner/operator name: QUALITY HILLS CLEANERS/NORMA STEINER

Owner/operator address: 606 W 17TH ST

KANSAS CITY, MO 64108

Owner/operator country: US

Owner/operator telephone: (816) 304-4847
Legal status: Private
Owner/Operator Type: Operator
Owner/Op start date: 01/01/0001
Owner/Op end date: Not reported

Handler Activities Summary:

U.S. importer of hazardous waste: No Mixed waste (haz. and radioactive): No Recycler of hazardous waste: No Transporter of hazardous waste: No Treater, storer or disposer of HW: No Underground injection activity: No On-site burner exemption: No

Direction Distance

Elevation Site Database(s) EPA ID Number

# **QUALITY HILLS CLEANERS (Continued)**

1007110515

**EDR ID Number** 

Furnace exemption: No Used oil fuel burner: No Used oil processor: No User oil refiner: No Used oil fuel marketer to burner: No Used oil Specification marketer: No Used oil transfer facility: No Used oil transporter: Nο

Off-site waste receiver: Commercial status unknown

Historical Generators:

Date form received by agency: 04/25/2002

Facility name: QUALITY HILLS CLEANERS
Site name: QUALITY HILL CLEANERS
Classification: Not a generator, verified

Date form received by agency: 04/19/1999

Facility name: QUALITY HILLS CLEANERS
Site name: QUALITY HILL CLEANERS

Classification: Conditionally Exempt Small Quantity Generator

Hazardous Waste Summary:

Waste code: D001

Waste name: IGNITABLE HAZARDOUS WASTES ARE THOSE WASTES WHICH HAVE A FLASHPOINT OF

LESS THAN 140 DEGREES FAHRENHEIT AS DETERMINED BY A PENSKY-MARTENS CLOSED CUP FLASH POINT TESTER. ANOTHER METHOD OF DETERMINING THE FLASH POINT OF A WASTE IS TO REVIEW THE MATERIAL SAFETY DATA SHEET, WHICH CAN BE OBTAINED FROM THE MANUFACTURER OR DISTRIBUTOR OF THE MATERIAL. LACQUER THINNER IS AN EXAMPLE OF A COMMONLY USED SOLVENT

WHICH WOULD BE CONSIDERED AS IGNITABLE HAZARDOUS WASTE.

Waste code: D035

Waste name: METHYL ETHYL KETONE

Waste code: D039

Waste name: TETRACHLOROETHYLENE

Violation Status: No violations found

Evaluation Action Summary:

Evaluation date: 10/01/2007

Evaluation: COMPLIANCE EVALUATION INSPECTION ON-SITE

Area of violation: Not reported Date achieved compliance: Not reported Evaluation lead agency: State

Evaluation date: 10/31/2001

Evaluation: COMPLIANCE ASSISTANCE VISIT

Area of violation:

Date achieved compliance:

Evaluation lead agency:

Not reported

Not reported

State

DRYCLEANERS:

Plant Number: 095-2173
DC Number: 00386
Facility Tele: 816-471-0866

Direction Distance

**EDR ID Number** Elevation Site Database(s) **EPA ID Number** 

**QUALITY HILLS CLEANERS (Continued)** 

Facility Contact: Norma Steiner

Site NA: False Dry Store: False Facility Status: Abandoned DC Plant: True Supplier: False Supplier ID: Not reported

**TESTING LABORATORY INC** 10 RCRA-NonGen 1007107087 MOD990756843

NNE 1669 JEFFERSON 1/8-1/4 KANSAS CITY, MO 64108

0.209 mi. 1104 ft.

RCRA-NonGen: Relative:

Date form received by agency: 03/03/2003 Higher

Facility name: **TESTING LABORATORY INC** 

Actual: Facility address: 1669 JEFFERSON 912 ft.

KANSAS CITY, MO 64108

EPA ID: MOD990756843 Mailing address: **JEFFERSON** 

KANSAS CITY, MO 64108

Contact: NA NA Contact address:

**JEFFERSON** 

KANSAS CITY, MO 64108 Contact country: US

Contact telephone: NA Contact email: Not reported

EPA Region: 07

Classification: Non-Generator

Description: Handler: Non-Generators do not presently generate hazardous waste

Owner/Operator Summary:

Owner/Op end date:

**TESTING LABORATORY INC** Owner/operator name:

Owner/operator address: Not reported

Not reported

Not reported

Owner/operator country: Not reported Owner/operator telephone: Not reported Legal status: Private Owner/Operator Type: Operator Owner/Op start date: 03/03/2003

**TESTING LABORATORY INC** Owner/operator name:

Owner/operator address: Not reported Not reported Owner/operator country: Not reported Owner/operator telephone: Not reported Legal status: Private

Owner/Operator Type: Owner 03/03/2003 Owner/Op start date: Owner/Op end date: Not reported

Handler Activities Summary:

U.S. importer of hazardous waste: No Mixed waste (haz. and radioactive): No Recycler of hazardous waste: No 1007110515

Direction Distance

**EDR ID Number** Elevation Site Database(s) **EPA ID Number** 

# **TESTING LABORATORY INC (Continued)**

1007107087

Transporter of hazardous waste: No Treater, storer or disposer of HW: No Underground injection activity: No On-site burner exemption: No Furnace exemption: No Used oil fuel burner: No Used oil processor: No User oil refiner: Nο Used oil fuel marketer to burner: No Used oil Specification marketer: No Used oil transfer facility: No Used oil transporter: No

Off-site waste receiver: Commercial status unknown

Historical Generators:

Date form received by agency: 08/26/1993

Facility name: **TESTING LABORATORY INC** Classification: Small Quantity Generator

Hazardous Waste Summary:

Waste code: NONE Waste name: None

Violation Status: No violations found

11 YORK INTERNATIONAL FINDS 1000830329 SE **520 W PENNWAY** RCRA-NonGen MOD985815646

1/8-1/4 KANSAS CITY, MO 64108

0.213 mi. 1125 ft.

FINDS: Relative:

Other Pertinent Environmental Activity Identified at Site Lower

Actual: The MO-DNR (Missouri Department of Natural Resources) program involves 792 ft.

a Resource Assessment and Monitoring Program, biological criteria development, monitoring of targeted sites to determine compliance with

the designated use of aquatic life protection in the standards, monitoring for 303(3) purposes, and the development of a stream

classification framework

RCRAInfo is a national information system that supports the Resource Conservation and Recovery Act (RCRA) program through the tracking of

events and activities related to facilities that generate, transport, and treat, store, or dispose of hazardous waste. RCRAInfo allows RCRA

program staff to track the notification, permit, compliance, and

corrective action activities required under RCRA.

RCRA-NonGen:

Date form received by agency: 05/06/1999

Facility name: YORK INTERNATIONAL Facility address: 520 W PENNWAY

KANSAS CITY, MO 64108

EPA ID: MOD985815646 Mailing address: W PENNWAY

KANSAS CITY, MO 64108

Direction Distance

Elevation Site Database(s) **EPA ID Number** 

#### YORK INTERNATIONAL (Continued)

1000830329

**EDR ID Number** 

Contact: MARK ELLIS 520 W PENNWAY Contact address:

KANSAS CITY, MO 64108

Contact country: US

Contact telephone: (816) 221-9675 Contact email: Not reported

EPA Region: 07

Classification: Non-Generator

Description: Handler: Non-Generators do not presently generate hazardous waste

Owner/Operator Summary:

Owner/operator name: CORP Owner/operator address: NA

NA, MO NA Owner/operator country: Not reported

Owner/operator telephone: NA Legal status: Private Owner/Operator Type: Owner Owner/Op start date: 01/01/0001 Owner/Op end date: Not reported

Handler Activities Summary:

U.S. importer of hazardous waste: Unknown Mixed waste (haz. and radioactive): Unknown Recycler of hazardous waste: Nο Transporter of hazardous waste: No Treater, storer or disposer of HW: No Underground injection activity: No On-site burner exemption: Unknown Furnace exemption: Unknown Used oil fuel burner: No Used oil processor: No User oil refiner: No Used oil fuel marketer to burner: No Used oil Specification marketer: No Used oil transfer facility: No

Off-site waste receiver: Commercial status unknown

No

**Historical Generators:** 

Used oil transporter:

Date form received by agency: 07/17/1992

Facility name: YORK INTERNATIONAL Classification: Small Quantity Generator

Violation Status: No violations found

**ELECTROSATIC EQUIPMENT CO INC RCRA-NonGen** 1007105280 12 MOD054093430

NNW **1665 JARBOE** 

1/8-1/4 KANSAS CITY, MO 64108

0.221 mi. 1167 ft.

RCRA-NonGen: Relative:

Date form received by agency: 08/26/1993 Higher

Facility name: ELECTROSATIC EQUIPMENT CO INC

Actual: Facility address: 1665 JARBOE

897 ft. KANSAS CITY, MO 64108

Direction Distance

**EDR ID Number** Elevation Site Database(s) **EPA ID Number** 

# **ELECTROSATIC EQUIPMENT CO INC (Continued)**

1007105280

EPA ID: MOD054093430

**JARBOE** Mailing address:

KANSAS CITY, MO 64108

Not reported Contact: Contact address: Not reported Not reported Not reported Contact country:

Contact telephone: Not reported Contact email: Not reported EPA Region: 07

Classification: Non-Generator

Handler: Non-Generators do not presently generate hazardous waste Description:

Handler Activities Summary:

U.S. importer of hazardous waste: Unknown Mixed waste (haz. and radioactive): Unknown Recycler of hazardous waste: No Transporter of hazardous waste: No Treater, storer or disposer of HW: No Underground injection activity: No On-site burner exemption: Unknown Furnace exemption: Unknown Used oil fuel burner: No Used oil processor: No User oil refiner: No Used oil fuel marketer to burner: No Used oil Specification marketer: No Used oil transfer facility: No Used oil transporter: No

Off-site waste receiver: Commercial status unknown

Hazardous Waste Summary:

Waste code: NONE Waste name: None

Violation Status: No violations found

1007105276 B13 **BOATMENS TRUST CO** RCRA-NonGen MOD054088802

SSE 2130 JEFFERSON 1/8-1/4 KANSAS CITY, MO 64108

0.224 mi.

1183 ft. Site 1 of 2 in cluster B

RCRA-NonGen: Relative:

Date form received by agency: 05/05/1994 Lower Facility name: **BOATMENS TRUST CO** 

Actual: Facility address: 2130 JEFFERSON

789 ft. KANSAS CITY, MO 64108 EPA ID: MOD054088802

Mailing address: PO BOX 419038

KANSAS CITY, MO 64183

Contact: JANET KEEFER PO BOX 419038 Contact address:

KANSAS CITY, MO 64183

Contact country:

(816) 691-7461 Contact telephone: Contact email: Not reported

EPA Region: 07

Direction Distance

**EDR ID Number** Elevation Site Database(s) **EPA ID Number** 

#### **BOATMENS TRUST CO (Continued)**

1007105276

Classification: Non-Generator

Description: Handler: Non-Generators do not presently generate hazardous waste

Owner/Operator Summary:

Owner/operator name: J M FORREST TRUST

Owner/operator address: Not reported Not reported

Owner/operator country: Not reported Owner/operator telephone: Not reported Legal status: Private Owner/Operator Type: Owner Owner/Op start date: 05/05/1994 Owner/Op end date: Not reported

Owner/operator name: J M FORREST TRUST

Owner/operator address: Not reported

> Not reported Not reported

Owner/operator country: Owner/operator telephone: Not reported Legal status: Private Owner/Operator Type: Operator 05/05/1994 Owner/Op start date: Owner/Op end date: Not reported

#### Handler Activities Summary:

U.S. importer of hazardous waste: No Mixed waste (haz. and radioactive): No Recycler of hazardous waste: No Transporter of hazardous waste: No Treater, storer or disposer of HW: No Underground injection activity: No On-site burner exemption: No Furnace exemption: No Used oil fuel burner: No Used oil processor: No User oil refiner: No Used oil fuel marketer to burner: No Used oil Specification marketer: No No Used oil transfer facility: Used oil transporter: No

Off-site waste receiver: Commercial status unknown

#### Historical Generators:

Date form received by agency: 10/30/1989

**BOATMENS TRUST CO** Facility name: Site name: DYNAMIC ELECTRIC Classification: Not a generator, verified

Violation Status: No violations found

Direction Distance

Elevation Site Database(s) EPA ID Number

B14 J M FORREST TRUSTEE BOATMEN'S FNB MO LUST U002012019
SSE 2130 JEFFERSON MO SPILLS N/A

1/8-1/4 KANSAS CITY, MO 64101 MO UST

0.224 mi.

1183 ft. Site 2 of 2 in cluster B

Relative: LUST:

**Lower** Facility ID: ST0008911

Region: KC

Actual: Spill Number: 940902-1526-BWH

**789 ft.** Release Date: 9/2/1994

Release Type: UNDERGROUND STORAGE TANK

Source: Not reported

Media Affected: SOIL, BUILDING

Date Cleanup Started: 8/24/1994

Date Cleanup Finished: 9/22/1994

Active: No

Date Of NFA Letter From DNR:Not reportedDate Record Meets Archive Criteria:Not reportedRemediation ID:R004918

Funding Agency: 1

Rank: Not reported Emergeny Response Date: Not reported Emergency Cleanup Start: 9/2/1994
Referred To DGLS for Investigation: Not reported

Contractor Performing Clean Up: FINENVIRONMENTAL

Remediation Techniques: Excavation, Site Characterization, Land Fill, Site Characterization, Land Fill, Tank Closure, Land Fill, Tank Closure, , Tank Closure

RBCA NFA: 0
Project Manager: L

Next Correspondence/Update With Fac:
Date Added:
Date Record Edited:
Person Adding Or Editing Record:
Facility Sent To State Archive:

Not reported
6/30/1995
4/2/1998
N\$TUFTB
Yes

Date Remediation Unit Closed The File: Not reported

Site Affectd By Funding Level From PSTIF: No
Lust 2a Flag: -1
Lust 2a Flag Date: 9/30/2003
Lust 2b Flag: -1
Lust 2b Flag Date: 9/30/2008
Lust 3a Flag: -1

Lust 3a Flag Date: 9/30/2003 Lust 3b Flag: -1

Lust 3b Flag Date: 9/30/2008

Lust 4 Flag: 0

Lust 4 Flag Date: Not reported Lat/Long (dms): Not reported

Comments: 1/24/98 MJK All boring samples are nondetect. Site closure approved.

MO SPILLS:

Facility ID: 9409021526BWH Spill Number: 9409021526BWH Date Reported: 9/2/1994 Spill Time: Not reported Regional Office: KCRO Report Origin: 3002

Incident Date: Not reported Lat/Long: 36.889357 -96.406846

Discovery Date: 9/2/1994 Discovery Time: Not reported

Fish Kill Involved: No Email: No

Site Code: Not reported Final Rept: 9/2/1994

**EDR ID Number** 

Direction Distance

Elevation Site Database(s) EPA ID Number

# J M FORREST TRUSTEE BOATMEN'S FNB (Continued)

U002012019

**EDR ID Number** 

Dt Last Update: 9/2/1994 PR Last Update: nrharrb

Final PDF: Not reported Cause: LEAKING TANK

Agencies: 5002 Medium Affected: SOIL

Medium Affected: GROUNDWATER

Costs from incident tracked for cost recovery?: No

Date Cost Tracking Begins For An EER Incident: Not reported Staff Initials verifying data entry record of an EER call: Not reported Date Data Entry Of An EER Call Is Verified: Not reported Contractor: Not reported EER On Site Coordinator: Not reported Is A Container Investigation Needed?: False Regional Office Is Following Up?: False Is A Chemical Pickup Needed?: False Shelter In Place?: Not reported Is This A Continuous Release To Be Monitered?: False

Utm Measurement For Gps:
Utm Measurement For Gps:
Not reported
Utm Zone For Gps:
Not reported
Utm Zone For Gps:
Not reported
Not reported
Not reported
Not reported
Not reported
Method Of Determining Locational Gps Data:
Not reported
Not reported
Not reported
Not reported
Not reported

Materials: WASTE OIL

Response Summary: EER REFERRED TO THE LUST UNIT FOR INVESTIGATION.

Summary: CALLER REPORTS ENCOUNTERING CONTAMINATED SOIL DURING THE REMOVAL OF AN

UNDERGROUND STORAGE TANK.

Additional Info: Not reported

Date emergency no longer exists though clean-up may be on-going: 9/2/1994

Program code of the reg office to which EER incident is referred: Not reported

UST:

Facility ID: ST0008911 Facility Addr2: Not reported

Facility Cnty: 95

Contact: JANET KEEFER
Contact Title: AUTHORIZED REP
Signer: JOHN ARCHER
Signer's Title: AUTH REP
UserName: N\$PUCKK

Region: KC

Lat/Long: 39.087228482 / -94.592655611

 Lat/Long (dms):
 Not reported

 Easting:
 362254.973671

 Northing:
 4327663.73611

Number Of Tanks Upgraded: 0

Method Data Was Obtained: Street Centerline

Accuracy Of Geospatial Data: 8

Owner Of Geospatial Data: Hazardous Waste Program

Amount Of Deviation In Accuracy:

Amount Due:

O

Amount Paid:

Deviation In Meters; Feet; Pdop; Score:

Geospatial Point Line Area Indicator:

Geospatial Horizontal Reference Datum:

Where Geospatial Data Collected On Site:

Geospatial Source Data Location:

HWP

Direction Distance Elevation

on Site Database(s) EPA ID Number

#### J M FORREST TRUSTEE BOATMEN'S FNB (Continued)

U002012019

**EDR ID Number** 

Geospatial Data Collected By: ROBERTS, J
Geospatial Elevation Method: Not reported
Geospatial Elevation Reference Datum: Not reported
Date Gis Data Collected: 1/15/2004

Active: No Facility Type: U

Registration Start: Not reported Registration End Date: Not reported Date Added: 6/30/1995 Date Edited: 12/3/1997 Certificate Printed: No

Dt Certificate Printed: Not reported

Create Invoice: No
Receipt: No
Archive: No
House Bill: Yes
Label Printed: No

Facility Status: Registered

Moratorium: No

Archive Date: Not reported Resp Party: Not reported RP Contact: Not reported Resp Party Addr: Not reported Resp Party City, St, Zip: Not reported RP Area Code: Not reported RP Telephone Prefix: Not reported RP Telephone Suffix: Not reported

RP Undeliverable: No
Area Code: 816
Telephone Prefix: 691
Telephone Suffix: 7461
Date Received: 8/11/1994
New Facility: No

Owner:

Owner ID: OW05852

Owner Name: BOATMENS 1ST NATIONAL BANK OF KC

Owner Address: PO BOX 419038 TRUSTEE Owner City,St,Zip: KANSAS CITY, MO 64183

Owner County Code: 95 Owner Phone: 6917903

Mail Was Not Deliverable: No

Is Owner Active?: No

Date Registration Received: Not reported

Date Record Added: 6/30/1995

Date Record Edited: Not reported

Name of Person Editing Record: Not reported

Comments: Not reported

Tank ID: 1
Tank Double Wall: 0

Tank Type: Below Ground
Tank Status: Removed
Meet 98 Update Requirements: No

Date Tank Installed: Not reported Tank Material: Steel

Other Type Of Tank Material: Not reported

Direction Distance

Elevation Site Database(s) EPA ID Number

# J M FORREST TRUSTEE BOATMEN'S FNB (Continued)

U002012019

**EDR ID Number** 

Tank Internal Protection: No

Other Tank Internal Protection: Not reported Tank Internal Protection Date: Not reported Tank External Protection: Unknown Other Type Tank Extrn Protec: Not reported Tank External Protec Date: Not reported 8/1/1994 Date Tank Last Used: Date Tank Permanently Closed/ Removed: 2/6/1998 Tank Fees Waived: Yes Expedite Closure On Tank?: No

Responsible Person Expediting Closure:
Temporary Status Verified Date:
Admin Fee 585:
Date Administratively Closed:
Not reported
Not reported
Not reported

Registration Fee 586: 0

Date Record Added: 6/30/1995
Date Record Edited: 8/27/1996
Person Adding/Editing Record: N\$HOEGR

Amt Assessed By Current Cycle: 0
Amount Curently Due: 0
Date Of NFA Letter: 2/6/1998
Is Tank Used For Emergency Generator: No

Date Closure Notice Received: 8/11/1994
Date Of Aprroval Letter: 2/6/1998

Firm Closing Tank: INDUSTRIAL COMPLIANCE

Date Closure Report Received: 11/22/1994
Registration End Date: Not reported
LockOut Flag: No

Risk Type: Not reported
Soil Type: Not reported
GW Flow: Not reported
Offsite Impact: Not reported
Free Product: Not reported
Drinking Water: Not reported

Tank Compartment:

Tank Compartment PK: 22172
Tank PK: 22172
Compartment No: 1
Compartment Status: Removed
Compartment Temp Verified Dt: Not reported
Capacity: 1000
Pipe Installation Dt: Not reported

Pipe System: 4
Pipe Material: 0

Pipe Material Other:
Pipe Protection:
Not reported
Not reported
Not reported
Not reported

Pipe Double Wall:

Substance:

Substance Other:

Hazardous Substance:

Case Number:

Not reported

Not reported

Not reported

 Mixture:
 0

 Date of Last Use:
 8/1/1994

 Spill Protection:
 0

 Tanks Use:
 0

Direction Distance

Elevation Site Database(s) EPA ID Number

 C15
 SMITH GRIEVES COMPANY
 FINDS
 1000402561

 ENE
 1717 WASHINGTON ST
 RCRA-NonGen
 MOD007121262

1/8-1/4 0.231 mi.

1218 ft. Site 1 of 2 in cluster C

KANSAS CITY, MO 64108

Relative: FINDS:

Higher Other Pertinent Environmental Activity Identified at Site

Actual: The MO-DNR (Missouri Department of Natural Resources) program involves 874 ft.

a Resource Assessment and Monitoring Program, biological criteria development, monitoring of targeted sites to determine compliance with

the designated use of aquatic life protection in the standards, monitoring for 303(3) purposes, and the development of a stream

classification framework

RCRAInfo is a national information system that supports the Resource Conservation and Recovery Act (RCRA) program through the tracking of

events and activities related to facilities that generate, transport,

and treat, store, or dispose of hazardous waste. RCRAInfo allows RCRA

program staff to track the notification, permit, compliance, and

corrective action activities required under RCRA.

RCRA-NonGen:

Date form received by agency: 09/06/2001

Facility name: SMITH GRIEVES COMPANY

Facility address: 1717 WASHINGTON ST

KANSAS CITY, MO 64108

EPA ID: MOD007121262 Mailing address: PO BOX 419573

KANSAS CITY, MO 641412573

Contact: GREGORY SMITH
Contact address: PO BOX 419573

KANSAS CITY, MO 641412573

Contact country: US

Contact telephone: (816) 421-2020 Contact email: Not reported

EPA Region: 07 Land type: Private

Classification: Non-Generator

Description: Handler: Non-Generators do not presently generate hazardous waste

Owner/Operator Summary:

Owner/operator name: WASHINGTON STREET PROPERTIES

Owner/operator address: 1717 WASHINGTON

KANSAS CITY, MO 64108

Owner/operator country: Not reported
Owner/operator telephone: (816) 421-2020

Legal status: Private
Owner/Operator Type: Owner
Owner/Op start date: 01/01/0001
Owner/Op end date: Not reported

Handler Activities Summary:

U.S. importer of hazardous waste: Unknown Mixed waste (haz. and radioactive): Unknown Recycler of hazardous waste: No

**EDR ID Number** 

Direction Distance

Elevation Site Database(s) **EPA ID Number** 

# SMITH GRIEVES COMPANY (Continued)

1000402561

**EDR ID Number** 

Transporter of hazardous waste: No Treater, storer or disposer of HW: No Underground injection activity: No On-site burner exemption: Unknown Furnace exemption: Unknown Used oil fuel burner: No Used oil processor: No User oil refiner: No Used oil fuel marketer to burner: No Used oil Specification marketer: No Used oil transfer facility: No Used oil transporter: No

Off-site waste receiver: Commercial status unknown

Historical Generators:

Date form received by agency: 11/15/1995

SMITH GRIEVES COMPANY Facility name:

Classification: Conditionally Exempt Small Quantity Generator

Facility Has Received Notices of Violations:

Regulation violated: Not reported Area of violation:

Generators - General

Date violation determined: 03/04/1986 Date achieved compliance: 05/01/1986 Violation lead agency: State

Enforcement action: WRITTEN INFORMAL

Enforcement action date: 03/24/1986 Enf. disposition status: Not reported Enf. disp. status date: Not reported Enforcement lead agency: State Proposed penalty amount: Not reported Final penalty amount: Not reported Paid penalty amount: Not reported

**Evaluation Action Summary:** 

Evaluation date: 03/04/1986

Evaluation: COMPLIANCE EVALUATION INSPECTION ON-SITE

Generators - General Area of violation:

05/01/1986 Date achieved compliance: Evaluation lead agency: State

C16 **OFFICE/WAREHOUSE MO LUST** U001162846 **ENE** 1710 WASHINGTON **MO UST** N/A

KANSAS CITY, MO 64108 1/8-1/4

0.235 mi.

1240 ft. Site 2 of 2 in cluster C

LUST: Relative:

ST0007311 Facility ID: Higher Region: KC Actual: Spill Number:

Not reported 876 ft. Release Date: 4/25/1991

Release Type: UNDERGROUND STORAGE TANK

Not reported Source: Media Affected: Not reported Date Cleanup Started: 4/25/1991 Date Cleanup Finished: 6/12/1992

Direction Distance

Elevation Site Database(s) EPA ID Number

OFFICE/WAREHOUSE (Continued)

U001162846

**EDR ID Number** 

Active: No

Date Of NFA Letter From DNR:Not reportedDate Record Meets Archive Criteria:Not reportedRemediation ID:R002452

Funding Agency: 1

Rank:

Emergeny Response Date:

Emergency Cleanup Start:

Referred To DGLS for Investigation:

Contractor Performing Clean Up:

Remediation Techniques:

Not reported

Not reported

Not reported

Excavation

RBCA NFA: 0
Project Manager: L

Next Correspondence/Update With Fac: Not reported
Date Added: 6/30/1995
Date Record Edited: 1/25/1999

Person Adding Or Editing Record: NREQHW-RICKK

Facility Sent To State Archive: Yes

Date Remediation Unit Closed The File: Not reported

Site Affectd By Funding Level From PSTIF: No Lust 2a Flag: -1

 Lust 2a Flag Date:
 9/30/2003

 Lust 2b Flag:
 -1

 Lust 2b Flag Date:
 9/30/2008

 Lust 3a Flag:
 -1

 Lust 3a Flag Date:
 9/30/2003

 Lust 3a Flag Date:
 9/30/2003

 Lust 3b Flag:
 -1

 Lust 3b Flag Date:
 9/30/2008

Lust 4 Flag: 0

Lust 4 Flag Date: Not reported Lat/Long (dms): Not reported

Comments: Not reported

UST:

Facility ID: ST0007311 Facility Addr2: Not reported

Facility Cnty: 95

Contact: SELMA S. BLOCK--BOATMANS BANK

Contact Title: TRUSTEE

Signer: JANET M. KEEFER FOR S. BLOCK

Signer's Title: Not reported UserName: Not reported

Region: KC

Lat/Long: 39.093223821 / -94.589985696

 Lat/Long (dms):
 Not reported

 Easting:
 362497.546237

 Northing:
 4328325.06379

Number Of Tanks Upgraded: 0

Method Data Was Obtained: Street Centerline

Accuracy Of Geospatial Data: 8

Owner Of Geospatial Data: Hazardous Waste Program

Amount Of Deviation In Accuracy:

Amount Due:

Amount Paid:

Deviation In Meters; Feet; Pdop; Score:

Geospatial Point Line Area Indicator:

Geospatial Horizontal Reference Datum:

NAD83

Direction Distance

Elevation Site Database(s) EPA ID Number

#### OFFICE/WAREHOUSE (Continued)

U001162846

**EDR ID Number** 

Where Geospatial Data Collected On Site: Not reported Geospatial Source Data Location: HWP Geospatial Data Collected By: ROBERTS, J Geospatial Elevation Method: Not reported Geospatial Elevation Reference Datum: Not reported Date Gis Data Collected: 1/15/2004

Active: No Facility Type: U

Registration Start: Not reported Registration End Date: Not reported Date Added: 6/30/1995 Date Edited: 3/22/1996 Certificate Printed: No

Dt Certificate Printed: Not reported

Create Invoice: No
Receipt: No
Archive: No
House Bill: Yes
Label Printed: No

Facility Status: Registered

Moratorium: No

Archive Date: Not reported Resp Party: Not reported RP Contact: Not reported Resp Party Addr: Not reported Not reported Resp Party City, St, Zip: RP Area Code: Not reported RP Telephone Prefix: Not reported RP Telephone Suffix: Not reported

RP Undeliverable: No
Area Code: 573
Telephone Prefix: 221
Telephone Suffix: 2800
Date Received: 4/4/1991
New Facility: No

Owner:

Owner ID: OW05426

Owner Name: SELMA S. BLOCK C/O BOATMANS BANK

No

Owner Address: PO BOX 415038 Owner City,St,Zip: KANSAS CITY, MO 64183

Owner County Code: 95 Owner Phone: 2212800

Mail Was Not Deliverable: No

Is Owner Active?: No

Date Registration Received: Not reported

Date Record Added: 6/30/1995
Date Record Edited: Not reported

Name of Person Editing Record: Not reported

Comments: Not reported

Tank ID: 1
Tank Double Wall: 0

Tank Type: Below Ground
Tank Status: Removed
Meet 98 Update Requirements:

Date Tank Installed: Not reported

Direction Distance

Elevation Site Database(s) **EPA ID Number** 

# OFFICE/WAREHOUSE (Continued)

U001162846

**EDR ID Number** 

Tank Material: Steel

Not reported Other Type Of Tank Material:

Tank Internal Protection: No

Other Tank Internal Protection: Not reported Tank Internal Protection Date: Not reported Tank External Protection: None

Other Type Tank Extrn Protec: Not reported Tank External Protec Date: Not reported Date Tank Last Used: 6/16/1992 Date Tank Permanently Closed/ Removed: 6/16/1992 Tank Fees Waived: No Expedite Closure On Tank?: No

Responsible Person Expediting Closure: Not reported Temporary Status Verified Date: Not reported Admin Fee 585: Not reported Date Administratively Closed: Not reported

Registration Fee 586:

6/30/1995 Date Record Added: Date Record Edited: Not reported Person Adding/Editing Record: Not reported

Amt Assessed By Current Cycle: 0 Amount Curently Due: 0 Date Of NFA Letter: 6/16/1992 Is Tank Used For Emergency Generator: No Date Closure Notice Received: 4/3/1991 Date Of Aprroval Letter: 6/16/1992

Firm Closing Tank: DRESSLER ENGINEERING

Date Closure Report Received: Not reported Registration End Date: Not reported LockOut Flag: No

Site Useage: Not reported Risk Type: Not reported Soil Type: Not reported GW Flow: Not reported Not reported Offsite Impact: Free Product: Not reported Drinking Water: Not reported

Tank Compartment:

Tank Compartment PK: 18515 18515 Tank PK: Compartment No: Compartment Status: Removed Compartment Temp Verified Dt: Not reported Capacity: 10000 Pipe Installation Dt: Not reported Pipe System: Not reported

Pipe Material:

Not reported Pipe Material Other: Pipe Protection: Not reported Not reported Pipe Protection Dt:

Pipe Double Wall: Substance: **Empty** Substance Other: Not reported Not reported Hazardous Substance: Case Number: Not reported

Mixture:

6/16/1992 Date of Last Use:

Direction Distance

**EDR ID Number** Elevation Site Database(s) **EPA ID Number** 

# OFFICE/WAREHOUSE (Continued)

U001162846

Spill Protection: 0 0 Tanks Use:

Tank ID: Tank Double Wall: 0

Tank Type: Below Ground **Tank Status:** Removed Meet 98 Update Requirements: No Date Tank Installed: Not reported

Tank Material: Steel

Other Type Of Tank Material: Not reported

Tank Internal Protection: No

Other Tank Internal Protection: Not reported Tank Internal Protection Date: Not reported Tank External Protection: None Other Type Tank Extrn Protec: Not reported Tank External Protec Date: Not reported 6/16/1992 Date Tank Last Used: Date Tank Permanently Closed/ Removed: 6/16/1992 Tank Fees Waived: No Expedite Closure On Tank?: No

Responsible Person Expediting Closure: Not reported Temporary Status Verified Date: Not reported Admin Fee 585: Not reported Date Administratively Closed: Not reported Registration Fee 586: 6/30/1995 Date Record Added:

Date Record Edited: Not reported Person Adding/Editing Record: Not reported Amt Assessed By Current Cycle:

Amount Curently Due: Date Of NFA Letter: 6/16/1992 Is Tank Used For Emergency Generator: No Date Closure Notice Received: 4/3/1991 Date Of Aprroval Letter: 6/16/1992

Firm Closing Tank: DRESSLER ENGINEERING

Date Closure Report Received: Not reported Registration End Date: Not reported

LockOut Flag: No

Site Useage: Not reported Risk Type: Not reported Soil Type: Not reported GW Flow: Not reported Offsite Impact: Not reported Free Product: Not reported **Drinking Water:** Not reported

Tank Compartment:

18516 Tank Compartment PK: Tank PK: 18516 Compartment No: Compartment Status: Removed Compartment Temp Verified Dt: Not reported Capacity: 3000 Pipe Installation Dt: Not reported Pipe System: Not reported

Direction Distance

**EDR ID Number** Elevation Site Database(s) **EPA ID Number** 

OFFICE/WAREHOUSE (Continued)

U001162846

U000282897

N/A

**MO UST** 

Pipe Material:

Not reported Pipe Material Other: Pipe Protection: Not reported Pipe Protection Dt: Not reported

Pipe Double Wall: Substance: **Empty** Substance Other: Not reported Hazardous Substance: Not reported Case Number: Not reported

Mixture:

6/16/1992 Date of Last Use:

Spill Protection: 0 Tanks Use: 0

17 **BOULEVARD MUFFLER & BRAKE** 

SE **520 SW BLVD** 

KANSAS CITY, MO 64114 1/8-1/4

0.246 mi. 1299 ft.

UST: Relative:

ST0002081 Facility ID: Lower Facility Addr2: Not reported

Actual:

Facility Cnty:

787 ft. STACIE KAMBERIS Contact:

> Contact Title: MGR

Signer: STACY KAMBERIS Signer's Title: Not reported UserName: Not reported

Region: KC

Lat/Long: 38.95575 / -94.59615 Lat/Long (dms): Not reported 361696.736936 Easting: 4313077.49198 Northing:

Number Of Tanks Upgraded:

Method Data Was Obtained: Zip Code Centroid

Accuracy Of Geospatial Data:

Owner Of Geospatial Data: Hazardous Waste Program

Amount Of Deviation In Accuracy: Not reported

Amount Due: Amount Paid:

Deviation In Meters; Feet; Pdop; Score: Not reported Geospatial Point Line Area Indicator: Not reported Geospatial Horizontal Reference Datum: Not reported Where Geospatial Data Collected On Site: Not reported Geospatial Source Data Location: Not reported Geospatial Data Collected By: Not reported Geospatial Elevation Method: Not reported Geospatial Elevation Refernce Datum: Not reported Date Gis Data Collected: Not reported

Active: No Facility Type:

Registration Start: Not reported Registration End Date: Not reported Date Added: 6/30/1995 Date Edited: Not reported

Certificate Printed: No

Direction Distance Elevation

tion Site Database(s) EPA ID Number

# **BOULEVARD MUFFLER & BRAKE (Continued)**

U000282897

**EDR ID Number** 

Dt Certificate Printed: Not reported

Create Invoice: No
Receipt: No
Archive: Yes
House Bill: Yes
Label Printed: No
Facility Status: Registered

Moratorium: No Archive Date: 10/23/2006 Resp Party: Not reported RP Contact: Not reported Not reported Resp Party Addr: Not reported Resp Party City, St, Zip: RP Area Code: Not reported RP Telephone Prefix: Not reported RP Telephone Suffix: Not reported

RP Undeliverable: No
Area Code: 573
Telephone Prefix: 363
Telephone Suffix: 4776
Date Received: 1/23/1987
New Facility: No

Owner:

Owner ID: OW05931

Owner Name: TOM J KALLIRIS
Owner Address: 211 W 75TH STREET []

Owner City,St,Zip: KANSAS CITY, MO 64114

Owner County Code: 95 Owner Phone: 3634776

Mail Was Not Deliverable: Yes

Is Owner Active?: No

Date Registration Received: Not reported

Date Record Added: 6/30/1995
Date Record Edited: Not reported

Name of Person Editing Record: Not reported

Comments: Not reported

Tank ID: 1
Tank Double Wall: 0

Tank Type: Below Ground

Tank Status: Permanently Closed in place

Meet 98 Update Requirements: No

Date Tank Installed: Not reported Tank Material: Not reported

Other Type Of Tank Material: Not reported

Tank Internal Protection: No

Other Tank Internal Protection:

Tank Internal Protection Date:

Not reported
Tank External Protection:

Other Type Tank Extrn Protec:

Tank External Protec Date:

Date Tank Last Used:

Date Tank Permanently Closed/ Removed: Not reported

Tank Fees Waived: No Expedite Closure On Tank?: No

Responsible Person Expediting Closure: Not reported

Direction
Distance

Elevation Site Database(s) EPA ID Number

# **BOULEVARD MUFFLER & BRAKE (Continued)**

U000282897

**EDR ID Number** 

Temporary Status Verified Date: Not reported Admin Fee 585: Not reported Date Administratively Closed: Not reported

Registration Fee 586: 0
Date Record Added: 6/30/1995
Date Record Edited: Not reported

Person Adding/Editing Record:
Amt Assessed By Current Cycle:
Amount Curently Due:

Not reported
0
0

Date Of NFA Letter: 10/17/1994

Is Tank Used For Emergency Generator:
Date Closure Notice Received:
9/29/1993
Date Of Aprroval Letter:
Not reported
Firm Closing Tank:
BAIR CONST
Date Closure Report Received:
Registration End Date:
Not reported
Not reported

LockOut Flag: No

Site Useage:
Risk Type:
Not reported
Soil Type:
Not reported
GW Flow:
Offsite Impact:
Free Product:
Drinking Water:
Not reported
Not reported
Not reported
Not reported
Not reported

Tank Compartment:

Tank Compartment PK: 5259
Tank PK: 5259
Compartment No: 1

Compartment Status: Permanently Closed in place

Compartment Temp Verified Dt: Not reported Capacity: 5000
Pipe Installation Dt: Not reported Pipe System: Not reported

Pipe Material: 0

Pipe Material Other: Not reported Pipe Protection: Not reported Pipe Protection Dt: Not reported

Pipe Double Wall: 0
Substance: Other
Substance Other: U.

Hazardous Substance: Not reported Case Number: Not reported

Mixture:

Date of Last Use: 10/13/1993

Spill Protection: 0
Tanks Use: 0

Tank ID: 2
Tank Double Wall: 0

Tank Type: Below Ground

Tank Status: Permanently Closed in place

Meet 98 Update Requirements: No

Date Tank Installed: Not reported Tank Material: Not reported

Other Type Of Tank Material: Not reported

Direction Distance Elevation

stance EDR ID Number evation Site Database(s) EPA ID Number

#### **BOULEVARD MUFFLER & BRAKE (Continued)**

U000282897

Tank Internal Protection: No

Other Tank Internal Protection:

Tank Internal Protection Date:

Not reported
Not reported
Unknown
Other Type Tank Extrn Protec:

Tank External Protec Date:

Not reported
Not reported
Not reported
Not reported
Date Tank Last Used:

10/13/1993
Date Tank Permanently Closed/ Removed: Not reported

Tank Fees Waived: No Expedite Closure On Tank?: No

Responsible Person Expediting Closure: Not reported Temporary Status Verified Date: Not reported Admin Fee 585: Not reported Date Administratively Closed: Not reported

Registration Fee 586: 0

Date Record Added: 6/30/1995
Date Record Edited: Not reported
Person Adding/Editing Record: Not reported

Amt Assessed By Current Cycle:

Amount Curently Due:

Date Of NFA Letter:

Is Tank Used For Emergency Generator:

Date Closure Notice Received:

Pirm Closing Tank:

Date Closure Report Received:

Not reported

BAIR CONST

Date Closure Report Received:

Not reported

Registration End Date: Not reported LockOut Flag: No

Site Useage:

Risk Type:

Soil Type:

Not reported

Not reported

Not reported

Not reported

Who reported

Not reported

Tank Compartment:

Tank Compartment PK: 5260
Tank PK: 5260
Compartment No: 1

Compartment Status: Permanently Closed in place

Compartment Temp Verified Dt: Not reported Capacity: 5000
Pipe Installation Dt: Not reported Pipe System: Not reported

Pipe Material: 0

Pipe Material Other: Not reported Pipe Protection: Not reported Pipe Protection Dt: Not reported

Pipe Double Wall: 0
Substance: Other
Substance Other: U.

Hazardous Substance: Not reported Case Number: Not reported

Mixture: 0

Date of Last Use: 10/13/1993

Spill Protection: 0
Tanks Use: 0

Direction Distance Elevation

ion Site Database(s) EPA ID Number

# **BOULEVARD MUFFLER & BRAKE (Continued)**

U000282897

**EDR ID Number** 

Tank ID: 3
Tank Double Wall: 0

Tank Type: Below Ground

Tank Status: Permanently Closed in place

Meet 98 Update Requirements: No

Date Tank Installed: Not reported Tank Material: Not reported

Other Type Of Tank Material: Not reported

Tank Internal Protection: No

Other Tank Internal Protection:

Tank Internal Protection:

Tank Internal Protection Date:

Tank External Protection:

Other Type Tank Extrn Protec:

Tank External Protec Date:

Date Tank Last Used:

Date Tank Permanently Closed/ Removed: Not reported

Tank Fees Waived: No Expedite Closure On Tank?: No

Responsible Person Expediting Closure:
Temporary Status Verified Date:
Admin Fee 585:
Not reported
Registration Fee 586:
Date Record Added:
Date Record Edited:
Not reported
Person Adding/Editing Record:
Not reported

Amt Assessed By Current Cycle: 0
Amount Curently Due: 0

Date Of NFA Letter: 10/17/1994

Is Tank Used For Emergency Generator:

Date Closure Notice Received:

Date Of Aprroval Letter:

Firm Closing Tank:

Date Closure Report Received:

Registration End Date:

No

9/29/1993

Not reported

BAIR CONST

Not reported

Not reported

LockOut Flag: No

Site Useage:
Risk Type:
Not reported
Soil Type:
Not reported
GW Flow:
Offsite Impact:
Free Product:
Drinking Water:
Not reported
Not reported
Not reported
Not reported
Not reported

Tank Compartment:

Tank Compartment PK: 5261
Tank PK: 5261
Compartment No: 1

Compartment Status: Permanently Closed in place

Compartment Temp Verified Dt: Not reported 3000
Pipe Installation Dt: Not reported Pipe System: Not reported

Pipe Material: 0

Pipe Material Other: Not reported
Pipe Protection: Not reported
Pipe Protection Dt: Not reported

Pipe Double Wall: 0

Direction Distance

**EDR ID Number** Elevation Site Database(s) **EPA ID Number** 

**BOULEVARD MUFFLER & BRAKE (Continued)** 

U000282897

U000750994

N/A

**MO LUST** 

**MO UST** 

Substance: Other Substance Other: U.

Hazardous Substance: Not reported Not reported Case Number:

Mixture:

Date of Last Use: 10/13/1993

Spill Protection: n Tanks Use: 0

**SARRAN AUTO LEASING (FRANK MOLLE)** 18

**ESE 400 SOUTHWEST BLVD** KANSAS CITY, MO 64108

1/4-1/2 0.275 mi. 1452 ft.

Relative:

Lower

LUST:

Facility ID: ST0003239 Region: KC

Actual: Not reported Spill Number: 791 ft. 5/11/1993 Release Date:

> Release Type: UNDERGROUND STORAGE TANK

Source: Media Affected: SOIL Date Cleanup Started: 5/11/1993 Date Cleanup Finished: 7/17/2002 Active: No Date Of NFA Letter From DNR: 7/19/2002 Date Record Meets Archive Criteria: 9/5/2007 Remediation ID: R003971

Funding Agency: Rank: 51

Emergeny Response Date: Not reported **Emergency Cleanup Start:** Not reported Referred To DGLS for Investigation: Not reported Contractor Performing Clean Up: Not reported Remediation Techniques: Excavation **RBCA NFA:** 0

Project Manager:

Next Correspondence/Update With Fac: Not reported Date Added: 6/30/1995 3/21/2007 Date Record Edited: LUTHER, L Person Adding Or Editing Record: Facility Sent To State Archive: No

Date Remediation Unit Closed The File: Not reported

Site Affectd By Funding Level From PSTIF: No Lust 2a Flag: Lust 2a Flag Date: 9/30/2003 Lust 2b Flag: -1 Lust 2b Flag Date: 9/30/2008 Lust 3a Flag:

Lust 3a Flag Date: 3/31/2007 Lust 3b Flag: -1 Lust 3b Flag Date: 9/30/2008 Lust 4 Flag:

Lust 4 Flag Date: Not reported Lat/Long (dms): 39 5 16 / 94 35 22

Comments: 01/12/00 HRM Reviewed file for ranking purposes. Sent status update letter.

Direction Distance Elevation

vation Site Database(s) EPA ID Number

# SARRAN AUTO LEASING (FRANK MOLLE) (Continued)

U000750994

**EDR ID Number** 

02/24/00 HRM Reviewed response. Asked for closure documention. 01/20/01 HRM Ranked file using new system. RP has not responded to any update letters. Possible candidate for investigations list? 3/13/01 JLG call from Norman Gardner, handling the site - got our status request letter & is preparing to respond with documents regarding closure. Will send them within 30 days. 4/30/01 MAS Rev'd CR and requested add't info for 9 items and requested SC work plan. 5/29/01 MAS Rec'd a phone call from Mr. Molley's attorney, John Edgar, asking for a couple of weeks to respond to the closure report review letter. OK 6/14/01 MAS rec'd phone call from Mr. Edgar to inform the dept. that he was intending on hiring a consulting firm to address the site characterization requests and asked that he be given thirty days to turn in a work plan and address the closure items. 11/14/01 MAS: rev'd request for extension for submittal of WP, gave them 30 days to respond with WP. Reviewed response letter which took care of items 4,5,6 and 7 of the April 30, 2001 dept letter. 2/5/02 ET Reviewed Dec 18, 2001 letter. Only item #9 is outstanding. Appr'd testin the utility manholes. 7/17/02 ET Reviewed results of vapor testing. Drafted a NFA. 03/21/07 - Entered NFA date in database. Unclear why it was never entered before. - LL

UST:

Facility ID: ST0003239
Facility Addr2: Not reported

Facility Cnty: 95

Contact: FRANK MOLLE
Contact Title: OWNER
Signer: FRANK MOLLE
Signer's Title: OWNER

UserName: NREQHW-WILDB

Region: KC

Lat/Long: 39.08778 / -94.58861 Lat/Long (dms): 39 5 16 / 94 35 22 Easting: 362605.957926 Northing: 4327718.81801

Number Of Tanks Upgraded: 0

Method Data Was Obtained: GPS, Carrier Phase, Static Mode (SA Off

Accuracy Of Geospatial Data:

Owner Of Geospatial Data: Hazardous Waste Program

Amount Of Deviation In Accuracy: Not reported

Amount Due: 0
Amount Paid: 0

Deviation In Meters; Feet; Pdop; Score: Not reported Geospatial Point Line Area Indicator: Not reported Geospatial Horizontal Reference Datum: Not reported Where Geospatial Data Collected On Site: Not reported Geospatial Source Data Location: Not reported Geospatial Data Collected By: Not reported Geospatial Elevation Method: Not reported Geospatial Elevation Refernce Datum: Not reported Date Gis Data Collected: Not reported

Active: No
Facility Type: U
Registration Start: 10/1/1995
Registration End Date: 9/30/2000
Date Added: 6/30/1995
Date Edited: 12/22/1998
Certificate Printed: No

Dt Certificate Printed: Not reported

Direction Distance

Elevation Site Database(s) EPA ID Number

# SARRAN AUTO LEASING (FRANK MOLLE) (Continued)

U000750994

**EDR ID Number** 

Create Invoice: No
Receipt: No
Archive: No
House Bill: No
Label Printed: No

Facility Status: Registered
Moratorium: No

Archive Date: Not reported Resp Party: Not reported RP Contact: Not reported Resp Party Addr: Not reported Resp Party City, St, Zip: Not reported Not reported RP Area Code: RP Telephone Prefix: Not reported RP Telephone Suffix: Not reported RP Undeliverable: No

RP Undeliverable: No
Area Code: 573
Telephone Prefix: 471
Telephone Suffix: 8383
Date Received: 5/12/1986
New Facility: No

Owner:

Owner ID: OW00418

Owner Name: BLUE SPRINGS INVESTMENT

Owner Address: 615 W 103RD ST []
Owner City,St,Zip: KANSAS CITY, MO 64114

Owner County Code: 95 Owner Phone: 2298800

Mail Was Not Deliverable: Yes

Is Owner Active?: No

Date Registration Received: Not reported

Date Record Added: 6/30/1995 Date Record Edited: 3/4/1996

Name of Person Editing Record: Not reported

Comments: 4/11/01 MAS Rev'd both CR and requested add't info and a SC work plan.

7/9/07 MAS: Rev'd file and found information on a registration form that UST 1 was not found during closure activities and was thought to have been removed in

1983 at the timed in 1983.

Tank ID: 1
Tank Double Wall: 0

Tank Material:

Tank Type: Below Ground
Tank Status: Removed
Meet 98 Update Requirements: No
Date Tank Installed: Not reported

Other Type Of Tank Material: Not reported

Not reported

Tank Internal Protection: No

Other Tank Internal Protection:

Tank Internal Protection Date:

Not reported Tank External Protection:

Unknown
Other Type Tank Extrn Protec:

Tank External Protec Date:

Date Tank Last Used:

Date Tank Permanently Closed/ Removed:

Not reported Not reported Not reported Not reported Not Pank Permanently Closed/ Removed:

Not Reported Not Removed:

Direction Distance Elevation

tion Site Database(s) EPA ID Number

# SARRAN AUTO LEASING (FRANK MOLLE) (Continued)

U000750994

**EDR ID Number** 

Expedite Closure On Tank?: No

Responsible Person Expediting Closure: Not reported Temporary Status Verified Date: Not reported Admin Fee 585: Not reported Date Administratively Closed: 12/1/1983

Registration Fee 586: 0

Date Record Added: 6/30/1995
Date Record Edited: 8/14/2007
Person Adding/Editing Record: LIGHT, K
Amt Assessed By Current Cycle: 0
Amount Curently Due: 0

Date Of NFA Letter: Not reported

Is Tank Used For Emergency Generator: No
Date Closure Notice Received: 7/30/1993
Date Of Aprroval Letter: Not reported

Firm Closing Tank: ENVIRONMENTAL SPECIALISTS

Date Closure Report Received: 3/19/2001
Registration End Date: Not reported
LockOut Flag: No

Site Useage: Not reported Risk Type: Not reported Soil Type: Not reported GW Flow: Not reported Offsite Impact: Not reported Free Product: Not reported Drinking Water: Not reported

Tank Compartment:

Tank Compartment PK: 7807
Tank PK: 7807
Compartment No: 1

Compartment Status: Removed
Compartment Temp Verified Dt: Not reported
Capacity: 2500

Pipe Installation Dt: Not reported Pipe System: Not reported

Pipe Material:

Pipe Material Other:
Pipe Material Other:
Not reported
Pipe Protection:
Not reported
Not reported
Not reported

Pipe Double Wall:

Substance:

Substance Other:

Hazardous Substance:

Case Number:

Not reported

Not reported

Not reported

Mixture: 0

Date of Last Use: Not reported

Spill Protection: 0
Tanks Use: 0

Tank ID: 2
Tank Double Wall: 0

Tank Type: Below Ground
Tank Status: Removed
Meet 98 Update Requirements:

No

Date Tank Installed: 1/1/1990

Direction Distance

Elevation Site Database(s) EPA ID Number

# SARRAN AUTO LEASING (FRANK MOLLE) (Continued)

U000750994

**EDR ID Number** 

Tank Material: Not reported

Other Type Of Tank Material: Not reported

Tank Internal Protection: No

Other Tank Internal Protection: Not reported Tank Internal Protection Date: Not reported Tank External Protection: Unknown Other Type Tank Extrn Protec: Not reported Tank External Protec Date: Not reported Date Tank Last Used: Not reported Date Tank Permanently Closed/ Removed: 8/2/1993 Tank Fees Waived: No Expedite Closure On Tank?: No

Responsible Person Expediting Closure:
Temporary Status Verified Date:
Admin Fee 585:
Date Administratively Closed:
Not reported
Not reported
Not reported

Registration Fee 586: 0

Date Record Added: 6/30/1995
Date Record Edited: 7/9/2007
Person Adding/Editing Record: SCOTT, M

Amt Assessed By Current Cycle:

Amount Curently Due:

Date Of NFA Letter:

T/19/2002

Is Tank Used For Emergency Generator:

Date Closure Notice Received:

Date Of Aprroval Letter:

Not reported

Firm Closing Tank: ENVIRONMENTAL SPECIALISTS

Date Closure Report Received: 3/19/2001
Registration End Date: Not reported
LockOut Flag: No

LockOut Flag:

Site Useage:

Not reported
Risk Type:

Not reported
Soil Type:

Not reported
GW Flow:

Offsite Impact:

Free Product:

Drinking Water:

Not reported
Not reported
Not reported
Not reported
Not reported

Tank Compartment:

Tank Compartment PK: 7808
Tank PK: 7808
Compartment No: 1
Compartment Status: Removed
Compartment Temp Verified Dt: Not reported
Capacity: 2500
Pipe Installation Dt: Not reported
Pipe System: Not reported

Pipe Material: 0

Pipe Material Other: Not reported Pipe Protection: Not reported Pipe Protection Dt: Not reported

Pipe Double Wall: 0

Substance: Gasoline, Including Blends

Substance Other: Not reported Hazardous Substance: Not reported Case Number: Not reported

Mixture: 0

Date of Last Use: Not reported

Direction Distance

**EDR ID Number** Elevation Site Database(s) **EPA ID Number** 

## SARRAN AUTO LEASING (FRANK MOLLE) (Continued)

0 0

U000750994

Tank ID: Tank Double Wall: 0

Spill Protection:

Tanks Use:

Tank Type: Below Ground **Tank Status:** Removed Meet 98 Update Requirements: No

Date Tank Installed: 1/1/1993 Tank Material: Steel

Other Type Of Tank Material: Not reported

Tank Internal Protection: No

Other Tank Internal Protection: Not reported Tank Internal Protection Date: Not reported Tank External Protection: Unknown Other Type Tank Extrn Protec: Not reported Tank External Protec Date: Not reported Not reported Date Tank Last Used: Date Tank Permanently Closed/ Removed: 8/2/1993 Tank Fees Waived: No Expedite Closure On Tank?: No Responsible Person Expediting Closure: Not reported

Temporary Status Verified Date: Not reported Admin Fee 585: Not reported Date Administratively Closed: Not reported Registration Fee 586: 6/30/1995 Date Record Added: Date Record Edited: 3/21/2007 Person Adding/Editing Record: BOTTOMLEY, B

Amt Assessed By Current Cycle: Amount Curently Due: Date Of NFA Letter: 7/19/2002 Is Tank Used For Emergency Generator: No Date Closure Notice Received: 7/30/1993

Date Of Aprroval Letter: Not reported

**ENVIRONMENTAL SPECIALISTS** Firm Closing Tank:

Date Closure Report Received: 3/19/2001 Not reported Registration End Date:

LockOut Flag: No

Site Useage: Not reported Risk Type: Not reported Not reported Soil Type: GW Flow: Not reported Offsite Impact: Not reported Free Product: Not reported **Drinking Water:** Not reported

Tank Compartment:

Tank Compartment PK: 7809 Tank PK: 7809 Compartment No: Compartment Status: Removed Compartment Temp Verified Dt:

Not reported Capacity: 6000 Pipe Installation Dt: Not reported

Pipe System: Not reported

Direction Distance Elevation

Site Database(s) **EPA ID Number** 

# SARRAN AUTO LEASING (FRANK MOLLE) (Continued)

U000750994

**EDR ID Number** 

Pipe Material:

Not reported Pipe Material Other: Pipe Protection: Not reported Pipe Protection Dt: Not reported

Pipe Double Wall:

Gasoline, Including Blends Substance:

Substance Other: Not reported Hazardous Substance: Not reported Case Number: Not reported

Mixture:

Date of Last Use: Not reported

Spill Protection: 0 Tanks Use: 0

Tank ID: 4 Tank Double Wall: 0

Tank Type: Below Ground **Tank Status:** Removed Meet 98 Update Requirements: No

Date Tank Installed: 1/1/1993

Tank Material:

Other Type Of Tank Material: Not reported Tank Internal Protection: No Other Tank Internal Protection: Not reported Tank Internal Protection Date: Not reported Tank External Protection: Unknown Other Type Tank Extrn Protec: Not reported Tank External Protec Date: Not reported 8/1/1993 Date Tank Last Used:

Date Tank Permanently Closed/ Removed: Not reported Tank Fees Waived: No

Expedite Closure On Tank?: Responsible Person Expediting Closure: Not reported Temporary Status Verified Date: Not reported Admin Fee 585: Not reported Date Administratively Closed: Not reported

No

Registration Fee 586: Date Record Added: 6/30/1995 Date Record Edited: 3/21/2007 Person Adding/Editing Record: BOTTOMLEY, B

Amt Assessed By Current Cycle: 0 Amount Curently Due: 0

Date Of NFA Letter: 7/19/2002 Is Tank Used For Emergency Generator: No

Date Closure Notice Received: Not reported Date Of Aprroval Letter: Not reported Firm Closing Tank: Not reported Date Closure Report Received: Not reported Registration End Date: Not reported

LockOut Flag:

Site Useage: Not reported Risk Type: Not reported Soil Type: Not reported GW Flow: Not reported Offsite Impact: Not reported

Direction Distance

**EDR ID Number** Elevation Site Database(s) **EPA ID Number** 

# SARRAN AUTO LEASING (FRANK MOLLE) (Continued)

U000750994

Free Product: Not reported Drinking Water: Not reported

Tank Compartment:

Tank Compartment PK: 7810 Tank PK: 7810 Compartment No:

Compartment Status: Removed Compartment Temp Verified Dt: Not reported

Capacity: 6000

Pipe Installation Dt: Not reported Pipe System: Not reported Pipe Material:

Pipe Material Other: Not reported Pipe Protection: Not reported Pipe Protection Dt: Not reported

Pipe Double Wall:

Substance: Gasoline, Including Blends

Substance Other: Not reported Hazardous Substance: Not reported Case Number: Not reported

Mixture:

Date of Last Use: 8/1/1993 Spill Protection: Tanks Use: 0

Tank ID: 5

Tank Double Wall: 0

Below Ground Tank Type: **Tank Status:** Removed Meet 98 Update Requirements: No

Date Tank Installed: 1/1/1993 Tank Material: Steel

Other Type Of Tank Material: Not reported Tank Internal Protection: No Other Tank Internal Protection: Not reported Tank Internal Protection Date: Not reported Tank External Protection: Unknown Not reported Other Type Tank Extrn Protec: Not reported Tank External Protec Date: Date Tank Last Used: 8/1/1993

Date Tank Permanently Closed/ Removed: Not reported

Tank Fees Waived: No Expedite Closure On Tank?: No

Responsible Person Expediting Closure: Not reported Temporary Status Verified Date: Not reported Admin Fee 585: Not reported Date Administratively Closed: Not reported

Registration Fee 586: 0

Date Record Added: 6/30/1995 Date Record Edited: 3/21/2007 BOTTOMLEY, B Person Adding/Editing Record:

Amt Assessed By Current Cycle: n Amount Curently Due: 0

Date Of NFA Letter: 7/19/2002 Is Tank Used For Emergency Generator:

Distance

Elevation Site Database(s) EPA ID Number

# SARRAN AUTO LEASING (FRANK MOLLE) (Continued)

U000750994

**EDR ID Number** 

Date Closure Notice Received:

Date Of Aprroval Letter:

Firm Closing Tank:

Date Closure Report Received:

Registration End Date:

LockOut Flag:

Not reported

Not reported

Not reported

Not reported

Not reported

Not reported

Site Useage:
Risk Type:
Not reported
Soil Type:
Not reported
Whose Soil Type:
Not reported
Whose Soil Type:
Not reported
Whose Soil Type:
Not reported
Not reported
Free Product:
Not reported
Prinking Water:
Not reported

Tank Compartment:

Tank Compartment PK: 7811
Tank PK: 7811
Compartment No: 1
Compartment Status: Remo

Compartment Status: Removed
Compartment Temp Verified Dt: Not reported
Capacity: 1000
Pipe Installation Dt: Not reported

Pipe System: 4
Pipe Material: 0

Pipe Material Other: Not reported Pipe Protection: Not reported Pipe Protection Dt: Not reported

Pipe Double Wall:

Substance:

Substance Other:

Hazardous Substance:

Case Number:

Not reported

Not reported

Not reported

 Mixture:
 0

 Date of Last Use:
 8/1/1993

 Spill Protection:
 0

 Tanks Use:
 0

19 H & S SERVICE CO South 700 SW BLVD

1/4-1/2 KANSAS CITY, MO 64108

0.285 mi. 1507 ft.

Relative: LUST:

Lower Facility ID: ST0002002

Region: KC

 Actual:
 Spill Number:
 09022-nb-1115

 782 ft.
 Release Date:
 9/19/1991

Release Type: UNDERGROUND STORAGE TANK

Source: Not reported

Media Affected: SOIL, GROUND WATER

Date Cleanup Started: 7/19/1991
Date Cleanup Finished: Not reported
Active: Yes

Date Of NFA Letter From DNR:Not reportedDate Record Meets Archive Criteria:Not reportedRemediation ID:R003369

U000282685

N/A

**MO LUST** 

**MO UST** 

Map ID MAP FINDINGS Direction

Distance Elevation

**EPA ID Number** Site Database(s)

## H & S SERVICE CO (Continued)

U000282685

**EDR ID Number** 

Funding Agency: 37 Rank:

Emergeny Response Date: Not reported **Emergency Cleanup Start:** Not reported Referred To DGLS for Investigation: Not reported Contractor Performing Clean Up: Fine Environmental

Remediation Techniques: Corrective Action, Free Product Recovery, Monitoring, W

RBCA NFA: Project Manager: G Next Correspondence/Update With Fac: 8/10/2008 Date Added: 6/30/1995 Date Record Edited: 3/11/2008 Person Adding Or Editing Record: GARRETT, V

Facility Sent To State Archive:

Date Remediation Unit Closed The File: Not reported

Site Affectd By Funding Level From PSTIF: No Lust 2a Flag: Lust 2a Flag Date:

9/30/2003 Lust 2b Flag:

9/30/2008 Lust 2b Flag Date: Lust 3a Flag: n

Lust 3a Flag Date: Not reported

Lust 3b Flag:

Lust 3b Flag Date: Not reported Lust 4 Flag: Lust 4 Flag Date: Not reported Lat/Long (dms): Not reported

Comments: 4/14/95 JM APPROVED CAP MODIFICATIONS. AWAITING ACTIVITIES UPDATE. 8/9/99 kk

> sent update letter for CAP plan that was approved on 4/14/95. 12/14/00 kk rev SC work plan (11/30/00). Approved 10 soil borings to confirm contamination on and off-site. Up to eight of the borings will be converted into gw monitoring wells. 9/14/01 kk rev file. Reg update on SC plan. 12/20/01 kk rev response letter dated November 15, 2001. Sent response back indicating we still need site characterization work.1/17/03 BAS - sent request update letter 1/15/04 MLM- Review add site charact report with recommendations/proposal. 7 borings have benzene or TPH over soil limits. 11 wells have BTEX or TPH over gw limits. Existing well EW-1 has free product. PROPOSAL recomments 1. Perform a short term (four events) high vacuum extraction (HVE) recovery at wells MW-1, MW-2, MW-3, and EW-1 to recover free product and groundwater containing elevated concentrations of BTEX and TPH. 2. Provide a summary report for the HVE.3. Prepare an encroachment permit for drilling in off-site areas in the city right-of-way. 4. Install 5 permanent off-site monitoring wells. 5. Prepare a site characterization report. Approved, but indicated MRBCA data could be collectedat the same time. Requested one additional well located SW of EW1 with free product. They can choose for: 60 days for new proposal or may continue with work plan as writing (with extra well) gave 160 days for report. 02/19/04 MLM - Review letter from consultant indicating PSTIF will not cover costs of survey for off-site drilling (\$6000), will only act when MDNR and PSTIF agree. Spoke to Dave Pate and we agree to have them collect MRBCA data and perform initial phases of risk assessment todetermine if off-site investigation is necessary. Send letter stating so. 04/29/2005 - Found two work plans from different consultants. Contacted Fine Environmental. Received fax of letter from owner representative stating new consultant is FineEnvironmental. Approved Work Plan for 10 borings with 6 wells. - LL 9/27/05:HM:revd T-1 and 2 report of July 19, 05. Regestd response to 5 items. 10/25/05 - Reviewed responses to risk assessment comments. All items addressed adequately. Requested GW monitoring report in 90 days, and free

Direction Distance Elevation

Site Database(s) **EPA ID Number** 

## H & S SERVICE CO (Continued)

U000282685

**EDR ID Number** 

product recovery report in 30 days. - LL 8/21/06 MA rev a limited SC/groundwater monitoring report. FP is still present in EW-1, MW-12, MW-14, and MW-18 at a thickness that ranges between 1 to 7 inches. The HVE events have been successful in FP recovery efforts during which most of the FP was recovered from MW-14 and MW-18. However, a measurable amount of FP is still present in EW-1 and MW-12. Therefore, concurred with recommendations to continue FP recovery/groundwater monitoring activities to establish plume stability. 1/10/08 vg rev gwmr, FP still present in EW-1, need to continue FPR activities & GWM. Also advised that their Tier 2 SSTLs were not properly calculated due to useof improper value for FOC. SSTLs need to be recalculated. Also need to determine the usability of gw for future domestic use pathway. Also need to replace or repair MW2 & MW3 because they are in an area where there has been FP and the gw levels have always been several feet above the top of the screened interval. 3/11/08 vg app wp for closure and replacement of MW-2 & MW-3, 3 HVE events for FPR, and 4 gwm events. Also reviewed response regarding FOC analysis, lab confirmed that the reported value has already been converted from organic matter to carbon content. That conversion was built into the lab's reporting method. Therefore the FOC value can be used directly as reported by lab.

UST:

Facility ID: ST0002002 Facility Addr2: Not reported

Facility Cnty:

Not reported Contact: Contact Title: Not reported JOE CARAWAY Signer: Signer's Title: Not reported UserName: Not reported

Region: KC

Lat/Long: 39.08555 / -94.58385 Lat/Long (dms): Not reported Easting: 363013.342995 Northing: 4327464.1409

Number Of Tanks Upgraded:

Method Data Was Obtained: Zip Code Centroid

Accuracy Of Geospatial Data:

Owner Of Geospatial Data: Hazardous Waste Program

Amount Of Deviation In Accuracy: Not reported

Amount Due: n Amount Paid:

Deviation In Meters; Feet; Pdop; Score: Not reported Geospatial Point Line Area Indicator: Not reported Geospatial Horizontal Reference Datum: Not reported Where Geospatial Data Collected On Site: Not reported Geospatial Source Data Location: Not reported Geospatial Data Collected By: Not reported Geospatial Elevation Method: Not reported Geospatial Elevation Refernce Datum: Not reported Date Gis Data Collected: Not reported

Active: No Facility Type:

Registration Start: Not reported Registration End Date: Not reported Date Added: 6/30/1995 Date Edited: 3/22/1996 Certificate Printed: No

Direction Distance

**EDR ID Number** Elevation Site Database(s) **EPA ID Number** 

# H & S SERVICE CO (Continued)

U000282685

Dt Certificate Printed: Not reported

Create Invoice: No Receipt: No Archive: No House Bill: Yes Label Printed: No

**Facility Status:** Registered

Moratorium: No

Archive Date: Not reported Resp Party: Not reported RP Contact: Not reported Not reported Resp Party Addr: Not reported Resp Party City, St, Zip: RP Area Code: Not reported RP Telephone Prefix: Not reported RP Telephone Suffix: Not reported

RP Undeliverable: No

Area Code: Not reported Telephone Prefix: Not reported Telephone Suffix: Not reported Date Received: 3/14/1985 New Facility: No

Owner:

OW02007 Owner ID:

H & S SERVICE CO Owner Name: Owner Address: 700 SW BLVD Owner City,St,Zip: KANSAS CITY, MO 64108

Owner County Code: 95 4210974 Owner Phone:

Mail Was Not Deliverable: Yes

Is Owner Active?: No

Date Registration Received: Not reported

Date Record Added: 6/30/1995 Date Record Edited: Not reported

Name of Person Editing Record: Not reported

Comments: Not reported

Tank ID: Tank Double Wall: 0

Tank Type: Below Ground **Tank Status:** Removed Meet 98 Update Requirements: No

Date Tank Installed: Not reported Tank Material: Steel

Other Type Of Tank Material: Not reported

Tank Internal Protection: No

Not reported Other Tank Internal Protection: Tank Internal Protection Date: Not reported Tank External Protection: Unknown Other Type Tank Extrn Protec: Not reported Tank External Protec Date: Not reported 8/20/1991 Date Tank Last Used: Date Tank Permanently Closed/ Removed: Not reported

Tank Fees Waived: No Expedite Closure On Tank?: No

Responsible Person Expediting Closure: Not reported

Direction Distance

Elevation Site Database(s) EPA ID Number

H & S SERVICE CO (Continued)

U000282685

**EDR ID Number** 

Temporary Status Verified Date: Not reported Admin Fee 585: Not reported Date Administratively Closed: Not reported

Registration Fee 586: 0

Date Record Added: 6/30/1995
Date Record Edited: Not reported
Person Adding/Editing Record: Not reported

Amt Assessed By Current Cycle: 0
Amount Curently Due: 0

Date Of NFA Letter: Not reported

Is Tank Used For Emergency Generator: No
Date Closure Notice Received: 8/20/1991
Date Of Aprroval Letter: Not reported

Firm Closing Tank: UNDERGROUND ENVIROMENTAL

Date Closure Report Received: Not reported Registration End Date: Not reported LockOut Flag: No

Site Useage: Not reported Risk Type: Not reported Soil Type: Not reported GW Flow: Not reported Offsite Impact: Not reported Free Product: Not reported Drinking Water: Not reported

Tank Compartment:

Tank Compartment PK: 4981
Tank PK: 4981
Compartment No: 1

Compartment Status: Removed
Compartment Temp Verified Dt: Not reported
Capacity: 4000

Pipe Installation Dt: Not reported Pipe System: Not reported

Pipe Material: 0

Pipe Material Other:
Pipe Protection:
Not reported
Pipe Protection Dt:
Not reported
Not reported

Pipe Double Wall:

Substance: Gasoline, Including Blends

Substance Other: Not reported Hazardous Substance: Not reported Case Number: Not reported

Mixture:

Date of Last Use: 8/20/1991
Spill Protection: 0
Tanks Use: 0

Tank ID: 2
Tank Double Wall: 0

Tank Type: Below Ground
Tank Status: Removed
Meet 98 Update Requirements: No

Date Tank Installed: Not reported Tank Material: Steel

Other Type Of Tank Material: Not reported

Direction Distance

Elevation Site Database(s) EPA ID Number

# H & S SERVICE CO (Continued)

U000282685

**EDR ID Number** 

Tank Internal Protection: Yes

Other Tank Internal Protection:

Tank Internal Protection Date:

Not reported
Not reported
Unknown
Other Type Tank Extrn Protec:

Tank External Protec Date:

Not reported
Not reported
Not reported
Not reported
Pate Tank Last Used:

Not reported
Not reported
Not reported
Not reported
Not reported
Not reported

Tank Fees Waived: No Expedite Closure On Tank?: No

Responsible Person Expediting Closure:
Temporary Status Verified Date:
Admin Fee 585:
Date Administratively Closed:
Not reported
Not reported
Not reported

Registration Fee 586: 0

Date Record Added: 6/30/1995
Date Record Edited: Not reported
Person Adding/Editing Record: Not reported

Amt Assessed By Current Cycle: 0
Amount Curently Due: 0

Date Of NFA Letter:

Is Tank Used For Emergency Generator:

Date Closure Notice Received:

Date Of Aprroval Letter:

Not reported

8/20/1991

Not reported

Firm Closing Tank: UNDERGROUND ENVIROMENTAL

Date Closure Report Received: Not reported Registration End Date: Not reported

LockOut Flag: No

Site Useage: Not reported Risk Type: Not reported Soil Type: Not reported GW Flow: Not reported Offsite Impact: Not reported Free Product: Not reported Drinking Water: Not reported

Tank Compartment:

Tank Compartment PK: 4982
Tank PK: 4982
Compartment No: 1
Compartment Status: Removed
Compartment Temp Verified Dt: Not reported
Capacity: 4000
Pipe Installation Dt: Not reported
Pipe System: Not reported

Pipe Material: 0

Pipe Material Other: Not reported Pipe Protection: Not reported Pipe Protection Dt: Not reported

Pipe Double Wall: 0

Substance: Gasoline, Including Blends

Substance Other: Not reported Hazardous Substance: Not reported Case Number: Not reported

Mixture: 0

Date of Last Use: 8/20/1991
Spill Protection: 0
Tanks Use: 0

Direction Distance

**EDR ID Number** Elevation Site Database(s) **EPA ID Number** 

# H & S SERVICE CO (Continued)

Tank ID: 3 Tank Double Wall: 0

Tank Type: Below Ground Tank Status: Removed Meet 98 Update Requirements: No

Date Tank Installed: Not reported Tank Material: Steel

Other Type Of Tank Material: Not reported

Tank Internal Protection: No

Other Tank Internal Protection: Not reported Tank Internal Protection Date: Not reported Tank External Protection: Unknown Other Type Tank Extrn Protec: Not reported Tank External Protec Date: Not reported Date Tank Last Used: 8/20/1991 Date Tank Permanently Closed/ Removed: Not reported

Tank Fees Waived: No Expedite Closure On Tank?: No

Responsible Person Expediting Closure: Not reported Temporary Status Verified Date: Not reported Admin Fee 585: Not reported Date Administratively Closed: Not reported Registration Fee 586: Date Record Added: 6/30/1995 Date Record Edited: Not reported Person Adding/Editing Record: Not reported

Amt Assessed By Current Cycle: Amount Curently Due:

Date Of NFA Letter: Not reported Is Tank Used For Emergency Generator: No Date Closure Notice Received: 8/20/1991

Date Of Aprroval Letter: Not reported

Firm Closing Tank: UNDERGROUND ENVIROMENTAL

Date Closure Report Received: Not reported Not reported Registration End Date: LockOut Flag: No

Site Useage: Not reported Risk Type: Not reported Soil Type: Not reported GW Flow: Not reported Offsite Impact: Not reported Free Product: Not reported Drinking Water: Not reported

## Tank Compartment:

Tank Compartment PK: 4983 4983 Tank PK: Compartment No:

Compartment Status: Removed Compartment Temp Verified Dt: Not reported Capacity: 4000 Pipe Installation Dt: Not reported Pipe System: Not reported

Pipe Material:

Pipe Material Other: Not reported Pipe Protection: Not reported Pipe Protection Dt: Not reported

Pipe Double Wall: 0 U000282685

Direction Distance

**EDR ID Number** Elevation Site Database(s) **EPA ID Number** 

## H & S SERVICE CO (Continued)

U000282685

Substance: Gasoline, Including Blends

Substance Other: Not reported Hazardous Substance: Not reported Not reported Case Number:

Mixture:

Date of Last Use: 8/20/1991 Spill Protection: 0 Tanks Use: 0

Tank ID: Tank Double Wall: 0

Tank Type: Below Ground Tank Status: Removed Meet 98 Update Requirements: No

Date Tank Installed: Not reported Steel Tank Material:

Other Type Of Tank Material: Not reported

Tank Internal Protection: No

Other Tank Internal Protection: Not reported Tank Internal Protection Date: Not reported Tank External Protection: Unknown Other Type Tank Extrn Protec: Not reported Tank External Protec Date: Not reported Date Tank Last Used: 8/20/1991 Date Tank Permanently Closed/ Removed: Not reported

Tank Fees Waived: No Expedite Closure On Tank?: No

Responsible Person Expediting Closure: Not reported Temporary Status Verified Date: Not reported Admin Fee 585: Not reported Date Administratively Closed: Not reported

Registration Fee 586:

6/30/1995 Date Record Added: Date Record Edited: 10/8/2003 Person Adding/Editing Record: PURVIS, K

Amt Assessed By Current Cycle: Amount Curently Due: 0

Date Of NFA Letter: Not reported

Is Tank Used For Emergency Generator: No Date Closure Notice Received: 8/20/1991 Date Of Aprroval Letter: Not reported

UNDERGROUND ENVIROMENTAL Firm Closing Tank:

Date Closure Report Received: Not reported Registration End Date: Not reported

LockOut Flag: No

Site Useage: Not reported Risk Type: Not reported Soil Type: Not reported GW Flow: Not reported Offsite Impact: Not reported Free Product: Not reported Drinking Water: Not reported

Tank Compartment:

Tank Compartment PK: 4984 Tank PK: 4984

Direction Distance

**EDR ID Number** Elevation Site Database(s) **EPA ID Number** 

# H & S SERVICE CO (Continued)

U000282685

U001159711

N/A

MO LUST

**MO UST** 

Compartment No:

Compartment Status: Removed Compartment Temp Verified Dt: Not reported Capacity: 550 Pipe Installation Dt: Not reported

Pipe System: Pipe Material: 0

Pipe Material Other: Not reported Pipe Protection: Not reported Pipe Protection Dt: Not reported

Pipe Double Wall:

Substance: Used Oil Substance Other: Not reported Hazardous Substance: Not reported Case Number: Not reported

Mixture:

Date of Last Use: 8/20/1991 Spill Protection: 0 Tanks Use: 0

20 **FAULTLESS LAUNDRY CO East** 330 W 19TH TERRACE 1/4-1/2 KANSAS CITY, MO 64108

0.307 mi. 1621 ft.

LUST: Relative:

ST0003036 Facility ID: Lower Region: KC

Actual: Spill Number: Not reported 811 ft. Release Date: 9/27/1995

> UNDERGROUND STORAGE TANK Release Type:

Source: Not reported Media Affected: Not reported Date Cleanup Started: 9/27/1995 Date Cleanup Finished: Not reported Active: No

Date Of NFA Letter From DNR: Not reported Not reported Date Record Meets Archive Criteria: Remediation ID: R005400

Funding Agency:

Rank: Not reported Emergeny Response Date: Not reported **Emergency Cleanup Start:** Not reported Referred To DGLS for Investigation: Not reported Contractor Performing Clean Up: Not reported Remediation Techniques: Other, Tank Closure

**RBCA NFA:** 0 Project Manager: L

Next Correspondence/Update With Fac: Not reported Date Added: 6/30/1995 11/10/1999 Date Record Edited: Person Adding Or Editing Record: NREQHW-GARRV

Facility Sent To State Archive:

Date Remediation Unit Closed The File: Not reported

Site Affectd By Funding Level From PSTIF: No Lust 2a Flag:

Direction Distance

**EDR ID Number** Elevation Site Database(s) **EPA ID Number** 

## **FAULTLESS LAUNDRY CO (Continued)**

U001159711

Lust 2a Flag Date: 9/30/2003 Lust 2b Flag: -1 Lust 2b Flag Date: 9/30/2008 Lust 3a Flag: -1 Lust 3a Flag Date: 9/30/2003 Lust 3b Flag: -1

Lust 3b Flag Date: 9/30/2008 Lust 4 Flag:

Lust 4 Flag Date: Not reported Lat/Long (dms): 39 5 30 / 94 35 11

10-31-95 - SJ - AWAINTING FEES PRIOR TO SUBMITTAL OF NFA. Fees waived. Site Comments:

closed. 4-15-98 vg. 11-9-99 Lfarm permit terminated.

UST:

Facility ID: ST0003036 Facility Addr2: Not reported

Facility Cnty: 95

Contact: JERRY L. GILE Contact Title: STAFF ENG

ROBERT E. SPENCE Signer:

Signer's Title: Not reported UserName: **NREQHW-VIETS** 

Region: KC

39.09167 / -94.58639 Lat/Long: 39 5 30 / 94 35 11 Lat/Long (dms): 362805.508075 Easting: Northina: 4328147.1812

Number Of Tanks Upgraded:

Method Data Was Obtained: GPS, Carrier Phase, Static Mode (SA Off

Accuracy Of Geospatial Data:

Owner Of Geospatial Data: Hazardous Waste Program

Amount Of Deviation In Accuracy: Not reported

Amount Due: 0 Amount Paid: 0 Deviation In Meters; Feet; Pdop; Score: Not reported Geospatial Point Line Area Indicator:

Not reported Geospatial Horizontal Reference Datum: Not reported Where Geospatial Data Collected On Site: Not reported Geospatial Source Data Location: Not reported Geospatial Data Collected By: Not reported Geospatial Elevation Method: Not reported Geospatial Elevation Refernce Datum: Not reported Date Gis Data Collected: Not reported

Active: No Facility Type: U 10/1/1999 Registration Start: Registration End Date: 9/30/2004 Date Added: 6/30/1995 Date Edited: 2/10/1999 Certificate Printed: No

Dt Certificate Printed: Not reported

Create Invoice: No Receipt: No Archive: No House Bill: No Label Printed: No

Registered **Facility Status:** 

Direction Distance

Elevation Site Database(s) EPA ID Number

# FAULTLESS LAUNDRY CO (Continued)

U001159711

**EDR ID Number** 

Moratorium: No

Archive Date: Not reported Not reported Resp Party: RP Contact: Not reported Resp Party Addr: Not reported Resp Party City, St, Zip: Not reported Not reported RP Area Code: RP Telephone Prefix: Not reported RP Telephone Suffix: Not reported

RP Undeliverable: No
Area Code: 816
Telephone Prefix: 421
Telephone Suffix: 2373
Date Received: 5/6/1986
New Facility: No

Owner:

Owner ID: OW06514

Owner Name: FAULTLESS LAUNDRY CO
Owner Address: 330 W 19TH TERRACE
Owner City,St,Zip: KANSAS CITY, MO 64108

Owner County Code: 95 Owner Phone: 4212373

Mail Was Not Deliverable: No

Is Owner Active?: No

Date Registration Received: Not reported

Date Record Added: 6/30/1995 Date Record Edited: 3/24/1999

Name of Person Editing Record: NREQHW-FASTT

Comments: 1-10,000 GAS

AWAITING FEES.

Tank ID: 1
Tank Double Wall: 0

Tank Type: Below Ground
Tank Status: Removed
Meet 98 Update Requirements: No

Date Tank Installed: Not reported Tank Material: Steel

Other Type Of Tank Material: Not reported

Tank Internal Protection: No

Other Tank Internal Protection: Not reported Tank Internal Protection Date: Not reported Tank External Protection: Present Other Type Tank Extrn Protec: Not reported Tank External Protec Date: Not reported 1/1/1986 Date Tank Last Used: Date Tank Permanently Closed/ Removed: 1/1/1986 Tank Fees Waived: No Expedite Closure On Tank?: No

Responsible Person Expediting Closure:
Temporary Status Verified Date:
Admin Fee 585:
Date Administratively Closed:
Not reported
Not reported
Not reported

Registration Fee 586: 0

Date Record Added: 6/30/1995

Direction Distance Elevation

tion Site Database(s) EPA ID Number

# FAULTLESS LAUNDRY CO (Continued)

U001159711

**EDR ID Number** 

Date Record Edited: 5/18/2007
Person Adding/Editing Record: HANSEN, M

Amt Assessed By Current Cycle: 0
Amount Curently Due: 0
Date Of NFA Letter: 1/1/1986
Is Tank Used For Emergency Generator: No

Date Closure Notice Received:

Date Of Aprroval Letter:

Firm Closing Tank:

Date Closure Report Received:

Registration End Date:

Not reported

Not reported

Not reported

Not reported

LockOut Flag: No

Site Useage: Not reported Risk Type: Not reported Soil Type: Not reported GW Flow: Not reported Offsite Impact: Not reported Free Product: Not reported Drinking Water: Not reported Not reported

Tank Compartment:

Tank Compartment PK:7233Tank PK:7233Compartment No:1

Compartment Status: Removed
Compartment Temp Verified Dt: Not reported
Capacity: 6000
Pipe Installation Dt: Not reported
Pipe System: Not reported

Pipe Material: 1

Pipe Material Other:
Pipe Protection:
Not reported
Pipe Protection Dt:
Not reported
Not reported

Pipe Double Wall: Substance: Diesel Substance Other: Not reported Hazardous Substance: Not reported Case Number: Not reported Mixture: 1/1/1986 Date of Last Use: Spill Protection: 0 Tanks Use: 0

Tank ID: 2
Tank Double Wall: 0

Tank Type: Below Ground

Tank Status: Permanently Closed in place

Meet 98 Update Requirements: No

Date Tank Installed: Not reported Tank Material: Steel

Other Type Of Tank Material: Not reported

Tank Internal Protection: No

Other Tank Internal Protection:

Tank Internal Protection Date:

Tank External Protection:

Other Type Tank Extrn Protec:

Not reported

Unknown

Not reported

Direction Distance

**EDR ID Number** Elevation Site Database(s) **EPA ID Number** 

# **FAULTLESS LAUNDRY CO (Continued)**

U001159711

Tank External Protec Date: Not reported 1/1/1986 Date Tank Last Used: Date Tank Permanently Closed/ Removed: 1/1/1986 Tank Fees Waived: No Expedite Closure On Tank?: No

Responsible Person Expediting Closure: Not reported Not reported Temporary Status Verified Date: Admin Fee 585: Not reported Date Administratively Closed: Not reported

Registration Fee 586:

Date Record Added: 6/30/1995 5/18/2007 Date Record Edited: HANSEN, M Person Adding/Editing Record:

Amt Assessed By Current Cycle: Amount Curently Due: Date Of NFA Letter: 1/1/1986 Is Tank Used For Emergency Generator: No

Date Closure Notice Received: Not reported Date Of Aprroval Letter: Not reported Firm Closing Tank: Not reported Date Closure Report Received: Not reported Registration End Date: Not reported

LockOut Flag: No

Site Useage: Not reported Risk Type: Not reported Soil Type: Not reported GW Flow: Not reported Offsite Impact: Not reported Free Product: Not reported Drinking Water: Not reported

Tank Compartment:

Tank Compartment PK: 7234 Tank PK: 7234 Compartment No:

Compartment Status: Permanently Closed in place

Compartment Temp Verified Dt: Not reported Capacity: 2500 Pipe Installation Dt: Not reported Pipe System: Not reported

Pipe Material:

Pipe Material Other: Not reported Pipe Protection: Not reported Pipe Protection Dt: Not reported

Pipe Double Wall: Substance: Diesel Substance Other: Not reported Hazardous Substance: Not reported Case Number: Not reported

Mixture: 0 1/1/1986 Date of Last Use: Spill Protection: 0 Tanks Use: 0

Tank ID: 3 Tank Double Wall: 0

Direction Distance Elevation

Site Database(s) EPA ID Number

No

# FAULTLESS LAUNDRY CO (Continued)

U001159711

**EDR ID Number** 

Tank Type: Below Ground
Tank Status: Removed
Meet 98 Update Requirements:

Date Tank Installed: 1/1/1972
Tank Material: Steel

Other Type Of Tank Material: Not reported

Tank Internal Protection: No

Other Tank Internal Protection:

Tank Internal Protection Date:

Not reported

Not reported

Not reported

Present

Other Type Tank Extrn Protec:

Tank External Protec Date:

Not reported

Tank Fees Waived: No Expedite Closure On Tank?: No

Responsible Person Expediting Closure:
Temporary Status Verified Date:
Admin Fee 585:
Date Administratively Closed:
Not reported
Not reported
Not reported

Registration Fee 586:

Date Record Added: 6/30/1995
Date Record Edited: 5/18/2007
Person Adding/Editing Record: HANSEN, M

Amt Assessed By Current Cycle: 0
Amount Curently Due: 0

Date Of NFA Letter: Not reported

Is Tank Used For Emergency Generator: No

Date Closure Notice Received:

Date Of Aprroval Letter:

Firm Closing Tank:

Date Closure Report Received:

Registration End Date:

Not reported

Not reported

Not reported

Not reported

LockOut Flag: No

Site Useage:
Risk Type:
Not reported
Soil Type:
Not reported
GW Flow:
Offsite Impact:
Free Product:
Drinking Water:
Not reported
Not reported
Not reported
Not reported
Not reported

# Tank Compartment:

Tank Compartment PK: 7235
Tank PK: 7235
Compartment No: 1
Compartment Status: Removed

Compartment Temp Verified Dt: Not reported Capacity: 10000
Pipe Installation Dt: 1/1/1972
Pipe System: Not reported

Pipe Material: 1

Pipe Material Other: Not reported Pipe Protection: Not reported Pipe Protection Dt: Not reported

Pipe Double Wall: 0

Substance: Gasoline, Including Blends

Substance Other: Not reported

Direction Distance Elevation

vation Site Database(s) EPA ID Number

# FAULTLESS LAUNDRY CO (Continued)

U001159711

**EDR ID Number** 

Hazardous Substance: Not reported Case Number: Not reported

Mixture: 0

Date of Last Use: Not reported

Spill Protection: 0
Tanks Use: 0

Tank ID: 4
Tank Double Wall: 0

Tank Type: Below Ground
Tank Status: Removed
Meet 98 Update Requirements: No

Date Tank Installed: Not reported Tank Material: Steel

Other Type Of Tank Material: Not reported

Tank Internal Protection: No

Other Tank Internal Protection:

Tank Internal Protection Date:

Not reported

Tank External Protection:

Other Type Tank Extrn Protec:

Tank External Protec Date:

Date Tank Last Used:

Date Tank Permanently Closed/ Removed: Not reported

Tank Fees Waived: No Expedite Closure On Tank?: No

Responsible Person Expediting Closure: Not reported Temporary Status Verified Date: Not reported Admin Fee 585: Not reported

Date Administratively Closed: Not reported Registration Fee 586: 0

Date Record Added: 6/30/1995
Date Record Edited: 5/18/2007
Person Adding/Editing Record: HANSEN, M

Amt Assessed By Current Cycle: 0
Amount Curently Due: 0

Date Of NFA Letter: Not reported

Is Tank Used For Emergency Generator: No
Date Closure Notice Received: 9/18/1995
Date Of Aprroval Letter: 2/16/1996

Firm Closing Tank: KINGSTON ENVIRONMENTAL

Date Closure Report Received: 10/17/1995
Registration End Date: Not reported

LockOut Flag: No

Site Useage:

Risk Type:

Not reported

Soil Type:

Not reported

GW Flow:

Offsite Impact:

Free Product:

Drinking Water:

Not reported

Not reported

Not reported

Not reported

Not reported

Tank Compartment:

Tank Compartment PK: 7236
Tank PK: 7236
Compartment No: 1

Compartment Status: Removed

Direction Distance Elevation

Site Database(s) EPA ID Number

# FAULTLESS LAUNDRY CO (Continued)

U001159711

**EDR ID Number** 

Compartment Temp Verified Dt: Not reported Capacity: 10000
Pipe Installation Dt: Not reported Pipe System: Not reported

Pipe Material:

Pipe Material Other: Not reported Pipe Protection: Not reported Pipe Protection Dt: Not reported

Pipe Double Wall:

Substance:

Diesel

Substance Other:

Hazardous Substance:

Case Number:

Not reported

Not reported

Mixture: 0
Date of Last Use: 4/1/1987
Spill Protection: 0
Tanks Use: 0

Tank ID: 5
Tank Double Wall: 0

Tank Type: Below Ground
Tank Status: Removed
Meet 98 Update Requirements: No

Date Tank Installed: 1/1/1972 Tank Material: Steel

Other Type Of Tank Material: Not reported Tank Internal Protection: No

Other Tank Internal Protection:

Tank Internal Protection Date:

Not reported
Tank External Protection:

Other Type Tank Extrn Protec:

Tank External Protec Date:

Not reported
Not reported
Date Tank Last Used:

Not reported
Not reported
Not reported
Not reported
Not reported

Tank Fees Waived: No Expedite Closure On Tank?: No

Responsible Person Expediting Closure:
Temporary Status Verified Date:
Admin Fee 585:
Date Administratively Closed:
Not reported
Not reported
Not reported

Registration Fee 586: 0

Date Record Added: 6/30/1995
Date Record Edited: 5/18/2007
Person Adding/Editing Record: HANSEN, M

Amt Assessed By Current Cycle: 0
Amount Curently Due: 0

Date Of NFA Letter: Not reported

Is Tank Used For Emergency Generator: No

Date Closure Notice Received:

Date Of Aprroval Letter:

Firm Closing Tank:

Date Closure Report Received:

Registration End Date:

Not reported

Not reported

Not reported

Not reported

LockOut Flag: No

Site Useage: Not reported

MAP FINDINGS Map ID Direction

Distance

**EDR ID Number** Elevation Site Database(s) **EPA ID Number** 

## **FAULTLESS LAUNDRY CO (Continued)**

U001159711

Risk Type: Not reported Not reported Soil Type: GW Flow: Not reported Offsite Impact: Not reported Free Product: Not reported **Drinking Water:** Not reported

Tank Compartment:

Tank Compartment PK: 7237 Tank PK: 7237 Compartment No: Compartment Status: Removed Compartment Temp Verified Dt: Not reported 10000 Capacity: Pipe Installation Dt: 1/1/1972 Pipe System: Not reported

Pipe Material:

Pipe Material Other: Not reported Pipe Protection: Not reported Pipe Protection Dt: Not reported

Pipe Double Wall:

Substance: Kerosene Substance Other: Not reported Hazardous Substance: Not reported Case Number: Not reported

Mixture:

Not reported Date of Last Use:

Spill Protection: 0 Tanks Use: 0

**WEST 23RD CORPORATION PROPERTY** 21

SE 505-515 WEST 23RD ST 1/4-1/2 KANSAS CITY, MO 64108

0.319 mi. 1684 ft.

LUST: Relative: ST0003160 Facility ID: Lower Region: KC

Actual: Spill Number: 10211-NB-1201 779 ft. Release Date: 10/21/1991

> Release Type: UNDERGROUND STORAGE TANK

Source: Not reported Media Affected: SOIL Date Cleanup Started: 10/21/1991 Date Cleanup Finished: 2/7/2000 Active: No

Date Of NFA Letter From DNR: Not reported Date Record Meets Archive Criteria: Not reported Remediation ID: R002778 Funding Agency:

Rank: Not reported Emergeny Response Date: 10/21/1991 **Emergency Cleanup Start:** 10/21/1991 Referred To DGLS for Investigation: Not reported JK PETROLEUM Contractor Performing Clean Up: Remediation Techniques: Excavation

MO LUST

MO UST

U000282611

N/A

Direction Distance

Elevation Site Database(s) EPA ID Number

# WEST 23RD CORPORATION PROPERTY (Continued)

RBCA NFA: 0
Project Manager: 4

Next Correspondence/Update With Fac:
Date Added:
Date Record Edited:

Not reported
6/30/1995
3/10/2000

Person Adding Or Editing Record: NREQHW-LOVER

Facility Sent To State Archive: No

Date Remediation Unit Closed The File: Not reported

Site Affectd By Funding Level From PSTIF: No
Lust 2a Flag: -1
Lust 2a Flag Date: 9/30/2003
Lust 2b Flag: -1
Lust 2b Flag Date: 9/30/2008

 Lust 3a Flag:
 -1

 Lust 3a Flag Date:
 9/30/2003

 Lust 3b Flag:
 -1

 Lust 3b Flag Date:
 9/30/2008

Lust 4 Flag: 0

Lust 4 Flag Date: Not reported Lat/Long (dms): 39 5 20 / 94 35 22

Comments: 7/15/96 JM Requested status update on MDNR letter dated August 14, 1992.

3/11/97 MK Requested site status update from owner and Ryder. 5/24/99. HM: Requested site assesemnt report within 60 days. 11/30/99. HM: requested a response to the dept. letter. 1/26/2000. HM: Recvd. second submittal of Jan. 14, 2000 letter which was forwareded to Ken Purvis to review with the ST3160 and R2778 files to link these together in the database. waiting for the database unit response. 2/7/2000. HM: R2778 is linked to ST3160. A closure letter was issued for ST3160 on April 8, 1999. Therefore the R2778 is clsoed.

UST:

Facility ID: ST0003160
Facility Addr2: Not reported

Facility Cnty: 95

Contact: E R MILLER

Contact Title: PROPERTY MANAGER

Signer: E R MILLER
Signer's Title: PROP MNGR
UserName: NREQHW-PURVK

Region: KC

 Lat/Long:
 39.08889 / -94.58944

 Lat/Long (dms):
 39 5 20 / 94 35 22

 Easting:
 362536.325227

 Northing:
 4327843.26323

Number Of Tanks Upgraded: 0

Method Data Was Obtained: GPS, Carrier Phase, Static Mode (SA Off

Accuracy Of Geospatial Data: 8

Owner Of Geospatial Data: Hazardous Waste Program

Amount Of Deviation In Accuracy: Not reported

Amount Due: 0 Amount Paid: 0

Deviation In Meters; Feet; Pdop; Score:
Geospatial Point Line Area Indicator:
Geospatial Horizontal Reference Datum:
Where Geospatial Data Collected On Site:
Geospatial Source Data Location:
Geospatial Data Collected By:
Geospatial Elevation Method:
Not reported
Not reported
Not reported

**EDR ID Number** 

U000282611

Direction Distance

**EDR ID Number** Elevation Site Database(s) **EPA ID Number** 

# WEST 23RD CORPORATION PROPERTY (Continued)

U000282611

Geospatial Elevation Refernce Datum: Not reported Date Gis Data Collected: Not reported

Active: No Facility Type: Registration Start: 10/1/1999 Registration End Date: 9/30/2004 6/30/1995 Date Added: Date Edited: 2/2/2000 Certificate Printed: No

Dt Certificate Printed: Not reported

Create Invoice: No Receipt: No Archive: No House Bill: No Label Printed: No

**Facility Status:** Registered

Moratorium: No

Archive Date: Not reported Resp Party: Not reported Not reported RP Contact: Resp Party Addr: Not reported Resp Party City, St, Zip: Not reported RP Area Code: Not reported RP Telephone Prefix: Not reported RP Telephone Suffix: Not reported RP Undeliverable: No

Area Code: 816 Telephone Prefix: 842 Telephone Suffix: 1408 Date Received: 5/2/1986 New Facility: No

Owner:

Owner ID: OW01891

WEST 23RD CORPORATION (E R MILLER) Owner Name:

Owner Address: PO BOX 410018

Owner City, St, Zip: KANSAS CITY, MO 64141 0018

Owner County Code: Owner Phone: 8421408

Mail Was Not Deliverable: No

Is Owner Active?: No

Date Registration Received: Not reported

Date Record Added: 6/30/1995 Date Record Edited: 1/7/1999

Name of Person Editing Record: **NREQHW-VIETS** 

Comments: Not reported

Tank ID: Tank Double Wall: 0

Tank Type: Below Ground **Tank Status:** Removed Meet 98 Update Requirements: No

Date Tank Installed: Not reported Tank Material: Steel

Other Type Of Tank Material: Not reported

Tank Internal Protection:

Other Tank Internal Protection: Not reported

Direction Distance Elevation

nce EDR ID Number ation Site Database(s) EPA ID Number

## WEST 23RD CORPORATION PROPERTY (Continued)

U000282611

Responsible Person Expediting Closure:
Temporary Status Verified Date:
Admin Fee 585:
Date Administratively Closed:
Not reported
Not reported
Not reported

Registration Fee 586: 0

Date Record Added: 6/30/1995
Date Record Edited: 1/7/1999

Person Adding/Editing Record: NREQHW-VIETS

Amt Assessed By Current Cycle:

Amount Curently Due:

Date Of NFA Letter:

1/2/1999

Is Tank Used For Emergency Generator:

No

Date Closure Notice Received:

1/2/1998

Date Of Aprroval Letter:

1/2/1999

Firm Closing Tank: KINGSTON ENVIRONMENTAL SERVICES

Date Closure Report Received: 3/8/1999 Registration End Date: Not reported LockOut Flag: No Site Useage: Not reported Risk Type: Not reported Soil Type: Not reported GW Flow: Not reported Offsite Impact: Not reported Free Product: Not reported Drinking Water: Not reported

Tank Compartment:

Tank Compartment PK: 7575 Tank PK: 7575 Compartment No: Compartment Status: Removed Compartment Temp Verified Dt: Not reported 10000 Capacity: Pipe Installation Dt: Not reported Pipe System: Not reported Pipe Material:

Pipe Material Other:

Pipe Protection:

Not reported

Not reported

Not reported

Not reported

Not reported

Pipe Double Wall: 0

Substance: Gasoline, Including Blends

Substance Other: Not reported Hazardous Substance: Not reported Case Number: Not reported

Mixture: 0
Date of Last Use: 4/1/1988
Spill Protection: 0
Tanks Use: 0

Direction Distance Elevation

tion Site Database(s) EPA ID Number

## WEST 23RD CORPORATION PROPERTY (Continued)

U000282611

**EDR ID Number** 

Tank ID: 2
Tank Double Wall: 0

Tank Type: Below Ground
Tank Status: Removed
Meet 98 Update Requirements: No

Date Tank Installed: Not reported Tank Material: Steel

Other Type Of Tank Material: Not reported

Tank Internal Protection: No

Other Tank Internal Protection: Not reported Tank Internal Protection Date: Not reported Unknown Tank External Protection: Other Type Tank Extrn Protec: Not reported Tank External Protec Date: Not reported 4/1/1988 Date Tank Last Used: Date Tank Permanently Closed/ Removed: 1/2/1999 Tank Fees Waived: No Expedite Closure On Tank?: No

Responsible Person Expediting Closure:

Temporary Status Verified Date:

Admin Fee 585:

Date Administratively Closed:

Registration Fee 586:

Date Record Added:

Not reported
Not reported
Not reported
Not reported
Registration Fee 586:

0

6/30/1995

Date Record Added: 6/30/1995
Date Record Edited: 1/7/1999

Person Adding/Editing Record: NREQHW-VIETS

Amt Assessed By Current Cycle:

Amount Curently Due:

Date Of NFA Letter:

1/2/1999

Is Tank Used For Emergency Generator:

No

Date Closure Notice Received:

1/2/1999

Date Of Aprroval Letter:

1/2/1999

Firm Closing Tank: KINGSTON ENVIRONMENTAL SERVICES

Date Closure Report Received: 3/8/1999
Registration End Date: Not reported
LockOut Flag: No

Site Useage:
Risk Type:
Not reported
Soil Type:
Not reported
GW Flow:
Offsite Impact:
Free Product:
Drinking Water:
Not reported
Not reported
Not reported
Not reported
Not reported

Tank Compartment:

Tank Compartment PK: 7576
Tank PK: 7576
Compartment No: 1

Compartment Status: Removed
Compartment Temp Verified Dt: Not reported
Capacity: 10000
Pipe Installation Dt: Not reported
Pipe System: Not reported

Pipe Material: 1

Pipe Material Other:Not reportedPipe Protection:Not reportedPipe Protection Dt:Not reported

Pipe Double Wall: 0

Direction Distance

**EDR ID Number** Elevation Site Database(s) **EPA ID Number** 

## WEST 23RD CORPORATION PROPERTY (Continued)

Substance: Gasoline, Including Blends

Substance Other: Not reported Not reported Hazardous Substance: Case Number: Not reported

Mixture:

Date of Last Use: 4/1/1988 Spill Protection: 0 Tanks Use: 0

Tank ID: 3 Tank Double Wall: 0

Tank Type: Below Ground Tank Status: Removed Meet 98 Update Requirements: No

Date Tank Installed: Not reported Steel Tank Material:

Other Type Of Tank Material: Not reported

Tank Internal Protection: No

Other Tank Internal Protection: Not reported Tank Internal Protection Date: Not reported Tank External Protection: Unknown Other Type Tank Extrn Protec: Not reported Tank External Protec Date: Not reported Date Tank Last Used: 4/1/1988 Date Tank Permanently Closed/ Removed: 1/2/1999 Tank Fees Waived: No Expedite Closure On Tank?: No

Responsible Person Expediting Closure: Not reported Temporary Status Verified Date: Not reported Admin Fee 585: Not reported Date Administratively Closed: Not reported

Registration Fee 586:

Date Record Added: 6/30/1995 Date Record Edited: 1/7/1999

Person Adding/Editing Record: **NREQHW-VIETS** 

Amt Assessed By Current Cycle: Amount Curently Due: 0 1/2/1999 Date Of NFA Letter: Is Tank Used For Emergency Generator: No Date Closure Notice Received: 12/22/1998 Date Of Aprroval Letter: 1/2/1999

KINGSTON ENVIRONMENTAL SERVICES Firm Closing Tank:

Date Closure Report Received: 3/8/1999 Registration End Date: Not reported

LockOut Flag: No

Site Useage: Not reported Risk Type: Not reported Soil Type: Not reported GW Flow: Not reported Offsite Impact: Not reported Free Product: Not reported Drinking Water: Not reported

Tank Compartment:

Tank Compartment PK: 7577 Tank PK: 7577 U000282611

Direction Distance Elevation

tion Site Database(s) EPA ID Number

## WEST 23RD CORPORATION PROPERTY (Continued)

U000282611

**EDR ID Number** 

Compartment No: 1

Compartment Status: Removed
Compartment Temp Verified Dt: Not reported
Capacity: 1000
Pipe Installation Dt: Not reported
Pipe System: Not reported

Pipe Material:

Pipe Material Other: Not reported Pipe Protection: Not reported Pipe Protection Dt: Not reported

Pipe Double Wall:

Substance:

Substance Other:

Hazardous Substance:

Case Number:

Not reported

Not reported

Not reported

 Mixture:
 0

 Date of Last Use:
 4/1/1988

 Spill Protection:
 0

 Tanks Use:
 0

Tank ID: 4
Tank Double Wall: 0

Tank Type: Below Ground

Tank Status: Removed

Meet 98 Update Requirements: No
Date Tank Installed: Not reported

Tank Material: Steel

Other Type Of Tank Material: Not reported

Tank Internal Protection: No

Other Tank Internal Protection: Not reported Tank Internal Protection Date: Not reported Tank External Protection: Unknown Not reported Other Type Tank Extrn Protec: Tank External Protec Date: Not reported Date Tank Last Used: 4/1/1988 Date Tank Permanently Closed/ Removed: 1/2/1999 Tank Fees Waived: No Expedite Closure On Tank?: No

Responsible Person Expediting Closure:
Temporary Status Verified Date:
Admin Fee 585:
Date Administratively Closed:
Registration Fee 586:
Date Record Added:

Not reported
Not reported
Not reported
Not reported
6/30/1995

Date Record Edited: 0/30/1999

Date Record Edited: 1/7/1999

NRECHINAL

Person Adding/Editing Record: NREQHW-VIETS

Amt Assessed By Current Cycle:

Amount Curently Due:

Date Of NFA Letter:

I 1/2/1999

Is Tank Used For Emergency Generator:

No

Date Closure Notice Received:

Date Of Aprroval Letter:

1/2/1999

Firm Closing Tank: KINGSTON ENVIRONMENTAL SERVICES

Date Closure Report Received: 3/8/1999
Registration End Date: Not reported

Direction Distance

Elevation Site Database(s) **EPA ID Number** 

# WEST 23RD CORPORATION PROPERTY (Continued)

U000282611

**EDR ID Number** 

LockOut Flag: No Site Useage:

Not reported Not reported Risk Type: Soil Type: Not reported GW Flow: Not reported Offsite Impact: Not reported Free Product: Not reported Drinking Water: Not reported

Tank Compartment:

Tank Compartment PK: 7578 Tank PK: 7578 Compartment No: 1 Compartment Status: Removed

Compartment Temp Verified Dt: Not reported 1000 Capacity: Pipe Installation Dt: Not reported Pipe System: Not reported

Pipe Material:

Pipe Material Other: Not reported Pipe Protection: Not reported Pipe Protection Dt: Not reported

Pipe Double Wall: Substance: Other P.NEW OIL Substance Other: Not reported Hazardous Substance: Case Number: Not reported

Mixture: Date of Last Use: 4/1/1988 Spill Protection: 0 0 Tanks Use:

22 INDEPENDENT ELECTRIC MACHINERY

300 SOUTHWEST BLVD East KANSAS CITY, MO 64108 1/4-1/2 0.331 mi.

**FINDS** 1000209493 **CERC-NFRAP** MOD007121643 **RCRA-NonGen** 

FINDS: Relative:

Other Pertinent Environmental Activity Identified at Site Lower

Actual: 793 ft.

1749 ft.

The MO-DNR (Missouri Department of Natural Resources) program involves a Resource Assessment and Monitoring Program, biological criteria development, monitoring of targeted sites to determine compliance with the designated use of aquatic life protection in the standards, monitoring for 303(3) purposes, and the development of a stream classification framework

RCRAInfo is a national information system that supports the Resource Conservation and Recovery Act (RCRA) program through the tracking of events and activities related to facilities that generate, transport, and treat, store, or dispose of hazardous waste. RCRAInfo allows RCRA program staff to track the notification, permit, compliance, and corrective action activities required under RCRA.

ICIS (Integrated Compliance Information System) is the Integrated Compliance Information System and provides a database that, when

Direction Distance

Elevation Site Database(s) EPA ID Number

# INDEPENDENT ELECTRIC MACHINERY (Continued)

1000209493

**EDR ID Number** 

complete, will contain integrated Enforcement and Compliance information across most of EPA's programs. The vision for ICIS is to replace EPA's independent databases that contain Enforcement data with a single repository for that information. Currently, ICIS contains all Federal Administrative and Judicial enforcement actions. This information is maintained in ICIS by EPA in the Regional offices and its Headquarters. A future release of ICIS will replace the Permit Compliance System (PCS) which supports the NPDES and will integrate that information with Federal actions already in the system. ICIS also has the capability to track other activities occurring in the Region that support Compliance and Enforcement programs. These include; Incident Tracking, Compliance Assistance, and Compliance Monitoring.

CERC-NFRAP:

Site ID: 0700855

Federal Facility: Not a Federal Facility
NPL Status: Not on the NPL
Non NPL Status: NFRAP

CERCLIS-NFRAP Site Contact Name(s):

Contact Name: JAMIE BERNARD DRAKEY

Contact Tel: (913) 551-7400

Contact Title: Site Assessment Manager (SAM)

CERCLIS-NFRAP Site Alias Name(s):

Alias Name: INDEPENDENT ELECTRIC (FINDS)

Alias Address: Not reported

МО

Site Description: Not reported

CERCLIS-NFRAP Assessment History:

Action: DISCOVERY
Date Started: Not reported
Date Completed: 08/13/1986
Priority Level: Not reported

Action: ARCHIVE SITE
Date Started: Not reported
Date Completed: 07/23/1987
Priority Level: Not reported

Action: PRELIMINARY ASSESSMENT

Date Started: 06/29/1987 Date Completed: 07/23/1987

Priority Level: NFRAP (No Futher Remedial Action Planned

RCRA-NonGen:

Date form received by agency: 07/01/2002

Facility name: INDEPENDENT ELECTRIC MACHINERY CO

Facility address: 300 SOUTHWEST BLVD

KANSAS CITY, MO 64108

EPA ID: MOD007121643
Mailing address: SOUTHWEST BLVD
KANSAS CITY, MO 64108

KANSAS CITY, MO 641

Contact: DON MACKEY

Direction Distance

Elevation Site Database(s) EPA ID Number

# INDEPENDENT ELECTRIC MACHINERY (Continued)

1000209493

**EDR ID Number** 

Contact address: 300 SOUTHWEST BLVD

KANSAS CITY, MO 64108

Contact country: US

Contact telephone: (816) 471-2610 Contact email: Not reported

EPA Region: 07

Land type: Facility is not located on Indian land. Additional information is not known.

Classification: Non-Generator

Description: Handler: Non-Generators do not presently generate hazardous waste

Owner/Operator Summary:

Owner/operator name: DAVID LAUNDER Owner/operator address: Not reported Not reported Owner/operator country: Not reported Owner/operator telephone: Not reported Legal status: Private Owner/Operator Type: Owner Owner/Op start date: 01/01/0001 Owner/Op end date: Not reported

Handler Activities Summary:

U.S. importer of hazardous waste: Unknown Mixed waste (haz. and radioactive): Unknown Recycler of hazardous waste: Nο Transporter of hazardous waste: No Treater, storer or disposer of HW: No Underground injection activity: No On-site burner exemption: Unknown Furnace exemption: Unknown Used oil fuel burner: No Used oil processor: No User oil refiner: No Used oil fuel marketer to burner: No Used oil Specification marketer: No Used oil transfer facility: No

Off-site waste receiver: Commercial status unknown

**Historical Generators:** 

Used oil transporter:

Date form received by agency: 12/26/1997

Facility name: INDEPENDENT ELECTRIC MACHINERY CO

No

Classification: Small Quantity Generator

Facility Has Received Notices of Violations:

Regulation violated: Not reported
Area of violation: LDR - General
Date violation determined: 02/14/1989
Date achieved compliance: 02/21/1989
Violation lead agency: State

Enforcement action: WRITTEN INFORMAL

Enforcement action date: 02/14/1989
Enf. disposition status: Not reported
Enf. disp. status date: Not reported
Enforcement lead agency: State

Direction Distance

Elevation Site Database(s) EPA ID Number

# INDEPENDENT ELECTRIC MACHINERY (Continued)

1000209493

**EDR ID Number** 

Proposed penalty amount: Not reported Final penalty amount: Not reported Paid penalty amount: Not reported

Regulation violated: Not reported
Area of violation: Generators - General

Date violation determined: 02/14/1989
Date achieved compliance: 02/21/1989
Violation lead agency: State

Enforcement action: WRITTEN INFORMAL

Enforcement action date: 02/14/1989
Enf. disposition status: Not reported
Enf. disp. status date: Not reported
Enforcement lead agency: State
Proposed penalty amount: Not reported
Final penalty amount: Not reported
Paid penalty amount: Not reported

**Evaluation Action Summary:** 

Evaluation date: 02/14/1989

Evaluation: COMPLIANCE EVALUATION INSPECTION ON-SITE

Area of violation: LDR - General Date achieved compliance: 02/21/1989 Evaluation lead agency: State

Evaluation date: 02/14/1989

Evaluation: COMPLIANCE EVALUATION INSPECTION ON-SITE

Area of violation: Generators - General

Date achieved compliance: 02/21/1989 Evaluation lead agency: State

23 CRAMER & CRUMLEY ENE 1800 CENTRAL

1/4-1/2 0.341 mi. KANSAS CITY, MO 64108

1800 ft.

 Relative:
 LUST:

 Lower
 Facility ID:
 ST5800312

 Region:
 KC

Actual:Spill Number:Not reported839 ft.Release Date:9/19/1991

Release Type: UNDERGROUND STORAGE TANK

Source: Not reported Media Affected: Not reported Date Cleanup Started: 9/19/1991 Date Cleanup Finished: 9/25/1991 Active: No

Date Of NFA Letter From DNR:Not reportedDate Record Meets Archive Criteria:Not reportedRemediation ID:R002667Funding Agency:1

Rank:

Emergeny Response Date:

Not reported

Excavation

MO LUST S104395642

N/A

Direction Distance

**EDR ID Number** Elevation Site Database(s) **EPA ID Number** 

**CRAMER & CRUMLEY (Continued)** 

S104395642

CERCLIS

1008377427

MON000705001

RBCA NFA: 0 Project Manager: 1

Next Correspondence/Update With Fac: Not reported Date Added: 6/30/1995 Date Record Edited: Not reported Person Adding Or Editing Record: Not reported

Facility Sent To State Archive: Yes

Date Remediation Unit Closed The File: Not reported

Site Affectd By Funding Level From PSTIF: No Lust 2a Flag: Lust 2a Flag Date: 9/30/2003 Lust 2b Flag:

Lust 2b Flag Date: 9/30/2008

Lust 3a Flag:

Lust 3a Flag Date: 9/30/2003 Lust 3b Flag: Lust 3b Flag Date: 9/30/2008

Lust 4 Flag:

Lust 4 Flag Date: Not reported Lat/Long (dms): Not reported

Comments: Not reported

**BIRCH TELECOM STYRENE ODOR** 24 2115 CENTRAL AVENUE **ESE** KANSAS CITY, MO 64108 1/4-1/2

0.355 mi. 1874 ft.

CERCLIS: Relative:

Site ID: 0705001 Lower

Federal Facility: Not a Federal Facility Actual: NPL Status: Not on the NPL

780 ft. Non NPL Status: Removal Only Site (No Site Assessment Work Needed)

CERCLIS Site Contact Name(s):

Contact Name: JOE DAVIS Contact Tel: (913) 551-7909

Contact Title: On-Scene Coordinator (OSC)

Site Description: Not reported **CERCLIS Assessment History:** 

POTENTIALLY RESPONSIBLE PARTY EMERGENCY REMOVAL Action:

Date Started: 03/02/2005 03/02/2005 Date Completed: Priority Level: Cleaned up

Direction Distance

Distance Elevation Site EDR ID Number Database(s) EPA ID Number

25 CLOSED BUSINESS MO LUST U002012055
ENE 1704 CENTRAL MO UST N/A

1/4-1/2 KANSAS CITY, MO 64108

0.360 mi. 1899 ft.

Relative: LUST:

Lower Facility ID: ST0008948

Region: KC

Actual: Spill Number: Not reported 863 ft. Release Date: 10/7/1994

Release Type: UNDERGROUND STORAGE TANK

Source: Not reported Media Affected: Not reported Date Cleanup Started: 10/7/1994 Date Cleanup Finished: 10/14/1994

Active: No

Date Of NFA Letter From DNR:Not reportedDate Record Meets Archive Criteria:Not reportedRemediation ID:R005107Funding Agency:1

Not reported Rank: Emergeny Response Date: Not reported **Emergency Cleanup Start:** Not reported Referred To DGLS for Investigation: Not reported Contractor Performing Clean Up: Not reported Remediation Techniques: Other **RBCA NFA:** 0 Project Manager: L

Next Correspondence/Update With Fac:
Date Added:
Date Record Edited:
Person Adding Or Editing Record:
Not reported
6/30/1995
8/18/1999
NREQHW-PEARJ

Facility Sent To State Archive: Yes

Date Remediation Unit Closed The File: Not reported

Site Affectd By Funding Level From PSTIF: No
Lust 2a Flag: -1
Lust 2a Flag Date: 9/30/2003
Lust 2b Flag: -1
Lust 2b Flag Date: 9/30/2008
Lust 3a Flag: -1
Lust 3a Flag Date: 9/30/2003

Lust 3b Flag: -1 Lust 3b Flag Date: 9/30/2008

Lust 4 Flag: 0

Lust 4 Flag Date: Not reported Lat/Long (dms): Not reported

Comments: 1-9-95 - REMOVED ONE 1,000-GALLON GAS TANK. SITE CLOSED.

UST:

Facility ID: ST0008948
Facility Addr2: Not reported

Facility Cnty: 95

Contact: Not reported
Contact Title: Not reported

Signer: JEANNETTE MOORE

Signer's Title: OWNER
UserName: N\$HOEGR
Region: KC

Direction Distance

Elevation Site Database(s) **EPA ID Number** 

1/15/2004

**CLOSED BUSINESS (Continued)** 

U002012055

**EDR ID Number** 

Lat/Long: 39.09266361 / -94.587314565

Lat/Long (dms): Not reported 362727.472299 Easting: Northing: 4328258.8505

Number Of Tanks Upgraded: 0

Method Data Was Obtained: Street Centerline

Accuracy Of Geospatial Data:

Owner Of Geospatial Data: Hazardous Waste Program

Amount Of Deviation In Accuracy: 82 Amount Due: 0 Amount Paid: 0 Deviation In Meters; Feet; Pdop; Score: Score Geospatial Point Line Area Indicator: 001 Geospatial Horizontal Reference Datum: NAD83 Where Geospatial Data Collected On Site: Not reported Geospatial Source Data Location: **HWP** Geospatial Data Collected By: ROBERTS, J Geospatial Elevation Method: Not reported Geospatial Elevation Refernce Datum: Not reported Date Gis Data Collected:

Active: No Facility Type: U Registration Start: Not reported Registration End Date: Not reported 6/30/1995 Date Added: Date Edited: 7/29/1996 Certificate Printed: Nο Dt Certificate Printed: Not reported

Create Invoice: No Receipt: No Archive: Yes House Bill: Yes Label Printed: No

**Facility Status:** Registered

Moratorium: No

Archive Date: Not reported Not reported Resp Party: RP Contact: Not reported Resp Party Addr: Not reported Resp Party City, St, Zip: Not reported RP Area Code: Not reported RP Telephone Prefix: Not reported RP Telephone Suffix: Not reported

RP Undeliverable: No

Area Code: Not reported Telephone Prefix: Not reported Telephone Suffix: Not reported Date Received: 9/21/1994 New Facility: No

Owner:

Owner ID: OW06300

Owner Name: MARGARETT PETRIE/JEANNETTE MOORE

Owner Address: 11409 GLEN ARBOR TERRACE KANSAS CITY, MO 64114 Owner City, St, Zip:

Owner County Code: 95 Owner Phone: 9422617

Mail Was Not Deliverable: No

Direction Distance Elevation

e EDR ID Number on Site Database(s) EPA ID Number

# **CLOSED BUSINESS (Continued)**

U002012055

Is Owner Active?: No

Date Registration Received: Not reported

Date Record Added: 6/30/1995
Date Record Edited: Not reported

Name of Person Editing Record: Not reported

Comments: 1-1000 GAL GAS

Tank ID: 1
Tank Double Wall: 0

Tank Type: Below Ground
Tank Status: Removed
Meet 98 Update Requirements: No

Date Tank Installed: 1/1/1982 Tank Material: Steel

Other Type Of Tank Material: Not reported

Tank Internal Protection: No

Other Tank Internal Protection: Not reported Tank Internal Protection Date: Not reported Tank External Protection: Unknown Other Type Tank Extrn Protec: Not reported Tank External Protec Date: Not reported 8/1/1987 Date Tank Last Used: Date Tank Permanently Closed/ Removed: 1/12/1995 Tank Fees Waived: Yes Expedite Closure On Tank?: No

Responsible Person Expediting Closure:
Temporary Status Verified Date:
Admin Fee 585:
Date Administratively Closed:
Not reported
Not reported
Not reported

Registration Fee 586: 0

Date Record Added: 6/30/1995
Date Record Edited: 7/29/1996
Person Adding/Editing Record: Not reported

Amt Assessed By Current Cycle: 0
Amount Curently Due: 0

Date Of NFA Letter: 1/12/1995
Is Tank Used For Emergency Generator: No
Date Closure Notice Received: 9/21/1994
Date Of Aprroval Letter: 1/12/1995
Firm Closing Tank: DOUBLE CHECK

Pirm Closing Tank:

Date Closure Report Received:

Registration End Date:

LockOut Flag:

DOUBLE CHE

Not reported

Not reported

No

Site Useage:

Risk Type:

Soil Type:

Not reported

Drinking Water:
Tank Compartment:

Tank Compartment PK: 22260
Tank PK: 22260
Compartment No: 1

Compartment Status: Removed
Compartment Temp Verified Dt: Not reported

Direction Distance

Distance Elevation Site EDR ID Number

Database(s) EPA ID Number

**CLOSED BUSINESS (Continued)** 

U002012055

U002012022

N/A

**MO LUST** 

MO UST

Capacity: 1000
Pipe Installation Dt: Not reported
Pipe System: Not reported

Pipe Material: 1

Pipe Material Other: Not reported Pipe Protection: Not reported Pipe Protection Dt: Not reported

Pipe Double Wall: 0

Substance: Gasoline, Including Blends

Substance Other: Not reported Hazardous Substance: Not reported Case Number: Not reported

Mixture: 0
Date of Last Use: 8/1/1987
Spill Protection: 0
Tanks Use: 0

\_\_\_\_

26 AUTOBAHN MOTORWORKS East 216 SW BLVD

1/4-1/2 KANSAS CITY, MO 64108

0.368 mi. 1943 ft.

Relative: LUST:

Lower Facility ID: ST0008915

Region: KC
Actual: Spill Number: Not re

Actual:Spill Number:Not reported793 ft.Release Date:9/3/1994

Release Type: UNDERGROUND STORAGE TANK

Source: Not reported
Media Affected: Not reported
Date Cleanup Started: 9/3/1994
Date Cleanup Finished: Not reported
Active: No
Date Of NFA Letter From DNR: Not reported

Date Record Meets Archive Criteria: Not reported Remediation ID: R004977

Funding Agency:

Rank:

Rank:

Not reported

Emergeny Response Date:

Not reported

Excavation

RBCA NFA: 0
Project Manager: L

Next Correspondence/Update With Fac:
Date Added:
Date Record Edited:
Person Adding Or Editing Record:
Facility Sent To State Archive:

Not reported
6/30/1995
2/3/1998
N\$PERRT
Yes

Date Remediation Unit Closed The File: Not reported

Site Affectd By Funding Level From PSTIF: No Lust 2a Flag: -1

Lust 2a Flag Date: 9/30/2003

Lust 2b Flag: -1

Lust 2b Flag Date: 9/30/2008

Direction Distance

Elevation Site Database(s) EPA ID Number

## **AUTOBAHN MOTORWORKS (Continued)**

U002012022

**EDR ID Number** 

Lust 3a Flag: -1

Lust 3a Flag Date: 9/30/2003 Lust 3b Flag: -1

Lust 3b Flag Date: 9/30/2008

Lust 4 Flag: 0

Lust 4 Flag Date: Not reported Lat/Long (dms): Not reported

Comments: 3-6-95 - SJ - SITE CLOSED.

UST:

Facility ID: ST0008915 Facility Addr2: Not reported

Facility Cnty: 95

Contact: JOE SANDERSON

Contact Title: OWNER

Signer: JOE SANDERSON/DEBBIE MCWILLIAM

Signer's Title: OWNER/AGEN UserName: N\$HOEGR

Region: KC

Lat/Long: 39.08555 / -94.58385

Lat/Long (dms): Not reported Easting: Not reported Northing: Not reported

Number Of Tanks Upgraded: 0

Method Data Was Obtained: Zip Code Centroid

Accuracy Of Geospatial Data: 8

Owner Of Geospatial Data: Hazardous Waste Program

Amount Of Deviation In Accuracy: Not reported

Amount Due: 0
Amount Paid: 0

Deviation In Meters; Feet; Pdop; Score: Not reported Geospatial Point Line Area Indicator: Not reported Geospatial Horizontal Reference Datum: Not reported Where Geospatial Data Collected On Site: Not reported Geospatial Source Data Location: Not reported Not reported Geospatial Data Collected By: Geospatial Elevation Method: Not reported Geospatial Elevation Refernce Datum: Not reported Date Gis Data Collected: Not reported

Active: No Facility Type: U

Registration Start: Not reported
Registration End Date: Not reported
Date Added: 6/30/1995
Date Edited: 8/14/1996
Certificate Printed: No

Dt Certificate Printed: Not reported

Create Invoice: No
Receipt: No
Archive: Yes
House Bill: No
Label Printed: No

Facility Status: Registered

Moratorium: No

Archive Date: Not reported Resp Party: Not reported RP Contact: Not reported Not reported

Direction Distance

Elevation Site Database(s) EPA ID Number

## **AUTOBAHN MOTORWORKS (Continued)**

U002012022

**EDR ID Number** 

Resp Party Addr: Not reported Resp Party City, St, Zip: Not reported RP Area Code: Not reported RP Telephone Prefix: Not reported RP Telephone Suffix: Not reported

RP Undeliverable: No
Area Code: 573
Telephone Prefix: 474
Telephone Suffix: 2269
Date Received: 8/11/1994
New Facility: No

Owner:

Owner ID: OW06257

Owner Name: JOE SANDERSON
Owner Address: 216 SW BLVD

Owner City, St, Zip: KANSAS CITY, MO 64108

Owner County Code: 95 Owner Phone: 4742269

Mail Was Not Deliverable: No

Is Owner Active?: No

Date Registration Received: Not reported

Date Record Added: 6/30/1995 Date Record Edited: 1/30/1998

Name of Person Editing Record: N\$ATKIG

Comments: 2-3000 GAL GAS

Tank ID: 1
Tank Double Wall: 0

Tank Type: Below Ground
Tank Status: Removed
Meet 98 Update Requirements:

Date Tank Installed: Not reported Tank Material: Steel

Other Type Of Tank Material: Not reported

No

Tank Internal Protection: No

Other Tank Internal Protection: Not reported Tank Internal Protection Date: Not reported Tank External Protection: Unknown Not reported Other Type Tank Extrn Protec: Not reported Tank External Protec Date: Date Tank Last Used: 1/1/1970 Date Tank Permanently Closed/ Removed: 3/8/1995 Tank Fees Waived: Yes Expedite Closure On Tank?: No

Responsible Person Expediting Closure:
Temporary Status Verified Date:
Admin Fee 585:
Date Administratively Closed:
Not reported
Not reported
Not reported

Registration Fee 586: 0

Date Record Added: 6/30/1995
Date Record Edited: 8/14/1996
Person Adding/Editing Record: N\$HOEGR

Amt Assessed By Current Cycle: 0
Amount Curently Due: 0
Date Of NFA Letter: 3/8/1995
Is Tank Used For Emergency Generator: No

Direction Distance Elevation

Site Database(s) **EPA ID Number** 

## **AUTOBAHN MOTORWORKS (Continued)**

U002012022

**EDR ID Number** 

Date Closure Notice Received: 8/11/1994 Date Of Aprroval Letter: 3/8/1995

Firm Closing Tank: KINGSTON ENVIRONMENTAL

Date Closure Report Received: Not reported Registration End Date: Not reported LockOut Flag: No

Site Useage: Not reported Risk Type: Not reported Soil Type: Not reported GW Flow: Not reported Offsite Impact: Not reported Free Product: Not reported Drinking Water: Not reported

Tank Compartment:

Tank Compartment PK: 22179 Tank PK: 22179 Compartment No: Compartment Status: Removed Compartment Temp Verified Dt: Not reported Capacity: 3000 Pipe Installation Dt: Not reported Pipe System: Not reported Pipe Material:

Not reported Pipe Material Other: Not reported Pipe Protection: Not reported Pipe Protection Dt: Not reported Pipe Double Wall:

Substance: Gasoline, Including Blends

Substance Other: Not reported Hazardous Substance: Not reported Not reported Case Number: Mixture:

Date of Last Use: 1/1/1970 Spill Protection: 0 Tanks Use: 0

Tank ID: 2 Tank Double Wall: 0

Tank Type: Below Ground **Tank Status:** Removed Meet 98 Update Requirements: No

Date Tank Installed: Not reported Tank Material: Steel

Other Type Of Tank Material: Not reported

Tank Internal Protection: No

Not reported Other Tank Internal Protection: Tank Internal Protection Date: Not reported Tank External Protection: Unknown Other Type Tank Extrn Protec: Not reported Tank External Protec Date: Not reported Date Tank Last Used: 1/1/1970 Date Tank Permanently Closed/ Removed: 3/8/1995 Tank Fees Waived: Yes Expedite Closure On Tank?: No

Responsible Person Expediting Closure: Not reported

Direction Distance

Elevation Site Database(s) EPA ID Number

# **AUTOBAHN MOTORWORKS (Continued)**

U002012022

**EDR ID Number** 

Temporary Status Verified Date: Not reported Admin Fee 585: Not reported Date Administratively Closed: Not reported

Registration Fee 586: 0

Date Record Added: 6/30/1995
Date Record Edited: 8/14/1996
Person Adding/Editing Record: N\$HOEGR

Amt Assessed By Current Cycle:

Amount Curently Due:

Date Of NFA Letter:

Is Tank Used For Emergency Generator:

Date Closure Notice Received:

Date Of Aprroval Letter:

3/8/1995

Firm Closing Tank: KINGSTON ENVIRONMENTAL

Date Closure Report Received:
Registration End Date:
Not reported
Not reported
No
No

Site Useage:
Risk Type:
Not reported
Soil Type:
Not reported
GW Flow:
Offsite Impact:
Free Product:
Drinking Water:
Not reported
Not reported
Not reported
Not reported
Not reported

Tank Compartment:

Tank Compartment PK: 22180
Tank PK: 22180
Compartment No: 1

Compartment Status: Removed
Compartment Temp Verified Dt: Not reported
Capacity: 3000

Capacity: 3000
Pipe Installation Dt: Not reported
Pipe System: Not reported
Pipe Material: Not reported
Pipe Material Other: Not reported
Pipe Protection: Not reported
Pipe Protection Dt: Not reported

Pipe Double Wall:

Substance: Gasoline, Including Blends

Substance Other: Not reported Hazardous Substance: Not reported Case Number: Not reported

Mixture:

Date of Last Use: 1/1/1970
Spill Protection: 0
Tanks Use: 0

Direction Distance

Elevation Site Database(s) EPA ID Number

27 ROTO-ROOTER SEWER DRAIN SERVICE MO LUST U001162877
East 214 W 18TH ST MO UST N/A

1/4-1/2 KANSAS CITY, MO 64108

0.403 mi. 2127 ft.

Relative: LUST:

**Lower** Facility ID: ST0007466

Region: KC

Actual: Spill Number: Not reported 828 ft. Release Date: 7/8/1991

Release Type: UNDERGROUND STORAGE TANK

Source: Not reported
Media Affected: Not reported
Date Cleanup Started: 7/8/1991
Date Cleanup Finished: 9/18/1991
Active: No

Date Of NFA Letter From DNR:Not reportedDate Record Meets Archive Criteria:Not reportedRemediation ID:R002649Funding Agency:1

Rank: Not reported
Emergeny Response Date: Not reported
Emergency Cleanup Start: Not reported
Referred To DGLS for Investigation: Not reported
Contractor Performing Clean Up: Not reported
Remediation Techniques: Excavation
RBCA NFA: 0

Project Manager:

Next Correspondence/Update With Fac: Not reported Date Added: 6/30/1995
Date Record Edited: 1/28/2000

Person Adding Or Editing Record: NREQHW-GARRV

Facility Sent To State Archive: Yes

Date Remediation Unit Closed The File: Not reported

Site Affectd By Funding Level From PSTIF: No
Lust 2a Flag: -1
Lust 2a Flag Date: 9/30/2003
Lust 2b Flag: -1
Lust 2b Flag Date: 9/30/2008
Lust 3a Flag: -1

 Lust 3a Flag Date:
 9/30/2003

 Lust 3b Flag:
 -1

 Lust 3b Flag Date:
 9/30/2008

Lust 4 Flag: 0

Lust 4 Flag Date: Not reported Lat/Long (dms): 39 5 35 / 94 35 8

Comments: Not reported

UST:

Facility ID: ST0007466
Facility Addr2: Not reported

Facility Cnty: 95

Contact: JOHN PATTIMORE
Contact Title: MAINT MGR
Signer: LINDA D. WHITAKER

Signer's Title: Not reported UserName: Not reported

UserName: Not report Region: KC

**EDR ID Number** 

Direction Distance

**EDR ID Number** Elevation Site Database(s) **EPA ID Number** 

## **ROTO-ROOTER SEWER DRAIN SERVICE (Continued)**

U001162877

Lat/Long: 39.09306 / -94.58556 Lat/Long (dms): 39 5 35 / 94 35 8 362879.9847 Easting: Northing: 4328300.19241

Number Of Tanks Upgraded:

Method Data Was Obtained: GPS, Carrier Phase, Static Mode (SA Off

Accuracy Of Geospatial Data:

Owner Of Geospatial Data: Hazardous Waste Program

Amount Of Deviation In Accuracy: Not reported

Amount Due: Amount Paid: 0

Deviation In Meters; Feet; Pdop; Score: Not reported Geospatial Point Line Area Indicator: Not reported Geospatial Horizontal Reference Datum: Not reported Where Geospatial Data Collected On Site: Not reported Geospatial Source Data Location: Not reported Geospatial Data Collected By: Not reported Geospatial Elevation Method: Not reported Geospatial Elevation Refernce Datum: Not reported Date Gis Data Collected: Not reported

Active: No Facility Type: U Registration Start: Not reported Registration End Date: Not reported 6/30/1995 Date Added: Not reported Date Edited:

Certificate Printed: No

Dt Certificate Printed: Not reported

Create Invoice: No Receipt: No Archive: No House Bill: No Label Printed: No

**Facility Status:** Registered

Moratorium: No

Archive Date: Not reported Not reported Resp Party: RP Contact: Not reported Resp Party Addr: Not reported Resp Party City, St, Zip: Not reported RP Area Code: Not reported RP Telephone Prefix: Not reported RP Telephone Suffix: Not reported

RP Undeliverable: No 573 Area Code: Telephone Prefix: 472 Telephone Suffix: 0505 Date Received: 6/11/1991 New Facility: No

Owner:

Owner ID: OW03343

Owner Name: ROTO-ROOTER SEWER DRAIN SERVICE

Owner Address: 214 W 18TH STREET KANSAS CITY, MO 64108 Owner City, St, Zip:

Owner County Code: 95 Owner Phone: 4720505

Mail Was Not Deliverable: No

Direction Distance

**EDR ID Number** Elevation Site Database(s) **EPA ID Number** 

#### **ROTO-ROOTER SEWER DRAIN SERVICE (Continued)**

U001162877

Is Owner Active?: No

Date Registration Received: Not reported

Date Record Added: 6/30/1995 Date Record Edited: Not reported

Name of Person Editing Record: Not reported

CLOSED IN PLACE. LAB APPROVED CLOSURE. Comments:

Tank ID: Tank Double Wall: 0

Tank Type: Below Ground

Tank Status: **Permanently Closed in place** 

Meet 98 Update Requirements: No

Date Tank Installed: Not reported

Tank Material: Steel

Other Type Of Tank Material: Not reported

Tank Internal Protection: No

Other Tank Internal Protection: Not reported Tank Internal Protection Date: Not reported Tank External Protection: Unknown Other Type Tank Extrn Protec: Not reported Tank External Protec Date: Not reported 9/25/1991 Date Tank Last Used: Date Tank Permanently Closed/ Removed: 9/25/1991 Tank Fees Waived: No Expedite Closure On Tank?: No

Responsible Person Expediting Closure: Not reported Temporary Status Verified Date: Not reported Admin Fee 585: Not reported Date Administratively Closed: Not reported

Registration Fee 586:

Date Record Added: 6/30/1995 Date Record Edited: Not reported Person Adding/Editing Record: Not reported

Amt Assessed By Current Cycle: Amount Curently Due: Date Of NFA Letter: 9/25/1991 Is Tank Used For Emergency Generator: No Date Closure Notice Received: 5/24/1991 Date Of Aprroval Letter: 9/25/1991 Firm Closing Tank: DOUBLE CHECK

Date Closure Report Received: 9/18/1991 Registration End Date: Not reported

LockOut Flag: No

Not reported Site Useage: Risk Type: Not reported Soil Type: Not reported GW Flow: Not reported Offsite Impact: Not reported Free Product: Not reported **Drinking Water:** Not reported

Tank Compartment:

Tank Compartment PK: 18875 Tank PK: 18875 Compartment No:

Compartment Status: Permanently Closed in place

Compartment Temp Verified Dt: Not reported

Direction Distance

**EDR ID Number** Elevation Site Database(s) **EPA ID Number** 

## ROTO-ROOTER SEWER DRAIN SERVICE (Continued)

U001162877

U001159775

N/A

MO LUST

MO UST

Capacity: 5000 Pipe Installation Dt: Not reported Pipe System: Not reported Pipe Material:

Pipe Material Other: Not reported Pipe Protection: Not reported Pipe Protection Dt: Not reported

Pipe Double Wall:

Substance: Gasoline, Including Blends

Substance Other: Not reported Hazardous Substance: Not reported Not reported Case Number:

Mixture:

Date of Last Use: 9/25/1991 Spill Protection: Tanks Use: 0

28 LEE FOOD & VENDING SERVICE, INC

SSW 1105 W 24TH ST 1/4-1/2 KANSAS CITY, MO 64114

0.405 mi.

2140 ft.

LUST: Relative: Facility ID: ST0003133 Lower Region: KC

Actual: Spill Number: Not reported 778 ft. 3/10/1991 Release Date:

Release Type: UNDERGROUND STORAGE TANK

Source: Not reported Media Affected: Not reported 3/10/1991 Date Cleanup Started: 3/26/1991 Date Cleanup Finished: Active: No Date Of NFA Letter From DNR: Not reported

Date Record Meets Archive Criteria: Not reported R002238 Remediation ID:

Funding Agency:

Rank: Not reported Emergeny Response Date: Not reported **Emergency Cleanup Start:** Not reported Referred To DGLS for Investigation: Not reported Contractor Performing Clean Up: Not reported Remediation Techniques: Excavation

**RBCA NFA:** Project Manager:

Next Correspondence/Update With Fac: Not reported Date Added: 6/30/1995 Date Record Edited: Not reported Person Adding Or Editing Record: Not reported Facility Sent To State Archive: Yes

Date Remediation Unit Closed The File: Not reported

Site Affectd By Funding Level From PSTIF: No

Lust 2a Flag:

Lust 2a Flag Date: 9/30/2003

Lust 2b Flag:

Lust 2b Flag Date: 9/30/2008

Direction Distance

Elevation Site Database(s) EPA ID Number

#### LEE FOOD & VENDING SERVICE, INC (Continued)

Lust 3a Flag: -1

Lust 3a Flag Date: 9/30/2003

Lust 3b Flag: -1

Lust 3b Flag Date: 9/30/2008

Lust 4 Flag: (

Lust 4 Flag Date: Not reported Lat/Long (dms): Not reported

Comments: Not reported

UST:

Facility ID: ST0003133
Facility Addr2: Not reported

Facility Cnty: 95

Contact: FRANK J LICAUS
Contact Title: VICE PRES
Signer: ROSE S. LICANSI
Signer's Title: Not reported
UserName: Not reported

Region: KC

Lat/Long: 39.083968405 / -94.597456385

 Lat/Long (dms):
 Not reported

 Easting:
 361833.382135

 Northing:
 4327309.21763

Number Of Tanks Upgraded: 0

Method Data Was Obtained: Street Centerline

Accuracy Of Geospatial Data: 8

Owner Of Geospatial Data: Hazardous Waste Program

Amount Of Deviation In Accuracy: 70
Amount Due: 0
Amount Paid: 0
Deviation In Meters; Feet; Pdop; Score: Score
Geospatial Point Line Area Indicator: 001
Geospatial Horizontal Reference Datum: NAD83
Where Geospatial Data Collected On Site: Not reported Geospatial Source Data Location: HWP

Geospatial Data Collected By: ROBERTS, J
Geospatial Elevation Method: Not reported
Geospatial Elevation Reference Datum: Not reported
Date Gis Data Collected: 1/15/2004

Active: No Facility Type: U

Registration Start: Not reported Registration End Date: Not reported Date Added: 6/30/1995 Date Edited: Not reported

Certificate Printed: No

Dt Certificate Printed: Not reported

Create Invoice: No
Receipt: No
Archive: No
House Bill: No
Label Printed: No

Facility Status: Registered

Moratorium: No

Archive Date: Not reported Resp Party: Not reported RP Contact: Not reported

U001159775

**EDR ID Number** 

Direction Distance

**EDR ID Number** Elevation Site Database(s) **EPA ID Number** 

#### LEE FOOD & VENDING SERVICE, INC (Continued)

U001159775

Resp Party Addr: Not reported Resp Party City, St, Zip: Not reported RP Area Code: Not reported RP Telephone Prefix: Not reported RP Telephone Suffix: Not reported

RP Undeliverable: No Area Code: 816 Telephone Prefix: 531 Telephone Suffix: 5995 Date Received: 6/4/1986 New Facility: No

Owner:

OW01865 Owner ID:

LEE FOOD & VENDING SERVICE, INC Owner Name:

1105 W 24TH STREET Owner Address: Owner City, St, Zip: KANSAS CITY, MO 64108

Owner County Code: 95 Owner Phone: 5315995

Mail Was Not Deliverable: No

Is Owner Active?: No

Date Registration Received: Not reported

Date Record Added: 6/30/1995 Date Record Edited: Not reported

Name of Person Editing Record: Not reported

Comments: APPROVED BY LAB.

Tank ID: 1 Tank Double Wall: 0

Below Ground Tank Type:

**Tank Status:** Removed Meet 98 Update Requirements: No

Date Tank Installed: Not reported Tank Material: Steel

Other Type Of Tank Material: Not reported

Tank Internal Protection: No Other Tank Internal Protection: Not reported Tank Internal Protection Date: Not reported Tank External Protection: Unknown Not reported Other Type Tank Extrn Protec: Not reported Tank External Protec Date: Date Tank Last Used: 4/10/1991 Date Tank Permanently Closed/ Removed: 4/10/1991 Tank Fees Waived: No

Expedite Closure On Tank?: No Responsible Person Expediting Closure: Not reported Temporary Status Verified Date: Not reported

Admin Fee 585: Not reported Date Administratively Closed: Not reported

Registration Fee 586: 0

Date Record Added: 6/30/1995 Date Record Edited: Not reported Person Adding/Editing Record: Not reported

Amt Assessed By Current Cycle: Λ Amount Curently Due: 0 Date Of NFA Letter: 4/10/1991

Is Tank Used For Emergency Generator:

Direction Distance Elevation

ation Site Database(s) EPA ID Number

## LEE FOOD & VENDING SERVICE, INC (Continued)

U001159775

**EDR ID Number** 

Date Closure Notice Received: 3/1/1991
Date Of Aprroval Letter: 4/10/1991

Firm Closing Tank: QUALITY REMEDIATION

Date Closure Report Received:
Registration End Date:
Not reported
Not reported
Not reported
No

Site Useage:

Risk Type:

Not reported

Soil Type:

Not reported

GW Flow:

Offsite Impact:

Free Product:

Drinking Water:

Not reported

Not reported

Not reported

Not reported

Not reported

Tank Compartment:

Tank Compartment PK: 7490
Tank PK: 7490
Compartment No: 1
Compartment Status: Removed
Compartment Temp Verified Dt: Not reported
Capacity: 10000

Pipe Installation Dt: Not reported
Pipe System: Not reported
Pipe Metarial:

Pipe Material: 0

Pipe Material Other: Not reported Pipe Protection: Not reported Pipe Protection Dt: Not reported

Pipe Double Wall: 0

Substance: Gasoline, Including Blends

Substance Other: Not reported Hazardous Substance: Not reported Case Number: Not reported

Mixture: 0

Date of Last Use: 4/10/1991 Spill Protection: 0

Tanks Use: 0

Tank ID: 2
Tank Double Wall: 0

Tank Type: Below Ground
Tank Status: Removed
Meet 98 Update Requirements: No

Date Tank Installed: Not reported Tank Material: Steel

Other Type Of Tank Material: Not reported

Tank Internal Protection: No

Not reported Other Tank Internal Protection: Tank Internal Protection Date: Not reported Tank External Protection: Unknown Other Type Tank Extrn Protec: Not reported Tank External Protec Date: Not reported 4/10/1991 Date Tank Last Used: Date Tank Permanently Closed/ Removed: 4/10/1991 Tank Fees Waived: No Expedite Closure On Tank?: No

Responsible Person Expediting Closure: Not reported

Direction Distance

Elevation Site Database(s) EPA ID Number

## LEE FOOD & VENDING SERVICE, INC (Continued)

U001159775

**EDR ID Number** 

Temporary Status Verified Date: Not reported Admin Fee 585: Not reported Date Administratively Closed: Not reported

Date Of NFA Letter: 4/10/1991
Is Tank Used For Emergency Generator: No
Date Closure Notice Received: 3/1/1991
Date Of Aprroval Letter: 4/10/1991

Firm Closing Tank: QUALITY REMEDIATION

Date Closure Report Received: Not reported Registration End Date: Not reported LockOut Flag: No

Site Useage:
Risk Type:
Not reported
Soil Type:
Not reported
GW Flow:
Offsite Impact:
Free Product:
Drinking Water:
Not reported
Not reported
Not reported
Not reported

Tank Compartment:

Tank Compartment PK: 7491
Tank PK: 7491
Compartment No: 1

Compartment Status: Removed
Compartment Temp Verified Dt: Not reported
Capacity: 3000

Pipe Installation Dt: Not reported
Pipe System: Not reported

Pipe Material: 0

Pipe Material Other:

Pipe Protection:

Not reported

Not reported

Not reported

Not reported

Pipe Double Wall:

Substance: Gasoline, Including Blends

Substance Other: Not reported Hazardous Substance: Not reported Case Number: Not reported

Mixture:

Date of Last Use: 4/10/1991 Spill Protection: 0

Spill Protection: 0
Tanks Use: 0

Direction Distance

Elevation Site Database(s) EPA ID Number

29 SIX FIFTEEN INC PROPERTY MO LUST U003518701
South 2437 SUMMIT MO SPILLS N/A

1/4-1/2 KANSAS CITY, MO 64108 MO UST

0.406 mi. 2143 ft.

Relative: LUST:
Lower Facility ID: ST0020422

Region: S10020422

Actual: Spill Number: 990225-1428-RDS

**761 ft.** Release Date: 2/25/1999

Release Type: UNDERGROUND STORAGE TANK

Source: Not reported Media Affected: SOIL Date Cleanup Started: 2/25/1999 Date Cleanup Finished: 5/5/1999 Active: Date Of NFA Letter From DNR: 8/13/1999 Date Record Meets Archive Criteria: Not reported R006394 Remediation ID: Funding Agency:

Rank: Not reported Emergeny Response Date: Not reported Emergency Cleanup Start: Not reported

Referred To DGLS for Investigation: 3

Contractor Performing Clean Up: KINGSTON ENVIRONMENTAL Remediation Techniques: Excavation, Tank Closure

RBCA NFA: 0
Project Manager: L

Next Correspondence/Update With Fac:
Date Added:
Date Record Edited:
Person Adding Or Editing Record:
Facility Sent To State Archive:

Not reported
5/5/1999
10/17/2000
LAMB, D
Yes

Facility Sent To State Archive:

Date Remediation Unit Closed The File:

Site Affectd By Funding Level From PSTIF: No
Lust 2a Flag:

Lamb, B

Yes

5/5/1999

5/5/1999

 Lust 2a Flag Date:
 9/30/2003

 Lust 2b Flag:
 -1

 Lust 2b Flag Date:
 9/30/2008

 Lust 3a Flag:
 -1

 Lust 3a Flag Date:
 9/30/2003

 Lust 3b Flag:
 -1

 Lust 3b Flag Date:
 9/30/2008

Lust 4 Flag: 0

Lust 4 Flag Date: Not reported Lat/Long (dms): Not reported

Comments: Contamination remediated to the cleanup levels established for the site except

for Benzo(a) pyrene and Benzo (b) fluoranthene, which was detected beneath the building in the sample collected south of the 300 gallon tank, that was closed in place. No further action was required for these two constituents based on their location beneath the building and the fact that the contaminants were not

a threat to groundwater. 5-05-1999. D.L.

MO SPILLS:

Facility ID: 9902251428RDS Spill Number: 9902251428RDS

Date Reported: 2/25/1999 Spill Time: Not reported

Regional Office: KCRO Report Origin: 3002

Incident Date: 2/24/1999 Lat/Long: 36.889357 -96.406846

**EDR ID Number** 

Direction Distance

**EDR ID Number** Elevation Site Database(s) **EPA ID Number** 

## SIX FIFTEEN INC PROPERTY (Continued)

U003518701

Discovery Date: Not reported Discovery Time: Not reported Fish Kill Involved: No Email: Not reported

Site Code: Not reported Final Rept: 2/25/1999

Dt Last Update: 2/25/1999 PR Last Update: sheer

Final PDF: Not reported

LEAKING TANK/LINE/VALVE Cause:

Agencies: 5002 Medium Affected: SOIL

Costs from incident tracked for cost recovery?: Not reported Date Cost Tracking Begins For An EER Incident: Not reported Staff Initials verifying data entry record of an EER call: Not reported Date Data Entry Of An EER Call Is Verified: Not reported Contractor: Not reported EER On Site Coordinator: Not reported Is A Container Investigation Needed?: False Regional Office Is Following Up?: False Is A Chemical Pickup Needed?: False Shelter In Place?: Not reported Is This A Continuous Release To Be Monitered?: False **Utm Measurement For Gps:** Not reported Utm Measurement For Gps: Not reported Utm Zone For Gps: Not reported Date The Report Was Received: Not reported Method Of Determining Locational Gps Data: Not reported Did The Material Migrate Off-site?: Not reported

Response Summary: EER REFERRED THIS INFORMATION TO HWP/TANKS SECTION.

CALLER REPORTS FINDING CONTAMINATION WHILE CONDUCTING AN UNDERGROUND STORAGE Summary:

TANK CLOSURE.

**GASOLINE** 

Additional Info: Not reported

Date emergency no longer exists though clean-up may be on-going: 2/25/1999 Program code of the reg office to which EER incident is referred:

UST:

Materials:

ST0020422 Facility ID: Facility Addr2: Not reported Facility Cnty: 95

Contact: E R MILLER PROPERTY MGR Contact Title: E R MILLER Signer: Signer's Title: PROP MGR UserName: NREQHW-WILDB

Region: KC

Lat/Long: 39.083865307 / -94.594139686

Lat/Long (dms): Not reported 362120.063464 Easting: 4327292.73684 Northing:

Number Of Tanks Upgraded: n

Method Data Was Obtained: Street Centerline

Accuracy Of Geospatial Data:

Owner Of Geospatial Data: Hazardous Waste Program

Amount Of Deviation In Accuracy: 82 Amount Due: 0 Amount Paid: 0 Deviation In Meters; Feet; Pdop; Score: Score Geospatial Point Line Area Indicator: 001

Direction Distance

Elevation Site Database(s) EPA ID Number

# SIX FIFTEEN INC PROPERTY (Continued)

U003518701

**EDR ID Number** 

Geospatial Horizontal Reference Datum:
Where Geospatial Data Collected On Site:
Geospatial Source Data Location:
Geospatial Data Collected By:
Geospatial Elevation Method:
Geospatial Elevation Reference Datum:
Date Gis Data Collected:

NAD83
Not reported
Not reported
Not reported
1/15/2004

Active: No
Facility Type: U
Registration Start: 10/1/1999
Registration End Date: 9/30/2004
Date Added: 1/6/1999
Date Edited: 5/6/1999
Certificate Printed: No

Dt Certificate Printed: Not reported

Create Invoice: No
Receipt: No
Archive: Yes
House Bill: No
Label Printed: No

Registered **Facility Status:** Moratorium: No Archive Date: 7/17/2003 Resp Party: Not reported RP Contact: Not reported Resp Party Addr: Not reported Resp Party City, St, Zip: Not reported RP Area Code: Not reported RP Telephone Prefix: Not reported

RP Undeliverable: No
Area Code: 816
Telephone Prefix: 842
Telephone Suffix: 1408
Date Received: 12/22/1998
New Facility: No

RP Telephone Suffix:

Owner:

Owner ID: OW10535

Owner Name: SIX FIFTEEN INC - % E R MILLER

Not reported

Owner Address: PO BOX 410018

Owner City, St, Zip: KANSAS CITY, MO 64141 0018

Owner County Code: 95 Owner Phone: 8421408

Mail Was Not Deliverable: No

Is Owner Active?: No

Date Registration Received: 12/22/1998

Date Record Added: 1/6/1999 Date Record Edited: 3/23/1999

Name of Person Editing Record: NREQHW-FASTT

Comments: 08-13-1999 NFA ISSUED

Tank ID: 1
Tank Double Wall: 0

Tank Type: Below Ground Tank Status: Removed

Meet 98 Update Requirements: No

Direction Distance

Elevation Site Database(s) EPA ID Number

## SIX FIFTEEN INC PROPERTY (Continued)

U003518701

**EDR ID Number** 

Date Tank Installed: Not reported Tank Material: Steel

Other Type Of Tank Material: Not reported

Tank Internal Protection: No

Other Tank Internal Protection: Not reported Tank Internal Protection Date: Not reported Unknown Tank External Protection: Other Type Tank Extrn Protec: Not reported Tank External Protec Date: Not reported Date Tank Last Used: 1/1/1974 Date Tank Permanently Closed/ Removed: 2/10/1999 Tank Fees Waived: Yes Expedite Closure On Tank?: No

Responsible Person Expediting Closure:
Temporary Status Verified Date:
Admin Fee 585:
Date Administratively Closed:
Not reported
Not reported
Not reported

Registration Fee 586:

Date Record Added: 1/6/1999
Date Record Edited: 1/7/1999

Person Adding/Editing Record: NREQHW-SESSD

Amt Assessed By Current Cycle: 0
Amount Curently Due: 0
Date Of NFA Letter: 8/13/1999
Is Tank Used For Emergency Generator: No
Date Closure Notice Received: 12/22/199

Date Closure Notice Received: 12/22/1998
Date Of Aprroval Letter: 1/11/1999

Firm Closing Tank: KINGSTON ENVIRONMENTAL SERVICES

Date Closure Report Received: 4/6/1999
Registration End Date: Not reported
LockOut Flag: No

Site Useage: Not reported Risk Type: Not reported Soil Type: Not reported GW Flow: Not reported Offsite Impact: Not reported Free Product: Not reported Drinking Water: Not reported

Tank Compartment:

Tank Compartment PK: 37173
Tank PK: 37175
Compartment No: 1

Compartment Status: Removed
Compartment Temp Verified Dt: Not reported
Capacity: 10000
Pipe Installation Dt: Not reported
Pipe System: Not reported

Pipe Material: 0

Pipe Material Other: Not reported Pipe Protection: Not reported Pipe Protection Dt: Not reported

Pipe Double Wall: 0

Substance: Gasoline, Including Blends

Substance Other: Not reported Hazardous Substance: Not reported Case Number: Not reported

Mixture: 0

Direction Distance

Elevation Site Database(s) EPA ID Number

## SIX FIFTEEN INC PROPERTY (Continued)

U003518701

**EDR ID Number** 

Date of Last Use: 1/1/1974
Spill Protection: 0
Tanks Use: 0

Tank ID: 2
Tank Double Wall: 0

Tank Type: Below Ground

Tank Status: Removed

Meet 98 Update Requirements: No

Date Tank Installed: Not reported Tank Material: Steel

Other Type Of Tank Material: Not reported

Tank Internal Protection: No

Other Tank Internal Protection: Not reported Tank Internal Protection Date: Not reported Tank External Protection: Unknown Other Type Tank Extrn Protec: Not reported Tank External Protec Date: Not reported Date Tank Last Used: 1/1/1974 Date Tank Permanently Closed/ Removed: 2/10/1999 Tank Fees Waived: Yes Expedite Closure On Tank?: No

Responsible Person Expediting Closure: Not reported Temporary Status Verified Date: Not reported Admin Fee 585: Not reported Date Administratively Closed: Not reported

Registration Fee 586: 0
Date Record Added: 1/6/1999
Date Record Edited: 1/7/1999

Person Adding/Editing Record: NREQHW-SESSD

Amt Assessed By Current Cycle:

Amount Curently Due:

Date Of NFA Letter:

Is Tank Used For Emergency Generator:

Date Closure Notice Received:

Date Of Aprroval Letter:

1/11/1999

Firm Closing Tank: KINGSTON ENVIRONMENTAL SERVICES

Date Closure Report Received: 4/6/1999
Registration End Date: Not reported
LockOut Flag: No

Site Useage: Not reported Risk Type: Not reported Soil Type: Not reported GW Flow: Not reported Offsite Impact: Not reported Free Product: Not reported Drinking Water: Not reported

Tank Compartment:

Tank Compartment PK: 37174
Tank PK: 37176
Compartment No: 1

Compartment Status: Permanently Closed in place

Compartment Temp Verified Dt: Not reported Capacity: 300

Pipe Installation Dt: Not reported

Direction Distance

Elevation Site Database(s) **EPA ID Number** 

## SIX FIFTEEN INC PROPERTY (Continued)

U003518701

**EDR ID Number** 

Pipe System: Not reported

Pipe Material:

Pipe Material Other: Not reported Pipe Protection: Not reported Pipe Protection Dt: Not reported

Pipe Double Wall: Other Substance: Substance Other: MOTOR OIL Not reported Hazardous Substance: Case Number: Not reported

Mixture: 0 Date of Last Use: 1/1/1974 Spill Protection: 0 Tanks Use: 0

Tank ID: 3

Tank Double Wall:

Below Ground Tank Type: Tank Status: Removed Meet 98 Update Requirements:

Date Tank Installed: Not reported Tank Material: Steel

Other Type Of Tank Material: Not reported

Tank Internal Protection: No

Other Tank Internal Protection: Not reported Tank Internal Protection Date: Not reported Tank External Protection: Unknown Other Type Tank Extrn Protec: Not reported Not reported Tank External Protec Date: Date Tank Last Used: 1/1/1974 Date Tank Permanently Closed/ Removed: 2/10/1999 Tank Fees Waived: Yes Expedite Closure On Tank?: No

Responsible Person Expediting Closure: Not reported Temporary Status Verified Date: Not reported Admin Fee 585: Not reported Date Administratively Closed: Not reported

Registration Fee 586: n Date Record Added: 1/6/1999 Date Record Edited: 5/6/1999

Person Adding/Editing Record: NREQHW-WILDB

Amt Assessed By Current Cycle: 0 Amount Curently Due: 0 8/13/1999 Date Of NFA Letter:

Is Tank Used For Emergency Generator: Date Closure Notice Received: 12/22/1998 Date Of Aprroval Letter: 1/11/1999

Firm Closing Tank: KINGSTON ENVIRONMENTAL SERVICES

No

Date Closure Report Received: 4/6/1999 Registration End Date: Not reported

LockOut Flag: No

Site Useage: Not reported Risk Type: Not reported Soil Type: Not reported GW Flow: Not reported

Direction Distance

**EDR ID Number** Elevation Site Database(s) **EPA ID Number** 

## SIX FIFTEEN INC PROPERTY (Continued)

U003518701

Offsite Impact: Not reported Not reported Free Product: Drinking Water: Not reported

Tank Compartment:

Tank Compartment PK: 37175 Tank PK: 37177 Compartment No:

Compartment Status: Removed Compartment Temp Verified Dt: Not reported Capacity: 1000 Not reported Pipe Installation Dt: Pipe System: Not reported Pipe Material: 4

NONE Pipe Material Other: Pipe Protection: Not reported Pipe Protection Dt: Not reported

Pipe Double Wall:

Substance: Gasoline, Including Blends

Substance Other: Not reported Hazardous Substance: Not reported Not reported Case Number:

Mixture:

Date of Last Use: Not reported

Spill Protection: Tanks Use: 0

Tank ID: 0 Tank Double Wall:

Tank Type: Below Ground

**Tank Status: Permanently Closed in place** 

Meet 98 Update Requirements:

Date Tank Installed: Not reported Tank Material: Steel

Other Type Of Tank Material: Not reported Tank Internal Protection: No Other Tank Internal Protection: Not reported Tank Internal Protection Date: Not reported Tank External Protection: Unknown Other Type Tank Extrn Protec: Not reported Tank External Protec Date: Not reported Date Tank Last Used: 1/1/1974

Date Tank Permanently Closed/ Removed: 2/10/1999 Tank Fees Waived: Yes Expedite Closure On Tank?: No

Responsible Person Expediting Closure: Not reported Temporary Status Verified Date: Not reported Admin Fee 585: Not reported Date Administratively Closed: Not reported

Registration Fee 586: Date Record Added: 1/6/1999 Date Record Edited: 5/6/1999

Person Adding/Editing Record: NREQHW-WILDB

Amt Assessed By Current Cycle: 0 Amount Curently Due:

Date Of NFA Letter: 8/13/1999

Direction Distance

**EDR ID Number** Elevation Site Database(s) **EPA ID Number** 

SIX FIFTEEN INC PROPERTY (Continued)

U003518701

Is Tank Used For Emergency Generator: No

12/22/1998 Date Closure Notice Received: Date Of Aprroval Letter: 1/11/1999

Firm Closing Tank: KINGSTON ENVIRONMENTAL SERVICES

Date Closure Report Received: 4/6/1999 Registration End Date: Not reported LockOut Flag: No

Site Useage: Not reported Risk Type: Not reported Soil Type: Not reported GW Flow: Not reported Offsite Impact: Not reported Free Product: Not reported Drinking Water: Not reported

Tank Compartment:

Tank Compartment PK: 37176 Tank PK: 37178 Compartment No:

Compartment Status: Curently in use Compartment Temp Verified Dt: Not reported 8000 Capacity: Pipe Installation Dt: 1/1/1970 Pipe System: 0 Pipe Material:

Pipe Material Other: Not reported

Pipe Protection:

Pipe Protection Dt: 10/14/1997 Pipe Double Wall: Substance: Diesel Not reported Substance Other: Hazardous Substance: Not reported Case Number: Not reported

Mixture:

Date of Last Use: Not reported

Spill Protection: -1 Tanks Use: -1

**ASSOCIATED BEARINGS COMPANY** 

**2029 WYANDOTTE ST** KANSAS CITY, MO 64108

1/4-1/2 0.406 mi. 2146 ft.

30

**East** 

LUST: Relative:

ST0019546 Facility ID: Lower

Region: KC

Actual: Spill Number: Not reported 789 ft. Release Date: Not reported

> Release Type: UNDERGROUND STORAGE TANK

Source: Not reported

Media Affected: SOIL, GROUND WATER

Date Cleanup Started: 11/24/1997 Date Cleanup Finished: 12/1/1997 Active: No

Date Of NFA Letter From DNR: Not reported Date Record Meets Archive Criteria: Not reported

**MO LUST** 

**MO UST** 

U003197976

N/A

Direction Distance

**EDR ID Number** Elevation Site Database(s) **EPA ID Number** 

#### **ASSOCIATED BEARINGS COMPANY (Continued)**

U003197976

Remediation ID: R005913

Funding Agency:

Rank: Not reported Emergeny Response Date: Not reported **Emergency Cleanup Start:** Not reported Referred To DGLS for Investigation: Not reported

RAMSEY SHILLING CONSULTING GROUP, INC. Contractor Performing Clean Up: Remediation Techniques: Phase I, Tank Closure, Monitoring, Excavation

**RBCA NFA:** 0 Project Manager:

Next Correspondence/Update With Fac: Not reported 1/16/1998 Date Added: 6/16/1999 Date Record Edited:

Person Adding Or Editing Record: NREQHW-GARRV

Facility Sent To State Archive:

Date Remediation Unit Closed The File: Not reported

Site Affectd By Funding Level From PSTIF: No Lust 2a Flag:

Lust 2a Flag Date: 9/30/2003

Lust 2b Flag: -1

Lust 2b Flag Date: 9/30/2008 Lust 3a Flag: -1 Lust 3a Flag Date: 9/30/2003 Lust 3b Flag: Lust 3b Flag Date: 9/30/2008 Λ

Lust 4 Flag: Lust 4 Flag Date: Not reported Lat/Long (dms): 39 5 16 / 94 35 9

Comments: 10-8-98 vg reviewed gw. sampling results. groundwater clean. Site can be

closed.

UST:

ST0019546 Facility ID: Facility Addr2: Not reported

Facility Cnty:

PAUL & THOMAS BROWN Contact:

Contact Title: MNG PARTNERS Signer: PAUL BROWN Signer's Title: MNG PRTNR UserName: NREQHW-WILDB

Region: KC

Lat/Long: 39.088831176 / -94.586242698

Lat/Long (dms): 39 5 16 / 94 35 9 Easting: 362812.746472 Northing: 4327831.90149

Number Of Tanks Upgraded:

Method Data Was Obtained: Street Centerline

Accuracy Of Geospatial Data: 8

Owner Of Geospatial Data: Hazardous Waste Program

Amount Of Deviation In Accuracy: 100 Amount Due: 0 Amount Paid: 0 Deviation In Meters; Feet; Pdop; Score: Score Geospatial Point Line Area Indicator: 001 Geospatial Horizontal Reference Datum: NAD83 Where Geospatial Data Collected On Site: Not reported **HWP** Geospatial Source Data Location:

Direction Distance

**EDR ID Number** Elevation Site Database(s) **EPA ID Number** 

## **ASSOCIATED BEARINGS COMPANY (Continued)**

U003197976

Geospatial Data Collected By: ROBERTS, J Geospatial Elevation Method: Not reported Geospatial Elevation Refernce Datum: Not reported Date Gis Data Collected: 1/15/2004

Active: No Facility Type: U Registration Start: 9/30/1995 Registration End Date: 10/1/2000 Date Added: 10/31/1997 Date Edited: 12/22/1998 Certificate Printed: No

Dt Certificate Printed: Not reported

Create Invoice: No Receipt: No Archive: No House Bill: No Label Printed: No

**Facility Status:** Registered

Moratorium: No

Archive Date: Not reported Resp Party: Not reported RP Contact: Not reported Resp Party Addr: Not reported Resp Party City, St, Zip: Not reported RP Area Code: Not reported RP Telephone Prefix: Not reported RP Telephone Suffix: Not reported

RP Undeliverable: No 816 Area Code: Telephone Prefix: 421 Telephone Suffix: 0407 Date Received: 10/22/1997

New Facility:

Owner:

Owner ID: OW09493

Owner Name: ASSOCIATED BUILDINGS Owner Address: 2029 WYANDOTTE STREET Owner City, St, Zip: KANSAS CITY, MO 64108

Owner County Code: 95 Owner Phone: 4210407

Mail Was Not Deliverable: No

Is Owner Active?:

Date Registration Received: 10/22/1997

Date Record Added: 10/31/1997 Date Record Edited: 3/23/1999

Name of Person Editing Record: NREQHW-FASTT

Comments: Removed 1,000 (reg. as 500 gal.)

Tank ID: Tank Double Wall: 0

Tank Type: Below Ground Tank Status: Removed Meet 98 Update Requirements: No

Date Tank Installed: 1/1/1930 Tank Material: Steel

Other Type Of Tank Material: Not reported

Direction Distance

Elevation Site Database(s) EPA ID Number

## ASSOCIATED BEARINGS COMPANY (Continued)

U003197976

**EDR ID Number** 

Tank Internal Protection: No

Not reported Other Tank Internal Protection: Tank Internal Protection Date: Not reported Tank External Protection: Unknown Other Type Tank Extrn Protec: Not reported Tank External Protec Date: Not reported 1/1/1950 Date Tank Last Used: Date Tank Permanently Closed/ Removed: 12/6/1997 Tank Fees Waived: No Expedite Closure On Tank?: No

Responsible Person Expediting Closure:
Temporary Status Verified Date:
Admin Fee 585:
Date Administratively Closed:
Not reported
Not reported

Registration Fee 586: 0

Date Record Added: 10/31/1997
Date Record Edited: Not reported
Person Adding/Editing Record: N\$ATKIG
Amt Assessed By Current Cycle: 0
Amount Curently Due: 0

Date Of NFA Letter: 12/6/1997
Is Tank Used For Emergency Generator: No
Date Closure Notice Received: 10/22/1997
Date Of Aprroval Letter: 12/6/1997

Firm Closing Tank: RAMSEY SCHILLING CONSULTING GROUP

Date Closure Report Received: 1/30/1998
Registration End Date: Not reported

LockOut Flag: No

Site Useage:
Risk Type:
Not reported
Soil Type:
Not reported
GW Flow:
Offsite Impact:
Free Product:
Drinking Water:
Not reported
Not reported
Not reported
Not reported
Not reported

Tank Compartment:

Tank Compartment PK: 36195
Tank PK: 36197
Compartment No: 1

Compartment Status: Permanently Closed in place

Compartment Temp Verified Dt: Not reported Capacity: 14500 Pipe Installation Dt: Not reported Pipe System: Not reported Not reported Pipe Material: Pipe Material Other: Not reported Pipe Protection: Not reported Pipe Protection Dt: Not reported

Pipe Double Wall:

Substance:

Substance Other:

Hazardous Substance:

Case Number:

O

Diesel

Not reported

Not reported

Not reported

Mixture: 0

Date of Last Use: 4/18/1996
Spill Protection: 0
Tanks Use: 0

Direction Distance

Elevation Site Database(s) **EPA ID Number** 

31 **MANLEY INC** RCRA-SQG 1003876375 **East 1920 WYANDOTTE ST** CERC-NFRAP MOD007140734

1/4-1/2 0.406 mi. 2146 ft.

RCRA-SQG: Relative:

Date form received by agency: 08/26/1993 Lower

KANSAS CITY, MO 64108

Facility name: MANLEY INC

Actual: Facility address: 1920 WYANDOTTE 798 ft. KANSAS CITY, MO 64108

EPA ID: MOD007140734

Mailing address: **WYANDOTTE** 

KANSAS CITY, MO 64108

Contact: Not reported Contact address: Not reported Not reported

Contact country: Not reported Not reported Contact telephone: Contact email: Not reported

EPA Region: 07

Small Small Quantity Generator Classification:

Description: Handler: generates more than 100 and less than 1000 kg of hazardous

> waste during any calendar month and accumulates less than 6000 kg of hazardous waste at any time; or generates 100 kg or less of hazardous waste during any calendar month, and accumulates more than 1000 kg of

hazardous waste at any time

Owner/Operator Summary:

Owner/operator name: MANLEYINC CHARLES G MANLEY PRESIDENT

Owner/operator address: Not reported Not reported

Not reported Owner/operator country: Owner/operator telephone: Not reported Legal status: Private Owner/Operator Type: Owner

Owner/Op start date: Not reported Owner/Op end date: Not reported

Handler Activities Summary:

U.S. importer of hazardous waste: Unknown Mixed waste (haz. and radioactive): Unknown Recycler of hazardous waste: No Transporter of hazardous waste: No Treater, storer or disposer of HW: No Underground injection activity: No On-site burner exemption: Unknown Furnace exemption: Unknown Used oil fuel burner: No Used oil processor: No User oil refiner: No

Used oil fuel marketer to burner: No Used oil Specification marketer: No Used oil transfer facility: No Used oil transporter:

Off-site waste receiver: Commercial status unknown

No

**EDR ID Number** 

Direction Distance

**EDR ID Number** Elevation Site Database(s) **EPA ID Number** 

**MANLEY INC (Continued)** 1003876375

Hazardous Waste Summary:

NONE Waste code: Waste name: None

Violation Status: No violations found

CERC-NFRAP:

Site ID: 0700866

Federal Facility: Not a Federal Facility NPL Status: Not on the NPL

Non NPL Status: **NFRAP** 

CERCLIS-NFRAP Site Contact Name(s):

Contact Name: JAMIE BERNARD DRAKEY

Contact Tel: (913) 551-7400

Contact Title: Site Assessment Manager (SAM)

Site Description: Not reported

CERCLIS-NFRAP Assessment History:

DISCOVERY Action: Date Started: Not reported Date Completed: 08/01/1980 Priority Level: Not reported

Action: ARCHIVE SITE Date Started: Not reported Date Completed: 08/01/1984 Priority Level: Not reported

Action: PRELIMINARY ASSESSMENT

Date Started: 06/01/1984 Date Completed: 08/01/1984

Priority Level: NFRAP (No Futher Remedial Action Planned

D32 **PCB INC - MISSOURI CERCLIS** 1000893544

**ESE** 2100 WYANDOTTE ST 1/4-1/2 KANSAS CITY, MO 64108

0.410 mi.

2166 ft. Site 1 of 2 in cluster D

**CERCLIS:** Relative: Lower

Site ID: 0702874

Federal Facility: Not a Federal Facility Actual: Not on the NPL NPL Status:

783 ft. Non NPL Status: Referred to Removal - NFRAP

CERCLIS Site Contact Name(s):

Contact Name: PAULETTA FRANCE Contact Tel: (913) 551-7701

Contact Title: Remedial Project Manager (RPM)

CERCLIS Site Alias Name(s):

Alias Name: CB OIL Alias Address: Not reported

MO

Alias Name: **PCIA**  MOD063670350

MAP FINDINGS Map ID Direction

Distance

**EDR ID Number** Elevation Site Database(s) **EPA ID Number** 

PCB INC - MISSOURI (Continued)

Alias Address: Not reported

MO

PCB TREATMENT OF MISSOURI INC Alias Name:

Alias Address: Not reported

MO

Site Description: Not reported

**CERCLIS Assessment History:** 

**DISCOVERY** Action: Date Started: Not reported Date Completed: 06/01/1994 Priority Level: Not reported

ISSUE REQUEST LETTERS (104E) Action:

Date Started: Not reported Date Completed: 05/18/1995 Priority Level: Not reported

Action: ISSUE REQUEST LETTERS (104E)

Date Started: Not reported 05/18/1995 Date Completed: Priority Level: Not reported

Action: ISSUE REQUEST LETTERS (104E)

Not reported Date Started: 08/04/1995 Date Completed: Priority Level: Not reported

Action: ISSUE REQUEST LETTERS (104E)

Date Started: Not reported 08/04/1995 Date Completed: Priority Level: Not reported

ISSUE REQUEST LETTERS (104E) Action:

Date Started: Not reported Date Completed: 08/04/1995 Priority Level: Not reported

Action: ISSUE REQUEST LETTERS (104E)

Date Started: Not reported Date Completed: 08/04/1995 Priority Level: Not reported

Action: ISSUE REQUEST LETTERS (104E)

Date Started: Not reported Date Completed: 08/05/1995 Priority Level: Not reported

ISSUE REQUEST LETTERS (104E) Action:

Date Started: Not reported Date Completed: 06/14/1996 Priority Level: Not reported

Action: ISSUE REQUEST LETTERS (104E)

Not reported Date Started: 06/21/1996 Date Completed: Priority Level: Not reported

1000893544

Direction Distance

Elevation Site Database(s) EPA ID Number

## PCB INC - MISSOURI (Continued)

1000893544

**EDR ID Number** 

Action: ISSUE REQUEST LETTERS (104E)

Date Started: Not reported
Date Completed: 06/21/1996
Priority Level: Not reported

Action: ISSUE REQUEST LETTERS (104E)

Date Started: Not reported
Date Completed: 06/25/1996
Priority Level: Not reported

Action: NEGOTIATION (GENERIC)

Date Started: 06/04/1996
Date Completed: 09/27/1996
Priority Level: Not reported

Action: ADMINISTRATIVE ORDER ON CONSENT

Date Started: Not reported
Date Completed: 09/27/1996
Priority Level: Not reported

Action: ISSUE REQUEST LETTERS (104E)

Date Started: Not reported
Date Completed: 07/17/1997
Priority Level: Not reported

Action: Notice Letters Issued

Date Started: Not reported
Date Completed: 09/16/1997
Priority Level: Not reported

Action: Notice Letters Issued

Date Started: Not reported
Date Completed: 09/16/1997
Priority Level: Not reported

Action: Notice Letters Issued

Date Started: Not reported
Date Completed: 09/16/1997
Priority Level: Not reported

Action: Notice Letters Issued

Date Started: Not reported
Date Completed: 09/16/1997
Priority Level: Not reported

Action: RISK/HEALTH ASSESSMENT

Date Started: 11/10/1997
Date Completed: 01/14/1998
Priority Level: Not reported

Action: REMOVAL ASSESSMENT

Date Started: 04/29/1997
Date Completed: 01/16/1998
Priority Level: Cleaned up

Action: INFORMATION REPOSITORY ESTABLISHED

Date Started: Not reported

Direction Distance

**EDR ID Number** Elevation Site Database(s) **EPA ID Number** 

#### PCB INC - MISSOURI (Continued)

1000893544

Date Completed: 06/03/1998 Not reported Priority Level:

Action: Notice Letters Issued Date Started: Not reported

Date Completed: 12/29/1998 Priority Level: Not reported

Action: **ENGINEERING EVALUATION/COST ANALYSIS** 

Date Started: 09/27/1996 06/07/2000 Date Completed: Priority Level: Not reported

Action: Public Notice Published

Not reported Date Started: Date Completed: 06/08/2000 Priority Level: Not reported

NON-BINDING ALLOCATION OF RESP Action:

11/03/1995 Date Started: Date Completed: 08/04/2000 Priority Level: Not reported

Action: NON-NATIONAL PRIORITIES LIST POTENTIALLY RESPONSIBLE PARTY SEARCH

Date Started: 03/28/1995 Date Completed: 08/21/2000

Priority Level: Search Complete, Viable PRPs

ADMINISTRATIVE ORDER ON CONSENT Action:

Date Started: Not reported Date Completed: 09/29/2000

Priority Level: Multi-Site-Subsequent Site

Action: **NEGOTIATION (GENERIC)** 

09/16/1997 Date Started: Date Completed: 09/29/2000 Priority Level: Not reported

PRELIMINARY ASSESSMENT Action:

Date Started: 02/20/2000 Date Completed: 11/05/2000

Priority Level: Referred to Removal, no further Rmdl Asmt

PREPARATION OF COST DOCUMENT PACKAGE Action:

06/01/2000 Date Started: Date Completed: 12/29/2000 Priority Level: Not reported

Action: **NEGOTIATION (GENERIC)** 

Date Started: 09/16/1997 Date Completed: 08/21/2001 Priority Level: Not reported

Action: ADMINISTRATIVE ORDER ON CONSENT

Date Started: Not reported Date Completed: 08/21/2001

Priority Level: Multi-Site-Subsequent Site

Direction Distance

Elevation Site Database(s) EPA ID Number

PCB INC - MISSOURI (Continued)

1000893544

**EDR ID Number** 

Action: ADMINISTRATIVE ORDER ON CONSENT

Date Started: Not reported
Date Completed: 02/04/2003

Priority Level: Multi-Site-Subsequent Site

Action: NEGOTIATION (GENERIC)

Date Started: 03/06/2001
Date Completed: 02/04/2003
Priority Level: Not reported

Action: ADMINISTRATIVE ORDER ON CONSENT

Date Started: Not reported Date Completed: 03/21/2003

Priority Level: Multi-Site-Subsequent Site

Action: ADMINISTRATIVE ORDER ON CONSENT

Date Started: Not reported
Date Completed: 03/21/2003

Priority Level: Multi-Site-Subsequent Site

Action: ADMINISTRATIVE ORDER ON CONSENT

Date Started: Not reported
Date Completed: 03/21/2003

Priority Level: Multi-Site-Subsequent Site

Action: CONSENT AGREEMENT (ADMINISTRATIVE)

Date Started: Not reported
Date Completed: 09/10/2003
Priority Level: Not reported

Action: CLAIM IN BANKRUPTCY PROCEEDING

Date Started: 01/15/2002
Date Completed: 11/17/2003
Priority Level: Not reported

Action: ADMINISTRATIVE ORDER ON CONSENT

Date Started: Not reported
Date Completed: 01/21/2004
Priority Level: Not reported

Action: NEGOTIATION (GENERIC)

Date Started: 12/03/2003
Date Completed: 01/21/2004
Priority Level: Not reported

Action: REMOVAL
Date Started: 02/26/2001
Date Completed: 02/18/2004
Priority Level: Cleaned up

Action: CONSENT AGREEMENT (ADMINISTRATIVE)

Date Started: Not reported
Date Completed: 03/17/2004
Priority Level: Not reported

Action: POTENTIALLY RESPONSIBLE PARTY REMOVAL

Date Started: 06/13/2003

Direction Distance

**EDR ID Number** Elevation Site Database(s) **EPA ID Number** 

PCB INC - MISSOURI (Continued)

1000893544

Date Completed: 09/26/2005 Priority Level: Cleaned up

Action: ADMINISTRATIVE RECORDS

Date Started: 06/08/2000 Date Completed: 09/26/2005 Priority Level: Not reported

Action: COMMUNITY INVOLVEMENT

Date Started: 06/03/1986 09/26/2005 Date Completed: Priority Level: Not reported

Action: ADMINISTRATIVE ORDER ON CONSENT

Date Started: Not reported 12/13/2006 Date Completed: Priority Level: Not reported

**NEGOTIATION (GENERIC)** Action:

10/09/2006 Date Started: Date Completed: 12/13/2006 Priority Level: Not reported

**NEGOTIATION (GENERIC)** Action:

Date Started: 07/01/2005 Date Completed: 05/04/2007 Priority Level: Not reported

CONSENT AGREEMENT (ADMINISTRATIVE) Action:

Date Started: Not reported Date Completed: 05/04/2007 Priority Level: Not reported

D33 WYANDOTTE INVESTORS MO VCP S107470836 **ESE 2120 WYANDOTTE** N/A

KANSAS CITY, MO 64108 1/4-1/2

0.413 mi.

Site 2 of 2 in cluster D 2179 ft.

Relative: Lower

MO VCP:

Facility Status: Cert. of Completion Issued Activity Use: Not reported

Actual: Rob Murphy Manager: 782 ft. Cert. of completion issued: 11/15/2005

Application Received: 10/26/2005 State Funded: Not reported Federal Funded: Not reported

Acreage: 3

Northing: 4327699.405 Easting: 362810.999 Operable Unit: Wyandotte Investors

Site Description: Not reported Contaminant: Fuel-Heating Oil

Direction Distance

Elevation Site Database(s) EPA ID Number

34 VIACOM OUTDOOR RCRA-SQG 1000210991
South 2459 SUMMIT ST FINDS MOD049574148

1/4-1/2 KANSAS CITY, MO 64108 MO LUST

0.438 mi. 2313 ft.

Actual:

760 ft.

Relative: RCRA-SQG:

**Lower** Date form received by agency: 12/24/2003

Facility name: VIACOM OUTDOOR Facility address: 2459 SUMMIT ST

KANSAS CITY, MO 64108

EPA ID: MOD049574148
Mailing address: SUMMIT ST

KANSAS CITY, MO 64108

Contact: MIKE BROWN
Contact address: 2459 SUMMIT ST

KANSAS CITY, MO 64108

Contact country: US

Contact telephone: (816) 421-5720
Contact email: Not reported

EPA Region: 07 Land type: Private

Classification: Small Small Quantity Generator

Description: Handler: generates more than 100 and less than 1000 kg of hazardous

waste during any calendar month and accumulates less than 6000 kg of hazardous waste at any time; or generates 100 kg or less of hazardous waste during any calendar month, and accumulates more than 1000 kg of

hazardous waste at any time

Owner/Operator Summary:

Owner/operator name: VIACOM OUTDOOR

Owner/operator address: SUMMIT ST

KANSAS CITY, MO 64108

Owner/operator country: US

Owner/operator telephone: (816) 421-5720

Legal status: Private
Owner/Operator Type: Owner
Owner/Op start date: 12/24/2003
Owner/Op end date: Not reported

Owner/operator name: OUTDOOR SYSTEMS INC
Owner/operator address: 2502 N BLACK CANYON HWY

PHOENIX, AZ 85009

Owner/operator country: Not reported Owner/operator telephone: (602) 246-9569

Legal status: Private
Owner/Operator Type: Owner
Owner/Op start date: 01/01/0001
Owner/Op end date: Not reported

Owner/operator name: VIACOM OUTDOOR

Owner/operator address: SUMMIT ST

KANSAS CITY, MO 64108

Owner/operator country: US

Owner/operator telephone: (816) 421-5720

Legal status: Private

Owner/Operator Type: Operator
Owner/Op start date: 12/24/2003
Owner/Op end date: Not reported

**EDR ID Number** 

Direction Distance

Elevation Site Database(s) EPA ID Number

#### **VIACOM OUTDOOR (Continued)**

1000210991

**EDR ID Number** 

Handler Activities Summary:

U.S. importer of hazardous waste: Unknown Mixed waste (haz. and radioactive): Unknown Recycler of hazardous waste: No Transporter of hazardous waste: No Treater, storer or disposer of HW: No Underground injection activity: No On-site burner exemption: Unknown Furnace exemption: Unknown Used oil fuel burner: No Used oil processor: No User oil refiner: Nο

Used oil fuel marketer to burner:

Used oil Specification marketer:

Used oil transfer facility:

No

Used oil transporter:

No

Off-site waste receiver: Commercial status unknown

Historical Generators:

Date form received by agency: 04/10/1998

Facility name: VIACOM OUTDOOR
Site name: OUTDOOR SYSTEMS INC

Classification: Conditionally Exempt Small Quantity Generator

Hazardous Waste Summary:

Waste code: D001

Waste name: IGNITABLE HAZARDOUS WASTES ARE THOSE WASTES WHICH HAVE A FLASHPOINT OF

LESS THAN 140 DEGREES FAHRENHEIT AS DETERMINED BY A PENSKY-MARTENS CLOSED CUP FLASH POINT TESTER. ANOTHER METHOD OF DETERMINING THE FLASH POINT OF A WASTE IS TO REVIEW THE MATERIAL SAFETY DATA SHEET, WHICH CAN BE OBTAINED FROM THE MANUFACTURER OR DISTRIBUTOR OF THE MATERIAL. LACQUER THINNER IS AN EXAMPLE OF A COMMONLY USED SOLVENT

WHICH WOULD BE CONSIDERED AS IGNITABLE HAZARDOUS WASTE.

Waste code: D008 Waste name: LEAD

Facility Has Received Notices of Violations:

Regulation violated: Not reported
Area of violation: LDR - General
Date violation determined: 09/05/1990
Date achieved compliance: 11/07/1990
Violation lead agency: State

Enforcement action: WRITTEN INFORMAL

Enforcement action date: 09/05/1990
Enf. disposition status: Not reported
Enf. disp. status date: Not reported
Enforcement lead agency: State
Proposed penalty amount: Not reported

Proposed penalty amount: Not reported Not reported Paid penalty amount: Not reported Not reported Not reported

Regulation violated: Not reported

Area of violation: Generators - Pre-transport

Date violation determined: 09/05/1990

Direction Distance Elevation

stance EDR ID Number evation Site Database(s) EPA ID Number

## **VIACOM OUTDOOR (Continued)**

1000210991

Date achieved compliance: 11/07/1990 Violation lead agency: State

Enforcement action: WRITTEN INFORMAL

Enforcement action date: 09/05/1990
Enf. disposition status: Not reported
Enf. disp. status date: Not reported
Enforcement lead agency: State
Proposed penalty amount: Not reported
Paid penalty amount: Not reported

Regulation violated: Not reported

Area of violation: Generators - Manifest

Date violation determined: 09/05/1990
Date achieved compliance: 11/07/1990
Violation lead agency: State

Enforcement action: WRITTEN INFORMAL

Enforcement action date: 09/05/1990
Enf. disposition status: Not reported
Enf. disp. status date: Not reported
Enforcement lead agency: State

Proposed penalty amount: Not reported Final penalty amount: Not reported Paid penalty amount: Not reported

Regulation violated: Not reported

Area of violation: Generators - General

Date violation determined: 09/05/1990
Date achieved compliance: 11/07/1990
Violation lead agency: State

Enforcement action: WRITTEN INFORMAL

Enforcement action date: 09/05/1990
Enf. disposition status: Not reported
Enf. disp. status date: Not reported
Enforcement lead agency: State
Proposed penalty amount: Not reported
Final penalty amount: Not reported
Paid penalty amount: Not reported

**Evaluation Action Summary:** 

Evaluation date: 09/05/1990

Evaluation: COMPLIANCE EVALUATION INSPECTION ON-SITE

Area of violation: Generators - Manifest

Date achieved compliance: 11/07/1990 Evaluation lead agency: State

Evaluation date: 09/05/1990

Evaluation: COMPLIANCE EVALUATION INSPECTION ON-SITE

Area of violation: Generators - General

Date achieved compliance: 11/07/1990 Evaluation lead agency: State

Evaluation date: 09/05/1990

Evaluation: COMPLIANCE EVALUATION INSPECTION ON-SITE

Area of violation: LDR - General Date achieved compliance: 11/07/1990 Evaluation lead agency: State

Direction Distance

Elevation Site Database(s) EPA ID Number

#### **VIACOM OUTDOOR (Continued)**

1000210991

**EDR ID Number** 

Evaluation date: 09/05/1990

Evaluation: COMPLIANCE EVALUATION INSPECTION ON-SITE

Area of violation: Generators - Pre-transport

Date achieved compliance: 11/07/1990 Evaluation lead agency: State

FINDS:

Other Pertinent Environmental Activity Identified at Site

The MO-DNR (Missouri Department of Natural Resources) program involves a Resource Assessment and Monitoring Program, biological criteria development, monitoring of targeted sites to determine compliance with the designated use of aquatic life protection in the standards, monitoring for 303(3) purposes, and the development of a stream classification framework

RCRAInfo is a national information system that supports the Resource Conservation and Recovery Act (RCRA) program through the tracking of events and activities related to facilities that generate, transport, and treat, store, or dispose of hazardous waste. RCRAInfo allows RCRA program staff to track the notification, permit, compliance, and corrective action activities required under RCRA.

LUST:

Facility ID: ST0003058

Region: KC

 Spill Number:
 10213-NB-1223

 Release Date:
 10/21/1993

Release Type: UNDERGROUND STORAGE TANK

Source:

Media Affected: GROUND WATER

Date Cleanup Started: 4/23/1999
Date Cleanup Finished: 1/17/2006
Active: No

Date Of NFA Letter From DNR: 1/30/2006
Date Record Meets Archive Criteria: 9/5/2007
Remediation ID: R004297
Funding Agency: 1

Rank: 29
Emergeny Response Date: Not reported
Emergency Cleanup Start: Not reported
Referred To DGLS for Investigation: Not reported

Contractor Performing Clean Up: RUUSELL ENVIRONMENTAL

Remediation Techniques: Site Characterization, Corrective Action, Tank Closure, Land Fill,

Monitoring, Excavation

RBCA NFA: -1
Project Manager: L

Next Correspondence/Update With Fac: Not reported 6/30/1995
Date Record Edited: 3/13/2006
Person Adding Or Editing Record: CHIBNALL, T

Facility Sent To State Archive: No

Date Remediation Unit Closed The File: Not reported

Site Affectd By Funding Level From PSTIF: No Lust 2a Flag: -1

Lust 2a Flag Date: 9/30/2003

MAP FINDINGS Map ID Direction

Distance Elevation

**EPA ID Number** Site Database(s)

#### **VIACOM OUTDOOR (Continued)**

1000210991

**EDR ID Number** 

Lust 2b Flag:

9/30/2008 Lust 2b Flag Date: Lust 3a Flag: -1

Lust 3a Flag Date: 3/31/2006

Lust 3b Flag: -1

Lust 3b Flag Date: 9/30/2008

Lust 4 Flag: 0

Lust 4 Flag Date: Not reported Lat/Long (dms): 39 5 0 / 94 35 3

Comments:

2/16/95 SJ REQUESTED CORRECTIVE ACTION. 2/20/98 MJK Pump and treat system not approved. 5/6/98 MJK Sampling of wells and three additional borings approved.

12/21/98 rdh rev'd Add. Soil and GW sampling report, requested add'l. OE north of tank pitbefore SVE and air sparging 4/23/99 rdh approved workplan for OE of 200 addt'l yds. 10/1/99 rdh rev'd OE report, most contam. soil removed, gw remains, requested CAP for gw mon. before SV/AS implementation, 1/27/00 rdh tel. conf. w/ J. Fletcher, wp coming. 7/10/00 Doug Rock (Tetra-tech) called, sending in wp. 8/8/00 rdh rec'd wp for gwm plan. approved 02/05/01 blb Rev'd gwm draft report. Called Tetra Tech and advised to send final report and ORC workplan. ORC was proposed by phone by Andrew Mazzeo. 04/17/2001 blb Rev'd GWMR. Levels are decreasing. MW-1 and MW-3 exceed guidelines. Requested semiannual GWM workplan can discontinue OA-2. 08/14/2001 blb Rev'd GWM workplan. Proposed semiannual testing of all wells for two years OA-1 only. Approved as submitted 2/14/02 MAS: Rev'd last GWMR and requested CAP for installation of replacement well MW-5 (destroyed) and ORC use w/in 30 days. 5/10/02 MAS: Approved CAP for replacement of MW5 and ORC injection. Requested addendumto address remining soil contamination in the vicinity of TS-1. 9/21/02 kk rev addendum to CAP dated July 19, 2002. Approved plan. 2/23/03 BAS - reviewed corrective action final report dated December 9, 2003. Report documented installation of MW-8 (which was replacement well for MW-5) and ORC injection. MW-8 was a 2 inch well drilled to a total depth of 20 feet BGS, water was encountered at 11 feet. All petroleum constituents in GW from MW-8 ND except X which was 6.38 ppb, well below cleanup levels. All soil samples from MW-8 were ND. ORC was injected October 23 to October 25, 2002. A total of 60 borings were used with 1, 200 # of ORC injected (20#/boring). Treatement area is expected to be between 6 and 16 feet bgs. Wrote responseletter looking forward to 1st GW monitoring report which is scheduled for Jan 2003. With the 1st GWM report expect a soil sample from the area TS-1 to determine ORC treatment effectiveness in soil. 03/04/03: TC telephone call with Andy Mazzeo of TetraTech. They would like to hold off soil sampling at TS1 until 4th qtr 2003 to allow ORC to have some effect. Agreed to the delay. 6/2/03: TC rvw gw mon rpt; ORC injection in November 02 - 1200 lbs in 55 probes; MW1 and MW3 continue to exceed for Benzene, benzene increased in both since ORC; ORC not yet having measurable effect. 6/3/03: TC rvw 2nd qtrly gw mon rpt (since ORC injection) - benzene increased in MW1 and MW3 for second straight quarter; ORC not yet having positive effect. Two approved gw mon events remain. 3/3/04 FJH rec'd call from Andy Mazzeo (sp?), Tetratech, Inc. He inquired as to status of Dec 03 GWM report. I confirmed receipt & acknowledged it has not been reviewed. I directed him to obtain MRBCA from web &conduct Tier I risk assessment; that may provide options for reaching closure at this site sooner than under the old guidance. 3/19/04 MAS: Rev'd two GWMR and all is good with the exception of Benzene in MW-1 which fluctuates to just above clenaup levels. Soil contamination remains above cleanup standards. Indicasted that if they wanted closure without removing soil then a Risk assessment must be performed. 6-14-05 ET Rec'd Tier 1 rpt dated 5/2/05. Levels below old Tier 1 std. HighBenzene in soil near TS-1 during October 2004 probing. TS-1 is near the west border of the site, away from bldg. These cont exist at 13 to 15 bgs and below general gw levels. Need RG seal and sent checklist for

Direction Distance

**EDR ID Number** Elevation Site Database(s) **EPA ID Number** 

**VIACOM OUTDOOR (Continued)** 

1000210991

non-residential use. 1/17/06:HM:Revd T-1 re-submittal of 10/5/05. Issued

NFRA. NFRA issued 1/30/06

35 **CARTER-WATERS (JEFFREY B. HANES)** MO LUST \$105382869 2425 JEFFERSON STREET (2440 W PENNWAY) South N/A

KANSAS CITY, MO 64108 1/4-1/2

0.457 mi. 2412 ft.

LUST: Relative: Facility ID: ST0009968 Lower Region: KC Actual:

Spill Number: Not reported 766 ft. Release Date: Not reported

Release Type: UNDERGROUND STORAGE TANK

Source: 2 Media Affected: SOIL Date Cleanup Started: 9/1/1999 Date Cleanup Finished: 1/29/2003 Active: Nο Date Of NFA Letter From DNR: 2/5/2003 Date Record Meets Archive Criteria: 9/5/2007 Remediation ID: R006616 Funding Agency: Rank: 59

Emergeny Response Date: Not reported **Emergency Cleanup Start:** Not reported

Referred To DGLS for Investigation:

WEST STAR ENVIRONMENTAL Contractor Performing Clean Up: Remediation Techniques: Excavation, Tank Closure

**RBCA NFA:** 0 Project Manager: Next Correspondence/Update With Fac: 8/7/2002 Date Added: 11/4/1999 Date Record Edited: 2/7/2003 Person Adding Or Editing Record: REPPER, S Facility Sent To State Archive: No Date Remediation Unit Closed The File: Not reported

Site Affectd By Funding Level From PSTIF: No Lust 2a Flag: Lust 2a Flag Date: 9/30/2003 Lust 2b Flag:

Lust 2b Flag Date:

9/30/2008 Lust 3a Flag: -1 Lust 3a Flag Date: 9/30/2003

Lust 3b Flag: Lust 3b Flag Date: 9/30/2008 Lust 4 Flag: n

Lust 4 Flag Date: Not reported Lat/Long (dms): 39 5 0.6 / 94 35 31.3

Comments: Excessive TEH and PAH contamination found in follow-up closure samples (tank

> removed in 1996). Requested plan for further action. 11/4/99 JS 5/5/01 kk rev file. Sent update letter for SC work plan reg in 11/9/1999 letter. 9/13/2001 blb Rev'd workplan for additional SC. Modified plan to request 5 borings to a depth of 25' in the vicinity of the former tank pit. Requested

that water samples be taken if encountered. Requested that sample taken in the backfill be tested for PAH since prior test exceeded cleanup guidelines of CALM document. 12-11-01 FJH Phone calls with Dave Pate, PSTIF & Dan Evans,

MAP FINDINGS Map ID

Direction Distance

**EDR ID Number** Elevation Site Database(s) **EPA ID Number** 

### **CARTER-WATERS (JEFFREY B. HANES) (Continued)**

S105382869

Kingston. Dave concerned about "smearing" creating a false positive in the groundwater sample. I stated properly installed/developed monitoring point should avoid that & insisted on GW sample. Dan shot 1 boring through center of tank pit to GW. Will take 1 water sample there, plus possibly one other point. 4 more to be shot around edge of pit (5x7 pit]. 2/20/02 MAS: Rev'dSC report. Requested WP for excavation of contaminated soil and GWMW installation. 5/7/02 MAS: Rev'd and approved WP for excavatin of 28 cuyds and installation of 1 MW. 10/4/02 FJH: Dan Evans called. OE just now been completed, having trouble getting a driller out to site. Approved alternative of geoprobe MW using 1.5" prepack to install MW. 1/29/03: TC rvw rpt, all cont soil removed, well installed and is clean; site closed - NOFA on 1/29/03

**CARTER-WATERS CORPORATION - WEST PENNWAY** E36 2440 WEST PENNWAY AVENUE SSE

MO VCP S108741203

N/A

MOD007148604

1/4-1/2 KANSAS CITY, MO 64018

0.466 mi.

Actual:

775 ft.

2459 ft. Site 1 of 2 in cluster E

MO VCP: Relative:

Facility Status: Active/Investigation Lower

Activity Use: Not reported Manager: Brian McCurren Cert. of completion issued: Not reported

Application Received: 08/24/2007 State Funded: Not reported Federal Funded: Not reported

Acreage: 3

Northing: 4327177.845 362267.556 Easting:

Operable Unit: Carter-Waters Corporation - West Pennway

Site Description: Not reported Contaminant: Metals, Solvents

**CARTER WATERS CORP, THE** E37 **CERC-NFRAP** 1002954875

SSE 2440 PENNWAY

KANSAS CITY, MO 64108 1/4-1/2

0.469 mi.

2474 ft. Site 2 of 2 in cluster E

CERC-NFRAP: Relative:

Site ID: 0700871 Lower

Federal Facility: Not a Federal Facility Actual: NPL Status: Not on the NPL 776 ft. Non NPL Status: **NFRAP** 

CERCLIS-NFRAP Site Contact Name(s):

Contact Name: JAMIE BERNARD DRAKEY

Contact Tel: (913) 551-7400

Contact Title: Site Assessment Manager (SAM)

Site Description: Not reported CERCLIS-NFRAP Assessment History: Action: DISCOVERY

Date Started: Not reported Date Completed: 08/01/1985

MAP FINDINGS Map ID

Direction Distance

**EDR ID Number** Elevation Site Database(s) **EPA ID Number** 

### **CARTER WATERS CORP, THE (Continued)**

1002954875

Priority Level: Not reported

ARCHIVE SITE Action: Date Started: Not reported Date Completed: 10/27/1986 Priority Level: Not reported

PRELIMINARY ASSESSMENT Action:

Date Started: 10/27/1986 Date Completed: 10/27/1986

Priority Level: NFRAP (No Futher Remedial Action Planned

**BALTIMORE BUILDING** MO LUST S104396067 38 N/A

ST5800748

**East** 1911 BALTIMORE 1/4-1/2 KANSAS CITY, MO 64108

0.472 mi. 2492 ft.

LUST: Relative: Facility ID: Lower

Region: KC Actual: Spill Number: Not reported 796 ft. Release Date: 10/11/1994

UNDERGROUND STORAGE TANK Release Type:

Source: Not reported Media Affected: Not reported Date Cleanup Started: 10/11/1994 Date Cleanup Finished: 5/5/1995 Active: No Date Of NFA Letter From DNR: Not reported

Date Record Meets Archive Criteria: Not reported R005116 Remediation ID: Funding Agency: Rank: Not reported Emergeny Response Date: Not reported

**Emergency Cleanup Start:** Not reported Referred To DGLS for Investigation: Not reported Contractor Performing Clean Up: Not reported Remediation Techniques: Excavation

**RBCA NFA:** Project Manager:

Next Correspondence/Update With Fac: Not reported Date Added: 6/30/1995 Date Record Edited: Not reported Person Adding Or Editing Record: Not reported Facility Sent To State Archive: Yes

Date Remediation Unit Closed The File: Not reported

Site Affectd By Funding Level From PSTIF: No Lust 2a Flag: Lust 2a Flag Date: 9/30/2003 Lust 2b Flag: Lust 2b Flag Date: 9/30/2008

Lust 3a Flag: -1 Lust 3a Flag Date: 9/30/2003

Lust 3b Flag:

9/30/2008 Lust 3b Flag Date: Lust 4 Flag:

Lust 4 Flag Date: Not reported Map ID MAP FINDINGS

Direction Distance

Elevation Site Database(s) EPA ID Number

BALTIMORE BUILDING (Continued) S104396067

Lat/Long (dms): Not reported Comments: 06-13-95 - MTM - SITE CLOSED.

39 FORMER RAIL STATION AREA MO LUST S106513811 ESE 100 W 22ND STREET N/A

1/4-1/2 KANSAS CITY, MO 64108

0.482 mi. 2543 ft.

Relative: LUST:

Lower Facility ID: ST5800817
Region: KC

Actual: Spill Number: Not reported 779 ft. Release Date: 1/1/1974 Release Type: UNKNOWN

Source: 6

Media Affected: SOIL, OFF SITE
Date Cleanup Started: 12/8/1995
Date Cleanup Finished: 12/22/1995
Active: No

Date Of NFA Letter From DNR:Not reportedDate Record Meets Archive Criteria:Not reportedRemediation ID:R005505Funding Agency:1

Rank: Not reported
Emergeny Response Date: Not reported
Emergency Cleanup Start: Not reported

Referred To DGLS for Investigation: 3

Contractor Performing Clean Up: UNDERGROUND ENVIRONMENTAL SERVICES

Remediation Techniques: Excavation RBCA NFA: 0

Project Manager: L
Next Correspondence/Update With Fac: No.

Next Correspondence/Update With Fac:
Date Added:
Date Record Edited:
Person Adding Or Editing Record:
Facility Sent To State Archive:
Date Remediation Unit Closed The File:
Not reported
Not reported

Site Affectd By Funding Level From PSTIF: No
Lust 2a Flag: -1
Lust 2a Flag Date: 9/30/2003

Lust 2b Flag: -1

Lust 2b Flag Date: 9/30/2008

Lust 3a Flag: -1 Lust 3a Flag Date: 9/30/2003

Lust 3b Flag: -1 Lust 3b Flag Date: 9/30/2008

Lust 4 Flag: 0

Lust 4 Flag Date: Not reported Lat/Long (dms): Not reported

Comments: 01-08-96/MJK SITE CLOSED 02-06-97/KP FILE DELETED FROM DATABASE. RE-ENTERING

INFO PER RON DRAPER

**EDR ID Number** 

Map ID Direction MAP FINDINGS EDR ID Number Distance Elevation Site **EPA ID Number** Database(s)

40 **KANSAS CITY FMGP #5** SW

**SOUTHWEST STATION (SOUTH OF 25TH ST)** 

KANSAS CITY, MO 64108 1/2-1

0.741 mi. 3915 ft.

Relative: Lower

Actual: 757 ft.

**Manufactured Gas Plants** 1008407815 N/A

### ORPHAN SUMMARY

| City           | EDR ID     | Site Name  | Site Address   | Zip   | Database(s)                |
|----------------|------------|--|--|-------|----------------------------|
| JACKSON COUNTY | S106614830 | COURTNEY RIDGE LANDFILL                                      | TWO MILES NE OF SUGAR CREEK, E OF HWY 291 / S OF             |       | MO SWF/LF, MO HIST LF      |
| JACKSON COUNTY | S106614811 | RUMBLE SLF NO. 2 PHASE IV EXPANSION                          | TWO MILES NE OF SUGAR CREEK OFF COURTNEY RD.                 |       | MO SWF/LF, MO HIST LF      |
| KANSAS CITY    | S107136108 | AMOCO PIPELINE OUTERBELT JUNCTION                            | HIGHWAY 150 / RAYTOWN ROAD                                   |       | MO VCP                     |
| KANSAS CITY    | S106976712 | HOPKINS ROBT. L, CLEANER, MITCHELL'S<br>CLEANERS, HAR        | 1705,1711.5 E. 18TH ST.                                      |       | MO DRYCLEANERS             |
| KANSAS CITY    | S106976921 | POWELL CLEANERS  | 1210-1710 E. 18TH ST./TRACY/E. 17TH ST.                      |       | MO DRYCLEANERS             |
| KANSAS CITY    | 1009828904 | 47 USTFIELDS FEASIBILITY STUDY PROPERTIES                    | 18TH-47TH PROSPECT STREET                                    |       | US BROWNFIELDS             |
| KANSAS CITY    | S107136119 | MISSOURI GAS ENERGY NATURAL GAS STORAGE<br>FACILITY          | 20TH AND INDIANA   |       | MO VCP                     |
| KANSAS CITY    | S107136167 | 21ST AND VINE  | 21ST AND VINE STREETS  |       | MO VCP                     |
| KANSAS CITY    | S101713876 | PBI - GORDON CORPORATION                                     | 300 S 3RD STREET   | 66118 | KS SHWS                    |
| KANSAS CITY    | U003981089 | BAMBOO HUT   | 10111 E 40 HWY   |       | MO UST                     |
| KANSAS CITY    | U003981090 | CAMPER'S CORNER  | 10005 E 40 HWY   |       | MO UST                     |
| KANSAS CITY    | S105122117 | QUALITY HILL TOWERS  | 817, 905, AND 929 JEFFERSON                                  |       | MO VCP                     |
| KANSAS CITY    | S107136120 | NORTHTOWN DEVELOPMENT CO LEO EISENBERG SITE                  | I-29/35 AND 16TH AVENUE                                      |       | MO VCP, MO AUL             |
| KANSAS CITY    | 8712752    | NORTH BLDG. OF TWIN OAKS COMPLEX                             | NORTH BLDG. OF TWIN OAKS COMPLEX                             |       | ERNS                       |
| KANSAS CITY    | 1009310938 | PARCEL PIN 46504   | NW CORNER OF POTTER AND EAST 17TH STREET                     |       | US BROWNFIELDS             |
| KANSAS CITY    | S106976410 | CROSS TOWN CLEANERS, H & A CLEANERS & MERCHANDISE            | 2605, 2617-2621 E. 18TH ST.                                  |       | MO DRYCLEANERS             |
| KANSAS CITY    | S106976681 | GOLDEN GEO CLEANER, GOLDEN CLEANERS,<br>BROOKERS CLEA        | 1602-1606, 1626 E. 18TH ST.                                  |       | MO DRYCLEANERS             |
| KANSAS CITY    | S106977108 | WAYNE BOB UNIFORM COMPANY, PARIS CLEANERS COIN OP            | 2616.5, 2714-2718 E. 18TH ST.                                |       | MO DRYCLEANERS             |
| KANSAS CITY    | S106976512 | FERN LAUNDRY AND DRY CLEANERS, GOLDEN<br>CLEANERS, MI        | 1603-1606, 1705 EAST 17TH STREET                             |       | MO DRYCLEANERS             |
| KANSAS CITY    | U003981088 | HALE TRAILER PARK  | 10009 E HWY 40   |       | MO UST                     |
| KANSAS CITY    | S106779990 | NATHANIEL, LTD TIRE DIVISION                                 | 1410 INTERCITY TRAFFICWAY                                    | 64105 | KS SWF/LF                  |
| KANSAS CITY    | S106779992 | ABC TIRE LLC   | 1410 INTERCITY TRAFFICWAY                                    | 64105 | KS SWF/LF                  |
| KANSAS CITY    | S106779993 | DOUBLE O. MARKETING  | 1400 INTERCITY TRAFFICWAY                                    | 64105 | KS SWF/LF                  |
| KANSAS CITY    | U003165225 | CARTER-WATERS (JEFFREY B. HANES)                             | 2425 JEFFERSON STREET (2440 W PENNWAY)                       | 64108 | MO UST                     |
| KANSAS CITY    | S104395958 |  | KANSAS CITY  |       | MO LUST, MO SPILLS, MO CDL |
| KANSAS CITY    | 1007109236 | LARRISON CONSTRUCTION  | 2010 W PENNWAY   | 64108 | RCRA-NonGen                |
| KANSAS CITY    | 1008403759 | KEN DAVIS REALTY   | 2017 W PENNWAY   | 64108 | RCRA-NonGen                |
| KANSAS CITY    | S101713885 | TOBIN, J A   | 1134 12TH STREET   | 66103 | KS SHWS, KS VCP            |
| KANSAS CITY    | S106977076 | UNIPRESS CO INC, COLUMBIA LAUNDRY, FULTON HAND LAU           | 1313-1319/1114 TRUMAN ROAD/EAST 17TH STREET                  |       | MO DRYCLEANERS             |
| KANSAS CITY    | 98729      | TUBE THAT ALLOWS SEWAGE & H2O AT THE COMPLEX TO COLLECT IN A | TUBE THAT ALLOWS SEWAGE & H2O AT THE COMPLEX TO COLLECT IN A |       | ERNS                       |

To maintain currency of the following federal and state databases, EDR contacts the appropriate governmental agency on a monthly or quarterly basis, as required.

**Number of Days to Update:** Provides confirmation that EDR is reporting records that have been updated within 90 days from the date the government agency made the information available to the public.

### **FEDERAL RECORDS**

NPL: National Priority List

National Priorities List (Superfund). The NPL is a subset of CERCLIS and identifies over 1,200 sites for priority cleanup under the Superfund Program. NPL sites may encompass relatively large areas. As such, EDR provides polygon coverage for over 1,000 NPL site boundaries produced by EPA's Environmental Photographic Interpretation Center (EPIC) and regional EPA offices.

Date of Government Version: 04/30/2008 Source: EPA
Date Data Arrived at EDR: 05/06/2008 Telephone: N/A

Number of Days to Update: 34 Next Scheduled EDR Contact: 10/27/2008
Data Release Frequency: Quarterly

**NPL Site Boundaries** 

Sources:

EPA's Environmental Photographic Interpretation Center (EPIC)

Telephone: 202-564-7333

EPA Region 1 EPA Region 6

Telephone 617-918-1143 Telephone: 214-655-6659

EPA Region 3 EPA Region 7

Telephone 215-814-5418 Telephone: 913-551-7247

EPA Region 4 EPA Region 8

Telephone 404-562-8033 Telephone: 303-312-6774

EPA Region 5 EPA Region 9

Telephone 312-886-6686 Telephone: 415-947-4246

EPA Region 10

Telephone 206-553-8665

Proposed NPL: Proposed National Priority List Sites

A site that has been proposed for listing on the National Priorities List through the issuance of a proposed rule in the Federal Register. EPA then accepts public comments on the site, responds to the comments, and places on the NPL those sites that continue to meet the requirements for listing.

Date of Government Version: 04/30/2008 Source: EPA
Date Data Arrived at EDR: 05/06/2008 Telephone: N/A

Number of Days to Update: 34 Next Scheduled EDR Contact: 10/27/2008
Data Release Frequency: Quarterly

**DELISTED NPL: National Priority List Deletions** 

The National Oil and Hazardous Substances Pollution Contingency Plan (NCP) establishes the criteria that the EPA uses to delete sites from the NPL. In accordance with 40 CFR 300.425.(e), sites may be deleted from the NPL where no further response is appropriate.

Date of Government Version: 04/30/2008 Source: EPA
Date Data Arrived at EDR: 05/06/2008 Telephone: N/A

Number of Days to Update: 34 Next Scheduled EDR Contact: 10/27/2008
Data Release Frequency: Quarterly

#### NPL LIENS: Federal Superfund Liens

Federal Superfund Liens. Under the authority granted the USEPA by CERCLA of 1980, the USEPA has the authority to file liens against real property in order to recover remedial action expenditures or when the property owner received notification of potential liability. USEPA compiles a listing of filed notices of Superfund Liens.

Date of Government Version: 10/15/1991 Date Data Arrived at EDR: 02/02/1994 Date Made Active in Reports: 03/30/1994

Number of Days to Update: 56

Source: EPA

Telephone: 202-564-4267 Last EDR Contact: 08/18/2008

Next Scheduled EDR Contact: 11/17/2008 Data Release Frequency: No Update Planned

#### CERCLIS: Comprehensive Environmental Response, Compensation, and Liability Information System

CERCLIS contains data on potentially hazardous waste sites that have been reported to the USEPA by states, municipalities, private companies and private persons, pursuant to Section 103 of the Comprehensive Environmental Response, Compensation, and Liability Act (CERCLA). CERCLIS contains sites which are either proposed to or on the National Priorities List (NPL) and sites which are in the screening and assessment phase for possible inclusion on the NPL.

Date of Government Version: 07/09/2008 Date Data Arrived at EDR: 07/22/2008 Date Made Active in Reports: 08/25/2008

Number of Days to Update: 34

Source: EPA

Telephone: 703-412-9810 Last EDR Contact: 07/22/2008

Next Scheduled EDR Contact: 09/15/2008 Data Release Frequency: Quarterly

#### CERCLIS-NFRAP: CERCLIS No Further Remedial Action Planned

Archived sites are sites that have been removed and archived from the inventory of CERCLIS sites. Archived status indicates that, to the best of EPA's knowledge, assessment at a site has been completed and that EPA has determined no further steps will be taken to list this site on the National Priorities List (NPL), unless information indicates this decision was not appropriate or other considerations require a recommendation for listing at a later time. This decision does not necessarily mean that there is no hazard associated with a given site; it only means that, based upon available information, the location is not judged to be a potential NPL site.

Date of Government Version: 12/03/2007 Date Data Arrived at EDR: 12/06/2007 Date Made Active in Reports: 02/20/2008

Number of Days to Update: 76

Source: EPA

Telephone: 703-412-9810 Last EDR Contact: 06/17/2008

Next Scheduled EDR Contact: 09/15/2008 Data Release Frequency: Quarterly

### LIENS 2: CERCLA Lien Information

A Federal CERCLA ('Superfund') lien can exist by operation of law at any site or property at which EPA has spent Superfund monies. These monies are spent to investigate and address releases and threatened releases of contamination. CERCLIS provides information as to the identity of these sites and properties.

Date of Government Version: 08/19/2008 Date Data Arrived at EDR: 08/29/2008 Date Made Active in Reports: 09/09/2008

Number of Days to Update: 11

Source: Environmental Protection Agency

Telephone: 202-564-6023 Last EDR Contact: 08/18/2008

Next Scheduled EDR Contact: 11/17/2008 Data Release Frequency: Varies

### CORRACTS: Corrective Action Report

CORRACTS identifies hazardous waste handlers with RCRA corrective action activity.

Date of Government Version: 06/25/2008 Date Data Arrived at EDR: 06/30/2008 Date Made Active in Reports: 08/25/2008

Number of Days to Update: 56

Source: EPA

Telephone: 800-424-9346 Last EDR Contact: 09/02/2008

Next Scheduled EDR Contact: 12/01/2008 Data Release Frequency: Quarterly

#### RCRA-TSDF: RCRA - Transporters, Storage and Disposal

RCRAInfo is EPA's comprehensive information system, providing access to data supporting the Resource Conservation and Recovery Act (RCRA) of 1976 and the Hazardous and Solid Waste Amendments (HSWA) of 1984. The database includes selective information on sites which generate, transport, store, treat and/or dispose of hazardous waste as defined by the Resource Conservation and Recovery Act (RCRA). Transporters are individuals or entities that move hazardous waste from the generator offsite to a facility that can recycle, treat, store, or dispose of the waste. TSDFs treat, store, or dispose of the waste.

Date of Government Version: 08/20/2008 Date Data Arrived at EDR: 08/21/2008 Date Made Active in Reports: 09/09/2008

Number of Days to Update: 19

Source: Environmental Protection Agency

Telephone: 913-551-7003 Last EDR Contact: 08/21/2008

Next Scheduled EDR Contact: 11/17/2008 Data Release Frequency: Quarterly

### RCRA-LQG: RCRA - Large Quantity Generators

RCRAInfo is EPA's comprehensive information system, providing access to data supporting the Resource Conservation and Recovery Act (RCRA) of 1976 and the Hazardous and Solid Waste Amendments (HSWA) of 1984. The database includes selective information on sites which generate, transport, store, treat and/or dispose of hazardous waste as defined by the Resource Conservation and Recovery Act (RCRA). Large quantity generators (LQGs) generate over 1,000 kilograms (kg) of hazardous waste, or over 1 kg of acutely hazardous waste per month.

Date of Government Version: 08/20/2008 Date Data Arrived at EDR: 08/21/2008 Date Made Active in Reports: 09/09/2008

Number of Days to Update: 19

Source: Environmental Protection Agency

Telephone: 913-551-7003 Last EDR Contact: 08/21/2008

Next Scheduled EDR Contact: 11/17/2008 Data Release Frequency: Quarterly

### RCRA-SQG: RCRA - Small Quantity Generators

RCRAInfo is EPA's comprehensive information system, providing access to data supporting the Resource Conservation and Recovery Act (RCRA) of 1976 and the Hazardous and Solid Waste Amendments (HSWA) of 1984. The database includes selective information on sites which generate, transport, store, treat and/or dispose of hazardous waste as defined by the Resource Conservation and Recovery Act (RCRA). Small quantity generators (SQGs) generate between 100 kg and 1,000 kg of hazardous waste per month.

Date of Government Version: 08/20/2008 Date Data Arrived at EDR: 08/21/2008 Date Made Active in Reports: 09/09/2008

Number of Days to Update: 19

Source: Environmental Protection Agency Telephone: 913-551-7003

Last EDR Contact: 08/21/2008

Next Scheduled EDR Contact: 11/17/2008 Data Release Frequency: Quarterly

### RCRA-CESQG: RCRA - Conditionally Exempt Small Quantity Generators

RCRAInfo is EPA's comprehensive information system, providing access to data supporting the Resource Conservation and Recovery Act (RCRA) of 1976 and the Hazardous and Solid Waste Amendments (HSWA) of 1984. The database includes selective information on sites which generate, transport, store, treat and/or dispose of hazardous waste as defined by the Resource Conservation and Recovery Act (RCRA). Conditionally exempt small quantity generators (CESQGs) generate less than 100 kg of hazardous waste, or less than 1 kg of acutely hazardous waste per month.

Date of Government Version: 08/20/2008 Date Data Arrived at EDR: 08/21/2008 Date Made Active in Reports: 09/09/2008

Number of Days to Update: 19

Source: Environmental Protection Agency

Telephone: 913-551-7003 Last EDR Contact: 08/21/2008

Next Scheduled EDR Contact: 11/17/2008
Data Release Frequency: Varies

### RCRA-NonGen: RCRA - Non Generators

RCRAInfo is EPA's comprehensive information system, providing access to data supporting the Resource Conservation and Recovery Act (RCRA) of 1976 and the Hazardous and Solid Waste Amendments (HSWA) of 1984. The database includes selective information on sites which generate, transport, store, treat and/or dispose of hazardous waste as defined by the Resource Conservation and Recovery Act (RCRA). Non-Generators do not presently generate hazardous waste.

Date of Government Version: 08/20/2008 Date Data Arrived at EDR: 08/21/2008 Date Made Active in Reports: 09/09/2008

Number of Days to Update: 19

Source: Environmental Protection Agency Telephone: 913-551-7003

Last EDR Contact: 08/21/2008

Next Scheduled EDR Contact: 11/17/2008

Data Release Frequency: Varies

### US ENG CONTROLS: Engineering Controls Sites List

A listing of sites with engineering controls in place. Engineering controls include various forms of caps, building foundations, liners, and treatment methods to create pathway elimination for regulated substances to enter environmental media or effect human health.

Date of Government Version: 07/23/2008 Date Data Arrived at EDR: 07/29/2008 Date Made Active in Reports: 08/25/2008

Number of Days to Update: 27

Source: Environmental Protection Agency

Telephone: 703-603-0695 Last EDR Contact: 06/30/2008

Next Scheduled EDR Contact: 09/29/2008 Data Release Frequency: Varies

#### US INST CONTROL: Sites with Institutional Controls

A listing of sites with institutional controls in place. Institutional controls include administrative measures, such as groundwater use restrictions, construction restrictions, property use restrictions, and post remediation care requirements intended to prevent exposure to contaminants remaining on site. Deed restrictions are generally required as part of the institutional controls.

Date of Government Version: 07/23/2008 Date Data Arrived at EDR: 07/29/2008 Date Made Active in Reports: 08/25/2008

Number of Days to Update: 27

Source: Environmental Protection Agency

Telephone: 703-603-0695 Last EDR Contact: 06/30/2008

Next Scheduled EDR Contact: 09/29/2008 Data Release Frequency: Varies

### ERNS: Emergency Response Notification System

Emergency Response Notification System. ERNS records and stores information on reported releases of oil and hazardous substances.

Date of Government Version: 12/31/2007 Date Data Arrived at EDR: 01/23/2008 Date Made Active in Reports: 03/17/2008

Number of Days to Update: 54

Source: National Response Center, United States Coast Guard

Telephone: 202-267-2180 Last EDR Contact: 07/25/2008

Next Scheduled EDR Contact: 10/20/2008 Data Release Frequency: Annually

#### HMIRS: Hazardous Materials Information Reporting System

Hazardous Materials Incident Report System. HMIRS contains hazardous material spill incidents reported to DOT.

Date of Government Version: 04/30/2008 Date Data Arrived at EDR: 07/15/2008 Date Made Active in Reports: 08/25/2008

Number of Days to Update: 41

Source: U.S. Department of Transportation

Telephone: 202-366-4555 Last EDR Contact: 07/15/2008

Next Scheduled EDR Contact: 10/13/2008 Data Release Frequency: Annually

### DOT OPS: Incident and Accident Data

Department of Transporation, Office of Pipeline Safety Incident and Accident data.

Date of Government Version: 05/14/2008 Date Data Arrived at EDR: 05/28/2008 Date Made Active in Reports: 08/08/2008

Number of Days to Update: 72

Source: Department of Transporation, Office of Pipeline Safety

Telephone: 202-366-4595 Last EDR Contact: 08/29/2008

Next Scheduled EDR Contact: 11/24/2008 Data Release Frequency: Varies

#### CDL: Clandestine Drug Labs

A listing of clandestine drug lab locations. The U.S. Department of Justice ("the Department") provides this web site as a public service. It contains addresses of some locations where law enforcement agencies reported they found chemicals or other items that indicated the presence of either clandestine drug laboratories or dumpsites. In most cases, the source of the entries is not the Department, and the Department has not verified the entry and does not guarantee its accuracy. Members of the public must verify the accuracy of all entries by, for example, contacting local law enforcement and local health departments.

Date of Government Version: 09/01/2007 Date Data Arrived at EDR: 12/03/2007 Date Made Active in Reports: 12/28/2007

Number of Days to Update: 25

Source: Drug Enforcement Administration

Telephone: 202-307-1000 Last EDR Contact: 06/27/2008

Next Scheduled EDR Contact: 09/22/2008 Data Release Frequency: Quarterly

### US BROWNFIELDS: A Listing of Brownfields Sites

Included in the listing are brownfields properties addresses by Cooperative Agreement Recipients and brownfields properties addressed by Targeted Brownfields Assessments. Targeted Brownfields Assessments-EPA's Targeted Brownfields Assessments (TBA) program is designed to help states, tribes, and municipalities--especially those without EPA Brownfields Assessment Demonstration Pilots--minimize the uncertainties of contamination often associated with brownfields. Under the TBA program, EPA provides funding and/or technical assistance for environmental assessments at brownfields sites throughout the country. Targeted Brownfields Assessments supplement and work with other efforts under EPA's Brownfields Initiative to promote cleanup and redevelopment of brownfields. Cooperative Agreement Recipients-States, political subdivisions, territories, and Indian tribes become Brownfields Cleanup Revolving Loan Fund (BCRLF) cooperative agreement recipients when they enter into BCRLF cooperative agreements with the U.S. EPA selects BCRLF cooperative agreement recipients based on a proposal and application process. BCRLF cooperative agreement recipients must use EPA funds provided through BCRLF cooperative agreement for specified brownfields-related cleanup activities.

Date of Government Version: 07/01/2008 Date Data Arrived at EDR: 08/25/2008 Date Made Active in Reports: 09/09/2008

Number of Days to Update: 15

Source: Environmental Protection Agency

Telephone: 202-566-2777 Last EDR Contact: 07/15/2008

Next Scheduled EDR Contact: 10/13/2008 Data Release Frequency: Semi-Annually

#### DOD: Department of Defense Sites

This data set consists of federally owned or administered lands, administered by the Department of Defense, that have any area equal to or greater than 640 acres of the United States, Puerto Rico, and the U.S. Virgin Islands.

Date of Government Version: 12/31/2005 Date Data Arrived at EDR: 11/10/2006 Date Made Active in Reports: 01/11/2007

Number of Days to Update: 62

Source: USGS Telephone: 703-692-8801 Last EDR Contact: 08/08/2008

Next Scheduled EDR Contact: 11/03/2008 Data Release Frequency: Semi-Annually

### FUDS: Formerly Used Defense Sites

The listing includes locations of Formerly Used Defense Sites properties where the US Army Corps of Engineers is actively working or will take necessary cleanup actions.

Date of Government Version: 12/31/2006 Date Data Arrived at EDR: 08/31/2007 Date Made Active in Reports: 10/11/2007

Number of Days to Update: 41

Source: U.S. Army Corps of Engineers Telephone: 202-528-4285

Last EDR Contact: 09/05/2008

Next Scheduled EDR Contact: 09/29/2008 Data Release Frequency: Varies

#### LUCIS: Land Use Control Information System

LUCIS contains records of land use control information pertaining to the former Navy Base Realignment and Closure properties.

Date of Government Version: 12/09/2005 Date Data Arrived at EDR: 12/11/2006 Date Made Active in Reports: 01/11/2007

Number of Days to Update: 31

Source: Department of the Navy Telephone: 843-820-7326 Last EDR Contact: 09/09/2008

Next Scheduled EDR Contact: 12/08/2008
Data Release Frequency: Varies

### CONSENT: Superfund (CERCLA) Consent Decrees

Major legal settlements that establish responsibility and standards for cleanup at NPL (Superfund) sites. Released periodically by United States District Courts after settlement by parties to litigation matters.

Date of Government Version: 04/25/2008 Date Data Arrived at EDR: 06/12/2008 Date Made Active in Reports: 08/25/2008

Number of Days to Update: 74

Source: Department of Justice, Consent Decree Library

Telephone: Varies

Last EDR Contact: 07/21/2008

Next Scheduled EDR Contact: 10/20/2008 Data Release Frequency: Varies

ROD: Records Of Decision

Record of Decision. ROD documents mandate a permanent remedy at an NPL (Superfund) site containing technical

and health information to aid in the cleanup.

Date of Government Version: 06/18/2008 Date Data Arrived at EDR: 07/11/2008 Date Made Active in Reports: 08/25/2008

Number of Days to Update: 45

Source: EPA

Telephone: 703-416-0223 Last EDR Contact: 06/30/2008

Next Scheduled EDR Contact: 09/29/2008 Data Release Frequency: Annually

UMTRA: Uranium Mill Tailings Sites

Uranium ore was mined by private companies for federal government use in national defense programs. When the mills shut down, large piles of the sand-like material (mill tailings) remain after uranium has been extracted from the ore. Levels of human exposure to radioactive materials from the piles are low; however, in some cases tailings were used as construction materials before the potential health hazards of the tailings were recognized.

Date of Government Version: 07/13/2007 Date Data Arrived at EDR: 12/03/2007 Date Made Active in Reports: 01/24/2008

Number of Days to Update: 52

Source: Department of Energy Telephone: 505-845-0011 Last EDR Contact: 06/16/2008

Next Scheduled EDR Contact: 09/15/2008 Data Release Frequency: Varies

ODI: Open Dump Inventory

An open dump is defined as a disposal facility that does not comply with one or more of the Part 257 or Part 258 Subtitle D Criteria.

Date of Government Version: 06/30/1985 Date Data Arrived at EDR: 08/09/2004 Date Made Active in Reports: 09/17/2004

Number of Days to Update: 39

Source: Environmental Protection Agency

Telephone: 800-424-9346 Last EDR Contact: 06/09/2004 Next Scheduled EDR Contact: N/A

Data Release Frequency: No Update Planned

DEBRIS REGION 9: Torres Martinez Reservation Illegal Dump Site Locations

A listing of illegal dump sites location on the Torres Martinez Indian Reservation located in eastern Riverside County and northern Imperial County, California.

Date of Government Version: 03/25/2008 Date Data Arrived at EDR: 04/17/2008 Date Made Active in Reports: 05/15/2008

Number of Days to Update: 28

Source: EPA, Region 9 Telephone: 415-972-3336 Last EDR Contact: 06/23/2008

Next Scheduled EDR Contact: 09/22/2008 Data Release Frequency: Varies

MINES: Mines Master Index File

Contains all mine identification numbers issued for mines active or opened since 1971. The data also includes violation information.

Date of Government Version: 05/28/2008 Date Data Arrived at EDR: 06/25/2008 Date Made Active in Reports: 08/25/2008

Number of Days to Update: 61

Source: Department of Labor, Mine Safety and Health Administration

Telephone: 303-231-5959 Last EDR Contact: 06/25/2008

Next Scheduled EDR Contact: 09/22/2008 Data Release Frequency: Semi-Annually

TRIS: Toxic Chemical Release Inventory System

Toxic Release Inventory System. TRIS identifies facilities which release toxic chemicals to the air, water and land in reportable quantities under SARA Title III Section 313.

Date of Government Version: 12/31/2006 Date Data Arrived at EDR: 02/29/2008 Date Made Active in Reports: 04/18/2008

Number of Days to Update: 49

Source: EPA

Telephone: 202-566-0250 Last EDR Contact: 06/16/2008

Next Scheduled EDR Contact: 09/15/2008 Data Release Frequency: Annually

TSCA: Toxic Substances Control Act

Toxic Substances Control Act. TSCA identifies manufacturers and importers of chemical substances included on the TSCA Chemical Substance Inventory list. It includes data on the production volume of these substances by plant site

Date of Government Version: 12/31/2002 Date Data Arrived at EDR: 04/14/2006 Date Made Active in Reports: 05/30/2006

Number of Days to Update: 46

Source: EPA

Telephone: 202-260-5521 Last EDR Contact: 08/11/2008

Next Scheduled EDR Contact: 10/13/2008 Data Release Frequency: Every 4 Years

FTTS: FIFRA/ TSCA Tracking System - FIFRA (Federal Insecticide, Fungicide, & Rodenticide Act)/TSCA (Toxic Substances Control Act)

FTTS tracks administrative cases and pesticide enforcement actions and compliance activities related to FIFRA, TSCA and EPCRA (Emergency Planning and Community Right-to-Know Act). To maintain currency, EDR contacts the Agency on a quarterly basis.

Date of Government Version: 07/12/2008 Date Data Arrived at EDR: 07/18/2008 Date Made Active in Reports: 08/25/2008

Number of Days to Update: 38

Source: EPA/Office of Prevention, Pesticides and Toxic Substances

Telephone: 202-566-1667 Last EDR Contact: 06/16/2008

Next Scheduled EDR Contact: 09/15/2008 Data Release Frequency: Quarterly

FTTS INSP: FIFRA/ TSCA Tracking System - FIFRA (Federal Insecticide, Fungicide, & Rodenticide Act)/TSCA (Toxic Substances Control Act)
A listing of FIFRA/TSCA Tracking System (FTTS) inspections and enforcements.

Date of Government Version: 07/12/2008 Date Data Arrived at EDR: 07/18/2008 Date Made Active in Reports: 08/25/2008

Number of Days to Update: 38

Source: EPA

Telephone: 202-566-1667 Last EDR Contact: 06/16/2008

Next Scheduled EDR Contact: 09/15/2008 Data Release Frequency: Quarterly

HIST FTTS: FIFRA/TSCA Tracking System Administrative Case Listing

A complete administrative case listing from the FIFRA/TSCA Tracking System (FTTS) for all ten EPA regions. The information was obtained from the National Compliance Database (NCDB). NCDB supports the implementation of FIFRA (Federal Insecticide, Fungicide, and Rodenticide Act) and TSCA (Toxic Substances Control Act). Some EPA regions are now closing out records. Because of that, and the fact that some EPA regions are not providing EPA Headquarters with updated records, it was decided to create a HIST FTTS database. It included records that may not be included in the newer FTTS database updates. This database is no longer updated.

Date of Government Version: 10/19/2006 Date Data Arrived at EDR: 03/01/2007 Date Made Active in Reports: 04/10/2007

Number of Days to Update: 40

Source: Environmental Protection Agency

Telephone: 202-564-2501 Last EDR Contact: 12/17/2007

Next Scheduled EDR Contact: 03/17/2008 Data Release Frequency: No Update Planned

HIST FTTS INSP: FIFRA/TSCA Tracking System Inspection & Enforcement Case Listing

A complete inspection and enforcement case listing from the FIFRA/TSCA Tracking System (FTTS) for all ten EPA regions. The information was obtained from the National Compliance Database (NCDB). NCDB supports the implementation of FIFRA (Federal Insecticide, Fungicide, and Rodenticide Act) and TSCA (Toxic Substances Control Act). Some EPA regions are now closing out records. Because of that, and the fact that some EPA regions are not providing EPA Headquarters with updated records, it was decided to create a HIST FTTS database. It included records that may not be included in the newer FTTS database updates. This database is no longer updated.

Date of Government Version: 10/19/2006 Date Data Arrived at EDR: 03/01/2007 Date Made Active in Reports: 04/10/2007

Number of Days to Update: 40

Source: Environmental Protection Agency

Telephone: 202-564-2501 Last EDR Contact: 12/17/2008

Next Scheduled EDR Contact: 03/17/2008 Data Release Frequency: No Update Planned

SSTS: Section 7 Tracking Systems

Section 7 of the Federal Insecticide, Fungicide and Rodenticide Act, as amended (92 Stat. 829) requires all registered pesticide-producing establishments to submit a report to the Environmental Protection Agency by March 1st each year. Each establishment must report the types and amounts of pesticides, active ingredients and devices being produced, and those having been produced and sold or distributed in the past year.

Date of Government Version: 12/31/2006 Date Data Arrived at EDR: 03/14/2008 Date Made Active in Reports: 04/18/2008

Number of Days to Update: 35

Source: EPA Telephone: 202-564-4203 Last EDR Contact: 07/14/2008

Next Scheduled EDR Contact: 10/13/2008 Data Release Frequency: Annually

ICIS: Integrated Compliance Information System

The Integrated Compliance Information System (ICIS) supports the information needs of the national enforcement and compliance program as well as the unique needs of the National Pollutant Discharge Elimination System (NPDES) program.

Date of Government Version: 07/31/2008 Date Data Arrived at EDR: 08/13/2008 Date Made Active in Reports: 09/09/2008

Number of Days to Update: 27

Source: Environmental Protection Agency

Telephone: 202-564-5088 Last EDR Contact: 07/14/2008

Next Scheduled EDR Contact: 10/13/2008 Data Release Frequency: Quarterly

PADS: PCB Activity Database System

PCB Activity Database. PADS Identifies generators, transporters, commercial storers and/or brokers and disposers of PCB's who are required to notify the EPA of such activities.

Date of Government Version: 12/04/2007 Date Data Arrived at EDR: 02/07/2008 Date Made Active in Reports: 03/17/2008

Number of Days to Update: 39

Source: EPA

Telephone: 202-566-0500 Last EDR Contact: 08/07/2008

Next Scheduled EDR Contact: 11/03/2008 Data Release Frequency: Annually

MLTS: Material Licensing Tracking System

MLTS is maintained by the Nuclear Regulatory Commission and contains a list of approximately 8,100 sites which possess or use radioactive materials and which are subject to NRC licensing requirements. To maintain currency, EDR contacts the Agency on a quarterly basis.

Date of Government Version: 07/08/2008 Date Data Arrived at EDR: 08/05/2008 Date Made Active in Reports: 08/25/2008

Number of Days to Update: 20

Source: Nuclear Regulatory Commission

Telephone: 301-415-7169 Last EDR Contact: 06/30/2008

Next Scheduled EDR Contact: 09/29/2008 Data Release Frequency: Quarterly

RADINFO: Radiation Information Database

The Radiation Information Database (RADINFO) contains information about facilities that are regulated by U.S. Environmental Protection Agency (EPA) regulations for radiation and radioactivity.

Date of Government Version: 07/29/2008 Date Data Arrived at EDR: 07/31/2008 Date Made Active in Reports: 08/25/2008

Number of Days to Update: 25

Source: Environmental Protection Agency

Telephone: 202-343-9775 Last EDR Contact: 07/31/2008

Next Scheduled EDR Contact: 10/27/2008 Data Release Frequency: Quarterly

### FINDS: Facility Index System/Facility Registry System

Facility Index System. FINDS contains both facility information and 'pointers' to other sources that contain more detail. EDR includes the following FINDS databases in this report: PCS (Permit Compliance System), AIRS (Aerometric Information Retrieval System), DOCKET (Enforcement Docket used to manage and track information on civil judicial enforcement cases for all environmental statutes), FURS (Federal Underground Injection Control), C-DOCKET (Criminal Docket System used to track criminal enforcement actions for all environmental statutes), FFIS (Federal Facilities Information System), STATE (State Environmental Laws and Statutes), and PADS (PCB Activity Data System).

Date of Government Version: 07/01/2008 Date Data Arrived at EDR: 07/09/2008 Date Made Active in Reports: 08/25/2008

Number of Days to Update: 47

Source: EPA Telephone: (913) 551-7003

Last EDR Contact: 06/30/2008

Next Scheduled EDR Contact: 09/29/2008 Data Release Frequency: Quarterly

### RAATS: RCRA Administrative Action Tracking System

RCRA Administration Action Tracking System. RAATS contains records based on enforcement actions issued under RCRA pertaining to major violators and includes administrative and civil actions brought by the EPA. For administration actions after September 30, 1995, data entry in the RAATS database was discontinued. EPA will retain a copy of the database for historical records. It was necessary to terminate RAATS because a decrease in agency resources made it impossible to continue to update the information contained in the database.

Date of Government Version: 04/17/1995 Date Data Arrived at EDR: 07/03/1995 Date Made Active in Reports: 08/07/1995

Number of Days to Update: 35

Source: EPA

Telephone: 202-564-4104 Last EDR Contact: 06/02/2008

Next Scheduled EDR Contact: 09/01/2008 Data Release Frequency: No Update Planned

### BRS: Biennial Reporting System

The Biennial Reporting System is a national system administered by the EPA that collects data on the generation and management of hazardous waste. BRS captures detailed data from two groups: Large Quantity Generators (LQG) and Treatment, Storage, and Disposal Facilities.

Date of Government Version: 12/31/2005 Date Data Arrived at EDR: 03/06/2007 Date Made Active in Reports: 04/13/2007

Number of Days to Update: 38

Source: EPA/NTIS Telephone: 800-424-9346 Last EDR Contact: 09/12/2008

Next Scheduled EDR Contact: 12/08/2008 Data Release Frequency: Biennially

#### SCRD DRYCLEANERS: State Coalition for Redediation of Drycleaners Listing

The State Coalition for Remediation of Drycleaners was established in 1998, with support from the U.S. EPA Office of Superfund Remediation and Technology Innovation. It is comprised of representatives of states with established drycleaner remediation programs. Currently the member states are Alabama, Connecticut, Florida, Illinois, Kansas, Minnesota, Missouri, North Carolina, Oregon, South Carolina, Tennessee, Texas, and Wisconsin.

Date of Government Version: 05/14/2008 Date Data Arrived at EDR: 05/28/2008 Date Made Active in Reports: 08/25/2008

Number of Days to Update: 89

Source: Environmental Protection Agency

Telephone: 615-532-8599 Last EDR Contact: 08/25/2008

Next Scheduled EDR Contact: 11/10/2008 Data Release Frequency: Varies

### STATE AND LOCAL RECORDS

MO SHWS: Registry of Confirmed Abandoned or Uncontrolled Hazardous Waste Disposal Sites

State Hazardous Waste Sites. State hazardous waste site records are the states' equivalent to CERCLIS. These sites may or may not already be listed on the federal CERCLIS list. Priority sites planned for cleanup using state funds (state equivalent of Superfund) are identified along with sites where cleanup will be paid for by potentially responsible parties. Available information varies by state.

Date of Government Version: 07/09/2008 Date Data Arrived at EDR: 07/09/2008 Date Made Active in Reports: 08/04/2008

Number of Days to Update: 26

Source: Department of Natural Resources

Telephone: 573-751-1990 Last EDR Contact: 07/09/2008

Next Scheduled EDR Contact: 09/22/2008 Data Release Frequency: Quarterly

### MO HWS DETAIL: Registry Annual Report

Each site is described in detail in this annual report and includeds the following information: a general description of the site; a summary of any significant environmental problems at and near the site; a summary of any serious health problems in the immediate vicinity of the site; the status of any testing, monitoring or remedial actions in progress or recommended by the department.

Date of Government Version: 06/30/2007 Date Data Arrived at EDR: 04/29/2008 Date Made Active in Reports: 05/30/2008

Number of Days to Update: 31

Source: Department of Natural Resources

Telephone: 573-751-3176 Last EDR Contact: 07/03/2008

Next Scheduled EDR Contact: 09/29/5007 Data Release Frequency: Annually

### KS SHWS: Identified Sites List

State Hazardous Waste Sites. State hazardous waste site records are the states' equivalent to CERCLIS. These sites may or may not already be listed on the federal CERCLIS list. Priority sites planned for cleanup using state funds (state equivalent of Superfund) are identified along with sites where cleanup will be paid for by potentially responsible parties. Available information varies by state.

Date of Government Version: 08/27/2008 Date Data Arrived at EDR: 08/28/2008 Date Made Active in Reports: 09/05/2008

Number of Days to Update: 8

Source: Department of Health and Environment

Telephone: 785-296-1660 Last EDR Contact: 08/04/2008

Next Scheduled EDR Contact: 11/03/2008 Data Release Frequency: Semi-Annually

### MO DEL SHWS: Registry Sites Withdrawn or Deleted

A list of sites that were removed from the Registry or for which Registry action was suspended due to cleanup.

Date of Government Version: 06/28/2006 Date Data Arrived at EDR: 06/29/2006 Date Made Active in Reports: 07/18/2006

Number of Days to Update: 19

Source: Department of Natural Resources

Telephone: 573-522-3710 Last EDR Contact: 07/09/2008

Next Scheduled EDR Contact: 09/22/2008 Data Release Frequency: Annually

#### MO SWF/LF: Solid Waste Facility List

Solid Waste Facilities/Landfill Sites. SWF/LF type records typically contain an inventory of solid waste disposal facilities or landfills in a particular state. Depending on the state, these may be active or inactive facilities or open dumps that failed to meet RCRA Subtitle D Section 4004 criteria for solid waste landfills or disposal sites.

Date of Government Version: 08/08/2008 Date Data Arrived at EDR: 08/08/2008 Date Made Active in Reports: 09/03/2008

Number of Days to Update: 26

Source: Department of Natural Resources

Telephone: 573-751-5401 Last EDR Contact: 08/04/2008

Next Scheduled EDR Contact: 10/13/2008 Data Release Frequency: Quarterly

## ${\it KS~SWF/LF:}~~Directory~of~Sanitary~Land fills,~Solid~Waste~Transfer~Stations~and~Collector~in~Kansas$

Solid Waste Facilities/Landfill Sites. SWF/LF type records typically contain an inventory of solid waste disposal facilities or landfills in a particular state. Depending on the state, these may be active or inactive facilities or open dumps that failed to meet RCRA Subtitle D Section 4004 criteria for solid waste landfills or disposal sites.

Date of Government Version: 08/25/2008 Date Data Arrived at EDR: 08/25/2008 Date Made Active in Reports: 09/05/2008

Number of Days to Update: 11

Source: Department of Health and Environment

Telephone: 785-296-1590 Last EDR Contact: 08/11/2008

Next Scheduled EDR Contact: 11/10/2008 Data Release Frequency: Annually

#### MO HIST LF: Solid Waste Facility Database List

This database contains detailed information per site. It is no longer maintained by the Department of Natural Resources. For current information on solid waste facilities/landfills see the SWF/LF database.

Date of Government Version: 04/12/2005 Date Data Arrived at EDR: 07/19/2006 Date Made Active in Reports: 08/18/2006

Number of Days to Update: 30

Source: Department of Natural Resources

Telephone: 573-751-5401 Last EDR Contact: 07/14/2008

Next Scheduled EDR Contact: 10/13/2008
Data Release Frequency: No Update Planned

### MO LUST: Leaking Underground Storage Tanks

Leaking Underground Storage Tank Incident Reports. LUST records contain an inventory of reported leaking underground storage tank incidents. Not all states maintain these records, and the information stored varies by state.

Date of Government Version: 07/01/2008 Date Data Arrived at EDR: 07/10/2008 Date Made Active in Reports: 08/04/2008

Number of Days to Update: 25

Source: Department of Natural Resources Telephone: 573-751-0135

Last EDR Contact: 07/10/2008

Next Scheduled EDR Contact: 10/06/2008 Data Release Frequency: Semi-Annually

#### KS LUST: Leaking Underground Storage Tank Data

Leaking Underground Storage Tank Incident Reports. LUST records contain an inventory of reported leaking underground storage tank incidents. Not all states maintain these records, and the information stored varies by state.

Date of Government Version: 08/04/2008 Date Data Arrived at EDR: 08/05/2008 Date Made Active in Reports: 09/05/2008

Number of Days to Update: 31

Source: Department of Health and Environment

Telephone: 785-296-1685 Last EDR Contact: 06/23/2008

Next Scheduled EDR Contact: 09/22/2008 Data Release Frequency: Quarterly

### KS AOCONCERN: Area of Concern

The City of Wichita has taken the lead for the investigation and remediation efforts with the Kansas Department of Health & Environment, Bureau of Remediation. The primary contaminates of concern are chlorinated solvents and their degradation products.

Date of Government Version: N/A Date Data Arrived at EDR: 04/25/2002 Date Made Active in Reports: 06/28/2002

Number of Days to Update: 64

Source: Department of Environmental Health

Telephone: 315-268-8351 Last EDR Contact: 03/13/2007 Next Scheduled EDR Contact: N/A

Data Release Frequency: No Update Planned

### MO UST: Petroleum Storage Tanks

Registered Underground Storage Tanks. UST's are regulated under Subtitle I of the Resource Conservation and Recovery Act (RCRA) and must be registered with the state department responsible for administering the UST program. Available information varies by state program.

Date of Government Version: 07/01/2008 Date Data Arrived at EDR: 07/10/2008 Date Made Active in Reports: 08/11/2008

Number of Days to Update: 32

Source: Department of Natural Resources

Telephone: 573-751-0135 Last EDR Contact: 07/10/2008

Next Scheduled EDR Contact: 10/06/2008 Data Release Frequency: Semi-Annually

### KS UST: Underground Storage Tank Data

Registered Underground Storage Tanks. UST's are regulated under Subtitle I of the Resource Conservation and Recovery Act (RCRA) and must be registered with the state department responsible for administering the UST program. Available information varies by state program.

Date of Government Version: 08/29/2008 Date Data Arrived at EDR: 08/29/2008 Date Made Active in Reports: 09/09/2008

Number of Days to Update: 11

Source: Department of Health and Environment

Telephone: 785-296-1685 Last EDR Contact: 08/29/2008

Next Scheduled EDR Contact: 09/22/2008 Data Release Frequency: Quarterly

MO LAST: Leaking Aboveground Storage Tanks
A listing of leaking aboveground storage tanks.

Date of Government Version: 07/01/2008 Date Data Arrived at EDR: 07/10/2008 Date Made Active in Reports: 08/04/2008

Number of Days to Update: 25

Source: Department of Natural Resources

Telephone: 573-751-6822 Last EDR Contact: 07/10/2008

Next Scheduled EDR Contact: 10/06/2008 Data Release Frequency: Quarterly

KS LAST: Leaking Aboveground Storage Tanks Leaking aboveground storage tank site locations.

Date of Government Version: 08/04/2008 Date Data Arrived at EDR: 08/05/2008 Date Made Active in Reports: 09/05/2008

Number of Days to Update: 31

Source: Department of Health & Environment

Telephone: 785-296-1685 Last EDR Contact: 06/23/2008

Next Scheduled EDR Contact: 09/22/2008 Data Release Frequency: Quarterly

MO AST: Aboveground Petroleum Storage Tanks Registered Aboveground Storage Tanks.

Date of Government Version: 08/05/2008 Date Data Arrived at EDR: 08/07/2008 Date Made Active in Reports: 09/09/2008

Number of Days to Update: 33

Source: Department of Agriculture Telephone: 573-751-7062 Last EDR Contact: 08/04/2008

Next Scheduled EDR Contact: 10/06/2008 Data Release Frequency: Semi-Annually

KS AST: Aboveground Storage Tank Data Registered Aboveground Storage Tanks.

> Date of Government Version: 08/29/2008 Date Data Arrived at EDR: 08/29/2008 Date Made Active in Reports: 09/09/2008

Number of Days to Update: 11

Source: Department of Health and Environment

Telephone: 785-296-1685 Last EDR Contact: 08/29/2008

Next Scheduled EDR Contact: 09/22/2008 Data Release Frequency: Quarterly

MO SPILLS: Environmental Response Tracking Database

Releases of hazardous substances reported to the department's Environmental Emergency Response (EER) section.

Date of Government Version: 07/14/2008 Date Data Arrived at EDR: 07/15/2008 Date Made Active in Reports: 08/04/2008

Number of Days to Update: 20

Source: Department of Natural Resources

Telephone: 573-526-3349 Last EDR Contact: 07/09/2008

Next Scheduled EDR Contact: 10/06/2008 Data Release Frequency: Semi-Annually

KS SPILLS: Kansas Spills Database

All spills reported under the regulatory authority of the Department of Health & Environment and the Kansas Corporation Commission.

Date of Government Version: 06/19/2008 Date Data Arrived at EDR: 06/27/2008 Date Made Active in Reports: 07/31/2008

Number of Days to Update: 34

Source: Department of Health and Environment

Telephone: 785-296-1660 Last EDR Contact: 08/04/2008

Next Scheduled EDR Contact: 11/03/2008 Data Release Frequency: Semi-Annually

MO AUL: Sites with Controls

Activity and use limitations include both engineering controls and institutional controls.

Date of Government Version: 05/28/2008 Date Data Arrived at EDR: 07/10/2008 Date Made Active in Reports: 08/04/2008

Number of Days to Update: 25

Source: Department of Natural Resources

Telephone: 573-751-3176 Last EDR Contact: 07/10/2008

Next Scheduled EDR Contact: 10/06/2008

Data Release Frequency: Varies

KS INST CONTROL: Institutional Controls Information

Sites that have institutional control information entered into the Identified Sites List database.

Date of Government Version: 08/27/2008 Date Data Arrived at EDR: 08/28/2008 Date Made Active in Reports: 09/05/2008

Number of Days to Update: 8

Source: Department of Health & Environment

Telephone: 785-296-8049 Last EDR Contact: 08/04/2008

Next Scheduled EDR Contact: 11/03/2008 Data Release Frequency: Quarterly

MO VCP: Sites Participating in the Voluntary Cleanup Program Sites participating in the Voluntary Cleanup Program.

Date of Government Version: 05/28/2008 Date Data Arrived at EDR: 07/10/2008 Date Made Active in Reports: 08/04/2008

Number of Days to Update: 25

Source: Department of Natural Resources

Telephone: 573-526-8913 Last EDR Contact: 07/10/2008

Next Scheduled EDR Contact: 10/06/2008 Data Release Frequency: Semi-Annually

KS VCP: Identified Sites List

Sites included in the Identified Sites List that are identified as Voluntary Cleanup sites.

Date of Government Version: 08/27/2008 Date Data Arrived at EDR: 08/28/2008 Date Made Active in Reports: 09/05/2008

Number of Days to Update: 8

Source: Department of Health & Environment

Telephone: 785-296-8049 Last EDR Contact: 08/04/2008

Next Scheduled EDR Contact: 11/03/2008 Data Release Frequency: Quarterly

MO DRYCLEANERS: Drycleaners in Missouri Listing

A listing of drycleaner facilities that are potentially eligible for reimbursement of department approved cleanup costs under the Drycleaning Environmental Response Trust Fund.

Date of Government Version: 08/11/2008 Date Data Arrived at EDR: 08/11/2008 Date Made Active in Reports: 09/03/2008

Number of Days to Update: 23

Source: Department of Natural Resources

Telephone: 573-526-8913 Last EDR Contact: 08/11/2008

Next Scheduled EDR Contact: 11/10/2008 Data Release Frequency: Varies

KS DRYCLEANERS: Registered Drycleaning Facilities

A listing of registered drycleaners.

Date of Government Version: 07/09/2008 Date Data Arrived at EDR: 07/09/2008 Date Made Active in Reports: 07/31/2008

Number of Days to Update: 22

Source: Department of Health & Environment

Telephone: 785-291-3250 Last EDR Contact: 07/09/2008

Next Scheduled EDR Contact: 09/22/2008 Data Release Frequency: Varies

MO BROWNFIELDS: Brownfields Site List

Brownfields are sites where redevelopment and reuse is hampered by known or suspected contamination with hazardous substances. While many brownfield sites are minimally contaminated, potential environmental liability can be a problem for owners, operators, prospective buyers and financial institutions. Because of the large number of these sites, their economic impact especially in heavily industrial areas is substantial.

Date of Government Version: 05/28/2008 Date Data Arrived at EDR: 07/10/2008 Date Made Active in Reports: 08/04/2008

Number of Days to Update: 25

Source: Department of Natural Resources

Telephone: 573-526-8913 Last EDR Contact: 07/10/2008

Next Scheduled EDR Contact: 10/06/2008 Data Release Frequency: Semi-Annually

KS BROWNFIELDS: Identified Sites List

Sites included in the Identified Sites List that are identified as Brownfields sites.

Date of Government Version: 08/27/2008 Date Data Arrived at EDR: 08/28/2008 Date Made Active in Reports: 09/05/2008

Number of Days to Update: 8

Source: Department of Health & Environment

Telephone: 785-296-8049 Last EDR Contact: 08/04/2008

Next Scheduled EDR Contact: 11/03/2008 Data Release Frequency: Quarterly

MO CDL: Environmental Emergency Response System

Incidents reported to the Department of Natural Resources where drug lab materials were involved.

Date of Government Version: 07/14/2008 Date Data Arrived at EDR: 07/15/2008 Date Made Active in Reports: 08/04/2008

Number of Days to Update: 20

Source: Department of Natural Resources

Telephone: 573-751-3443 Last EDR Contact: 07/09/2008

Next Scheduled EDR Contact: 10/06/2008 Data Release Frequency: Varies

KS CDL: Clandestine Laboratory Data Clandestine meth lab location

> Date of Government Version: 07/03/2008 Date Data Arrived at EDR: 07/09/2008 Date Made Active in Reports: 07/31/2008

Number of Days to Update: 22

Source: Department of Health and Environment

Telephone: 785-368-7301 Last EDR Contact: 09/08/2008

Next Scheduled EDR Contact: 12/08/2008 Data Release Frequency: Varies

MO RRC: Certified Hazardous Waste Resource Recovery Facilities

Facilities that take hazardous waste material, either from on-site or off-site, and make it re-usable.

Date of Government Version: 06/09/2008 Date Data Arrived at EDR: 06/10/2008 Date Made Active in Reports: 07/15/2008

Number of Days to Update: 35

Source: Department of Natural Resources

Telephone: 573-751-3176 Last EDR Contact: 09/08/2008

Next Scheduled EDR Contact: 12/08/2008 Data Release Frequency: Semi-Annually

MO NPDES: Permitted Facility Listing

A listing of permitted facilities from the Water Pollution Branch.

Date of Government Version: 07/28/2008 Date Data Arrived at EDR: 07/29/2008 Date Made Active in Reports: 08/04/2008

Number of Days to Update: 6

Source: Department of Natural Resources

Telephone: 573-751-7023 Last EDR Contact: 07/28/2008

Next Scheduled EDR Contact: 10/27/2008

Data Release Frequency: Varies

MO AIRS: Permit Facility Listing

A listing of Air Pollution Control Program permits.

Date of Government Version: 07/18/2008 Date Data Arrived at EDR: 07/22/2008 Date Made Active in Reports: 08/04/2008

Number of Days to Update: 13

Source: Department of Natural Resources

Telephone: 573-751-4817 Last EDR Contact: 07/09/2008

Next Scheduled EDR Contact: 10/06/2008

Data Release Frequency: Varies

### TRIBAL RECORDS

INDIAN RESERV: Indian Reservations

This map layer portrays Indian administered lands of the United States that have any area equal to or greater than 640 acres.

Date of Government Version: 12/31/2005 Date Data Arrived at EDR: 12/08/2006 Date Made Active in Reports: 01/11/2007

Number of Days to Update: 34

Source: USGS

Telephone: 202-208-3710 Last EDR Contact: 08/08/2008

Next Scheduled EDR Contact: 11/03/2008 Data Release Frequency: Semi-Annually

INDIAN ODI: Report on the Status of Open Dumps on Indian Lands Location of open dumps on Indian land.

Date of Government Version: 12/31/1998 Date Data Arrived at EDR: 12/03/2007 Date Made Active in Reports: 01/24/2008

Number of Days to Update: 52

Source: Environmental Protection Agency

Telephone: 703-308-8245 Last EDR Contact: 08/25/2008

Next Scheduled EDR Contact: 11/24/2008 Data Release Frequency: Varies

INDIAN LUST R10: Leaking Underground Storage Tanks on Indian Land LUSTs on Indian land in Alaska, Idaho, Oregon and Washington.

Date of Government Version: 08/22/2008 Date Data Arrived at EDR: 08/22/2008 Date Made Active in Reports: 09/09/2008

Number of Days to Update: 18

Source: EPA Region 10 Telephone: 206-553-2857 Last EDR Contact: 08/18/2008

Next Scheduled EDR Contact: 11/17/2008 Data Release Frequency: Quarterly

INDIAN LUST R9: Leaking Underground Storage Tanks on Indian Land LUSTs on Indian land in Arizona, California, New Mexico and Nevada

Date of Government Version: 07/11/2008 Date Data Arrived at EDR: 07/11/2008 Date Made Active in Reports: 08/08/2008

Number of Days to Update: 28

Source: Environmental Protection Agency Telephone: 415-972-3372

Last EDR Contact: 08/18/2008 Next Scheduled EDR Contact: 11/17/2008

Data Release Frequency: Quarterly

INDIAN LUST R1: Leaking Underground Storage Tanks on Indian Land A listing of leaking underground storage tank locations on Indian Land.

Date of Government Version: 03/12/2008 Date Data Arrived at EDR: 03/14/2008 Date Made Active in Reports: 03/20/2008

Number of Days to Update: 6

Source: EPA Region 1 Telephone: 617-918-1313 Last EDR Contact: 08/18/2008

Next Scheduled EDR Contact: 11/17/2008 Data Release Frequency: Varies

INDIAN LUST R4: Leaking Underground Storage Tanks on Indian Land LUSTs on Indian land in Florida, Mississippi and North Carolina.

Date of Government Version: 03/17/2008 Date Data Arrived at EDR: 03/27/2008 Date Made Active in Reports: 05/06/2008

Number of Days to Update: 40

Source: EPA Region 4 Telephone: 404-562-8677 Last EDR Contact: 08/18/2008

Next Scheduled EDR Contact: 11/17/2008 Data Release Frequency: Semi-Annually

INDIAN LUST R6: Leaking Underground Storage Tanks on Indian Land LUSTs on Indian land in New Mexico and Oklahoma.

Date of Government Version: 06/16/2008 Date Data Arrived at EDR: 06/16/2008 Date Made Active in Reports: 08/08/2008

Number of Days to Update: 53

Source: EPA Region 6 Telephone: 214-665-6597 Last EDR Contact: 08/18/2008

Next Scheduled EDR Contact: 11/17/2008 Data Release Frequency: Varies

INDIAN LUST R7: Leaking Underground Storage Tanks on Indian Land LUSTs on Indian land in Iowa, Kansas, and Nebraska

Date of Government Version: 03/17/2008 Date Data Arrived at EDR: 03/27/2008 Date Made Active in Reports: 05/06/2008

Number of Days to Update: 40

Source: EPA Region 7 Telephone: 913-551-7003 Last EDR Contact: 08/18/2008

Next Scheduled EDR Contact: 11/17/2008 Data Release Frequency: Varies

INDIAN LUST R8: Leaking Underground Storage Tanks on Indian Land

LUSTs on Indian land in Colorado, Montana, North Dakota, South Dakota, Utah and Wyoming.

Date of Government Version: 08/21/2008 Date Data Arrived at EDR: 09/04/2008 Date Made Active in Reports: 09/09/2008

Number of Days to Update: 5

Source: EPA Region 8 Telephone: 303-312-6271 Last EDR Contact: 08/18/2008

Next Scheduled EDR Contact: 11/17/2008 Data Release Frequency: Quarterly

INDIAN UST R10: Underground Storage Tanks on Indian Land

No description is available for this data

Date of Government Version: 08/22/2008 Date Data Arrived at EDR: 08/22/2008 Date Made Active in Reports: 09/09/2008

Number of Days to Update: 18

Source: EPA Region 10 Telephone: 206-553-2857 Last EDR Contact: 08/18/2008

Next Scheduled EDR Contact: 11/17/2008 Data Release Frequency: Quarterly

INDIAN UST R9: Underground Storage Tanks on Indian Land

No description is available for this data

Date of Government Version: 07/11/2008 Date Data Arrived at EDR: 07/11/2008 Date Made Active in Reports: 08/08/2008

Number of Days to Update: 28

Source: EPA Region 9 Telephone: 415-972-3368 Last EDR Contact: 08/18/2008

Next Scheduled EDR Contact: 11/17/2008 Data Release Frequency: Quarterly

INDIAN UST R8: Underground Storage Tanks on Indian Land

No description is available for this data

Date of Government Version: 08/21/2008 Date Data Arrived at EDR: 09/04/2008 Date Made Active in Reports: 09/09/2008

Number of Days to Update: 5

Source: EPA Region 8 Telephone: 303-312-6137 Last EDR Contact: 08/18/2008

Next Scheduled EDR Contact: 11/17/2008 Data Release Frequency: Quarterly

INDIAN UST R6: Underground Storage Tanks on Indian Land

No description is available for this data

Date of Government Version: 06/16/2008 Date Data Arrived at EDR: 06/16/2008 Date Made Active in Reports: 08/08/2008

Number of Days to Update: 53

Source: EPA Region 6 Telephone: 214-665-7591 Last EDR Contact: 08/18/2008

Next Scheduled EDR Contact: 11/17/2008 Data Release Frequency: Semi-Annually

INDIAN UST R5: Underground Storage Tanks on Indian Land

No description is available for this data

Date of Government Version: 12/21/2007 Date Data Arrived at EDR: 12/21/2007 Date Made Active in Reports: 01/24/2008

Number of Days to Update: 34

Source: EPA Region 5 Telephone: 312-886-6136 Last EDR Contact: 08/18/2008

Next Scheduled EDR Contact: 11/17/2008 Data Release Frequency: Varies

INDIAN UST R4: Underground Storage Tanks on Indian Land

No description is available for this data

Date of Government Version: 03/17/2008 Date Data Arrived at EDR: 03/27/2008 Date Made Active in Reports: 05/06/2008

Number of Days to Update: 40

Source: EPA Region 4 Telephone: 404-562-9424 Last EDR Contact: 08/18/2008

Next Scheduled EDR Contact: 11/17/2008 Data Release Frequency: Semi-Annually

INDIAN UST R1: Underground Storage Tanks on Indian Land A listing of underground storage tank locations on Indian Land.

Date of Government Version: 03/12/2008 Date Data Arrived at EDR: 03/14/2008 Date Made Active in Reports: 03/20/2008

Number of Days to Update: 6

Source: EPA, Region 1 Telephone: 617-918-1313 Last EDR Contact: 08/18/2008

Next Scheduled EDR Contact: 11/17/2008 Data Release Frequency: Varies

INDIAN UST R7: Underground Storage Tanks on Indian Land

No description is available for this data

Date of Government Version: 06/01/2007 Date Data Arrived at EDR: 06/14/2007 Date Made Active in Reports: 07/05/2007

Number of Days to Update: 21

Source: EPA Region 7 Telephone: 913-551-7003 Last EDR Contact: 08/18/2008

Next Scheduled EDR Contact: 11/17/2008 Data Release Frequency: Varies

INDIAN VCP R1: Voluntary Cleanup Priority Listing

A listing of voluntary cleanup priority sites located on Indian Land located in Region 1.

Date of Government Version: 04/02/2008 Date Data Arrived at EDR: 04/22/2008 Date Made Active in Reports: 05/19/2008

Number of Days to Update: 27

Source: EPA, Region 1 Telephone: 617-918-1102 Last EDR Contact: 07/21/2008

Next Scheduled EDR Contact: 10/20/2008

Data Release Frequency: Varies

INDIAN VCP R7: Voluntary Cleanup Priority Lisitng

A listing of voluntary cleanup priority sites located on Indian Land located in Region 7.

Date of Government Version: 03/20/2008 Date Data Arrived at EDR: 04/22/2008 Date Made Active in Reports: 05/19/2008

Number of Days to Update: 27

Source: EPA, Region 7 Telephone: 913-551-7365 Last EDR Contact: 07/21/2008

Next Scheduled EDR Contact: 10/20/2008 Data Release Frequency: Varies

### **EDR PROPRIETARY RECORDS**

Manufactured Gas Plants: EDR Proprietary Manufactured Gas Plants

The EDR Proprietary Manufactured Gas Plant Database includes records of coal gas plants (manufactured gas plants) compiled by EDR's researchers. Manufactured gas sites were used in the United States from the 1800's to 1950's to produce a gas that could be distributed and used as fuel. These plants used whale oil, rosin, coal, or a mixture of coal, oil, and water that also produced a significant amount of waste. Many of the byproducts of the gas production, such as coal tar (oily waste containing volatile and non-volatile chemicals), sludges, oils and other compounds are potentially hazardous to human health and the environment. The byproduct from this process was frequently disposed of directly at the plant site and can remain or spread slowly, serving as a continuous source of soil and groundwater contamination.

Date of Government Version: N/A Date Data Arrived at EDR: N/A Date Made Active in Reports: N/A

Number of Days to Update: N/A

Source: EDR, Inc. Telephone: N/A Last EDR Contact: N/A

Next Scheduled EDR Contact: N/A

Data Release Frequency: No Update Planned

### OTHER DATABASE(S)

Depending on the geographic area covered by this report, the data provided in these specialty databases may or may not be complete. For example, the existence of wetlands information data in a specific report does not mean that all wetlands in the area covered by the report are included. Moreover, the absence of any reported wetlands information does not necessarily mean that wetlands do not exist in the area covered by the report.

CT MANIFEST: Hazardous Waste Manifest Data

Facility and manifest data. Manifest is a document that lists and tracks hazardous waste from the generator through transporters to a tsd facility.

Date of Government Version: 12/31/2005 Date Data Arrived at EDR: 06/15/2007 Date Made Active in Reports: 08/20/2007

Number of Days to Update: 66

Source: Department of Environmental Protection

Telephone: 860-424-3375 Last EDR Contact: 09/12/2008

Next Scheduled EDR Contact: 12/08/2008 Data Release Frequency: Annually

NY MANIFEST: Facility and Manifest Data

Manifest is a document that lists and tracks hazardous waste from the generator through transporters to a TSD

facility.

Date of Government Version: 07/23/2008 Date Data Arrived at EDR: 08/28/2008 Date Made Active in Reports: 09/11/2008

Number of Days to Update: 14

Source: Department of Environmental Conservation

Telephone: 518-402-8651 Last EDR Contact: 08/28/2008

Next Scheduled EDR Contact: 11/24/2008 Data Release Frequency: Annually

PA MANIFEST: Manifest Information
Hazardous waste manifest information.

Date of Government Version: 12/31/2006 Date Data Arrived at EDR: 12/21/2007 Date Made Active in Reports: 01/10/2008

Number of Days to Update: 20

Source: Department of Environmental Protection

Telephone: N/A

Last EDR Contact: 09/08/2008

Next Scheduled EDR Contact: 12/08/2008 Data Release Frequency: Annually

RI MANIFEST: Manifest information

Hazardous waste manifest information

Date of Government Version: 12/31/2007 Date Data Arrived at EDR: 06/03/2008 Date Made Active in Reports: 08/07/2008

Number of Days to Update: 65

Source: Department of Environmental Management

Telephone: 401-222-2797 Last EDR Contact: 06/16/2008

Next Scheduled EDR Contact: 09/15/2008 Data Release Frequency: Annually

WI MANIFEST: Manifest Information
Hazardous waste manifest information.

Date of Government Version: 12/31/2007 Date Data Arrived at EDR: 08/22/2008 Date Made Active in Reports: 09/08/2008

Number of Days to Update: 17

Source: Department of Natural Resources

Telephone: N/A

Last EDR Contact: 08/22/2008

Next Scheduled EDR Contact: 10/06/2008 Data Release Frequency: Annually

Oil/Gas Pipelines: This data was obtained by EDR from the USGS in 1994. It is referred to by USGS as GeoData Digital Line Graphs from 1:100,000-Scale Maps. It was extracted from the transportation category including some oil, but primarily gas pipelines.

Electric Power Transmission Line Data Source: PennWell Corporation

Telephone: (800) 823-6277

This map includes information copyrighted by PennWell Corporation. This information is provided on a best effort basis and PennWell Corporation does not guarantee its accuracy nor warrant its fitness for any particular purpose. Such information has been reprinted with the permission of PennWell.

Sensitive Receptors: There are individuals deemed sensitive receptors due to their fragile immune systems and special sensitivity to environmental discharges. These sensitive receptors typically include the elderly, the sick, and children. While the location of all sensitive receptors cannot be determined, EDR indicates those buildings and facilities - schools, daycares, hospitals, medical centers, and nursing homes - where individuals who are sensitive receptors are likely to be located.

AHA Hospitals:

Source: American Hospital Association, Inc.

Telephone: 312-280-5991

The database includes a listing of hospitals based on the American Hospital Association's annual survey of hospitals.

Medical Centers: Provider of Services Listing

Source: Centers for Medicare & Medicaid Services

Telephone: 410-786-3000

A listing of hospitals with Medicare provider number, produced by Centers of Medicare & Medicaid Services,

a federal agency within the U.S. Department of Health and Human Services.

**Nursing Homes** 

Source: National Institutes of Health

Telephone: 301-594-6248

Information on Medicare and Medicaid certified nursing homes in the United States.

Public Schools

Source: National Center for Education Statistics

Telephone: 202-502-7300

The National Center for Education Statistics' primary database on elementary

and secondary public education in the United States. It is a comprehensive, annual, national statistical database of all public elementary and secondary schools and school districts, which contains data that are comparable across all states.

**Private Schools** 

Source: National Center for Education Statistics

Telephone: 202-502-7300

The National Center for Education Statistics' primary database on private school locations in the United States.

Daycare Centers: Licensed Child Care Facilities Source: Department of Health & Senior Services

Telephone: 573-751-2450

Flood Zone Data: This data, available in select counties across the country, was obtained by EDR in 1999 from the Federal Emergency Management Agency (FEMA). Data depicts 100-year and 500-year flood zones as defined by FEMA.

NWI: National Wetlands Inventory. This data, available in select counties across the country, was obtained by EDR in 2002 and 2005 from the U.S. Fish and Wildlife Service.

### STREET AND ADDRESS INFORMATION

© 2008 Tele Atlas North America, Inc. All rights reserved. This material is proprietary and the subject of copyright protection and other intellectual property rights owned by or licensed to Tele Atlas North America, Inc. The use of this material is subject to the terms of a license agreement. You will be held liable for any unauthorized copying or disclosure of this material.

## **GEOCHECK®-PHYSICAL SETTING SOURCE ADDENDUM**

### **TARGET PROPERTY ADDRESS**

SWITZER COMPLEX 1829 MADISON AVENUE KANSAS CITY, MO 64108

### **TARGET PROPERTY COORDINATES**

Latitude (North): 39.09015 - 39° 5' 24.5" Longitude (West): 94.59428 - 94° 35' 39.4"

Universal Tranverse Mercator: Zone 15 UTM X (Meters): 362116.6 UTM Y (Meters): 4327782.5

Elevation: 870 ft. above sea level

### **USGS TOPOGRAPHIC MAP**

Target Property Map: 39094-A5 KANSAS CITY, MO

Most Recent Revision: 1996

EDR's GeoCheck Physical Setting Source Addendum is provided to assist the environmental professional in forming an opinion about the impact of potential contaminant migration.

Assessment of the impact of contaminant migration generally has two principle investigative components:

- 1. Groundwater flow direction, and
- 2. Groundwater flow velocity.

Groundwater flow direction may be impacted by surface topography, hydrology, hydrogeology, characteristics of the soil, and nearby wells. Groundwater flow velocity is generally impacted by the nature of the geologic strata.

### **GROUNDWATER FLOW DIRECTION INFORMATION**

Groundwater flow direction for a particular site is best determined by a qualified environmental professional using site-specific well data. If such data is not reasonably ascertainable, it may be necessary to rely on other sources of information, such as surface topographic information, hydrologic information, hydrogeologic data collected on nearby properties, and regional groundwater flow information (from deep aquifers).

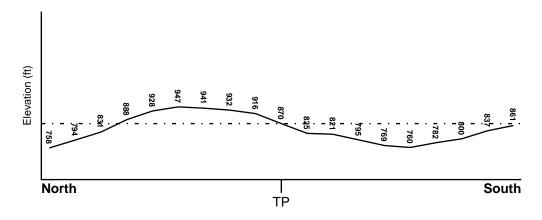
### **TOPOGRAPHIC INFORMATION**

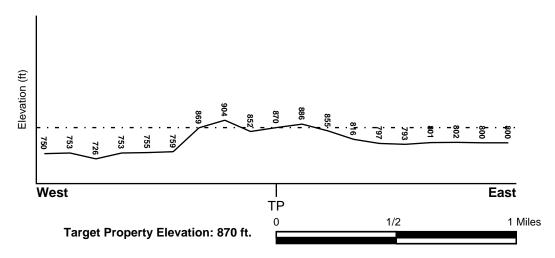
Surface topography may be indicative of the direction of surficial groundwater flow. This information can be used to assist the environmental professional in forming an opinion about the impact of nearby contaminated properties or, should contamination exist on the target property, what downgradient sites might be impacted.

### TARGET PROPERTY TOPOGRAPHY

General Topographic Gradient: General SSE

#### SURROUNDING TOPOGRAPHY: ELEVATION PROFILES





Source: Topography has been determined from the USGS 7.5' Digital Elevation Model and should be evaluated on a relative (not an absolute) basis. Relative elevation information between sites of close proximity should be field verified.

### HYDROLOGIC INFORMATION

Surface water can act as a hydrologic barrier to groundwater flow. Such hydrologic information can be used to assist the environmental professional in forming an opinion about the impact of nearby contaminated properties or, should contamination exist on the target property, what downgradient sites might be impacted.

Refer to the Physical Setting Source Map following this summary for hydrologic information (major waterways and bodies of water).

**FEMA FLOOD ZONE** 

FEMA Flood Electronic Data

Target Property County JACKSON, MO

YES - refer to the Overview Map and Detail Map

Flood Plain Panel at Target Property:

2901730090B

Additional Panels in search area:

Not Reported

**NATIONAL WETLAND INVENTORY** 

NWI Electronic

**NWI Quad at Target Property** 

**Data Coverage** 

KANSAS CITY

YES - refer to the Overview Map and Detail Map

### **HYDROGEOLOGIC INFORMATION**

Hydrogeologic information obtained by installation of wells on a specific site can often be an indicator of groundwater flow direction in the immediate area. Such hydrogeologic information can be used to assist the environmental professional in forming an opinion about the impact of nearby contaminated properties or, should contamination exist on the target property, what downgradient sites might be impacted.

### **AQUIFLOW**®

Search Radius: 1.000 Mile.

EDR has developed the AQUIFLOW Information System to provide data on the general direction of groundwater flow at specific points. EDR has reviewed reports submitted by environmental professionals to regulatory authorities at select sites and has extracted the date of the report, groundwater flow direction as determined hydrogeologically, and the depth to water table.

MAP ID Not Reported LOCATION FROM TP GENERAL DIRECTION GROUNDWATER FLOW

### **GROUNDWATER FLOW VELOCITY INFORMATION**

Groundwater flow velocity information for a particular site is best determined by a qualified environmental professional using site specific geologic and soil strata data. If such data are not reasonably ascertainable, it may be necessary to rely on other sources of information, including geologic age identification, rock stratigraphic unit and soil characteristics data collected on nearby properties and regional soil information. In general, contaminant plumes move more quickly through sandy-gravelly types of soils than silty-clayey types of soils.

### GEOLOGIC INFORMATION IN GENERAL AREA OF TARGET PROPERTY

Geologic information can be used by the environmental professional in forming an opinion about the relative speed at which contaminant migration may be occurring.

### **ROCK STRATIGRAPHIC UNIT**

### **GEOLOGIC AGE IDENTIFICATION**

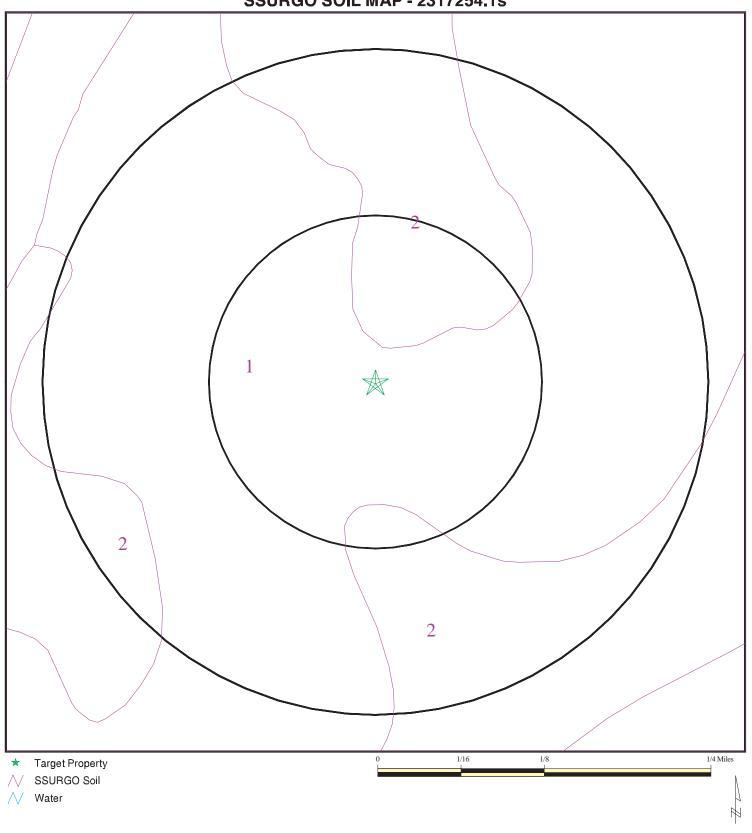
Era: Paleozoic Category: Stratifed Sequence

System: Pennsylvanian Series: Missourian Series

Code: PP3 (decoded above as Era, System & Series)

Geologic Age and Rock Stratigraphic Unit Source: P.G. Schruben, R.E. Arndt and W.J. Bawiec, Geology of the Conterminous U.S. at 1:2,500,000 Scale - a digital representation of the 1974 P.B. King and H.M. Beikman Map, USGS Digital Data Series DDS - 11 (1994).

# **SSURGO SOIL MAP - 2317254.1s**



SITE NAME: Switzer Complex
ADDRESS: 1829 Madison Avenue
Kansas City MO 64108
LAT/LONG: 39.0902 / 94.5943

CLIENT: Tetra Tech Division CONTACT: Patrick Leiker INQUIRY#: 2317254.1s

DATE: September 15, 2008 7:29 am

### DOMINANT SOIL COMPOSITION IN GENERAL AREA OF TARGET PROPERTY

The U.S. Department of Agriculture's (USDA) Soil Conservation Service (SCS) leads the National Cooperative Soil Survey (NCSS) and is responsible for collecting, storing, maintaining and distributing soil survey information for privately owned lands in the United States. A soil map in a soil survey is a representation of soil patterns in a landscape. The following information is based on Soil Conservation Service SSURGO data.

Soil Map ID: 1

Soil Component Name: Urban land

Soil Surface Texture:

Hydrologic Group: Not reported

Soil Drainage Class: Hydric Status: Not hydric

Corrosion Potential - Uncoated Steel: Not Reported

Depth to Bedrock Min: > 0 inches

Depth to Watertable Min: > 0 inches

| Soil Layer Information |          |          |                    |                |              |                     |                    |
|------------------------|----------|----------|--------------------|----------------|--------------|---------------------|--------------------|
|                        | Boui     | ndary    |                    | Classification |              | Saturated hydraulic |                    |
| Layer                  | Upper    | Lower    | Soil Texture Class | AASHTO Group   | Unified Soil |                     | Soil Reaction (pH) |
| 1                      | 0 inches | 5 inches |                    | Not reported   | Not reported | Max:<br>Min:        | Max: Min:          |

Soil Map ID: 2

Soil Component Name: Urban land

Soil Surface Texture:

Hydrologic Group: Not reported

Soil Drainage Class: Hydric Status: Not hydric

Corrosion Potential - Uncoated Steel: Not Reported

Depth to Bedrock Min: > 0 inches

Depth to Watertable Min: > 0 inches

| Soil Layer Information |          |          |                    |              |                     |              |                    |
|------------------------|----------|----------|--------------------|--------------|---------------------|--------------|--------------------|
|                        | Bou      | ndary    | Classification     |              | Saturated hydraulic |              |                    |
| Layer                  | Upper    | Lower    | Soil Texture Class | AASHTO Group | Unified Soil        |              | Soil Reaction (pH) |
| 1                      | 0 inches | 5 inches |                    | Not reported | Not reported        | Max:<br>Min: | Max: Min:          |

## **LOCAL / REGIONAL WATER AGENCY RECORDS**

EDR Local/Regional Water Agency records provide water well information to assist the environmental professional in assessing sources that may impact ground water flow direction, and in forming an opinion about the impact of contaminant migration on nearby drinking water wells.

### WELL SEARCH DISTANCE INFORMATION

DATABASE SEARCH DISTANCE (miles)

Federal USGS 1.000

Federal FRDS PWS Nearest PWS within 1 mile

State Database 1.000

## FEDERAL USGS WELL INFORMATION

| MAP ID | WELL ID                 | LOCATION<br>FROM TP  |
|--------|-------------------------|----------------------|
| 1      | <del>USGS2626</del> 861 | 1/4 - 1/2 Mile North |
| A2     | USGS2626869             | 1/2 - 1 Mile NNW     |
| A3     | USGS2626870             | 1/2 - 1 Mile NNW     |
| A4     | USGS2626871             | 1/2 - 1 Mile NNW     |
| 5      | USGS2626875             | 1/2 - 1 Mile NNW     |
| B6     | USGS2626883             | 1/2 - 1 Mile NNW     |
| B7     | USGS2626890             | 1/2 - 1 Mile NNW     |
| C8     | USGS2626893             | 1/2 - 1 Mile NW      |
| C9     | USGS2626681             | 1/2 - 1 Mile NW      |
| D10    | USGS2626827             | 1/2 - 1 Mile WNW     |
| E11    | USGS2626686             | 1/2 - 1 Mile NW      |
| D12    | USGS2626828             | 1/2 - 1 Mile WNW     |
| 13     | USGS2626746             | 1/2 - 1 Mile North   |
| F14    | USGS2626833             | 1/2 - 1 Mile WNW     |
| E15    | USGS2626693             | 1/2 - 1 Mile NW      |
| F16    | USGS2626839             | 1/2 - 1 Mile WNW     |
| G17    | USGS2626813             | 1/2 - 1 Mile West    |
| G18    | USGS2626805             | 1/2 - 1 Mile West    |
| F19    | USGS2626842             | 1/2 - 1 Mile WNW     |
| H20    | USGS2626694             | 1/2 - 1 Mile NW      |
| G21    | USGS2626803             | 1/2 - 1 Mile West    |

## FEDERAL USGS WELL INFORMATION

| MAP ID | WELL ID     | LOCATION<br>FROM TP |
|--------|-------------|---------------------|
| G22    | USGS2626801 | 1/2 - 1 Mile West   |
| 123    | USGS2626795 | 1/2 - 1 Mile West   |
| H24    | USGS2626695 | 1/2 - 1 Mile NW     |
| 125    | USGS2626789 | 1/2 - 1 Mile West   |
| 126    | USGS2626990 | 1/2 - 1 Mile West   |
| J27    | USGS2626850 | 1/2 - 1 Mile WNW    |
| K28    | USGS2626974 | 1/2 - 1 Mile West   |
| L29    | USGS2626696 | 1/2 - 1 Mile NW     |
| L30    | USGS2626697 | 1/2 - 1 Mile NW     |
| K31    | USGS2626964 | 1/2 - 1 Mile WSW    |
| L32    | USGS2626708 | 1/2 - 1 Mile NW     |
| J33    | USGS2626856 | 1/2 - 1 Mile WNW    |
| M34    | USGS2626913 | 1/2 - 1 Mile WSW    |
| N35    | USGS2626962 | 1/2 - 1 Mile WSW    |
| O36    | USGS2626859 | 1/2 - 1 Mile WNW    |
| M37    | USGS2626909 | 1/2 - 1 Mile WSW    |
| O38    | USGS2626862 | 1/2 - 1 Mile WNW    |
| 39     | USGS2626687 | 1/2 - 1 Mile NW     |
| M40    | USGS2626906 | 1/2 - 1 Mile WSW    |
| N41    | USGS2626950 | 1/2 - 1 Mile WSW    |
| O42    | USGS2626876 | 1/2 - 1 Mile WNW    |

### FEDERAL FRDS PUBLIC WATER SUPPLY SYSTEM INFORMATION

|        |         | LOCATION |
|--------|---------|----------|
| MAP ID | WELL ID | FROM TP  |
|        |         |          |

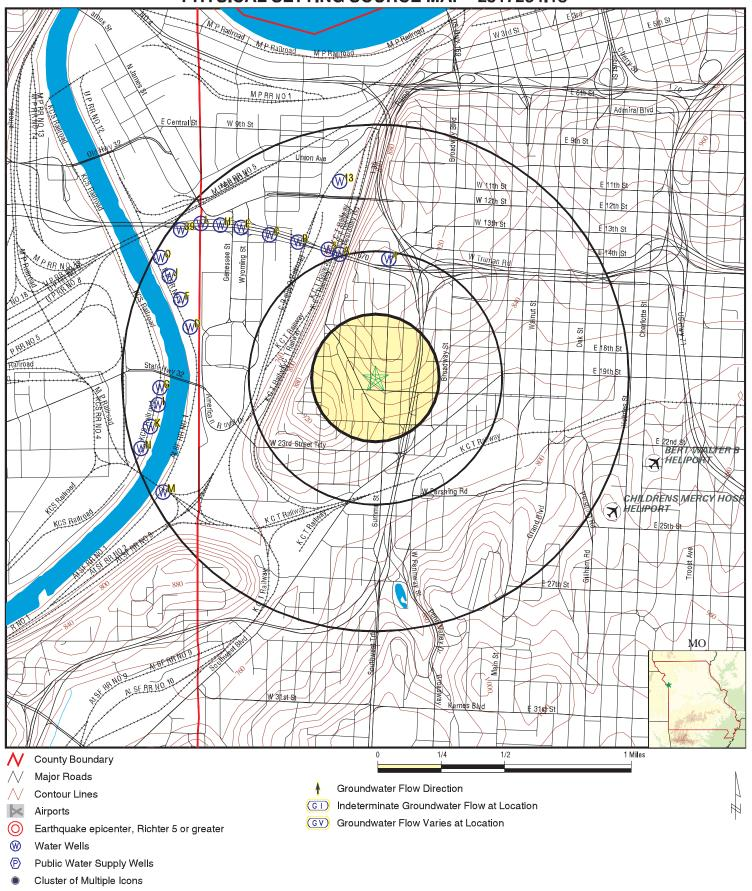
No PWS System Found

Note: PWS System location is not always the same as well location.

### STATE DATABASE WELL INFORMATION

| MAP ID         | WELL ID     | LOCATION<br>FROM TP |
|----------------|-------------|---------------------|
| No Wells Found | <del></del> | <del></del>         |

# PHYSICAL SETTING SOURCE MAP - 2317254.1s



SITE NAME: Switzer Complex ADDRESS: 1829 Madison Avenue Kansas City MO 64108

39.0902 / 94.5943

LAT/LONG:

CLIENT: Tetra Tech Division CONTACT: Patrick Leiker

INQUIRY#: 2317254.1s DATE: September 15, 2008 7:29 am

### **GEOCHECK®- PHYSICAL SETTING SOURCE MAP FINDINGS**

Map ID Direction Distance

Elevation Database EDR ID Number

North 1/4 - 1/2 Mile FED USGS USGS2626861

1/4 - 1/2 Mile Higher

Agency cd: USGS Site no: 390549094353501

Site name: T49N R33W 06DAC

Latitude: 390549

39.09694887 Longitude: 0943535 Dec lat: Dec Ion: -94.59328942 Coor meth: Coor accr: S Latlong datum: NAD27 Dec latlong datum: NAD83 District: 29 095 29 County: State:

Country: US Land net: SWNESES06 T49N R33W 5

Location map: KANSAS CITY Map scale: 24000

Altitude: 956.0

Altitude method: Level or other surveying method

Altitude accuracy: 0.1

Altitude datum: National Geodetic Vertical Datum of 1929

Hydrologic: Lower Kansas, Missouri. Area = 1640 sq.mi.

Topographic: Flood plain

Site type: Ground-water other than Spring Date construction: Not Reported

Date inventoried: Not Reported Mean greenwich time offset: CST

Local standard time flag: Y

Type of ground water site: Test hole, not completed as a well

Aquifer Type: Not Reported Aquifer: Not Reported

Well depth: Not Reported Hole depth: 34

Source of depth data: Not Reported Project number: 452908100

Daily flow data begin date: Not Reported Real time data flag: Not Reported Daily flow data end date: Not Reported Daily flow data count: Not Reported Peak flow data begin date: Not Reported Peak flow data end date: Not Reported Peak flow data count: Not Reported Water quality data begin date: Not Reported Water quality data end date:Not Reported Water quality data count: Not Reported Ground water data begin date: Not Reported Ground water data end date: Not Reported

Ground water data count: Not Reported

Ground-water levels, Number of Measurements: 0

A2 NNW 1/2 - 1 Mile

Agency cd: USGS Site no: 390550094354601

Site name: T49N R33W 06DBC5

Latitude: 390550

Lower

Longitude: 0943546 Dec lat: 39.09722664

-94.59634506 Dec Ion: Coor meth: М NAD27 Coor accr: S Latlong datum: NAD83 District: 29 Dec latlong datum: State: 29 County: 095

Country: US Land net: SWNWSES06 T49N R33W 5

Location map: KANSAS CITY Map scale: 24000

**FED USGS** 

USGS2626869

### **GEOCHECK®-PHYSICAL SETTING SOURCE MAP FINDINGS**

Altitude: 854.6

Altitude method: Level or other surveying method

Altitude accuracy: 0.1

Altitude datum: National Geodetic Vertical Datum of 1929

Hydrologic: Lower Kansas, Missouri. Area = 1640 sq.mi.

Topographic: Flood plain

Site type: Ground-water other than Spring Date construction: Not Reported

Date inventoried: Not Reported Mean greenwich time offset: CST

Local standard time flag: Y

Type of ground water site: Test hole, not completed as a well

Aquifer Type: Not Reported Aquifer: Not Reported

Well depth: Not Reported Hole depth: 11.4

Source of depth data: Not Reported Project number: 452908100

Real time data flag: Not Reported Daily flow data begin date: Not Reported Daily flow data end date: Not Reported Daily flow data count: Not Reported Not Reported Peak flow data begin date: Not Reported Peak flow data end date: Peak flow data count: Not Reported Water quality data begin date: Not Reported Water quality data end date: Not Reported Water quality data count: Not Reported Ground water data end date: Not Reported Ground water data begin date: Not Reported

Ground water data count: Not Reported

Ground-water levels, Number of Measurements: 0

A3 NNW FED USGS USGS2626870

1/2 - 1 Mile Lower

Agency cd: USGS Site no: 390550094354801

Site name: T49N R33W 06DBC2

Latitude: 390550

 Longitude:
 0943548
 Dec lat:
 39.09722664

 Dec lon:
 -94.59690063
 Coor meth:
 M

 Dec Ion.
 194.39030003
 Coor metri.
 IM

 Coor accr:
 S
 Latlong datum:
 NAD27

 Dec latlong datum:
 NAD83
 District:
 29

 State:
 29
 County:
 095

Country: US Land net: SWNWSES06 T49N R33W 5

Location map: KANSAS CITY Map scale: 24000

Altitude: 772.0

Altitude method: Level or other surveying method

Altitude accuracy: 0.1

Altitude datum: National Geodetic Vertical Datum of 1929

Hydrologic: Lower Kansas, Missouri. Area = 1640 sq.mi.

Topographic: Flood plain

Site type: Ground-water other than Spring Date construction: Not Reported

Date inventoried: Not Reported Mean greenwich time offset: CST

Local standard time flag: Y

Type of ground water site: Test hole, not completed as a well

Aquifer Type: Not Reported

Aquifer: Not Reported

Well depth: Not Reported Hole depth: 9.4

Source of depth data: Not Reported

Project number: 452908100

Real time data flag: Not Reported Daily flow data begin date: Not Reported Daily flow data end date: Not Reported Daily flow data count: Not Reported Peak flow data begin date: Not Reported Peak flow data end date: Not Reported

### GEOCHECK® - PHYSICAL SETTING SOURCE MAP FINDINGS

Peak flow data count:Not ReportedWater quality data begin date:Not ReportedWater quality data end date:Not ReportedWater quality data count:Not ReportedGround water data begin date: Not ReportedGround water data end date:Not Reported

Ground water data count: Not Reported

Ground-water levels, Number of Measurements: 0

A4
NNW
FED USGS USGS2626871
1/2 - 1 Mile

1/2 - 1 Mile Lower

Agency cd: USGS Site no: 390550094355001

Site name: T49N R33W 06DBC3

Latitude: 390550 Longitude: 0943550 Dec lat: 39.09722664 Dec Ion: -94.5974562 Coor meth: S NAD27 Coor accr: Latlong datum: Dec latlong datum: NAD83 District: 29 State: 29 County: 095

Country: US Land net: SWNWSES06 T49N R33W 5

Location map: KANSAS CITY Map scale: 24000

Altitude: 749.6

Altitude method: Level or other surveying method

Altitude accuracy: 0.1

Altitude datum: National Geodetic Vertical Datum of 1929

Hydrologic: Lower Kansas, Missouri. Area = 1640 sq.mi.

Topographic: Flood plain

Site type: Ground-water other than Spring Date construction: Not Reported

Date inventoried: Not Reported Mean greenwich time offset: CST

Local standard time flag: Y

Type of ground water site: Test hole, not completed as a well

Aquifer Type: Not Reported

Aquifer: Not Reported

Well depth: Not Reported Hole depth: 23

Source of depth data: Not Reported
Project number: 452908100
Pool time data flow.

Real time data flag: Not Reported Daily flow data begin date: Not Reported Daily flow data end date: Not Reported Daily flow data count: Not Reported Peak flow data begin date: Not Reported Peak flow data end date: Not Reported Peak flow data count: Not Reported Water quality data begin date: Not Reported Water quality data end date:Not Reported Water quality data count: Not Reported Ground water data end date: Ground water data begin date: Not Reported Not Reported

Ground water data count: Not Reported

Ground-water levels, Number of Measurements: 0

NNW 1/2 - 1 Mile Lower

FED USGS USGS2626875

Agency cd: USGS Site no: 390551094355101

Site name: T49N R33W 06DBC4

Latitude: 390551 Longitude: 0943551

Dec lat: 39.09750441 Dec Ion: -94.59773399 Coor meth: М S Latlong datum: NAD27 Coor accr: Dec latlong datum: NAD83 District: 29 29 County: 095

Country: US Land net: SWNWSES06 T49N R33W 5

Location map: KANSAS CITY Map scale: 24000

Altitude: 749.0

Altitude method: Level or other surveying method

Altitude accuracy: 0.1

Altitude datum: National Geodetic Vertical Datum of 1929

Hydrologic: Lower Kansas, Missouri. Area = 1640 sq.mi.

Topographic: Flood plain

Site type: Ground-water other than Spring Date construction: Not Reported

Date inventoried: Not Reported Mean greenwich time offset: CST

Local standard time flag: Y

Type of ground water site: Test hole, not completed as a well

Aquifer Type: Not Reported

Aquifer: Not Reported

Well depth: Not Reported Hole depth: 56

Source of depth data: Not Reported Project number: 452908100

Real time data flag: Not Reported Daily flow data begin date: Not Reported Daily flow data end date: Not Reported Daily flow data count: Not Reported Peak flow data begin date: Not Reported Peak flow data end date: Not Reported Peak flow data count: Not Reported Water quality data begin date: Not Reported Water quality data end date:Not Reported Water quality data count: Not Reported Ground water data begin date: Not Reported Ground water data end date: Not Reported

Ground water data count: Not Reported

Ground-water levels, Number of Measurements: 0

B6
NNW
FED USGS USGS2626883
1/2 - 1 Mile

Dec lat:

Lower

Agency cd: USGS Site no: 390552094355701

Site name: T49N R33W 06CAD

Latitude: 390552 Longitude: 0943557

 Dec Ion:
 -94.5994007
 Coor meth:
 M

 Coor accr:
 S
 Latlong datum:
 NAD27

 Dec latlong datum:
 NAD83
 District:
 29

 State:
 20
 County:
 209

Country: US Land net: SENESWS06 T49N R33W 5

Location map: KANSAS CITY Map scale: 24000

Altitude: 750.2

Altitude method: Level or other surveying method

Altitude accuracy: 0.1

Altitude datum: National Geodetic Vertical Datum of 1929

Hydrologic: Lower Kansas, Missouri. Area = 1640 sq.mi.

Topographic: Flood plain

Site type: Ground-water other than Spring Date construction: Not Reported

Date inventoried: Not Reported Mean greenwich time offset: CST

39.09778219

Local standard time flag: Y

Type of ground water site: Test hole, not completed as a well

Aquifer Type: Not Reported Aquifer: Not Reported

Well depth: Not Reported Hole depth: 67.2

Source of depth data: Not Reported Project number: 452908100

Real time data flag: Not Reported Daily flow data begin date: Not Reported Daily flow data end date: Not Reported Daily flow data count: Not Reported Peak flow data begin date: Peak flow data end date: Not Reported Not Reported Peak flow data count: Not Reported Water quality data begin date: Not Reported Water quality data end date:Not Reported Water quality data count: Not Reported Ground water data begin date: Not Reported Ground water data end date: Not Reported

Ground water data count: Not Reported

Ground-water levels, Number of Measurements: 0

B7
NNW
FED USGS USGS2626890
1/2 - 1 Mile

Lower

Agency cd: USGS Site no: 390553094360101

Site name: T49N R33W 06CAC4

Latitude: 390553

Longitude: 0943601 Dec lat: 39.09805996

 Dec Ion:
 -94.60051184
 Coor meth:
 M

 Coor accr:
 S
 Latlong datum:
 NAD27

 Dec latlong datum:
 NAD83
 District:
 29

 State:
 20
 County:
 209

Country: US Land net: SWNESWS06 T49N R33W 5

Location map: KANSAS CITY Map scale: 24000

Altitude: 748.7

Altitude method: Level or other surveying method

Altitude accuracy: 0.1

Altitude datum: National Geodetic Vertical Datum of 1929

Hydrologic: Lower Kansas. Kansas, Missouri. Area = 1640 sq.mi.

Topographic: Flood plain

Site type: Ground-water other than Spring Date construction: Not Reported

Date inventoried: Not Reported Mean greenwich time offset: CST

Local standard time flag: Y

Type of ground water site: Test hole, not completed as a well

Aquifer Type: Not Reported

Aquifer: Not Reported

Well depth: Not Reported Hole depth: 62.5

Source of depth data: Not Reported

Project number: 452908100

Not Reported Real time data flag: Not Reported Daily flow data begin date: Daily flow data end date: Not Reported Daily flow data count: Not Reported Peak flow data begin date: Not Reported Peak flow data end date: Not Reported Peak flow data count: Not Reported Water quality data begin date: Not Reported Water quality data end date: Not Reported Water quality data count: Not Reported Ground water data begin date: Not Reported Ground water data end date: Not Reported

Ground water data count: Not Reported

Ground-water levels, Number of Measurements: 0

Map ID Direction Distance

Elevation Database EDR ID Number

1/2 - 1 Mile Lower

Agency cd: USGS Site no: 390554094360501

Site name: T49N R33W 06CAC2

Latitude: 390554

Longitude: 0943605 Dec lat: 39.09833773 Dec Ion: -94.60162299 Coor meth: Μ Coor accr: S Latlong datum: NAD27 Dec latlong datum: NAD83 District: 29 209 20 County: State:

Country: US Land net: SWNESWS06 T49N R33W 5

Location map: KANSAS CITY Map scale: 24000

Altitude: 747.7

Altitude method: Level or other surveying method

Altitude accuracy: 0.1

Altitude datum: National Geodetic Vertical Datum of 1929

Hydrologic: Lower Kansas, Missouri. Area = 1640 sq.mi.

Topographic: Flood plain

Site type: Ground-water other than Spring Date construction: Not Reported

Date inventoried: Not Reported Mean greenwich time offset: CST

Local standard time flag: Y

Type of ground water site: Test hole, not completed as a well

Aquifer Type: Not Reported Aquifer: Not Reported

Well depth: Not Reported Hole depth: 63.5

Source of depth data: Not Reported Project number: 452908100

Daily flow data begin date: Not Reported Real time data flag: Not Reported Daily flow data end date: Not Reported Daily flow data count: Not Reported Peak flow data begin date: Not Reported Peak flow data end date: Not Reported Peak flow data count: Not Reported Water quality data begin date: Not Reported Water quality data count: Water quality data end date:Not Reported Not Reported Ground water data begin date: Not Reported Ground water data end date: Not Reported

Ground water data count: Not Reported

Ground-water levels, Number of Measurements: 0

C9
NW FED USGS USGS2626681

1/2 - 1 Mile Lower

Agency cd: USGS Site no: 390554094360801

Site name: T49N R33W 06CAC3

Latitude: 390554

Longitude: 0943608 Dec lat: 39.09833773

Dec Ion: -94.60245634 Coor meth: М NAD27 Coor accr: S Latlong datum: NAD83 District: 29 Dec latlong datum: State: 20 County: 209

Country: US Land net: SWNESWS06 T49N R33W 5

Location map: KANSAS CITY Map scale: 24000

Altitude: 748.0

Altitude method: Level or other surveying method

Altitude accuracy: 0.1

Altitude datum: National Geodetic Vertical Datum of 1929

Hydrologic: Lower Kansas, Missouri. Area = 1640 sq.mi.

Topographic: Flood plain

Site type: Ground-water other than Spring Date construction: Not Reported

Date inventoried: Not Reported Mean greenwich time offset: CST

Local standard time flag: Y

Type of ground water site: Test hole, not completed as a well

Aquifer Type: Not Reported Aquifer: Not Reported

Well depth: Not Reported Hole depth: 66.5

Source of depth data: Not Reported Project number: 452908100

Real time data flag: Not Reported Daily flow data begin date: Not Reported Daily flow data end date: Not Reported Daily flow data count: Not Reported Not Reported Peak flow data begin date: Not Reported Peak flow data end date: Peak flow data count: Not Reported Water quality data begin date: Not Reported Water quality data end date: Not Reported Water quality data count: Not Reported Ground water data end date: Not Reported Ground water data begin date: Not Reported

Ground water data count: Not Reported

Ground-water levels, Number of Measurements: 0

D10
WNW FED USGS USGS2626827
1/2 - 1 Mile

Lower

Agency cd: USGS Site no: 390534094362701

Site name: T11S R25E 14CBA5

Latitude: 390534

Longitude: 0943627 Dec lat: 39.09278225 Dec Ion: -94.60773428 Coor meth: M Coor accr: S Latlong datum: NAD27 Dec latlong datum: NAD83 District: 29

State: 20 County: 209

Country: US Land net: NENWSWS14 T11S R25E 5

Location map: KANSAS CITY Map scale: 24000

Altitude: 753.8

Altitude method: Level or other surveying method

Altitude accuracy: 0.1

Altitude datum: National Geodetic Vertical Datum of 1929

Hydrologic: Lower Kansas, Missouri. Area = 1640 sq.mi.

Topographic: Flood plain

Site type: Ground-water other than Spring Date construction: Not Reported

Date inventoried: Not Reported Mean greenwich time offset: CST

Local standard time flag: Y

Type of ground water site: Single well, other than collector or Ranney type

Aquifer Type: Not Reported

Aquifer: Not Reported

Well depth: 76 Hole depth: 76

Source of depth data: Not Reported

Project number: 452908100

Real time data flag: Not Reported Daily flow data begin date: Not Reported Daily flow data end date: Not Reported Daily flow data count: Not Reported Peak flow data begin date: Not Reported Peak flow data end date: Not Reported

Peak flow data count:Not ReportedWater quality data begin date:Not ReportedWater quality data end date:Not ReportedWater quality data count:Not ReportedGround water data begin date: Not ReportedGround water data end date:Not Reported

Ground water data count: Not Reported

Ground-water levels, Number of Measurements: 0

NW FED USGS USGS2626686

1/2 - 1 Mile Lower

Agency cd: USGS Site no: 390555094361201

Site name: T49N R33W 06CBA3

Latitude: 390555 Longitude: 0943612 Dec lat: 39.0986155 Dec Ion: -94.60356749 Coor meth: S NAD27 Coor accr: Latlong datum: Dec latlong datum: NAD83 District: 29 State: 20 County: 209

Country: US Land net: NENWSWS06 T49N R33W 5

Location map: KANSAS CITY Map scale: 24000

Altitude: 749.3

Altitude method: Level or other surveying method

Altitude accuracy: 0.1

Altitude datum: National Geodetic Vertical Datum of 1929

Hydrologic: Lower Kansas, Missouri. Area = 1640 sq.mi.

Topographic: Flood plain

Site type: Ground-water other than Spring Date construction: Not Reported

Date inventoried: Not Reported Mean greenwich time offset: CST

Local standard time flag: Y

Type of ground water site: Test hole, not completed as a well

Aquifer Type: Not Reported Aquifer: Not Reported

Well depth: Not Reported Hole depth: 65.8

Source of depth data: Not Reported 452908100

Real time data flag: Not Reported Daily flow data begin date: Not Reported Daily flow data end date: Not Reported Daily flow data count: Not Reported Peak flow data begin date: Not Reported Peak flow data end date: Not Reported Peak flow data count: Not Reported Water quality data begin date: Not Reported Water quality data end date:Not Reported Water quality data count: Not Reported Ground water data end date: Ground water data begin date: Not Reported Not Reported

Ground water data count: Not Reported

Ground-water levels, Number of Measurements: 0

D12

WNW 1/2 - 1 Mile Lower FED USGS USGS2626828

USGS Agency cd: Site no: 390536094362801

Site name: T11S R25E 14CBA2

Latitude: 390536 Longitude: 0943628

Dec lat: 39.0933378 Dec Ion: -94.60801207 Coor meth: М S Latlong datum: NAD27 Coor accr: Dec latlong datum: NAD83 District: 29 20 County: 209

NENWSWS14 T11S R25E 5 US Country: Land net:

Location map: KANSAS CITY Map scale: 24000

Altitude: 752.1

Altitude method: Level or other surveying method

Altitude accuracy: 0.1

Altitude datum: National Geodetic Vertical Datum of 1929

Lower Kansas, Kansas, Missouri. Area = 1640 sq.mi. Hydrologic:

Topographic: Flood plain

Site type: Ground-water other than Spring Date construction: Not Reported

Date inventoried: Not Reported Mean greenwich time offset: **CST** 

Local standard time flag:

Type of ground water site: Single well, other than collector or Ranney type

Aquifer Type: Not Reported

Aquifer: Not Reported

Well depth: 100 Hole depth: 100

Source of depth data: Not Reported Project number: 452908100

Real time data flag: Not Reported Daily flow data begin date: Not Reported Daily flow data end date: Not Reported Daily flow data count: Not Reported Peak flow data begin date: Not Reported Peak flow data end date: Not Reported Peak flow data count: Not Reported Water quality data begin date: Not Reported Water quality data end date:Not Reported Water quality data count: Not Reported Ground water data begin date: Not Reported Ground water data end date: Not Reported

Ground water data count: Not Reported

Ground-water levels, Number of Measurements: 0

13 **FED USGS** USGS2626746 North

1/2 - 1 Mile Lower

> Agency cd: **USGS** Site no: 390605094354801

T49N R33W 06BDD Site name:

Latitude: 390605

Longitude: 0943548 Dec lat: 39.10139325 Dec Ion: -94.59690062 Coor meth:

Coor accr: S Latlong datum: NAD27 Dec latlong datum: NAD83 29 District: 095 County: State: 29

SESENWS06 T49N R33W 5 Country: US Land net:

Location map: KANSAS CITY Map scale: 24000

Altitude: 750.4

Altitude method: Level or other surveying method

Altitude accuracy: 0.1

National Geodetic Vertical Datum of 1929 Altitude datum:

Hydrologic: Lower Kansas. Kansas, Missouri. Area = 1640 sq.mi.

Topographic: Flood plain

Site type: Ground-water other than Spring Date construction: Not Reported

Not Reported Date inventoried: Mean greenwich time offset: CST

Local standard time flag: Y

Type of ground water site: Test hole, not completed as a well

Aquifer Type: Not Reported Aquifer: Not Reported

Well depth: Not Reported Hole depth: 66

Source of depth data: Not Reported Project number: 452908100

Real time data flag: Not Reported Daily flow data begin date: Not Reported Daily flow data end date: Not Reported Daily flow data count: Not Reported Peak flow data begin date: Not Reported Peak flow data end date: Not Reported Peak flow data count: Not Reported Water quality data begin date: Not Reported Water quality data end date:Not Reported Water quality data count: Not Reported Ground water data begin date: Not Reported Ground water data end date: Not Reported

Ground water data count: Not Reported

Ground-water levels, Number of Measurements: 0

F14
WNW FED USGS USGS2626833
1/2 - 1 Mile

Lower

Agency cd: USGS Site no: 390539094362901

Site name: T11S R25E 14CBA3

Latitude: 390539

Longitude: 0943629 Dec lat: 39.09417112

 Dec Ion:
 -94.60828985
 Coor meth:
 M

 Coor accr:
 S
 Latlong datum:
 NAD27

 Dec latlong datum:
 NAD83
 District:
 29

 State:
 20
 County:
 209

Country: US Land net: NENWSWS14 T11S R25E 5

Location map: KANSAS CITY Map scale: 24000

Altitude: 749.4

Altitude method: Level or other surveying method

Altitude accuracy: 0.1

Altitude datum: National Geodetic Vertical Datum of 1929

Hydrologic: Lower Kansas. Kansas, Missouri. Area = 1640 sq.mi.

Topographic: Flood plain

Site type: Ground-water other than Spring Date construction: Not Reported

Date inventoried: Not Reported Mean greenwich time offset: CST

Local standard time flag: Y

Type of ground water site: Single well, other than collector or Ranney type

Aquifer Type: Not Reported

Aquifer: Not Reported

Well depth: 102 Hole depth: 102

Source of depth data: Not Reported

Project number: 452908100

Not Reported Not Reported Real time data flag: Daily flow data begin date: Daily flow data end date: Not Reported Daily flow data count: Not Reported Peak flow data begin date: Not Reported Peak flow data end date: Not Reported Peak flow data count: Not Reported Water quality data begin date: Not Reported Water quality data end date: Not Reported Water quality data count: Not Reported Ground water data begin date: Not Reported Ground water data end date: Not Reported

Ground water data count: Not Reported

Ground-water levels, Number of Measurements: 0

Map ID Direction Distance

Elevation Database EDR ID Number

E15 NW FED USGS USGS2626693

1/2 - 1 Mile Lower

Agency cd: USGS Site no: 390556094361601

Site name: T49N R33W 06CBA2

Latitude: 390556

Longitude: 0943616 Dec lat: 39.09889327 Dec Ion: -94.60467863 Coor meth: Μ Coor accr: S Latlong datum: NAD27 Dec latlong datum: NAD83 District: 29 209 20 County: State:

Country: US Land net: NENWSWS06 T49N R33W 5

Location map: KANSAS CITY Map scale: 24000

Altitude: 749.2

Altitude method: Level or other surveying method

Altitude accuracy: 0.1

Altitude datum: National Geodetic Vertical Datum of 1929

Hydrologic: Lower Kansas, Missouri. Area = 1640 sq.mi.

Topographic: Flood plain

Site type: Ground-water other than Spring Date construction: Not Reported

Date inventoried: Not Reported Mean greenwich time offset: CST

Local standard time flag: Y

Type of ground water site: Test hole, not completed as a well

Aquifer Type: Not Reported Aquifer: Not Reported

Well depth: Not Reported Hole depth: 65

Source of depth data: Not Reported Project number: 452908100

Daily flow data begin date: Not Reported Real time data flag: Not Reported Daily flow data end date: Not Reported Daily flow data count: Not Reported Peak flow data begin date: Not Reported Peak flow data end date: Not Reported Peak flow data count: Not Reported Water quality data begin date: Not Reported Water quality data count: Water quality data end date:Not Reported Not Reported Ground water data begin date: Not Reported Ground water data end date: Not Reported

Ground water data count: Not Reported

Ground-water levels, Number of Measurements: 0

F16 WNW FED USGS USGS2626839

1/2 - 1 Mile Lower

Agency cd: USGS Site no: 390541094363001

Site name: T11S R25E 14CBA4

Latitude: 390541

Longitude: 0943630 Dec lat: 39.09472667

-94.60856764 Dec Ion: Coor meth: М NAD27 Coor accr: S Latlong datum: NAD83 District: 29 Dec latlong datum: State: 20 County: 209

Country: US Land net: NENWSWS14 T11S R25E 5

Location map: KANSAS CITY Map scale: 24000

747.8 Altitude:

Altitude method: Level or other surveying method

Altitude accuracy:

Altitude datum: National Geodetic Vertical Datum of 1929

Hydrologic: Lower Kansas. Kansas, Missouri. Area = 1640 sq.mi.

Topographic: Flood plain

Site type: Ground-water other than Spring Date construction: Not Reported

Date inventoried: Not Reported Mean greenwich time offset: CST

Local standard time flag:

Type of ground water site: Single well, other than collector or Ranney type

Aquifer Type: Not Reported Aquifer: Not Reported

Well depth: 98.1 Hole depth: 98.1

Source of depth data: Not Reported 452908100 Project number:

Real time data flag: Not Reported Daily flow data begin date: Not Reported Daily flow data end date: Not Reported Daily flow data count: Not Reported Not Reported Peak flow data begin date: Not Reported Peak flow data end date: Peak flow data count: Not Reported Water quality data begin date: Not Reported Water quality data end date: Not Reported Water quality data count: Not Reported Ground water data end date: Not Reported Ground water data begin date: Not Reported

Ground water data count: Not Reported

Ground-water levels, Number of Measurements: 0

G17 **FED USGS** USGS2626813 1/2 - 1 Mile

Lower

**USGS** Agency cd: Site no: 390524094363501

Site name: T11S R25E 14CCB3

Latitude: 390524

0943635 Longitude: Dec lat: 39.09000451 Dec Ion: -94.60995657 Coor meth: M Coor accr: S Latlong datum: NAD27 Dec latlong datum: NAD83 District: 29

State: 20 County: 209

Country: US Land net: NWSWSWS14 T11S R25E 5

Location map: KANSAS CITY Map scale: 24000

Altitude: 754.8

Altitude method: Level or other surveying method

Altitude accuracy: 0.1

Altitude datum: National Geodetic Vertical Datum of 1929

Hydrologic: Lower Kansas, Kansas, Missouri. Area = 1640 sq.mi.

Topographic: Flood plain

Site type: Ground-water other than Spring Date construction: Not Reported

Not Reported Date inventoried: Mean greenwich time offset: **CST** 

Local standard time flag:

Type of ground water site: Single well, other than collector or Ranney type

Aquifer Type: Not Reported

Aquifer: Not Reported

Well depth: 100.4 Hole depth: 100.4

Source of depth data: Not Reported Project number: 452908100

Real time data flag: Not Reported Not Reported

Daily flow data begin date: Not Reported Daily flow data end date: Daily flow data count: Not Reported Peak flow data begin date: Not Reported Peak flow data end date: Not Reported

Peak flow data count:Not ReportedWater quality data begin date:Not ReportedWater quality data end date:Not ReportedWater quality data count:Not ReportedGround water data begin date: Not ReportedGround water data end date:Not Reported

Ground water data count: Not Reported

Ground-water levels, Number of Measurements: 0

G18
West FED USGS USGS2626805

1/2 - 1 Mile Lower

Agency cd: USGS Site no: 390523094363501

Site name: T11S R25E 14CCB2

Latitude: 390523 Longitude: 0943635 Dec lat: 39.08972674 Dec Ion: -94.60995657 Coor meth: S NAD27 Coor accr: Latlong datum: Dec latlong datum: NAD83 District: 29 State: 20 County: 209

Country: US Land net: NWSWSWS14 T11S R25E 5

Location map: KANSAS CITY Map scale: 24000

Altitude: 754.8

Altitude method: Level or other surveying method

Altitude accuracy: 0.1

Altitude datum: National Geodetic Vertical Datum of 1929

Hydrologic: Lower Kansas, Missouri. Area = 1640 sq.mi.

Topographic: Flood plain

Site type: Ground-water other than Spring Date construction: Not Reported

Date inventoried: Not Reported Mean greenwich time offset: CST

Local standard time flag: Y

Type of ground water site: Single well, other than collector or Ranney type

Aquifer Type: Not Reported

Aquifer: Not Reported

Well depth: 99.6 Hole depth: 99.6

Source of depth data: Not Reported Project number: 452908100

Real time data flag: Not Reported Daily flow data begin date: Not Reported Daily flow data end date: Not Reported Daily flow data count: Not Reported Peak flow data begin date: Not Reported Peak flow data end date: Not Reported Peak flow data count: Not Reported Water quality data begin date: Not Reported Water quality data end date:Not Reported Water quality data count: Not Reported Ground water data end date: Ground water data begin date: Not Reported Not Reported

Ground water data count: Not Reported

Ground-water levels, Number of Measurements: 0

F19 WNW 1/2 - 1 Mile Lower

FED USGS USGS2626842

Agency cd: USGS Site no: 390542094363101

Site name: T11S R25E 14BCD4

Latitude: 390542 Longitude: 0943631

39.09500444 Dec lat: Dec Ion: -94.60884542 Coor meth: М S Latlong datum: NAD27 Coor accr: Dec latlong datum: NAD83 District: 29 20 County: 209

Country: US Land net: SESWNWS14 T11S R25E 5

Location map: KANSAS CITY Map scale: 24000

Altitude: 746.2

Altitude method: Level or other surveying method

Altitude accuracy: 0.1

Altitude datum: National Geodetic Vertical Datum of 1929

Hydrologic: Lower Kansas, Missouri. Area = 1640 sq.mi.

Topographic: Flood plain

Site type: Ground-water other than Spring Date construction: Not Reported

Date inventoried: Not Reported Mean greenwich time offset: CST

Local standard time flag:

Type of ground water site: Single well, other than collector or Ranney type

Aquifer Type: Not Reported

Aquifer: Not Reported

Well depth: 87.8 Hole depth: 87.8

Source of depth data: Not Reported Project number: 452908100

Real time data flag: Not Reported Daily flow data begin date: Not Reported Daily flow data end date: Not Reported Daily flow data count: Not Reported Peak flow data begin date: Not Reported Peak flow data end date: Not Reported Peak flow data count: Not Reported Water quality data begin date: Not Reported Water quality data end date:Not Reported Water quality data count: Not Reported Ground water data begin date: Not Reported Ground water data end date: Not Reported

Ground water data count: Not Reported

Ground-water levels, Number of Measurements: 0

H20 NW FED USGS USGS2626694

1/2 - 1 Mile Lower

Agency cd: USGS Site no: 390556094361901

Site name: 11S 25E 14ABA 01

Latitude: 390556 Longitude: 0943619

Dec lat: 39.09889327 Dec Ion: -94.60551199 Coor meth: Coor accr: Latlong datum: NAD27 Dec latlong datum: NAD83 20 District: 209 County: State: 20

Country: US Land net: NENWNES14 T11S R25E 6

Location map: Not Reported Map scale: Not Reported

Altitude: 750.00

Altitude method: Level or other surveying method

Altitude accuracy: 1.

Altitude datum: National Geodetic Vertical Datum of 1929

Hydrologic: Lower Kansas, Missouri. Area = 1640 sq.mi.

Topographic: Valley flat

Site type: Ground-water other than Spring Date construction: Not Reported

Date inventoried: Not Reported Mean greenwich time offset: CST

Local standard time flag: Y

Type of ground water site: Single well, other than collector or Ranney type

Aquifer Type: Not Reported Aquifer: Not Reported

Well depth: 67.0 Hole depth: Not Reported

Source of depth data: Not Reported Project number: Not Reported

Real time data flag: 0 Daily flow data begin date: 0000-00-00

Daily flow data end date: 0000-00-00 Daily flow data count: 0

Peak flow data begin date: 0000-00-00 Peak flow data end date: 0000-00-00 Water quality data begin date: 0000-00-00

Water quality data end date:0000-00-00 Water quality data count: 0

Ground water data begin date: 1944-07-01 Ground water data end date: 1944-07-01

Ground water data count: 1

Ground-water levels, Number of Measurements: 1

Feet below Feet to
Date Surface Sealevel

1944-07-01 24.20

G21
West FED USGS USGS2626803
1/2 - 1 Mile
Lower

Agency cd: USGS Site no: 390522094363601

Site name: T11S R25E 14CCB4

Latitude: 390522

 Longitude:
 0943636
 Dec lat:
 39.08944897

 Dec lon:
 -94.61023436
 Coor meth:
 M

 Coor accr:
 S
 Latlong datum:
 NAD27

 Dec latlong datum:
 NAD83
 District:
 29

 State:
 20
 County:
 209

Country: US Land net: NWSWSWS14 T11S R25E 5

Location map: KANSAS CITY Map scale: 24000

Altitude: 756.4

Altitude method: Level or other surveying method

Altitude accuracy: 0.1

Altitude datum: National Geodetic Vertical Datum of 1929

Hydrologic: Lower Kansas, Missouri. Area = 1640 sq.mi.

Topographic: Flood plain

Site type: Ground-water other than Spring Date construction: Not Reported

Date inventoried: Not Reported Mean greenwich time offset: CST

Local standard time flag: Y

Type of ground water site: Single well, other than collector or Ranney type

Aquifer Type: Not Reported

Aquifer: Not Reported

Well depth: 102 Hole depth: 102

Source of depth data: Not Reported

Project number: 452908100

Not Reported Real time data flag: Not Reported Daily flow data begin date: Daily flow data end date: Not Reported Daily flow data count: Not Reported Peak flow data begin date: Not Reported Peak flow data end date: Not Reported Peak flow data count: Not Reported Water quality data begin date: Not Reported Water quality data end date:Not Reported Water quality data count: Not Reported Ground water data begin date: Not Reported Ground water data end date: Not Reported

Ground water data count: Not Reported

Ground-water levels, Number of Measurements: 0

Map ID Direction Distance

Elevation Database EDR ID Number

G22 West FED USGS USGS2626801 1/2 - 1 Mile

Lower

Agency cd: USGS Site no: 390521094363601

Site name: T11S R25E 14CCC5

Latitude: 390521

Longitude: 0943636 Dec lat: 39.08917119 Dec Ion: -94.61023436 Coor meth: Coor accr: S Latlong datum: NAD27 Dec latlong datum: NAD83 District: 29 209 20 County: State:

Country: US Land net: SWSWSWS14 T11S R25E 5

Location map: KANSAS CITY Map scale: 24000

Altitude: 756.4

Altitude method: Level or other surveying method

Altitude accuracy: 0.1

Altitude datum: National Geodetic Vertical Datum of 1929

Hydrologic: Lower Kansas, Missouri. Area = 1640 sq.mi.

Topographic: Flood plain

Site type: Ground-water other than Spring Date construction: Not Reported

Date inventoried: Not Reported Mean greenwich time offset: CST

Local standard time flag: Y

Type of ground water site: Single well, other than collector or Ranney type

Aquifer Type: Not Reported

Aquifer: Not Reported

Well depth: 101.3 Hole depth: 101.3

Source of depth data: Not Reported Project number: 452908100

Daily flow data begin date: Not Reported Real time data flag: Not Reported Daily flow data end date: Not Reported Daily flow data count: Not Reported Peak flow data begin date: Not Reported Peak flow data end date: Not Reported Peak flow data count: Not Reported Water quality data begin date: Not Reported Water quality data end date:Not Reported Water quality data count: Not Reported Ground water data begin date: Not Reported Ground water data end date: Not Reported

Ground water data count: Not Reported

Ground-water levels, Number of Measurements: 0

I23
West FED USGS USGS2626795

1/2 - 1 Mile Lower

Agency cd: USGS Site no: 390520094363601

Site name: T11S R25E 14CCC4

Latitude: 390520

Longitude: 0943636 Dec lat: 39.08889342

Dec Ion: -94.61023436 Coor meth: М NAD27 Coor accr: S Latlong datum: NAD83 District: 29 Dec latlong datum: State: 20 County: 209

Country: US Land net: SWSWSWS14 T11S R25E 5

Location map: KANSAS CITY Map scale: 24000

Altitude: 756.1

Altitude method: Level or other surveying method

Altitude accuracy: 0.1

Altitude datum: National Geodetic Vertical Datum of 1929

Hydrologic: Lower Kansas, Missouri. Area = 1640 sq.mi.

Topographic: Flood plain

Site type: Ground-water other than Spring Date construction: Not Reported

Date inventoried: Not Reported Mean greenwich time offset: CST

Local standard time flag: Y

Type of ground water site: Single well, other than collector or Ranney type

Aquifer Type: Not Reported Aquifer: Not Reported

Well depth: 101.5 Hole depth: 101.5

Source of depth data: Not Reported Project number: 452908100

Real time data flag: Not Reported Daily flow data begin date: Not Reported Daily flow data end date: Not Reported Daily flow data count: Not Reported Not Reported Peak flow data begin date: Not Reported Peak flow data end date: Peak flow data count: Not Reported Water quality data begin date: Not Reported Water quality data end date: Not Reported Water quality data count: Not Reported Ground water data end date: Not Reported Ground water data begin date: Not Reported

Ground water data count: Not Reported

Ground-water levels, Number of Measurements: 0

H24 NW FED USGS USGS2626695

1/2 - 1 Mile Lower

Agency cd: USGS Site no: 390556094362001

Site name: T49N R33W 06CBB4

Latitude: 390556

 Longitude:
 0943620
 Dec lat:
 39.09889327

 Dec lon:
 -94.60578977
 Coor meth:
 M

 Dec Ion.
 194,00370977
 Coof meth.
 IM

 Coor accr:
 S
 Latlong datum:
 NAD27

 Dec latlong datum:
 NAD83
 District:
 29

 State:
 20
 County:
 209

Country: US Land net: NWNWSWS06 T49N R33W 5

Location map: KANSAS CITY Map scale: 24000

Altitude: 743.9

Altitude method: Level or other surveying method

Altitude accuracy: 0.1

Altitude datum: National Geodetic Vertical Datum of 1929

Hydrologic: Lower Kansas, Missouri. Area = 1640 sq.mi.

Topographic: Flood plain

Site type: Ground-water other than Spring Date construction: Not Reported

Date inventoried: Not Reported Mean greenwich time offset: CST

Local standard time flag: Y

Type of ground water site: Test hole, not completed as a well

Aquifer Type: Not Reported Aquifer: Not Reported

Well depth: Not Reported Hole depth: 62.8

Source of depth data: Not Reported

Project number: 452908100

Real time data flag: Not Reported Daily flow data begin date: Not Reported Daily flow data end date: Not Reported Daily flow data count: Not Reported Peak flow data begin date: Not Reported Peak flow data end date: Not Reported

Peak flow data count:Not ReportedWater quality data begin date:Not ReportedWater quality data end date:Not ReportedWater quality data count:Not ReportedGround water data begin date: Not ReportedGround water data end date:Not Reported

Ground water data count: Not Reported

Ground-water levels, Number of Measurements: 0

125
West FED USGS USGS2626789

1/2 - 1 Mile Lower

Agency cd: USGS Site no: 390519094363601

Site name: T11S R25E 14CCC3

Latitude: 390519 Longitude: 0943636 Dec lat: 39.08861564 Dec Ion: -94.61023436 Coor meth: S NAD27 Coor accr: Latlong datum: Dec latlong datum: NAD83 District: 29 State: 20 County: 209

Country: US Land net: SWSWSWS14 T11S R25E 5

Location map: KANSAS CITY Map scale: 24000

Altitude: 754.7

Altitude method: Level or other surveying method

Altitude accuracy: 0.1

Altitude datum: National Geodetic Vertical Datum of 1929

Hydrologic: Lower Kansas, Missouri. Area = 1640 sq.mi.

Topographic: Flood plain

Site type: Ground-water other than Spring Date construction: Not Reported

Date inventoried: Not Reported Mean greenwich time offset: CST

Local standard time flag: Y

Type of ground water site: Single well, other than collector or Ranney type

Aquifer Type: Not Reported Aquifer: Not Reported

Well depth: 99.9 Hole depth: 99.9

Source of depth data: Not Reported Project number: 452908100

Real time data flag: Not Reported Daily flow data begin date: Not Reported Daily flow data end date: Not Reported Daily flow data count: Not Reported Peak flow data begin date: Not Reported Peak flow data end date: Not Reported Peak flow data count: Not Reported Water quality data begin date: Not Reported Water quality data end date:Not Reported Water quality data count: Not Reported Ground water data end date: Ground water data begin date: Not Reported Not Reported

Ground water data count: Not Reported

Ground-water levels, Number of Measurements: 0

I26
West FED USGS USGS2626990

1/2 - 1 Mile Lower

USGS Agency cd: Site no: 390518094363601

Site name: T11S R25E 14CCC2

Latitude: 390518 Longitude: 0943636

39.08833787 Dec lat: Dec Ion: -94.61023436 Coor meth: М NAD27 S Latlong datum: Coor accr: Dec latlong datum: NAD83 District: 29 20 County: 209

SWSWSWS14 T11S R25E 5 US Country: Land net:

Location map: KANSAS CITY Map scale: 24000

Altitude: 756.6

Altitude method: Level or other surveying method 0.1

Altitude accuracy:

Altitude datum: National Geodetic Vertical Datum of 1929

Lower Kansas, Kansas, Missouri. Area = 1640 sq.mi. Hydrologic:

Topographic: Flood plain

Site type: Ground-water other than Spring Date construction: Not Reported

Date inventoried: Not Reported Mean greenwich time offset: **CST** 

Local standard time flag:

Type of ground water site: Single well, other than collector or Ranney type

Aquifer Type: Not Reported

Aquifer: Not Reported

Well depth: 97 Hole depth: 97

Source of depth data: Not Reported Project number: 452908100

Real time data flag: Not Reported Daily flow data begin date: Not Reported Daily flow data end date: Not Reported Daily flow data count: Not Reported Peak flow data begin date: Not Reported Peak flow data end date: Not Reported Peak flow data count: Not Reported Water quality data begin date: Not Reported Water quality data end date:Not Reported Water quality data count: Not Reported Ground water data begin date: Not Reported Ground water data end date: Not Reported

Ground water data count: Not Reported

Ground-water levels, Number of Measurements: 0

J27 WNW **FED USGS** USGS2626850 1/2 - 1 Mile

Lower

Agency cd: **USGS** Site no: 390544094363201

T11S R25E 14BCD2 Site name:

Latitude: 390544 Longitude: 0943632

Dec lat: 39.09555999 Dec Ion: -94.60912321 Coor meth: Coor accr: S Latlong datum: NAD27 Dec latlong datum: NAD83 29 District: 209 County: State: 20

SESWNWS14 T11S R25E 5 Country: US Land net:

Location map: KANSAS CITY Map scale: 24000

Altitude: 744.3

Altitude method: Level or other surveying method

Altitude accuracy: 0.1

National Geodetic Vertical Datum of 1929 Altitude datum:

Hydrologic: Lower Kansas. Kansas, Missouri. Area = 1640 sq.mi.

Topographic: Flood plain

Site type: Ground-water other than Spring Date construction: Not Reported

Date inventoried: Not Reported Mean greenwich time offset: CST

Local standard time flag:

Type of ground water site: Single well, other than collector or Ranney type

Aquifer Type: Not Reported Not Reported

Aquifer:

Well depth: 83.9 Hole depth: 83.9

Source of depth data: Not Reported Project number: 452908100

Real time data flag: Not Reported Daily flow data begin date: Not Reported Daily flow data end date: Not Reported Daily flow data count: Not Reported Peak flow data begin date: Not Reported Peak flow data end date: Not Reported Peak flow data count: Not Reported Water quality data begin date: Not Reported Water quality data end date:Not Reported Water quality data count: Not Reported Ground water data begin date: Not Reported Ground water data end date: Not Reported

Ground water data count: Not Reported

Ground-water levels, Number of Measurements: 0

K28 **FED USGS** USGS2626974 West

1/2 - 1 Mile Lower

> Agency cd: **USGS** Site no: 390516094363701

T11S R25E 14CCC6 Site name:

Latitude: 390516

Longitude: 0943637 Dec lat: 39.08778232

Dec Ion: -94.61051215 Coor meth: S NAD27 Coor accr: Latlong datum: Dec latlong datum: NAD83 District: 29 State: 20 County: 209

US Land net: SWSWSWS14 T11S R25E 5 Country:

Location map: KANSAS CITY Map scale: 24000

753.9 Altitude:

Altitude method: Level or other surveying method

Altitude accuracy: 0.1

Altitude datum: National Geodetic Vertical Datum of 1929

Hydrologic: Lower Kansas, Kansas, Missouri. Area = 1640 sq.mi.

Topographic: Flood plain

Site type: Ground-water other than Spring Date construction: Not Reported

Date inventoried: Not Reported Mean greenwich time offset: **CST** 

Local standard time flag:

Type of ground water site: Single well, other than collector or Ranney type

Aquifer Type: Not Reported Aquifer: Not Reported

Well depth: Hole depth: 91.1 91.1

Source of depth data: Not Reported

Project number: 452908100

Not Reported Not Reported Real time data flag: Daily flow data begin date: Daily flow data end date: Not Reported Daily flow data count: Not Reported Peak flow data begin date: Not Reported Peak flow data end date: Not Reported Peak flow data count: Not Reported Water quality data begin date: Not Reported Water quality data end date: Not Reported Water quality data count: Not Reported Ground water data begin date: Not Reported Ground water data end date: Not Reported

Ground water data count: Not Reported

Ground-water levels, Number of Measurements: 0

Map ID Direction Distance

Elevation Database EDR ID Number

L29 NW FED US

FED USGS USGS2626696

1/2 - 1 Mile Lower

Agency cd: USGS Site no: 390556094362401

Site name: T49N R33W 06CBB2

Latitude: 390556

Longitude: 0943624 Dec lat: 39.09889327 Dec Ion: -94.60690091 Coor meth: Μ Coor accr: S Latlong datum: NAD27 Dec latlong datum: NAD83 District: 29 209 20 County: State:

Country: US Land net: NWNWSWS06 T49N R33W 5

Location map: KANSAS CITY Map scale: 24000

Altitude: 743.2

Altitude method: Level or other surveying method

Altitude accuracy: 0.1

Altitude datum: National Geodetic Vertical Datum of 1929

Hydrologic: Lower Kansas, Missouri. Area = 1640 sq.mi.

Topographic: Flood plain

Site type: Ground-water other than Spring Date construction: Not Reported

Date inventoried: Not Reported Mean greenwich time offset: CST

Local standard time flag: Y

Type of ground water site: Test hole, not completed as a well

Aquifer Type: Not Reported Aquifer: Not Reported

Well depth: Not Reported Hole depth: 76

Source of depth data: Not Reported Project number: 452908100

Daily flow data begin date: Not Reported Real time data flag: Not Reported Daily flow data end date: Not Reported Daily flow data count: Not Reported Peak flow data begin date: Not Reported Peak flow data end date: Not Reported Peak flow data count: Not Reported Water quality data begin date: Not Reported Water quality data count: Water quality data end date:Not Reported Not Reported Ground water data begin date: Not Reported Ground water data end date: Not Reported

Ground water data count: Not Reported

Ground-water levels, Number of Measurements: 0

L30
NW FED USGS USGS2626697

1/2 - 1 Mile Lower

Agency cd: USGS Site no: 390556094362501

Site name: T49N R33W 06CBB3

Latitude: 390556

Longitude: 0943625 Dec lat: 39.09889327

Dec Ion: -94.6071787 Coor meth: М NAD27 Coor accr: S Latlong datum: NAD83 29 Dec latlong datum: District: State: 20 County: 209

Country: US Land net: NWNWSWS06 T49N R33W 5

Location map: KANSAS CITY Map scale: 24000

Altitude: 743.3

Altitude method: Level or other surveying method

Altitude accuracy:

Altitude datum: National Geodetic Vertical Datum of 1929

Hydrologic: Lower Kansas. Kansas, Missouri. Area = 1640 sq.mi.

Topographic: Flood plain

Site type: Ground-water other than Spring Date construction: Not Reported

Date inventoried: Not Reported Mean greenwich time offset: CST

Local standard time flag:

Type of ground water site: Test hole, not completed as a well

Aquifer Type: Not Reported Aquifer: Not Reported

Well depth: Not Reported Hole depth: 77

Not Reported Source of depth data: 452908100 Project number:

Real time data flag: Not Reported Daily flow data begin date: Not Reported Daily flow data end date: Not Reported Daily flow data count: Not Reported Not Reported Peak flow data begin date: Not Reported Peak flow data end date: Peak flow data count: Not Reported Water quality data begin date: Not Reported Water quality data end date: Not Reported Water quality data count: Not Reported Ground water data end date: Not Reported Ground water data begin date: Not Reported

Ground water data count: Not Reported

Ground-water levels, Number of Measurements: 0

K31 **WSW FED USGS** USGS2626964 1/2 - 1 Mile

Lower

**USGS** Agency cd: Site no: 390513094363901

Site name: T11S R25E 23BBB2

Latitude: 390513

Longitude: 0943639 Dec lat: 39.086949 Dec Ion: -94.61106772 Coor meth: M Coor accr: S Latlong datum: NAD27

Dec latlong datum: NAD83 District: 29 State: 20 County: 209

NWNWNWS23 T11S R25E 5 Country: US Land net:

Location map: KANSAS CITY Map scale: 24000

Altitude: 752.2

Altitude method: Level or other surveying method

Altitude accuracy: 0.1

Altitude datum: National Geodetic Vertical Datum of 1929

Hydrologic: Lower Kansas, Kansas, Missouri. Area = 1640 sq.mi.

Topographic: Flood plain

Site type: Ground-water other than Spring Date construction: Not Reported

Not Reported Date inventoried: Mean greenwich time offset: **CST** 

Local standard time flag:

Type of ground water site: Single well, other than collector or Ranney type

Aquifer Type: Not Reported

Not Reported Aquifer:

Well depth: 87.2 Hole depth: 87.2

Source of depth data: Not Reported

Project number: 452908100

Real time data flag: Not Reported Daily flow data begin date: Not Reported Daily flow data end date: Not Reported Daily flow data count: Not Reported Peak flow data begin date: Not Reported Peak flow data end date: Not Reported

Peak flow data count:Not ReportedWater quality data begin date:Not ReportedWater quality data end date:Not ReportedWater quality data count:Not ReportedGround water data begin date: Not ReportedGround water data end date:Not Reported

Ground water data count: Not Reported

Ground-water levels, Number of Measurements: 0

NW FED USGS USGS2626708

1/2 - 1 Mile Lower

Agency cd: USGS Site no: 390557094362501

Site name: T11S R25E 14BBD2

390557 Latitude: Longitude: 0943625 Dec lat: 39.09917105 Dec Ion: -94.6071787 Coor meth: S NAD27 Coor accr: Latlong datum: Dec latlong datum: NAD83 District: 29 State: 20 County: 209

Country: US Land net: SENWNWS14 T11S R25E 5

Location map: KANSAS CITY Map scale: 24000

Altitude: 745.6

Altitude method: Level or other surveying method

Altitude accuracy: 0.1

Altitude datum: National Geodetic Vertical Datum of 1929

Hydrologic: Lower Kansas, Missouri. Area = 1640 sq.mi.

Topographic: Flood plain

Site type: Ground-water other than Spring Date construction: Not Reported

Date inventoried: Not Reported Mean greenwich time offset: CST

Local standard time flag: Y

Type of ground water site: Test hole, not completed as a well

Aquifer Type: Not Reported

Aquifer: Not Reported

Well depth: Not Reported Hole depth: 78.8

Source of depth data: Not Reported Project number: 452908100

Real time data flag: Not Reported Daily flow data begin date: Not Reported Daily flow data end date: Not Reported Daily flow data count: Not Reported Peak flow data begin date: Not Reported Peak flow data end date: Not Reported Peak flow data count: Not Reported Water quality data begin date: Not Reported Water quality data end date:Not Reported Water quality data count: Not Reported Ground water data end date: Ground water data begin date: Not Reported Not Reported

Ground water data count: Not Reported

Ground-water levels, Number of Measurements: 0

J33 WNW 1/2 - 1 Mile Lower

FED USGS USGS2626856

Agency cd: USGS Site no: 390547094363401

Site name: T11S R25E 14BCD3

Latitude: 390547

Longitude: 0943634 Dec lat: 39.09639331

 Dec Ion:
 -94.60967878
 Coor meth:
 M

 Coor accr:
 S
 Latlong datum:
 NAD27

 Dec latlong datum:
 NAD83
 District:
 29

 State:
 20
 County:
 209

Country: US Land net: SESWNWS14 T11S R25E 5

Location map: KANSAS CITY Map scale: 24000

Altitude: 742.4

Altitude method: Level or other surveying method

Altitude accuracy: 0.1

Altitude datum: National Geodetic Vertical Datum of 1929

Hydrologic: Lower Kansas, Missouri. Area = 1640 sq.mi.

Topographic: Flood plain

Site type: Ground-water other than Spring Date construction: Not Reported

Date inventoried: Not Reported Mean greenwich time offset: CST

Local standard time flag:

Type of ground water site: Single well, other than collector or Ranney type

Aquifer Type: Not Reported

Aquifer: Not Reported

Well depth: 84 Hole depth: 84

Source of depth data: Not Reported Project number: 452908100

Real time data flag: Not Reported Daily flow data begin date: Not Reported Daily flow data end date: Not Reported Daily flow data count: Not Reported Peak flow data begin date: Not Reported Peak flow data end date: Not Reported Peak flow data count: Not Reported Water quality data begin date: Not Reported Water quality data end date:Not Reported Water quality data count: Not Reported Ground water data begin date: Not Reported Ground water data end date: Not Reported

Ground water data count: Not Reported

Ground-water levels, Number of Measurements: 0

M34
WSW
FED USGS USGS2626913
1/2 - 1 Mile

Lower

Agency cd: USGS Site no: 390502094363401

Site name: T11S R25E 23BBD2

 Latitude:
 390502

 Longitude:
 0943634
 Dec lat:
 39.08389349

 Dec lon:
 -94.6096788
 Coor meth:
 M

Country: US Land net: SENWNWS23 T11S R25E 5

Location map: KANSAS CITY Map scale: 24000

Altitude: 759.0

Altitude method: Level or other surveying method

Altitude accuracy: 0.1

Altitude datum: National Geodetic Vertical Datum of 1929

Hydrologic: Lower Kansas, Missouri. Area = 1640 sq.mi.

Topographic: Flood plain

Site type: Ground-water other than Spring Date construction: Not Reported

Date inventoried: Not Reported Mean greenwich time offset: CST

Local standard time flag: Y

Type of ground water site: Test hole, not completed as a well

Aquifer Type: Not Reported Aquifer: Not Reported

Well depth: Not Reported Hole depth: 183.3

Source of depth data: Not Reported Project number: 452908100

Real time data flag: Not Reported Daily flow data begin date: Not Reported Daily flow data end date: Not Reported Daily flow data count: Not Reported Peak flow data begin date: Not Reported Peak flow data end date: Not Reported Peak flow data count: Not Reported Water quality data begin date: Not Reported Water quality data end date:Not Reported Water quality data count: Not Reported Ground water data begin date: Not Reported Ground water data end date: Not Reported

Ground water data count: Not Reported

Ground-water levels, Number of Measurements: 0

N35 WSW FED USGS USGS2626962 1/2 - 1 Mile

Lower

Agency cd: USGS Site no: 390511094364001

Site name: T11S R25E 23BBB3

Latitude: 390511

Longitude: 0943640 Dec lat: 39.08639345

 Dec Ion:
 -94.61134551
 Coor meth:
 M

 Coor accr:
 S
 Latlong datum:
 NAD27

 Dec latlong datum:
 NAD83
 District:
 29

 State:
 20
 County:
 209

Country: US Land net: NWNWNWS23 T11S R25E 5

Location map: KANSAS CITY Map scale: 24000

Altitude: 752.7

Altitude method: Level or other surveying method

Altitude accuracy: 0.1

Altitude datum: National Geodetic Vertical Datum of 1929

Hydrologic: Lower Kansas. Kansas, Missouri. Area = 1640 sq.mi.

Topographic: Flood plain

Site type: Ground-water other than Spring Date construction: Not Reported

Date inventoried: Not Reported Mean greenwich time offset: CST

Local standard time flag: Y

Type of ground water site: Single well, other than collector or Ranney type

Aquifer Type: Not Reported Aquifer: Not Reported

Well depth: 81.1 Hole depth: 81.1

Source of depth data: Not Reported

Project number: 452908100

Not Reported Not Reported Real time data flag: Daily flow data begin date: Daily flow data end date: Not Reported Daily flow data count: Not Reported Peak flow data begin date: Not Reported Peak flow data end date: Not Reported Peak flow data count: Not Reported Water quality data begin date: Not Reported Water quality data end date: Not Reported Water quality data count: Not Reported Ground water data begin date: Not Reported Ground water data end date: Not Reported

Ground water data count: Not Reported

Ground-water levels, Number of Measurements: 0

Map ID Direction Distance

Database EDR ID Number Elevation

O36 WNW **FED USGS** USGS2626859

1/2 - 1 Mile Lower

> Agency cd: **USGS** Site no: 390548094363501

T11S R25E 14BCB6 Site name:

Latitude: 390548

39.09667108 Longitude: 0943635 Dec lat: Dec Ion: -94.60995656 Coor meth: Coor accr: S Latlong datum: NAD27 Dec latlong datum: NAD83 District: 29 209 20 County: State:

NWSWNWS14 T11S R25E 5 Country: US Land net:

KANSAS CITY Location map: Map scale: 24000

742.2 Altitude:

Altitude method: Level or other surveying method

Altitude accuracy: 0.1

Altitude datum: National Geodetic Vertical Datum of 1929

Hydrologic: Lower Kansas. Kansas, Missouri. Area = 1640 sq.mi.

Topographic: Flood plain

Site type: Ground-water other than Spring Date construction: Not Reported

Mean greenwich time offset: Date inventoried: Not Reported CST

Local standard time flag:

Type of ground water site: Single well, other than collector or Ranney type

Not Reported Aquifer Type: Not Reported

Aquifer:

Well depth: 82.5 Hole depth: 82.5

Source of depth data: Not Reported Project number: 452908100

Daily flow data begin date: Not Reported Real time data flag: Not Reported Daily flow data end date: Not Reported Daily flow data count: Not Reported Peak flow data begin date: Not Reported Peak flow data end date: Not Reported Peak flow data count: Not Reported Water quality data begin date: Not Reported Water quality data count: Water quality data end date:Not Reported Not Reported Ground water data begin date: Not Reported Ground water data end date: Not Reported

Ground water data count: Not Reported

Ground-water levels, Number of Measurements: 0

**M37 WSW FED USGS** USGS2626909 1/2 - 1 Mile

Lower

USGS 390501094363501 Agency cd: Site no:

T11S R25E 23BBD Site name:

Latitude: 390501

39.08361572 Longitude: 0943635 Dec lat:

Dec Ion: -94.60995658 Coor meth: М NAD27 Coor accr: S Latlong datum: NAD83 District: 29 Dec latlong datum: State: 20 County: 209

SENWNWS23 T11S R25E 5 Country: US Land net:

KANSAS CITY Location map: Map scale: 24000

Altitude: 759.0

Altitude method: Level or other surveying method

Altitude accuracy: 0.1

Altitude datum: National Geodetic Vertical Datum of 1929

Hydrologic: Lower Kansas, Missouri. Area = 1640 sq.mi.

Topographic: Flood plain

Site type: Ground-water other than Spring Date construction: Not Reported

Date inventoried: Not Reported Mean greenwich time offset: CST

Local standard time flag: Y

Type of ground water site: Test hole, not completed as a well

Aquifer Type: Not Reported Aquifer: Not Reported

Well depth: Not Reported Hole depth: 142

Source of depth data: Not Reported Project number: 452908100

Real time data flag: Not Reported Daily flow data begin date: Not Reported Daily flow data end date: Not Reported Daily flow data count: Not Reported Not Reported Peak flow data begin date: Not Reported Peak flow data end date: Peak flow data count: Not Reported Water quality data begin date: Not Reported Water quality data end date: Not Reported Water quality data count: Not Reported Ground water data end date: Not Reported Ground water data begin date: Not Reported

Ground water data count: Not Reported

Ground-water levels, Number of Measurements: 0

O38
WNW FED USGS USGS2626862
1/2 - 1 Mile

Lower

Agency cd: USGS Site no: 390549094363501

Site name: T11S R25E 14BCB2

Latitude: 390549

0943635 Longitude: Dec lat: 39.09694885 Dec Ion: -94.60995656 Coor meth: M Coor accr: S Latlong datum: NAD27 Dec latlong datum: NAD83 District: 29

State: 20 County: 209

Country: US Land net: NWSWNWS14 T11S R25E 5

Location map: KANSAS CITY Map scale: 24000

Altitude: 742.2

Altitude method: Level or other surveying method

Altitude accuracy: 0.1

Altitude datum: National Geodetic Vertical Datum of 1929

Hydrologic: Lower Kansas, Missouri. Area = 1640 sq.mi.

Topographic: Flood plain

Site type: Ground-water other than Spring Date construction: Not Reported

Date inventoried: Not Reported Mean greenwich time offset: CST

Local standard time flag: Y

Type of ground water site: Single well, other than collector or Ranney type

Aquifer Type: Not Reported

Aquifer: Not Reported

Well depth: 82.7 Hole depth: 82.7

Source of depth data: Not Reported

Project number: 452908100
Real time data flag: Not Reported

Real time data flag: Not Reported Daily flow data begin date: Not Reported Daily flow data end date: Not Reported Daily flow data count: Not Reported Peak flow data begin date: Not Reported Peak flow data end date: Not Reported

Peak flow data count:Not ReportedWater quality data begin date:Not ReportedWater quality data end date:Not ReportedWater quality data count:Not ReportedGround water data begin date: Not ReportedGround water data end date:Not Reported

Ground water data count: Not Reported

Ground-water levels, Number of Measurements: 0

NW FED USGS USGS2626687

1/2 - 1 Mile Lower

Agency cd: USGS Site no: 390555094363001

Site name: T11S R25E 14BBD3

Latitude: 390555 Longitude: 0943630 Dec lat: 39.0986155 Dec Ion: -94.60856763 Coor meth: S NAD27 Coor accr: Latlong datum: Dec latlong datum: NAD83 District: 29 State: 20 County: 209

Country: US Land net: SENWNWS14 T11S R25E 5

Location map: KANSAS CITY Map scale: 24000

Altitude: 746.1

Altitude method: Level or other surveying method

Altitude accuracy: 0.1

Altitude datum: National Geodetic Vertical Datum of 1929

Hydrologic: Lower Kansas, Missouri. Area = 1640 sq.mi.

Topographic: Flood plain

Site type: Ground-water other than Spring Date construction: Not Reported

Date inventoried: Not Reported Mean greenwich time offset: CST

Local standard time flag: Y

Type of ground water site: Test hole, not completed as a well

Aquifer Type: Not Reported Aquifer: Not Reported

Well depth: Not Reported Hole depth:

Source of depth data: Not Reported
Project number: 452908100
Pool time data floa: Not Reported

Real time data flag: Not Reported Daily flow data begin date: Not Reported Daily flow data end date: Not Reported Daily flow data count: Not Reported Peak flow data begin date: Not Reported Peak flow data end date: Not Reported Peak flow data count: Not Reported Water quality data begin date: Not Reported Water quality data end date:Not Reported Water quality data count: Not Reported Ground water data end date: Ground water data begin date: Not Reported Not Reported

Ground water data count: Not Reported

Ground-water levels, Number of Measurements: 0

M40 WSW

1/2 - 1 Mile Lower FED USGS USGS2626906

81

Agency cd: USGS Site no: 390500094363501

Site name: T11S R25E 23BCB

Latitude: 390500 Longitude: 0943635

Dec lat: 39.08333795 Dec Ion: -94.60995658 Coor meth: М NAD27 S Latlong datum: Coor accr: Dec latlong datum: NAD83 District: 29 20 County: 209

Country: US Land net: NWSWNWS23 T11S R25E 5

Location map: KANSAS CITY Map scale: 24000

Altitude: 758.9

Altitude method: Level or other surveying method

Altitude accuracy: 0.1

Altitude datum: National Geodetic Vertical Datum of 1929

Hydrologic: Lower Kansas, Missouri. Area = 1640 sq.mi.

Topographic: Flood plain

Site type: Ground-water other than Spring Date construction: Not Reported

Date inventoried: Not Reported Mean greenwich time offset: CST

Local standard time flag:

Type of ground water site: Test hole, not completed as a well

Aquifer Type: Not Reported

Aquifer: Not Reported

Well depth: Not Reported Hole depth: 105.5

Source of depth data: Not Reported Project number: 452908100

Real time data flag: Not Reported Daily flow data begin date: Not Reported Daily flow data end date: Not Reported Daily flow data count: Not Reported Peak flow data begin date: Not Reported Peak flow data end date: Not Reported Peak flow data count: Not Reported Water quality data begin date: Not Reported Water quality data end date:Not Reported Water quality data count: Not Reported Ground water data begin date: Not Reported Ground water data end date: Not Reported

Ground water data count: Not Reported

Ground-water levels, Number of Measurements: 0

N41
WSW FED USGS USGS2626950

1/2 - 1 Mile Lower

Agency cd: USGS Site no: 390509094364101

Site name: T11S R25E 23BBC2

 Latitude:
 390509

 Longitude:
 0943641
 Dec lat:

 Dec lon:
 -94.61162329
 Coor me

 Dec Ion:
 -94.61162329
 Coor meth:
 M

 Coor accr:
 S
 Latlong datum:
 NAD27

 Dec latlong datum:
 NAD83
 District:
 29

 State:
 20
 County:
 209

Country: US Land net: SWNWNWS23 T11S R25E 5

Location map: KANSAS CITY Map scale: 24000

Altitude: 753.4

Altitude method: Level or other surveying method

Altitude accuracy: 0.1

Altitude datum: National Geodetic Vertical Datum of 1929

Hydrologic: Lower Kansas, Missouri. Area = 1640 sq.mi.

Topographic: Flood plain

Site type: Ground-water other than Spring Date construction: Not Reported

Date inventoried: Not Reported Mean greenwich time offset: CST

39.08583791

Local standard time flag: Y

Type of ground water site: Single well, other than collector or Ranney type

Aquifer Type: Not Reported

Aquifer: Not Reported

Well depth: 85.4 Hole depth: 85.4

Source of depth data: Not Reported Project number: 452908100

Real time data flag: Not Reported Daily flow data begin date: Not Reported Daily flow data end date: Not Reported Daily flow data count: Not Reported Peak flow data begin date: Not Reported Peak flow data end date: Not Reported Peak flow data count: Not Reported Water quality data begin date: Not Reported Water quality data end date:Not Reported Water quality data count: Not Reported Ground water data begin date: Not Reported Ground water data end date: Not Reported

Ground water data count: Not Reported

Ground-water levels, Number of Measurements: 0

O42 WNW FED USGS USGS2626876 1/2 - 1 Mile

Lower

Agency cd: USGS Site no: 390551094363601

Site name: T11S R25E 14BCB3

Latitude: 390551

 Longitude:
 0943636
 Dec lat:
 39.0975044

 Dec lon:
 -94.61023435
 Coor meth:
 M

 Coor accr:
 S
 Latlong datum:
 NAD27

 Dec latlong datum:
 NAD83
 District:
 29

State: 20 County: 209

Country: US Land net: NWSWNWS14 T11S R25E 5

Location map: KANSAS CITY Map scale: 24000

Altitude: 760.4

Altitude method: Level or other surveying method

Altitude accuracy: 0.1

Altitude datum: National Geodetic Vertical Datum of 1929

Hydrologic: Lower Kansas. Kansas, Missouri. Area = 1640 sq.mi.

Topographic: Flood plain

Site type: Ground-water other than Spring Date construction: Not Reported

Date inventoried: Not Reported Mean greenwich time offset: CST

Local standard time flag: Y

Type of ground water site: Single well, other than collector or Ranney type

Aquifer Type: Not Reported

Aquifer: Not Reported

Well depth: 87.9 Hole depth: 87.9

Source of depth data: Not Reported

Project number: 452908100

Not Reported Not Reported Real time data flag: Daily flow data begin date: Daily flow data end date: Not Reported Daily flow data count: Not Reported Peak flow data begin date: Not Reported Peak flow data end date: Not Reported Peak flow data count: Not Reported Water quality data begin date: Not Reported Water quality data end date: Not Reported Water quality data count: Not Reported Ground water data begin date: Not Reported Ground water data end date: Not Reported

Ground water data count: Not Reported

Ground-water levels, Number of Measurements: 0

#### AREA RADON INFORMATION

State Database: MO Radon

Radon Test Results

| County      | Average | Max Pci/L | Min Pci/L | Num Samples |
|-------------|---------|-----------|-----------|-------------|
| <del></del> |         |           |           |             |
| JACKSON     | 3.9     | 29.9      | <0.5      | 273         |

Federal EPA Radon Zone for JACKSON County: 1

Note: Zone 1 indoor average level > 4 pCi/L.

: Zone 2 indoor average level >= 2 pCi/L and <= 4 pCi/L.

: Zone 3 indoor average level < 2 pCi/L.

Federal Area Radon Information for Zip Code: 64108

Number of sites tested: 2

Area Average Activity % <4 pCi/L % 4-20 pCi/L % >20 pCi/L 2.250 pCi/L Living Area - 1st Floor 100% 0% Living Area - 2nd Floor Not Reported Not Reported Not Reported Not Reported Not Reported Not Reported Basement Not Reported Not Reported

#### PHYSICAL SETTING SOURCE RECORDS SEARCHED

#### **TOPOGRAPHIC INFORMATION**

USGS 7.5' Digital Elevation Model (DEM)

Source: United States Geologic Survey

EDR acquired the USGS 7.5' Digital Elevation Model in 2002 and updated it in 2006. The 7.5 minute DEM corresponds to the USGS 1:24,000- and 1:25,000-scale topographic quadrangle maps. The DEM provides elevation data with consistent elevation units and projection.

#### HYDROLOGIC INFORMATION

Flood Zone Data: This data, available in select counties across the country, was obtained by EDR in 1999 from the Federal Emergency Management Agency (FEMA). Data depicts 100-year and 500-year flood zones as defined by FEMA.

NWI: National Wetlands Inventory. This data, available in select counties across the country, was obtained by EDR in 2002 and 2005 from the U.S. Fish and Wildlife Service.

#### HYDROGEOLOGIC INFORMATION

AQUIFLOW<sup>R</sup> Information System

Source: EDR proprietary database of groundwater flow information

EDR has developed the AQUIFLOW Information System (AIS) to provide data on the general direction of groundwater flow at specific points. EDR has reviewed reports submitted to regulatory authorities at select sites and has extracted the date of the report, hydrogeologically determined groundwater flow direction and depth to water table information.

#### **GEOLOGIC INFORMATION**

Geologic Age and Rock Stratigraphic Unit

Source: P.G. Schruben, R.E. Arndt and W.J. Bawiec, Geology of the Conterminous U.S. at 1:2,500,000 Scale - A digital representation of the 1974 P.B. King and H.M. Beikman Map, USGS Digital Data Series DDS - 11 (1994).

STATSGO: State Soil Geographic Database

Source: Department of Agriculture, Natural Resources Conservation Services

The U.S. Department of Agriculture's (USDA) Natural Resources Conservation Service (NRCS) leads the national Conservation Soil Survey (NCSS) and is responsible for collecting, storing, maintaining and distributing soil survey information for privately owned lands in the United States. A soil map in a soil survey is a representation of soil patterns in a landscape. Soil maps for STATSGO are compiled by generalizing more detailed (SSURGO) soil survey maps.

SSURGO: Soil Survey Geographic Database

Source: Department of Agriculture, Natural Resources Conservation Services (NRCS)

Telephone: 800-672-5559

SSURGO is the most detailed level of mapping done by the Natural Resources Conservation Services, mapping scales generally range from 1:12,000 to 1:63,360. Field mapping methods using national standards are used to construct the soil maps in the Soil Survey Geographic (SSURGO) database. SSURGO digitizing duplicates the original soil survey maps. This level of mapping is designed for use by landowners, townships and county natural resource planning and management.

#### LOCAL / REGIONAL WATER AGENCY RECORDS

FEDERAL WATER WELLS

PWS: Public Water Systems

Source: EPA/Office of Drinking Water

Telephone: 202-564-3750

Public Water System data from the Federal Reporting Data System. A PWS is any water system which provides water to at least 25 people for at least 60 days annually. PWSs provide water from wells, rivers and other sources.

#### PHYSICAL SETTING SOURCE RECORDS SEARCHED

PWS ENF: Public Water Systems Violation and Enforcement Data

Source: EPA/Office of Drinking Water

Telephone: 202-564-3750

Violation and Enforcement data for Public Water Systems from the Safe Drinking Water Information System (SDWIS) after

August 1995. Prior to August 1995, the data came from the Federal Reporting Data System (FRDS).

USGS Water Wells: USGS National Water Inventory System (NWIS)

This database contains descriptive information on sites where the USGS collects or has collected data on surface water and/or groundwater. The groundwater data includes information on wells, springs, and other sources of groundwater.

#### STATE RECORDS

Missouri Public Drinking Water Wells

Source: Department of Natural Resources

Telephone: 573-526-5448

#### OTHER STATE DATABASE INFORMATION

#### **RADON**

Area Radon Information Source: USGS

Talanda a 700

Telephone: 703-356-4020

The National Radon Database has been developed by the U.S. Environmental Protection Agency (USEPA) and is a compilation of the EPA/State Residential Radon Survey and the National Residential Radon Survey. The study covers the years 1986 - 1992. Where necessary data has been supplemented by information collected at

private sources such as universities and research institutions.

EPA Radon Zones

Source: EPA

Telephone: 703-356-4020

Sections 307 & 309 of IRAA directed EPA to list and identify areas of U.S. with the potential for elevated indoor

radon levels.

#### OTHER

Airport Landing Facilities: Private and public use landing facilities

Source: Federal Aviation Administration, 800-457-6656

Epicenters: World earthquake epicenters, Richter 5 or greater

Source: Department of Commerce, National Oceanic and Atmospheric Administration

#### STREET AND ADDRESS INFORMATION

© 2008 Tele Atlas North America, Inc. All rights reserved. This material is proprietary and the subject of copyright protection and other intellectual property rights owned by or licensed to Tele Atlas North America, Inc. The use of this material is subject to the terms of a license agreement. You will be held liable for any unauthorized copying or disclosure of this material.

# APPENDIX C HISTORICAL USE DOCUMENTATION






1940

HIG Project Number: MAI-3163

Client Project Number: 103S0684.01

Approximate Scale 1:6000 [1"=500']








## 1952

HIG Project Number: MAI-3163

Client Project Number: 103S0684.01

Approximate Scale 1:6000 [1"=500']








### 1955

HIG Project Number: MAI-3163

Client Project Number: 103S0684.01 Approximate Scale 1:9600 (1"=800')







## 1957

HIG Project Number: MAI-3163

Client Project Number: 103S0684.01

Approximate Scale 1:6000 [1"=500']








## 1963

HIG Project Number: MAI-3163

Client Project Number: 103S0684.01

Approximate Scale 1:6000 [1"=500']







1970

HIG Project Number: MAI-3163

Client Project Number: 103S0684.01

Approximate Scale 1:9600 [1"=800']







1976

HIG Project Number: MAI-3163

Client Project Number: 103S0684.01

Approximate Scale 1:6000 (1"=500')








1979

HIG Project Number: MAI-3163

Client Project Number: 103S0684.01

Approximate Scale 1:6000 [1"=500']







1983

HIG Project Number: MAI-3163

Client Project Number: 103S0684.01

Approximate Scale 1:6000 [1"=500']








## 1991

HIG Project Number: MAI-3163

Client Project Number: 103S0684.01 Approximate Scale 1:6000 (1"=500')







# 1996

HIG Project Number: MAI-3163

Client Project Number: 103S0684.01

Approximate Scale 1:6000 [1"=500']








# 2003

HIG Project Number: MAI-3163

Client Project Number: 103S0684.01 Approximate Scale 1:6000 (1"=500') W S





# 2007

HIG Project Number: MAI-3163

Client Project Number: 103S0684.01 Approximate Scale 1:6000 (1"=500')



|      | MADISON AVE  |
|------|--|
| 4505 | 4505 Madison<br>See Building Drty  |
| 4506 |  |
| 4515 | First Trustee Serv 97 816 - 751 - 0535 Heartland Prdctns 97 816 - 751 - 0540 |
|      | Hoober&Associates 95 816 -751 -0576  |
| 4519 | NP   |
| 4520 | Bunker Hill Bldg<br>See Building Drty  |
| 4521 | Mike Lowring 92 816 -756 ◊5021   |
| 4523 |  |
|      | William Milford 94 816 - 561 - 1567  |
| 4527 | 4529 4531 4533 NP  |
| 4535 | 4538 4539 4541 . NP  |
| 4542 | 4543 4544 4545 . NP  |
| 4546 | NP   |
| 4600 | Plaza West Bldg<br>See Building Drty   |

| CO      | LE   | PAGE 727                                |  |
|---------|------|---|--|
|         | 3700 | Andrew H McCann - 816-753-4209          |  |
|         | 3701 | M E Regan 93 ● 816 – 931 – 5020         |  |
| 1 02911 | 3707 | Judith L Bradley . 72 816 -753 ◊ 7854   |  |
|         |      | James D Campbell 87                     |  |
| I 7930  | 3711 | Alan Steinlage 97 ● 816 – 561 ♦ 5345    |  |
| 7930    | 3712 | John R Kane Jr . 61 ● 816 -531 - 4970   |  |
| 1-8115  | 3714 | William Wenzel 83      816 – 561 – 7911 |  |
|         | 3719 | Marcus B Manson 84 ◆ 816 -531 - 8938    |  |
|         | 3723 | David Shaughnessy 94 • 816 931 2039     |  |
|         | 3726 | Howard E Sanders 56 • 816 -931 - 6483   |  |
| 2-0327  | 3727 | E Delahunt 97 ● 816 -531 - 8867         |  |
|         | 3731 | John Ware 98 ● 816 -756 ♦1425           |  |

| 3/19   | Marcus b Manson   | 04 🕶   | 010-031   |
|--------|-------------------|--------|-----------|
| 3723   | David Shaughnessy | 94 ●   | 816 931   |
| 3726   | Howard E Sanders  | 56 ●   | 816 -931  |
|        |                   |        | 816 -531  |
| 3731   | John Ware         | . 98 • | 816 - 756 |
| • W 38 | TH ST INTS        |        |           |
| • WEST | TPORT RD INTS     |        |           |

|                        | ■ 010 -331-43/U                      |         | , 11000c1@N/220c1ute2 |
|------------------------|--------------------------------------|---------|-----------------------|
| William Wenzel83       | <ul> <li>816 – 561 – 7911</li> </ul> | 4519    |                       |
| Marcus B Manson 84     | <ul> <li>816 -531 -8938</li> </ul>   | 4520    | Bunker Hill Bldg      |
| B David Shaughnessy 94 |                                      |         | See Building Drty     |
| Howard E Sanders 56    |                                      | 4521    |                       |
| E Delahunt 97          |                                      | 4523    |                       |
| John Ware 98           |                                      | 7520    | William Milford       |
|                        | 0 010 -730 01423                     | 4527    |                       |
| 38TH ST INTS           |                                      | 4535    |                       |
| ESTPORT RD INTS        |                                      |         | 4543 4544 4545        |
| 43RD ST INTS           |                                      |         |                       |
| )                      | NP                                   | 4546    |                       |
| 44TH ST INTS           |                                      |         |                       |
| 1 O Almen 98           | 816 - 561 - 9142                     | 4600    | Plaza West Bldg       |
| C B Ball 96            |                                      | 4000    | See Building Drty     |
| M S Barker 96          |                                      | l _ no. |                       |
| Craig B Barnett .,     | 816-561-7479                         |         | NOKE PKWY INTS        |
| Harold Bingham 97      |                                      |         | 6TH ST INTS           |
| R D Bitters 98         |                                      |         | 7TH ST INTS           |
| Janet Blake 97         |                                      | 4601    |                       |
| Marshall Bliss         | 816 - 960 - 7206                     | !       | See Building Drty     |
| A F Bolt               |                                      | 4627    | 4631 4635 4681        |
| Betty Bowers #         |                                      |         |                       |
|                        |                                      |         |                       |
| Mary Bras II           |                                      | 7200    |                       |
| Richard P Brous 96     |                                      |         | 2ND ST INTS           |
| Robert C Clyne 96      |                                      | 7201    |                       |
| F A Colburn 97         |                                      | 7204    | Kathleen Jackson .    |
| Frank M Cooper . 98    |                                      | 7205    |                       |
| D M Cortner 96         |                                      | 7208    |                       |
| 1 S Cox                | 816 -960 - 0352                      | 7209    | B A Hovt              |

| •            |                                 |           | . 64112       |
|--------------|---------------------------------|-----------|---------------|
| 4600         |                                 |           |               |
| - 0044       | See Building Drty               |           |               |
|              | IOKE PKWY INTS                  |           |               |
|              | TH ST INTS                      |           |               |
| 4601         | Camp Fire                       |           |               |
|              | See Building Drty               |           |               |
| 4627         | 4631 4635 4681                  | . NP      |               |
|              |                                 |           | . 64114       |
| 7200         | James H Vandenboom              | . αρ . Ω: |               |
|              | ND ST INTS                      | 30 - 0    | 0-303-0433    |
| 7201         | J A Sheridan                    | 89 • 81   | 6-363-4853    |
| 7204         | Kathleen Jackson .              |           |               |
| 7205         |                                 | . NP      |               |
| 7208         | S C Evans                       | . 98 🗢 81 |               |
| 7209         | B A Hoyt                        | 78 • 8    | 6-363 03181   |
| 7212         | Cody Buhrmeister .              | 97 • 8    | 6-361-0255    |
| 7215         | Michael Blakemore               | 98 8      | 6-333-4823    |
| 7010         | Derek Ramsay                    | 98 8      | 16-333-4823   |
| 7216<br>7217 | Steven Lindgren Stephen J McRae | 70 - 0    | 10 -333 43147 |
| 7220         | Clyde V Owen                    |           |               |
| 7221         | A Dennehy                       |           |               |
| 7224         | R K Franklyn                    | - • 8     | 6 -333 05661  |
| 7225         | William Pulliam .               |           |               |
| 7228         |                                 |           | 6-363-3698    |

R K Franklyn - • 816 - 333 0 5661
William Pulliam 62 • 816 - 523 - 6037
M J Willicox 79 • 816 - 563 - 3698
J Watt 95 • 816 - 523 - 1680
Scott Ashe H • 816 - 363 - 3405
NP
John E Jackson III 92 • 816 - 333 - 5625
NP
J A Reed 94 • 816 - 333 - 3130
7245 NP
SRB ST INTS

D

R E S S

| 2009                                 | 2007 2008 NP<br>David Stewart 92 • 816 -523 - 8949  |  |
|--------------------------------------|---|--|
| 2020<br>2100<br>2101<br>2108<br>2121 | James E Moloski II 816 – 523 – 3584<br>James L Richardson 93 • 816 – 822 – 7397<br>Taylor Spriggs Jr II 816 – 363 – 8291<br>2125 2128 NP                                      |  |
| 2129<br>2130<br>2132<br>2133         | Emma Love 98 816 - 333 - 0575<br>L Williams II 816 - 333 - 9061<br>D A Riley 94 * 816 - 523 - 7966<br>Wesley Riley 94 816 - 363 - 4420<br>Alysia Miller 98 * 816 - 361 - 4480 |  |
| 2134                                 | Jon Miller • 816 -444 - 8287<br>Janie Hodgin 98 816 -361 - 5881<br>36 RESIDENCE . 1 BUSINESS  |  |
|                                      | ADDOX AVE 66103<br>of 2600 Merriam Blvd   |  |
| 1418                                 | 1400- 1599 CT 450<br>2600- 2699 CT 434<br>Raymond Kirch .71 913-236-8027  |  |
| 2601<br>2609<br>2612                 | George W Teeters 56 913 -262 -7280<br>A R Walker 85 913 -722 -2353<br>2616 NP   |  |
| 2619<br>2620<br>2625                 | Ada McCombs 98 913 - 722 - 2289 Karen A Carptenter 11 913 - 831 - 6736 Doug Menteer 85 913 - 677 - 2541   |  |
| -                                    | 8 RESIDENCE   |  |
| <b>9</b> M                           | 8 RESIDENCE ADISON AVE 64105  |  |
| O MA<br>Stb V<br>At W                | 8 RESIDENCE ADISON AVE 64105  |  |

MACON ST

2015 2016 2017 Apartments 1/2 Mike Bain

MADDI AVE

Jeff Ford . . . 2007 2008

1807 \* Opprints Unitd . 89 816 -471 -7227 1813 \* Mowstrn Ming Svc 96 816 -421 - 1085 • ARMOUR RD INTS 2015 2015

. NP . 92 • 816 -523 - 8949

| 2133  | rialik valuivia   | -  | 01   | U ~                                     | 4,   | . – ,   | J J J J Z   | - 1                                     |
|---|---|--|--|---|--|---|---|---|
| 2141  | Gilbert E Guerra .  | 76   | 81   | 6 -                                     | 47   | 4 '   | 1515  | 5                                       |
| 2142  |   | . NP   |  |   |  |   |   | - 1                                     |
| 2305  | Cesar Cea   | 83 •   | 81   | 6 ~                                     | 47   | 4 5   | 3592  | 2                                       |
| 2309  |   | . NP   |  |   |  |   |   | ı                                       |
| 2310 *  | Our Lady Gdlp Schl  | 74   | 81   | 6 -                                     | 22   | 1-2   | 2539  | )                                       |
| *   | Schools Our Lady  | 92 ⊙   | 81   | Ë -                                     | 22   | 1-2   | 2539  | 1                                       |
| 2311  | P Kerns   | 93 •   | 81   | ñ ~                                     | .22  | 1 -   | 1536  | ;                                       |
| 2011  | Robert Kerns  | 80   | Ři   | ñ ~                                     | 22   | i 1   | 1272  | 5                                       |
| 2315  | V E Valdinia  | 72   | Ři   | ĕ _                                     | .55  | 1-1   | 0021  | il                                      |
| 2316  | V E Valdivia Frank Miranda  | QA.  | 21   | Ĕ.                                      | .47  | i _ i   | 149   | :                                       |
| 2317  | 7210 7220   | J4<br>NID  | 01   | U                                       | ٠,   |   | 173.  | '!                                      |
| 2321  | 2318 2320<br>Leopold H Arzola .   | 02 =   | 01   | c                                       | 22   | , ,   | 2100  | ,                                       |
| 2321  | Leopolo H Arzola .  | 02 -   | 01   | Ď -                                     | .77  | i – .   | 3 1 00  | ?                                       |
| 2323  | Phyllis Gallardo  | 92.  | 81   | <b>b</b> -                              | -22  | -   | 114   | '                                       |
| 2324  | Land C Diministra   | . NP   | ٠  | _                                       |  |   |   | . 1                                     |
| 2326  | Juan L Dominguez  | 30 T   | 01   | 6 -                                     | -22  | 1-  | 640   | 2                                       |
| 2340  |   |  | 81   | 6 -                                     | -84  | 2-  | 5048  | 3                                       |
|   |   |  |  |   |  |   |   | 1                                       |
|   | HWEST BLVD INTS   |  |  |   |  |   |   | -                                       |
|   | DST Syst Inc Otpt   |  | 81   | 6 -                                     | -22  | 1-  | 1234  |   |
| 2519 <del>*</del><br>2534 <del>*</del>                                  | DST Syst Inc Otpt<br>Output Tchnigs Gen   | 96<br>98   | 81   | 6 -                                     | -22  | 1-  | 123   | ,                                       |
| 2519 <del>*</del><br>2534 <del>*</del>                                  | DST Syst Inc Otpt<br>Output Tchnigs Gen   | 96<br>98   | 81   | 6 -                                     | -22  | 1-  |   | ,                                       |
| 2519 *<br>2534 *<br>*   | DST Syst Inc Otpt<br>Output Tchnigs Gen<br>Output Tchnigs Hone  | 96<br>98<br>98   | 81<br>81   | 6 -<br>6 -                              | -22<br>-43   | 1 :<br>5 :  | 123   | )                                       |
| 2519 *<br>2534 *<br>2544  | DST Syst Inc Otpt<br>Output Tchnigs Gen<br>Output Tchnigs Hmn<br>J Betzen   | 96<br>98<br>98   | 81<br>81   | 6 -<br>6 -                              | -22<br>-43   | 1 :<br>5 :  | 1234<br>3050  | )                                       |
| 2519 *<br>2534 *<br>*<br>2544<br>•• W 26                                | DST Syst Inc Otpt<br>Output Tchnigs Gen<br>Output Tchnigs Hmn<br>J Betzen<br>TH ST INTS   | 96<br>98<br>98<br>96   | 81<br>81<br>81                                     | 6 -<br>6 -<br>6 -                       | -22<br>-43<br>-84  | 1 :<br>5 :<br>2                                     | 1234<br>3050<br>1549  | )                                       |
| 2519 *<br>2534 *<br>*<br>2544 <b>*</b><br>- W 26<br>2600                | DST Syst Inc Otpt Output Tchnigs Gen Output Tchnigs Hmn J Betzen TH ST INTS Lorenzo Lopez   | 96<br>98<br>98<br>96   | 81<br>81<br>81                                     | 6 -<br>6 -<br>6 -                       | -22<br>-43<br>-84<br>-93   | 1 1<br>5 1<br>2 1                                   | 1234<br>3050<br>1549<br>5289                                | 5                                       |
| 2519 *<br>2534 *<br>*<br>2544 <b>—</b><br><b>W</b> 26<br>2600<br>2601 * | DST Syst Inc Otpt<br>Output Tchnigs Gen<br>Output Tchnigs Hmn<br>J Betzen<br>TST INTS<br>Lorenzo Lopez<br>The Roasterie Inc   | 96<br>98<br>98<br>96<br>96   | 81<br>81<br>81<br>81                               | 6 -<br>6 -<br>6 -                       | -22<br>-43<br>-84<br>-93   | 1 1<br>5 1<br>2 1                                   | 1234<br>3050<br>1549<br>5289                                | 5                                       |
| 2519 * 2534 * 2544 * 2600 2601 * 2602                                   | DST Syst Inc Otpt Output Tchnigs Gen Output Tchnigs Hmm J Betzen TH ST INTS Lorenzo Lopez The Roasterie Inc   | 96<br>98<br>98<br>96<br>67 •<br>96   | 81<br>81<br>81<br>81                               | 6 -<br>6 -<br>6 -                       | 22<br>43<br>84<br>93   | 1-:<br>5-:<br>2-<br>1-:                             | 1234<br>3050<br>1549<br>5289<br>4000                        | 5                                       |
| 2519* 2534* 2544  | DST Syst Inc Otpt Output Tchnigs Gen Output Tchnigs Hmn J Betzen TH ST INTS Lorenzo Lopez The Roasterie Inc Patrick D Dobson  | 96<br>98<br>98<br>96<br>67 •<br>96<br>. NF   | 81<br>81<br>81<br>81<br>81                         | 6 -<br>6 -<br>6 -<br>6 -                | -22<br>-43<br>-84<br>-93<br>-93<br>-75   | 1-:<br>5-:<br>2-<br>1-:<br>1-:                      | 1234<br>3056<br>1549<br>5289<br><b>400</b> 6                | 5                                       |
| 2519 ± 2534 ± ± 2544  | DST Syst Inc Otpt Output Tchnigs Gen Output Tchnigs Hmn J Betzen TH ST INTS Lorenzo Lopez The Roasterie Inc Patrick D Dobson  | 96<br>98<br>98<br>96<br>67 •<br>96<br>. NF   | 81<br>81<br>81<br>81<br>81                         | 6 -<br>6 -<br>6 -<br>6 -                | -22<br>-43<br>-84<br>-93<br>-93<br>-75   | 1-:<br>5-:<br>2-<br>1-:<br>1-:                      | 1234<br>3056<br>1549<br>5289<br><b>400</b> 6                | 5                                       |
| 2519 ± 2534 ± 2534 4  | DST Syst Inc Otpt Output Tchnigs Gen Output Tchnigs Gen Output Tchnigs Hmn J Betzen J Betzen J Hast INTS Lorenzo Lopez The Roasterie Inc Patrick D Dobson Manuel Martinez               | 96<br>98<br>98<br>96<br>67 •<br>96<br>. NF<br>97 •   | 81<br>81<br>81<br>81<br>81                         | 6 -<br>6 -<br>6 -<br>6 -<br>6 -         | -22<br>-43<br>-84<br>-93<br>-93<br>-75   | 1 1<br>2 1<br>1 1<br>3 1                            | 1234<br>3056<br>1545<br>5285<br>4006<br>8566                | 500                                     |
| 2519 * 2534 * 2544 * 2600 2601 * 2602 2604 2608 2609                    | DST Syst Inc Otpt Output Tchnigs Gen Output Tchnigs Hmn J Betzen TH ST INTS Lorenzo Lopez The Roasterie Inc Patrick D Dobson Manuel Martinez T Melgoza                                  | 96<br>98<br>98<br>96<br>67 •<br>96<br>. NF<br>97 •<br>. NF<br>84 •<br>77 •                 | 81<br>81<br>81<br>81<br>81<br>81<br>81             | 6 -<br>6 -<br>6 -<br>6 -<br>6 -         | -22<br>-43<br>-84<br>-93<br>-93<br>-75   | 1 1<br>2 1<br>1 1<br>3 1                            | 1234<br>3056<br>1545<br>5285<br>4006<br>8566                | 500                                     |
| 2519* 2534* 2544  | DST Syst Inc Otpt Output Tchings Home Output Tchings Home J Betzen TH ST INTS Lorenzo Lopez The Roasterie Inc Patrick D Dobson Manuel Martinez T Melgoza Z611                           | 96<br>98<br>98<br>96<br>67 •<br>96<br>. NF<br>97 •<br>. NF<br>84 •<br>77 •                 | 81<br>81<br>81<br>81<br>81<br>81                   | 6 - 6 - 6 - 6 - 6 - 6 - 6 - 6 - 6 - 6 - | -93<br>-75<br>-75  | 1-1   | 1234<br>3050<br>1545<br>5285<br>4000<br>8560<br>926         | 500                                     |
| 2519* 2534* 2544  | DST Syst Inc Otpt Output Tchnigs Gen Output Tchnigs Gen J Betzen TH ST INTS Lorenzo Lopez The Roasterie Inc Patrick D Dobson Mianuel Martinez T Melgoza 2511 Dan F Mc Namara            | 96<br>98<br>98<br>96<br>67 •<br>96<br>. NF<br>97 •<br>. NF<br>84 •<br>77 •                 | 81<br>81<br>81<br>81<br>81<br>81<br>81             | 6                                       | -22<br>-43<br>-84<br>-93<br>-93<br>-75<br>-75<br>-93   | 1-:<br>5-:<br>2-:<br>1-:<br>1-:<br>3-:<br>1-:       | 1234<br>3050<br>1545<br>5285<br>4000<br>8560<br>0633<br>926 | 5 5 0 2 1 2                             |
| 2519* 2534* 2544* 2600 2601* 2602 2604 2608 2609 2610 2612 2613         | DST Syst Inc Otpt Output Tchnigs Gen Output Tchnigs Hom J Betzen TH ST INTS Lorenzo Lopez The Roasterie Inc Patrick D Dobson Manuel Martinez T Melgoza 2511 Dan F Mc Namara John Tinoco | 96<br>98<br>98<br>96<br>67 •<br>96<br>. NF<br>97 •<br>. NF<br>84 •<br>77 •<br>. NF<br>98 • | 81<br>81<br>81<br>81<br>81<br>81<br>81<br>81<br>81 | 6                                       | -22<br>-43<br>-84<br>-93<br>-93<br>-75<br>-75<br>-93   | 1-:<br>5-:<br>2-:<br>1-:<br>1-:<br>3-:<br>1-:       | 1234<br>3050<br>1545<br>5285<br>4000<br>8560<br>0633<br>926 | 5 5 0 2 1 2                             |
| 2519* 2534* 2544  | DST Syst Inc Otpt Output Tchnigs Gen Output Tchnigs Gen J Betzen TH ST INTS Lorenzo Lopez The Roasterie Inc Patrick D Dobson Mianuel Martinez T Melgoza 2511 Dan F Mc Namara            | 96<br>98<br>98<br>96<br>67 • 96<br>. NF<br>97 • . NF<br>84 • 77 • . NF<br>98 • . NF        | 81<br>81<br>81<br>81<br>81<br>81<br>81<br>81       | 6-6-6-6-6-6-6-6-6-6-6-6-6-6-6-6-6-6-6-  | - <b>22</b><br>- <b>43</b><br>- <b>84</b><br>- <b>93</b><br>- <b>75</b><br>- <b>75</b><br>- <b>93</b><br>- <b>75</b> | 1-:<br>5-:<br>2-<br>1-:<br>1-:<br>3-:<br>1-:<br>3-: | 1234<br>3050<br>1545<br>5285<br>4000<br>8560<br>0633<br>926 | 5 |

2000 KANSAS CITY

. NP

NP

John Munoz

82 ● 816 − 221 − 1386

NP

Ceterino Lozano
Rafael F Cervantes II
Frank Valdivia
Gilbert E Guerra

76
NP

816 − 421 − 8087

816 − 471 − 1992

76
NP

216 − 474 − 1515

NP

...93 816 -221 ¢2911

NP ... 816 -842 -0327 ... NP ... 816 -221 - 0998 ... - 816 -421 -5884

. 97 • 816 -221 -5893 

1840 1842 - W 20TH ST INTS
2104 2107 2108
2114 Tommy Reyes Jr
2115 2117 2118
2119 C Vaca

Vaca Trucking

Ray M Sanchez 2125

Dan Islas . . . E M Castilleja

John Munoz

1739 1747

| 13 | John Tinoco       | .98 816 -753 -6216     |
|----|-------------------|------------------------|
| 14 |                   | . NP                   |
| 15 | Miguel Meneses    | .95 816-753-0211       |
| 16 |                   | . NP                   |
| 17 | Charles R Clark . | .91 • 816 -931 - 5278  |
| 18 | Andrew M Alvarez  | 60 • 816 - 561 - 5646  |
| 20 |                   | . NP                   |
| 21 | John B Moreno .   | . H 816-960-3896       |
|    | John Tinoco       | .56 • 816 -561 -5842   |
| 22 |                   | . NP                   |
| 23 | Raymond Diaz      | .58 816-561-4909       |
| 24 | Salvador Lopez .  | .97 • 816 -561 -6002   |
| 25 |                   | . NP                   |
| 27 | R O Orozco        | .97 • 816 - 561 - 6344 |

| 2625    |                    | . NP                |      |
|---------|--------------------|---------------------|------|
| 2627    | R O Orozco         | .97 • 816 - 561 - 6 | 344  |
| 2630    | Linda D Reves      | .97 • 816 -753-4    | 663  |
|         | Ramon J Reves      | .61 816-531-0       | 1742 |
| 2631    | A Franco           |                     |      |
| 2632    |                    |                     |      |
| 2633    | Heriberto Lopez    | .78 • 816 -561 -7   | 231  |
| 2634    | Joe L Reyes        | .66 • 816 -531 -7   | 447  |
|         | Mario Reves Jr .   | . H 816-561-7       | 674  |
|         | 2637 2638 2639     |                     |      |
| 2642    | Salvador Gutierrez | .72 816-931-9       | 1759 |
| 2645★   | 21st Htg&Cool Inc  | : - 816-960-6       | 684  |
| 2648    | Josefine Reyes .   | . 86 • 816 -931 - 1 | 037  |
| - E 271 | TH ST INTS         |                     |      |
| - W 27  | TH ST INTS         |                     |      |
| 2700    | 2706               | . NP                |      |

| 2700 | 2706              | . NP                  |
|------|-------------------|-----------------------|
| 2708 | Ezekiel Amador Jr | 87 • 816 -931 - 1923  |
| 2710 |                   | . NP                  |
| 2712 | Kenneth Kentch .  | .56 • 816 -931 ◊0356  |
|      | Lola J Tillev     | . 92 816 - 931 - 0356 |
| 2811 | Frances Florido . | 90 816-931-2726       |
| 2813 | 2817 2818 2821    | . NP                  |
| 2822 | E Florez          | .92 816 -756 - 3217   |
| 2824 | Ralph T Zaragoza  | .92 • 816 ~756 - 0979 |
| 2825 |                   | . NP                  |
| 2827 |                   | .56 • 816 -561 -3873  |
| 2829 | 2831              | . NP                  |
| 2833 | A J Morales       | .85 816-931-5649      |
| 2834 | Richard Ramirez   | .88 • 816 -753 - 7210 |
| 2835 | R Garcia          | .90 816-561-3594      |
| 2027 | 2041              | ND                    |

|      | Luia o sintay        | . JE 010 JUI 0030            |
|------|----------------------|------------------------------|
| 2811 | Frances Florido      | .90 816-931-2726             |
| 2813 | 2817 2818 2821       | NP                           |
| 2822 |                      | .92 816 -756 - 3217          |
| 2824 |                      | .92 • 816 -756 -0979         |
| 2825 | raips s caragora     | NP                           |
|      | F V 14-0-4           | . NP<br>.56 • 816 -561 -3873 |
| 2827 | F K MicLanrey .      | .50 - 810 - 501 - 38/3       |
| 2829 | 2831                 | . NP                         |
| 2833 | A J Morales          | .85 816-931-5649             |
| 2834 |                      | .88 • 816 -753 -7210         |
| 2835 |                      | .90 816-561-3594             |
| 2837 |                      |                              |
|      |                      | INF                          |
| 2844 | Thomas Saragoza      | .98 816-531-7387             |
| 2845 | L100 N L 1 7 7 7 7 7 | NP                           |
| 2846 | Raiph Morales .      | .98 816 -531 - 0722          |
| 2847 |                      | NP                           |
|      | TH ST INTS           |                              |
| ***  | 7111 01 11010        |                              |
| •    |                      | 64111                        |
| 3600 | Larry Selis          | 84 • 816 -756 - 2937         |
| 3601 | Joseph M Murray      | 97 • 816 -753 ◊7322          |
|      |                      |                              |
| 3610 | Courtney Watkins     | .87 • 816 -931 -7787         |

|                   |                  | 64111                      |
|-------------------|------------------|----------------------------|
| 3600              | Larry Selis      | 84 • 816 -756 - 2937       |
| 3601              |                  | 97 • 816 -753 ◊7322        |
| 3610              | Courtney Watkins | 87 • 816 -931 -7787        |
|                   |                  | 94 816-931-7787            |
| 4                 |                  | 87 816-931-7787            |
|                   |                  | . 92 9 816 -931 - 7787     |
|                   |                  | 94 9 816 -931 - 7787       |
| 3645 <sup>°</sup> | E D Walker       | . = 816 -561 - 4721        |
| 3649              | Hollie Mobi      | . 98 • 816 -531 -8862      |
|                   |                  | . 30 - 610-331-6602        |
|                   | ENTINE RD INTS   |                            |
| 3658              |                  | . 84 • 816 - 561 - 3134    |
|                   |                  | .90 816-931-2050           |
| 3659              |                  | . NP                       |
| 3660              | D L Cranmer      | .96 • 816 -561 -9483       |
| 3661              | G Krizman        | . 93 • 816 - 931 - 4301    |
| 3663              |                  | . 92 • 816 -931 - 1965     |
| 3664              | Kay E Johnson .  | .84 816 -756 0718          |
|                   |                  | 84 • 816 -756 0718         |
| 3668              |                  | .95 • 816 -931 - 7069      |
| 3669              |                  | 816 -753 - 3383            |
|                   |                  | <b>□ • 816 -753 - 3383</b> |
| 3672              |                  | AID                        |
| 2075              | 1 n ca           | 05 - 010 021 7015          |

| WESTPORT RD INTS  | ı   |     |
|---|---|-----|
| W 43RD ST INTS  | . NP  |     |
| AS ASTES OT INITO   | i   |     |
| 301 O Almen C B Ball M S Barker Craig B Barnett Harold Bingham R D Bitters Janet Blake Marshall Bliss A F Bolt Betty Bowers Mary Bras Richard P Brous Robert C Cyne F A Colburn Frank M Cooper D M Cortner I S Cox J C Craig M J Crouch Lewis L Dail Carmen Daniel F L Dycus Richard A Erickson Perry Faeth Emil R Favaro Earl Feeley E Fennell L D Gatz E N Gillmor M F Glore S Gradinger Joan Grate B J Hernandez E M Hickman Alice A Hoyt Paul A Jordan D Keplinger I M Knight Lois F Lanning Edward G Lee E MacKiewicz Janet Malcolm M Milledge V L Mitschele Ida Moore R Morrow Mabel Neil Neale H Oliver Francis Paxton Francis Pillipis F Pierce | . 98 816 - 561 - 9142<br>. 96 816 - 753 • 4241<br>. 96 816 - 753 - 6820<br>. — 816 - 561 - 7479<br>. 97 816 753 - 0314  |     |
| M S Barker  | 96 816 - 753 - 6820   |     |
| Lraig Β Barnett .,<br>Harold Bingham .  | 97 816 -753 -0314   |     |
| R D Bitters   | .97 816 -753 -0314<br>.98 816 -931 - 1645   | •   |
| Marshall Bliss  | .97 816 -960 - 1316<br>- 816 -960 - 7206  |     |
| A F Bolt  | . = 816 -931 -1746  |     |
| Mary Bras   | . П 816-753-2547<br>. П 816-531-5864<br>. 96 816-931-1004   |     |
| Richard P Brous   | 96 816 -931 - 1004  | •   |
| F A Colburn   | 96 816 931 - 1004<br>96 816 - 960 - 1212<br>97 816 - 753 - 7661<br>98 816 - 753 - 6377<br>96 816 - 753 - 2871<br>- 816 - 960 - 0352<br>97 816 - 756 - 2736<br>98 816 - 931 - 5096<br>97 816 - 651 - 2233  |     |
| Frank M Cooper  | .98 816 -753 -6377  |     |
| I S Cox   | - 816 -960 - 0352   |     |
| J C Craig   | .97 816 -756 - 2736   |     |
| Lewis L Dail  | 97 816 -561 -2233   |     |
| Carmen Daniel .   | л 816 –931 –7651<br>96 816 –931 –7651<br>96 816 –531 –3689<br>п 816 –561 – 3356<br>96 816 –531 – 4959<br>98 816 –531 – 7466   |     |
| Richard A Erickson  | п 816-561-3356  |     |
| Perry Faeth   | .96 816-531-4959  <br>98 816-531-7466   |     |
| Earl Feeley   | . H 816-561-4174<br>.97 816-561-5717  |     |
| E Fennell   | .97 816-561-5717  <br>- 816-931-0681  |     |
| E N Gillmor   | 97 816 -756 - 2008  |     |
| M F Glore   | .98 816-931-6262<br>.98 816-753-8534  |     |
| Joan Grate  | .96 816-756-0716  |     |
| B J Hernandez .<br>F M Hickman  | .96 816 -561 - 1250  <br>- 816 -531 - 8576  |     |
| Alice A Hoyt  | .97 816 -531 - 5936   | •   |
| Paul A Jordan .  D Keplinger  | .97 816-561-5875  |     |
| I M Knight  | 98 816 -753 -6272   |     |
| Edward G Lee .  | .98 816-531-0261  |     |
| E MacKiewicz  | 816 -960 - 3739   |     |
| M Milledge  | .97 816-531-1340  |     |
| V L Mitschele   | 97 816 - 561 - 5717<br>- 816 - 931 - 0681<br>98 816 - 931 - 0682<br>98 816 - 931 - 0622<br>98 816 - 931 - 0622<br>98 816 - 753 - 8534<br>96 816 - 561 - 1250<br>- 816 - 561 - 8576<br>97 816 - 561 - 909<br>97 816 - 561 - 909<br>97 816 - 561 - 909<br>98 816 - 561 - 0252<br>98 816 - 561 - 0253<br>98 816 - 561 - 0253<br>98 816 - 561 - 0253<br>98 816 - 561 - 0253<br>97 816 - 561 - 0253<br>98 816 - 561 - 0253<br>97 816 - 561 - 0253<br>97 816 - 561 - 0253<br>97 816 - 561 - 0253<br>98 816 - 561 - 0253<br>97 816 - 561 - 0253<br>98 816 - 561 - 0253 |     |
| R Morrow  | - 816-561-0259 98 816-331-04402 99 816-753-7998 98 816-531-0310 97 816-950-0269 98 816-531-3166 96 816-531-5782 96 816-531-782 96 816-531-8921 96 816-531-8921 97 816-553-8086 11 816-753-8086 12 816-531-53-8086 98 816-561-758-998 98 816-561-758   |     |
| Mabel Neil  | .98 816-531-0310  |     |
| Francis Paxton  | .97 816-960-0269  | ,   |
| Frances Phillips .  | 98 816 -531 - 3146  |     |
| Frances Phillips E Pierce Paul W Plattner David M Proctor J Charles Quinlan Anna B Randolph Mary M Reefer Myer M Rich Dorothy F Riggs Elizabeth Ross Urban A Schick L M Schwamb   | 96 816-931-7344   |     |
| David M Proctor J   | r 97 816 - 531 - 8921<br>96 816 - 753 - 8590  |     |
| Anna B Randolph   | .97 816 -753 -8086  |     |
| Mary M Reefer .<br>Myer M Rich  | . H 816-753-0969<br>97 816-531-4548   |     |
| Dorothy F Riggs   | .96 816 -753 - 6729   |     |
| Urban A Schick  | 98 816-561-7958   |     |
| L M Schwamb .   | . д 816-561-6703  |     |
| James C Shelton J   | .97 816-531-7358<br>lr98 816-531-7707   |     |
| L M Schwamb<br>C Sharp<br>James C Shelton J<br>Margaret N Simond  | s 97 816 - 753 - 8960   |     |
| B Stand   | .97 816-531-7052  |     |
| Walton W Steele   | .97 816 -531 - 1028   | ۱ ٔ |
| Margaret N Simond<br>Freda E Stacy<br>B Stapp<br>Walton W Steele<br>D E Stepp<br>H E Stewart<br>Courtney H Taber<br>Mary E Thomson<br>Esthar R Tray   | 98 816-561-7958 97 816-531-5340 11 816-561-6703 97 816-531-7358 198 816-531-7707 897 816-531-7052 97 816-531-7052 97 816-531-1028 98 816-531-1028 97 816-531-6404 - 816-756-0721 - 96 816-531-6404  |     |
| Courtney H Taber  | . = 816 -756 - 0721<br>.96 816 -931 - 8390  |     |
|   | .97 816-960-1791  |     |
|   | .98 816-931-4722<br>.98 816-960-0746  |     |
| V W Walch   | .98 816 - 561 07702   |     |
| Chas E Waldron Jr<br>V H Weatherly  | - 816-960 ♦7260<br>.96 816-531-0280   |     |
| Thomas A Webster  | · - 816 -561 - 3144 🖡   |     |
| Leslie J Wells .<br>H Williams  | .98 816-960-0348<br>.97 816-753-3872  |     |
| I E Wilson  | .97 816 -531 - 2223   |     |
| Charles H Young<br>F Zimmerman  | .96 816-753-0881<br>.96 816-753-3353  |     |
| ★ Bishop Spencer P  | 196 816-931-42// }  |     |
| ★ Byers Fred C DDS<br>★ Cortner D&Mary M  |   |     |
| 308   |   |     |
| See Building Drtv   |   |     |
| 311 4312 4315 4318<br>319 4321  | . NP<br>. NP  |     |
| 322 Jesse Omelas  | 816 -753 - 8539   |     |

| B Stapp 9/ 816-531-8/18 [              |                           |
|--|---------------------------|
| Walton W Steele . 97 816 -531 - 1028   | - W 75TH ST INTS          |
| D E Stepp 96 816 -931 - 8786           | 7500                      |
|  | 7500                      |
| H E Stewart 97 816 -531 - 6404         | 7515 Gregory T Cotton     |
| Courtney H Taber 816 -756 - 0721       | 7516 John J Klug 61       |
| Mary E Thomson . 96 816 - 931 - 8390   | 7510 Julii J King 01      |
| Esther R Trew 97 816 -960 - 1791       | 7518 Patrick M Bickers    |
| V F Truog 98 816 -931 - 4722           | 7519 Nick Burk 78         |
| Edith Wake 98 816 - 960 - 0746         | 7522 Robert Swearengin 97 |
|  | 7523 James Huston 91      |
|  | K Huston 92               |
| Chas E Waldron Jr - 816 -960 ◊7260     | 7526 Stan Henry           |
| V H Weatherly 96 816 -531 - 0280       | 7527 David Cass 98        |
| Thomas A Webster - 816 - 561 - 3144    | 7530 K Herrin 98          |
| Leslie J Wells 98 816 - 960 - 0348     | 7531 B C Fasken 86        |
| H Williams 97 816 -753 - 3872          |                           |
| I E Wilson 97 816 -531 - 2223          | 7534 K C Minter 97        |
| Charles H Young 96 816 -753 - 0881     | 7535 James Gubar 62       |
| F Zimmerman 96 816 – 753 – 3353        | 7536 Albert V Amet 65     |
|  | 7538 Pat Sibenaller 90    |
| * Bishop Spencer Pl 96 816 -931 - 4277 | 7539 J C Dill 67          |
| * Byers Fred C DDS 98 816 -931 - 5262  | 7540 Said B Awad 72       |
| ★ Cortner D&Mary MD 96 816 -531 - 2871 | 7543 C.S. Jones 81        |
| NP                                     | 7547 Tracy L Duesing . 98 |
| 4310 Madison                           | 7600 Aaron Jones 98       |
| See Building Drty                      | B A Riddle 92             |
| 4312 4315 4318 . NP                    | 7601 Jeff Bloskey 96      |
| 4321 NP                                | 7602 R C McDowell 95      |
| Jesse Omelas 816 -753 - 8539           | 7605 Glen E Kohl 56       |
| NID                                    |                           |
| NP                                     | 7609 L R Harvel 66        |

| 7241<br>7244                         | JA Reed<br>7245   | 94 •<br>. NP | 816-333-3130   |
|--------------------------------------|---|--------------|--|
|                                      | RD ST INTS  | . 546        |  |
| 7300                                 | Duke J Baber  | 61           | 816-444-9097   |
| 7303 *                               | Tate Piano Service  | 86           | 816 -333 09801   |
| 7309                                 | Tate William A Jr   | 92 o         | 816 -333 \$9801<br>816 -444 -4370  |
| 7310                                 | Hans J Haywood . H B Warriner Jr . Theodore F Geppert Kevin Niederhauser  | 77           | 816 -361 - 1235  |
| 7311                                 | Theodore F Geppert  | 96 •         | 816 - 361 - 0549   |
| 7320<br>7323                         | Kevin Niederhauser  | 97 •         | 816 ~363 ~4952   |
| 7323                                 | Gregory E Muleski<br>Danne Webb   | 96 •         | 816 -523 -0220<br>816 -363 -6110<br>816 -363 -1528   |
| 7327<br>7328<br>7331                 | Dick Young  | 97           | 816 - 363 - 1639   |
| 7320                                 |   | NP           | ,  |
| 7338                                 | John Stokes   | 90 •         | 816 -822 - 0606<br>816 -361 - 5019   |
| 7344                                 | Jim White   | 91 •         | 816 - 361 - 5019   |
|                                      | TH ST INTS  | 94           | 010 500 5440   |
| 7400                                 | Ed Nicholson  |              | 816 -523 -6448<br>816 -523 -6448<br>816 -523 06301   |
| 7401                                 | Bob Fama  |              | 816 -523 06301   |
| 7406                                 | Karen Knox  | Д            | 816-361-3515   |
|                                      | C Talley  | 97           | 816 -333 -5972   |
| 7409                                 | C Eastwood Ed Nicholson Bob Fama Bob Fama Karen Knox C Talley  J E Smith Clinton Brumback Lisa L Kusnetzky D Guyol-Meinrath D L Weissinger P Lobach John Hubbard Greg G Brown Suzanne Carter  | . NP         | ,,,,,,,,,,,,,,,,,,,,,,,,,,,,,,,,,,,,,,   |
| 7414<br>7417                         | J E SMM   | 64           | 816-333-7090   |
| 7424                                 | Lisa I. Kusnetzky   | 97 •         | 816 - 363 - 3587   |
| 7425                                 | D Guyol-Meinrath .  | 94 •         | 816 -822 - 2572  |
| 7426                                 | D L Weissinger  | 72 •         | 816 -363 04317   |
| 7428                                 | P Lobach  | 98 •         | 816 -822 - 1890  |
| 7429                                 | John Hubbard  | 9/•          | 816-361-518/   |
| 7429<br>7433<br>7434<br>7435         | Gieg o biowii   | NE           | 010-323-4343   |
| 7435                                 | Suzanne Carter  | 91 •         | 816 -333 -9048   |
| 7445                                 |   | . NP         | P  |
|                                      | TH ST INTS  |              |  |
| 7500<br>7514                         | M K Murphy  | , NF         | 016 222 2021   |
| 7515                                 | M K Murphy Gregory T Cotton   | - •          | 816 -333 -3031<br>816 -333 -3695   |
| 7515<br>7516                         | Gregory T Cotton . John J Klug  | 61 •         | 816 -444 - 6454  |
| 7518                                 | Patrick M Bickers   | -            | 816 - 333 - 3695<br>816 - 444 - 6454<br>816 - 361 • 9204<br>816 - 363 - 1144<br>816 - 523 - 2270<br>816 - 444 - 6933<br>816 - 361 - 3848<br>816 - 822 - 7078   |
| 7519<br>7522<br>7523                 | Nick Burk Robert Swearengin James Huston  | 78 ●         | 816 -363 - 1144  |
| 7522                                 | Hobert Swearengin   | 9/ •         | 816 -523 - 2270  |
| 1323                                 | K Huston  | 92           | 816 - 361 - 3848   |
| 7526                                 | James Huston K Huston Stan Henry David Cass K Herrin B C Fasken K C Minter James Gubar Albert V Amet  | п            | 816 -822 - 7078  |
| 7526<br>7527                         | David Cass  | 98           | 816 -444 - 3140  |
| 7530<br>7531<br>7534<br>7535         | K Herrin  | 98 •         | 816 -444 - 5439  |
| 7531                                 | B C Faskeri   | 07 -         | 816 - 444 - 5439<br>816 - 444 - 8646<br>816 - 822 - 8618<br>816 - 523 - 7951<br>816 - 523 - 7951<br>816 - 333 - 0793<br>816 - 333 - 0793<br>816 - 363 - 5337<br>816 - 361 - 2746<br>816 - 523 - 6389 |
| 7535                                 | James Gubar<br>Albert V Amet  | 62           | 816 -523 - 7951  |
| 7536                                 | Albert V Amet   | 65           | 816 -523 - 8671  |
| 7538                                 | Pat Sibenaller J C Dill   | 90           | 816 -822 - 1273  |
| 7539                                 | J C Dill  | 67 ●         | 816 -333 - 0793  |
| 7540<br>7543                         | Said B Awad C S Jones   | 81 .         | 816 -363 - 3337  |
| 7547                                 | Tracy L Duesing   | 98 •         | 816 -523 -6389   |
| 7600                                 | Aaron Jones   | 98           | 816 -444 - 7301  |
|                                      | B A Riddle  | 92 •         | 816 -361 -6957   |
| 7601                                 | Jeff Bloskey  | 96 •         | 816 -333 - 5037  |
| 7602<br>7605                         | Glan F Kohl   | 56           | 816-323-7017   |
| 7609                                 | I R Harvel  | 66 •         | 816 -363 - 4635  |
| 7610                                 | J Lackey-Harrison   | 92 •         | 816 -822 - 9694  |
| 7612                                 | Eric L Aust   | -            | 816-333-9997   |
| 70.4                                 | William Round   | 95 •         | 816 -333 - 0080  |
| 7614<br>7615                         | Lari I Unappeli   | . DD ▼       | 816 -444 - 9864  |
| 7616                                 | James W Fuchs   | 93           | 816 - 363 - 5117   |
| 7617                                 | W C Tillotson   | 56 •         | 816-444-0837   |
| 7621<br>7626                         | John King   | 98 •         | 816-361-4176   |
| 7626                                 | Mark L Obanion .  | 9/ •         | 816-523-6575   |
| 7627<br>7628                         | Mai Thomas K Crain  | 60 •         | 816-333-0442   |
| 7629                                 | Arthur Wortman  | 79 •         | 816 -523 - 8940  |
| 7627<br>7628<br>7629<br>7633<br>7636 | C S Jones Tracy L Duesing Aaron Jones B A Riddle Jeff Bloskey R C McDowell Glen E Kohl L R Harvel J Lackey-Harrison Eric L Aust William Round Eari T Chappell L Henning James W Fuchs W C Tillotson John King Mark L Öbanion Bruce Newland Maj Thomas K Craig Arthur Worman 7635 C E Melson | . NF         | P  |
| 7636                                 | C E Nelson G E Golden   | 66 •         | 816 -333 - 8022  |
| 7640                                 | U E Golden  | 76 ●         | 816 -333 - 8022<br>816 -333 - 5753<br>816 -333 - 5530  |
| 7644                                 | Mark Golden   | _<br>□ •     | 816 -444 -6716   |
| 7646                                 | Lisa Lacy   | 77 •         | 816 -333 -5530<br>816 -444 -6716<br>816 -444 -4869   |
| 7652                                 | Jesse M Medina  | 67 •         | 816-444-7230   |
| - W 77                               | Jesse M Medina TH ST INTS Cavanaugh Png Std   | 7+           | 846 222 2444   |
| 7/13*<br>7717                        | Kevin Kreichhaum  | // ·         | 816-444-4845   |
| 7721                                 | Cavanaugh Pno Std<br>Kevin Kreighbaum   | . NF         | P  |
|                                      | consent of the publish  |              |  |
| ied Home                             |   |              |  |
|                                      |   |              |  |
|                                      |   |              |  |

3672 3675 3681

. 96 • 816 -221 - 1732 . NP . M 816 - 471 - 6274 - 816 - 471 - 1607 94 • 816 - 842 - 55324 - 816 - 842 - 3025 . NP 95 816 - 421 - 1932

. NP .95 816 -421 - 1932 .95 816 -421 - 1932 .11 816 -842 - 3830 .NP

. 95 816 -842 -6541 . NP \_\_\_

. NP - ● 816 -221 -6816 . NP

- NP 816 -221 -6816 NP 83 • 816 -842 -4315 87 816 -842 -4315 87 816 -421 -0598 92 • 816 -471 -1516 - 816 -471 -1516 - 816 -471 -4524 NP 83 • 816 -221 • 5217 NP 96 • 816 -474 -4363

816 -842 - 9379

NP 94 • 816 - 221 - 7260 - 816 - 221 - 2546 NP - 816 - 471 - 0783 - • 816 - 842 - 5002 NP 95 • 816 - 421 - 4038

NP .95 • 816 - 421 - 4039 .85 • 816 - 842 - 6234 .97 816 - 221 - 8168 .90 816 - 221 - 0231 .96 816 - 221 - 0765 .97 • 816 - 842 - 7646

. NP . 98 • 816 -221 -6124 . NP

. ∏ • 816 -421 - 2588 . NP . 96 • 816 -471 - 8255 . 94 816 -472 - 8704

Allan Winkler 1602 F C Lewis J Stocker J A Wolters

Greg Grimm

Ken Burden Lisa Correu Lisa Correu

Andy Rowzee

C A Coleman

Antonio Sierra Lidia Sierra William Vogt A L Blumer John McDonald K Andrews Lisa Schwartz 1629 Michael F Martin

Mich 1637 James Hickisch

W 17TH ST INTS

R A Laderoute Susi Lulaki

K L Marts M Mason 1659 1660 1661

Juan Navarrete
M C Fink
B Klueptel
Bruce Smith
Bruce Smith
Carol Haenisch
1723

Harold McDonald

Maria D Gamboa 1736 Olivia Valles Sandra Valles

ael F Martin

п

ΝP

3681 NP
- W 37TH ST INTS
3700 Craig Hakkio - 816 -753 - 4207
--- Andrew McCann - 816 -753 - 4207

Elva Orten . 83 816 - 561 - 7457 4444 4445 . NP Chris Fugitt . II 816 - 756 - 0817

4441 4444 4445 Chris Fugitt . II 816 -756 -0817 4500 4501 \* Martin&Assoc Inc 98 816 -756 -3383 4503 \* NP 4

3 816 -561 - 7497 NP

|   | 1997-1998 KANSAS CITY COL   | E'S PAGE 719   | MADISON AVE  |
|---|---|--|--|
| Weaver 696-1131   | W 005 0067  | 1658 1659 1660 1661 . NP   | 3660 D L Cranmer   |
| Perker 96 339 - 6819 Lerson 96 469 - 6127 Zarin 96 663 - 2461 Lesso Anthry 1 338 - 1927 | 14725 Edward Mills Jr   | 1685 M C Fink   158  | 3664 Kay E Johnson   |
| 2   2   3   4   5   6   6   6   6   6   6   6   6   6                                   | 2000 Int At 1100 Armour Rd  North Kansas City  1100 1999 CT 200 SE.H 7  | 1717 Carol F Haenisch  | 3669 R M Gregory 86 • 531 – 3199 R M Gregory 96 • 531 – 6157 Steven A Mitchell 1 531 – 6157 3672 P C Forte 86 931 – 9311                                 |
| J Kress   | 1100- 1999 CT 200 \$E.H 7<br>2000- 2599 CT 201 \$D.H 7<br>1207* Future Foam Inc 88 842-5745<br>1219* Lof  | 1725 Harold Mc Donald  | Diana McEver   |
| Shaner  | 2000 - 2599 CT 201 SD.H / 1207★ Future Foam Inc 88 842 - 5745 1219★ Lof II 421 - 6008 ★ Libbey Owns Frd II 421 - 6008 1737★ Negrii Foods Inc 87 221 - 1010 1805★ Dry Ice Inc 96 471 - 4443 1807★ Opprints Unitd 89 471 - 7227 1813★ Mdwstrn Ming Svc 96 421 - 1085  | 1721 1723 NP 1725 Harold Mc Donald 94 • 221 - 6124 1726 1733 1735 1736 NP 1737 Olivia Valles 94 • 471 - 8255 Sandra Valles 94 • 472 - 8704 1739 1741 1743 1744 NP 1750 B Hardin NP 1750 B Hardin 93 • 221 ∘ 2911  ■ W 18TH ST INTS 1810 ★ Shis Ks Ctv Mssr 92 871 - 7930 | 3681 NP •  |
| Foranti 96 663 – 3168 Flocati 96 491 – 0289 Rose 1 696 – 0795 Voung 94 451 – 7722       | ADMOIN OR ON  | — W 18TH ST INTS<br>1810★ Schis Ks Cty Mssr 92 871-7930<br>★ Switzer Annex Bldg 92 0 871-7930  | 3701 Cary C Godoman 33 • 331 - 5020 3707 Judith L Bradley . 72 753 0 7854  |
| Toung   | 2015 2016 NP<br>2017 Melanie Morgan 96 842 – 8434<br>3 RESIDENCE 7 BUSINESS   | ** Switzer Annex Bidg . 92 © 871 – 7930<br>1829 ** Heert Amer Family . 94 871 – 8115<br>1840 1842 NP   | 3712 John R Kane Jr  |
| 17 12318 NP<br>NP NP  | NE MACY ST M 64117 At 3200 N Prospect 2600- 2699 CT 205 \$DG 7  | ■ W 21ST ST INTS 2104 2107 2108 NP 2114 Tommy Reyes Jr NP 2115 2117 NP 2118 Angelina Lipari 842-7611 2119 2120 NP 2121 Ray M Sanchez NP 2122 NP 2125 NP 2127 Dan Isalas 96 471-4692  | 3713 Mark E Kelly 90 ● 753 – 5023  |
| NP  | 2610 2611 NP<br>2613 Alan Nickell 88 459–8947<br>2614 NP  | 2115 2117  | ■ W 38TH ST INTS<br>4000 ★ Aviation Lease Grp 931-7300<br>■ WESTPORT RD INTS<br>4300 S Gradinger   |
| NP 498-1181<br>1 Björseth   | ZOID NF   | 2122   | 4301 C. D. Dall 96 753 04241   |
| H   | MADDI AVE M 64132 At 1800 E 83rd 1800 – 2199 CT 95 \$EE16   | 2129 NP<br>2131 E M Castilleja 90 ● 474 – 5371<br>2133 NP  | M S Barker 96 753 - 6820  R E Bedlington - 444 - 6406  R E Bedlington II 531 - 2434  S Bigham 96 531 - 7996  Harold Bingham II 753 - 0314                |
| ST INTS McLemore  | At 1800 E 83rd<br>1800 – 2199 CT 95 \$E.E16<br>1805 Edward McMurray . 60 ● 333 – 2517<br>1808   | 2134 John Munoz  | Harold Bingham   |
| 1241 NP<br>1 Winship II 696-0324<br>1244 12348 NP                                       | 1810   Katherine M Worley   19 303 - 032   1812   Fred J Eisenhauer   69 • 523 - 0643   1821   Frank A Digiovanna   59 • 361 - 0006   1825   NP   1826   NP   1828   NP   1830   NP   1831   Wisher Correction   96 523 - 3753  | 2136 Ceferino Lozano   | Francis Buchanan II 931 - 8416 N L Chappelow - 753 - 1105 B A Clary 96 531 - 3307 213 Robert C Clyne 96 960 - 1212 E B Coffman 96 531 - 0625             |
| Stobaugh - 498 - 5434<br>1 - 100 Stein  | 1828  | 2309 Cipriano Rodriguez  | 213 Robert C Clyne   |
| ## A Serdella   | 1833 Jeff N Riley 80 • 333-4978<br>1834 1835 1843 1844 NP<br>2000 R L Smith 94 333-4770   | 2311 P Kerns   | E B Coffman  |
| Crane   | 2001 2003   | 2316 Frank Miranda   | A E Deacon 561-0910<br>Charlotte G Dight . II 756-2945<br>F L Dycus  |
| Sanko   | 2009 David Stewart  | Robert Kerns   880 = 221 - 0272  | W Elliott - 753 - 4292 Wilbur B Ennis . 96 531 - 7720 204 R A Erickson Atty . 96 561 - 3356 R Evans . 9331 - 7412  |
| Sanks   Ahnes   96   663 - 2779   | 1831 ★ Winks Ceramics   | + Quenut Print & Mail 94 @ 221 - 1234  | Perry Faeth  |
| Fredrickson   | *Stephanies Bus Ln  | * Output Tchnigs   |  |
| Symonds   | 2134 ROBERT MACKIN 2 BUSINESS  MADDOX AVE K 66103   | 2601 * The Roasterie Inc 96 931-4000   | Chas R Golder Sr — 531 \0.8170   |
| Sample  | 3rd N of 2600 Merriam Blvd<br>1400— 1599 CT 450 \$EF24  | 2604 Patrick D Dobson — • 753 – 8560<br>2606 NP<br>2608 Manuel Martinez 84 • 753 – 0632<br>2609 T Melgoza 77 • 931 – 9261<br>2610 Eric Wilbanks 94 531 – 8380  | Joan Grate   |
| Section F Jardine 96 897-4214   | 1418 Raymond Kirch /1 236-802/  | 2612 Dan F McNamara 56 931 – 0942  | J A Hullsick 931-7728  |
| Ball  | 2801         George W Teeters         .56         262 – 7280           2609         A R Walker         .85         722 – 2353           2612         2616 2619         NP           2620         Liberty Alden         .82         384 – 3523           2625         Doug Menteer         .85         677 – 2541           8         RESIDENCE  |  |  |
| Sect Wegner 681-1485<br>Sect Berg Jr 685-2691   | 2625 Doug Menteer 85 677 – 2541<br>8 RESIDENCE  | 2013 2014<br>2015 Miguel Meneses 95 • 753 − 0211<br>2616 NP<br>2617 Charles R Clark 91 • 931 − 5278<br>2618 Andrew M Alvarez 60 • 561 − 5646<br>2620 NP<br>2621 John Moreno 92 931 − 2019  | Veva Killer  |
| Lary Gustafson  | 6th W of 500 Broadway S 4500 Int  | John Tinoco 56 ● 561 – 5842<br>2622 NP<br>2623 Raymond Diaz 58 561 – 4909  | L M Mead   |
| Pract   96  | 500- 599 CT 1 \$E026<br>1300- 1399 CT 11 \$A026<br>1500- 1899 CT 29 \$E026  | 2624 Salvador Lopez  | J Moore  |
| A Sisti   | 2100- 2399 CT 30 \$EE26<br>2500- 2999 CT 45 \$EE26<br>3800- 3799 CT 46 \$CF26   | 2630 Linda D Reyes   | Margaret K Oliwine   |
| Besman  | 4200- 4299 CT 70 \$D.F26<br>4300- 4599 CT 71 \$D.G26<br>4600- 4699 CT 73 \$B.G26<br>7200- 7699 CT 92 \$B.E16  | 1 2634 Ing   Reves 66 • 531 - 7447   | 7   Erancie Payton II 960-0269   |
| Top Young   | 7700 8499 CT 93 \$D.E16<br>8500 9499 CT 99 \$C.F16<br>950010399 CT 100 01 \$8 F16   | C Rodriguez 95 753-2786 2636 2637 2638 2639 NP 2642 Salvador Gutierrez 72 ● 931-9759 2645 ★ RC Graphics Inc  | Paul W Plattner 96 931-/344  |
| Charles E Ide 90 681 – 8478   | 10400-11899 CT 101.05 \$AF16<br>11900-12099 CT 134.07 \$AG16<br>520* Birchmeier Bus 89 421-0355<br>** Birchmeier Bus 89 472-0404  | I W 27TH T2 HT7C W   | 1 Evalua Prostor EL 561 – 8654   |
| THE ST INTS NP  | 1301 Leslie J Wells   | 2700 2706 NP 2708 Ezekiel Amador Jr 87 • 931 – 1923 2710 NP 2712 Kenneth Kentch 56 931 > 0356 Lola J Tilley 92 931 – 0356  | 208 Dorothy F Riggs 96 753 - 6729  |
| P Jordan  | M 64108 1601 1602 NP 1604 Brent Gentry - 421-6901   | 2811 Frances Florido   |  |
| Manual C Piner 95 897 • 624   | 1606 J A Wolters  | 2825 NP 2827 FK McCaffrey  | 9 W J Shaw - 980 - 0863<br>Margaret N Simonds II 753 - 8960<br>George P Smith - 581 - 8946<br>Robert B Snook - 561 - 6506<br>Freda E Stacy II 531 - 7052 |
| Moncke  | 3 1612 Ken Burden   | 2831 NP • 2833 A J Morales 85 • 931 – 5645 2834 Richard Ramirez  | Freda E Stacy 1 531-7052<br>B Stapp 531-8718<br>Walton W Steele 531-1028   |
| SM66223   | 1614 Andy Rowzee  | 2813 2817 2818 2821 NP 22 756 - 3217 2822 E Florez   | 4 111 D E Stepp 96 931-8786<br>H E Stewart - 531-6404<br>313 Ross E Taggart 96 756-5986<br>Mary E Thomson 96 931-8390                                    |
| ### A Sore  | Michelle Martin   | 2846 NP • 2847 NP •  | A L Iyler  |
| Retent J Boileau  | 7 1623 Lidia Sierra . 78 842-4315<br>2 1624 William Vogt . 87 421-0598<br>5 1625 A L Blumer . 92 • 471-1516   | 2910 D Lienhard  | Josephine Washburn   |
|   | 0 John McDonald   | 3600 Larry Sells   | 7 Herbert J Westring 931-7935<br>7 Aileen Wheelock   |
| Sheri Willis  | 10 1 1028 1029  | * Watkins Courtney   | 7   Sara Williamson  |
| 2000 James ↔ 000 – 423  | 12 1 1640 1644 NP   | 3645   | 4010 F 7:  |
| Schult  | 13 1647 Tina L Tucker 95 • 421 − 747 € 1648 Ethel Garrison 67 • 842 − 715 € 1651 1650 R A Laderoute 94 • 221 − 726 € 1651 1654 NP 93 • 221 − 726 € 1651 1655 Nick Roberts 93 • 221 − 472 € 166 MAY NOT BE KEY PUNCHED ENTERED INTO A COMPILIBITION OF THE PROPERTY OF THE PRO | 3050 U N NENNAME   | # Geiger G L RN  |
| COPYRIGHT INFORMATION ON THIS PA  | GE MAY NOT BE KEY PUNCHED ENTERED INTO A COMPA<br>Listing To Directory —— New Listing To Street   | 95,96,Etc. — Year First Listed 1995,96,Etc. • — \  | Verified Homeowner   |

poq

2

name

your

Put

your type

heading

every l

under ever

⋛

## accent **ADVERTISING**

Serving Businesses Since 1965

- Promotions
- Premiums
- Business Gifts

816-842-1860 FAX 816-471-4836

1227 Clay St. North Kansas City, MO 64116

#### O HOMEOWNER

474-4633

LYON AV-Contd

#### MADDI ST -FROM 8300 BLK OF THE PASEO EAST

• ZIP CODE 64131 • THE PASEO INTERSECTS 1805 Mc Murray Edw B & Vincie M 3 © 333-2517

© 333-2517

1808 Vacant

1810 Worley Kath M ③ © 363-0392

Howery Marie 363-0392

1812 Eisenhauer Mary ③ © 523-0643

1821 Di Giovanna Josephine ⑤ © 361-0006

1825★Toley J D & E K © 333-9807

1826 Carter Allen & Trena M ② ©

Brown Sheri A

1828 Foreman Angel ②

1830 Houk Clarence W & Irene F ③ ©

333-6718

1831 Winkinhoffer Geo W & Shirley ③

© 523-3753

@ 523-3753

© 523-3753
Winks Ceramics 523-3753
1833 Riley Jeffrey N 3 © 333-4978
1834-1835 Vacant (2 Hses)
1843★Amrine Angelia 444-0640
1844★Leeper Ralph ©
2000 Ramsey Walter H & Mildred I 3 © 333-0920
2001 Vacant
2003★Perkins Anthony ©
2004 Rice Chas V & Robin R 2 © 363-4934
2007 Schultes Wes & Sylvia 3 ©

363-4934

2007 Schultes Wes & Sylvia 3 ⊚
363-1062

2008 Aldridge Frances 3 ⊚ 523-2506

2009 ★Stewart David & Peggy ⊚
523-8949

2020 Perkins Mike & Sally 2

2100 Rutledge Stanley R & Teresa L 2

2101 Vacant

2108 Not Verified
2121 Corder Nathan G & Beatrice E 3
◎ 333-9978

2125 Vacant

2128 ★Cross Carol

2125 Vacant 2128 ★Cross Carol 2129 Johnson Carolyn B 2 361-1800 2130 Powell Michl G & Gaye 3 ⊚ 361-8860 2132 Vacant

#### MADISON AV -FROM 900 WOODSWETHER RD SOUTH

ZIP CODE 64105

479 Vacant 515 AMERICAN FELT CO 842-3388 520 J & F EXPRESS 421-0355 • INTERCITY TRFWY INTERSECTS • ZIP CODE 64101

• W 8TH INTERSECTS
• (NOT OPEN BET W 8TH AND
• W 13TH)

W 13TH INTERSECTS

• W 14TH INTERSECTS
1539 Vacant
1541 Villanueva Genaro I & Theresa 221-2498 • ZIP CODE 64108

• ZIP CODE 64108
1600-1601 Vacant (2 Hses)
1604★Hamcho Bassam 283-3950
1606 Katlin Julia 9+ ⊕ 421-7439
1609 Katlin Wm & May 9+ ⊕ 421-2968
1612★Atkinson Kathy L
1614★Lally Jill harp player
Henderson Dan
1616 Vacant

471-4678

1620 Sierra Antonio L & Florence 9+ ⊚
471-7093

1644★Neighbors Steve 221-8879 Upstrs Tucker Kathy S 🚺 471-4526

Downstairs Daniels Ronald & Margaret Mathson
Rear Turner Ronald ☑
1648 Garrison Ethel ⑨+ ⊚ 842-7159
1653 Jackson Turnie L ③ ⊚ 221-4168
1659-1661 Vacant (2 Hses)
1665 ★Fink Mary C 842-6234
1668 Uhl Henry ⑨+ ⊚ 842-5388
1671 Cody E J (Addl Sp)
1675 ★Smith Bruce 221-0231

• W 17TH ST INTERSECTS
1717★Heiman John Henry 842-9804
1725 Mc Donald Harold © © 1726 Vacant
1733 Not Verified
1735 Vacant
★Valles Baltazar & Olivia © 421-7832

1733 Not Verified

1735 Vacant

★Valles Baltazar & Olivia ●

421.7832

Valles Baltazar Jr 421-7832

Valles Sandra P 421-7832

1739 Not Verified

1750 Hardin B [7] ● 221-2911

• W 18TH ST INTERSECTS

1810 FAXON MONTESSORI SCHOOL sch

871.7930

1829 NEW PASEO MAGNET SCHOOL

871.7990

1840 Not Verified

1842 Vacant

• W 20TH ST INTERSECTS

• WEST PENNWAY ST INTERSECTS

• WEST PENNWAY ST INTERSECTS

• W 21ST ST INTERSECTS

2104-2107 Vacant (2 Hses)

2114 ★Reyes Tommy Jr 842-0327

2115 Pecina Antonio C Jr [9]+ ●

2117 Magana Salvador M & Frances [9]+

⑥ 842-9457

2119 Vaca John L [7] ⑥

2120 Ramirez Bachel [6] ⑨ 221-0095

Ramirez Jamie L 221-0095

Ramirez Jamie L 221-0095

Ramirez Jamie L 221-0095

Ramirez Jamie L 221-0095

Ramirez Hachel [6] ⑨ 221-2307

2122 ★Flores Enrique & Bertha L ⑩

221-7609

2123 Nicholopas Nick [2]

2125 Not Verified

2127 Medina Augustin [6] ⑨ 221-2307

2129 Rodriguez Arth G & Margaret M [9]+

◎ 221-4070

2131 Castilleja Elizabeth M [6] ◎ 474-5371

2133 Morales John [2]

2135 River Jenny [3]

2136 Lozano Ceferino & Manuela C [9]+

• (NOT OPEN BET SOUTHWEST BLVD • AND W 25TH)

• W 25TH ST INTERSECTS
2519 UNITED MICROGRAPHICS
SYSTEMS INC laser prntg & micro
filming 221-1234
Output Technologies Inc laser prntgmicro filming 435-3070
2534 ACME SIGN INC 842-8980
2537 DESIGNS FOR THE NEEDLE
needlewk 221-0706
2540 SACRED HEART CHURCH 842-6146
Sacred Heart Rectory 842-6146
Walker Michl Rev 18 842-6146
Walker Michl Rev 18 842-6146

• W 26TH ST INTERSECTS
2600 Lopez Lorenzo & Carmen 19+ ©
931-5285
2601 BARR-THORP ELECTRIC CO INC W 25TH ST INTERSECTS

Advertising Specialties

264

931-9261

Melgoza Tomas & Aricia (19) \* 9

931-9261

Melgoza Tomas Jr 931-9261

Melgoza A Judy 931-9261

Melgoza Adriana 931-9261

2610★Turner P S 531-8824

2612 Mc Namara Mary L (19) + ○ 931-0942

2613 Tinoco John (1) ○ 531-7250

2615-2616 Not Verified (2 Hses)

2617 Clark Chas R & Helen M (19) + ○ 931-5278

Clark Michael A 931-5278

2618 Alvarez Andrew M (19) + ○ 561-5646

2620 Vacant

2621 Tinoco John & Lupe M (19) + ○

561-5842

2621 Tinoco John & Lupe M 19 + ©
561-5842
2621½ Orozco Sylvia 6 561-3394
2622 Banes Pamela A 2 Taylor Michael P 2
2623 Diaz Raymond E & Margt 9 + ©
561-4909

931-0356
Tilley Patricia G 931-0356
Norton Carol A 931-0356
Tilley Lola G 931-0356
• W 28TH ST INTERSECTS
2811 Florido Frances 9 931-2726
2817 Florez Isaac G & Ann 9 + ©
753-0465
2818 Not Verific 2

753-0465
2818 Not Verified
2822★Rocha E ⊚ 756-3217
2825 Vacant
2827 Mc Caffrey F K 🖭 + ⊚ 561-3873
2829 Aguilar Guadalupe M & Delores 🖭 +

2831 Salas Jesus V & Mary L **8 6** 753-2559 2833 Morales Augustine J & Susan M **2 6** 931-5649

2834 Building

2847★Zargosa Rosa © 753-5765 • W 29TH ST INTERSECTS

W 29TH ST INTERSECTS
2910 Vacant
2912 Not Verified
 W 30TH ST INTERSECTS (NOT OPEN)
 (NOT OPEN BET ½ BLK SOUTH OF W 20TH AND

4309 Vacant
4310 MILLER LAW FIRM 531-0755
MILLER RICHD W atty 531-0755
TILDEN JAS C atty 531-0755
BJERG ROBT J atty 531-0755
MILLER STEPHEN R atty 531-0755
MILLER STEPHEN R atty 531-0755
4311★Ross John
Be Lookin Doncha
4315 Not Verified
4319 Anatments

4315 Not Verified
4319 Apartments
In#Moore Blake
In Gillespie Julia
1s Vacant
4320 Alvarez Simon ⑨+ ⊚ 753-0215
Morales Ron 753-0215
In#Robinson S L
Is#Haag Joel E 561-9458
4322#Rimann J 531-2165
4328 ROLF & ASSOCIATES acct 531-1500
Country Club Bank Office Center
(Addl Sp)
4333 I M C PLAZA ofc bldg

100 I M C INSURANCE
MANAGEMENT CORP ins agcy
756-1410
105 DASTA CONSTRUCTION
MANAGEMENT CO constn
mgmt 753-6500
4343 Not Verified
1 Christie [2]
• W 44TH ST INTERSECTS
4400 REAVES BUILDING ofc bldg
756-2100
100 REAVES CRAIG C atty 756-2100
100 HAYNES ANDREW K atty
756-2100

756-2100
200 SLOAN AGENCY THE ins
531-3680
200 WEED INS COUNSEL INC ins

531-2855 204 BOLTE INS AGCY INC ins

204 BOLTE INS AGCY INC ins
756-1150
4401 KISSINGER & ASSOC INC
landscape design & conslt 531-1530
Kissinger Brian T 2 © 531-1530
4420 Office Building
• ROOMS

OOMS
104 METROPOLITAN FEDERAL
CREDIT UNION 931-4164
110 FOLGER EVANS &
ASSOCIATES archts & planners
756-2272

756-2272
150 IMAGEMARK SOFTWARE LABS
INC computers software & serv
753-1316
150 MIRAKEN DEVELOPMENT INC

150 MIRAKEN DEVELOPMENT INC
real est 753-1316
170 SCHMIDT CORNISH & SMITH C
P A'S 753-6063
185 UNIQUE COOPERATIVE
SOLUTIONS INC comp
distributors 931-8872
200 DYSART TAYLOR PENNER
LAY & LEWANDOWSKI Iwyrs
931-2700
222 BERKOWITZ & COOK Iwyrs
753-5000

222 BERROWITZ & COOK IWYRS
753-5000
4434 Zahner Leo W 9 + ⊚ 753-4479
4437 Orten Elva 8 561-7497
Orten Patricia 561-7497
4446 HAMER ADVERTISING CO INC
561-0700
FARM BEST INC calibrators farm
sprayers 561-0700

sprayers 561-0700
4450 Mc Mahon Michl 931-8140
• W 45TH ST INTERSECTS

4500 PLAZA PRE SCHOOL 531-6555

4500 PLAZA PRE SCHOOL 501-0000
4501 Vacant
4504 Plaza Pre School (Addl Sp)
4505 Q E D DATA SOLVE comp data
servs 531-8686
BARR & ASSOCIATE attys 561-1010
CARLSON RANDAL atty 561-2150

4506 Vacant 4510 Not Verified 4520 BUNKER HILL BUILDING 262-4022 • ROOMS

OOMS
ROOMS Irregular
14 ANDCO ARCHITECTURAL
SIGNAGE brass signs & polis co
756-0147
14 LIVERS BRASS PRODUCTS INC bronze ornamental work 756-0147

20 PLAZA COUNSELING GROUP coun serv 531-2900 100 MEYERS DAN & CO 531-4041 101 PLAZA INSURANCE AGENCY

753-8944 105 DOSHI AND ASSOCIATES P C

cpa 756-3020 102 HIGDON & HALE CPA 753-5220 105 DOSHI & ASSOCIATES P C

accts
103-4520 Vacant (2 Businesses)
200 M B F CORPORATION busn
forms 561-0101
301 BLOOD PRESSURE CONTROL
INSTITUTE psychologist
931-1171
302 Vacant

302 Vacant

302 Vacant
303 Whitaker William D atty
531-5333
4521 Apartments
1★Ericson Vaughn S 531-6488
2★Crum Rodney W 531-2897
3★Lemaster Kenneth E 531-4683
4★Decker Robin 753-7801
4523 Apartments
1-4523 Vacant (2 Apts)
3★Steiner Steven 561-4106
4540 Plaza West Parking
• W 46TH ST INTERSECTS

• W 46TH ST • ZIP COP 4600 PLAZA 931 Ro

BUILDING

816-931-5252

419

## WADISON AV -FROM 900 WOODSWETHER RD SOUTH

ZIP CODE 64105 (BET W 47TH AND WARD PKWY CHANGED TO ROANOKE PKWY) 79 Vacant 15 American Felt Co 842-3388

Vacant
INTERCITY TRFWY INTERSECTS

INTERCITY TREWY INTERSECTS
ZIP CODE 64101
W 4TH ST VIADUCT INTERSECTS
W 8TH INTERSECTS
(NOT OPEN BET W 8TH AND
W 13TH)

W 13TH INTERSECTS W 13TH INTERSECTS
1903 Vacant
1905 Vacant
W 14TH INTERSECTS
1539 No Return
1541 Villanueva Genaro 221-2498
2IP CODE 64108
1000 No Return
1001 Vacant
1002 Hamilton Howard L 842-1118

1604 Vacant 1606 Katlin Julia 421-7439 1609 Katlin Wm ⊚ 421-2968 1614 Hainey Jane

1615 Vacant
1616 Hayden Pauline 842-9290
1617 Richardson Jessie Mrs ⊚ 471-4678
1620 Sierra Antonio ⊚ 471-7093
1623 Sierra Lydia ⊚ 842-4315

1623 Sierra Lydia ◎ 842-4315
1624 No Return
1625★Wiley Marki
1626 Hardin S V ◎ 471-5933
1630 Atchley Jack ◎
1633 Martin Michl F contr ◎ 221-2797
1637★Hickisch James H ◎
1644 Maximovitch Julie 472-0344
1647 Tucker Cathy
Downstairs★Richardson Patty A
1648 Rear Turner Ronald
1648 Garrison Ethel ◎ 842-7159
1653★Jackson Turnie L ◎ 221-4168
1661 Vacant

1868 Uhl Henry 842-5388
1871 D & W Marketing auto shades & leather goods 221-3015

W 17TH ST INTERSECTS

1717 Vacant 1717 Vacant 1725 Mc Donald Harold 1726 Vacant 1733★Tooley Elie M 221-5436 1735 Valles Baltazar 421-7832

1737 Vacant

1737 Vacant
1739 Sanders Susie ◎ 421-1537
1750 Hardin B Mrs ◎ 221-2911
W 18TH ST INTERSECTS
1810 Switzer Headstart Center 421-7818
1829 Switzer Elementary School 421-5242
1840 Houcks Elmer L 842-7496
1842 Vacant
W 20TH ST INTERSECTS
WEST DENNWAY ST INTERSECTS

W 20TH ST INTERSECTS
WEST PENNWAY ST INTERSECTS
W 21ST ST INTERSECTS
2104 Vacant
2107 No Return
2114 Vacant
2115 Pecina Antonio C Jr ⊚ 474-0315
2117 Magana Salvador ⊚
2118 Arzola Salvador ⊚ 842-4726
2119 Vaca John L ⊚
2120 Ramirez Rachel ⊚ 221-0095
2121 Sanchez Ray 472-8571
2122 Zamarripa Francisco ⊚ 221-8663
2123 No Return
2125 Aguirre Rudy ⊚ 471-7648

2123 No Return 2125 Aguirre Rudy © 471-7648 2127 Medina Augustin © 221-2307 2129 Rodriguez Arth G © 221-4070 2131 Castilleja Elizabeth M © 474-5371

2133 Vacant

2133 Vacant
2134 Munoz John ⊚ 221-1386
2135 ★River Jenny
2136 Lozano Ceferino ⊚ 221-6639
2137 Chavez Candido Jr 842-1383
2139 Guerra Bartola R Mrs ⊚ 421-8436
2141 Guerra Gilbert E ⊚ 474-1515
2143 Vacant
W 22D ST TRFWY INTERSECTS
2205 Cea Republic @ 474-9592

W 22D ST THEWY INTERSECTS

2005 Cea Renaldo © 474-9592

2009 Rodriguez Cipriano © 221-0937

2010 Our Lady Of The Americas School
221-2539

Sisters Of Saint Joseph & Sisters Of

Sisters Of Saint Joseph & Sisters Of Loretto 221-2563

2311 Kerns Robt © 221-0272

2315 Valdivia Virginia E Mrs © 221-0021

2316 Hernandez Manuel P © 471-4495

2317 Moralaes

2318 Vacant

2320 Vacant

2320 Vacant

2321 Arzola Leopold @ 221-3108

222 Vacant 2323 Pulido Jerry © 421-8056 234 Carrillo Guillen 221-4066 2324/4#Florido Vincent © 474-5493 2326 Sanchez John P © 221-9873

2339 Zarate Cabinet Shop 474-5562 2340 Diaz Henry roofing contractor ⊚ 842-6048 (NOT OPEN BET SOUTHWEST BLVD

AND W 25TH)

W 25TH ST INTERSECTS
2519 Support Resources 435-1300
2100 Acme Sign Hangers Inc 842-8980
2534 Acme Sign Hangers Inc 842-8980
Peerless Products Inc alum window 2100 Acme Sign Hangers Inc 842-8980
2534 Acme Sign Hangers Inc 842-8980
Peerless Products Inc alum window & doors 421-6690
Peerless Products Inc 421-6690
Acme Neon Of Kansas City Inc Fine Arts Sign Co mfrs 842-1200
2537 Designs For The Needle needlewk 221-0706
2540 Sacred Heart Church 842-6146
Sacred Heart Rectory 842-6146
Sacred Heart Rectory 842-6146
Sacred Heart Rectory 842-6146
Sacred Heart Rectory 842-6146
W 26TH ST INTERSECTS
2600 Lopez Lorenzo ® 931-5285
2601 Barr-Thorp Electric Co Inc wholesalers 531-8840
2602 Magerl Joseph S ® 931-3912
2604 Mc Gonigle Mark T 561-3315
2605 Barr-Thorp Electric (Stge)
2608 Martinez Manuel ® 753-0632
2609 Melgoza Tomas ® 931-9261
2610 White Danl J
2611 White Ernest F ® 531-7444
2612 Mc Namara Mary ® 931-0942
2613★Tinoco John ® 531-7250
2616 Perez David ® 931-2046
2617 Clark Charles ® 931-5278
2618 Alvarez Andrew M ® 561-5646
2620 No Return
2621 Tinoco John ® 561-5842
2621½ Orozco Sylvia 561-3394
2622★Guzma Martha
2623 Diaz Raymond E ® 561-4909
2624 Lopez Hariberto ® 561-7231
2625 Tilley Lola J Mrs ® 531-0742
2631 Franco Albert Jr ®
2632 No Return
2633 Vacant
2634 Reyes Francisca N Mrs ® 531-7447
2636 Troncoso Valerie 531-6351
2637 Lopez Antonia ® 931-2989
2638 Vacant
2639 No Return
2640 Perez Herlinda O Mrs ® 531-7619
2645 Gem Interiors decorators & despres

2638 Vacant
2639 No Return
2640 Perez Herlinda O Mrs © 531-2619
2642 Gutierrez Salvador © 931-9759
2645 Gem Interiors decorators & dsgnrs
931-6400
2648 Reyes Josefine © 931-1037
E 27TH ST INTERSECTS
2700★Kenteh David
2706 Barrera John A © 931-0127
2708 Amador William © 931-6967
2710 Orozco Ruben Jr © 561-5037
2712 Kentch Kenneth A © 931-0356
W 28TH ST INTERSECTS
2811 Florido Frances © 931-2726
2817 Florez Isaac © 753-0465
2818 Ramirez Venita Mrs © 931-3922
2822 Lombrano Edw
2825 No Return
2827 Mc Caffrey E K © 561-2879

2825 No Return
2827 Mc Caffrey F K ⊚ 561-3873
2829 Aguilar Guadalupe M ⊚
2831 Salas Jesus V ⊚ 753-2559
2833 Vacant

2834 Building Floors
2d Fl Waresback Charles W ©
753-0498
1st Fl Aucutt Garland 561-0842
2835 Garcia Roberta
2837 Sanchez Alicia
2841 Gallegos Federico © 753-6582
2841½ Silva Manuel

2844 ★Hernandez Mike 2844½Ramierz Richard 2845 Vacant 2846 Morales Augustine J © 931-5649 2847★Zaragoza Rose Mrs @ 753-5765 W 29TH ST INTERSECTS 2910 No Return
2912 No Return
W 30TH ST INTERSECTS (NOT

OPEN) (NOT OPEN BET ½ BLK SOUTH OF W 20TH AND W

ZIP CODE 64111
W 36TH ST INTERSECTS
3600 Sells Larry E @ 756-2937
3601 Carson Jerry @ 931-3038
3610 Watkins Curt @ 931-7787
3645 Buffington Guy F @ 931-5620
3649 Myers Jerry
VALENTINE RD INTERSECTS
3658\*Kenpard G K 561-3134 VALENTINE RD INTERSECTS
3658★Kennard G K 561-3134
3659★Roger Marvin
3660★Mc Reynolds Wm R ⑤
3661 Edwards Ralph W Jr ⑥ 531-1628
3663★Gilmore Timothy 931-1965
3664 Koenigsdorf Wm F ⑥ 756-0718
3668 Shaughnessy Patricia A Mrs ⑥
931-3920 3669 Gregory R M ⊚ 531-6157 3672 Building

W 40TH ST TER INTERSECTS (NOT OPEN BET ½ BLK SOUTH OF W 40TH STREET TER & W 43D)

4307 Vacant 4309 Santee W Milt Associates food facilities conslt 753-3590 4310 Miller & Bash P C attys 531-0755

4311 Vacant 4315 Vacant 4319 Apartments

4319 Apartments
In★Monachino Chris 931-5086
Is Jackson T M 561-6760
4320 Alvarez Augustine ® 763-4215
4321 Wilhelm Olive E ® 931-0783
4322 York Standley M 561-3483
4328 Hamilton Paul Co Realtors 756-0266
4333 Office Building
Roms

Rooms
100 1 M C Insurance Management
Corp restr busn 756-1410
4343 Pfaff Jeff @ 931-4131
4345 Vacant
W 44TH ST INTERSECTS 4400 Suites

700 Reaves Craig C lwyr 756-2100 102 Crown Service Inc temp sec servs 931-3222

4401 No Return 4403 Vacant 4403 Office Building ROOMS 100 Vacant

104 Metropolitan Federal Credit Union 931-4164 106 Vacant

Vacant

108 Vacant
110 Folger Evans & Associates archts
& planners 756-2272
115 Dysart Taylor Penner & Lay lwyrs 931-2700
170 Schmidt Cornish & Smith C P A's

753-6063

200 Dysart Taylor Penner & Lay 215 Vacant 240 Vacant 250 Vacant One Software comps

270 System C 753-1316 280 Vacant Vacant

4434 Zahner Leo © 753-4479 4435 Vacant 4437 Orten Elva 561-7497 4441 Vacant

4441 Vacant
4446 Hamer Advertising Co Inc 561-0700
Farm Best Co mfg calibers-farm
spreaders 561-0700
4450 Vacant

W 45TH ST INTERSECTS

4500 Plaza Pre School 531-6555

4501 Vacant
Vacant
4504 Plaza Pre School (Addl Sp)
531-6555
4505 Campbell Morgan Gibson P C

561-2506
4506 Madison Group The audio visuals aids 531-1995
4510 Stehle Danl J 931-3779

4515 Vacant 4520 Bunker Hill Building 262-4022 ROOMS

ROOMS
Rooms Irregular
4520 Andco Architectural Signage
756-9650
14 Livers Associates bronze
ornamental work 756-0147
15 Vacant

15 Vacant 20 Mongaiti & Morgan Advertising 531-3604 100 Meyers Dan & Co 531-4041 101 Plaza Insurance Agency 753-8944 105 Doshi Kant D & Co cpa 756-3020 102 Higdon & Hale Cpa 753-5220 103 Vacant 104 Vacant

104 Vacant
200 Vacant
301 Blood Pressure Control Institute psychologist 931-1171
301 Koch Harold psychologist

301 Koch Harold psychologist
931-1171
302 Duplex Products Inc sls of comp
forms 931-5776
303 Plaza Counseling Group
psychologists 531-2900
4521 Apartments
1 No Return
2 Bradlay Gapy 931-7641

2 Bradley Gary 931-7641 3 Bryan Charles 756-1008 4 Hernandez Danl E 931-7431 4 Fernance 24. 4523 Apartments
1 Peters Douglas A 531-0817
2 Mc Gonigle R 756-2811
3 Schneidawind John A

4527 Vacant 4529 Vacant 4535 Vacant

4539 Vacant 4540 Plaza West Parking 4541 Olson Patk G @ 931-8111 4543 Bean Ron P

4545 Vacant W 46TH ST INTERSECTS

ZIP CODE 64112 4600 Plaza West Office Building 491-9499

701 Variety Club Of Greater K C charities 753-6427 1020 Mutual Of Omaha Company ins 561-1020 1008 Vacant

1008 Vacant 1000 Freilich Leitner Carlisle & Shortlidge attys 561-4414 1500 Bernstein-Rein Advertising Inc 756-6640 4601 Camp Fire Inc 756-1950

4627 Bunker Hill Apartments 101 Vacant 102 Pettus Jerry D 753-6421 103 Vacant 104 Gomez

105 Wayne 106 Warren Wm 107 Marley 108\*Albert Sammy L

108 Ahert Sammy L
201 Jenning Greg
202 Orlando J
203 Vacant
204 Smith C
205 Vacant
206 Vacant
207 Krueger Jerry 531-4943
208 Vacant
208 Vacant

Barada Apartments 101 Sanchez 102 Baumgarner Kent 103 Stickelman 104 Vacant 105 Harris Mark J 756-0327

106 Galvin 107 Vacant 108 Vacant

109★Petti John 110 Stiefel Edith 531-8006 201 Vacant 202 Mc Keon P F 561-4505

203 Vacant

203 vacant 204 Telfer Mary G 756-0185 205 Guerra M 206 Vacant 207 Vacant

208 Mueller 209 Miller Scott C 561-1974 210 Callahan Patk D 931-8781

ZIP CODE 64114 W 72D INTERSECTS 7200 Bundy Michl @ 444-6192

7200 Bundy Michl © 444-6192
7201 Vacant
7204 ★Geary Roger ©
7205 ★Carvajal Lourdes © 523-1822
7208 ★Boosman Mitch © 333-9725
7209 Hoyt P A © 363-3181
7212 Otterstrom Mark J © 363-8865
7215 Gibbons Mary A © 444-6680
7216 Hoven Don 523-8021
7217 Mc Rae Steph J © 361-6338
7220 Owens Clyde V © 523-0017
7221 O'Donnel Thos P © 33-7875
7224 Franklyn Earl K © 523-7446
7225 Pulliam Wm © 523-6037
7228 Willcox M Joan Mrs © 363-3698
7229 Coffey Eleanor Mrs © 363-3698
7229 Coffey Eleanor Mrs © 363-3053
7233 Rodecker Lillian © 363-3053
7236 Mc Gannon Paul ©
7237 Vacant
7240 Dressler Earl B © 523-3488

7237 Vacant 7240 Dressler Earl B ⊚ 523-3488 7241 Crowe Larry K ⊚ 361-7019 7244 Postlewait Marjorie F Mrs ⊚ 444-1993

7245 Clark Robt E @ 363-6190

W 73D ST INTERSECTS

**Better Homes** 361-1400 BROOKSIDE 942-3211 RED BRIDGE Better

451-4415 SHANNON VALLEY

PRAIRIE VILLAGE -6344



83rd & MISSION

169

IH. COMPLETE (913) 381-8444 JEWELRY SERVICE

CORINTH SQU 205

#### 12th & GRAND • 79th & WARD PARKWAY • 556-8000 • MEMBER FDIC 1801 MAIN • 13th & BALTIMORE

SON AV—Contd Hickisch James ⊚ Maximovitch Gregory
Tucker Cathy
Downstairs Paine Hazel Mrs 842-4347 Turner Ronald
Garrison Ethel © 842-7159
Jackson Turnie © 221-4168 •Bryant Maria Fink Mary C ⊚ 842-6234 Uhl Henry 842-5388 17TH ST INTERSECTS 7 Vacant Mc Donald Harold

6 Vacant 3 Vacant 5\*Valles Baltazar 421-7832 5\*Sanders Susie © 421-1789 Vacant Vacant Ø Hardin Dan J ⊚ 221-2911 Ø 18TH ST INTERSECTS

Switzer Headstart Center 421-7818 Switzer Elementary School 421-5242 Houcks Elmer L 842-7496 Vacant

0 Houcks Elmer L 842-7496
2 Vacant
2 Varant
2 Varant
2 VAT ST INTERSECTS
TEST PENNWAY ST INTERSECTS
2 1ST ST INTERSECTS
4 Mendoza Mary
6 Garcia Norbert ◎ 474-6861
144-Jones Paula
5 Pecina Antonio C Jr ◎ 474-0315
17★Magana Salvador ◎ 474-0315
17★Magana Salvador ◎ 842-4726
19 Vaca John L ◎
20★Ramirez Rachel
21 No Return
22 Zamarripa Francisco ◎ 221-8663
23★Long Frank
25 Aguirre Rudy ◎ 471-7648
27★Medina Augustin ◎ 221-2307
29 Rodriguez Arth G ◎ 221-4070
311★Castilleja Elizabeth M ◎ 474-5371
33 Vacant
4 Munoz John ◎ 221-1386

313 Castilleja Elizabeth M ◎ 474-5371

33 Vacant

34 Munoz John ◎ 221-1386

35 Stenson D J

36 Lozano Ceferino ◎ 221-6639

37 ★Chavez Candido Jr 842-1383

39 Guerra Bartola R Mrs ◎ 421-8436

41 Guerra Gilbert E ◎ 474-1515

Conchola Ester

43 Vollay Lies

44 Guerra Gilbert E ⊚ 474-1010
Conchola Ester

13★Volley Lisa

15 Cea Renaldo ⊚ 474-9592

15 Cea Renaldo ⊚ 474-9592

16 Rodriguez Cipriano ⊚ 221-0937

10 Our Lady Of The Americas School 221-2539

Sisters Of Saint Joseph & Sisters Of Loretto 221-2563

11 Kerns Robt ⊚ 221-0272

12 Valdivia Virginia E Mrs ⊚ 221-0021

13 Hernandez Manuel P ⊚ 471-4495

13 Moralaes

13 Arzola Leopold ⊚ 221-3108

122 Vacant

123 Pulido Jerry ⊚ 421-8056

124 No Return

125 Sanchez John P ⊚ 221-9873

136 Zarate Cabinet Shop 474-5562

140 Diaz Henry roofing contractor ⊚

1842-6048

NOT OPEN BET SOUTHWEST BLVD

842-6048 (NOT OPEN BET SOUTHWEST BLVD AND W 25TH)

W 25TH ST INTERSECTS
519 Leiter's Designer Fabrics 221-3100
Interactive Information Management
computer serv & sls 471-3333
532 Skelly Oil Co (Parking Lot)
534 Peerless Products Inc alum window
& doors 421-6690
537 Designs For The Needle needlewk
221-0706

221-0706

221-0706

Sacred Heart Church 842-6146

Sacred Heart Rectory 842-6146

W 26TH ST INTERSECTS

500 Lopez Lorenzo © 931-5285

501 Barr-Thorp Electric Co Inc

wholesalers 531-8840

502 Magerl Joseph S © 931-3912

504 Vacant

505 Barr-Thorp Electric (Stge)

506 Banes Howard G © 561-4229

508\*Martinez Manuel © 753-0632

509 Melgoza Tomas © 931-9261

510 Vacant

511 White Ernest F © 531-7444

512 Mc Namara Mary L © 931-094

\$11 White Ernest F © 531-7444
\$12 Mc Namara Mary L © 931-0942
\$134 Pena Alex
\$15\*\*Meneses Mario ©
\$16 Perez David © 931-2046
\$17 Clark Charles © 931-5278
\$18 Alvarez Andrew M © 561-5646
\$20\*\*Hernandex Luis ©
\$21 Tinoco John © 561-5842
\$21½\*\*Crozco Sylvia
\$22 No Return

2624\*Lopez Hariberto © 561-7231
2625 Tilley Lola J Mrs © 531-3150
Jones L F 931-8999
2627 Orozco Ruben A © 561-9979
2630 Reyes Alice Mrs © 531-0742
2631 Franco Albert Jr © 561-5047
2632 Rogers Esther 474-8355
2633 Lopez Herbert © 561-7231
2634 Reyes Francisca N Mrs © 531-7447
2636\*Troncoso Valerie 531-6351
2637 Lopez Ray ©
2638\*Garcia Mario
2639 Troncoso Seferino A © 561-9352
2640 Perez Herlinda O Mrs © 531-2619
2642 Gutierrez Salvador © 931-9759
2645 Vacant
2648 Reyes Bertha © 531-7724

2645 Vacant
2648 Reyes Bertha ⊚ 531-7724
E 27TH ST INTERSECTS
2700 Kentch David 561-3915
2706 Barrera John A ⊚ 931-0127
2708 Amador William ⊚ 931-6967
2710 Orozco Ruben Jr ⊚ 561-5037
2712 Kentch Kenneth A ⊚ 931-0356
Norton Carol ⊚ 931-0356
W 28TH ST INTERSECTS
2811★Palico Manuel

2811\*Palico Manuel 2817 Florez Isaac © 753-0465 2818\*Ramirez Venita Mrs © 931-3922

281 No Return 2825 No Return 2827 Mc Caffrey F K ⊚ 561-3873 2829 Aguilar Guadalupe M ⊚ 2831 Salas Jesus V ⊚ 753-2559 2833 Vacant

2833 Vacant
Floors
2d Fl Waresback Charles W ⊚
753-0498
1st Fl Aucutt Garland 561-0842
2835★Garcia Roberta
2837 Sanchez Alicia
2841 Gallegos Federico ⊚ 753-6582
2841½★Silva Manuel
2844 Vacant 2844 Vacant

2845 Zaragoza Rose Mrs ⊚ 753-5765 2846 Morales Augustine J 931-5649 2847 Vacant W 29TH ST INTERSECTS

W 29TH ST INTERSECTS
2910★Hernandez Rose ⊚
2912 No Return
W 30TH ST INTERSECTS (NOT OPEN)
(NOT OPEN BET ½ BLK SOUTH OF
W 20TH AND W

ZIP CODE 64111
W 36TH ST INTERSECTS
3600 Sells Larry E @ 756-2937
3601 Carson Jerry © 931-3038
3610 Egle Joe L @
3645 Buffington Guy F @ 931-5620
3649 Myers Jerry 561-6791
VALENTINE RD INTERSECTS
3658 Vacant
3659 Vacant
3660 Mc Reynolds Wm R @

3660 Mc Reynolds Wm R ⊚
3661 Edwards Ralph W Jr ⊚ 531-1628
3663 Vacant
3664 Koenigsdorf Wm F ⊚ 756-0718

3668 Shaughnessy Patricia Mrs ⊚ 931-3920 3669 Shehan Mary T ⊚

Floors 1st Fl Shuttee Harry Mrs ⊚ 753-8249 2d Fl\*Bousman Andrea 3675 Winston Lynn E 931-9323 3681 Goheen John R © 931-8963 W 37TH ST INTERSECTS

W 37TH ST INTERSECTS
3700 Goodman Cary C © 531-5919
3701 Vacant
3707 Bradley
3711★Penrod Mark © 561-9360
3712 Kane John R Jr © 531-4970
3714 Wenzel Hal 561-7911
3715 Bowers Jas C Jr © 561-1755
3719 Manson Marcus B © 531-8938
3723 Ingles Lorena Real Estate 931-3616
Ingles Lorena B Mrs © 931-3616
3726 Sanders Howard E © 931-6483
Speiser Olivia 753-5676
3727 Sanders Frances R © 531-2895
3731 Antone Mildred M © 561-3383
W 38TH ST INTERSECTS

W 40TH ST INTERSECTS
W 40TH ST TER INTERSECTS
(NOT OPEN BET ½ BLK SOUTH
OF W 40TH STREET TER &

4307 General Equipment Sales Inc (Br)
mfrs reps 561-3120
Manning Thos J Co mfrs agt indus
refgr equip 561-1525
4309 Santee W Milt Food Service
consultant 753-3590
4310 Miller & Bash P C attys 531-0755

4311 Vacant 4315 Vacant 4319a Monachino Chris 931-5086

4319 Apartments In Lynch Mary K

18 Jackson 4320 Alvarez Augustine ⊚ 763-4215

4321 Wilhelm Olive E © 931-0783 4322 York Standley M 561-3483 4328 Hamilton Paul Co Realtors 756-0266

100 Mc Govern Company The restr busn 756-2108 101 Madison Avenue Studio

103 Vacant 106 Vacant

200 Vacant
203 St Luke's Hospital (home hlth
care) 756-1160
207 Vacant
302 C D F M (Addl Sp)
320 C D F M Architects 753-7621
4343 Baker Neva M Mrs © 931-9577
4345 Vacant 4345 Vacant

W 44TH ST INTERSECTS w 44111 31 INTERSECTS 4400 Hancock John Mutual Life Insurance (Br) 753-7575 4401 Henn Theresia Mrs ⊚ 531-8475

4403 Vacant

4420 Office Building ROOMS 100 Vacant

100 Vacant
104 Safeway Kansas City Federal Credit Union 931-4164
106 Vacant
108 Five Star Temporaries emp contr-temporary help 931-9266
110 Vacant
130 Vacant
190 Schmidt Cornish & Smith C.P.A.

110 Vacant
130 Vacant
130 Vacant
130 Vacant
130 Schmidt Cornish & Smith C P A
's 753-6063
160 Tenney & Co real est 531-4800
180 Reza Mark E atty 531-1550
180 Commercial Systems &
Development Inc 931-3819
180 Purdy Harold E ofc investments
753-5252
180 Northland Industrial Supply
180 Chestnut Kelly lwyr 931-8711
180 Nichols Institute
180 Walker Gary Insurance Agency
561-2160
200 Vacant
215 Vacant

215 Vacant

240 Vacant 250 Hattaway & Associates graphic dsgnr 756-0480 270 System One Software comps 753-1316

280 Vacant
290 Folger Evans & Associates archts
& planners 756-2272
4425 Vacant

4434 Vacant 4435 Vacant 4437 Orten Kathleen 561-7497 4441 Vacant

4441 Vacant
4445 Vacant
446 Hamer Advertising Co Inc 561-0700
 Farm Best Co mfg calibers-farm
 spreaders 561-0700
4450 Vacant
 W 45TH ST INTERSECTS

155
4500 Plaza Pre School 531-6555
4501 Kraus Jim Real Estate Inc 756-2230
Vacant
4504 Madison Group The audio-visuals
production 531-1995
4505 Campbell Morgan Gibson
4506 Madison Group The (Stge Sp)
4505 Wickers Bar B Q Products 531-2520
4510 Sharon Marianne 753-6230
4515 Bunch & Skeens Law Firm 561-2720
4520 Bunker Hill Building 262-4022
ROOMS
Andco Architectural Signage
756-9650
14 Livers H P Associates Inc metal

Andreo Architectural Signage
756-9650

14 Livers H P Associates Inc metal
fabrication 756-0147

15 Gray Jim D & Co adv art &
graphics 531-3566

20 Mongaiti & Morgan Advertising
531-3531

100 Gilbert Charlotte Personnel emp
agcy 753-0022

100 Selden & Co 753-0022

105 Doshi Kant D & Co cpa 756-3020

102 Higdon & Hale Cpa 753-5220

103 Vacant

104 Miller Kelly M chiropractor
753-2378

104 K C Thermographic Assoc

104 K C Thermographic Assoc 753-2432

753-2432 200 Tuttle-Ayers-Woodward Co civil engineers 756-0444 333 Re-Max Central Real Estate 561-8666

561-8666
301 Koch Harold psycologist 931-1171
302 Duplex Products Inc sls of comp forms 931-5776
303 Plaza Counseling Group psychologists 531-2900
4521 Apartments
1 No Rature

1 No Return 2 Bradley Gary 931-7641 3 Bryan Charles 756-1008 4 No Return

4523 Apartments 1 Peters Douglas A 531-0817 2 Vacant

3 Schneidawind John A 531-0710 4527 Vacant 4529 Vacant 4531 Vacant 4535 Nugent Phillip Jr 531-3787 4539★Martin J C 4540 Plaza West Parking 4541★Olson Patk ⊚ 4544 Volson Patk ⊚
4543 Vacant
4545 No Return
W 46TH ST INTERSECTS
ZIP CODE 64112
4600 Plaza West Office Building
701 Kroh Brothers Residential Sales
Country Club Off 932-0600
1020 Kroh Brothers Real Estate
Investments 932-0600
1008 J B R Corp 932-0575
1000 Feinstein Herrick Attorneys At
Law attys 932-0555
4601 Camp Fire Inc 756-1950
4627 Bunker Hill Apartments
101★Stuart M L
102 Pettus Jerry D 753-6421
103★Gude E
104 Tyrrell 104 Tyrrell 105\*Mc Atee Pat 106\*Barzee Susan 561-7639 107\*Hanna G 108 Tate 201★Mc Farland Lawr D 202 Vacant 203 Blattwer Cecil D 204 Vacant
205 Lucero
206 Vacant
207\*Krueger Jerry 531-4943
208 Lemkee D J 931-7955
4631 Barada Apartments
101 Vacant
102\*Madril J L
103 Vacant
104 Edwards S 204 Vacant 104 Edwards S 105 Harris Mark J 106 Vacant 107 Vacant 108 Vacant 109 Vacant 109 Vacant 110 Stiefel Edith 531-8006 201 Vacant 202 Mc Keon 203 Vacant 204\*Katow M 756-0185 205 Guerra M 206\*Lassiter T G 207 Ricketts 208 Vacant 209\*Miller Scott C 210 Vacant 4635 Bunker Hill Apartments 101 Vacant 102 Korb Tom 753-4356 103 Vacant 104 Smith Carol M 753-1509 104 Smith Carol M 105 Vacant 106 Vacant 107 Ireland 108 Vacant 109 Vacant 110 Vacant 201 Freeman Jos A 202 Lemmon R 2012 Lemmon R 2003 \*Busby Mary Ann 204 Swanson Ellen Mrs 561-2472 205 \*Wade Stacey 206 Vacant 207 \*Hulcomb M B 208 Kelly Patk W 931-2810

169 ZIP CODE 64114 W 72D INTERSECTS 7200 Bundy Michl © 444-6192 7201 Heitman Larry S © 363-4486 7204+Hill Eliz © 333-3457 7201 Heitman Larry S ⊚ 363-4486
7204 ★Hill Eliz ⊚ 333-3457
7205 No Return
7208 Tanner Eric B ⊚ 444-5974
7209 Hoyt Burnedette A ⊚ 363-3181
7212 ★Otterstrom Mark J ⊚ 363-6583
7215 Gibbons Mary A ⊚ 444-6680
7216 ★Hoven Don 523-8021
7217 Mc Rae Steph J ⊚ 361-6338
7220 Gautier Joseph F ⊚ 523-0017
7221 O'Donnel Thos P ⊚ 33-7875
7224 Franklyn Earl K ⊚ 523-7446
7225 Pulliam Wm ⊚ 523-6037
7228 Willcox M Joan Mrs ⊚ 363-3698
7229 Coffey Eleanor Mrs ⊚ 363-3698
7229 Coffey Eleanor Mrs ⊚ 363-3698
7229 Coffey Eleanor Mrs ⊚ 363-3053
7236 No Return
7237 Kappel Geo J ⊚ 363-0094
7240 Dressler Earl B ⊚ 523-3488
7241 Crowe Larry K ⊚ 361-7019
7244 Postlewait Marjorie F Mrs ⊚
444-1993
7245 Clark Robt E ⊚ 363-6190

205 W 73D ST INTERSECTS
7300 Baber Duke J @ 444-9097
7303 Tate Piano Service tuners 333-9801
Tate Wm A Jr @ 333-9801
7309 Haywood Gretchen C I Mrs @ 363-4294

4913

Ĺ

#### RENTAL COMPANY

902 E. 63rd ST.

TEL. 444-8956

VANS • BACKHOES

• PICK-UPS • BOBCATS

• PADS • LAWNMOWERS

• DOLLIES • STAKE-BEDS

DUMP-TRUCKS



#### PACON ST (NORTH KANSAS CITY) PROM 1200 LEVEE RD NORTH

ZIP CODE 64116
E 12TH AV INTERSECTS
1377 Owens-Corning Fiberglas Corp
(Supply Div) 842-6444
Owens-Corning Fiberglas Corp (Zone
Ofe) insulation, 842-1855
1211 Western Paper Co 221-2363
BEDFORD AV INTERSECTS
(NOT OPEN BET BEDFORD AV
ARMOUR RD)
Z 16TH AV INTERSECTS (NOT OPEN)
PASCO MIDTOWN FREEWAY
INTERSECT(NOT OPEN)
AVS)

AVS) ARMOUR RD INTERSECTS

2015 Brooks Nellie S ©
2016 Phelps Juanita
2017 Wood Lyle E
2017 W fthe Pherson Darrell
21ST AV INTERSECTS
22D AV INTERSECTS
23D AV INTERSECTS
(NOT OPEN BEY 24TH AV)
24TH AV INTERSECTS (NOT OPEN)
25TH AV INTERSECTS (NOT OPEN)

#### MADDI ST —FROM 8300 BLK WOODLAND AV EAST

BTH AV INTERSECTS (NOT OPEN)

ZIP CODE 64132

1806 Mc Murray Edw B © 333-2517

1806 Kent Gary 444-8595

1810 Worley Kath M © 363-0392

1812 Eisenhauer Mary Mrs © 523-0643

1821 Di Giovanna Frank A © 361-0006

1823 Vacant

1825 Moley Saml ©

1826 Bollinger Gary A roofing contr Bollinger Gary A roofing contr

301-9242 1830 Houk Irene F Mrs ⊚ 333-6718 1831 Winkinhoffer Geo W ⊚ 1833+Riley Jeffrey N ⊚ 333-4978 1834+Cates Martha M 363-5568 1835 Vacant

1839 Vacant
1843 Parscle Betty ◎
1844 Vacant
2000 Ramsey Walter H ◎ 333-0920
2001 Winterton Betty Y Mrs ◎ 363-7738
2003 Dennis Harley ◎
2004 Potter Kenneth C ◎ 333-4565
2005 Wiebold Paul W ◎ 444-0556
2007 Schulte Sylvaster F ◎ 322 1020

2004 Potter Kenneth C ⊚ 333-4565 2005 Wiebold Paul W ⊚ 444-0556 2007 Schulte Sylvester E ⊚ 363-1062 2008 Aldridge F Mrs 523-7506 2009 Phelps Roy L Jr ⊚ 444-2304 2020 Hodgins Kenneth A ⊚ 444-2139 2100 Walworth Burton V ⊚

2101 Vacant 2108\*Scott Wm © 363-5782 2121 Corder Nathan G © 333-9978 2125 Bledsoe Raymond E © 363-6126 2123 Veach Bessie L Mrs © 2129 Kastl Carol 363-1962

2130\*Powell Michl ⊚ 2132\*Claus John ⊚ 523:7904 2133\*Neff Arnold R ⊚ 444-8506 2134 Macklin Jim E ⊚ 444-7412

#### MADISON AV —FROM 900 WOODSWETHER RD SOUTH

ZIP CODE 64105 ZIP CODE 64105
(BET W 47TH AND WARD PKWY
CHANGED TO ROANOKE PKWY)
479 Tamko Asphalt Prods Inc-Stge
507 Bayvet Corp main entrance
Rear Davis G E Co Inc The steel
fabricators 421.8190
515 American Felt Co 842-3388
520 Sandhaus Harold M Truck Line
842-7259

842-7259

842-7259
Martin Truck Line 842-7259
INTERCITY TRFWY INTERSECTS
ZIP CODE 64101
W 4TH ST VIADUCT INTERSECTS
W 8TH INTERSECTS
(NOT OPEN BET W 8TH AND
W 13TH)

W 13TH INTERSECTS 1303 Smith Mattie Mrs © 221-6846 1305 Fitzgerald Donna D © 221-2569 W 14TH INTERSECTS

W 14TH INTERSECTS
1400 Apartments
1538 Mc Ginnis Velma L 842-6523
1538½ Dunham Fred
1543 Smiglewski Leonard 842-4694
ZIP CODE 64108
1600 Hamilton Howard L ◎ 842-1118
1601 Carpenter Dolly L Mrs ◎ 421-7858
1604 Taylor Otis O ◎ 221-4079
1606 Katlin Julia Mrs ◎ 421-7439
1609 Katlin Wm 421-2968
1612 Vacant

1612 Vacant 1615 Richardson Robt E @ 471-1724

1616 Hayden Pauline ⊚ 842-9290 1617 Richardson Jessie Mrs ⊚ 471-4678 1620★Sierra Anthony ⊚ 1623★Sierra Lydia ⊚ 842-4315 1624 Mullens Lloyd L ⊚ 421-4152

1624 Mullens Lloyd L ⊚ 421-4152 1625★Randall James M 1626★Hardin James E 471-5933 1628 Vacant 1629 Vacant 1630★Atchley Jack ⊚ 1633 Williams Jearl D 1636 Paine Gilbert 842-4347 1637 Vacant 1639 Hickisch James ⊚ 221-2079

1639 Hickisch James © 221.20.1 1644 Vacant 1647\*Menz Joan Rear Rodriguez Andrew 471-4651 3★Sosa Paul 221-7942 1648 Garrison Ethel ⊚ 842-7159 1653 Jackson Turnie ⊚ 221-4168

1653 Jackson Turnie © 221-4108 1655 Vacant 1659 Vacant 1661 Walsh Verna M ⊚ 421-1159 1665 Hudson Frances Mrs ⊚ 471-7821 1668 Uhl Henry ⊚ 842-5388 1675 Nesbitt Doug And David Specialty

**Brokers** 

W 17TH ST INTERSECTS 1717 Johnson Geraldine J @ 421-7563 1721 Vacant

1723 Fields Jack ⊚ 421-3014 1725★Sears Clarence 1726 Vacant

1726 Vacant 1737 Lowrey Brenda © 471-1685 1739 Washington Susie M © 421-1789

1739 Washington Susie M ⊚ 421-1789
1741 Vacant
1744 Vacant
1750 Lee Willie M 421-0266
W 18TH ST INTERSECTS
1810 Switzer School Annex
1829 Switzer School Elem 421-8327
1810 Switzer-Follow Through Project
471-7469

471-7462 1840 Apartments 1 Houcks Elmer 842-7496

1 Houcks Elmer 842-7496

1842 Vacant

W 20TH ST INTERSECTS

WEST PENNWAY ST INTERSECTS

WEST PENNWAY ST INTERSECTS

2107 Garcia Norbert ⊚ 474-6861

2114 Reyes Thos F ⊚ 471-7422

2115 Pecina Antonio C ⊚ 474-8320

2117 Magana David ⊚ 221-2843

2118 Arzola Salvador ⊚

2119 Portillo Lydia 471-0747

★Daca John L ⊚ 471-3231

2120 Ramirez Jose ⊚ 221-2095

2121 Sanchez Ray ⊚

2122 Zamarripa Francisco ⊚ 221-8663

2123★Hernandez Fred ⊚

2125 Qauirri Rudy

2123\text{Hernandez Fred © 2125 Qauirri Rudy 2127 Garcia Carlotta H Mrs © 221-2307 2129 Rodriguez Arth G © 2131 Garcia Daniel A © 842-8756 2133 Morales John 471-5215 2134 Munez John 2135 Vacant

2134 Munez John
2135 Vacant
2136 Lozano Ceferino ⊚ 221-6639
2137 Rios Dolores B Mrs ⊚ 221-4464
2139 Guerra Bartola R Mrs ⊚
2141 Guerra Gilbert ⊚ 474-1515
2142 Guerra Store delicatessen 421-0158

2143 Vacant

W 22D ST TRFWY INTERSECTS
2305 Navarro H ⊚ 221-4837
2309 Rodriquez Cipriano ⊚ 221-0937
2310 Our Lady Of The Americas School
221-2539

2310 Our Lady Of The Americas School
221-2539

Sisters Of Saint Joseph & Sisters Of
Loretta 221-2563

2311 Kerns Robt © 221-0272

2315 Valdivia Virginia Mrs © 221-0021

2316 Hernandez Manuel P © 471-4495

2317 Lozano K 842-6974

2318 Vacant

2320 Salinas Charles

2321 No Return

2323 Pulido Jerry © 421-8056

2324 Munoz Carol 842-6517

2326 Sanchez John © 221-9873

2339 Body Shop 842-4074

2340 Diaz Henry roofing contractor ©
842-6048

842-6048 (NOT OPEN BET SOUTHWEST BLVD AND W 25TH)

W 25TH ST INTERSECTS 2519 Simon-Johnson Inc poultry supplies 471-1577 Henry Simon Inc 221-3793
2532 Skelly Oil Co (Parking Lot)
2534 Peerless Products Inc alum window
& doors 421-6690
2537 Pritchard Service genl contractors

221-1717 Vacant Sacred Heart Church 842-6146

No Return W 26TH ST INTERSECTS

washi interactions 2600 Lopez Lorenzo @ 931-5285 2601 Barr-Thorp Electric Co Inc 531-8840 2602 Magerl Joseph S @ 931-3912

2604 Quebas Belia 931-8745 2605 Barr-Thorp Elec unit 2606 Banes Howard G ⊚ 2608 Mendez Gonzalo R ⊚ 753-7643 2609 Melgoza Tomas ⊚ 931-9261 2610 Baughman Lois M Mrs 561-0168 2611 White Ernest F ⊚ 531-7444 2612 Mc Namara Danl F ⊚ 931-0942 2613 Jamison Ina H Mrs ⊚ 931-8956

2612 Mc Namara Danl F ⊚ 931-0942
2613 Jamison Ina H Mrs ⊚ 931-8956
2615 Vacant
2616 Vacant
2617 Clark Charles ⊚ 931-5278
2618 Alvarez Ascension ⊚ 561-5646
2620 Hernandez Louis
2621 Tinoco John ⊚ 561-5842
2621½ Pena Zaragoza ⊚
2622 Duran Thos 753-1413
2623 Diaz Raymond E ⊚ 561-4909
2624 Alvarez Pedro V ⊚ 561-6192
2625 Tilley Eug ⊚ 531-9072
2627 Orozco Ruben A ⊚ 561-7739

2627 Orozco Ruben A © 561-7739 2630 Reyes Ramon J © 531-0742 2631 Franco Albert Jr © 561-5047 2632 Vacant

2032 Vacant 2633 Lopez Herbert © 561-7231 2634 Reyes Francisca N Mrs © 531-7447 2636 Baum Marcel © 531-6351 2637 Lopez Ray © 531-0043 2638 Vacant

2639 Troncoso Seferino A © 561-9352 2640 Perez Herlinda O Mrs © 531-2619 2642 Gutierrez Salvador © 931-9759

2645 Vacant 2648 ★Reyes Josefine ⊚ 531-7724 E 27TH ST INTERSECTS 2700 Kentch David

2706 Barrera John A ⊚ 931-0127

2706 Barrera John A ⊚ 931-0127
2708 Vacant
2712 Kentch Kenneth A ⊚ 931-0356
W 28TH ST INTERSECTS
2811 Barraza Roberto 756-2783
2817 Florez Isaac ⊚ 753-6809
2818 Rocha Venita Mrs ⊚ 931-3922
2819 Vacant
2825 Report Reumand ⊚ 551-3462

2019 Vacant
2825 Bernal Raymond ⊚ 561-2463
2827 Mc Caffrery F K ⊚ 561-3873
2829 Aguilar Guadalupe M ⊚
2831 ★Saias Jesus V ⊚

2833 Vacant

2834 Waresback Charles W © 561-0842 Bsmt Aucutt Garland 2835 Vacant

2837 Sanchez Alfredo @ 2841 Gallegos Federico 2841½ Tegina 2844 Barrora Juan 561-3626 Barroza Robt 931-1318

2845 Zaragoza Rose Mrs © 2846 Reyes Danl 756-3243

2846 Reyes Dani 100-02-2 2847 Vacant W 29TH ST INTERSECTS 2910 Hernandez Rosa G Mrs © 753-8550 2912★Cooke Hennry 753-0588 2922 Johnson J C © W 30TH ST INTERSECTS (NOT OPEN) (NOT OPEN BET ½ BLK SOUTH OF W 20TH AND W

ZIP CODE 64111

W 36TH ST INTERSECTS
3600★Kates Robt ⑤
3601 Strong J M ⑥ 931-3038
Carson Jerry ⑥ 931-3038
3610 Egle Joe ⑥ 931-3674
3645 Buffington Guy F ⑨ 931-5620
3649 Macy Arth ⑥ 561-6791
3658 Kennard G Keith ⑥ 561-3665
Glenn Douglas W 561-3134
3659★Decedare Dahmen 756-0584
3660 Mc Reynolds Wm R ⑥ 561-9483
3661 Pratt Janis H ⑥ 531-1628
3663 Boyer Jack ⑥ 561-3384
3664 Flanigan Danl J ⑨ 931-0490
3668 Shaughnessy Patricia Mrs ⑥
931-3920
3669 Sheban Mary T ⑩ 531-8153

3668 Shaughnessy Patricia Mrs ⊚
931-3920
3669 Shehan Mary T ⊚ 531-8153
1st Fl Shuttee Irma Mrs ⊚ 753-8249
2d. Fl★Hardwick Jas
3675 Winston Felix B ⊚ 931-9323
3681 Goheen John R ⊚ 931-8963
W 37TH ST INTERSECTS
3700 Goodman Cary C ⊚ 531-5919
3701 Bowser John F ⊚ 561-3991
3707★Doyle Tom 561-5304
3711 Cameron Claire ⊚ 931-2073
3712 Kane John R Jr ⊚ 531-4970
3714 Beverage Nancy ⊚ 931-6867
3715 Bowers James C Jr ⊚ 561-1755
3719★Rogers Douglas 531-4318
3723 Ingles Lorena Real Estate 931-3616
↓ Ingles Lorena B Mrs ⊚ 931-3616
3726 Sanders Howard E ⊚ 931-6483
Speiser O 753-5676
3727 Sanders Frances R ⊚ 531-9062
3731 Antone Mildred M ⊚ 561-3383
W 38TH ST INTERSECTS

W 40TH ST INTERSECTS W 40TH ST TER INTERSECTS (NOT OPEN BET ½ BLK SOUTH OF W 40TH STREET TER &

W 38TH ST INTERSECTS

4307 Finley Jack & Associates Inc mfrs rep 561-6688 General Equipment Sales Inc (Br) mfrs reps 561-3120 Manning Thos J & Assoc mfrs agt indus refgr equip 561-1525 Midwest Mechanical Sales mfrs agt 931-5000

931-5000

Madison Avenue Distributing Inc food service equipment 561-3877

4308 Holle Kathy ⊚

4309 Santee W Milt Food Serv food consultant 753-3590

4311★Callahan P K 756-3041

4312 Harris Philip B 931-2548

4315 Lyndon Kathleen A ⊚ 531-0022

4318 Cross Dennis M 561-4946

4319a Yannes Jose H 931-6763

4319b★Veal M 753-3120

4319c Conde Ricardo 561-5249

4320 Alvarez Augustine ⊚

4321 Wilhelm Olive E ⊚ 931-0783

4322★Howieson A E 753-8059

4333 Hamilton Paul Company real estate 756-0266

Vacant

Vacant Hamilton Mortgage Corp 756-0266 Hamilton Bolte Insurance Agency Inc 756-1150 4334 Vacant 4343 Baker Neva M Mrs ⊚ 931-9577

4345 Vacant 4345½★Anderson Jean F 753-3046 W 44TH ST INTERSECTS 4400 Hancock John Mutual Life Insurance (Br) 753-7575 Vacant

Profesco Corp financial planning

Profesco Corp financial planning 931-0775
4401 Henn Theresia Mrs ⊚ 531-8475
4403 Morgan Burl C ⊚ 931-4874
4407 Trejo Richd L 561-2129
4409★Hamer Doug
4411 Campbell Chas W ⊚ 561-9187
4413 Vacant
4415 Jones Ralph M ⊚ 561-9687 4420 Office Building

ROOMS 100 No Return

100 No Keturn
104 Safeway Kansas City Federal
Credit Union 931-4164
106 Schwartz Herb & Associates ins
531-9335
108 G & W Properties Inc land co
531-3629
110 Fherla Robt A & A

110 Eberle Robt A & Associates

design consultant 931-2428
120 Vacant
130 Emrich Richd Advertising
531-7121

531-7121 140 Interstate Claims Service marketing consultant 531-6630 150 Vacant 170 Sapp Warren H lwyr 931-8711 170 Chestnut Kelly lwyr

Vacant

Commercial Systems & Development Inc 931-3819

Commercial Systems And Accounting Inc 561-6344

4 Hammett Richd L ins agt 753-3534 5 Purdy Harold E ofc 753-5252 6 Bauer Lynn W consultant 561-1633 7 Vacant

8 R-C Developement Co real est 931.7790 9 Ward Paul R Investment 10 Rixon-Sangamo Electric Co 531.4411

11 Business Opportunities Unlimited 756-0101 190 Shryock Realty Co 531-2054

190 Vacant

190 Vacant
200 Colhour Melvin D Insurance Agency 931-6400
206 Republic National Life Insurance Co 931-2012
210 Continuous Data Systems Ltd time sharing computers 931-1308
215 Wagner-Hohns-Inglis Inc constructions consultants 931-2240
225 Hickerson-Powell & Associates

225 Hickerson-Powell & Associates
Inc adv agey 753-1702

230 Vacant
240 Associated Commercial Analysts
Corporation real estate 561-3565
250 Vacant

250 Vacant
280 Kansas City Area Hospital Assn
531-5969
290 Folger Evans & Associates archts
& planners 756-2272
4421 Harrison Floyd E 931-3539
4425 Vacant
4427 Cates Sally @ 942-8309
4429 Vacant
4431 Martinez Adolphus M @ 931-4296

4434 Zahner Leo W ⊚ 753-4479 4435 Maglio Kathryn Mrs ⊚ 531-5907 4437 Vacant 4441 Nolte & Fasnacht eng consultants
531-6915

4445 Vacant

4446 Hamer Advertising Co Inc 561-0700 Scott Controls Inc engs 531-7474



# ERSTATE **BUREAU**, Z (816) 241-4457



# Who Sells

ls Answered by the Classified Business Lists in this Directory

#### FARMS • RANCHES • ACREAGE BUSINESSES • TOWN and COUNTRY HOMES

#### National Headquarters

612-RP West 47th - Kansas City, Mo. 64112 Phone: 816--753-4212

Over 550 Sales Offices in 40 States

407

YDIA AV—Contd

A\*Peterson Anton E 942-5608

B Perusse Virginia D Mrs 942-5097
C\*Hopkins Thos
D\*Armstrong Daniel E 942-3576

336 Mews Apartments
A\*Justice Gladys 942-9566

B Reardon Sharon 942-6044
C Kuhn Gary 942-7398
D Frerichs James H 942-4463

440 Mews Apartments
A Hughes A Hughes B Moser A fugites
B Moser
C Foley Walter M 942-6082
D Mitchell Lavene P Mrs 942-2177
44 Mews Apartments
A Ferritor C Ann Mrs 942-0848
B Pickett David 942-3046
C Nettles A 942-9096
D Sodomka Marianne 942-1455
TREET CONTINUED
700 Wietharn Wm S @ 942-2688
701 Crotty Edw R Jr lwyr @ 942-5560
WINSLOW PL INTERSECTS
97TH TER INTERSECTS
97TH TER INTERSECTS 701 Crotty Edw R Jr | wyr | © 942-5560

WINSLOW PL INTERSECTS

706 Kolar E A © 942-1569

712 Pascolini Asterio © 942-3419

713 Piggott Leo L © 942-2372

717 Searls Karl © 942-6016

718 Dyche Geo A © 942-0012

728 Smith L Bradley © 942-2461

730 Warinner Robt L © 942-2564

730 Warinner Robt L © 942-5646

731 Mullane Thos J © 942-7451

732 George Whitaker John H © 942-5618

733 E 98TH TER INTERSECTS

734 Winslow PL INTERSECTS

735 WINSLOW PL INTERSECTS

736 Honderson Floyd E © 942-2172

736 Honderson Floyd E © 942-2172

737 Bapp Paul J © 942-2012

738 E 99TH ST INTERSECTS

739 Honderson Floyd E © 942-2172

739 Honderson Floyd E © 942-2172

730 Honderson Floyd E © 942-2172

730 Honderson Floyd E © 942-2172

731 Hansen Joseph H © 942-8233

732 Honderson Floyd E © 942-2172

733 Honderson Floyd E © 942-7118

735 Riddlebarger Charles A © 942-0527

736 Hoobery Joel J © 942-233

731 Mahoney Jerome T © 942-5109

732 Houston Richd E 942-0761

733 Honderson Floyd A Mrs © 942-0903

732 Oborn Kenneth O © 942-0931

732 Oborn Kenneth O © 942-0931

732 Glynn James T © 942-5138

733 Honderson Honder Ferrell S © 942-5138

736 Houston Richd E 942-0761

737 Houston Richd E 942-0761

738 Russell Willis C © 942-5743

739 Oborn Kenneth O © 942-5138

730 Heans Woodrow L © 942-5138

730 Heans Woodrow L © 942-5151

731 Hines Isabell Mrs © 942-1045

732 Oborn Kenneth O © 942-5509

733 Russell Willis C © 942-565

736 Russell Willis C © 942-565

737 Russell Willis C © 942-5151

738 Russell Willis C © 942-5529

739 Honder Russell Mrs © 942-1045

730 Heans Woodrow L © 942-5553

730 Heans Woodrow L © 942-5553

730 Heans Woodrow D © 942-2929

734 Houston Russell Mrs © 942-1045

735 Russell Wills Earl W © 942-1988

736 E 100TH ST TER INTERSECTS

737 Hander Russell Holder Russell

284
0900 Young John M ⊚ 942-0666
0901 Brandt Wm B ⊚ 942-1713
0905 Cooksey Willard R ⊚ 942-1401
0906\*Mc Collum Ernest ⊚ 942-9277
0911 Thro Rita J Mrs ⊚ 942-9277
0912 Klimt Geo F ⊚ 942-9291
Klimt Geo & Associates mfrs agt
(album covers) 942-9292
0917 Matson Bobbie L Mrs ⊚ 942-1306
0918 Thomas Oscar W Jr ⊚ 942-1306
0918 Thomas Oscar W Jr ⊚ 942-0126
0923 Paul Geo E ⊚ 942-5647
0924 Moffett Lida L ⊚ 942-8547
0929 No Return
0930 Casisky Donald R ⊚ 942-1515
0935 Franklin Kenneth D ⊚ 942-0158
0936 Clatworthy J Edwin Jr ⊚ 942-9723
0941 Miller Cantor M ⊚ 942-5230
0942 Schattuck Eliz Mrs ⊚ 942-0397
0947 Boosman D A ⊚ 942-3991
0948 Melson Robt E ⊚ 942-6488
0953 Bliven Mary K ⊚ 942-7686
0957 Penrose Thos W ⊚ 942-9179
1801\*Hardy Donald J ⊚ 942-6845
CITY LIMITS

#### YDIA AV N —FROM 36TH N BEY 38TH N

ZIP CODE 64116
615\*\*Woods Virginia
635 Kilgore Claude F @ 452-5322
643 Vacant
636 Vacant
703 Ballieu James E @ 452-6202
717 Long Richd S @ 452-2544
723\*\*Fuller Donald E 455-3372
731 Slates Robt L @
NE 38TH INTERSECTS

ZIP CODE 64118

5219★Harper David C 454-2505
5220 Brockman Ronald E ⊚
5225 Galligan Michl ⊚ 453-1587
5226 Robison Layton E ⊚ 455-1135
5231 Burkhead Kenneth E ⊚ 452-2366
5232 Willoughby Howard W ⊚ 452-9503
5237 Closterman Royce D ⊚ 453-2318
5238 Libra Everett T ⊚ 453-5791
5243 Vaughan Wm C Rev ⊚ 453-5670
5244 Grindel John R ⊚ 453-4514
5249 Weir Robt D ⊚ 453-4921
5250 Meador Randy E ⊚ 455-1983
5300 Shipman James F ⊚
5301 Poole John A ⊚ 454-662
5307★Bridges J ⊙ 454-6715
5308 Newland Matthew M ⊚ 452-2961
5313★Terzis Vincent G ⊚ 455-3209
5314 Frey Robt A ⊚ 454-9025
5319 Mathews Bruce ⊚ 455-2107
5320 Smith Harold A ⊚ 452-6088
5325 Colburn Clair B ⊚ 452-0572
5326 Blanchard Lilly B ⊚ 453-6739
5332 Mac Murchy Le Roy Jr ⊚ 452-5377
5338 Vacant
5344★Fairchild Kenneth F ⊚
5400★Phair Douglas O ⊚
5406 Middleton Jerome W ⊚ 452-6745
5412 Whitaker Wm V ⊗ 454-6848
5415 Tournoy Louis H ⊚ 453-1269
5418 Farley Kathleen M Mrs ⊚ 452-4885
5421 Ayres Wm S 454-4893
5424 Avis Milton F ⊚ 452-5544
5427★Irving Jerome G ⊚ 453-0769
5430 No Return
5433 Wright Albert E ⊚ 452-3597
5436 Erickson Charles A ⊚ 454-0680
5501 Palermo Carl ⊚ 452-5226
5513 Long Edwin ⊚ 452-2677
5517 Braden Hugh L ⊚ 452-6302
5525 Boller Robt R ⊚ 452-7543

LYDIA AV N (GLADSTONE)—FROM

#### 336 LYDIA AV N (GLADSTONE)—FROM E 76TH NORTH NORTH 1 EAST OF N TROOST

**ZIP CODE 64118** 

ZIP CODE 64118 E 76TH ST TER N INTERSECTS 7515 Lytle James C ◎ 436-2669 7516 Riley Philip L ◎ 436-3094 7517 Sutton Paul P ◎ 436-4298 7518 Byrd James E ◎ 436-4219 7519 Ladd Glen 7520 Coole James C ◎ 436-3952 7521 Maucelli Marion J ◎ 436-4259 7522 Worden Roger A 436-4407 7523 Harper Charles E ◎ 436-2664 7524 Bosworth Jesse J ◎ 436-2174 7525 Marshall John E ◎ 436-5342 7526 Vacant 7527 Frazier Paul R ◎ 436-3375 7528 Vacant 7529 Damon Donald D ◎ 436-6857 7603 Payne Charles L ◎ 436-6087

7529 Damon Donald D ⊚ 436-6857
7603 Payne Charles L ⊚ 436-6087
7612\*Murphy Gail ⊚ 436-5064
7700 Grimes Lloyd W ⊚ 436-4460
7701 Blodget Paul E Jr ⊚ 436-6756
7706 Cataland Joe
7707 Roberson Bruce D ⊚ 436-2371
7714 Parks Lowell 436-4705
7715 Shaw Edw F ⊚ 436-4476
7801 Young Charles T ⊚ 436-1340

#### LYDIA CIRCLE N (GLADSTONE) FROM N LYDIA AV NORTHEAST

ZIP CODE 64118
7800 Millner Jon M © 436-7243
7801 Strong Howard L © 436-0710
7802 Jensen C A © 436-4229
7804 Young Roy T © 436-9332
7805\*Barletta R 436-0186

#### LYNN AV —FROM 2817 VINE SOUTHEAST

ZIP CODE 64109 E 29TH INTERSECTS HIGHLAND AV INTERSECTS 2910 Gant Maggie Mrs © 861-4123 2912 Vacant 2914 King Joseph W © 921-4953 WOODLAND AV INTERSECTS

### LYON AV —FROM 327 N DENVER AV EAST

ZIP CODE 64123
5208 Schlaffer Isabell M Mrs © 241-4721
5209 Ebenhack Leonard C © 241-7562
5210 Anthony Richd J ©
5211 Waite Gary ©
5212 \*Elledge Robt
5215 Fanning Arth © 241-1674
5217 Ortego John D © 241-2579
5219 Welch D Irene Mrs © 231-7324
5220 Miller C O ©
5221 Morreale Lucy Mrs © ZIP CODE 64123

5223 Wise Forrest W ⊚ 483-0681
5224 Belch Ada E Mrs ⊚ 241-2125
5228 Williamson Toni Mrs ⊚ 241-8798
1 Hemmer Robt N
2 Sandstrom John C
5231 Belingloph Frank ⊚ 231-2448
5232\*Mitchell Linda 231-0826
5240 Stark John C ⊚ 241-1989
5242 Bonavia Carrie M ⊚ 483-0049
5243 Pointer Mary E Mrs ⊚ 241-1786
5244 Simmons Terry L ⊚ 231-469
5245 Rellihan Michl I ⊚ 231-3724
5246 Moore Lois C Mrs ⊚ 231-2208
5247 Mitchell Daisy P Mrs ⊚ 241-1990
N HARDESTY AV INTERSECTS

### MACE RD NW —FROM STATE HWY 9 NORTH & SOUTH

9 NORTH & SOUTH

ZIP CODE 64152
NW 68TH ST INTERSECTS
6818 Morrison Danl J 741-7481
6988 Houston Morris E ⊚ 741-4997
N BROMSTOM RD INTERSECTS
7000 Mc Gilton Victoria Mrs ⊚ 741-4545
7060 Riddle Lyle ⊚ 741-1346
Archers H C Mrs 741-3879
7110 Basham Allie ⊚ 741-1597
7114 Johnson Orvel C ⊚ 741-3502
7130★Hady Ted E ⊚ 741-9126
7138★Karnes Ken K ⊚ 741-0710
7216 Fuqua Robt J ⊚ 741-8136
7232 Kelly David L ⊚ 741-3182
7248★Wagner Herman
NW 73D ST INTERSECTS
7414★Kilpatrick Scott ⊚ 741-5821
7424 Housh Raymond V 741-0360
7712 Brink E Frank 741-1595
7742★Hetzel Wayne ⊚ 741-7916
7915 Witt Gary A ⊚ 741-1113
8100 Megown Larry W ⊚ 741-5538

#### MACON ST (NORTH KANSAS CITY) FROM 1200 14TH AV NORTH

ZIP CODE 64116
1207 Owens-Corning Fiberglas (Sup Div)
insulation 842-1855
1211 Allied Egry Business Systems scm
whse 842-7149
BNRY INTERSECTS
15TH AV ENDS
1501 Abex Corp r r products whse
471-5161
(NOT OPEN BET 15TH AND 19TH
AVS) AVS)
16TH AV INTERSECTS (NOT OPEN) 17TH AV INTERSECTS (NOT OPEN) 18TH AV INTERSECTS (NOT OPEN) 19TH AV INTERSECTS (NOT OPEN) ARMOUR RD INTERSECTS

2015 Brooks Nellie S © 221-9761
2016 Dietrich Myra B Mrs © 842-4976

\*Mc Intire D M 474-6961
2017\*Jones Era
2017\*Jones Era
2017\*Z\*Ritter Robt II 221-3047
21ST AV INTERSECTS
22D AV INTERSECTS
23D AV INTERSECTS
(NOT OPEN BEY 24TH AV)
24TH AV INTERSECTS (NOT OPEN)
25TH AV INTERSECTS (NOT OPEN)
27TH AV INTERSECTS (NOT OPEN)
27TH AV INTERSECTS (NOT OPEN)
27TH AV INTERSECTS (NOT OPEN) 28TH AV INTERSECTS (NOT OPEN)

#### MADDI ST —FROM 8300 BLK WOODLAND AV EAST

ZIP CODE 64132
1805 Mc Murray Edw B ⊚ 333-2517
1808 Worley Kath ⊚
1810 Moore Everett ⊚
1812 Eisenhauer Mary Mrs ⊚ 523-0643
1821 ★ Di Giovanna Frank A ⊚ 361-0006
1825 Moley Saml ⊚
1826 ★ Bollinger Gary A 361-9242
1830 Houk Clarence W ⊚ 333-6718
1831 Winkinhoffer Geo W ⊚
1833 Vasholz Mollie A Mrs ⊚ 523-0542
1834 ★ Roach Bertha 363-5568
1835 Rawson Florence B 361-6531
1843 Vacant 1835 Rawson Florence B 361-6531
1843 Vacant
1844 Moulder B I ⊚ 363-2607
2000 Ramsey Walter H ⊚ 333-0920
2001 Winterton Betty Y Mrs ⊚ 363-7738
2003 Aldridge Malissa Mrs ⊚ 523-7506
2004 Potter Kenneth C ⊚ 333-4565
2005 Wiebold Paul W ⊚ 444-0556
2007 Schulte Sylvester E ⊚ 363-1062
2008 Vacant 2008 Vacant
2009 Phelps Roy L Jr ⊚ 444-2304
2016 Vacant
2020 Hodgins Kenneth A 444-2139
2100 Walworth Burton V ⊚
2101 ★Bearce Phyllis M 333-9123
2108 Hodgins Don E ⊚
2121 Corder Nathan G ⊚ 333-978
2125 Bledsoe Raymond E ⊚ 363-6126
2128 Veach Bessie L Mrs ⊚ 444-3855
2129 Eckstein John M ⊚ 333-3520

2130 Quillin Bob C @ 444-9909 2132 Brummel N J @ 333-6904 2133 Rhodes Steve E @ 444-8074 2134 Macklin Jim E @ 361-9575

#### MADISON AV —FROM 900 WOODSWETHER RD SOUTH

ZIP CODE 64105 (BET W 47TH AND WARD PKWY CHANGED TO ROANOKE PKWY) CHANGED TO ROANOKE PKWY)
479 Vacant
515 American Felt Co whol 842-3388
Rear Davis Co Inc The steel fabricators
421-8190
520 Sandhaus Harold M Truck Line
842-7259
ZIP CODE 64101
W 6TH STREET TRFWY INTERSECTS
W 8TH INTERSECTS
(NOT OPEN BET W 8TH AND
W 13TH)

95 W 13TH INTERSECTS 1303 Smith Geo M ⊚ 221-6846 1305 Fitzgerald Lawrence J ⊚ 221-2569 W 14TH INTERSECTS W 14TH INTERSECTS
1400 Apartments
1538 Mc Ginnis Velma L 842-6523
1538 ½+Gurman Fred
1539 Castillo Ignacio ⊚ 474-5237
1541 Villanueva Genaro I furn repairer ⊚
474-4637
1543 Vacant
ZIP CODE 64108
1600 Hamilton Howard L ⊚ 842-1118
1601 Carpenter Dolly L Mrs ⊚ 421-7858
1604 Taylor Otis O ⊚ 221-4079
1606 Katlin Julia Mrs ⊚ 421-7439
1609 Vacant
1611 Ducey Lon Mrs ⊚ 221-3361

1609 Vacant
1611 Ducey Lon Mrs © 221-3361
1612 Vacant
1615★Ghan Dello P
1616 Hayden Pauline © 842-9290
1617 Richardson Jessie Mrs 471-4678
1620 Bradley David F © 842-0631
1623 Rivera Enrique Y ©
1624 Mullens Lloyd L © 421-4152
1625 Vacant
1626★Hardin Stella V Mrs
1628★Vacant 1629 ★ Dobbins Beulah 1630 Spencer Virginia Mrs ⊚ 1633 No Return 1636 Paine Gilbert © 842-4347 1637 Vacant 1637 Vacant
Miller M L
1639 Bryan Walter E
1644 Sullins Rex
1647 Mendoza Loretta

1647 Mendoza Loretta
Rear Vacant
1648 Garrison Ethel ⊚ 842-7159
1653 Jackson Turney 221-4168
1654 Jackson Carl W
1659 Hansell Richd
1661 Walsh Thos P ⊚ 421-1159
1662★Morgan Claudine Mrs
1665 Hudson Frances Mrs ⊚ 471-7821
1668 Uhl Henry ⊚ 842-1452
1675 Kansas City Plating Co (Unit Ofc)
471-2934

W 17TH ST INTERSECTS
1717 Womack Goree E Mrs ⊚ 421-7563
1721★Sears Clarence 474-4667
1723 Fields Jack ⊚ 421-3014
1725 Johnson Larry
1726 Vacant
1733 Mc Nealy Isaac ⊚ 421-2992
1735★Shuriock Mary 221-2719
1736 Vacant
1737★Lowrey Brenda 471-1685
1739 Washington Geo ⊚ 421-1789
1741 Vacant
1743 Vacant
1743 Vacant
1744 Smith Rosie L Mrs ⊚ 421-0884
1747 Vacant
1750 Lee Willie M 421-0266 1747 Vacant
1750 Lee Willie M 421-0266
W 18TH ST INTERSECTS
1810 Switzer School Annex
Switzer-West Junior Health Center
421-7722 1829 Switzer School Elem 421-8327 Switzer-Follow Through Project 421-8327 1840 Apartments 1 Vacant

1 Vacant

1 Vacant

1 Vacant

1 Vacant

W 20TH ST INTERSECTS

WEST PENNWAY ST INTERSECTS

W 21ST ST INTERSECTS

2107 Garcia Norbert © 474-6861

2114 Reyes Thos F © 471-7422

2115 Pecina Antonio V © 474-8320

2117 Magana David 221-2843

2118 Arzola Salvador © 842-4435

2119 No Return

2120\*Ramirez Joseph © 221-2095

2121 Sanchez Ray © HA1-1479

2122 Zamarripa Francisco © 221-8663

2123 Herandez Fred ©

2125 Aquirri Rudy 471-4648

Downtown, Columbia, , Plaza, Blue bia, Missouri, Ridge, Tulsa and Oklahoma Corinth City

.1977\_

97

Metcalf

South,

# Who's Whoand Where?

Such questions can only be answered by the Directory and that is where people look when they want to buy.

> Are you properly displayed therein to get the business?



PROFESSIONAL CLEANING SERVICES

HOMES - COMMERCIAL - DISASTER RESTORATION CARPETS - FURNITURE - DRAPERIES

TEL. 931-2506 OR 931-2151

W 36TH ST INTERSECTS

Eduard

Creators

of Fine

Residential

and

Business

Interiors

4646 Belleview Kansas City. Mo. 64112

816 531-9200

VINCENT !

OFLAHERTY

Sales

Management

Rentals

Loans

General

Insurance

**Appraisals** 

561-5300

MACON ST (NKC)-Contd Bsmt Vacant
2017 Darnell Thelma F @ 221-1879 2017 Darnell Thelma F @ 221-1879
2017½ Vacant
21ST AV INTERSECTS
22D AV INTERSECTS
23D AV INTERSECTS
(NOT OPEN BEY 24TH AV)
24TH AV INTERSECTS (NOT OPEN)
26TH AV INTERSECTS (NOT OPEN)
27TH AV INTERSECTS (NOT OPEN)
28TH AV INTERSECTS (NOT OPEN)

MADDI ST -FROM 8300 BLK WOODLAND AV EAST

ZIP CODE 64132 1805 Mc Murray Edw B ⊚ 333-2517 1808 Worley Kathryn ⊚ 361-0798 1810 Moore Everett ⊚ 1812 Eisenhauer Fred J ⊚ 523-0643 1821 Di Giovanna Frank A © 361-0006 1825 Moley Saml ⊚ 1826 ★Morrow Dorothy G Mrs 523-5598 1830 Houk Clarence W ⊚ 333-6718 1831 Winkinhofer George W ⊚ 1831 Vasholz Frank J ⊚ 523-0542 1834 Schreiner Betty L 333-5737 1835 Darr Floyd E 361-1509 1843 No Return 1844 Holmes Melvin L © 363-2607 2000 Ramsey Walter H © 333-0920 2000 Ramsey Walter H @ 333-0920 2001 Winterton Betty Y Mrs @ 363-7 2003 Aldridge Malissa @ 523-7506 2004 Potter Kenneth C @ 333-4565 2005 Wiebold Paul W @ 444-0556 2007 Schulte Sylvester E @ 363-1062 2008 Knox Chester R 523-3916 2009 Phelps Roy L Jr © 444-2304 2016 Vacant 2020 Hodgins Robert K © 333-2247 2020 Hodgins Robert K ⊚ 333-2247
2100 Walworth Burton V ⊚
2101 Burton Lewis W
2108 ★ Hodgins Don E
2121 Corder Nathan G ⊚ 333-9978
2125 Burch Morris J ⊚ 444-1645
2128 Veach Bessie L Mrs ⊚ 444-3855
2129 Eckstein John M ⊚ 333-3520
2130 Quillin Robert C ⊚ 444-9909
2132 Brummel Nicholas J ⊚ 333-6904
2133 ★ Rhodes Steve E ⊚ 444-8074
2134 Macklin Jim E ⊚ 361-9575

MADISON AV —FROM 900 WOODSWETHER RD SOUTH

ZIP CODE 64105
(BET W 47TH AND WARD PKWY CHANGED TO ROANOKE PKWY)
479 Vacant
515 Davis Co Inc The steel fabricators 421-8190 421-8190 520 Saint Louis Kansas City Express Inc 842-5000 ZIP CODE 64101 W 6TH STREET TRFWY INTERSECTS
W 8TH INTERSECTS
(NOT OPEN BET W 8TH AND

W 13TH INTERSECTS 1303 Smith Geo M ⊚ 221-6846 1305 Fitzgerald Lawrence J ⊚ 221-2569 1306 Watkins Ernest J Vacant 1309 ★ Weaver Charles 221-6069 1309 ★ Weaver Charles 221-606:
1314 ★ Castle Virgil
1315 Summit Hill Apartments
Bsmt Vacant
1 Vacant
2 Vacant
3 Vacant
4 Vacant
5 Vacant
6 Vacant
7 Vacant
8 Vacant
8 Vacant

8 Vacant 9 Vacant 10 Vacant 11 Vacant

12 Vacant

1316 Vacant
W 14TH INTERSECTS
1400 Apartments
1438 \* Mc Ginnis Velma L 842-6523 14381/2 Vacant

1439 ★ Castillo Ignacio © 474-5237 1440 Vacant 1441 ★Villanueva Genaro I furn repairer ⊚ 474-4637 1442 Vacant

1443 Vacant

1443 Vacant 1443 Vacant 1445 Vacant 1445 Vacant 1447 No Return ZIP CODE 64108

21F CODE 64108
1600 Hamilton Howard L ⊚ 842-1118
1601 ★Carpenter Dolly L Mrs ⊚ 421-7858
1604 ★Wright Kathy
1606 Katlin Julia Mrs ⊚ 421-7439
1609 Vacant

1611 ★ Ducey Lon Mrs 221-3361 1612 Vacant 1613 ★ Miller Anne 221-1380 1614 Vacant

1014 Vacant
1615 Rose David ⊚ 474-4736
1616★Hayden Pauline ⊚ 842-9290
1617★Richardson Jessie Mrs 471-4678
1620 Bradley Anna Mrs ⊚ 842-0631
Lambley Monday
1623 Vacant

1624 Wallens Lloyd L © 421-4152 1625 Vacant 1626 Garcia Marsha Mrs

1628 Vacant

1628 Vacant
1629 Hickisch James

★ Krantz Carl
1630 Spencer Virginia Mrs ⊚
1633 ★ Larimore Jerry 842-7868
1636 Paine Gilbert 842-4347
1637 Hardin James E ⊚ 471-59
1639 Bryan Walter E
1644 ★ Sullins Rex
1647 Vacant

2d Conney John M 474-8166

2d Conney John M 474-8166 Rear Vacant 1648 Garrison Ethel ⊚ 842-7159 1650 ★ Miller Mary Mrs 842-4513 1653 ★ Brady T 474-5258 1654 ★ Giddons Marie Mrs 1656 Vacant 1658 Mahurin Wm G 842-3986

1659 Portillo Valente ∠21-2400 1660 Vacant 1661 Walsh Thos P ⊚ 421-1159 1662 ★ Moody Marlin 1665 Hudson Frances Mrs ⊚ 471-7821 1668 Uhl Henry ⊚ 842-1452 1659 Portillo Valente 221-2433

W 17TH ST INTERSECTS 1717 Womack Goree E Mrs © 421-7563 1721 Fields Berdia Mrs 471-2563 1723 Fields Jack 421-3014

1725 Jones Clarence Rear Vacant 1726 Hargreaves Bobbie Mrs 1733 Mc Nealy Isaac © 421-2992 1735 Scurlock Paul J 421-7954 1736 Vacant

1737 Vacant

1737 Vacant
1739 Washington Geo ⊚ 421-1789
1741 Lee Willie M 421-0266
1743★Harrell Alice Mrs 474-9860
1744 Smith Rosie L Mrs ⊚ 421-08
1747 Robin Robt ⊚ 421-8127
1748★Smith Job 474-9866
1748½ Vacant

 1750 Morgan Mannie © 842-5358
 W 18TH ST INTERSECTS
 1810 Switzer School Annex
 Switzer-West Junior Health Center 421-3748

421-3/48 1829 Switzer School Elem 421-5442 Siwtzer-Follow Through Project

421-4620 Cortez Valentine 2 Ryan Loye

3 Vacant
4 Vacant
5 Vacant
6 Vacant
7 Vacant
8 Vacant
9 Vacant
10 Haucks Elmer 11 Hanann Gerald

1842 Vacant W 20TH ST INTERSECTS
WEST PENNWAY ST INTERSECTS
W 21ST ST INTERSECTS

W 21ST ST INTERSECTS
2104 Mendoza Steven HA1-0612
2107 Garcia Norbert 474-6861
2108 Vacant
2114 Reyes Thos F ⊚ 471-7422
2115 Pecina Tony O ⊚
2117 ★ Magana David
2118 Arzola Salvador ⊚ 842-4435
2119 Macias Michl J ⊚ 221-3249
2120 Ramirez Jose C ⊚ 221-0095
2121 Sanchez Ray HA1-1479

2120 Ramirez Jose C © 221-0095
2121 Sanchez Ray HA1-1479
2122 Zamarripa Francisco © 221-8663
2123 Herandez Fred ©
2125 Aquirri Rudy
2127 Garcia Carlotta H Mrs © 221-2307
Escareno Cynthia Mrs
2129 Estrada Maria Mrs ©
Rodriguez Arth G
2131 Garcia Daniel A ⊚ 842-8756
2133 Ruiz Mary Evans Mrs piano tchr ⊚
471-0893

2133 Ruiz Mary Evans Mrs piano tch
471-0893
2134 Morales John ©
2135 Rivers Joseph A
2136 Lozano Ceferino © 221-6639
2137 Rios Dolores B Mrs © 221-4464
2139 Guerra Bartola R Mrs ©
2141 Guerra Gilbert © 471-7079
2142 Guerra Store
2143 Vacant
W 22D ST TRFWY INTERSECTS
2305 Aguirre Herman © 221-0814

w 22D 31 IRFWT INTERSECTS 2305 Aguirre Herman © 221-9814 2309 Rodriguez Cipriano © 221-0937 2310 Our Lady Of The Americas School 221-2539

Sisters Of Saint Joseph & Sisters Of Loretta 421-3719

Loretta 421-3719
2311 Pappamanolopoolas Margt Mrs ©
421-2859
2313 Vacant
2315 Valdivia Virginia Mrs 221-0021
2316 Hernandez Manuel P © GR1-4495

2317 Vacant

2317 Vacant 2318 Twyman Jennie G Mrs ⊚ 421-5326 2320 ★Salinas Charles 2321 Arzola Hermelinda H Mrs ©

221-3108 2323 Pulido Jerry © 421-1485 2324 Juarez Jesse 2326 Sanchez John © 221-9873

2339 Rightway Service General Garage 421-5851

2340 Diaz Henry © 842-6048 (NOT OPEN BET SOUTHWEST BLVD AND W 25TH)

W 25TH ST INTERSECTS 2519 Johnson Gordon Industries Inc Johnson Gordon Industries Inc poultry supplies 471-1577
2532 Skelly Oil Co (Parking Lot)
2534 Peerless Products Inc alum window & doors 923-1350
Skelly Oil Co whse 471-5215
2537 Mid-West Contractor publication 842-2902

842-2902

Mid-West Records Inc publs 842-2902

842-2902
Peters Reports publications 842-2902
2540 Sacred Heart Church 842-6146
Elmer James L Rev
W 26TH ST INTERSECTS
2600 ★Lopez Lorenzo 931-5285
2601 Barr-Thorp Electric Co Inc 531-8840
2602 Magerl Joseph S ⊚ 931-3912
2604 Vacant

2604 Vacant

2604 Vacant
2605 Barr-Thorp Elec unit
2606 Banes Howard G ⊚
2608 Mendez Gonzalo R ⊚ 753.7643
2609 Lopez J ⊚
2610 ★ Baughman Lois M Mrs
2611 White Ernest F ⊚ 531.7444
2612 Mc Namara Danl F ⊚ 931.0942
2613 Jamison Ina H Mrs ⊚ 931.8956
2614 Vacant
2615 Vacant

2614 Vacant
2615 Vacant
2616 White Wm F ⊚ 561-1451
2617 Clark Charles R ⊚ 931-5278
2618 Alvarez Bonifacio ⊚ 561-5646
2620 Hernandez Louis
2621 Tinoco John ⊚ 561-5842
2621½ Morales Christopher ⊚ 561-9533
2622 Guzman Josephine Mrs ⊚ 931-1416
2623 Diaz Raymond E ⊚ 561-4909
Garcia Benj M ⊚ 531-3304
2624 Alvarez Pedro V ⊚ 561-6192
2625 No Return
Rear★Scanlon John R 561-4226
2627 Brozco Ruban A ⊚ 561-7739
2630 Reyes Ramon J ⊚ 531-0742
2631★Franco Albert Jr ⊚ 561-5047
2632 Hernandez Pedro M
2633 Lopez Herbert ⊚ 561-9639
2634★Francisca N Mrs ⊚ 531-7447
2636 Baum Aug A ⊚ 531-6351
2637 Lopez Ray ⊚ 531-0043
2638 Vacant
2639 Troncoso Seferino A ⊚ 561-9352
2640 Perez Herlinda O Mrs ⊚ 531-3980
2642 Gutierrez Mary Ann ⊚ 931-9759
2645 Barsto Distributing Co auto radio distr 531-9556
2648 Vargas Margarito ⊚ 753-7980

2645 Barsto Distributing Co auto radio distr 531.9556
2648 Vargas Margarito ⊚ 753.7980
E 27TH ST INTERSECTS
2700 Ade Lucille M Mrs ⊚ 531.2885
2706 Barrera John A ⊚ 931.0127
2708 Amador Richd 531.7737
2710 Rodriguez Raymond G ⊚ 753.2654
2712 Kentch Kenneth A ⊚ 931.0356
W 28TH ST INTERSECTS

2811 Vacant 2813 Vacant 2817 Florez Isaac © 753-6809 2818 Rocha Venita Mrs © 931-3922 2821 Lienhard John B © 753-2958

2822 Vacant

2822 Vacant
2825 Bernal Raymond ⊚ 561-2463
2829 Aguilar Guadalupe M ⊚
2831 Salas Jesus P ⊚ 753-2559
2833 Wiley Leroy 531-0262
2834 Waresback Charles W ⊚ 561-0842

2834 Waresback Charles W © 561-Bsmt Aucutt Garland 2835 Hernandez Cruz 531-6453 2837 Garcia Manuel L © 931-4598 2841 Gonzales Claudio C 561-2668 2841½ Vacant 2844 Vacant

2845 Zaragoza Rose Mrs © 753-6927 2846 Morales Augustine © 561-2265 2847 \* Gonzales Alf 931-1078 W 29TH ST INTERSECTS

W 29TH ST INTERSECTS
2910 Hernandez Rosa G Mrs ©
2912 Worrell Dale F 756-0869
2922 Johnson J C ©
W 30TH ST INTERSECTS (NOT OPEN)
(NOT OPEN BET ½ BLK SOUTH OF
W 20TH AND W

W 36TH ST INTERSECTS
3600 Hughes Roxa F Mrs ⊚ 753-6998
No Return
3601 ★Fain Robt P Gov ⊚ 931-0308
3610 ★Barkley Brian E ⊚ 931-3967
3645 Buffington Guy F ⊚ 931-5620
3649 Myers Geraldine 561-6791 3658 Kennard G Keith © 561-3 3659 West David J © 561-1423 3660 Shea Patk V 3661 Pratt Peter R © 531-1628 3663 Boyer Jack © 561-3384 3664 Carey Neil V © 931-6421 3668 Shaughnessy Joseph B Jr © 931-3920 931-3920
3669 Shehan Mary T Mrs © 531-8153
3672 Shuttee Harry C © 753-8249
2d F1\*Vitale John M 931-8287
3675 Winston Felix B © 931-9323
3681\*Goheen John R © 931-8963
W 37TH ST INTERSECTS
3700\*Cary Goodman © 531-5919
3701 Bowser John 561-3991
3707\*Gaylin Mack ©
3711 Cameron Elmer © 931-2073 3701 ★Gaylin Mack ◎
3711 Cameron Elmer ◎ 931-2073
3712 Kane John R Jr ◎ 531-4970
3714 Booth Wilkes ◎ 931-9865
3715 ★Bowers Jas C Jr 561-1755
3719 Sails Robt E 753-3846 3723 Ingles Lorena Real Estate 931-3616
Ingles Lorena B Mrs ⊚ 931-3616
3726 Sanders Howard E ⊚ 931-6483 Longinotti Leo ★Speiser O 753-5676

W 40TH ST INTERSECTS
W 40TH ST TER INTERSECTS
(NOT OPEN BET ½ BLK SOUTH
OF W 40TH STREET TER &
W 43D)

★Turner John L 531-5079

3727 Sanders Frances R ⊚ 531-9062

3731 Antone Charles L ⊚ 561-3383

W 38TH ST INTERSECTS

4307 Finley Jack & Associates mfrs rep 561-6688 561-6688
General Equipment Sales Inc (Br)
mfr sups 561-3120
Manning Thos J mfrs agt refgr
equip 561-1525
Midwest Mechanical Sales mfrs agt
931-5000

931-5000 Swift John F Printing 531-5544 4308 Encyclopedia Americana 561-4640 4309 Santee W Milt & Associates food consultant 753-3590 4311 Williams Wilton H @ 531-0224

4312 Vacant

4315 Lyndon Michl J ⊚ 531-0022 4318 ★Capen Charles 531-6147 4319a Welshimer Robt E 753-0202 4319b Vacant 4319c Vacant

4319c Vacant
4320 Alvarez Augustine ⊚ 931-0573
4321 Wilhelm Alice M Mrs ⊚ 931-0783
4322 Rice James R 561-4212
4333 Calhoun Insurance Agency 931-6400
Gulf Insurance Co 561-7040
Hamilton Paul Company real estate
756-0266
433 Crown Life Insurance Co 561-7979
4333 Mid-America Fire & Marine

4333 Mid-America Fire & Marine
Insurance 753-5359
Monarch Life Insurance Co 561-9393
Hamilton Mortgage Corp 756-0266
4334 Maris Mary A ©

Vacant Vacant

4343 Baker Neva M Mrs © 561-3040 Neva's Beauty Shop 561-3040 4345 Vacant

4345½ Vacant W 44TH ST INTERSECTS 4400 Hancock John Insurance (Br) 753-7575

4401 Henn Theresia Mrs ⊚ 531-8475 4403 Morgan Burl C ⊚ 931-4874 4407 Trejo Richd L 561-2129

4407 Trejo Richd L 561-2129 4409 Hamer Advertising Inc 561-0700 4411 Campbell Charles W ⊚ 561-9187 4413 Smith Ruth

4415 Jones Ralph M © 561-9687 4419 Vacant ROOMS

OOMS
100 Gustin H M private ofc 753-5585
104 Safeway Kansas City Employees
Federal Credit Union 931-4164
106 Pace D H Co business
management 931-8304
108 G & W Properties Inc land co
531-3629

120 A C A Corp real est 561-3565 160 Mid America Insurance Co 931-4600

190 Pacific Mutual Life Insurance Co

190 Pacific Mutual Life Insurance Co 753-6450
190 Kansas City Michelson Agency ins 753-6450
190 Pacific Mutual Life Ins 753-6450
190 Pacific Consulting Corp ins 753-6450

ZIP CODE 64111

4117 **Broadway** 

The Original Home of the KANSAS CITY STEAK

Supper Dancing All Types of Music ORGAN ACCORDION PIANO VOCALS Entertainment Nightly **Closed Sunday** 

•

#### HOTEL NEW YORKER

Restaurant and Cocktail Lounge In The Heart of Downtown KANSAS CITY

1114 Baltimore Ave.

Victor 2-9711

COMPANY, INC.

 $\Xi$ 

ш

ш

OMMERCIA

1-3587

and Construction of Control Systems

Design ; Ö

and Repair

Maintenance

WYANDOTTE

တ

Electrical

CONSTRUCT CI

NORTH & SOUTH

---NW MACE RD
---ZIP CODE 64152
---NW BOTH INTERSECTS
ANDERSON ESTHER MRS © SH1-1116
BASHAM ALLIE © SH1-1597
BRINK EMMETT F © SH1-5159
BINKERD ROBT D © SH1-1119
HOUSH RAYMOND V © SH1-0360
HOUSTON MORRIS E © SH1-4856
HUTSLER THOS E © SH1-0983
JOHNSON ORVEL C © SH1-3502
KELLEY DAVID L © SH1-3182
KING CHARLES E © SH1-6054
MASON ROBT E © SH1-4604
MC GILTON PAUL T © SH1-4545
VACANT
RIDDLE LYLE © SH1-1340
BARRON ROBT H © SH1-1595
FUKUA ALBERT SH1-15228
HOUSH ALBERT SH1-1316
WITT JEWELL J © SH1-1115 MACON ST (NORTH KANSAS CITY)-FROM 1200 14TH AV NORTH ---ZIP CODE 64116
1207 OWENS-CORNING FIBERGLAS
INSULATION VI2-6444
---RAILROAD AV INTERSECTS
---15TH AV ENDS
1501 ABEX CORP (RAILROAD PRODUCTS DIVISION) BRAKE SHOE GRID-5161
---(NOT OPEN BET 15TH AND 19TH ---AVS) --- (NOT OPEN BET 15TH AND 1
--- AVS)
--- 16TH AV INTERSECTS (NOT OPEN)
--- 18TH AV INTERSECTS (NOT OPEN)
--- 19TH AV INTERSECTS (NOT OPEN)
--- 19TH AV INTERSECTS (NOT OPEN)
--- ARMOUR RD INTERSECTS

228
2015 BROOKS NELLIE BA1-9761
2016 ABERDINT REGINALD
BSMT FORSYTH WM J
2017 LEMONDS NELL MRS BA1-7098
2017% POOLER MERTON 471-1241
---21ST AV INTERSECTS
---22D AV INTERSECTS
---23D AV INTERSECTS
---23D AV INTERSECTS
---10NT OPEN BEY 24TH AV)
---24TH AV INTERSECTS (NOT OPEN)
--25TH AV INTERSECTS (NOT OPEN)
--27TH AV INTERSECTS (NOT OPEN)
---28TH AV INTERSECTS (NOT OPEN)
---28TH AV INTERSECTS (NOT OPEN)
---28TH AV INTERSECTS (NOT OPEN)

MADDI ST -FROM 8300 BLK WOODLAND AV EAST

\_\_\_\_\_\_

WOODLAND AV EAST

---ZIP CODE 64132
1805 MC MURRAY EDW B ● DE3-2517
1808 AYERS MYRTLE L MRS ●
H14-2251
1810 MOORE EVERETT ● JA3-2997
1812 DI GIOVANNA JOSEPH ●
JA3-0643
1821 DI GIOVANNA FRANK A ●
EMI-0006
1825 MOLEY SAML
1826 NASH JAMES E EM3-8740
1830 HOUK CLARENCE W ● DE3-6718
1831 WINKINHOFER GEORGE W ● 1833 VASHOLZ FRANK J ● JA3-0542
1834 HUTCHINSON BILL
1835 SCHREINER BETTY MRS
1844 VACANT

W. H. BALLARD REALTY CO.

COMMERCIAL—RESIDENTIAL & ESTATES

346

TEL. GLadstone 2-1279

2000 RAMSEY WALTER H • DE3-8832
2001 WINTERTON BETTY Y MRS •
2003 ALDRIDGE JAMES L •
2004 POTTER KENNETH C •
DE3-4565
2005 WIEBOLD PAUL W • HI4-0556
2007 SCHULTE SYLVESTER E •
EM3-1062
2008 PETERSON DONALD DE3-7987
2009 PHELPS ROY L JR • HI4-2304
2014 BOKONICH STEPHEN M •
2016 NO RETURN
2020 HODGINS ROBERT K •
DE3-2247
2100 WALWORTH BURTON V •
2101 LINVILLE NATHAN F •
HI4-4582
2108 MOLINARO ALBERT • DE3-3109
2121 CORDER NATHAN G • DE3-9978
2125 BURCH MORRIS J •
H14-3855
2129 ECKSTEIN JOHN M • DE3-3520
2130 QUILLIN ROBERT C •
H14-3855
2129 ECKSTEIN JOHN M • DE3-3520
2130 QUILLIN ROBERT C •
H14-3955
2132 BRUMMEL NICHOLAS J •
DE3-6904
2133 RAYNES CHARLES D •
EM1-3971
2134 MACKLIN JIM E •

**4031 NORTH CHERRY** 

LYNN AV--CONTD
---E 29TH INTERSECTS
---HIGHLAND AV INTERSECTS
2910 VACANT
2912 SHULTZ ROBT J • WA4-8380
2914 KING JOSEPH W • WA3-5255
---WOODLAND AV INTERSECTS

-----LYON AV -FROM 327 N DENVER AV EAST

LYON AV -FROM 327 N DENVER AV EAST

--ZIP CODE 64123
5208 SCHLAFFER ISABELL M MRS • CH1-4721
5209 WILSON LILLE M MRS • CH1-7562
5210 BLACKBURN JESSIE MRS • CH1-5939
5211 GINN LESLIE E • 5212 WACANT
5215 FANNING ARTH • CH1-9342
5217 WHITMAN PETER • CH1-4170
5219 WELCH ARCH S PHOTOG • CH1-0402
5220 OLIVER RALPH E JR • CH1-3159
5221 MORREALE PHILLIP • HU3-8311
5223 WISE FORREST W • HU3-0681
5224 BELCH EMIL E • CH1-2125
5228 WILLIAMSON DONALD E • 5229 MOORE RUTH MRS
5231 BELINGLOPH FRANK • BEI-2448
5232 SCHENEMAN MEDA L MRS • BEI-4752
5240 WILLIAMSON LUCY A MRS • CH1-3181
5243 BONAVIA MARY MRS • HU3-0049
5243 POINTER MARY E MRS • CH1-1786
5244 VACANT

CH1-1786
5244 VACANT
5245 RELLIHAM MICHL I •
BE1-3632
5246 MOORE LOIS C MRS •
BE1-2208
5247 MITCHELL DAISY P •
CH1-1990

CHI-1990
5253 APARTMENTS
1 VACANT
2 NEWTON EARL
3D FL BREEDING GERALD
4 VACANT
BSMT VACANT
---N HARDESTY AV INTERSECTS

-----MACE RD NW -FROM STATE HWY 9 NORTH & SOUTH

97 MADISON AV -FROM 900 WOODSWETHER RD SOUTH

1416 BELL ELMER W ● VI2-5329
1418 VACANT
1419 NO RETURN
1420 BRYANT KENNETH ●
1422 VACANT
1423 VACANT
1424 WILLIAMS DONALD R ●
HA1-4952
1427 TENNISON LONNY
ROBLEADO MANUEL
1428 MACALUSO ANNA M MRS
HA1-5897
1429 CRAIN REBECCA M BA1-1381
1430 COLLINS DELBERT E ●
VI2-4928
1431 CASTILLEJA BERNIE M
HA1-3073
1432 VIACANT
1433 COLLINS HORACE W VI2-4791
1435 REVEZ MARSHALL ● VI2-5532
1435 RAGO ALLEN ● HA1-1435
1438 MC GINNIS VELMA L ●
VI2-6523
1439 CASTILLO JEWEL ● 474-8829
1439 CASTILLO JEWEL ● 474-8829
1439 WEST CHAPEL PRESS PRNTR
1441 PENNWAY UPHOLSTERING
BA1-9023
VILLANUEVA GENARO ●

1440 WEST CHAPEL PRESS.

1441 PENNWAY UPHOLSTERING
BA1-9023
VILLANUEVA GENARO •
BA1-9023
1442 VACANT
1443 VACANT
1443 VACANT
1445 QUIJAS DELFINA MRS
1445 MAXWELL EVALENA MRS
1447 SMIGLEWSKI LEONARD •
--2IP CODE 64108
1601 CARPENTER DOLLY L MRS •
HA1-7858
1602 HAMILTON HOWARD • VI2-1118
1604 TAYLOR DOIS A HA1-5731
REAR LOYD LEO C
16048 WHITE WM L
1606 KATALIN JULIA • HA1-7439
1609 TILLISCH CAROLINE C •
GRI-0779

REAR LOYD LEO C
16048 WHITE WM L
1606 KATALIN JULIA ● HAI-7439
1609 TILLISCH CAROLINE C ●
GRI-0779
1611 WYRICK VIRGIL
1612 VACANT
1613 ALDERSON MARGT MRS ●
1614 WALCH BAI-1542
1614 WALCH EDW D ● BAI-9210
1616 THOMAS MORRIS S ● VI2-5683
1617 GROSS DELANEY ● VI2-5641
1619 VACANT
1620 BRADLEY ANNA ● VI2-0631
1622 SUMMERS JOE GRI-2885
1623 ERGOVICH STELLA N MRS ●
BAI-02786

MILLER ANNA
MULLENS LLOYD HA1-A152

1625 MC DANIEL ANNA E MRS
WARMHOLZ WM • HA1-B264

1626 HAYDEN PAULINE MRS
BA1-0562

1629 SETTIE ELSIE I • HA1-4567

1630 CLEMENS ORVAL E • HA1-7008

1633 EPPINGER WM J • BA1-1332

SHERIDAN NADINE MRS

1636 BEST MAE MRS •
HOLMES ELLEN MRS
NO RETURN

1637 HARDIN JAMES E • GR1-5933

1639 PROFFITT JAMES A •
BA1-0327

1640 PEOPLES EVA M BA1-3145

1641 VACANT
1642 VACANT
1644 VACANT
1645 VACANT
1645 VACANT
1651 AYER RICHD HA1-7743

1653 VACANT
1651 AYER RICHD HA1-7743

1653 VACANT
1654 ROSE DAVID L HA1-4393
1658 WINSLOW GEO HA1-2269
1659 VACANT
1661 MASH THOS P • HA1-1159
1662 MARTIN EARL HA1-4627
1665 HASSON VIRGIL • GR1-7821

1665 HUDSON VIRGIL • GR1-7821 1668 VACANT

RODRIGUEZ ARTH G BA1-4221
2130 VACANT
2131 GARCIA DANIEL A • VI2-8756
2133 RUIZ MARY E MRS PIANO TCHR
• GRI-0893
2134 MORALES JOHN HA1-6215
2135 NICHOLSKY H MRS VI2-9541
2136 LOZANO CEFERINO • BA1-6639
2137 RIOS DOLORES B MRS •
8A1-4464
2139 GUERRA VINCENT L JR •
2141 GUERRA GILBERT • GR1-7679
2142 GUERRA DELICATESSEN
HA1-5995
VALDIVIA VIRGINIA MRS •
8A1-0021

2340 RODRIGUEZ SOPHIA MRS •
---(NOT OPEN BET SOUTHWEST BLVD
---AND W 25TH)

BSMT FOX BEAL H
2819 RODRIGUEZ LACAS WE1-2957
2821 LIENHARD MARIE C
PL3-2958
NO RETURN
2822 ROCHA ELPIDIO •
2824 FARMER JOSEPH L
2825 BERNAL RAYMOND • WE1-1894
2826 VACANT
28267 MC CAFFREY MARY A MRS •
101-3873 

2922 JOHNSON J C REFUSE REMOVER
2929 ROGROGUES JOE
--- W 30TH ST INTERSECTS (NOT
OPEN)
--- (NOT OPEN BET % BLK SOUTH OF
W 20TH AND W

289
3600 HUGHES ROXA F MRS •
PL3-6998
3601 HALEY H LEE • WE1-2058
3645 BUFFINGTON GUY F •
WE1-5620
3649 FREY GOLDA C MRS •
PL3-2547
3658 KENNARD G KEITH • L01-3665
3659 FDSTER EMMA A MRS •
PL3-2305
3660 VACANT
3661 ALLAN D DEANE • WE1-1606
3663 VACANT
3664 CAREY NEIL V • WE1-6421
3668 VACANT
3669 SUACANT
36672 SHUTTEE HARRY C • PL3-8249

3660 VACANT
3661 ALLAN D DEANE • WE1-1606
3663 VACANT
3668 VACANT
3668 VACANT
3668 VACANT
3669 VACANT
3669 VACANT
3669 VACANT
3672 SHUTTEE HARRY C • PL3-8249
3675 SCHROEGER HERBERT F •
WE1-7623
3681 FOX ARCHIE • WE1-0110
3701 BOWSER JOHN F • L01-3991
3707 GROWNEY KENNETH L •
3711 CAMERON ELMETH L •
3711 GAME JOHN F JR • WE1-2073
3711 GAME JOHN F JR • WE1-2073
3711 BOOTH WILKES E • WE1-9865
3719 SAILS ROBT PL3-3846



#### P. W. HANICKE MFG. CO.

- Orthopodia and Surgical Applian**ces** ( ) Fracture
- Appilances Braces
- Artificial Limbs • Foot Supports
- · Elastic Hestery

1009 McGee

Tel. VIctor 2-4750

BONDING IDS NATIONWIDE

SERVICE HOUR

ui

## SPEC FIREPROOF WAREHOUSE CO. -you can't FORGET PLAZA 3-0112

W 17th intersects

2125 Vacant
21251/2.Hernandez Fred
2127 Garcia Cristobal @ A BA 1-2723
2129 Estrade Arcadio @
2130 Morgan Rose M Mrs @
A HA 1-8184
2131 Garcia Danl A @ A HA 1-6866
2133 Ruiz Mary E mus tohr @
A GR 1-0893
2134 Munoz Ramon V @ A BA 1-6841
2135 Lyons Lee A BA 1-1037
2136 Lozano Ceferino @ A BA 1-6639
2137 Rios Salvador @
2139 Guerra Vincent L @
2141 Guerra Vincent L Ir @
A BA 1-0019
2142 Guerra Delicatessen
A GR 1-9092
21421/2.Valdiyla Salvador A BA 1-5745

2909 PROSPECT AVE.

2726 Gunther Chas R
2728 Barnhart Roy W Δ LO 1-6183
2729 Dominguez Zenon R
Δ JE 1-5670
2730 Gutterrez Frank
2730 V2Allen Freddy L
2732 Oliva Rosendo Φ Δ JE 1-0599
2733 Aguilar Jos Φ
2735 Higginbotham Francis
Δ JE 1-8832

2800 Wiley Donald G Δ VA 1-4815
Furman Harry
2804 Garcia Saml C ©
2805 Blakey Jas W
2806 Clifford Ernest V ©
2807 Vega Victor F Φ Δ LO 1-1171
2808 Garcia Ignacio
bant Estepou Ernest ir
2809 Fortner Clemmons L ©
Δ WE 1-9934
2810 Queen City Investment
Apartments
Frizzell Jack L Δ LO 1-4170
Mendoza Leo Δ WE 1-1744
Roias Jos
Galvan Herbert
Hess Robt L
Valdivia Jos
Spray Jas F
Street centinued
2811 Nunn Lonie © Δ VA 1-0142
2813 Kendal Harry G Ø Δ VA 1-0142

2821 Leinhard John B ↑ VA 1-2958
2822 Rocha Elpidio ir ♠ ↑ VA 1-1022
2824 Westlund Albert
2825 Bernal Raymond ♠ ↑ WE 1-1894
2826 Lopez Adolph U
2827 McCaffrey Mary A Mrs ♠ ↑ LO 1-3873
2829 Aguilar Guadalupe M ♠ ↑ LO 1-2430
2831 Villanueva Elias ♠ ↑ WE 1-0738
2833 Garcia Jesse
2834 Waresback Chas W ♠ ↑ LO 1-5332
Stoops Robt ↑ PL 3-4139
bsmt Vacant
2835 Gage Leo E ♠ ↑ JE 1-8379
2837 Valdivia Augustine ↑ LO 1-1419
2834 Lopez Genaro L ♠ ↑ WE 1-0885
2841 \( \bar{V}\_2\) Valerez Raymond
2843 Terreros Henry ♠ ↑ VA 1-3073
2844 Rojas Juan ♠ ↑ VA 1-7177
2845 Ising Bruno E ♠ ↑ LO 1-4834
2846 Morales Augustine L ♠ ↑ LO 1-6506
2847 Zarigoza David T ♠ ↑ VA 1-6506
2910 Hernandez Rosa G Mrs ♠

(Not open between 1/2 blk south of W 30th and W 36th)

A VA 1-1622
3661 Allan D Deane ® A WE 1-9171
3663 Davis Susie V Mrs ®
A WE 1-2330
3664 Carey Neil V ® A WE 1-6421
3668 Buchholz Sophronia C Mrs ®
A LO 1-0344
3669 Fritts Mack R ® A JE 1-3077
3672 Willer Paul H A JE 1-0035
3675 Esler Virginia R Mrs ®
A LO 1-4380
3681 Fox Archie L ® A WE 1-0110
Ritter Emmett A A JE 1-0447
W 37th intersects

Ritter Emmett A A JE 1-0447

W 37th intersects
3700 Blucher Wm E @ A WE 1-8961
3701 Bowser John F @ A LO 1-3991
3707 Heinrikson Jos J @ mfrs agt
A WE 1-1663
3711 Cameron Elmer E @
A WE 1-2073
3712 Gillesple Handley H @
A HU 3-6569
3714 Booth Wilkes E @ A WE 1-9865
3715 Henry Wm R @ A VA 1-3260
3719 McNary Nora B Mrs @
A VA 1-8046
3723 Ingles Lorena B Mrs @
real est A WE 1-3616
3726 Sanders Howard E @
A WE 1-3616
3727 Strafford Arth R @
A WE 1-9402
3731 Antone Chas L @ A LO 1-3383
W 38th intersects
(Not open between W 38th and W 40th)
55
W 40th intersects

4321 Wilhelm W Floyd ® Δ WE 1-0783

4322 Vacant
4324 Thorekmorton Ruth H Mrs ® 4325 Holker Orville L ® 4326 Welsh Martin A ® Δ WE 1-5717

4327 Smith Noel A ® Δ LO 1-1496
4328 Vacant
4329 Schlebinger Mary Mrs ® Δ LO 1-9737

4331 Wessel Ida Mrs ® Δ LO 1-1496
4334 Maris Mary ® Δ WE 1-6213
4335 Zeller Carl A ® Δ JE 1-5072
4336 Pleard Geo A ® Δ VA 1-4892
4337 Fonseca Dani P ® Δ WE 1-6917
4338 Standing Ralph H ® Δ LO 1-7706
4342 Langley Edw J ® Ins agt
4339 Porter Everitt O ® Δ VA 1-6917
4342 Langley Edw J ® Ins agt
4343 Baker Clifford D ® Δ LO 1-7706
4345 Damon Alar Corp Δ VA 1-5834
4355 ½Renne Fred L Δ W Δ 1-10062
4345 Damon Alar Corp Δ VA 1-5844
400 Simpson Jas W ® Δ 51 1-0213
4401 Henn Fred E Ø Δ VA 1-0662
4402 Siegfried Amelia Mrs ® Δ VA 1-0536
4403 Morgan Burl C ® Δ JE 1-1788
4406 Hove Bill B Δ JE 1-2073
4407 Arnold Geo L Δ VA 1-3997
4408 Baynton Winfred T ® Δ VA 1-5326
4409 Fugate Bernard E ® Δ VA 1-3841
411 Campbell Clas W ® Δ VA 1-4991
413 Schriefer Louis G ® Δ LO 1-0045
4414 Grauberger Fred Ir ® Δ VA 1-497
415 More Salph M ® Δ LO 1-9687
418 Wagner Eliz Mrs ® Δ VA 1-1497
Sorenson Othalia mus tchr Δ VA 1-437
419 McCalmon Clifford F ® Δ VA 1-4324
422 Miner Earl F ® Δ VA 1-0860
4242 Oserrove Grace Mrs ® Δ VA 1-1497
4419 McCalmon Clifford F ® Δ VA 1-3548
4420 Miner Earl F ® Δ VA 1-0860
425 Siegel I Sidney ® Δ WE 1-7432
4426 Buchenau Betty K Mrs Δ JE 1-6498
4421 Costrove Grace Mrs ® Δ VA 1-3548
4431 Martinova Alburial W ® Δ ALO 1-5084
4442 Rucher Lee W Ø Δ VA 1-5616
4435 Maglio Murrill W ® Δ ALO 1-5084
4441 Costlow Milton ® arch Δ LO 1-8938
4444 Hedberg Alvin C ® Δ JE 1-1832
4446 McKay Phil A ir @ Δ JE 1-1832
4446 McKay Phil A ir @ Δ JE 1-1832
4446 McKay Phil A ir @ Δ JE 1-1832
4450 McMahon Roy C ® Δ LO 1-66377

4450 McMahon Roy Ĉ @ Δ LO 1-6377

W 45th intersects
4500 Vacant
4501 Westerman Benj J @
Δ WE 1-6861
Hamlet Gladys M Δ JE 1-7886
4503 Newman Mary K Δ LO 1-4631
Wetherwax Lucille E Mrs
Δ VA 1-6932
4504 Coppage Donald B @ Δ JE 1-7967
4505 Templin Jay Δ LO 1-3276

4504 Coppage Donald B @ Δ JE 1-7967 4505 Templin Jay Δ LO 1-3276 Miller Warren S Δ WE 1-9772 Tompson Roland S 4506 Wolff Antoinette Mrs @ Δ WE 1-5198 4510 Bauch John T @ Δ WE 1-2441 4512 Johnson Harry H @ Δ PL 3-1057 4516 Pitts Joan @

4518 Potes Joan @
4518 Podestus Hans A @ Δ JE 1-0393
4519 Yoos Peter A @ Δ VA 1-2838
4520 Hill Chas E @ Δ PL 3-5266
4524 Ferguson Donald M
Braga Virginia R Mrs
Δ LO 1-7092
4525 Wales Lily M Mrs Δ PL 3-4754

Δ LO 1-7092

4525 Wales Llly M Mrs Δ PL 3-4754

4526 Goldbery Chas Δ VA 1-7833

Swenson Neva ⑥ Δ El 1-6006

4527 Crumpley Betty J Δ JE 1-3238

4528 Hoke Mary L Δ VA 1-6356

4529 Miller Chas ⑥ Δ LO 1-4206

4530 Noger Danl A ⑥ Δ LO 1-3454

4531 Argraves Teddy ⑨ Δ LO 1-6515

4533 Vacant

4535 Daley Sarah Mrs ⑥

4538 Lay Geraldine F Mrs

Δ JE 1-0040

4539 Ronning Juanita E Mrs

Δ JE 1-2923

Tyson Mary Δ WE 1-5619

4541 Hahn Ralph E ⑨ Δ WE 1-7623

4542 Kratzberg Laurence H Ω

Δ LO 1-1334

4543 Geoeth Leland R ⑨ Δ LO 1-5079

4544 Cheney Leonard L ⑩ Int dec

Δ WE 1-8710

4546 Hampton Howard B ⑩

4546 Cortenbach Lewis J Δ PL 3-4226

4546 Hampton Howard B ⑩

4546 Cortenbach Lewis J Δ PL 3-4226

4560 Burten Geo L Δ WE 1-2629

4600 Burten Geo L Δ WE 1-2629

TEL. WA 3-6300

## MACK'S EMPLOYMENT SERVICE

BONDED AND LICENSED

CAFE HELP—CAR WASHERS—PORTERS—DOMESTIC HELP OF ALL KINDS

### E. F. **PIERSON** & CO. INSURANCE Automobile

Bonds Liability Compensation Burglary Life Accident

#### • REAL **ESTATE**

Sales Rentals Loans Leases Appraisals Property Management

311 COMMERCE BUILDING K. C., MO.

HA. 6717

## Kansas City, Mo.

#### 1101 McGEE NORTH - MEHORNAY VICTOR 3366 FURNITURE COMPANY

**EASY TERMS!** 

"Everything for Everyroom in Everybome!"

EASY TERMS!

Liberal Trade-Ins!

LYDIA AV—Contd

5311\(^2\)AncGowan Francis G \(^3\)
5312\(^2\)ARIley Wm P \(^3\)
5315\(^2\)ADones Harry J \(^3\)
5315\(^3\)ADones Harry J \(^3\)
5315\(^3\)Cohored Mary A Mrs \(^3\)
\(^3\)AWhite Leonard A \(^3\)
5315\(^3\)Cohored Mary A Mrs \(^3\)
\(^3\)AROSS Anna T Mrs \(^3\)
5318\(^3\)AROSS Anna T Mrs \(^3\)
5319\(^3\)AMahoney Francis A \(^3\)
5320\(^3\)Kruse Walter F \(^3\)
5321\(^3\)Kruse Walter F \(^3\)
5321\(^3\)Kruse Walter B \(^3\)
5322\(^3\)Kruse Walter B \(^3\)
5322\(^3\)Kruse Walter B \(^3\)
5322\(^3\)Kruse Walter B \(^3\)
5322\(^3\)Kruse Walter B \(^3\)
5324\(^3\)Coen Cranston J \(^3\)
5325\(^3\)Asparath Jas J \(^3\)
5329\(^3\)Whalen Anna Mrs \(^3\)
5331\(^3\)Connors Marie B \(^3\)
5341\(^3\)Dahlstrom Edw E \(^3\)
5342\(^3\)Colden Dalphon L \(^3\)
5343\(^3\)Albraitrighton Frank R \(^3\)
5342\(^3\)Colden Dalphon L \(^3\)
5343\(^3\)Albraitrighton Frank R \(^3\)
5340\(^3\)Albraitrighton Frank R \(^3\)
5400\(^3\)Albraitrighton Frank R \(^3\)
5400\(^3\)Albraitrighton

5407 AWaldron Isabelle J Mrs © 5409 Vacant
5411 AElmer Henry J @ contr
5415 ASmith Robt F
5416 AFarr Anna Mrs @
5417 Oelrich Herman H @
5418 Vacant
5419 AWeimar Wm M
5420 APalmer Roy C @
5421 AUlrich Albert H @
5432 AULAURICH AL 54194Weimar Wm M
5420APalmer Roy C
5421AUIrich Albert H ®
5422AHanrahan Jas F
5424AWachter Wm ®
5425ARexroad Laben C
5426AReed Jas F ®
5426AReed Jas F ®
5426AReed Jas F ®
5429AVest Roy S
©
5430AYancey Wm E ®
5431AJohnson Marguerite L Mrs
5432ABulis Henry C ®
5432ASchooley Walter G ®
5436AGearhart Martha J Mrs ®
McQuerey Jas W
5440AGoodman Alma Mrs
5441AZeh Wm J ®
5441ABOnette Chas E jr ©
5444ABOnette Chas E jr ©
5447AO'Hearn Frank J ®
5516AMcCurry John L ®
5516AJahn Henry F ®
5510AMcCurry John E ®
5511ARobinson Claude L ®
5512 Jackson John A
55144Hydeman Chas L ®
5515 Vacant
55165 Vacant

55114 McCurry John E ©
55112 Jackson John A
55112 Jackson John A
55144 Mydeman Chas L ©
5515 Vacant
5516 Aweir Grace C Mrs ©
5516 Aweir Grace C Mrs ©
5517 Vacant
5518 Amalin Morris ©
5519 Anelson Peter ©
5520 Azander Laura Mrs ©
5520 Azander Laura Mrs ©
5524 Vacant
5525 Mward Ralph B
5526 Passantino Thos J
ASugar Rose
5527 ABratschie Fred S
5528 ABusby Harold C
5529 Vacant
5535 McVay F Lee ©
5537 ABratschie Jas L
5541 Aschultz Fredk E
5541 Aschultz Fredk E
5542 AGingham Frank © contr
5545 AKatz Isaac
5540 AVerant Adelle Mrs drsmkr
5545 AKatz Isaac
5540 AVerant Hreeman ©
601 Akrechefsky Saml L
ABernstein Martin
5601 Akrechefsky Saml L
ABernstein Martin
5601 Akrechefsky Saml L
ABernstein Martin
5604 ARode John J ©
5604 ARode John J ©
5614 ABershein Martin
5603 AJackson Chas A ©
5604 ARode John J ©
5614 AFisher Allan M
5615 ACook Walter W
5614 AFisher Allan M
5615 ACook Walter W
5623 AMCNell Jas J ©
5624 AKeiffer John P
5623 AMCNell Jas J ©
5624 AKeiffer John P
5623 AMCNell Jas J ©
5624 AKeiffer John P
5623 ABornstein Theo
5631 AWooldridge Hampton R
5632 Vacant
5633 AVOoln John T
5634 AVOoln Hon P
5623 ABornstein Theo
5631 AWooldridge Hampton R
5633 AVOOln Carl G ©
5634 AVO Connell John T ©

5638AMoseley W J ©
5642AMatthews John E
5644 McConnell Ray M
5646 Donegan Ida Mrs
Lindley Mary nurse
APoehler J Bernard ©
Fitty-seventh intersects
5701AHagan Leonard M ©
5704 Vacant
5707ACookus Jas W ©
5708 Vacant
5711AHenry Chas D ©
5712AMajor Glenn B ©
5725AMajor Glenn B ©
5731AJackson Chas W
5735ARidout Robt G ©
5731AJackson Chas W
5735ARidout Robt G ©
5737AWakeland Basil ©
6738AMcCullough Wm L
5739AMacMillan Archibald G ©
5742ATaylor Jas T
Fifty-eighth intersects
6614APecha Otto B ©
6616 Vacant
6617AWhisner Donald A
6620 Hosterman Margt A Mrs ©
6621AKenworthy John C
6624 Post Saml D ©
6625ASchlatter Earl G
6628AMiller Lawrence F
6629ACoates Estal H ©
6632 Vacant
6637 Blattman Louise H Mrs ©
7814ARoles Alvie
7118 Vacant
7119AGoles Alvie
7118 Vacant

7215AWright John W
7219AGeiger John C
7221ABelt Jas R
Seventy-third intersects
7300AKammerer Geo L @
7301AHobbie Walter M @
7305AHunt Errett T @
7306ATurpin Harold T @
7310AGregory Wm E
7316AGregrs Wm R @
7320ALoren Albert W @
7322AKempe Ellis M @
7325ASpillman John P @
7336AAhlvin Robt E @
7344AMeyn Wm F @
Seventy-fourth intersects
7401ADedrick Lyndon K @
7403AKrueger Ferdinand @
7409AScott Eben L @
7416AEmshoff Harry J @
7415AAnderson Homer K
7416AEmshoff Harry J @
7415AGrie Robt B @
7421AJolley Nettie Mrs @
7425ACockrill J Walter
Hillard M Frie @
7426AHolloway Leland E
7429AMeyers Roger P
74334Koons Eliz G Mrs @
7436 Vacant
7441AShively Roy O @
7436 Vacant
7441AShively Roy O @
7444A Vacant
7441AShively Roy O @
7444A Vacant
7441AShively Roy O @
7445ACockrill Intersects
7636ARyan John P @
7636ARyan John P

LYNN AV — From 2811 Vine southeast to Woodland av Vine intersects

2901 Vacant 2903 Vacant 2905 Vacant 2907 Vacant 2908 Vacant 2910 Moialis Frank E 2912 Shultz Robt J

2914 Campion Danl A Highland av intersects Wood and av intersects

Highland av intersects Wood and av intersects Wood and av intersects Wood and av intersects av wood and av intersects Nood av intersects Noo

MACON (N K C)--From 1200 Tenth av north to Twenty-fifth av, ninth east of Swift

av and 14th av∆No Kansas City Union Depot ∆CB&QRR pass sta ∆QO&KC Ry pass sta 1501∆Am Brake Shoe & Foundry Co

MADISON AV — From 901 W Thirteenth south to W Forty-seventh and from Seventy-second south to Eighty-third

second south to Eighty1303 Basso Anthony J
1305 Vacant
1306 Vacant
1306 Vacant
1306 Vacant
1309 Wertz Harry A
1312 Kelly Margt Mrs @
1314 Sullivan Ernest
1315-17 Madison Apts
Apartments:
1 Vacant
2 Garrison Herbert F
3 McElroy Arth A
4 Wright Ethel F Mrs
5 Hughes Wm F
6 Peck Jas T
7 Patterson Dewey J
8 Fleming Harry J
9 Elliott John G
10 Taylor Frank
11 Showalter Arnold
12 Shelton Thos W
bsmt Jackson Neil E
Street continued
1316 Stark Harry A
1320 Tustison Orville A
Fourteenth inter

Fourteenth intersects

Fourteenth intersect

1400 Devaney Edw G
Cook Eber L

1402 Kritser Earl D
ACoffey Beryl

1403 Zimmerman Carrie Mrs

1404a Potter Fred J

1404b Cazzel John W ©

1405 Eberhardt Earl

1406 Farquhar Benj F

1407AMurphy John E

1408 Gaggens John M

1410 Gillespie Margt Mrs

1411 Lambdin Milton L

1412 Flanagan Kate ©

1413 Pease LeRoy

1414 Burke Margt ©
Mills Verne A

1416 Vacant

1419 Katalin Martin J © 1416 Vacant
1418 Vacant
1418 Vacant
1419 Katalin Martin J ®
1420 Gross Ida Mrs
1422a Satterfield Kemmell
1422b Levens Harold J
bsmt Roberts Marion F
1423 Williams Cath A Mrs ®
1424 Piccione Nellie Mrs ®
1426 Tidona John ®
1427 Morrin John C
1428 Tidona Manuel ®
1429 Walkinshaw Edgar A
Pomahac Jos
1430 Roe Jos
1431 Burke Jos
1431 Burke Jos
1432 Dozier L Edw
1433 Courtney Walter A
1435 Hixson Vestie C
1437 DeWolf Clarence E
1438 Campbell Floyd W
1439 Vacant
1441 Lowe Wm O
1442 APeters Henry ® gro
1443 Vacant
1441 Vacant

1445 1/4 Graham Fred M
Franzeskos Gus

1447 Vacant

1601 Freytag John W
1602 Meeny Wayne D
1606 Mall Louise Mrs ©
1609 ATillisch Mary Mrs
1611 Rose John S ©
1612 Wire David P
1613 Folian Mary Mrs
1611 Vacant
1616 Currier Asa W ©
1617 Katalin Nick
1619 Kovich Michl ©
1629 Spencer Walter R
1622 Thomas Geo F ©
1623 Ergovich Philip ©
1624 Heotis John G
1625 Warmholz Amelia Mrs ©
1626 Smart Frank W
1628 Ayers Milton L
1629 ATressler Rhoda Mrs
1630 Ellerd Mable Mrs
1633 APrewitt Lee ©
1636 ABest Geo P ©
1637 Hale Verne
1639 Cady Ellmer N
1640 Snodgrass Wm H
1641 Jackson Frank ©
1644 Kuheim Harry
1648 Dodson Stella Mrs
1653 Hicks Lem
1654 Haupton Jack J
1654 Walsh Thos P
1647 Kuheim Harry
1648 Dodson Stella Mrs
1653 Hicks Lem
1654 Haupton John R
1655 Hicks Lem
1654 Baugher Everett E ©
1655 Woods Olive Mrs
1656 Nelson John
1658 Luper Joe ©
1659 Boat John F ©
1660 Brown John W
1661 Wells Wm T ©
1662 LaRose Mae M Mrs
1665 Wiser Wm W ©
1663 Bouthler Mabel Mrs ©
1713 Carlock Ray ©
1715 Scott Harvey O
Stiles Chas
1717 Bowen Ella Mrs ©
1718 Watson Willie M Mrs
1721 Vacant
1723 Awner Lower Serventer Serv

Twentieth intersects

2017 AMoore C M & Co taxidermists
2019 Alberty Thos
Jones Saml Jones Sami Simms Homer S Dobbins Helen Mrs Taylor Alf Walker Raymond 2024 Ramsey John L 2026 Brancato Matteo ice and 2026 Brancato Matteo coal 2030 Rosene Aug @ 2032 Hill Ray R 2034 Bell John S 2036 Fiocati Theo 2040 Cox Thos H 2042 Rhodes Jas H 2044 Hendrickson Geo 2046 Green Ernest S

Twenty-first intersects

Twenty-first intersect 2104 Vacant 2107 Flynn Jennie Mrs 2108 Mendoza Rafael 2110 Zuniga Manuel 2115 Garcia Nativity Mrs 2117 Haslett Mary E Mrs © 2118 Young Wm R © 2119 Meeks Wm L 2120 Nagonka Alex 2121 Membrillo Jacob 2122 Ruano Trinidad 2123 Hernandez Jos M © 2125 Rodriguez Albert 2127 Vacant 2127 Vacant 2128 American Baptist Church

Women's, Misses', Girls'

and Infants' Wearing Apparel



CONTAINS A Synopsis OF THE Banking Laws OF EACH STATE Revised to Date Also An Up-to-Date Map of each state as well as the **PRINCIPAL** RESERVE CITIES

### BANKERS **PROTECTIVE PATROL**

FOR SALE BY R. L. POLK & CO. DETROIT

Every Type of Watchman

408-410 EXCHANGE BLDG. 1207 Grand Ave.

TEL. HARRISON 1175

## HARZFEL

2136 2137 2139

2143

Gonzales Jesse

Petticoat Lane-Main at 11th Street Thru to Walnut

MADISON AV—Contd

1601 Sheldon Fred

1602 Keeney Edw

1604 Woodlee-Richd

1606 Mall Louise Mrs ©

1608 Matteson Wm M

1609 Tillisch Mary Mrs

1611 Rose John S ©

1612 Blakeley Edw

1613 Pollan Mary Mrs ©

1614 Stewart Laura Mrs

1615 Jones Thos

1616 Currier Asa W ©

1617 Katelin Nick O

1618 Kovich Michl ©

1620 Sullivan Helen

1622 Holdiman L L ©

1623 Ergovich Phillip ©

1624 Rouse John H

1625 Warmholz Amelia Mrs ©

1626 Vacant

1628 Nelson Merle

1629 Tressler Rhoda Mrs ©

1630 Ellerd Ralph

1633 Prewitt Lee ©

1637 Johnson Sherman

1639 Webb John

1640 Thomas Geo

1641 Jackson Frank

1644 Whittier C P

1645 Hampton Jack ©

1647 Peterson Earl F

1648 Knelsley Kenneth

1650 Gamble Frank

1651 Journey Wallace

1653 Hicks Lem

1653 Hicks Lem

1655 Durbin Gertrude Mrs

1656 Rice Jas A

1657 Durbin Gertrude Mrs

1658 Boat John F

1660 Barnes Garnett M

1661 Wells Wm T

1662 LaRose Egner L

1665 Wiser Wm W @

1668 Wallace Julia Mrs

1670 Vacant

1672 G & G Paste Co

1673 Culp Benj F

1677 Reichmeier Jos hdw

Seventeenth intersects

1712 Carlock John @

1715 Stiles Chas

1717 Bowen Thos @

1718 Watson Willie Mrs

1721 Garlock John @

1718 Watson Willie Mrs

1722 Glivard Andrew

1725 Bonner Jos

1727 Reichmeier Jos hdw

Seventeenth intersects

1713 Carlock John @

1715 Stiles Chas

1717 Huston Virginia Mrs

1723 Glivard Andrew

1725 Bonner Jos

1726 Wach Allen

1727 Flivard Willie D Mrs

1738 Watson Willie Mrs

1739 Washington Geo

1740 Fields Robt

1741 Patterson Luella Mrs

1733 Webber Andrew

1735 Gantt Benj

1736 Vacant

1737 Elley Willie D Mrs

1738 Vacant

1749 Fields Robt

1741 Patterson Luella Mrs

1739 Washington Geo

1740 Fields Robt

1741 Patterson Luella Mrs

1739 Washington Geo

1740 Fields Robt

1741 Patterson Luella Mrs

1738 Washington Geo

1740 Fields Robt

1741 Patterson Luella Mrs

1738 Washington Geo

1740 Fields Robt

1741 Patterson Luella Mrs

1739 Washington Geo

1740 Fields Robt

1741 Patterson Luella Mrs

1742 Wallace Elza

1744 Carlock Jas H @

1745 Huston Virginia Mrs

1748 Maddox Jas © 2108 Derringer Danl 2110 Near Geo C @ 2112 Burk Jos 2115 Garcia Nativity Twentieth intersects
2001 Johnson John
2003 Vacant
2007 Ross Julia Mrs
2017 Research Products Corp
mfg chemists
2019 Moore Thos
2024 Fiocati Theo
2026 Brancatle Mattel
2030 Rosene Nels A ®
2032 Koup Albert D
2034 Bell John S
2036 Herring B Frank
2040 Williamson Elmer
2042 Eske Wm
2044 Kalinka Roger
2046 Dishong Ralph M
Twenty-first intersects
2104 Morin John
2107 Vacant

vacant Beebe Marvin Jones Oren shoe shiner 2348 Jones Oren shoe shiner
Twenty-fourth intersects
Southwest blvd intersects
Twenty-fifth intersects
2504 Driffith Lodi
2511 Vacant
2515 Norton & Stewart Constr
Coyds
2519-29 Vacant
2533 Vacant
2534 Skelly Oil Co city office
Skelgas Co
2537 Electra Mfg Co auto supplies
2540 Sacred Heart Catholic
Church
Hogan John J Rev
Twenty-sixth intersects 

2645 K C Power & Light Cosub sta
2648 Vacant
Twenty-seventh intersects
2708 Flavin Timothy J ©
2710 Shine Michl J ©
27110 Shine Michl J ©
27112 Williams Frank
2714 Kidd Albert
2716 Triani Dominick
2718 Kelly Bridget Mrs ©
2724 Rebel Matthew
2726 Barrett Michl V ©
2729 Boyer Carrie Mrs
2730 Cobb John
2732 O'Brien Edw ©
2733 Unser Ernest
2735 Santry John J
2736 Gumminger Max M ©
2737 Slattery Thos ©
2738 Slaughter Benj V
2739 McFadden Cornelius ©
2740 Gormly Wm F
2741 Grindinger A J ©
2743 Raab Mathias
2745 Laughlin Jas F phys
Twenty-eighth intersects
2806 Cifford Danl J ©
2805 Leach Chas
2806 Cifford Danl J ©
2807 Vega Victor F @
2808 Roberts Leonard
2809 Cable Rutherford B
2810 Vacant
2811 Vacant
2812 Bolton Robt B
Hinkle Sami B
2813 Vacant
2814 Singleton Ernest
2816 Connelly Jas
Bourke Matthew J
bsmt Williams Jas
2817 Boylson Minnie Mrs
2819 Mecklenburg Otto L
2821 Lienhard Mary Mrs ©
2822 Morris Arth J
2823 Morrow Albert
2827 McCaffrey J B ©
2828 Birr Henry L
2831 Steiner John
2833 Murray Patk
2834 Trader Annie Mrs ©
2845 Stagg Earl R
2837 Brizendine Theresa H
2837 Brizendine Theresa H
2843 McMahon Thos G ©
2844 Campbell John J ©
2845 Starp Narie Mrs
2847 Brown Marie Mrs
Twenty-ninth intersects
2810 Vacant
2817 Brown Marie Mrs
Twenty-ninth intersects Near Geo C ® Burk Jos Garcia Nativity Mrs Vacant Toothman Orville Haslett R M ® Young Wm R Vacant Negohnkouck Alex Guerra Bincente Cerros Cecelia Mrs Hernandez Jos M Romirez Manuel Lopez Manuel Mexican Baptist Church Martinez Dolphus Morgan W P ® Hicks Roscoe C Stout Anna Mrs Saunders Delbert Pollitt Bertha Mrs Cain Mathew ® Yanger Fredk ® Saunders Delbert großarding John Boehm Edw Gonzales Jesse Twenty-third intersec Boehm Edw
Gonzales Jesse
Twenty-third intersects
Castro Mary Mrs
Madrueno Manuel
Rodriguez Jose
Rendon Henry
Mendez Jos
Guadalupe School
Our Lady of Guadalupe
Church
Guy Clinton D ®
McMahon Edw J ®
Garcia Jos
Twyman N B
Hernandez Anistasio
Johann John B ®
Hernandez Maria Mrs
Diaz Juan
Arzola Arcadio
Feeney Frank M
Racer Grace Mrs
Ramirez Paul
vacant
Reche Marvin 2910 Vacant 2912 Edwards Fred A 2915 Sands Burell 2918 Swearingen Cath E Mrs 2915 Sands Burell
2918 Swearingen Cath E Mrs

©
2920 McCain Rebecca Mrs
2922 Anderson John ©
2924 Vacant
2926 Owens Chas
2928 Hunt Sarah Mrs
2929 Lewis Alex
2930 Le May Joeanna Mrs
2934 Merrity Frank ©
2936 Maddox Elvira Mrs
2937 Jones Jerry
2938 Hill Mathew ©
2942 Dodson Robt
Thirtieth intersects
3002 Sayers Elisha
3004 Vacant
3006 Leathers Walter R ©
3010 Adee Earl
3600 Goar J Elmer ©
3601 Doran Neal S ©
3610 Heltemes Walter M ©
3645 Ransdell Russell R ©
4255 Mayroll 128 F 3649 Eames Prescott W
Valentine rd intersects
3658 Maxwell Jas E ©
3659 Foster Forest F ©
3660 Rowe Nelson P
Manchester Geo W
3661 Allan John C ©
3663 Loschke Jos ©
3664 Vacant
3668 Buchholz Wm H ©
3669 Turner Frank W ©
3672 Muchlebach Margt M Mrs
3675 Esler Henry A ©

3675 Esler Henry A ©
3681 Wiley Wm A
Thirty-seventh intersects

#### Southwest's The Palace Clothing Co. 40 Years of

Greatest Clothiers

Arthur A.Guettel. Pres Twelfth and Grand Avenue Satisfactory Service

#### THE HOME OF HART SCHAFFNER & MARX CLOTHES

| 1400   |  |  |   |
|--|--|--|---|
|  | Davanov Edw  | 1650 Barnes Garnett M  |   |
| 1401   | Devaney Edw<br>Murphy John E<br>Giddens Floyd  | 1651 Vacant  |   |
| 1402   | Giddens Floyd  | 1653 Presby Anna Mrs   |   |
| 1104   | Williams John  | 1654 Wire David P  |   |
| 1403   | Culp Benj F  | 1655 Vacant  |   |
|  | A Dixon Silas  | 1656 Shepard Chas W  |   |
|  | B Vacant   | 1658 Vacant  |   |
| 1405   | Lane Richd E   | 1659 Boat J F  |   |
| 1406   | Davoren Margt  | 1660 Durbin Jos A  |   |
| 1407   | Bright Geo C   | 1661 Wells Wm T  |   |
| 1408   | Fatino Michl   | 1662 La Rose Egner L   |   |
| 1410   | Gillespie J J  | 1664 Vacant  |   |
| 1411   | Vacant   | rear Vacant  |   |
| 1412   | Flanagan Kate  | 1665 Weiseh Wm W   |   |
|  | Spencer Ella Mrs   | 1668 Pentecostal Mission   |   |
| 1413   | Burka Eliz Mre   | 1670 Vacant  |   |
| 1414   | Norris Albert A<br>Clark Vernon  | 1673 Carlson Oscar L past  | e |
| 1415   | Clark Vernon   | 1673 1/2 Mozingo John  |   |
| 1416   | Royster C E  | Eisemann John G  |   |
| 1417   | Royster, C E<br>Pike Wm B  | 1677 Sherry Wm G furn  |   |
|  | 20 McKibben Robt   | 16771/2 Reisman Benny  |   |
| 1419   | Katalin Martin   | Nestlerhode Wm   |   |
| 1420   | Katalin Martin<br>Crugar Edgar H<br>Snyder Wesley  | Nestlerhode Wm<br>Seventeenth Intersect  | Ŕ |
| 1422   | Snyder Wesley  | 1713 Carlock R W   |   |
|  | Snyder Wesley Roberts John F Leiser W M  | 1713 Carlock R W<br>1715 Bibbs Willie Mrs  |   |
| 1423   | Leiser W M   | 1717 Bowen Thos  |   |
| 1424   | Lawson Wm S  | 1718 Mitchell Clarence   |   |
|  | Haskell Prue   | rear Brookins John   |   |
| 1426   | Tidona John  | 1720 Ellison Geo   |   |
| 1427   | Vacant   | 1721 Clemons Henry   |   |
| 1428   | Tidona Manuel  | 1722 Vacant  |   |
| 1429   | Musick Hiram G   | 1723 King Edw  |   |
|  | Lauher Roy   | 1724 Vacant  |   |
| 1430   |  | 1724 1/2 Vacant  |   |
| 1431   | O'Malley John  | 1725 Scroggins John  |   |
| 1432   | Foreman Marion   | rear Gibson Rosa Mr  | 3 |
| 1433   | Foreman Marion<br>McCreight J B  | 1726 Rather H Edw<br>1728 Vacant   |   |
| 1435   | Ray Chauncey W   | 1728 Vacant<br>1731 Vacant   |   |
| 1437   | Kelley H L<br>Courtney Walter A  | 1731 Vacant  |   |
| 1438   | Courtney Walter A  | 1732 Morgan Tilda Mrs  |   |
| 1439   | Westlund John  | rear Vacant  |   |
| 1440   | Vacant   | 1733 Webber Andrew   |   |
| 1441   | Tye John   | 1735 Gant Benj   |   |
| 1442   | Peters Henry grocer  | 1736 Scott Wm A<br>rear Vacant   |   |
| 1443   | Vacant   | 1737 Jones Ray   |   |
| 14433  | Warren Walter<br>Sangas Peter  | Ely Wm   |   |
| 1445   | Sangas Peter   | 1738 Sanders Edw   |   |
| 14453  | Vacant<br>Vacant   | 1739 Washington Geo  |   |
| 1447   | Vacant   | 1740 Vacant  |   |
| 14417  | Coker Lida Mrs   | 1741 Patterson Jas   |   |
|  | Sixteenth Intersects   | 1742 Carlock Jas H   |   |
| 1601   | Hampton Jack J   | 1743 Washington Mamon  |   |
| $\frac{1602}{1604}$  | Keeny Edw  | 1747 Gray Wm   |   |
| 1606   | Haskell Frank  | 1748 Maddox Jas S  |   |
|  | Mall Louise Mrs  | rear Rawis Geo   |   |
| T 0 0 0  | Carlling at No. 111  |  |   |
|  | Sullivan Nellie  | rear Rawls Geo 1750 Hoyl Henry   | _ |
| 1608   | Sullivan Nellie<br>Lee Frank O   | Eighteenth Intersect   | s |
| 1608<br>1609   | Sullivan Nellie<br>Lee Frank O<br>Tillisch Mary Mrs  | 1804 Dodson D W  | s |
| $1608 \\ 1609 \\ 1611$   | Sullivan Nellie<br>Lee Frank O<br>Tillisch Mary Mrs<br>Rose J S  | Eighteenth Intersect <br>  1804   Dodson D W<br>  1806   Ely W A   | s |
| 1608<br>1609<br>1611<br>1612   | Sullivan Nellie<br>Lee Frank O<br>Tillisch Mary Mrs<br>Rose J S<br>Patrick Izola Mrs   | Eighteenth Intersect<br>  1804 Dodson D W<br>  1806 Ely W A<br>  1811 Thomas Harry   | s |
| 1608<br>1609<br>1611<br>1612<br>1613   | Sullivan Nellie<br>Lee Frank O<br>Tillisch Mary Mrs<br>Rose J S<br>Patrick Izola Mrs<br>Polian Matt  | 1804 Dodson D W<br>1806 Ely W A<br>1811 Thomas Harry<br>1824 Johns Cummings  | s |
| 1608<br>1609<br>1611<br>1612<br>1613<br>1614   | Sullivan Nellie Lee Frank O Tillisch Mary Mrs Rose J S Patrick Izola Mrs Polian Matt Vacant  | High Eighteenth Intersects 1804 Dodson D W 1806 Ely W A 1811 Thomas Harry 1824 Johns Cummings 1826 Davis Jas   | s |
| 1608<br>1609<br>1611<br>1612<br>1613<br>1614<br>1615   | Sullivan Nellie<br>Lee Frank O<br>Tillisch Mary Mrs<br>Rose J S<br>Patrick Izola Mrs<br>Polian Matt<br>Vacant  | High teenth Intersects  1804 Dodson D W  1806 Elv W A  1811 Thomas Harry 1824 Johns Cummings 1826 Davis Jas  Brown Julius  | s |
| 1608<br>1609<br>1611<br>1612<br>1613<br>1614   | Sullivan Nellie Lee Frank O Tillisch Mary Mrs Rose J S Patrick Izola Mrs Polian Matt Vacant Vacant Currier Asa W   | High teenth Intersects  1804 Dodson D W  1806 Elv W A  1811 Thomas Harry 1824 Johns Cummings 1826 Davis Jas  Brown Julius  | s |
| 1608<br>1609<br>1611<br>1612<br>1613<br>1614<br>1615<br>1616   | Sullivan Nellie Lee Frank O Tillisch Mary Mrs Rose J S Patrick Izola Mrs Polian Matt Vacant Currier Asa W Quesenbury Wm H  | Eighteenth Intersect<br>  1804   Dodson D W<br>  1806   Ely W A<br>  1811   Thomas Harry<br>  1824   Johns Cummings<br>  1826   Davis Jas<br>  Brown Julius<br>  1828   Burnes Wm<br>  1829   Switzer School   | s |
| 1608<br>1609<br>1611<br>1612<br>1613<br>1614<br>1615<br>1616   | Sullivan Nellie Lee Frank O Tillisch Mary Mrs Rose J S Patrick Izola Mrs Polian Matt Vacant Vacant Currier Asa W Quesenbury Wm H Katlin Nich   | High Eighteenth Intersects  1804 Dodson D W  1806 Ely W A  1811 Thomas Harry 1824 Johns Cummings 1826 Davis Jas  Brown Julius 1828 Burnes Wm 1829 Switzer School 1830 Vacant   | s |
| 1608<br>1609<br>1611<br>1612<br>1613<br>1614<br>1615<br>1616   | Sullivan Nellie Lee Frank O Tillisch Mary Mrs Rose J S Patrick Izola Mrs Polian Matt Vacant Vacant Currier Asa W Quesenbury Wm H Katlin Nich   | Eighteenth Intersect<br>  1804   Dodson D W<br>  1806   Ely W A<br>  1811   Thomas Harry<br>  1824   Johns Cummings<br>  1826   Davis Jas<br>  Brown Julius<br>  1828   Burnes Wm<br>  1829   Switzer School<br>  1830   Vacant<br>  1837   K C Assn for Blind   | s |
| 1608<br>1609<br>1611<br>1612<br>1613<br>1614<br>1615<br>1616   | Sullivan Nellie Lee Frank O Tillisch Mary Mrs Rose J S Patrick Izola Mrs Polian Matt Vacant Vacant Currier Asa W Quesenbury Wm H Katlin Nich Kovich Michl Rowden Dora  | High tenth Intersect  1804 Dodson D W  1806 Ely W A  1811 Thomas Harry 1824 Johns Cummings 1826 Davis Jas  Brown Julius 1828 Burnes Wm 1829 Switzer School 1830 Vacant 1837 K C Assn for Blind brooms  | s |
| 1608<br>1609<br>1611<br>1612<br>1613<br>1614<br>1615<br>1616   | Sullivan Nellie Lee Frank O Tillisch Mary Mrs Rose J S Patrick Izola Mrs Polian Matt Vacant Vacant Currier Asa W Quesenbury Wm H Katlin Nich Kovich Michl Rowden Dora  | High tenth Intersect  1804 Dodson D W  1806 Ely W A  1811 Thomas Harry 1824 Johns Cummings 1826 Davis Jas  Brown Julius 1828 Burnes Wm 1829 Switzer School 1830 Vacant 1837 K C Assn for Blind brooms  | s |
| 1608<br>1609<br>1611<br>1612<br>1613<br>1614<br>1615<br>1616<br>1617<br>1619<br>1620<br>1622   | Sullivan Nellie Lee Frank O Tillisch Mary Mrs Rose J S Patrick Izola Mrs Polian Matt Vacant Vacant Currier Asa W Quesenbury Wm H Katlin Nich Kovich Michl Rowden Dora Holdiman L L Bond Ralph  | High tenth Intersect  1804 Dodson D W  1806 Ely W A  1811 Thomas Harry  1824 Johns Cummings  1826 Davis Jas  Brown Julius  1828 Burnes Wm  1829 Switzer School  1830 Vacant  1837 K C Assn for Blind brooms  1840 Morris R G Barlow Bryan W  | s |
| 1608<br>1609<br>1611<br>1612<br>1613<br>1614<br>1615<br>1616<br>1617<br>1619<br>1620<br>1622<br>1623   | Sullivan Nellie Lee Frank O Tillisch Mary Mrs Rose J S Patrick Izola Mrs Polian Matt Vacant Vacant Currier Asa W Quesenbury Wm H Katlin Nich Kovich Michl Rowden Dora Holdiman L L Bond Ralph Ergovich Philip  | Eighteenth Intersect   1804   Dodson D W   1806   Ely W A   1811   Thomas Harry   1824   Johns Cummings   1826   Davis Jas   Brown Julius   1828   Burnes Wm   1829   Switzer School   1830   Vacant   1837   K C Assn for Blind   brooms   1840   Morris R G   Barlow Bryan W   Timmers Geo   1842   Bonar C V   Code   1842   Bonar C V   Code   Code |   |
| 1608<br>1609<br>1611<br>1612<br>1613<br>1614<br>1615<br>1616<br>1617<br>1619<br>1620<br>1622   | Sullivan Nellie Lee Frank O Tillisch Mary Mrs Rose J S Patrick Izola Mrs Polian Matt Vacant Vacant Currier Asa W Quesenbury Wm H Katlin Nich Kovich Michl Rowden Dora Holdiman L L Bond Ralph Ergovich Philip Weikal Grover C  | Eighteenth Intersect   1804   Dodson D W   1806   Ely W A   1811   Thomas Harry   1824   Johns Cummings   1826   Davis Jas   Brown Julius   1828   Burnes Wm   1829   Switzer School   1830   Vacant   1837   K C Assn for Blind   brooms   1840   Morris R G   Barlow Bryan W   Timmers Geo   1842   Bonar C V   Code   1842   Bonar C V   Code   Code |   |
| 1608<br>1609<br>1611<br>1612<br>1613<br>1614<br>1615<br>1616<br>1617<br>1619<br>1620<br>1622   | Sullivan Nellie Lee Frank O Tillisch Mary Mrs Rose J S Patrick Izola Mrs Polian Matt Vacant Vacant Currier Asa W Quesenbury Wm H Katlin Nich Kovich Michl Rowden Dora Holdiman L L Bond Ralph Ergovich Philip Weikal Grover C Reno Glenn   | Eighteenth Intersect   1804   Dodson D W   1806   Ely W A   1811   Thomas Harry   1824   Johns Cummings   1826   Davis Jas   Brown Julius   1828   Burnes Wm   1829   Switzer School   1830   Vacant   1837   K C Assn for Blind   brooms   1840   Morris R G   Barlow Bryan W   Timmers Geo   1842   Bonar C V   Twentieth Intersects   Vacant   Vacan |   |
| 1608<br>1609<br>1611<br>1612<br>1613<br>1614<br>1615<br>1616<br>1617<br>1619<br>1620<br>1622<br>1623<br>1624   | Sullivan Nellie Lee Frank O Tillisch Mary Mrs Rose J S Patrick Izola Mrs Polian Matt Vacant Vacant Currier Asa W Quesenbury Wm H Katlin Nich Kovich Michl Rowden Dora Holdiman L L Bond Ralph Ergovich Philip Weikal Grover C Reno Glenn   | Highteenth Intersects  1804 Dodson D W  1806 Ely W A  1811 Thomas Harry  1824 Johns Cummings  1826 Davis Jas  Brown Julius  1829 Switzer School  1830 Vacant  1840 Morris R G  Barlow Bryan W  Timmers Geo  1842 Bonar C V  Twentieth Intersects  2001 Vacant  2003 Vacant   |   |
| 1608<br>1609<br>1611<br>1612<br>1613<br>1614<br>1615<br>1616<br>1617<br>1619<br>1620<br>1622   | Sullivan Nellie Lee Frank O Tillisch Mary Mrs Rose J S Patrick Izola Mrs Polian Matt Vacant Vacant Currier Asa W Quesenbury Wm H Katlin Nich Kovich Michl Rowden Dora Holdiman L L Bond Ralph Ergovich Philip Weikal Grover C Reno Glenn   | Highteenth Intersects  1804 Dodson D W  1806 Ely W A  1811 Thomas Harry  1824 Johns Cummings  1826 Davis Jas  Brown Julius  1829 Switzer School  1830 Vacant  1840 Morris R G  Barlow Bryan W  Timmers Geo  1842 Bonar C V  Twentieth Intersects  2001 Vacant  2003 Vacant   |   |
| 1608<br>1609<br>1611<br>1612<br>1613<br>1614<br>1615<br>1616<br>1617<br>1619<br>1622<br>1623<br>1624   | Sullivan Nellie Lee Frank O Tillisch Mary Mrs Rose J S Patrick Izola Mrs Polian Matt Vacant Vacant Currier Asa W Quesenbury Wm H Katlin Nich Kovich Michl Rowden Dora Holdiman L L Bond Ralph Ergovich Philip Weikal Grover C Reno Glenn Warmholz Annella Mrs Holloway Louis L Menasco Emmett  | Eighteenth Intersect   |   |
| 1608<br>1609<br>1611<br>1612<br>1613<br>1614<br>1615<br>1616<br>1617<br>1619<br>1622<br>1623<br>1624<br>1625<br>1626<br>1628   | Sullivan Nellie Lee Frank O Tillisch Mary Mrs Rose J S Patrick Izola Mrs Polian Matt Vacant Vacant Currier Asa W Quesenbury Wm H Katlin Nich Kovich Michl Rowden Dora Holdiman L L Bond Ralph Ergovich Philip Weikal Grover C Reno Glenn Warmholz Annella Mrs Holloway Louis L Menasco Emmett Vacant   | Eighteenth Intersect   |   |
| 1608<br>1609<br>1611<br>1612<br>1613<br>1614<br>1615<br>1616<br>1617<br>1620<br>1622<br>1623<br>1624<br>1625<br>1626<br>1628<br>1628   | Sullivan Nellie Lee Frank O Tillisch Mary Mrs Rose J S Patrick Izola Mrs Polian Matt Vacant Vacant Currier Asa W Quesenbury Wm H Katlin Nich Kovich Michl Rowden Dora Holdiman L L Bond Ralph Ergovich Philip Weikal Grover C Reno Glenn Warmholz Annella Mrs Holloway Louis L Menasco Emmett Vacant Tressler H W  | Eighteenth Intersect   |   |
| 1608<br>1609<br>1611<br>1612<br>1613<br>1614<br>1615<br>1616<br>1617<br>1620<br>1622<br>1623<br>1624<br>1625<br>1626<br>1628<br>1629<br>1630   | Sullivan Nellie Lee Frank O Tillisch Mary Mrs Rose J S Patrick Izola Mrs Polian Matt Vacant Vacant Currier Asa W Quesenbury Wm H Katlin Nich Rowden Dora Holdiman L L Bond Ralph Ergovich Philip Weikal Grover C Reno Glenn Warmholz Annella Mrs Holloway Louis L Menasco Emmett Vacant Tressler H W Ellerd Ralph D  | Highteenth Intersects 1804 Dodson D W 1806 Ely W A 1811 Thomas Harry 1824 Johns Cummings 1826 Davis Jas Brown Julius 1828 Burnes Wm 1829 Switzer School 1830 Vacant 1837 K C Assn for Blind brooms 1840 Morris R G Barlow Bryan W Timmers Geo 1842 Bonar C V 2001 Vacant 2003 Vacant 2003 Vacant 2003 Vacant 2005 Vacant 2005 Vacant   | 9 |
| 1608<br>1609<br>1611<br>1612<br>1613<br>1614<br>1616<br>1616<br>1617<br>1620<br>1622<br>1623<br>1624<br>1625<br>1626<br>1628<br>1628<br>1628<br>1630<br>1633                         | Sullivan Nellie Lee Frank O Tillisch Mary Mrs Rose J S Patrick Izola Mrs Polian Matt Vacant Vacant Vacant Currier Asa W Quesenbury Wm H Katlin Nich Kovich Michl Rowden Dora Holdiman L L Bond Ralph Ergovich Philip Weikal Grover C Reno Glenn Warmholz Annella Mrs Holloway Louis L Menasco Emmett Vacant Tressler H W Ellerd Ralph D Pruitt Lon   | Eighteenth Intersect   | 9 |
| 1608<br>1609<br>1611<br>1612<br>1613<br>1614<br>1615<br>1616<br>1617<br>1620<br>1622<br>1623<br>1624<br>1625<br>1626<br>1628<br>1629<br>1630   | Sullivan Nellie Lee Frank O Tillisch Mary Mrs Rose J S Patrick Izola Mrs Polian Matt Vacant Vacant Currier Asa W Quesenbury Wm H Katlin Nich Kovich Michl Rowden Dora Holdiman L L Bond Ralph Ergovich Philip Weikal Grover C Reno Glenn Warmholz Annella Mrs Holloway Louis L Menasco Emmett Vacant Tressler H W Ellerd Ralph D Pruitt Lon Henry W L  | 1804 Dodson D W 1806 Ely W A 1811 Thomas Harry 1824 Johns Cummings 1826 Davis Jas Brown Julius 1828 Burnes Wm 1829 Switzer School 1830 Vacant 1837 K C Assn for Blind brooms 1840 Morris R G Barlow Bryan W Timmers Geo 1842 Bonar C V Twentieth Intersects 2001 Vacant 2003 ½ Ross Mattie L Mrs 2005 ½ Pettis Wm 2007 Vacant 2017 Best Way Transfer Co 2018 Vacant 2017 Best Way Transfer Co 2018 Vacant 2017 Best Way Transfer Co  | 9 |
| 1608<br>1609<br>1611<br>1612<br>1613<br>1614<br>1615<br>1616<br>1617<br>1619<br>1622<br>1622<br>1623<br>1624<br>1625<br>1626<br>1628<br>1630<br>1633<br>1636                         | Sullivan Nellie Lee Frank O Tillisch Mary Mrs Rose J S Patrick Izola Mrs Polian Matt Vacant Vacant Vacant Vacint V | 1804 Dodson D W 1806 Ely W A 1811 Thomas Harry 1824 Johns Cummings 1826 Davis Jas Brown Julius 1828 Burnes Wm 1829 Switzer School 1830 Vacant 1837 K C Assn for Blind brooms 1840 Morris R G Barlow Bryan W Timmers Geo 1842 Bonar C V Twentieth Intersects 2001 Vacant 2003 Vacant 2003 Vacant 2003 Vacant 2004 Vacant 2005 West Vorecce barber 2005 2 Pettis Wm 2007 Vacant 2017 Best Way Transfer Co 2018 Vacant rear Jones Harry E   | 9 |
| 1608<br>1609<br>1611<br>1612<br>1613<br>1614<br>1615<br>1616<br>1617<br>1619<br>1622<br>1623<br>1624<br>1625<br>1626<br>1628<br>1630<br>1633<br>1636                                 | Sullivan Nellie Lee Frank O Tillisch Mary Mrs Rose J S Patrick Izola Mrs Polian Matt Vacant Vacant Currier Asa W Quesenbury Wm H Katlin Nich Kovich Michl Rowden Dora Holdiman L L Bond Ralph Ergovich Philip Weikal Grover C Reno Glenn Warmholz Annella Mrs Holloway Louis L Menasco Emmett Vacant Tressler H W Ellerd Ralph D Pruitt Lon Henry W L Best G P Hicks Lemuel  | 1804 Dodson D W 1806 Ely W A 1811 Thomas Harry 1824 Johns Cummings 1826 Davis Jas Brown Julius 1829 Switzer School 1830 Vacant 1837 K C Assn for Blind brooms 1840 Morris R G Barlow Bryan W Timmers Geo 1842 Bonar C V Twentieth Intersects 2001 Vacant 2003 Vacant rear Vacant 2003 Ross Mattie L Mrs 2005 West Voreece barber 2005 Yettis Wm 2017 Best Way Transfer Co 2018 Vacant 2017 Best Way Transfer Co 2018 Vacant 2017 Thomas Robt   | 9 |
| 1608<br>1609<br>1611<br>1612<br>1613<br>1614<br>1615<br>1616<br>1617<br>1619<br>1622<br>1623<br>1624<br>1625<br>1626<br>1628<br>1630<br>1633<br>1637<br>1639                         | Sullivan Nellie Lee Frank O Tillisch Mary Mrs Rose J S Patrick Izola Mrs Polian Matt Vacant Vacant Vacant Vacint V | 1804 Dodson D W 1806 Ely W A 1811 Thomas Harry 1824 Johns Cummings 1826 Davis Jas 1828 Burnes Wm 1829 Switzer School 1830 Vacant 1837 K C Assn for Blind brooms 1840 Morris R G Barlow Bryan W Timmers Geo 1842 Bonar C V Twentieth Intersects 2001 Vacant 2003 ½ Ross Mattie L Mrs 2005 ½ Pettis Wm 2007 Vacant 2017 Best Way Transfer Co 2018 Vacant 2017 Best Way Transfer Co 2019 Thomas Robt 2020 Steele Frank J  | 9 |
| 1608<br>1609<br>1611<br>1612<br>1613<br>1614<br>1615<br>1616<br>1617<br>1619<br>1622<br>1623<br>1624<br>1625<br>1626<br>1628<br>1630<br>1633<br>1636                                 | Sullivan Nellie Lee Frank O Tillisch Mary Mrs Rose J S Patrick Izola Mrs Polian Matt Vacant Vacant Currier Asa W Quesenbury Wm H Katlin Nich Kovich Michl Rowden Dora Holdiman L L Bond Ralph Ergovich Philip Weikal Grover C Reno Glenn Warmholz Annella Mrs Holloway Louis L Menasco Emmett Vacant Tressler H W Ellerd Ralph D Pruitt Lon Henry W L Best G P Hicks Lemuel Deuchler J M King Ruth Mrs   | 1804 Dodson D W 1806 Ely W A 1811 Thomas Harry 1824 Johns Cummings 1826 Davis Jas 1828 Brown Julius 1828 Switzer School 1830 Vacant 1837 K C Assn for Blind brooms 1840 Morris R G Barlow Bryan W Timmers Geo 1842 Bonar C V Twentieth Intersects 1842 Ross Mattie L Mrs 2003 Vacant 2003 Vacant 2003 Ross Mattie L Mrs 2005 West Voreece barber 2005 Pettis Wm 2007 Vacant 2001 Seat Way Transfer Co 2018 Vacant rear Jones Harry E 2019 Thomas Robt 2020 Steele Frank J 2022 Guerra Vsauro   | 9 |
| 1608<br>1609<br>1612<br>1612<br>1613<br>1614<br>1615<br>1616<br>1617<br>1620<br>1622<br>1624<br>1625<br>1624<br>1625<br>1626<br>1633<br>1633<br>1636<br>1637<br>1639<br>1640         | Sullivan Nellie Lee Frank O Tillisch Mary Mrs Rose J S Patrick Izola Mrs Polian Matt Vacant Vacant Currier Asa W Quesenbury Wm H Katlin Nich Kovich Michl Rowden Dora Holdiman L L Bond Ralph Ergovich Philip Welkal Grover C Reno Glenn Warmholz Annella Mrs Holloway Louis L Menasco Emmett Vacant Tressler H W Ellerd Ralph D Pruitt Lon Henry W L Best G P Hicks Lemuel Deuchler J M King Ruth Mrs Thomas Geo F  | Highteenth Intersects 1804 Dodson D W 1806 Ely W A 1811 Thomas Harry 1824 Johns Cummings 1826 Davis Jas Brown Julius 1828 Burnes Wm 1829 Switzer School 1830 Vacant 1837 K C Assn for Blind brooms 1840 Morris R G Barlow Bryan W Timmers Geo 1842 Bonar C V 2001 Vacant 2003 Vacant 2003 Vacant 2003 Vacant 2004 Vacant 2017 Best Way Transfer Co 2018 Vacant 2017 Best Way Transfer Co 2018 Vacant 2019 Thomas Robt 2020 Steele Frank J 2022 Guerra Ysauro 2024 Graham Polly Mrs   | 9 |
| 1608<br>1609<br>1611<br>1612<br>1613<br>1614<br>1615<br>1616<br>1617<br>1619<br>1622<br>1623<br>1624<br>1625<br>1626<br>1628<br>1630<br>1633<br>1637<br>1639                         | Sullivan Nellie Lee Frank O Tillisch Mary Mrs Rose J S Patrick Izola Mrs Polian Matt Vacant Vacant Currier Asa W Quesenbury Wm H Katlin Nich Kovich Michl Rowden Dora Holdiman L L Bond Ralph Ergovich Philip Weikal Grover C Reno Glenn Warmholz Annella Mrs Holloway Louis L Menasco Emmett Vacant Tressler H W Ellerd Ralph D Pruitt Lon Henry W L Best G P Hicks Lemuel Deuchler J M King Ruth Mrs Thomas Geo F Drown Nellie M Mrs   | 1804 Dodson D W 1806 Ely W A 1811 Thomas Harry 1824 Johns Cummings 1826 Davis Jas Brown Julius 1829 Switzer School 1830 Vacant 1837 K C Assn for Blind brooms 1840 Morris R G Barlow Bryan W Timmers Geo 1842 Bonar C V 2001 Vacant 2003 Vacant rear Vacant 2003 Vacant 2003 Vacant 2004 Ross Mattie L Mrs 2005 West Voreece barber 2005 Vestis Wm 2007 Vacant 2017 Best Way Transfer Co 2018 Vacant rear Jones Harry E Thomas Robt 2020 Steele Frank J 2022 Guerra Ysauro 2024 Graham Polly Mrs 2026 Brancato Mattee  | 9 |
| 1608<br>1609<br>1611<br>1612<br>1613<br>1613<br>1616<br>1616<br>1617<br>1629<br>1622<br>1623<br>1624<br>1625<br>1626<br>1629<br>1630<br>1630<br>1630<br>1637<br>1636<br>1637<br>1637 | Sullivan Nellie Lee Frank O Tillisch Mary Mrs Rose J S Patrick Izola Mrs Polian Matt Vacant Vacant Currier Asa W Quesenbury Wm H Katlin Nich Rowden Dora Holdiman L L Bond Ralph Ergovich Philip Weikal Grover C Reno Glenn Warmholz Annella Mrs Holloway Louis L Menasco Emmett Vacant Tressler H W Ellerd Ralph D Pruitt Lon Henry W L Best G P Hicks Lemuel Deuchler J M King Ruth Mrs Thomas Geo F Drown Nellie M Mrs Jackson Frank  | 1804 Dodson D W 1806 Ely W A 1811 Thomas Harry 1824 Johns Cummings 1826 Davis Jas Brown Julius 1829 Switzer School 1830 Vacant 1837 K C Assn for Blind brooms 1840 Morris R G Barlow Bryan W Timmers Geo 1842 Bonar C V 2001 Vacant 2003 Vacant rear Vacant 2003 Vacant 2003 Vacant 2004 Ross Mattie L Mrs 2005 West Voreece barber 2005 Vestis Wm 2007 Vacant 2017 Best Way Transfer Co 2018 Vacant rear Jones Harry E Thomas Robt 2020 Steele Frank J 2022 Guerra Ysauro 2024 Graham Polly Mrs 2026 Brancato Mattee  | 9 |
| 1608<br>1609<br>1611<br>1612<br>1613<br>1614<br>1615<br>1616<br>1619<br>1629<br>1623<br>1624<br>1625<br>1626<br>1628<br>1628<br>1630<br>1630<br>1631<br>1630<br>1631<br>1630<br>1640 | Sullivan Nellie Lee Frank O Tillisch Mary Mrs Rose J S Patrick Izola Mrs Polian Matt Vacant Vacant Vacant Vacant Vacint V | 1804 Dodson D W 1806 Ely W A 1811 Thomas Harry 1824 Johns Cummings 1826 Davis Jas Brown Julius 1828 Burnes Wm 1829 Switzer School 1830 Vacant 1837 K C Assn for Blind brooms 1840 Morris R G Barlow Bryan W Timmers Geo 1842 Bonar C V Twentieth Intersects 2001 Vacant 2003 ½ Ross Mattie L Mrs 2005 West Voreece barber 2005½ Pettis Wm 2007 Vacant 2017 Best Way Transfer Co 2018 Vacant rear Jones Harry E 2019 Thomas Robt 12020 Steele Frank J 2022 Guerra Ysauro 2024 Graham Polly Mrs 2026 Brancato Matteo 2028 Miller Jeff A 2030 Rosene N A  | 9 |
| 1608<br>1609<br>1611<br>1612<br>1613<br>1614<br>1615<br>1616<br>1617<br>1629<br>1623<br>1624<br>1625<br>1626<br>1628<br>1629<br>1630<br>1630<br>1637<br>1630<br>1637<br>1639         | Sullivan Nellie Lee Frank O Tillisch Mary Mrs Rose J S Patrick Izola Mrs Polian Matt Vacant Vacant Currier Asa W Quesenbury Wm H Katlin Nich Kovich Michl Rowden Dora Holdiman L L Bond Ralph Ergovich Philip Weikal Grover C Reno Glenn Warmholz Annella Mrs Holloway Louis L Menasco Emmett Vacant Tressler H W Ellerd Ralph D Pruitt Lon Henry W L Best G P Hicks Lemuel Deuchler J M King Ruth Mrs Thomas Geo F Drown Nellie M Mrs Jackson Frank Whittier C P Ashford Danl M   | 1804 Dodson D W 1806 Ely W A 1811 Thomas Harry 1824 Johns Cummings 1826 Davis Jas Brown Julius 1828 Burnes Wm 1829 Switzer School 1830 Vacant 1837 K C Assn for Blind brooms 1840 Morris R G Barlow Bryan W Timmers Geo 1842 Bonar C V Twentieth Intersects 2001 Vacant 2003 ½ Ross Mattie L Mrs 2005 ½ Pettis Wm 2007 Vacant 2017 Best Way Transfer Co 2018 Vacant 1017 Best Way Transfer Co 2018 Vacant 10207 Steele Frank J 2020 Steele Frank J 2020 Guerra Ysauro 2021 Graham Polly Mrs 2022 Guerra Ysauro 2022 Graham Polly Mrs 2023 Rossen N A 2030 Rosene N A 2031 Anderson Benj W  | 9 |
| 1608<br>1609<br>1611<br>1612<br>1613<br>1614<br>1615<br>1616<br>1619<br>1629<br>1623<br>1624<br>1625<br>1626<br>1628<br>1628<br>1630<br>1630<br>1631<br>1630<br>1631<br>1630<br>1640 | Sullivan Nellie Lee Frank O Tillisch Mary Mrs Rose J S Patrick Izola Mrs Polian Matt Vacant Vacant Vacant Vacant Vacint V | 1804 Dodson D W 1806 Ely W A 1811 Thomas Harry 1824 Johns Cummings 1826 Davis Jas Brown Julius 1828 Burnes Wm 1829 Switzer School 1830 Vacant 1837 K C Assn for Blind brooms 1840 Morris R G Barlow Bryan W Timmers Geo 1842 Bonar C V Twentieth Intersects 2001 Vacant 2003 ½ Ross Mattie L Mrs 2005 West Voreece barber 2005½ Pettis Wm 2007 Vacant 2017 Best Way Transfer Co 2018 Vacant rear Jones Harry E 2019 Thomas Robt 12020 Steele Frank J 2022 Guerra Ysauro 2024 Graham Polly Mrs 2026 Brancato Matteo 2028 Miller Jeff A 2030 Rosene N A  | 9 |

|     | 2040 Drew W C                                 |  |
|-----|---|--|
|     | 2040 Diew W C                                 |  |
|     | 2042 Hasenritter Grace Mrs                    |  |
|     | 2044 Owens H A                                |  |
|     | 2046 Juvelakie Gust                           |  |
|     | Twenty-first Intersects                       |  |
|     | 2104 Deskins Robt                             |  |
|     |   |  |
|     | 2107 Higgins F H                              |  |
|     | 2108 Derringer Danl                           |  |
|     | 2109 Toothman Chas S                          |  |
|     | 2110 Near G C                                 |  |
|     | 2111 Villegas Nero                            |  |
|     | 2112 Vacant                                   |  |
|     |   |  |
|     |   |  |
|     | 2114 Vacant                                   |  |
|     | 2115 Garcia Benj                              |  |
|     | 2116 Vacant                                   |  |
| te  | 2117 Haslett R M                              |  |
|     | 2118 Benton J E                               |  |
|     | 2119 Kelley T P                               |  |
|     | 2120 Geiger Max                               |  |
|     | 2121 Sanchez Carmen                           |  |
|     | 2121 Banchez Carmen<br>2122 Boehm Edw         |  |
| ts  | 2122 Boenin Edw                               |  |
|     | 2123 Lemken Henry                             |  |
|     | De Rivas Y Jaen phys                          |  |
|     | 2123½ Baltazer Jesus M                        |  |
|     | 2125 Gallagos John<br>2127 Aguinaco Francisco |  |
|     | 2127 Aguinaco Francisco                       |  |
|     | 2128 Mexican Baptist Ch                       |  |
|     | Morno Dolores                                 |  |
|     | 2129 Matney Benj F                            |  |
|     |   |  |
|     |   |  |
|     |   |  |
|     | 2132 Vacant                                   |  |
|     | 2133 Evans C A                                |  |
|     | 2134 Sanders Delbert                          |  |
| rs. | 2135 Dykes Harvey                             |  |
|     | 2136 Cain M J                                 |  |
|     | 2137 Yeager Fredk                             |  |
|     | 2139 Meranda John                             |  |
|     |   |  |
|     |   |  |
|     | 2142 Taylor Augusta L Mrs                     |  |
|     | gre   |  |
|     | Dwyer Bridget Mrs                             |  |
|     | 2143 Wilson Thos                              |  |
|     | Twenty-third Intersects                       |  |
|     | 2305 Castro John                              |  |
|     |   |  |

Twenty-third Inters
Castro John
Asebeto Eleutrio
Flint Wm D
Glies Gillies
Paradez Raymond
Guadalupe School
Guy C D
McMahan Edw J
Silva Colleleno
Houston Geo
Gonzales Jesus
Pequeno Jose
Johann J B
Vc Conrddo
Vacant
Cordova Roy
Miller Frank H  $\begin{array}{c} 2305 \\ 2307 \\ 2309 \end{array}$ 2309 2311 2313 2314 2315 2316 2317 2318 2319  $\begin{smallmatrix}2320\\2321\end{smallmatrix}$ 2322 2322 2323 2324 2326 2327 Miller Frank H Racer Robt E Ashpaugh Bert horse shoer Sotelo Frank Hines Columbus M 40 Sotelo Frank

2 Hines Columbus M

carp
Chagollan Robt
Ormelos Menio

44 Vacant

45 Swink & Loughrey
restr

48 Johnson Robt shoe
shine
Twenty-fourth Intersects

50 Southwest Blvd Intersects

48 Eaker F W

19 Iten Biscuit Co

30 Hogan John J

Monsignor

31 Roderiz Mendoza

48 Skelly Oil Co

40 Sacred Heart Catholic
Church
Twenty-sixth Intersects 2346 2348

2504

2530 2533  $\frac{2534}{2537}$ 

2540

Twenty-sixth Intersects
McDonough Thos 2600 McDonough Thos 2601-07 Kansas City Elevator Mfg Co

Provident Mutual Life Insurance Company of Philadelphia Founded 1865



# **TELEPHONE HARRISON 1141** YPES-NICKELTYPES-WAX Engraving Plant in Kansas City, Mo. 928-32 CENTRAL STREET

#### McGEE-CONT'D

| 6015         | John G Lynn          |
|--------------|----------------------|
|              |                      |
| <b>601</b> 6 |                      |
| 6017         | Elmer E Wild         |
| 6020         | Wm K Trimble phys    |
| 6021         | Edw J Dougherty      |
| 6026         | Joseph W Howard phys |
| 6027         | L E Irwin            |
| 6032         | Thos A J Mastin      |
| 6036         | James F Cleary       |
| 6037         | Alfred Holtman       |
| 6101         | Harold B Hedrick     |
|              | Edw J Dougherty      |
| 6127         |                      |
| 6135         | John W Place         |
| 6139         | Chas A Peake jr      |
| 6210         | A F Dittmar          |
|              | R O Taylor           |
| 6222         | C J Sturgeon         |
| and 8        | 5th John Kornfeld    |

#### McGEE TRAFFICWAY

Continuation of McGee from Twenty-second s to Thirty-first

2200 Vincent Manfre confy
2200 Meiton Battery Service
2204 Benzo-Gas Motor & Fuel Co
filling Station
2209 Frank J Beurskens
2209 Tos Kean
2210 Clinton Tire Co
2213 Maggie Easter
2214 Hoole Tire & Repair Co
2219 Chas L Peters
2222-24 Kelly-Springfield Tire Co

\* TWENTY-THIRD
316-20 K C Jordan Co autos

\* TWENTY-FOURTH \* TWENTY-THIRD
316-20 K C Jordan Co autos

\* TWENTY-FOURTH
sw cor 24th Standard Cil Co filling
station
2406 General Tire & Rubber Co
2425 File Motor Co
2425 Serlis Motor Co
2425 Timken Roller Bearing Service
& Sales Co

\* TWENTY-FIFTH
2500 Reid-Stith Motor Co autos
2534 Lee Rubber & Tire Sales Co
2534 Republic Rubber Co whol tires

\* TWENTY-SIXTH
2610 Ever Ready Tire Service Co
2612 Lawrence Straus Motor Co
2619-21 Arthur Jacoby Furniture Exposition Co
2623-17 Haley Sign Co
2623 Klim Auto Brakes Specialties
2623-17 Haley Sign Co
2624 Twenty-Sixten
2706-08 Indiana Truck Co
2716-08 Records Motor Co
2710 J J Lawson & Co auto nainters
2716-22 Keyless Auto Lok Co
2716-22 Southwest Pump & Machy
Co
2716-22 Watson Stabilator Co of K C 2716-22 Keyless Auto Lok Co
2716-22 Southwest Pump & Machy
Co
2716-22 Watson Stabilator Co of K C
2720 Cyban Smith repr shop
2724 O S Klindworth flowers
2728 Monark Filling Station
2740-52 Corrigan Tire Co
2759 D'amond Refining Co filling station
2760-52 Corrigan Tire Co
2759 D'amond Refining Co filling station
2760 National Refining Co filling station
2760 National Refining Co filling station
2761 McDannold Tire Shop
2811 McDannold Tire Shop
2813 John Taylor Battery Supply Co
2815 James Battery Co
2815 James Battery Co
2816 Interstate Refineries Inc filling station
2824 Monark Filling Sta No 5
\* TWENTY-NINTH
COT 29th & White Eagle Oil Co filling station
cor 29th Sinclair Refining Co filling
29th Greenlease Motor Car Co
2921 Jack Evans garage
2933 J W Morgan restr
2935 Kinsov Tire & Repair Co
\* THIRTIETH
2900 Delev Tire Co
2902 Quardian Garbage Incenerators
2904 Andrew V King
2908 Lippman Motor Toggery
2908 S J Lippman
2911 All Car Service & Repair Co
2911 All Car Service & Repair Co
2911 All Car Service & Repair Co
2911 All Car Service 3011 Hern Battery & Electric Service
3011 All Car Service & Repair Co
7012 Carrie E Willis
3012 Claude Jeter
3012-14 Elizabeth Ants
3012 Joseph B Boden

Katherine A Sykes Curtis S Mayhan Fritz Binder Claude Harrington John M Pruett Chas H Wright Porter E Flewellen Sami H Gourley C W Walkem Elmer A Johnson 3015 3018 C W Walkem
3023 Elmer A Johnson
3024 Victor C Cockran
3024-26 Day & Night Garage
3026 A C Brake & Seng Co
3027 E & F Cleaning & Dyeing Co
3028 Lynn E Bowman plumber
3030 Wills W Howe Co oil burners
3030 Example McKeighan water heat-3030 Edw E McKeignan water nearers
3030A L E Almon
3030 Monarch Metal Weatherstrip Co
3032 Sarah Bauerle
3032 Richd Ingram
3032 John D Hestand
3034 Lloyd B Bliss contr
3035 K C Power & Lgt Co sub station K C Power & Lgt Co sub station
Melvern E Neisler
Douglas W Clark vulcanizer
E A Reddick barber
Benj M Robb restr
Geo Drois tailor
Robt S Lee
Nathan Klausner
Philip Magazine clurs
Floyd Cunningham 3041 3042 MADISON AVENUE From 901 W Thirteenth s to Forty-eighth THIRTEENTH  $\frac{1305}{1305}$ 

THIRTEENTH
Wm Benard
Harry Brown
Ulysses G Griffin
Emma Fitzsimmons
Stephen D Foote
Gordon C Peake
Margaret Kelly
Wm H Bishop
Chas Betts
Delbert Ewing
Jessie Wright
Lucius M Hickman
Chas R Brown
Chas L Dabney
Georgin A Wills
W F Grigsby
Edw Pennington
John Webb
Richard Davis
FOURTEENTH  $1315 \\ 1315$ FOURTEENTH John Shipley Chrissie Nelson Chrissie Nelson
F W Davis
Lew Witt
Ruth Murphy
Mary Kopp
Margaret Davern
Loran E Holland
Chas O Garner
John Daniel
Archio Cuthyte Chas O Garner

John Daniel

Archie Guthrie

John J Gillespie

Fred Young

Kate Flanagan

Elizabeth Burke

Nola Chambers

Harvey Ream

Asthon Moon

Rex Taylor

Wm Duyer

Wm M Leiser

John E Smith

John B Herry

What Ward

Herry

Conser C Peters

John E Smith

John B Geore

Hory Cetas Green

Fred Moss clin

Geo Caldwell

Kovich & Stopo grocers

J J F Shepand

SIXTEENTH

Lydia Biven  $1423 \\ 1424$  $\frac{1440}{1441}$ 1445 | 1445% 1447 1 1447 ½

2 J F Sueparu
SIXTEENTH
Lydia Bilye:
Christon' er C Sing
Chas Davis
Melvin A Haskell
John Sullivan  $\frac{1601}{1602}$ 1606 Fletcher Jacobs James Craig 

Abraham Blankenbaker Mary Tillisch Ira Henderson Roxie Lanham Harry Antrovus A J Mock Matt Palian Robt Holland E T Watson Carl Kastner Geo F Thomas Louis Stopa Michl Kovich Wm Blaschun Goo's Indias Stopa Michl Kovich Wm Biaschun Levi L Holdiman Philip Ergovic Louis Dens Everett Bevelle Wm Warmholz Eugenia Sames Wm Hatcher Julia A Hutton Jacob Todd Harry W Pressler Fannie Goetze James H Higgins Geo P Best Lem Hicks Wm Shawgo John M Deuchler James Andersox Rolt L Meeks Nellie M Drown Frank Jackson Chas Whittier Arnold W Wyss Artie Tipton Harry Kuheim J R Carll Wm E Hoover Homer W Weston Anna Presman Cias Sokol contr Chas Stephens Wm Ditsch Katheryn Evans Frank Zollinger 1619  $1620 \\ 1622$  $\frac{1628}{1628}$  $\frac{1636}{1637}$ 1639  $1645 \\ 1627 \\ 1650$  $1653 \\ 1653$ Anna Fig.
Clas Sokol con...
Chas Stephens
Wm Ditsch
Katheryn Evans
Frank Zollinger
John F Boat
Jella Hottman
Wm H Violett
Wm E Spears
Swedish M E Church
Clarks Chapel M E Church
Fear Rev O A Johnson
Weisser Wm W
Saml Rostov grocer
Clarence E Gleason paste
Clarence E Gleason paste
Could be McAllister furniture
Sevente E Gleason
John Frice
Sevente E Gleason
Toolog E McAllister furniture
Sevente Dairy Products Co
Tia Homer Carlock
Tia Jennison
Thos Bowens
Tibs Geo Bailey
Tibs Lee Watson
Toolog Bucket
Tible Loyd Bible
Tible John M Price
Ruth P Holman music
Harrison Johnson
Toolog Bucket
Tibs James Johnson
Toolog Burns
Tibs Geo Gslin
Frank Talley
John Holden
Tibs Jo  $\frac{1654}{1654}$ Jo n Banks
Matilda Morgan
rear Jasper P Hope
Tramble Williams
Porter Norman
Wm McGee
Willie Ely
Andy Weber
Geo Washington
James Carlock
James Carlock
James Patterson
Wm Gray
Callie Beatty
Janes Maddox
Geo Robinson 1750 Geo Robinson

\* EIGHTEENTH
and 18th Switzer School
1804 Harley L Dodson
1804 David W Dodson
1806 Tyson E Riley
1824 Harry Thomas
1824 Lizzle Felsburg
1826 Ma'el Robertson
1826 Larry Good
1828 Walter Smith
1828 Albert Clayton
1830 Alvy Cecil
1830 Robt Laughlin
1837 Alden N Rive lamp mfr
1840 James F Chinn
1840 John R Clevenger 1806 1824 1824 1826 1826

| Miller      | 94 • 816 -444 • 3927                           | 7     |
|-------------|--|-------|
| usseldorp   | . 98 816 -444 - 3927                           | 7     |
| Taylor      | NP<br>. 97 ◆ 816 -363 - 2463                   | ,     |
| laker       | . 56 • 816 -444 - 8792                         | ,     |
|             | NP<br>. 78 • 816 -444 - 8535                   |       |
| iaax<br>NTS | .78 • 816 -444 - 8535                          | ,     |
|             | . 98 • 816 -523 ◊8591                          | .     |
| ER INTS     | . 50 - 610 - 525 70551                         | '   I |
| ITS         |  |       |
| D INTS      |  | i     |
| d           | .86 816 -363 - 5584                            |       |
|             | .83 • 816 -363 -5584<br>.91 • 816 -523 -0461   |       |
| ogci        | 97 • 816 -822 - 1409                           |       |
| Aia         | .97 • 816 -822 - 1409<br>.97 • 816 -363 - 7848 |       |
|             | . NP<br>81 • 816 -333-0913                     |       |
| Mungali     | 81 • 816 -333 -0913<br>.79 • 816 -333 -5259    |       |
| yan         | . /3 0 010 -333 - 3239                         | Α     |
| es          | NP<br>. 70 • 816 -444-8987                     |       |
| Brincks     | . 96 • 816 -R22 - 9827                         | n     |
| Schreibe    | r 98 816 -444 - 0088                           | D     |
| wann        | . 92 • 816 -333 - 1952                         | U     |
| wann .      | .97 • 816 -333 - 1971                          | R     |
| Strauss     | .81 • 816 -444 -8598                           |       |
| ASSOC .     | .89 816-333-2909<br>.67 • 816-333-5699         | Ε     |
| 1           | 93 • 816 - 361 - 3548                          | S     |
| in . , .    | .88 • 816 -822 • 9089                          | 3     |
| Larson      | .69 • 816 -361 - 7106                          | S     |

|                | 2000 KANSAS CITY C   | OLE PAGE 925  |
|----------------|--|---|
| )1<br>200      | 1735 Fidel Gonzales 98 816 - 221 - 78  |   |
| _              | A Gutterrez . II 816-471-38  | 93   2932 NP  |
| 216<br>35      | Ciria Hernandez . 94 816 -471 - 25  Judy Hurtado . 86 816 -474 - 45  26 L F Jones . 87 816 - 842 - 14  D Macias . Lt 816 - 421 - 09  807 Robert P Mejjia . 97 816 - 842 - 06  603 Pauline Mischanko 83 816 - 842 - 06  Pedro Ontiveros . 98 816 - 842 - 00  406 Consuelo Ramirez . 91 816 - 474 - 15  65 Joe P Reyes . 88 816 - 471 - 44  Alicia Rocha . 96 816 - 842 - 89  202 Maria Rosano . 93 816 - 421 - 56  Maria C Vargas . 94 816 - 421 - 16  809 J M Walden . 88 816 - 421 - 16  801 D R White . 83 816 - 221 - 35  Eddie Williams . 95 816 - 421 - 56  ** Posada Del Sol . 83 816 - 421 - 62  ** Posada Del Sol . 83 816 - 421 - 49  1742 Ty45 . NP  1747 Adam Jones . 89 • 816 - 421 - 81  1748 Manuel R Quintero . 56 • 816 - 842 - 699  ** Blvd Cafe 816 - 842 - 699  ** Manuel R Quintero . 56 • 816 - 821 - 632  ** Manuel R Quintero . 56 • 816 - 821 - 632  ** Manuel R Quintero . 56 • 816 - 822 - 639  NP  1800 ** Cabot Wistad WiC . 97 816 - 471 - 72  1800 ** Cabot Wistad WiC . 97 816 - 471 - 72  1800 ** Cabot Wistad WiC . 97 816 - 471 - 72  1800 ** Cabot Wistad WiC . 97 816 - 471 - 72 | 17 2938 3020NP<br>36 3030 * Ks City Teleport .85 816 -753 -0020   |
| 309<br>338     | 307 Robert P Mejia 97 816 -842 - 06 603 Pauline Mischanko 83 816 -474 - 15   | 3660 3660 E 64111<br>32 3660 G Bell   |
| 74             | Pedro Ontiveros 98 816 –842 – 00 406 Consuelo Ramirez . 91 816 –474 – 36   | 75 FW Brisbin . 94 816 -531 - 0109<br>Pat Cockrell . 95 816 -753 - 8952   |
| 48             | 65 Joe P Reyes   | D Hapner 98 816 - 753 - 7654<br>lona Kopp   |
| 72<br>72<br>54 | 202 Maria Rosano . 93 816 -421 - 56<br>Maria C Vargas . 94 816 -421 - 78<br>609 J M Waklen . 88 816 -421 - 16  | 77  |
| _              | BX31 D R White 83 816 -221 - 35.<br>Eddie Williams 94 816 -221 - 54  | * The Summit 94 © 816 -931 - 1196 2 - SOUTHWEST TRFY INTS   |
| 03             | P Williams   | 9 - W 38TH ST INTS  |
| 5<br>4         | 1730 Joe Seigel  | 3 - W 43RD TER INTS 64111 - W 43RD ST INTS  |
| 56<br>49       | 1742 1745  | - W 44TH ST INTS<br>9 4400 Gary L McDonald . 98 816-531-7871  |
| 09             | * Blvd Cafe 816 -842 - 698<br>* Boulevard Cafe ⊙ 816 -842 - 698<br>1748 Manuel R Quintero 56 • 816 - 221 - 836   | 4 4404  |
| 2              | 1752   | 4 4408 Stacey L Clanney 98 816 931 - 5235<br>7 4412 Thomas W Gear - • 816 - 931 - 6377<br>4415 S Glover 98 816 - 960 - 7099<br>2 4418 Apartments  |
| 39             | 1810 * Cabot Wstsd Cinc 89 816-471-090   | 0 6 Deidre L Chase 95 816 - 561 - 9745  |
| 05             | ** Richard CBT Medic 72 © 816 – 471 – 093  1811 Robert Arceneaux 98 816 – 421 – 003  C Rodgers 95 816 – 471 – 183  B Smith 87 816 – 472 – 908  1815 L Castilleja 96 © 816 – 221 • 126  Emily S Bono 96 © 816 – 471 0409  A E Robertson 98 816 – 842 – 167  1819 William A Ramsey 92 816 – 842 – 265  1822 Alfredo Ramirez 96 © 816 – 472 – 043  1824 NP  | 0 5 Dawn M Fleming 97 816 -753 -7586<br>5 2 Randall Rempe 94 816 -931 -4972   |
| 6<br>6         | 1815 L Castilleja  | 6 - CORBIN TER INTS<br>0 - W 44TH TER INTS  |
| 6<br>6<br>7    | A E Robertson 98 816 -842 - 167<br>1819 William A Ramsey 92 816 -842 - 265   | 3 4422 Noah Fleischman LT 816-561-9691<br>4426 Mae Williams 71 • 816-531-3980<br>1 4428 James S Reyes 71 • 816-531-6395<br>6 4432 Vincent J OBrien 98 • 816-753-7938  |
| 6              | 1822 Alfredo Ramirez . 96 • 816 -472 - 043<br>1824 NP<br>1833 Peter Harakas  | 6 4432 Vincent J OBrien 98 • 816 -753 -7938 4436 NP   |
| 6              | 1824 NP 1833 Peter Harakas 87 • 816 -472 0849 Alfredo Parra 87 816 -472 -849 1835 L Lesniewski 96 • 816 -221 -778  | 4436 NP 1537-7366 4438 Mark Minor 98 • 816 - 931 - 8069 4440 Ricardo Barraza - 816 - 931 - 5008 Trenedad Barraza - 816 - 531 - 7966   |
| 6              | - W 20TH ST INTS   | 4442 Apartments   |
| 6              | 1913 1918 1926 NP<br>1936 Building<br>* Heart Amer Family 92 816 -871 - 790  | A1 Brian Main 95 816 - 753 - 1376<br>Karl Mendenhall . 97 816 - 561 - 4992<br>- W 45TH ST INTS  |
| 5              | * Ks City Mssr Pub 97 816-871-791  | 4502 NP   |
|                | <b>★ West High Building 92 © 816 – 871 – 790</b><br>2005 NP<br>2006 Jose Rodriguez . 97 816 – 471 – 699  | 4504 John R Williams 97 816 – 561 – 1052<br>4506 D Molder 11 816 – 960 – 1587<br>4509 John R Fackler – 816 – 561 – 1252   |
|                | 2007 Maria I Esparza . II 816-421-848<br>Juan L Martinez . II 816-421-218  | 4510 Apartments  1 Matthew Berridge .98 816 -561 - 5372 Adrian Roise  |
|                | 2009 Ed Muzquiz  | 4511 * K R B Graphics   |
|                | 2013 Bernardo Lopez  | 4514 A D Bagby 97 816 - 561 - 4567<br>4515 Jerry F Hart 96 • 816 - 753 - 2948   |
| ,              | 2017 2018 NP<br>2019 J Parra   | 4510 I R Jester   |
| 4              | WEST   West High Building 92   816 - 871 - 790   | Adrian Rolse II 816-561-2451  4511 * K R B Graphics 77 816-753-0529  * K R B Graphics 77 816-753-8135  4514 A D Bagby 97 816-561-4567  4515 Jerry F Hart 96-816-753-2948  4516 NP  4517 I R Jester 95-816-931-0787  J D Jester 95-816-931-0787  4518 NP  4520 Patrick Shibley II 816-756-2213  4521 H W Jester 65-816-931-9013  4523 Jennifer Woods II 816-531-8617  4524 4528 4529 NP  4530 Christon Holtzman 4531 Tony Giblin 98 816-756-3948  J M Harmon 96 816-753-7198  J M Harmon 96 816-753-7198   |
| 4              | F J Meixueiro . 79 816 –474 – 7273<br>2025 Gus V Sifuentes . 56 • 816 –471 – 2038  | 4521 H W Jester   |
| 6              | 2026 2029 2031 2032 NP<br>2034 Nick Garcia 95 816 - 221 - 3532<br>Targes M. Gaior  | 4530 Christon Holtzman II 816 – 960 – 3425<br>4531 Tony Giblin 98 816 – 756 – 3948  |
| 3              | P Ibarra   | J M Harmon 96 816 - 753 - 7198 4533 D A Tinsley 95 816 - 756 - 0127 4534 John E Kelly Sr 68 • 816 - 931 - 2448  |
| 8              | A Ibarra   | 4535 Tristan Tzara 79 816 -931 -4483  |
| 3   7   3      | W 21ST ST INTS W PENNWAY ST INTS   | 1 200 Steve ivi lunpana . 96 816-756-1623 1   |
| 2              |  |   |
| ,              | 2108 NP<br>2112 Frank C Garcia 88 816~842~5487<br>2116 2118 NP   | K L Brungardt - 816 - 551 - 1809 K L Brungardt - 816 - 756 - 5028 Tom Kramer 96 816 - 753 - 0829 Leif Kurth II 816 - 551 - 9195 H Mann 97 816 - 753 - 6077 Joseph C Moran - 816 - 756 - 5199 G Smythmier II 816 - 756 - 5199  |
|                | 2120 Roman G Merino 96 • 816 - 842 - 0051<br>2122 John Lopez 71 • 816 - 842 - 9487   | Leif Kurth  |
|                | 2124 Raymond Munoz 97 816 - 474 - 0855<br>2130 Sara C Santos II 816 - 842 - 5937   | G Smithmier   |
|                | 2132 Genovebo Lopez .86 • 816 -842 - 5197<br>2139 Dan Hale95 816 -221 - 9665<br>Peter I Jacobs .95 816 -221 - 9665   | - W 46TH ST INTS  |
|                | Jeff Jarrett   | W 47TH ST INTS 4603 Edward Lazarus93 816-561-3529 4605 Apartments   |
|                | Manuel Chavez   -   816 - 471 - 3627   | 1S Steven C Rogers 84 816 -531 - 2310<br>Andrea Rose 96 816 - 931 - 9057  |
|                | Carlos Rodriguez . 98 816 -842 - 4217<br>2305 Roberto Mattez . 97 816 -842 - 2394  | 4607 M E Miller   |
|                | Cecil Smith  | B Kellison  |
|                | 2309 D Rios  | 4607   ME Miller   93   816 - 931 - 9613     Jenny Scott   II   816 - 531 - 8925     4609   R Crosby   II   816 - 753 - 7967     4611   Phillip Johnson   816 - 753 - 7967     4611   Kelley J Lackey II   95   816 - 931 - 7310     4613   Jennifer Neal   II   816 - 931 - 2955     Ken Taulbee   94   816 - 561 - 6208     4617   ME Miller   94   816 - 861 - 808     4618   ME Miller   94   816 - 861 - 808     4619   ME Miller   94   816 - 861 - 808     4617   ME Miller   94   816 - 861 - 808     4617   ME Miller   95   816 - 861 - 808     4618   ME Miller   95   816 - 861 - 6208     4619   ME Miller   95   816 - 861 - 6208     4619   ME Miller   95   816 - 861 - 6208     4619   ME Miller   95   816 - 931 - 931     4619   ME Miller   95   816 - 931 - 931     4619   ME Miller   95   816 - 931 - 931     4619   ME Miller   95   816 - 931 - 931     4619   ME Miller   95   816 - 931 - 931     4619   ME Miller   95   816 - 931 - 931     4619   ME Miller   95   816 - 931 - 931     4619   ME Miller   95   816 - 931 - 931     4619   ME Miller   95   816 - 931 - 931     4619   ME Miller   95   816 - 931 - 931     4619   ME Miller   95   816     4619   ME Miller   95   816     4619   ME Miller   95   816     4619   ME Miller   95     4619   ME Miller   95   816     4619   ME Miller   95   816     4619   ME Miller   95     4619   ME Miller |
|                | * Wstsd Sstnbi Plan 98 816 -221 - 3650   | 1 4017 NP   |
|                | 2459 * Outdoor Systems . 82 816 - 421 - 5720<br>— TROOST AVE INTS<br>— W 26TH ST INTS  | 4726 Susan Burkhalter   |
|                | 2520 * Gants Enforcement 84 816 -221 -2232 * Gants Police Fan 84 @ 816 -221 2222   | Hilt  |
|                | * Law Enformat Eqp 84 © 816 -221 - 2232<br>* Leeco 92 © 816 -221 - 2232  | K Stevenson 816 -531 - 1348<br>4730 Jim Abrams . 89 816 -531 - 3490   |
|                | 2802 Joseph Gonzales 89 • 816 – 753 – 1025<br>2804 NP<br>2806 Ignacio Garcia 82 • 816 – 531 – 5114   | 4726   Susan Burkhaiter   H   816 - 753 - 8159     Brad Burr  |
|                | 2810 2814 NP<br>2818 Timothy Lona . — 816 –531 – 7253  | Reuben E Morrow II 816 - 960 - 0618  - W 48TH ST INTS   |
|                | Timothy Lona   | 4734 H Cooper   |
|                | 2824 2826 NP 2828 J A Ramirez  | Reuden E Morrow   |
|                | Carlos D Noriega . 98 816 - 753 - 6703<br>2840 A M Morales 95 • 816 - 931 - 7514<br>2842 Nancy A Carrillo 97 • 816 - 531 - 8542  |   |
|                | 2846   | 4938 K Blackmar   |
|                | 2850 NP  | - SUNSET DR INTS  |
| i              | 2910 Hugo Melgoza - 816 -531 -6335   | - W 49TH TER INTS   |

TCREST DR

7100 - 7199 CT 524.07
Pam Gillis 98 9
Bruce H Garrison 90 92 9
Jay Sjerven 92 9
Jason Beck 98 9
Charles Racki 91 9
Naimish Patel 92 9
Jeff Burgess 92 9
Jeffrey Cook 92 9
Jeffrey Cook 92 9
Jeffrey Cook 92 9
Jeffrey Special Patel 93 9
RESIDENCE

SUMMIT PL 66103

N w of 2500 Main 1000- 1099 CT 451 \$E..F25 1400- 1499 CT 423 \$E..D24

SE..D24

410 Gale K Wallace . .77 913 – 321 – 1539 4 RESIDENCE

Don Campbell
E Blacksher
D Menningen
1621 1623 1625
Ton Coyne
P Erikson
Alfredo Sierra
Ali Shirazi
David Polivka

R M Lambson 1637 B Gomez

Juan Morales John E Allen Jerry Pulido Jeffrey Ramos Dina Thomas

Travis Bechtel Michael Kauffman

115 J Dimsdle Chris Meixueiro Robin Meixueiro

1724 1726

Daniel Rojas
Glizabeth Riggs
James Sams
1730 1733
Pesada Del Sol
W Benton
Josephine Buitron
Margarita Carmona
Concepion Carrillo
T A Chrismer
A P Compos Sr
Vincent Cordero
Beatriz Cortes
Rosa A De La
Margaret Ellis
Felix Exposito
M Femandez

M Fernande

75 • 816 - 471 - 3027 NP .65 • 816 - 421 - 3996 .56 816 - 221 - 3380 .92 816 - 421 - 8056 .- 816 - 842 - 9878 ... 816 - 471 - 2591 ... 816 - 842 - 6034

- 816 -842 - 6034 92 816 -842 \$2504

.91 816-472-5847 .90 • 816-421-7509 .90 816-421-7509 .NP

SUMMIT LN

MANNIE ST INTS

SUMMIT ST

66281

64152

i611**1** .013

6216

ASS 5455

216

394

74 65 117

-|

Dean F Schlicht 91 913 -321 - 4200 42 RESIDENCE

.07 \$A...835 913 - 248 - 0809 913 - 268 - 3638 913 - 268 - 963 913 - 248 - 0174 913 - 631 - 2748 913 - 268 - 632 913 - 962 - 0572 913 - 962 - 0572 913 - 948 - 1454

64105

| _  | SUMMIT ST   |
|--|---|
| 5011 Mary A Sebree<br>5012 Marie B Smith       | 97 816 - 363 - 1483   |
| 5012 Marie B Smith                             | 92 • 816 - 531 - 3133<br>93 • 816 - 531 - 3133<br>93 • 816 - 531 - 3309<br>10 • 816 - 531 - 3309<br>10 • 816 - 931 - 7068<br>98 • 816 - 531 - 1551<br>96 • 816 - 531 - 1551 |
| * MIb Designs Inc                              | . 96 816 -531 - 3309  |
| * Smith Marie Brt                              | hit 93 ⊙ 816 -531 - 3133  |
| 5020 Elias E Zirul Do<br>5023 Fred S Truog     | .80 • 816 -931 -7068  |
|  |   |
| I 5030 S A Rudnick                             | / 6 8 (6 - 53) - 50 40  |
| 5035 P W Keitges                               | 94 • 816 -531 -5391<br>NP   |
| - W 51ST ST INTS                               |   |
| •  | • • • • 64113   |
| 5815 Michael Rosenblu                          | m 98 • 816 –333 – 8991<br>. H 913 –962 – 9880   |
| 5823 Michael S Minter - HUNTINGTON RD INT      | . □ 913-962-9880  |
| - W 60TH TER INTS                              | 3   |
| 6031 K E Parker                                | 90 • 816 -333 - 7221  |
| - W 61ST ST INTS<br>6106 Curtis F Woods        |   |
| 6106 Curtis E Woods<br>6112 Alvin D Wilken     | 86 • 816 -363 - 0352  |
| Blair Wilken                                   | 92 816 - 363 - 8481   |
| Whitney Wilken .                               | 86 • 816 -363 - 0352<br>78 • 816 -363 - 2562<br>92   816 -363 - 8481<br>92   816 -363 - 8481  |
| ■ W 62ND ST INTS<br>6201 Judith L Miller       | 04 - 010 444 - 0007   |
| R Van Dusseldorp                               | 94 • 816 -444 • 3927<br>. 98 816 -444 - 3927  |
| 6202   | NP  |
| 6212 Thomas Taylor<br>6215 Glen S Baker        | . 97 • 816 -363 - 2463<br>. 56 • 816 -444 - 8792  |
| 6229   | . NP  |
| 6233 John L Jaax                               | .78 • 816 -444 -8535  |
| - W 63RD ST INTS<br>6304 Steve Stark           | . 98 • 816 -523 ◊8591   |
| - GREENWAY TER INTS                            |   |
| - VALLEY RD INTS                               |   |
| - W MEYER BLVD INTS<br>6410 M J Boyd           | 00 010 202 5504   |
| S L Schermerhorn                               | .86 816 -363 - 5584<br>.83 • 816 -363 - 5584  |
| 6411 Richard Vogel 6417 A Bower                | .91 • 816 -523 - 0461   |
| 6417 A Bower 6418 J C Gale Aia                 | .97 • 816 -822 - 1409<br>.97 • 816 -363 - 7848  |
| 6422   | NP  |
| 6423 Richard J Mungall<br>6425 John J Ryan     | 81 • 816 -333 -0913<br>.79 • 816 -333 -5259   |
| 6430   | NP .  |
| 6434 Bob Hughes<br>6435 Michael Brincks        |   |
| 6435 Michael Brincks<br>6440 Thomas J Schreibe | .96 • 816 -822 - 9827   |
| 0441   | NP I  |
| 6444 Michael Swann                             | .92 • 816 -333 - 1952<br>.97 • 816 -333 - 1971  |
| Michael Swann<br>6445 Frank G Strauss          | . 97 • 816 -333-1971<br>. 81 • 816 -444-8598  |
| * Strauss&Assoc                                | . 89 816 – 333 – 2909   |
| 6502 Fred B Greusel<br>6503 Todd Voth          | h/ ♦ X16 = 333 - 5699   |
| 6509 T I Maupin                                |   |
| 6510 Donald N Larson                           | .69 • 816 - 361 - 7106  |
| 6515 David A Sosinski<br>6516 John McCann      | 93 • 816 - 363 - 2917   |
| 6522 Farl C Padgett                            | 76 • 816 - 363 - 4026   |
| 5523 Inomas M Deacy                            | 88  |
| 6527 Robert Coe 6528 Jim Stradinger            | .98 • 816 -333 -4523<br>. ☐ 816 -444 -4357  |
| 6533   | NP  |
| 6534 Julie Morris                              | . 97 • 816 -363 - 2621  |
| Mark Morris 6537                               | . 96 816 -822 - 9525<br>. NP  |
| 6540 Robert Redmond                            |   |
| 6541 Michael Parmely                           | ■ 816 -333 - 7744   |
| 6543 Mark J Bauman<br>6544 George Medina       | .94 • 816 -444 - 5641<br>.92 • 816 -523 - 5179  |
| 6546 Daniel S Rogge .                          | .71 • 816 -333 -2563  |
| - W 66TH TER INTS                              |   |
|  | CATTA   |

| •    |   | 641                        | 14  |
|------|---|----------------------------|-----|
|      | REGORY BLVD IN                                    | rs                         |     |
| 7105 | Barney C Mc Cov                                   | .98 • 816 - 363 - 1        | 488 |
| 7111 |   | . NP                       | 700 |
| 7115 | Bernard H Judd                                    | .75 • 816 -523 - 3         | 724 |
| 7117 | Allyson Burton                                    | .98 816-444-5              |     |
| 7121 | Anyson Durton .                                   |                            | 906 |
| 7127 | Charles Cold II                                   | . NP                       |     |
|      | Stanley Caldwell<br>Patrick Tangen                | . /2 ● 815 -444 - 4        | 798 |
| 7131 | Patrick_Langen .                                  | . 95 ● 816 ~523 – 2        | 715 |
| 7137 | Steve Schafer                                     | . 97 • 816 – 361 – 8       | 188 |
|      | Jill Smith  | 97 816 361 9               | 100 |
| 7139 | Jordan Page                                       | . II 816 - 333 - 0         | 759 |
| 7141 | Dana Odle   | 89 913-962-0               | 334 |
|      | Jordan Page<br>Dana Odle<br>Todd Odle             | 95 912 962 2               | 000 |
| 7145 | M R Erickson                                      | . 82 • 816 -363 - 0        | 003 |
|      | IST TER INTS                                      | . 02 - 010 -303 - U        | 0/4 |
|      |   |                            |     |
|      | 2ND ST INTS                                       |                            |     |
| 7200 | Ronald Janes                                      | . <b>二</b> 913-962-7       | 226 |
|      | Edward H Muglach                                  | 62 • 816 - 361 - 9         | 803 |
| 7201 | C Scholbe   | 92 • 816 -333 -6           | 964 |
| 7204 | 7209  | . NP                       |     |
| 7211 | 7209  | $98 \bullet 816 - 523 - 3$ | 174 |
| 7212 |   | . NP                       |     |
| 7215 | Dave Tinsley                                      | 94 . 816 333 7             | 701 |
| 7216 | Michael Lowe Atty                                 | 97 . 816 . 922 94          | 240 |
| 7217 | James R Tinsley                                   | 90 a 910 -022 - 00         | 140 |
| 7219 | Marchall C M.                                     | 03 4 010 -301 - 34         | 102 |
| 7220 | Marshall S Murray<br>Karol OBrien<br>Larry Smiley | 00 - 816 -333 - 32         | 242 |
| 7223 | Karur Oblien                                      | 97 - 816 -363 + 59         | 380 |
|      | Larry Smiley                                      | 98 • 816 -333 - 21         | 171 |
| 7224 | J A Powell  | 98 • 816 -361 - 98         | 380 |
| 7225 | 22  | . NP                       |     |
| 7228 | C Turner  | - 816 -523 - 03            | /22 |
| 7232 |   | . NP                       |     |
| 7235 | Michael Swords .                                  | H 816-363-87               | /በዓ |
|      | C A Wentling                                      | - 816-444-19               | 1ÃÔ |
| 7236 | - · · · · · · · · · · · · · · · · · · ·           | . NP                       | 70  |
| 7239 | J S Schanbacher                                   | 93 - 816 -822 05           | 12  |
| 7240 | Jas A Klebenstone                                 | 71 • 816 -322 -01          | 21  |
| 7243 | Charles B Huyett                                  | 90 - 916 361 90            | 31  |
| 7244 |   |                            | 70  |
| 7247 | Steven Shoemaker                                  |                            |     |
| 1241 | Preven Phoenigket                                 | 96 • 816 -523 - 14         | 92  |

| 1244   |                          | . N    | P                |   |
|--------|--------------------------|--------|------------------|---|
| 7247   | Steven Shoemaker         | 96 •   | 816 -523 - 1492  | , |
| - W :  | 73RD ST INTS             |        |                  |   |
| 7300   | Denise Davies .          | . 91 • | 816 -333 - 3870  | ı |
| 7301   |                          | п      |                  |   |
| 7305   |                          | 94 •   | 816-444-4728     |   |
| 7309   |                          |        | 816-333-7846     |   |
|        |                          |        | 816 -333 - 7846  |   |
| 7310   |                          |        | 816-444-1147     |   |
| 7315   |                          |        | 816-361-8911     |   |
| 7318   |                          |        | 816 -361 - 6873  |   |
| 7319   |                          |        | 816-444-7880     |   |
| 7325   |                          |        | 816-444-8023     |   |
| 7327   | Ben L Kelly              | 64     | 816-444-9308     |   |
| 7328   |                          | . NP   |                  |   |
| 7334   | Marc I. Kue:nmerlein     |        |                  |   |
| 7335   | Edward M Narramore       | 71 •   | 816 - 361 - 6575 |   |
| 7339   | J Tranter                | e 88   | 816 -822 00153   |   |
| 7340   | Molly A Hooker .         | 96 ●   | 816 -333 - 3212  |   |
|        | Jeffrey R Hupke .        | 96     | 816-333-3212     |   |
| neizad | consent of the sublished |        |                  |   |

SUMMIT ST

| **************************************  | STUBBS RD M 64138 N of 10600 Bannister Rd   | 5416         Lou Desalvo         .94         268 – 3168           Lou Desalvo         .94         .962 – 9626           Lou Desalvo         .95         .268 – 8168           5419         Daniel J Bedora         .94         .631 – 4550           Daniel J Bedora         .96         .631 – 7925 | 1710 1714 NP 1715 J Dimsdle  |
|---|---|--|--|
| Bayes M   | 9100- 9499 CT 144 \$AF18<br>9100 ★ Mobile Power Wash 95 761-4441<br>9120 Loy S Griffin • 965-0096<br>9121 Tom Curry 95 • 763-3773                                   | • • • • • • • • • • • • • • • • • • •  | Robin Meixueiro 90 ● 421 – 7509<br>1720 NP ●<br>1724 Daniel Roias 84 ● 471 – 3020  |
| ### Achies Anon Srnty . 86 262–9700 ## ST INTS ### Danie Dr-In No 2 80 384–3663 ### Corelyus Salon Bty 70 831–1359  | 9201 Sam M Ervin  | - SUMMIT ST INTS   | 1726 Elizabeth Riggs   |
| Carelyns Salon Bty  | 9201   Sam M Ervin   906   767   9297   9207   Peter Zipp   | 7100 Michael Salierno 91 962 - 1987 7104 Mike Jackson  | Concepion Carrillo   |
| Novard Cook   | 3300 Kevin Odneal .94 • 761 – 6307<br>9301 Rusty Metcalf .96 767 – 8927<br>Tonja Schuepbach .94 765 – 3222<br>9304 Richard Sanders .83 • 966 – 8463                 | 7112   | G De La Rosaa  |
| Antonio Gomez   | 9312 9323 NP<br>9328 B A Long 93 • 761-1030<br>9330 Dan Lewis 96 • 966-1124   | 7123 Patrick G McNally 90 631 – 3347<br>7124 Thomas H Boerner 92 268 – 9220<br>7129 Mark G Green 96 962 – 9066   | M Fernandez 92 472 – 4605<br>Aurora Garcia 90 421 – 6818<br>Henrietta Gonzalez 83 221 – 4125<br>Ciria Hernandez 94 471 – 2578  |
| Cossar Martinez   | <b>1</b>  | 7132 Benjamin Levitin 96 631 – 2096<br>43 RESIDENCE K 66101  | Judy Hurtado   |
| M R Detmer 59 831 – 4536  Daniel Eisenhower – 677 – 6640  | STURGEON ST SM66212  9200- 9499 CT 519.02 \$B.B36  9220 Darryl Jones 90 599-4819  | 1 BI E of 3000 N 10th Trfway<br>1- 99 CT 409.01 \$EB24   | Robert P Mejia   |
| TH ST INTS  NP  Argain Unid Presby 64 831–4539  | 9221 Darrin F Hansen 95 599-5085<br>9224 * R&W Auction Svc 67 888-6013<br>9225 Steph Chamberlain 88 888-3164<br>9228 Warren Wise 79 888-9101                        | 1 Herman C Grogan  | Howard Ragsdale . H 842 - 3815 Consuelo Ramirez 91 474 - 3619 65 Joe P Reyes . 88 471 - 4405 Iris Rocha . 96 842 - 8920 Maria Rosano . 93 421 - 5627 J V Sifuentes . 89 421 - 7521 48 Ruby Squires . 89 471 - 3699 Maria C Vargas . 94 421 - 7808 609 J M Walden . 88 421 - 1881 601 D R White . 83 221 - 3529 Eddie Williams . 94 221 - 5482 P Williams . 94 221 - 5482 |
| *Argeta Until Presby . 54 831-4539 NP Sendra Villalabos . II 722-4017 3810 3811 3812 . NP 3815 . NP Anthony C Talavera . 92 432-5707  | 9232 Frank B Nelson 92 888-8172<br>9236 NP<br>- W 93RD ST INTS  | 14 Cyril Winkelbauer 91 371-4170   | Maria C Vargas 94 421 - 7801  Maria C Vargas 94 421 - 7808   |
| Manuel Talavera 91 831 – 1920<br>Howard E Johnson 56 831 – 4310   | 9300   Raymond Severin   67   888 - 6127   9301   L K Walker   81   541 - 834   9304   Donald W Love   67   888 - 6265   9305   Theodore M Glenn   86   ■888 - 1171 | 16 R M Pickering   | 609 J M Walden   |
| 3905   NP   | 9308 C Baldwin  | 19 20 21 22 NP<br>23 Arlie J Martin 68 621-5492<br>24 R M Bachman 86 342-1813<br>25 NP   | Frank F Zaccagnini 83 842 8306  * Posada Del Sol 83 221 3537 1736 Joe Seigel 61 421 4993 1737 Genaro Villanueva 94 474 8813 1740 Greg Grimm 93 842 3025 1742 1745 NP   |
| * Church of Librist 80 © 831 – 3444<br>* Church Christ  | 9404 Charles B Lynn 69 888 - 6043<br>9405 Joe Kasha 80 888 - 4990<br>9408 Terry Clark 83 888 - 0728<br>9409 NP  | 23 Afrile 3 Martin   | 1/4/ Adam Jones  |
| 4007 4008 4010 . NP<br>NP<br>NP<br>II 8312754   | 9412 Mark S Wilson 95 599-6757<br>9413 V Rice 92 894-2143<br>9416 Dan Duong - 438-318<br>9420 E R Miller 75 492-7017<br>21 RESIDENCE 1 BUSINESS                     | = Chaldcheal FL INIA   | 1748 Manuel R Quintero 56 ◆ 221 – 0307<br>1752 NP<br>  |
| \$ Ramirez  | NW SUMAC LN M 64152   | 30 NP 31 Robert Anver 93 342 - 2660 33 M D Goff 86 342 - 4227 34 Patricia E Reid 93 371 - 7064 35 NP 36 Marlin Holyfield 95 342 - 3269 37 James Martin 96 371 - 2181 38 L Willgrube 84 281 - 2103 39 Gina Reid 94 342 - 2620 40 NP 41 Charles Hatfield 96 371 - 5612                                 | ★ Cabot Wstsd Cinc 89 ○ 471 - 0900<br>★ Richard CBT Medcl 72 ○ 471 - 0900<br>1811 Maribel V Rivera 1 221 - 9584<br>C Rodgers 95 471 - 5497   |
| 0. R. Meyer     79     831 − 2811       P. Stuckman     96     831 − 0733       NP     NP       D. Vargas     93     236 ♦ 8883       NP     NP       Michael Pettey     78     236 − 4187       Ne H. Resvers     58     831 − 2811       Res H. Resvers     58     831 − 2811 | At 7700 N 65th W<br>6500- 6599 CT 301.03 \$BG 5<br>6503<br>BX1222 C G McConnell   | 38 L Willgrube   | B Smith  |
| Steven A Salazar 80 262-1045  | 6505 John B Calovich 89 • 741 – 6031  | 42 Dean F Schlicht 91 321-4200<br>40 RESIDENCE   | 1819 William A Ramsey 92 ● 842 – 2651<br>1822 S Cervantes  |
| NP  *Longwith Jesse M70 831-2100  *Longwith J&Co&Ins70 831-2100  *Strong Ave Dental .91 677-1509  | 6508 Francis V Daily 63 741 – 0431<br>6509  | SUMMIT LN SM66216  7100- 7199 CT 524.07 \$A.B35  7122 Bruce H Garrison   | 1822   S. Cervantes  |
| ★ Wylie Joy S DDS      96 ⊙ 677 – 1509         Joy S Wylie Dds      95       677 – 1509         Exh ST INTS      84       384 – 3219  | ● SUMMERS ST M 64152  Parkville 100- 299 CT 303.03 \$8 4  | 7130 Jason Jas   | 1926 NP • 1936 ★ Heart Amer Family . 92 871-7900 ★ Ks Cty Mssr Pub . II 871-7916 ★ Schis Ks Cty Mssr . 96 418-5375   |
| A220  | 200 Paul E Sherwood   | 7142 Jeff Burgess  | ★ West High Building . 92 ○ 871 – 7900<br>— W 20TH ST INTS<br>2005<br>2006 Jose Rodriquez — 471 – 6991   |
| Robert L Ross   | ■ SUMMER ST K 66111  New Street-1973.  400- 799 CT 447.02 \$CD13  402 ★ Sultans Uphlstry 91 441-6924  | SUMMIT PL K 66103 7th W of 2500 Main 1000—1099 CT 451 \$EF25   | 2007   |
| Shawn James   | 504 Arthur C Thorn Jr 77 441–3247<br>1 RESIDENCE 1 BUSINESS   | - S IOWA ST INTS<br>1001 Bernice J Lyons 74 262-0558<br>1010 NP<br>1020 Matthew B Davis 88 362-3609  | 2014 NP<br>2015 Joe Munoz 95 421-4239<br>2017 Rosendo Maldonado 471-6648   |
| NP   78   236 - 8019   NP   NP   NP   NP   NP   NP   NP   N   | NW SUMMER ST M 64152  Nth of NW 72nd  Parkville  7500- 7599 CT 302.03 \$8F 5  | - S MINNIE ST INTS   | 2018 NP 2019 J Parra   |
| 15TH TER INTS<br>4903 4906 NP<br>Frank Bohac  | 7514 C. Hilton = 741-2400   | 4 RESIDENCE  SUMMIT ST M 64105   | 2018   |
| I Ines H Watson 87 287 – 6186<br>I Forest L Watson 86 596 – 2520  | Jeremiah Riddick  | 1215 * Bee Line Service  | 2026 2029 2031 2032 NP<br>2034 W E Coyote 471-1006<br>J M Estrada  |
| Michele Sanders   | SUMMIT CIR SM66216 New Street-1975. 4800- 4899 CT 523.01 \$AA35   | 1614 Bob Nieto   | David Hoalta   |
| J.A. Graham   | 4805 Kenneth J Kennedy - 268-5455<br>4809   | 1625 NP - 842 - 0818 P Erikson - 842 - 0818 1628 Alfredo Sierra - 221 - 5513   | 2041 NP  - W PENNWAY ST INTS 2100 Carlos Marron II 842-0830 2108 NP 2112 Frank C Garcia NP 2116 NP   |
| 8   | 4825 John L Cristotani 80 268-3536<br>4826 NP<br>6 RESIDENCE  | 1629 Ali Shirazi92 ● 471 – 4617<br>1630 David Polivka  | 2112 Frank C Garcia  |
| 1 Flavio Martinez 95 287-6403<br>25TH ST INTS<br>5TH ST INTS<br>5 Van Hayward 94 596-2911   | SUMMIT CT SM66216  4700- 5499 CT 523.01 \$AA35 7100- 7199 CT 524.07 \$AB35  | 1612   1613  | 2122 John Lopez  |
| Michael Enloe   | 4723 Thomas E Tischer 87 268 – 4383   | 1844     John E Allen     .56 • 221-3380       1645     Jerry Pulido     .92     421-8056       1646     1647     . NP       1648     J A Falbo     .95     471-2579   | 2139  2F Dan Hale 95 221-9665  J Jacobs 95 842-0857  Jeff Jarrett 92 842-6254  E G Schempf 86 474-0059   |
| STRUPWOOD CT  Street-1968.  | 4724 Verticol Nem 1   | Michael Kauffman   | E G Schempf  |
| 7100- 7199 CT 104.01 \$DH30  PR 2   | Dave Raffel   | 1649   | 2303   2301   NP   2303   2304   2305   2471 - 8239   Delma Zambrano   95   471 - 8191   2305   Roberto Maltez   II   842 - 2394   2307   Gilberto Perera   II   471 - 1456   2309   D Rios   72   471 - 6008   2311   Carmen Briseno   60   221 - 1378   Rafael Lozano   58   421 - 1229  |
| Mitchell Young 79 • 358 - 5076 8 lawrence L Lewis 74 • 358 - 0940 1 Arvil Campbell 80 • 353 - 1287 C L Campbell 80 • 353 - 1287 2 ODell I Walker 74 • 358 - 3109  | 5 5308 Ken Foxx 94 962-2571<br>5309 Albert J Otto 96 268-4778<br>Pamela J Quarles 96 268-4778<br>5312 James Davidson 95 631-3461                                    | 1661★City Deli 283-3393<br>1663 J D Zimmerman 95 471-4990<br>1666 NP<br>1667★ Jingles Market 63 471-0450   | 2311 Carmen Briseno  |
| 2 ODell I Walker 74 ◆ 358 − 3109 7 € T Jenkins 78 ● 358 − 4533 Carl C Jenkins Jr 78 ● 353 − 7117 ★ Pfissnl Protect 78 ● 358 − 4026 8  | 5400   Bradley Hamilton   94   631 - 9647   5404   NP   | w W 17TH ST INTS   | We have it! Mailing labels, floppy disks or CD-ROM.  |
| 6 COPYRIGHT INFORMATION ON THIS PAG   | E MAY NOT BE KEY PUNCHED ENTERED INTO A COMPU   | 1704 NP  | Call your local Cole office.  R EXCEPT AS AUTHORIZED BY THE PUBLISHER.   |
| — new listing to discourt — new listing to direct - 35,30,000. — teat first listed 1335,30,000. — Teathed numerowner  |   |  |  |

1997-1998 KANSAS CITY

413

S

STATE LINE RD-Contd

7927 AMERICAN SPEEDY PRINTING 523-6633 7933 EXPRESSIONS beauty salon

333-7820 **7933a** Vacant

7935 STATE LINE TAILOR & FASHION BOUTIQUE 444-0250 7939 MANZO ANTHONY N chiropractor 333-5100

7941 Vacant 7943 PETE 'N' REPEAT consignment

childrens clo 333-3739
7945 Vacant
7945a ELDER CARE OF KANSAS CITY

INC 333-3322 7941a BI-BE-LO INC home improvement

361-6400 7947 STATE FARM INSURANCE

363-6777 WITT RONALD J chiropractor

523-1988 RUSTICI TERA L chiro 523-1988

RUSTICI TERA L chiro 523-1988
7951a NEWTON JOSEPH G INCOME
TAX 363-6779
7953-8011 Vacant (2 Businesses)
8140 U S SPRINT 276-6000
8201 MAJORS ALEXANDER
HISTORICAL HOUSE museum
333-5556
• W 81ST ST ENDS
8301 BROWN EUGENE D REALTORS
361-6666

361-6666 • SUITES

UITES
100 P2500 psychologist 363-5600
108 CHARLES EDDY A chiropractor
363-5311
105 JOHNSON BRICKELL
MULCAHY AND ASSOC INC
trans & planning consultants
363-4005

110 Vacant 112 FUCHES LORI M A & ASSOCIATES learning ther

363-1544 200 ARTHRITIS FOUNDATION

WESTERN MISSOURI 361-7002
201 SANFORD ROSE &
ASSOCIATES exec recruiting

363-3011 202-8301 Vacant (2 Businesses) 203 EICHHOLZ MARK J atty

361-3317 203 PREFERRED CARE LEASING

203 PREFERRED CARE LEASING
361-3311
203 Physicare Systems Control Inc
acctg sups 361-5320
203 U S A ADVERT 361-3317
203 ELECTRONIC SERVICE &
SUPPORT GROUP INC 861-3317
5000 MIDDLEWEST GREIGHTWAYS INC

204 FARMER'S INSURANCE GROUP

822-9411
216 FAMILY INSTITUTE OF
KANSAS CITY INC psychology

· W 83D ST ENDS

• STATE LINE RD • W 85TH ST INTERSECTS 8507 WATERWAY GAS & WASH 523-4105

523-4105
• W 85TH ST TER ENDS

\$21 MONTGOMERY WARD & CO
(AUTO CENTER) 276-2661
• W 86TH ST INTERSECTS

• W 89TH ST INTERSECTS 100 U S DEPT AGRL • W 92D ST INTERSECTS 9201 CASUALTY RECIPROCAL EXCHANGE ins 361-3400 DODSON INSURANCE GROUP

RECIPROCAL EXCHANGE (dodson ins group) 361-3400
EQUITY MUTUAL INSURANCE CO 361-3400

• W 92D ST INTERSECTS 9301 ROCKHURST HIGH SCHOOL 363-2036 • W BANNISTER RD INTERSECTS

141 HOUSEHOLDS 58 BUSINESSES

#### STILWELL ST -FROM 1815 N MANCHESTER TRFWY EAST

• ZIP CODE 64120

227-A 4706 CENTRAL TRANSPORT trucking 483-3426 4900 HYMAN FREIGHTWAYS INC

231-8181

4901 MARMON-KEYSTONE TUBULAR SERVICE CORP tubing distr 241-8222

4915 COMPFORMS INC busn forms

483-9393 4925 LUCKY INTL TRADING INC chinese foods 231-3168

4950 Vacant
4951 DOUGLAS & LOMASON CO k c serv cntr 231-7100
5001 CITY LIGHTING PRODUCTS CORP indus lighting fixtures 231-4080
5200 ASHLAND CHEMICALS DISTR mfrs

231-7600 N SOUTHERN RD INTERSECTS

NOUTHERN RD INTERSECTS
 5600 SHEFFIELD STEEL CORP steel
 fabricator 231-1500
 5800 LIBBY CORP generators mfg
 231-6039
 6100 CASTLE METALS steel serv (br)

231-6100 11 BUSINESSES

#### STRATFORD RD -FROM 5900 WARD PKWY SOUTHWEST AND WEST

1208 Sode Eug T 4 @ 444-8417 1211 Johnson Perry E & Adeline G 9+

© 444-0690 1212★Maple Robt Jr & Cathy © 333-9871 1215 Mos Gerard J III & Martha A 🗐+

333-0233

© 333-0233

Mos Leanne P 333-0233

1216 Dudley Gary A 2 © 333-4570

Dudley Michelle 333-4570

1218 Vacant

1220 Not Verified

1240 Field Delbert H & Carol W 9+ ⊕
444-3004
1241 Pace E K 9+ ⊕ 361-6515
Pace Courtney P 361-6515
1244 Mc Kee Howard M & Jean C 4 ⊕
363-5363
1245 Gusewelle C 9+ ⊕ 333-0994
1248 Hunzicker Warren J & Marjorie
J 9+ ⊕ 363-2688
1249 Mohr Lewis S 9+ ⊕ 444-2869
Mohr Paul F 444-2869
1252 Johnson Thos G 9+ ⊕ 333-3622
1255-1262 Not Verified (3 Hses)
1263★Freilich Robt H
• STATE LINE RD INTERSECTS
24 HOUSEHOLDS

24 HOUSEHOLDS

## SUMMIT ST -FROM 800 W 10TH S $^{43}$

ZIP CODE 64105

• ZIP CODE 64108

215 BEE-LINE SERVICE frame & alignment shop 842-5330
• W 13TH ST INTERSECTS
• W 14TH ST INTERSECTS
• ZIP CODE 64108
• S 16TH ST INTERSECTS

1613 Vacant

1613 vacant 1614 Nieto Bob 421-1614

1614 Nieto Bob (2 © 421-1614 1615 Not Verified 1616 Sierra Alfredo & Maria ☑ 221-9058 Sierra Marcos 221-9058 Sierra Ricardo 221-9058 1617★Routhieaux Molly

280

1617★Routhieaux Molly
Braley S
Ahern B J
1618 Vacant
1622 Vacant
1622★Pulido Jerry R & Eulalia real
est ② 421-8056
Castio Antonio 421-8056
1625 Rea Venancio & Elvira 4 ◎
471-4852 471-4852

471-4852
Rea Estaben L 471-4852
Rea Enrique 471-4852
1626 Castillo Rebecca 9 → 471-6305
Bryant Clifford E & Jessie
471-6305
1628 Vacant

1629★Shirazi Stephanie A

421-3996
1644 Allen John E ② 221-3380
1645 Vacant
1646a★Soltero Lisa 221-2310
1646b Mueller Suzette ②
1647-1648a Vacant (2 Hses)
1648b Kauffman ② 1649 Vacant 1649 Vacant

1650a ± Luna 1650h Markel 2 1652a Yaffe Sam 2 471-6051

1652b Johntz 2 1657★Brockman David ◎ 842-6320 1659-1663 Vacant (2 Businesses) 1667 JINGLES MARKET 471-0450 • W 17TH INTERSECTS 1700 Vacant

1701 Community Electrical Construction (Stge) 1702 Vacant 1704 Vacant

1706 Armstrong Joseph D
Wycuff Olwyn L
1711 COMMUNITY ELECTRICAL

Apartments 1★Macias Dominga ⊚ 421-0922 1★Macias Dominga © 421-0922
2★Lopez Aniceto
2 Correl Luciano
3★Ramirez Uvaldo
1724 Rojas Danl & Linda ② 471-3020
Rojas Candy 471-3020
Rojas Gabriel 471-3020
1726 Gabaree Clifton A & Eliz A ⑨+ ⊚
221-8605

221-8605
221-8605
Gabaree Clifton A Jr
221-8605
Gabaree Clifton A Jr
221-8605
Oxiorra Irene 2 © 221-3201
Aranda Aurelio C & Maria
H 221-3201
Aranda Maria 221-3201
Aranda Maria 221-3201
Aranda Maria 221-3201
Oxiorra Irene 3 931-7615
Oxiorra PosADA DEL SOL APTS 221-3537
NUMBERED IRREGULAR
511 Salinas Augustine 3 931-7615
Oxiorra 931-7615
Oxiorra

202 Vacant 203 Jones Letha F 3 203 Jones Letha F 3 204 Hernandez Ofelia 3 471-8017 607★Carrillo Concepcion 205 Barbosa Margt 3 474-9632 304 Fernandez Modesta 3 421-5948 306 Robertson Henry King Jr 3 842-5158 307★Warking Herabol 477-0000

842-5158 307★Watkins Herchel 471-2941 308 Goss Jessie 2 21-6541 309 Benton Wilma F 3 471-5469 311★Aragon Juanita 842-8623

Vacant 401 Zuniga Gloria 3 421-7102 404 Alvarez Julia 3 471-9016 503★Montoya Simon 842-8631

404 Alvarez Julia ☑ 4/1-5010
503 Montoya Simon 842-8631
509 Vacant
601 White Doris 図 221-3529
603 Mischenko Pauline 図 474-1532
605 Lopez Ramona ③ 471-6471
605 Chrismer Tilly 471-6471
608 Dassaro Sam ②
609 Walden Nelly
610 ★Mora John 421-7146
301 Not Verified
104 Pacheco Richd ③
201 Carmona Angelina ② 471-8289
206 Ortiz Jennie ② 471-0205
210 ★Carmona Margarita 471-3205
302 Medina Leonor ③ 471-3195
303 Zaccagnini Frank ③ 842-8306
305 Martinez Joe ②
310 Garcia Aurora ② 421-6818
403 Kuschel Celia ⑦ 472-0319
405 Mejia Leonard ② 842-7461
406 ★Ramirez Venita 474-0551
409 Vacant
410★Fernandez Marcelino Y &

410★Fernandez Marcelino Y &

409 Vacant

410★Fernandez Marcelino Y & Angelina

501 Reyes Joe & Mary 3 471-4405

502★Mc Donald Wm 842-2968

504★Ramirez Consuelo 474-3619

505 Rodriguez Sandy 3 474-3382

506 Squires Ruby 3 471-3899

507★Gonzalez Esther 471-4324

508★Castaneda Leocardia 842-0809

510 Stevens Ruby 7 421-6889

604 Rios Delores 2 221-4464

606★Wortheam Dolores

611★Fierro Joe 421-5297

402★Duncan Biddy E 421-2939

1736 Seigel Mary D 1 421-4993

1737 Villanuva Genaro 1 & Bertha D 1 474-8813

1740★Grimm Gregory L & Sherry L

421-0294

1742★Roland John

1745★Ruiz Teresa 221-4275

Ceniceres Pablo & Guadalupe 221-4275

Deic Genard 1 & DONE

Guadalupe 221-4275 Ruiz Genaro R 221-4275

\* NEW NEIGHBOR

842-2651
Stevenson Diane 842-2651
Ramsey David 842-2651
1822 Pacheco Victoria B ♣ ⊕ 474-4235
Medina Antonio E ᠑ + ⊕ 421-3478
Basement Martinez Jesus 421-3478
1824 Apartments
1st Fl★Vasguez Rosalinda
2d Fl Arguello Joe & Maria ②
1833 Harakas Peter ♣ ⊕ 472-8495
1835★Polio Thos 421-7981
1837 Not Verified
1936 NEW PASEO HIGH SCHOOL OF
THE ARTS 871-7900

 W 20TH ST INTERSECTS 2004 Vacant

2004 Vacant
2005 Floors
1st Fl Vacant
2d Fl Orozco John & Teresa 
2006 ★Castillo Mercedes
2007 Floors
1st Fl Arredondo Simona 
1st Fl Arredondo Simona 
2 823-3299
2d Fl★Esparco De Avila Juan &
Consuelo 842-4969
2000 Vacant 2009 Vacant 2011 Not Verified

2013 Lopez Bernardo & Elena 6 © 842-5614

2013 Lopez Bernardo & Elena (⑤) ⑥
842-5614

2015 Vacant
2017★Espinoza Josefina ⑥ 221-7942
Espinosa Bato 221-7942

2018★Juares Veronica & Loisa ⑥
283-0336

2019 Parra Josephine R (⑤) ← ⑥ 842-8008
Parra Robt H 842-8008

2020 Vacant
2021 Apartments
33-2021 Vacant (2 Apts)
2n★Paez Elias & Veronica
2s★Enriguez Gale D

2024 Meixueiro Fausto J (⑥) ← ⑥ 474-7273
2025 Sifuentes Tomasita Q (⑥) ← ⑥ 471-2038
Sifuentes Gus Jr 471-2038
1st Fl★Quijas Richd J

2d Fl Vacant
2032 Avila Delores (⑥) ← ⑥ 221-0959
2034 Apartments

2100 RED VAN mexican bakery 842-3
Apartments
1-2100 Vacant (2 Apts)
3★Marron Cantado
3 Ruiz Natividad
2108 Villalobos Rosa S 6 421-2566
2112 Garcia C Frank & Lucy M 2 ⊗
842-5487
Morales Ernestine 842-5487

2116 Floors 116 Floors

1st Fl Calderon V Jos & Henrietta 2

421-5468

2d Fl Morales Geo & Carmen ⑨+ ⊚

421-1078

118★Navarro J ⊚ 221-3988

© 474-0855 2 Garcia Michl & Mary G 474-0855 2124½ Garcia Michl J & Mary 474-0855 Garcia Maria D 474-0855

2128 Vacant 2130 Gomez Jenny **9+ ⊗**2132 Lopez Genovebo & Irene **9+**842-5197

Apartments
1 Schempf E G 3 474-0059
2\*Gentry Brent
3\*Patton Sharon
2143 Vacant 2139 Apartments

W 23D STREET TRFWY INTERSECTS



# Liberty, Independence, MO ERSTAT BUREAU, 0 m (816)

252-3330

47

SI

AS

IMPORTANT AS, WHERE TO SELL

GOODS

# WHERE TO BUY THE

KNOWLEDGE QF

Blvd.

COMPLETE COMMERCIAL - INVESTMENT REAL ESTATE SERVICE Leawood, KS. 66211

(913)

491

-8900

49

87

WARNUM •

=

DEETE

## **ENGLEWOOD PLAZA REALTORS**

836-1020

INDEPENDENCE, MO.

533

246

roddard CIR-Contd Ingley Steven W ⊚ 587-9914 Insta John L 587-7585 

520 DARD ST NW -FROM NW 81ST

1723 APPLETON

CODE 64151

ATFORD RD -FROM 5900 WARD WY SOUTHWEST AND WEST

CODE 64113 Cobb 64113

Constant Thos G ⊚ 361-8199

Steele Donald B ⊚ 444-0859

Sode Eug 444-8417

Johnson Perry E ⊚ 444-0690

Vacant

Mos Gerard J III ◎ 333-0233

Scott Geo P ◎ 444-4815

Thacker Ralph A ◎ 444-0878

Melick Jeffery R 523-3095

Biggar Susan B ◎ 444-0858

Robinson Margt B Mrs ◎ 523-8728

White Frank P ◎ 444-5831

Mc Carty Jack R ◎ 361-1246

Dolan W Patk ◎

Walters Max E ◎ 363-6444

Pield Delbert H ◎ 444-3004

Pace Jas P ◎ 361-6515

Mc Kee Howard W ◎ 363-5363

Gusewelle Charles W ◎ 333-0994

Hunzicker Warren J ◎ 363-2688 Hunzicker Warren J © 303-24
Mohr Lewis S © 444-2869
Johnson Thos G © 333-3622
Sloan Peter B © 333-3092
Hubbard Wm S © 444-8002
Morgan Richd J © 523-0645
Freilich Robt H © 333-8448

STATE LINE INTERSECTS

ATHBURY AV N -FROM NW OTH ST NORTH

ZP CODE 64151 Ward Jerry © 587-9377 Turner Rayfill J 587-8124 Vacant

23 Berg Buddy L 01 Twyman Anthony J 741-9231 12 Willis Rodney E

NW 64TH ST INTERSECTS O Ford Albert E ◎ 741-4715 W 64TH TER INTERSECTS

MATHBURY ST NW -FROM NW 46TH NORTH 5 WEST OF NW US BWY 71

ZIP CODE 64151 01 Haynes J H 587-0712 12 Sickman Thomas 587-2737 13 Graf Reta M

No Return

55 Asplund Jas E © 741-8862
56 Pratt Rick
57 Asplund Fred E ©
58 Cook D R 587-0904
56 Housholder Vickey 587-4903 10 No Return

310 No Return
511 n Callahan Patrick M
512 Broadway Mark D ⊚ 587-8063
513 Holbrook
514 Marra
515 n Both Jan ⊚ 587-7659
516 Magruder Anne J Mrs 741-1792
517 Pate Benny ⊚ 741-5173
518 Kobos Debbie 741-8978
519 Smith Robt L 741-9635
520 Rollins L J 741-7984
519 Smith Charles L ⊚ 741-5015

21 Smith Charles L @ 741-5015
22 Wilson J K 741-1620
22 Peterson P 587-0085

224 Howard H O Mrs ⊚ 587-5343 224 Howard H O Mrs ⊚ 587-5343 225 Spotts Jas V 741-4324 227 Black Glenn W ⊚ 741-5575 220 Oshaunesy Robt 741-2332

333 Buettgenbach Robt B © 587-5235 338 Wisdom Clinton L 741-7063 N NORTHWOOD INTERSECTS

NW 73D ST INTERSECTS
7318 Vargas Samuel ●
7224 Vacant
7400 Duran David R 587-2923
7401 Leonard Carol ● 587-3641
7406 Elliott John W ● 741-4951
7411 Gilliliand K 587-8745
7412 Vacant
7428 Roath Sterling

STRUPWOOD CT -FROM 7100 GREGORY BLVD NORTH WEST

ZIP CODE 64133
7101 White Fred ©
7102 Rayford Paul 353-3750
7104 Young Mitchell © 358-5076
7105 Franklin Larry ©
7108 Lewis Lawrence L © 358-0940
7111 Campbell Arvil L © 353-1287
7112 Walker Odell I © 358-3109
7117 Jenkins Carl C Jr © 353-7117
7118 Sampson Ronald © 358-4922
CORRINGTON AV INTERSECTS

STUBBS RD -FROM 1 BLK NORTH OF E 92D SOUTH 2 EAST OF RAYTOWN RD

ZIP CODE 64138
9100 Kirby Frances 
9120 Shands
9121 Reardon Eug F 
9763-5365
E 92D ST INTERSECTS
9201★Ervin Sam J
9207 Stubbs Edna M 
9763-0744 9207 Stubbs Edna M © 763-0744
9211 Spohn Dale 765-3628
9215 Mackey John R © 763-6858
9216 Empson Geuane © 966-8151
9219 Kirkman Ruby J © 763-7322
9220 Irvin May Mrs © 761-4892
9221 Lilleston Marvin 765-1763
9300 Parr Paul L © 761-4446
9301 Pederson Russell H © 765-7318
9304 Sanders Steve 966-8463
9323 Anderson Gregg L 966-0166
9328 Long V E © 761-1030
9330 Thacker Wm R 761-7631
9331 Kovac Kathy A © 765-5730
9332★Strobel Ron © 765-7694
E BANNISTER RD INTERSECTS

SUMMER ST NW -FROM NW 75TH ST TER NORTH TO BELVIDERE PKWY

SUMMIT ST -FROM 800 W 10TH S

ZIP CODE 64105
W 12TH INTERSECTS
W 13TH INTERSECTS
W 14TH INTERSECTS
ZIP CODE 64108
S 16TH INTERSECTS
1613 Gonzalez Paul 842-1670
1614 Nieto Bob @ 421-1614

1615 ★Munoz Antonia 1616 Sierra Alfred 211-9058 1617 Vacant 1618 Vacant

1622 Vacant 1622 Vacant 1625 Rea Venancia © 471-4852 1626 Castillo Ignacio © 1628 Vacant

1629 Vacant 1630 Vacant

1000 vacant 1631 ★Guttierrez M T 1633 Silverheel Barbara M ⊚ 474-7822 1638 Gomez John M ⊚ 471-3027 1642 Morales Juan ⊚ 421-3996 1644 Allen John E ⊚ 221-3380 1645 Vacant

Vacant Apartments 1 Vacant

1 Vacant 2 Vacant 3 Vacant 1648 Vacant 1649 Vacant

1650 Vacant 1652 Vacant 1652 Vacant
1657★Zahner Mark ◎ 474-6235
1659 El Taquito restr 221-0247
1663 Mister Shoo's Tavern 421-3813
1663½ Fowler Laura 221-0026
1667 Jingles Market 471-0450
W 17TH INTERSECTS
1700 Van Mary L 472-4097
1701 Storage

1700 Valt Ma 1701 Storage 1702 Vacant 1704 Vacant

1704 Vacant 1706 Aguila Lucio 472-7215 1711 Under Constn 1714 Contreras Victoria 1715 Old World Antiques 472-0815 1718 Vacant

1720 Macias Dominga @ 421-0922 1720 Macias Dominga © 421-0922 1724 No Return 1726 Gabaree Clifton A © 221-3947 1730 ★Aranada Aurelio © 221-6497 1735 Posada Del Sol Apts 221-3537 NUMBERED IRREGULAR 511 ★Salinas O 421-7858 602★Fields Jack

602mrtelds Jack 207mcGudelia Judy Mrs 474-4517 208 Pena Ruth 221-2916 407 Collins Mary M 221-2935 209 Gonzalez Henrietta 221-4125 111 Pequeno Celia 421-0197 105 Bevenue A 421-0458 211mrten Maria

410★Rios Sal

211 ★Hentzen Maria
410 ★Rios Sal
102 No Return
103 ★Florez Jack 542-3097
101 ★Gutierrez Julia V Mrs 221-3537
202 Padilla Maria 474-9754
203 ★Jones Letha F 842-1436
204 ★Hernandez Ofelia 471-8017
607 ★Barbosa M 221-4560
304 ★Fernandez Modesta Mrs 421-5948
306 ★Robertson King Jr 842-8809
307 ★Hill Nelle G 474-7666
308 ★Joss Jessie Mrs 271-6541
309 ★Benton Wilma Mrs 471-5469
311 Roberts Alma 421-0765
605 Robinson Vernaro 474-1386
401 ★Zuniga Gloria Mrs 421-7102
402 ★Alvarez Julia Mrs 471-9106
503 ★Robinson Janice Mrs
509 Hernandez Maxine 474-6735
601 White S L 221-3529
603 Mischanko Pauline 474-1532
603 ★Rassaro Sam
610 Stroud Russell 471-1524

608★Rassaro Sam 610 Stroud Russell 471-1524 301 Lee Willie Mae 421-0266 104★Pacheco Richd

201 Vacant 206 Peterson Kathryn 283-3002 210 Zamroa Rita 842-0630 302★Medina Leona 471-3195

303★Zaccagnini Frank 842-8306 305★Zaccagnini Frank 842-8306 310 Arnold Vera 421-0293 403 Kuschel Sally 472-0319 405 Leonard

406★Fields Clementine 221-1375 408★Marquez Robt 409★Tiger Rosa L Mrs 472-5895 410 Vacant

410 vacant 501★Reyes Joe 471-4405 502★Munoz Gilbert O 474-5917 504★Aquino Juana

503 ★Aquino Juana
505 ★Rodriguez Sandy
506 ★Squires Ruby Mrs 471-3699
507 Salmander Maxine
508 Purdy Jerie L 474-9829
510 Stevens Ruby 421-6869
601 Vacant
604 Rios D 221-4464
606 Edwards Gina 474-5370
611 Mc Graw Douglas 283-3230
No Return
402 Corbett V M 474-0160
1736 Seigel Joe Mrs ⊚ 421-4993
1737 Villanueva Genaro ⊚ 474-4637
1740 Villanueva Victoria
1742 Vacant
1745 No Return

1745 No Return

1747 Aeling Jeff genl contr ⊚ 421-0579 1748 Quintero Conception O ⊚ 221-0307 W 18TH INTERSECTS 1810 Cabot Richd Clinic 471-0900

1810 Cabot Richd Clinic 471-0900
 Arrieas Auroa phys 471-0900
 Rethorst James L dentist 471-0900
 1811 Ibarra Jos P 221-2628
 1815 Castilleja Bernie 421-4877
 1817★Sheppard Jas P ⊚
 1819 Ramsey Wm A ⊚ 842-2651
 1822 Pacheco Victoria ⊚ 474-4235
 Medina Tony E ⊚ 421-3478
 1824 Vacant

1824 Vacant 1824 Vacant 1833 Harakas Peter 472-8495 1835 Davis Lorraine V Mrs © 471-0152 1837 Van Dyke Elman © 421-5323 1936 Switzer Schools 421-5242

W 20TH ST INTERSECTS

2004 Vacant 2005 Floors 1st Fl Martinez Pedro 421-0940 2d Fl Orozco John 2006 Howlett Theresa @ 221-8975

Floors
1st Fl Valdez Genovevn
2d Fl\*Simental Damian L

2009 Baldaso Louie
2011 Hernandez Ronald E 421-8160
2013 Lopez Silvino @ 474-7841
2015 Medina Sandra 221-3282
2017 Rushing Tresa @ 421-2077
Delgato Maria @ 471-8192
2018 Varent

Delgato Maria @ 471-8192
2018 Vacant
2019 Parra Josephine @ 842-8008
2020 Lopez Timotea T @ 471-0445
Bsmt Lopez Christopher Jr
2021 Apartments
1 Garcia Christopher
2 Perez Anette 221-7549
3 Enriquez Gale 472-4686
4 Vacant

2024 Meixueiro Fausto J @ 474-7273 2025 Sifuentes Tomasita Q Mrs @ 471-2038

Quijas Delfina Mrs 2029 Vacant

2032 Avila Frank © 221-0959 2034 Vacant

2034 Vacant
2035 Corona Louis ⊚ 474-8048
2037 No Return
W 21ST ST INTERSECTS
WEST PENNWAY INTERSECTS
2100 Vacant
2108 Villalobos Rosa

2112 Bermudez Acension © 2114 Vacant 2116 Morales Geo © 421-5634 Calderon Jos 421-3697

Calderon Jos 421-3697
2118 De Peralta Danl pntr 472-1018
2120 No Return
2122 Lopez John S 842-9487
2124 Munoz Raymond V 474-0855
2124½ Garcia Mary Grace
2128 Arzola Robt 471-1580
2130 Gomez Delores Mrs 221-8087
2132 Lopez Genovebo 842-5197
2d Fl Schempt
2143 Van Harlingen Jean A artist
472-4948
W 23D STREET TRFWY INTERSECTS
2301 Vacant

2301 Vacant 2305 Vacant 2305½ Vacant 2305½ Vacant

2307 Rivera Consuelo P 2309 Rios Helen © 471-6008 2309½ Zapien Utimio 471-7897

2311 Apartments 1st Fl No Return

2d Fl Lozano Rafael G @ 421-1229 2314½ Cortes Enrique 471-7125 2315 Vacant 2316 California Taqueria bar-tavern 474-5571 2322 Vacant

2324 Vacant SOUTHWEST BLVD INTERSECTS W 24TH ST INTERSECTS 2401 Vacant

2403 Vacant

2405 Vacant 2450 Support Resources Inc printing & mailing 283-1300 2459 Gannett Outdoor Co Of Kc

advertising 421-5720 W 25TH ST INTERSECTS 2500 Vacant

2514 Vacant

2516 Vacant 2520 Law Enforcement Equipment Co 221-2232 2524 Vacant

W 2011 INTERSECTS
W 27TH INTERSECTS
2802 Gonzales Joseph ©
2804 & Gamaz Tony
2806 Garcia Nucho © 531-5114
2808a Victor Rosco © 561-5150 2820 ★Pacino Lallo E @

2824 Tovar Alfredo © 561-6936 2826 Vacant 2828 Vacant

2826 Vacant 2836 Morales Alfonso ⊚ 561-5923 2840★Ortez Louis 2842★Carrillo Robt ⊚ 531-3426 2846 Ramirez Jesse R ⊚ 561-1716 2848★Gonzales Gilbert M ⊚ 561-6457

W 29TH INTERSECTS
PENNSYLVANIA VALLEY PL
2928 New Hope Baptist Church 531-2594
2932 Carrillo Steve © 753-0476

2932 Carrillo Steve © 753-0476
2936 Hergins Geraldine 561-7369
2938 Vacant
3020 K Y 102-K Y Y S F M 561-9102
3030 W D A F-TV 4 Taft TV & Radio
Inc 753-4567
3020 W D A F Radio A M 753-4567
3030 W D A F-TV 753-4567
Radio K Y 102 K Y Y S-F M
MADNES BLVD INTERSECTS

KARNES BLVD INTERSECTS

ZIP CODE 64111

AIT CODE 64111
W 31ST INTERSECTS
3112 Mendoza Pauline ⊚ 561-2830
3114 Mc Fadden John
3116 Weeks S M 753-1368 3118 Loredo
3120 Cedillo Jose P ⊚ 561-7409
3124 Lopez Natalie ⊚
3128 Cendejas Consuelo ⊚ 931-2487
3132 Henricks Richd ⊚ 753-5870
3144 Glavas Nick ⊚
3146 Vacant
W 32D INTERSECTS

w 32D INTERSECTS
3200 Vacant
3201 Penn Valley Community College
932-7600
Regional Police Academy sch
931-5273

931-5273
3202 Lemos Julian ⊚ 531-0518
3206 Nealy D 753-7427
3208★Carklin Paul 531-0492
3210 Gomez Vincent R Jr ⊚ 531-5091
3216★Acosta Mary
3220 Fernandez M R ⊚ 753-4858
3230 Nixon Anita 753-7426

3232 Apartments



8906 WORNALL RD 444-3709

Specializing In Maa BUSINESS RINCESS GARDEN & GROUP

4G WELCOME 8505 COLLEGE BLVD. OVERLAND PARK, KS. 339-9898

# CHARLES F. CURRY COMPANY MORTGAGE BANKERS

531

TEL. 471-8300 TEL. 649-4401



361-1400 Brookside

Better

451-4 Shannon

362-I Prairie

1732 OAK

> Safelite "GIVE US A BREAK" Auto



20 W. NINTH ST. 6580 W. 95th ST. (OVERLAND PARK, KANS.)

500 ER ST NW —FROM NW 75TH ER NORTH TO BELVIDERE

CODE 64152 larrero John J © lassey James L © 741-2486 Readding Jim © 587-0839 Clark Geoff A © 75TH TER INTERSECTS

TST -FROM 800 W 10TH S

CODE 64105 12TH INTERSECTS arcia Mick 471-6326 herra Alfred 211-9058 haxton Kathy J 474-7532 Accent Good News Church Wolfe Castillo Ignacio © 471-6305 scant ilverheel Jay © 474-7822 omez John M © 471-3027 orales Juan © 421-3996 omarr Maria © 221-3380

partments Bales Michael E stock

Villiamson Barbara S ⊚ 1 Taquito restr 221-0247 facant | facer Shoo's Tavern 421-3813 Vacant

Vacant
ingles Market 471-0450
Vacant
ITH INTERSECTS
P L Church
Upstairs Van Mary L
Vacant
Vacant
Vacant
Vacant
Vacant
Vacant
Correl Francis
Vacant
Contreras Victoria
Od World Antiques 472-0 Contreras Victoria
Old World Antiques 472-0815
Cariedaughter P E
Macias Dominga © 421-0922
Capular Linda R © 471-3020
Cabaree Clifton A © 221-3947
Calenzula Jesus J © 221-6497
Calenzula Jesus J © 221-3537
CALENTED IRREGULAR
SUITA Varez Julia

ili\*Alvarez Julia 2º Fields Jack 421-3014 3º Fena Ruth 221-2916 o\*Barbosa M L 3º Gonzalez Henrietta 221-4125

ii Pequeno Celia 421-0197 16#Bevenue A 421-0458 Corbett V Ii Hentzen Maria

11 Hentzen Maria
10 Hurtado G
12 Benton W 471-5469
13 Idai W 471-6570
14 Idai W 471-6570
15 Floyd Ida M 471-6570
15 Hennandez O
16 Padilla Maria 474-9754
16 Rosas Maria 471-2037
17 Vacant
18 Tarker Henrienne

M Vacant

7 Barker Henrienne
Sarbosa Mary Hilda
Sarbosa Mary Hilda
SHeminger M
Sarbosa Mary Hilda
SHeminger M
SHeminger M
SHeminger M
SHeminger M
SHeminger M
SHernandez M
SHe

Peterson Kathryn

Zamara Rita

Medina Leonore
Zaccognini Frank
Castro Henry
Roberson King Henry
Hill Nelle
Goss Jesse
Arnold Vera
Kuschel Sally
Carter Chas

Carter Chas Fields Clementine

408\*Padilla Maxine 409\*Pohlig J 410 Zuniga Manuel

501 \* Rodriguez S 502 Robinson Janice 504 Briceno Manuela 505 \* Smith M 506 Garcia Thos 507 Salmander Maurice

508 Purdy Jerie L 510 Stevens Ruby 601★Rios Sal 604★Rios D

606 Edwards Gina
611 Mc Graw Douglas

\*Munds D \*Tiger R \*Ervin E

★Gutierrez Julia 1736 Seigel Joe Mrs ⊚ 421-4993 1737 Villanueva Genaro ⊚ 474-4637

1740 Vacant

1737 Villanueva Genaro Genaro 1740 Vacant
1740 Vacant
1742 Rowland John ⊚
1745 Ruiz Genaro
1747 Aeling Jeff contr ⊚ 421-0579
1748 Quintero Conception O ⊚ 221-0307
W 18TH INTERSECTS
1810 Cabot Richd Clinic 471-0900
1811 Ibarra Jos P 221-2628
1815 Castilleja Bernie 421-4877
1817 Camareno Pascual ⊚
1819 Ramsey Wm A ⊚ 842-2651
1822★Arguello Maria ⊚
Medina Tony E ⊚ 421-3478
1824 Linehard

1824 Linenard
18t Fl\*Kipp Albert
1835 Davis Lorraine V Mrs ⊚ 471-0152
1837 Van Dyke Elman ⊚ 421-5323
1936 Public Library (West Branch)

471-1591

B R A C Training Cntr bay matkowski 421-0837
WEST 20TH ST INTERSECTS

W 20TH ST INTERSECTS 2004 Vacant

2005 Floors
1st Fl Martinez Pedro
2d Fl\*Orozco John
2006 Howlett Theresa © 221-8975

rioors 1st Fl★Palacios Casandra 2d Fl★Gucman Francesco

2d Fl\*Gucman Francesco
2009 Baldaso Louie
2011 Hernandez Ronald E 421-8160
2013\*Lopez Silvino ⊚ 474-7841
2015 Medina Sandra
2017 Marquez Robt S ⊚
Delgato Maria 471-8192
2019 Parra Josephine ⊚ 842-8008
2020 Lopez Timotea T ⊚ 471-0445
Bsmt Lopez Christopher Jr
2021 Apartments
2021 Apartments

2021 Apartments
1\*Garcia Christopher
2 Perez Anette 221-7549
3 Enriquez Gale 472-4686

4 Vacant
STREET INTERSECTED
2024 Meixueiro Fausto J © 474-7273
2025 Sifuentes Tomasita Q Mrs ©
471-2038
2026 Cervantes

2026 Cervantes
Quijas Delfina Mrs
2029 Terreros Deloros © 421-1128
2032 Avila Frank 221-0959
2034 Vacant
2035 Corona Louis © 474-8048
2037 Pantoja Helen 471-3974
W 21ST ST INTERSECTS
WEST PENNWAY INTERSECTS
2100 Conzalez Frances

2100★Gonzalez Frances

2100\*Gonzalez Frances
2108\*Villalobos Rosa
2112\*Bermudez Acension © 842-4890
2114 Under Constn
2116 Morales Geo © 421-5634
Calderon Jos 474-1943
2118 De Peralta Dani pntr © 471-2256
2120 Estavan Lupe 221-8896
2122 Lopez John S © 842-9487
2124 Munoz Raymond V © 474-0855
2124½ Garcia Mary
2128 Arzola Robt 471-1580
2130 Gomez Delores Mrs © 221-8087
2132 Lopez Genovebo 842-5197
2139 Vacant
2143 Van Harlingen Jean A artist

2143 Van Harlingen Jean A artist 472-4948 W 23D STREET TRFWY INTERSECTS 2301 Vacant 2305 Vacant

2315 Vacant 2316 California Taqueria 474-5571 2322 Esparza Garage 471-8933 2324 Vacant

SOUTHWEST BLVD INTERSECTS
W 24TH ST INTERSECTS

2401 Vacant 2403 Vacant 2405 Vacant

2450 Support Resources Inc printing &

mailing 283-1300
2459 Gannett Outdoor Co Of Kc
advertising 421-5720
W 25TH ST INTERSECTS
2500 D S T Inc 556-5300

2514 Vacant 2516 Vacant

2520 Law Enforcement Equipment Co 221-2232

2524 Honeybake Farms sandwich sup 474-6661

W 26TH INTERSECTS W 27TH INTERSECTS 2802 Gonzales Joseph ⊚

2804 Vacant

2806 Garcia Ignacio © 531-5114 2808 Orozco Victor 2810 Guerria Gilbert E © 561-5150 2820 Vacant

2820 Vacant
2824 Tovar Alfredo ◎ 561-6936
2826 Vacant
2828 Vacant
2836 Morales Alfonso ◎ 561-5923
2840 Ortiz Lou pntr ◎ 753-4008
2842 Fabian Nancy A ◎ 531-3426
2846 Ramirez Jesse R ◎
2848 Batrez Victoria ◎ 561-6457
W 297H INTERSECTS
PENNSYLVANIA VALLEY PL
2928 New Hope Baptist Church 531-2594
2932 Carrillo Steve ◎ 753-0476
2936 Vacant

2936 Vacant

2938 Vacant 3020 K Y 102-K Y Y S F M 561-9102 3030 W D A F-TV 4 Taft TV & Radio Inc 753-4567

3020 W D A F Radio A M 753-4567 3030 W D A F-TV 753-4567 Radio K Y Y S-F M KARNES BLVD INTERSECTS

ZIP CODE 64111 W 31ST INTERSECTS 3112 Mendoza Dennis ⊚ 561-2830 3114\*Mc Fadden John 3116 Weeks Susie M 753-1368

3118 Loredo 3120 Cedillo Jose P ⊚ 561-7409

3120 Cedillo Jose P ⊚ 561.7409 3124 Lopez Natalie ⊚ 753.7540 3128 Cendejas Consuelo ⊚ 931.2487 3132 Henricks Richd ⊚ 753.5870 3144 Glavas Nick ⊚ 3146 Flores Raul ⊚ 753.0316

W 32D INTERSECTS
3200 Wilkus Irene Mrs © 753-8486
3201 Penn Valley Community College
932-7600

Regional Center For Criminal Justice 931-5273 3202 Lemos Julian © 531-0518

3206 Alexander Crystal 3208★Tan Paul 931-2083 3210 Gomez Vincent R Jr ⊚ 531-5091 3216 No Return 3220 Fernandez M R ⊚ 753-4858 3230 Nixon Anita 753-7426

3232 Apartments
1 Naber Roger 931-5414
3 No Return

3236 No Return W 33D INTERSECTS

3312 Pierson Jeannine G 753-0669 3314★Lake James N II 3316 Thomas F T ⊚ 753-3895 3320 Sullivan John J Jr ⊚ 561-6975 3324 Villa Ignacia Mrs ⊚ 931-0451 STREET CONTINUED

STREET CONTINUED
3326 Kelley Leo J ⊚ 931-6005
3332 Clune Peter F ⊚ 531-4350
3334 Puga Rita ⊚
3336 Adams Della J Mrs ⊚ 561-3231
3340 Wucik Stanley ⊚ 531-0830

3344 No Return
3346 No Return
W 34TH INTERSECTS 3401 Iglesia Bautista Mexicana Church 561-5175

Apartments
1n★Webb Dennis R
2n★Guerra John 931-3283

2n★Guerra John 931-3283
No Return
sh★Samuel
2s★Coheler M
3s★Zanola Mary
Vacant
2nd Fl Vacant
1st Fl Shea Viola A ② 753-4529
2nd Fl O'Brien Joseph L 561-2426
No Return

3419 No Return
3421 Vacant
3425 Johnston Dennis A electronics tech contr 531-5421
3433 Arth Marvin E 561-6178

3433b Merino A 3437 Santillan Gabriel 3438 Vasquez Jesse G © 561-5088

3439 Taylor L R 753-4402 3440 James Paul F ⊚ 931-4186 3441 No Return Aguirre Michl 753-8093 3444 No Return

147 W 35TH ST INTERSECTS W 351H 51 INTERSECTS 3512 Vacant 3514 Vacant 3516 Cresthaven Nursing Home 931-4024 W 36TH ST INTERSECTS

3600 Vacant
3604 Houchen James V © 561-9840
101 Vacant
103 Kartrude Charles E 931-8258 201 Vacant 203 Brull Bernard 753-4645

49

87

203 Brull Bernard 753-4645
3607 Apartments
102 Desnoyers
202 Vacant
10 Roose E I Mrs 531-3369
302 Summers Harold B 531-1627
303 Hinton Ralph L 756-0983
3617 Alpers Nancy 753-6273
3623 Apartments
1\*Sims N E 561-6042
3\*Duncan Biddy
3625 Apartments

Apartments
1 Wilson Frank 531-1964
2 Knight Bryce M 753-5521
2 Wiederkehr
3 Wolf V

3629 Apartments 1★Trent Edward 2 Brown Ernest E 531-1255 3 Foster P

4★Bridgman Harry B

4★Bridgman Harry B
5 Fox
6 Vacant
VALENTINE RD INTERSECTS
636 Summit Ridge Apartments 561-3390
101★Williamson B Maurice
102★Villirillo Nance
103★Atkinson C E 531-6869
104 Lies Michl 561-3390
201 Vacant
202 Brown Barbra 756-1884
203★Stephens Matt
204★Cole P
301 Edwards Teresa M
302★Lee John E
303★Dyer E
304 Williams Karlos
640 Amherst Apartments

304 Williams Karlos
3640 Amherst Apartments
101\*Stinson Johnny
102\*Hinton Glen
103 Jefferson B 756-0658
104\*Spence Cyn
201\*Paziresh M
202\*Koerperich R
203 Greer Ruth 753-7216
204\*Hakata Christopher
301\*Perkins Willinda
3642 Amherst Apartments
302\*Pihl Toni
303\*Wilkerson W
304 Kahmann S

303\*Wilkerson W
304 Kahmann S
3651 La Turin Milton D ⊚ 931-7268
3653 Todd Edw L ⊚ 487-0557
3655 King Geo B ⊚
3657\*Moore J
3669 Under Constn
3660 Roanoke Manor nursing home
753-6566
W 37TH ST INTERSECTS
3700 Coleman J 561-9480
3701 Valentine Video video rentals
561-3701
3701a A.Pain-Less-Way Hair Removal
& Tan Salon
3703 Performance Three alcoholics
anonymous
3705 Columbia School Of Broadcasting sch
561-3422

561-3422 3707 Valentine Suites real est mgmt 931-6300

931-6300
3708 Apartments
101 Moody
102 Valdivia
103 Eisterhold M J 561-8956
104 Vacant
201 Eilte
203 Owen Funice 753 4018 203 Oman Eunice 753-4018 2004 \*Burgess 301 Nace 302 Asbury Virginia D 753-5668

303 Kline 303 Aline
304 Burgman
3709 National Building Cleaning Co jan
serv 753-0333
3709a W A Composition typesetting
931-4006

931-4006
3710 Vacant
202 Dullenty Ed 561-4057
3711 Midwest United florist 931-9349
3712 Patti Victor L Jr ⊚ 931-6060
3713 Apartments
101 Wilson
102 Mathews
102 Moreno Susan M 561-4398
103 Turner Jackie 753-1091
104 Laury G

104 Laury G 201 Wiser 202★Dewitt J

삨

ä

Serporation ks. 63rd and Holmes ?

Insurance Co Motor Banks, 6

Deposit I

Member Federal

363-4400

ᆵ

ĸ **63rd** 

SQUARE FE SPACE AVA ON (NKC)

,000,000,

Kansas

## International Brotherhood Of Electrical Workers Local No. 124 AFFILIATED WITH AMERICAN FEDERATION OF LABOR (C.I.O.)

REPRESENTING SKILLED CRAFTSMEN

301 E. 103d ST. TER., P.O. BOX 8727

H3 Carmen Robt H5 Vacant H7 Vacant

H9 Vacant H11 Soto Alberto 483-5627 560 Stonewall Ct Apts C1 Folsom Robt F 483-3526 C3 Cordell J D

C3 Cordell J D
C5 Ray Kelly
C7 No Return
C9 Vacant
C11 Ayer Vada
561 Stonewall Ct Apts
H2 Goldberg Pauline 483-1962
H4 Hernandez Betty
H6 Vacant

2 Stonewall Ct Apis B2 Burins Steve B4 Lockhart Cindy B6 Fearis Fay Mrs 483-2509 B8 Albin Joyce L 241-7313 B10 Babcock Marjorie B12 Vacant

B12 Vacant
3 Stonewall Ct Apts
G1 No Return
G3 Embry Ada 483-2665
G5 Wilhite Lloyd 231-0353
G7 Dixon Adeline
G9 Sanchez Rafael
G11 Vacant

G11 Vacant
564 Apartments
B1 Vacant
B3 Allison Harry
B5 Myer Mary C
B7 Oswald Layton
B9 Davis Ruby
B11 Eden Linda
565 Apartments
G2 Battaglia Joe F 483-6042
G4 Bivona Joseph A
G6 Mc Carthy James J Jr
G8 Harbison Deloris
G10 No Return
G12 Morton Mary
566 Apartments

566 Apartments
A2 Fox Georgia A 231-5693
A4 Powell Mary K
A6 Walker Gladys 231-1935
A8 Vacant

A8 vacant
A10 Brown Thos H
A12 Sawyer Robt C 231-8350
7 Apartments
F1 Gibbs Richd P

F3 Shields Francis E F5 Hatfield Jewel 231-7092 F7 Murphy Robt F9 Vacant

F9 Vacant
568 Apartments
A1 Stewart Maxine
A3 No Return
A5 Waltermate Clyde
A7 Finley John A 231-1395
A9 Flynn Therasa
A11 Hall Bruce
569 Stonewall Court Apartments
F2 Silvas Rafael
F4 Vacant
F6 Byxbe Mildred 231-6477
F8 Kidd Maude 483-3654

F8 Kidd Maude 483-3654 F10 Rumsower Joan F F11 Vest Diana L 483-7029

STRATFORD RD —FROM 5900 WARD PKWY SOUTHWEST AND WEST

PKWY SOUTHWEST AND WEST

ZIP CODE 64113

1200 Huebner Wm L @ 444-2649

1206 Bernard Wm T @ 333-3353

1207 Steele Donald B @ 444-0859

1208 O'Laughlin Geo T @ 363-1429

1211 Johnson Perry E @ 444-0859

1212 Martin John T @ 333-4263

1215 Hard Benj F 523-4111

1216 Scott Geo P @ 444-4815

1218 Thacker Ralph A @ 444-0878

1220 Mullin M Celeste Mrs @ 444-1355

1221 Biggar Edw S @ 444-0858

1224 Robinson Margt B Mrs @ 523-8728

1225 White Frank P @ 444-5831

1227 Mc Carty Jack R @ 361-1246

1232 Dolan W Patk @ 361-930

1233 Dean Frank J Jr @ 444-9472

1240 Field Delbert H @ 444-3004

1241 Pace James P @ 361-8515

1244 Mc Whirter A Cooper Jr @ 444-4416

1245 Gusewelle Charles W @ 333-0994

1248 Hunzicker Warren J @ 363-2688

1249 Mohr Lewis S @ 444-2669

1252 Johnson Thos G @ 333-3622

1255 Schultz Linda A 333-3565

1259 Hubbard Wm S @ 444-8002

1262 Craft John C @ 363-1173

1263 Freilich Robt H @ 333-8448

F12 Hannon Anita Bsmt Vacant

H6 Vacant H8 Mc Cool Norma J H10 Ashford Ryan

H12 Leap Susan Vacant 562 Stonewall Ct Apts

G11 Vacant

TEL. 942-7500

2018★Arvizo Gilberto Bsmt★Hernandez Lionel 221-0765



1 780

STONEWALL CT—Contd C10 No Return C12 Vacant 559 Stonewall Ct Apts H1 Florez Jack 231-3421

ZIP CODE 64151 NW 64TH ST INTERSECTS 6400 Ford Albert E © 741-4715 NW 64TH TER INTERSECTS

ZIP CODE 64151 5601 Haynes J H © 587-0712 5602\*Harris James 587-2485 5603 Wheat Steven M 587-8754 5604 Hastings Michl D 587-0671 5605 Asplund James © 741-8862 5606 Agins Judi L 587-2694 5606 Agins Judi L 587-2694
Buchs Randy N
5607 Asplund Fred E ⊚
★Asplund Terry L
5608 Cook Darlene R 587-0904
5609 George Dwight K 741-4764
5610★Mc Pherson Jeffrey 741-1392
5611 Eller Roy J ⊚ 741-6775
5612★Jones Cheryl 741-8269
5613 Murphy Dennis K 741-7308 5617★Pate Peggi ⊚ 741-2956 5618 Kobos D S 741-8978 5619★Smith Robt C 741-9635 5620★Mayo J 741-1978 5621 Smith Charles L 741-5015 5622 Wilson J K 741-1620

NW 73D ST INTERSECTS

ZIP CODE 64133 ZIP CODE 64133
7100 Vacant
7101 White Fred ©
7104 Young Mitchell © 358-5076
7108 Lewis Lawrence L © 358-0940
7111 Campbell Carolyn © 353-1287
7112 Walker Odell I © 358-3109
7117 Jenkins Carl C Jr © 353-7117
7118 No Return
CORRINGTON AV INTERSECTS

ZIP CODE 64138
9100 Kirby Frances © 966-8685
9120 Ross John 763-5365
9121 Reardon Eug F © 763-5365
E 92D ST INTERSECTS
9201 Williams Don R © 765-1966
9207 Stubbs Edna M © 763-0744
9211\*Spohn Bill 765-3628
9215 Williams Forrest G © 763-9421
9216 Empson Gevane © 966-8151
9219 Kirkman Walter S © 763-7322
9220 Irvin Alvis F © 761-4892
9221\*Lybarger Ronald
9300 Parr Paul I. © 761-4446
9301 Brewer O G © 763-3275
9304\*Van Hoozer Jack 763-4741 9301 Brewer O G ⊚ 763-3275 9304★Van Hoozer Jack 763-4741 9322 White Dennis 9328 Long Virginia E ⊚ 761-1030 9330 Thacker Wm R ⊚ 761-7631 9331 Mackey Kenneth 761-4954 9332 Rice Genevieve Mrs ⊚ 761-7421 E BANNISTER RD INTERSECTS

ZIP CODE 64152
7509 Marrero John J ©
7513 Modrcin Ida Mrs ©
7514 Hilton Donald W © 741-0543
7515 \*Armentrout Donald © 741-9354
7517 Knouse Craig © 587-8179
NW 75TH TER INTERSECTS

SUMMIT ST -FROM 800 W 10TH S

ZIP CODE 64105 W 12TH INTERSECTS W 13TH INTERSECTS W 131H INTERSECTS 1308 Vacant 1312 Sisco Elmer W 14TH INTERSECTS ZIP CODE 64108 S 16TH INTERSECTS S 16TH INTERSECTS
1613 Gonzolas Paul 842-1670
1614 No Return
1615 Monger Joy 471-4154
1616 Garcia Nicholas 421-5080
1617★Salcido Olivia
Bsmt★Coria Alina
1618★Rivera Carmen
1622 Church Of God Of Prophecy
1625 Rea Venancio ⊚ 471-4852
1626 Cacillo Impacio ⊚ 471-4852

1626 Castillo Ignacio © 471-6305 1628 Vacant 1630 Croney Noll E 474-3083

1631 ★Cervantes Miguel 1633 Vacant 1638 Comez John M ◎ 471-3027 1642 Morales Juan ◎ 421-3996 1644 Allen John E ⑨ 221-3380 1645 Dobbin Danl

1646 Vacant 1647 Bales Lenord 842-0695 1648 Vacant 1649 Hatchel Wilburt L 471-1729 1650 Hatfield Apartments 471-2865 1★Mauser Kenneth 2 Hatfield Herbert © 471-2865

2 Matter Herbert ©
3 Mattox Gene
4 Herrera Albert
5 Foster Emmit
6 Jennings Everett W
7 Vacant

7 Vacant
8 Shrimpskin
1657 Nipper Jesse T ⊚ 221-2966
1659 El Taquito restr 221-0247
1663 Westside Democratic Club 471-8814
Linda's Tavern 421-9684
1663½ ★Mc Donald Charles 471-4716

1667 Jingles Market 471-0450 1668 Vacant W 17TH INTERSECTS

w 1714 INTERESTS 1700 Spiritualistic Church 1700½ Vacant 1701 Flor De Mayo sls mexican prod 474-5113 1702 Wyatt Television serv & repr 842-4064

842-4064 1702½ Vacant 1704★Houston Mattie Rear★Cotrel Francis 1706 Madrigal Albert 471-4536 1710 Vacant 1710 Vacant 1711 Baron Distributing Co 1714 Contreras Victoria 1715 Wholesale Warehouse 221-9380

1718 ★ Mariedaughter P E 1718★Mariedaughter P E
1720 Vacant
1724 Aguilar Linda R ⊚ 471-3020
1726 Gabaree Clifton ⊚ 221-3947
1730 Valenzula Jesus J ⊚ 221-6497
1736 Seigel Mary D Mrs ⊚ 421-4993
1★Villanueva Genaro ⊚ 474-4637
1742 Rowland John ⊚
1745 Ruiz Genaro
1747 Apartments

1747 Apartments
Summit Apts 421-9648
101★Summit Grover 421-9648
203★Armstrong Joseph
202★Makley Frank
204★Tuller Wm
301★Chrisp Eldon
303★Wright Robt
1748 Quintero Conception O ② 221-0307
1752 Bryant Clifford E ③ 471-0537
W 18TH INTERSECTS
1810 Cabot Richd Clinic medical 471-0900
Cabot Richd Childrens Clinic
471-0626
1st Fl Carter Rhoda J Mrs 1747 Apartments

Cabot Richa Childrens Clinic
471-0626

1st Fl Carter Rhoda J Mrs
2d Fl\*Ruiz Ed 221-6471

1815\*Castilleja Bernie 421-4877

1817 Camareno Pascual ©

1819 Ramsey Wm A © 842-2651

1822 Pacheco Victoria Mrs © 474-4235

Zamora Rita 842-0630

Herrera Inez © 221-0644

1st Fl\*Bocanegra Gloria 842-2057

2d Fl Alvarez Victor

1835 Davis Lorraine V Mrs © 471-0152

1837 Van Dyke Elman © 421-5323

1936 Public Library (West Branch)
471-1591

West Side Community School

West Side Community School 421-1458 WEST 20TH ST INTERSECTS

W 20TH ST INTERSECTS 2004 Vacant 2d Fl Orozco John 421-0263 2d Fl Orozco John 421-0263 2006 Howlett Theresa ⊚ 221-8975 1st Fl\*Lopez Francisco 474-9515 2d Fl\*Palacio 2009 No Return (2009-2013) 2015 Medina Chris 474-9063 2017 Gonzales Eva Mrs ⊚ 2019 Parra Josephine © 842-8008 2020 Lopez Timotea T © 471-0445 Rear Lopez David 421-4308 2021 Apartments
1 Pantoja Helen Mrs
2 Vacant 4 Orozco Syvlia M 221-0889 STREET CONTINUED

4 Orozco Syvlia M 221-0889

STREET CONTINUED

2023 Vacant

2024 Meixueiro Fausto © 474-7273

2025 Sifuentes Gus V © 471-2038

1st Fl\*Macias Desidero

Bsmt Quijas Delfina Mrs

2029 Terraros Delores Mrs © 421-1128

2032 Avila Frank © 221-0959

2034 Apartments

Vacant

2035 Ibarra Angela © 474-8048

Corona Louis

2037 Vacant

W 21ST ST INTERSECTS

WEST PENNWAY INTERSECTS

2100 Penn Market 471-9175

2100 Penn Market 471-9175

2100 V₂ No Return

2108 Thornton Venus Mrs 421-3733

2112 Yerian Wm V © 842-6892

2116 Morales Geo ③ 421-5634

Calderon Jos 842-5462

2118 De Peralta Danl ©

Bsmt Vacant

1210 ★ Estavan Lupe

2122 Lopez John S ⑥ 842-9487

2124 Munoz Raymond V ⑥ 221-2869

2128 Arzola Robt

2130 Gomez Delores Mrs ⑥

21312 Lopez Genovebo 842-5197

2139 La Terraza Club non profit

recreation org 842-1624

2139 La Terraza Club non profit recreation org 842-1624 2141 Eltapatio Arcade amusement pl

2141 Eltapatio Arcade amusement pl.
474-8864
2143 El Tapatio restr 471-8926
W 23D STREET TRFWY INTERSECTS.
2301 Vacant
2301½\*Parra Robt H
2305 Zapien Raphael 221-9813
2305½\*Esteban Myrna
2307 Rivera Robt © 471-0950
2309 Rios Helen © 471-6008
2309½ Zapien Utimio 471-7897
1st Fl Sanchez Jesus © 221-7297
2d Fl Lozano Rafael 421-1229.

2d Fl Lozano Rafael 421-1229
2314 Vacant
2314½ Ramirez Bernardo
\*Cortes Enrique
\*Hernandez Tony
2316 Beam Construction Co 471-6282
2322 Thomas Wesley Garage 471-5933
Vacant

Vacant No Return 2324 Vacant

2324 Vacant
2326 No Return
2335 Chihuahua Mexican Restaurant
2337 Vacant
SOUTHWEST BLVD INTERSECTS
W 24TH ST INTERSECTS
2401 Gelco Rent-A-Car 474-4209
2405 Westside Employment & Training
Center 842-7262
2450 Industrial Bearing Transmission
471-6616

2450 Industrial Bearing Transmission
471-6616
2459 Eller Outdoor Advertising Co Of K C
421-5720
W 25TH ST INTERSECTS
2500 Realex Corporation export 842-8092
Bakan Plastics (Div Of Realex Corpo
842-8092
Real Kill household products
842-8092

842-8092

Florida Plastics (Corporate Ofc) 842-8092 2514 Home Of Tile Inc The mfrs 421-825 2516 Reavis Products Inc Co hand trucks 421-6751

Ulrich Arlon K tax serv 421-6332 2520 Vacant 2522 Vacant

2524 Honeybake Farms sandwich sup 474-6661

W 26TH INTERSECTS
W 27TH INTERSECTS
2802 Vacant
2804 Gomez Tony ©
2810 Guerra Gilbert E © 561-5150
2814 Vacant
2820 Garrie B

2810 Guerra Gilbert E © 561-5150
2814 Vacant
2820 Garcia Herman 531-7436
2824 Vovar Alfredo © 561-6936
2826 Vacant
Garcia Thos J 756-1221
2836 Morales Alfonso © 561-5923
2840 Ortiz Lou 753-4008
2842 Robles Carmen Mrs ©
2846 Ramirez Jesse R © 931-2076
2848 Batrez Victoria C Mrs © 561-6457
W 29TH INTERSECTS
PENNSYLVANIA VALLEY PL
2928 New Hope Baptist Church 531-2594
2932\*Carrillo Steve 753-0476
2936 Hergins Homer N © 561-7369
2938 Hernandez Esperanza Mrs 753-4551
3030 Taft Broadcasting Co 753-4567
W D A F Radio A M 753-4567

STATE LINE INTERSECTS

STRATHBURY AV N —FROM NW 64TH ST NORTH AND WEST

STRATHBURY ST N —FROM NW 56TH NORTH 5 WEST OF NW US

5614 \* Robinson J A © 741-4119 5615 Vacant 5616 \* Magruder Richard A 741-1792

5622 Wilson J K 741-1620
5623 Newmyer Doris R Mrs ⊚ 741-5259
5624 No Return
5625 Spotts James V 741-4324
5627\*Black Glenn W 741-1069
5629\*Oshaunesy R 741-2332
5631 Vacant
5633 Spencer Lloyd V ⊚ 741-2058
5635\*Robinson Robbie
N NORTHWOOD INTERSECTS

7318★Vargas Samuel ⊚
7324★Linam John H 587-1304
7400★Waakland Darrell R ⊚ 587-0678
7401★Watkins Robert R ⊚ 587-1439
7406★Johnson L J ⊚ 587-1989
7412 Ufferman Kenneth ⊚ 587-9120

STRUPWOOD CT —FROM 7100 GREGORY BLVD NORTH WEST

STUBBS RD —FROM 1 BLK NORTH OF E 92D SOUTH 2 EAST OF RAYTOWN RD

SUMMER ST NW —FROM NW 75TH ST TER NORTH TO BELVIDERE PKWY

000 8

\$4

8

TAK O SERVICE

CHE SUNG IN WALLE

LEGALS HANDLED **PROMPTLY** AND **CORRECTLY** 

CLASSIFIED

**OUR ADS** REALLY DO THE JOB

DIAL

254-8600 321 W. Lexington Ave. P.0. **Box 458** Independence.

Mo. 64051

**60** RETAIL LOCATIONS

1111 GRAND AVENUE

SHOPPING CENTERS

MOSELEY& COMPANY

"NOTHING BUT BUSINESS PROPERTIES"

2016 Vacant

1936 Public Library (West Branch)

W 20TH ST INTERSECTS 2004 Vacant 2005 Orozco John 421-0263

2017 Gonzales Eva Mrs ⊚ 2018 Mora

West High School 421-1458

2005 Orozco John 421-0263 2006 Howlett Carter E © 221-8975 2007 Lopez Robt 474-8304 Garcia Guadalupe V 221-7659 2009 Baldasso Louis R 2011 Hernandez Gregoria Mrs 421-6183 2013 Amador John © 421-4852 2014 No Return 2015★Alvarez Vince P ⊚ 421-7745 2016 Vacant

471-1591

**OFFICES** INDUSTRIAL SITES

TEL. (816) 842-7765

522

N STRATHBURY AV—Contd NW 64TH ST INTERSECTS 6400 Ford Albert E @ 741-4715 NW 64TH TER INTERSECTS 7401 No Return

0

## STRATHBURY ST N —FROM NW 56TH NORTH 5 WEST OF NW US HWY 71

ZIP CODE 64151
5601 \*Branson Michl W 587-0789
5602 Noble Tom 741-1925
5603 \*Wheat Steven M 587-8754
5604 \*Murphy Michl
5605 Asplund James E © 741-8862
5606 Vacant 5606 Vacant
5607 Asplund Fred E ⊚ 741-9342
Asplund Terry L
5608 Estrada Diana Mrs 741-4425
5609★Webb Richd E 741-0432
5610 Ewert Steph M ⊚ 587-8532
5611 Eller Roy J ⊚ 741-6775
5612★Mc Kahan Wm 587-9890
5613 Murphy Dennis K
5614 Vacant 5613 Murphy Dennis K
5614 Vacant
5615\*Dickey James D 587-8963
5616\*Colvin Phil
5617 Gerke David ⊚ 587-8417
5618 Kobos O S 741-8978
5619\*Dennis J F 741-2337
5620\*Graf Rita Mrs
5621 Smith Charles L 741-5015
5622 Vacant
5623 Newmyer Doris R Mrs ⊚ 741-5259
5624\*Pollard Willa B Mrs
5625\*Spotts James V 741-4324
5627 Griffin Franklin D
5629 O'Shaunesy Robt J ⊚ 741-2332
5631 Vacant
5633 No Return
5635\*Tobin Beverly E
N NORTHWOOD INTERSECTS

#### STRUPWOOD CT -FROM 7100 GREGORY BLVD NORTH WEST

ZIP CODE 64133 7101 White Fred © 7104 Mohammad Nathl 7108 Lewis Lawrence L © 358-0940 7112 Walker Odell © 358-3109 7117 Porter John W © 353-7117

# STUBBS RD —FROM 1 BLK NORTH OF E 92D SOUTH 2 EAST OF RAYTOWN RD

ZIP CODE 64138
9100 Evans Harold T Rev ◎ 763-4925
9120\*Donland Arth
9121 Reardon Eug F ◎ 763-5365
E 92D ST INTERSECTS
9201 Williams Don R ◎ 765-1966
9207 Stubbs Wm F Jr ◎ 763-0744
9211\*Spohn Dale ◎ 765-3628
9215 Williams Forrest G ◎ 763-9421
9216\*Williams Forrest G ◎ 763-9421
9216\*Williams Craig ◎
9219 Kirkman Walter S ◎ 763-7322
9220 Irvin Alvis F ◎ 761-4892
9221\*\*Sryan D ◎ 966-8163
9300 Parr Paul L ◎ 761-4446
9301 Brewer O G ◎ 763-3275
9304 Van Hoozer Claudell Mrs ◎
763-4741 ZIP CODE 64138 763-4741 9323 No Return 9323 No Return 9328 Long Virginia E ⊚ 761·1030 9330 Thacker Wm R ⊚ 761·7631 9331 Aulgur Robt F 763·1863 9332\*Rice Christopher ⊚ 761·7421 E BANNISTER RD INTERSECTS

## SUMMER ST NW -FROM NW 75TH ST TER NORTH TO BELVIDERE PKWY

ZIP CODE 64152 7509 Marrero John J © 741-4681 7513 Modrcin Ida Mrs © 7514 Hilton Donald W © 741-0543 7515 Armontrout Donald © 741-9354 7517 Knouse Craig © NW 75TH TER INTERSECTS

#### SUMMIT ST -FROM 800 W 10TH S

ZIP CODE 64105 W 12TH INTERSECTS W 13TH INTERSECTS Apartments
1 Vacant 2 Vacant 3 Vacant
4 Vacant
1312\*Bryant Wanda 471-1519
1316 Apartments 1330 Apartments
W 14TH INTERSECTS
ZIP CODE 64108
S 16TH INTERSECTS

1612 Swan Wanda Mrs 221-4578
1613 Wiese Henry S ⊚ 421-7465
1614 Nieto Frank S ⊚ 842-4581
1615★Facundo John 842-3498
1616★Garcia Nicholas
1617 No Return
Bsmt No Return Bant No Return
1618\*Tucker Russell

\*Jones Charles 474-4394

\*Lawrence Virgil 1621 Apartments
1622 Church Of God Of Prophecy
1625 Rea Venancio ⊚ 471-4852
1626 kRose David L ⊚ 474-6299 1628 Vacant 1629 Vacant 1629 Vacant
1630 Croney Jesse
1631 Renfro Stanley ⊚ 842-1849
1633★Schoettlin Fred 471-2439
★Bales Leonard F 842-4921
1638 Gomez John M ⊚ 471-3027
1642 Morales Juan ⊚ 421-3996
1644 Allen John E ⊚ 221-3380
1645 Vacant
Vacant Vacant No Return \*Crum Bill 1650 Hatfield Apartments 471-2865 1 Vacant 1b Chessari Sam 1 Volume

1 Volume

1 Volume

1 Volume

1 Volume

2 Hatfield Herbert 

3 Mattox Gene

4 Whittaker Helen M

5 Foster Emmett D

6 Jennings Everett W

7★Brile Anthony

8 Vacant

1657 Nipper Jesse T 221-2966

1659 Midwest Repair air reduction equip repr 471-4066

1663 Westside Democratic Club 471-8814

Linda's Tavern 421-9684

Membrillo Isodor 

1664 True's Tavern 471-5770

True's Tavern 471-5770

Vacant 1706 Killet Alice 471-6866 1710 Vacant

1730 Valenzula Jesus J

1730 Apartments
2 Vacant
1724 Aguilar Linda S © 471-3020
1726 Gabaree Charles L
1728 Hahn Fredk E

1736 Seigel Mary D Mrs @ 421-4993 1737 Apartments 1 Vacant 2 Vacant

3 Vacant
4 Vacant
4 Vacant
1740 Cecil Lester L ⊚ 421-2466
Hatchell Florence Mrs 471-1729
Hatchell Wilburt Jr 471-1729
1742★Rowland Dennis R 471-0119
1745 Almedo
1747 Apartments
Bsmt Albrbaugh Donald
201★Mondosa Oscar
203★Mondose Edw O
204 Tullar Wm C
205★Alumbaugh Don
301 Wilson Gene
302 Vacant
303★Stewart Kathy

302 Vacant
303 #Stewart Kathy
Bsmt Storeroom
1748 Quintero Manuel R © 221-0307
1752 Bryant Clifford E © 471-0537
W 18TH INTERSECTS

1st Fl Carter Rhoda J Mrs 2d Fl Mea Meredith 471-7254

2d Fl Mea Meredith 471-7254
1815 Vacant
1817 Camareno Pascual ©
1819 Ramsey Wm A © 842-2651
1822 Pacheco Victoria Mrs © 474-4235
Lopez Juan
1824 Vacant
Barrera Manuel M © 842-9547
1833 \*Santillian Adelle B
1835 Davis Lorraine V Mrs © 471-0152
1837 Van Dyke Elman © 421-5323

Cabot Richd Clinic medical 471-0900 Cabot Richd Childrens Clinic 471-0626

Vacant

1711 Vacant

2018 Mora
Bsmt Comacho Adolpho 842-7680
2019 Parra Adolph É ⊚ 842-8008
2020 Lopez Christopher V ⊚ 471-0445
Rear Lopez David 421-4308 2021 Apartments
1 Pantoja Helen Mrs 471-4441
2\*Alvarez Alf
3 Vacant o vacant
4\*Orozco Joseph 221-0889
STREET CONTINUED
2023\*Palacios Cassandra 474-3012
2024 Vacant
2025 Signatur 2025 Sifuentes Gus V @ 471-2038 2026 Mosqueda Primativo 471-4055 Rear Quijas Delfina Mrs 471-2556 Castilleja 2029 Terraros Delores Mrs @ 421-1128 2031 Vacant 2032 Avila Frank @ 221-0959 2 Avia Frank © 221-0959
4 Apartments
Union Cultural Mexicana Club club
421-7892
2 Silva Ysidoro 2 Shva Taldoro 3 Luis R R 471-9669 4 Vacant 5 Vacant 2035 Ibarra Angela @ 474-8048 \*Corona Louis @ 2037\*Sanchez Antonio @ 2039 Vacant 1664 True's Tavern 471-5770
1666 Vacant
1666 Vacant
1667 Jingles Market 471-0450
1668 Vacant
W 17TH INTERSECTS
1700 Spiritualistic Church
1700½ Brown Robt E 221-1960
1701 La Flor De Mayo sls mexican prod
474-5113 1702 Wyatt Television serv & repr 842-4064 1702½ Vacant 1704 Vacant Vacant K C Sign Supplies Inc 221-4126 Meixueiro Fausto J ⊚ 471-1798

6 Vacant

2039 Vacant
W 21ST ST INTERSECTS
WEST PENNWAY INTERSECTS
2100 Penn Market gro 471-9175
2100½★Villalobos Octavio 221-2371
2108 Thornton Venius Mrs 421-3733
2112 Yerian Wm V ⊚ 842-6892
2116 Martinez Joseph 2118 De Peralta Danl © Rear Vacant 120 ★ Estavan Lupe Mrs 221-8896 2122 Lopez John S ⊚ 842-9487 2124 Munoz Raymond V ⊚ 221-2869 2128 ★ Arzola Robt 2128\*Arzola Robt
2130 Gomez Delores Mrs © 221-8097
2132 Lopez Genovebo 842-5197
2139 U C M Auxiliary Corp non profit
recreation org 842-1624
2141 No Return
2142 Vocaturn 2143 Vacant
W 23D STREET TRFWY INTERSECTS W 23D STREET TRFWY INTERS: 2301 ★ Guerra Carmon E 2301 ★ Parra Robt H 474-9140 2303 Vacant 2303 ★ Harakas Petro 221-5036 2305 Zapien Raphael 221-9813 2305 ★ Calderon Joseph V 842-9004 2307 ★ Kerns Robt 221-0272 2309 Rios Helen © 471-6008 2309 ½ Zapien Utimio 471-7897 2311 Sanchez Jesus © 221-7297 Lozano Rafael 421-1229 2314 Vacant 2314 Vacant

2314 'A Ramirez Bernardo © 471-7125 Sanchez Jose 2316 Beam Construction Co 471-6282 2322 Esparza Andy Garage ∠ Esperza Andy Garage
Apartments
1★Esparza Carlos
2★Ezparza Andres C 471-3395
3 Vacant
4 Vacant
5 Vacant
4 Vacant 2324 Vacant 2326 Vacant 2326 Vacant
2335 Chihuahua Mexican Restaurant
2337 Vacant
SOUTHWEST BLVD INTERSECTS
W 24TH ST INTERSECTS
2401 Feld Rent-A-Car 474-4200
2405 Human Resources Employment &
Training Systems 842-7262
2450 Industrial Bearing Transmission
471-6616

471-6616

2459 Eller Outdoor Advertising Co Of K C 421-5720 W 25TH ST INTERSECTS

2500 Realex Corporation export 842-8092
Bakan Plastics (Div Of Realex Corp)
842-8092 Realkill household products 842-8092
Florida Plastics (Corporate Ofc)

842-8092
2514 Home Of Tile Inc The mfrs 421-6265
2516 No Return

Reavis Products Inc Co hand trucks
421-6751
Ulrich Arlon K tax serv 421-6332
2520 Pan Products Distributors Inc auto
sound equip als 421-4200
2522 Vacant

Honeybake Farms sandwich sup 474-6661

W 26TH INTERSECTS W 27TH INTERSECTS 2802 Liberty Arth @ 531-1018 2804 Gomez Tony @ 753-8497 2806 No Return 2804 Gomez Tony © 753-8497
2806 No Return
2808 Orozco Victor ©
2810 Vicencio Theresa Mrs © 561-9233
2814 Piseno Yolanda ©
2820 Esquivel Othelia Mrs 931-7655
2824 Tovar Alfredo © 561-6936
2826 Cabraro Robt
Vacant
28264 Vacant
28264 Vacant 28264 Vacant
2828 Aquino Senovia Mrs 931-3385
2836\*Morales Alfonso © 561-5923
2840\*Orosco Carman ©
2842 Robles Carmen Mrs ©
2842 Robles Carmen Mrs ©
2846 Ramirez Jesse R © 931-2078
2848 Batrez Victoria C Mrs © 561-6487
W 29TH INTERSECTS
PENNSYLVANIA VALLEY PL
2928 New Hore Bertist Church 531 9864

PENNSYLVANIA VALLEY PL
2928 New Hope Baptist Church 531-2594
2932 Reyes Vincent 931-0029
2936 Hergins Homer N © 561-7369
2938 Trujillo John
3030 Taft Broadcasting Co 753-4567
W D A F Radio 753-4567
W D A F-TV 753-4567
KARNES BLVD INTERSECTS

ZIP CODE 64111

211 CODE 64111
W 315T INTERSECTS
3112 Mendoza Dennis © 531-9176
3114 French Ralph
3116 Weeks Walter A © 753-1368
3118 Vacant 3118 Vacant 3120 Cedillo Jose P ⊚ 3124 Lopez Salvador ⊚ 753-7540 3128 Cendejas Consuelo ⊚ 931-2487 3132 Falcon Faraon ⊚ 561-8308 3144 Vacant Mc Afee James R 561-3178
3146★Cushing M ⊚ 931-4468
Zillner Kath Mrs 531-6478
W 32D INTERSECTS 3200 Wilkus Irene Mrs © 753-8486 3202 Lemos Julian © 531-0518 3206 Bailey Agnes M © 561-0888 3208 No Return 3210 x Carmona S 931-2698
3216 Acosta Francisco ©
3220 x Fernandez Marcelino © 753-4858 3230 Vacant 3232 Apartments 1\*White Juanita L 531-2749 2 No Return 3 No Return

4 Born Al 5 Vacant 3236 Tejeda Mary L Mrs © W 33D INTERSECTS 3312 Mc Crink J G 753-0669
3314 Reeves Lela Mrs ⊚ 753-6789
Heaton Jerry 561-3647
3316 Thomas Florence T Mrs 753-3895
★Hellwig David 531-6475
3319 Vacant Sullivan John J Jr @ 561-6975 Vacant Villa Ignacia Mrs ⊚ 931-0451 3324 Villa Igua. 3325 Apartments 1 Vacant Worman Vincent B 531-4680 Diemler Everett L 531-0785 Vacant 6 Guillermo Anthony

7 \*Forgey Ernest S Jr 8 Pecina Lucio 931-0844
STREET CONTINUED
3326 Kelley Leo J @ 931-6005
3327 Vacant 3327 Vacant 3329 Summit Washerette 753-9580 3332 Clune Peter F © 531-4350 3334 Puga Frank © 3336 Adams Della J Mrs © 561-3231 3340 Hendrikson Judy Mrs 3441 Barkley Michl 3344 De Weese Frances Mrs © 531-4972 3346 Vacant W 34TH INTERSECTS

3401 Iglesia Bautista Mexicana Church 561-5175 3409 No Return

Snow Larry 561-6378

Marshall Victor J 753-4823

\*Campbell Velta V

Merino

3411 Andres Manuel V

3415 Ortiz Sandra K

Franano Rose M Mrs @ 561-2098 3417 Shea John J @ 753-4529

HWY.

U.S.

K.C.,

Complete Savings and Loan Service

## SAFETY FEDERAL SAVINGS & LOAN ASSN.

910 Grand Av. ● 4800 Main St. ● 666 Red Bridge Road ● 3308 E. Linwood Blvd. ● 16300 E. 24 Hwy.

STRUPWOOD CT—Contd
7108★Lebis Lawrence ⊚ 358-0940
7112★Walker Odell ⊚ 358-3271
7117 Porter John W ⊚ 353-7117

STUBBS RD —FROM 1 BLK NORTH OF E 92D SOUTH 2 EAST OF RAYTOWN RD

ZIP CODE 64138 9100 Evans Harold T Rev ◎ 763-4925 9120★Snow Conrad W 763-2104 9121 Reardon Eug F ◎ 763-5365 E 92D ST INTERSECTS E 92D ST INTERSECTS
9201 ★ Mc Lain James R 761-5772
9207 Stubbs Wm F Jr ⊚ 763-0744
9211 Ideker Harvey W ⊚ 761-0593
9215 Williams Forrest G ⊚ 763-9421
9216 Empson Geuane D ⊙ 761-9748
9219 Kirkman Walter S ⊙ 763-7322
9220 Irvin Alvis F ⊙ 761-4892
9221 Martin Wm L ⊚ 763-6886
9300 Parr Paul L ⊚ 763-6886
9300 Parr Paul L ⊙ 761-4446
9301 Brewer O G ⊚ 763-3275
9304 Van Hoozer John J Jr ⊚ 763-4741
9323 Zion Raymond R ⊚ 761-4463
9328 Long Otis W ⊙ 761-1030
9330 Thacker Wm R ⊚ 761-7631
9331 ★Aulgur Robt F 736-1863
9332 Thacker Roxanne 765-2061
E BANNISTER RD INTERSECTS

SUMMER ST NW —FROM AVALON NORTHWEST 1 EAST OF NW CONGRESS AV

E BANNISTER RD INTERSECTS

ZIP CODE 64152 7509 Marrero John J ⊚ 741-4681 7513 Modrcin Ida Mrs ⊚ 7514 Hilton Donald W ⊚ 741-0543 7515 Armontrout Donald ⊚ 741-9354 7517★Knouse Craig ⊚

SUMMIT ST -FROM 800 W 10TH S

ZIP CODE 64105 W 12TH INTERSECTS W 13TH INTERSECTS 1215 Bee Line Services auto repr 842-5330 1308 Apartments 1 Ramirez Augusto H 842-6139

2\*Francisco Juan
3 Lamkey Chester O ⊚
1312\*Poole Chrisse Mrs 474-4694 1312 \*Poole Chrisse Mrs 474-4694
1316 Vacant (Apts 101-311)

1 Vacant
2 Vacant
3 Vacant
W 14TH INTERSECTS
ZIP CODE 64108
S 16TH INTERSECTS
1612 Nichols Donald 474-4445
1613 Wiese Henry S @ 421-7465
1614 Nieto Frank S @ 842-4581
1615 Cadogan Gary 842-0290
1616 Nobles J W Rev 454-5273
1617 Coria Celina
Bsmt Vacant
1618 No Return
1619 Vacant
1621 Apartments

1621 Apartments
1 Vacant
2\*Jones Charles 474-4394

3 Vacant 4★Gaston Ernest A 842-4330

4 ★ Gaston Ernest A 842-4330
1622 Church Of God Of Prophecy
1623 Shannon Opal Mrs
★ Spray Edna
6123 Vaughan Joe
1623 Westside Housing & Relocation
Center 474-6635
1625 Rea Venancio ② 471-4852
1626 Pruitt Vern A ③ 221-7048
Pruitt Ethel F ⑤ 471-7907
1627 Vacant
1628 Hahn Fred 221-7896
Harris Donald

Harris Donald 1629 Hanson Gordon @ 421-7662

1630 No Return
1631 Greer Ida Mrs ⊚ 421-3639
1633 Pelsor Hobert F 471-2439
★ Hockaday Bill
1635 Vacant
1637 ★ Roberts Bill
1638 Vacant

1638 Vacant Gomez John M 471-3027 1 Larabee Alvin 842-2644

1 Larabee Alvin 84 1★Larabee Ina 3★Larabee Russell 4★Barns Geo 5★Roberts Patsy Bsmt Vacant

A71-0900
Cabot Richd Club Clinic medical
471-0900
Cabot Richd Childrens Clinic
471-8280
1811 Carter Rhoda J Mrs 421-5938
Brumitt Richd E 421-5938
1815 Alvarez Rudolph ⊚ 221-3652
1811 ★Mea Meredith GR1-7254
1817 Camareno Pascual
1819 Ramsey Alva ⊚ 842-2651
1822★Pacheco Victoria Mrs 474-4235
Hutchings Frank
1824★Guilar Sadie
Barrera Manuel M ⊚ 842-9547
1833 Hernandez Hope Mrs 471-7820
1835 Davis Lorraine V Mrs ⊚ 471-0150
1837 Van Dyke Elman ⊚ 421-5323
1936 Public Library (West Branch)
471-1591
West High School 421-1458

1 Vacant
1b★Chessari Sam
2 Hatfield Herbert ⊚ 471-2865
3 Mattox Gene
4 Whittaker May
5★Foster Emmett D
6 Jennings Everett W
7 Vacant
8★Leeper Kenneth
Nipper Jesse T 221-2966 8★Leeper Kenneth
1657 Nipper Jesse T 221-2966
1659 Summit Outlet genl mdse 221-1858
1663 Westside Democratic Club 221-1392
Linda's Tavern 421-9684
1663½ Leber Wm L ⊚
1664 True's Tavern 471-5770
1666 Vacant

1642 Morales Juan ⊚ 421-3996 1644 Allen John E ⊚ 221-3380 1645 Vacant ★Kellerman Mary Mrs 1647 ★Hicks Mickey K 842-6231

★Renfro Dorothy ★Renfro Dorothy ★Renfro Stanley J 1649★Martin Mary 221-9021 1650 Hatfield Apartments 471-2865

Vacant

1648 Castro Tony

1 Vacant

16661/2 Vacant

1666½ Vacant
1667 Jingles Market 471-0450
1668 Graham Drug Co 471-6220
W 17TH INTERSECTS
1700 Spiritualistic Church
1700½ Vacant
1701 Vacant
1702 Wyatt Television serv & repr
842-4064
1702½ Jones Richd
1704 Jackson Turnie

1702½ Jones Richd
1704 Jackson Turnie

★Jacobus Robt
1706 Killet Alice 471-6866
1710★Garcia Nicholas

★Hernades Jesse
1711 Big Wash Coin Operated
Laundromat

Laundromat
1714 Medellin Victoria
1715 Kansas City Sign Supplies Inc
221-4126
1718 Meixueiro Fausto J @ 471-1798

1720 Apartments 1 Vacant

2 ★ Monarca Refugio 3 Vacant 4 Vacant

1724 Grammens Margt M Mrs ® 471-2127

471-2127
1726 Vacant
1728 ★ Clifford Roy
★ Donivan Martha E
★ Doudna Edw M
1730 ★ Swan Martha 421-0259
1735 William Jewell Baptist Church
842-7454
1736 Seizel Mary D Mrs ⊚ 421-4993

1736 Seigel Mary D Mrs © 421-4993 1737 Apartments

Apartments
1★Villanueva Yolanda O 471-1033
2 Ramirez John R 471-1033

Vacant Vacant 1740 Cecil Lester L @ 421-2466

1740 Cecil Lester L ⊚ 421-2466 Hatchell Florence Mrs 471-1729 1742 Behrbaum Lyle D ⊚ 471-7231 1745 Plunkett Wm H ⊚ 471-6108 1747★Wiseman Tricia Mrs 421-9648 103★Austin Earl 221-3949 203 ★ Sisney Hov

203★Sisney Hoy 204★Phillips Don 301★Wilson Gene 302★Gregg Olan 303★Fields Le Roy 304★Garcia Xavier

Bsmt Vacant 1748 Quintero Manuel R ⊚ 221-0307 1752 ★ Molina Valentine W 18TH INTERSECTS

1810 Cabot Richd Club Clinic medical 471-0900

W 20TH ST INTERSECTS 2004 Vacant 2005 Orozco John 2006 Orozco John 2006 Howlett Carter E ⊚ 221-8975 2007 ★ Lopez Timotea ⊚ 471-0445 2009 Baldasso Louis R 842-8231 2011 Hernandez Gregoria Mrs 421-6183 2013 Amador John ⊚ 421-4852 2013 Amador John © 421-4852
2014 Vacant
2015 Medina Augustin © 421-4853
2016 Newton Mary Mrs ©
2017 Gonzales Eva Mrs ©
2018 Vacant
Bsmt★Hernandez John
2019 Parra Adolph E © 842-8008
2020 Lopez Christopher V © 471-0445
Rear Lopez David 421-4308
2021 Apartments
1 Pantoja Helen Mrs 471-4441
2 Perez Greg
3 Vacant
4 Magana Salvadore 4 Magana Salvadore
STREET CONTINUED
2023 Hernandez Alex Jr
2024 Vacant 2025 Sifuentes Gus V @ 471-2038

2025 Situentes Gus V ⊚ 471-2038 2026 Castilleja Bernie M Rear Quijas Delfina Mrs 2029 Terraros Delores Mrs ⊚ 421-1128 2031 Folsom Joe R ⊚ 842-3556 2032 Avila Frank ⊚ 221-0959

2034 Apartments
Union Cultural Mexicana Club club
421-7892

Vacant 3 Vacant

4 Vacant 5 Vacant 6 Vacant

6 Vacant
2035 ★Ibarra A ⊚ 474-8048
2037 Sanchez Antonio E ⊚ 221-2639
2039 Vacant
W 21ST ST INTERSECTS
WEST PENNWAY INTERSECTS

west Fennway intersects 2100 Penn Market gro 471-9175 2100½ Gonzales Frances 2108★Thornton Venius Mrs 421-3733 2112 Yerian Wm V ⊚ 842-6892 2116 Martinez Joseph

2116 Martinez Joseph
2118 De Peralta Concepcion ⊚ 221-8976
Rear Vacant
2120 ★ Munoz John 221-1386
2122 Lopez John S 842-9487
2124 Munoz Raymond V ⊚ 221-2869

2124 Munoz Raymond V ⊚ 221-2869
2128 Garcia Irene Mrs 221-6598
2130 Gomez Albert ⊚ 221-8097
2132★Reyna Ganaro 221-0984
2139 U C M Auxiliary Corp non profit recreation org 842-1624
2141 United Culture Mexican Credit Union loans and shares 842-7719
2143 Vacant
W 23D STREET TRFWY INTERSECTS
2301 Westside Model Cities Planning Acon

W 23D STREET TREWY INTERSECTS 2301 Westside Model Cities Planning Assn Inc 421-0120 2301½ Parra Robt H 474-9140 2303 Westside Model Cities Planning Assn

2303 Westside Model Cities Planning Unit Ofc 2303 Neal James 474-9646 2305 Zapien Raphael 221-9813 2305 Calderon Joseph V 2307 Vacant 2309 Rios Gabriela Mrs © 471-6008

2309½ Zapien Utimio 471.7897 2311 Sanchez Jesus © 221.7297 Lozano Rafael 421.1229 2314 Vacant

23141/2 Gongalez Ron

2316 Mora Landis Contractors genl contractors 842-1892 2322 Hernandez Engine And Transmission Shop

Apartments

Vacant. 2 Vacant 3 Vacant 4 Vacant 5 Vacant

3 vacant 2324 Vacant 2326 Larry's Barber Shop 471-9862 2337 Human Resources Corp Center 842-7262 SOUTHWEST BLVD INTERSECTS

SOUTHWEST BLVD INTERSECTS
W 24TH ST INTERSECTS
2401 Feld Rent-A-Car 474-4200
2405 Feld Leasing Company Inc (License & Fuel Dept) 474-5113
2459 Eller Outdoor Advertising Co Of K C
421-5720
W 25TH ST INTERSECTS
2500 Realey Correction expect 843 2000

2500 Realex Corporation export 842-8092

Bakan Plastics (Div Of Realex Corp) 842-8092

Vacant 2514 Home Of Tile Inc The mfrs 421-6265

2516 Kansas City Ornamental Plaster & Stone Co 421-6751
Reavis Products Inc Co hand trucks 421-6751 Ulrich Arlon K tax serv 421-6332 2522 Vacant

W 26TH INTERSECTS W 27TH INTERSECTS W 27TH INTERSECTS
2802 Liberty Arth © 531-1018
2804 ★Chandler Margie © 753-8497
2806 Garcia Ignacio ©
2808 Orozco Victor ©
2810 Vicencio Theresa Mrs © 561-9293
2814 Piseno Rose © 931-6098
2820★Garcia Herman
2824 Tovar Alfredo © 561-6936
2826 Jones Letha F Mrs 931-8999
Vacant
2826½ Vacant
2828 Aquino Senovia Mrs 2826½ Vacant
2828 Aquino Senovia Mrs
2828½ Singleton Raymond L
Esparza Josephine
2836 Romero Thelma M ⊚ 531-3048
2840 Orozco Carmen ⊚
2842 Robles Carmen Mrs ⊚
2846 Ramirez Jesse R ⊚ 931-2078
2848 Batrez Victoria C Mrs ⊚ 561-6457
W 29TH INTERSECTS
PENNSYLVANIA VALLEY PL
2928 New Hope Baptist Church 531-2594

PENNSYLVANIA VALLEY PL 2928 New Hope Baptist Church 531-2594 2932 ★ Reyes Vincent 931-0029 2936 Vacant Hergins Homer N © 561-7369 2938 ★ Trujillo John 531-9159 2940 Vacant

2940 Vacant
3030 Taft Broadcasting Co 753-4567
W D A F Radio 753-4567
W D A F.TV 753-4567
3040 Signal Hill Standard Service gas sta
561-8480

KARNES BLVD INTERSECTS

ZIP CODE 64111 W 31ST INTERSECTS

3112 Mendoza Dennis © 531-9176

3114 No Return 3116 Weeks Walter A © 753-1368 3116 Weeks Walter A © 3118 Hernandez Jose M

3120 No Return

3120 No Return
3124 Lopez Salvador ⊚ 753-0370
3128 Cendejas Consuelo ⊚ 931-2487
3132 Falcon Faroan ⊚ 561-8308
3144 Karr Nancy I 561-1895
3146 Meek Thos W ⊚
Zillner Kath Mrs 531-6478
W 32D INTERSECTS
3200 Wilkus Irene Mrs ⊚ 753-8486
3202 Lemos Julian ⊚ 531-0518
3206 Bailey Agnes M Mrs ⊚ 561-0888
1stfl No Return
3210 Mosqueda Paul Jr 753-5074
3220 Vacant
3224 Vacant
3232 Apartments

3232 Apartments
1 White Juanita L 531-2749
2★Robertson Gail 531-5346
3 Vacant

4 Kates Dallas 5 Johnson Ethel 3236 Tejeda Louis © W 33D INTERSECTS

3307 Lutz & Sons Plumbing & Heating 931-6118

3309 Vacant 3312 Vacant 3313 Creative Decor home interior prod

3313 Creative Decor home interior proc mfg 561.2727

3314 Reeves Lela Mrs ⊚ 753-6789
Heaton Jerry 561.3647

3315 Shay Mabel G Mrs 753-4986
Marler Mattie E Mrs 561-7653
Lundy Mary 561-9874
Dupin Erma Mrs

3316 Thomas F T 753-3895

3317 Star Trophy Co unit ofc 931-4580

3319 Vacant

3319 Vacant 3320 Sullivan John J Jr ⊚ 561-6975

Vacant Villa Ignacia Mrs ⊚ 931-0451

3325 Apartments 1 Baez Jose C 2 Vacant

2 vacant 3 Worman Vincent B 531-4680 4 Diemler Everett L 531-0785 5★Baez Jose R 561-5543 6★Hernandez Andrew M 931-2924

8 Pecina Lucio 931-0844

## B&G M.B.I.C.D. INC. MANAGEMENT AND BUILDERS - BUYERS INVESTORS - DISTRIBUTORS



### RET Associates Inc.

Robert E. Turley President

Investments

#### Foreign and Local Income **Properties**

**Project** Coordinators

Phone AC 816 PLaza 3-3556

3725 Broadway Kansas City Mo., Zip Code 64111

> 1-2000 TErrace Tel.

KANSAS GITY, KANSAS 1927-1969—52 Years of Service

BANK

K

Ō

AL

INDUSTRI

Ave. Strong and 32nd ;



SUMMIT ST--CONTD

1706 WALTERS RITA S MRS
1710 CARCIA JOSE A @ 421-7829
1711 ECON-O-WASH LAUNDRY
1714 MEDELLIN TRINIDAD @
1715 KANSAS CITY SIGN SUPPLIES
1718 MENCLING FAUSTO J @
1720 CUBBERSON APARTMENTS
HAI-9263 APARTMENTS
HAI-9263 MYRTLE L MRS
1724 GRAFER DAVID @ GRI-2127
1726 GRAFER DAVID @ HAI-2127
1726 SLOAN ROBTE @ HAI-4209
1730 MICHAEL JOSEPH E HAI-4209
1730 MICHAEL JOSEPH E HAI-4209
1735 WILLIAM JEWELL BAPTIST
CHURCH VIZ-7454
1736 SEIGEL JOE HAI-4993
1737 SCHERAL REPAIR REPR SHOP
HAI-2466
CECIL LESTER L @ HAI-2466
HATCHEL FLORENCE MRS
GRI-1729
1745 PLUNKETT WM H @ GRI-0119
1745 PLUNKETT WM H @ GRI-0119
1745 PRAY EDDIE W HAI-9525
BSMT VACANT
1748 BAI-0307 MANUEL R @
BAI-0307 MANUEL R @ ---W 20TH ST INTERSECTS 2000 BONITA APARTMENTS 1 COMSTOCK GILBERT L 2 ORTIZ LOUIS G 3 GARCIA NICHOLAS 4 VACANT 4 VACANT
5 COMSTOCK JERRY R
2002 WATKINS MAY B W MRS
BSMT VACANT
2004 VACANT
2005 ORAZCO JOHN
2006 HOWLETT CARTER E ●
BAI-B975 2006 HOWLETT CARTER E BAI-8975
2007 LOPEZ RICHD
PAREDES MANUEL
2009 BALDASSO LOUIS R VI2-8231
2011 HERNANDEZ GREGORIA MRS
2013 AMADDR JUNA BHAI-4852
2014 MORGAN VANCE BAI-0465
JONES DRA MRS GRI-5690
2015 MEDINA AUGUSTIN HAI-4853
2016 NEWTON MARY MRS
2018 MARCUM LEE J
BSMT VACANT
2019 PARRA ADDLPH VIZ-8008
2020 LOPEZ CHRISTOPHER V GRI-0445
REAR GONZALEZ DON M
2021 APARTMENTS
1 CASTRO ANTONIA D MRS
2 VACANT
3 MC LAUGHLIN LARRY
VIZ-8753
4 VACANT
STREET CONTINUED
2023 VACANT 4 VACANT
STREET CONTINUED

2023 VACANT
2024 VACANT
2025 SIFUENTES GUS • GR1-2038
2026 MC DUFFIE HORACE •
HAI-8248

2029 TERRARDS DELORES MRS •
HAI-11128
2031 FORD ALBERT J • BAI-9187
2032 AVILLA FRANK • BAI-0959
2033 VACANT
2034 APARTMENTS
1 VACANT 4 GUMEZ ALBENT 5 NO RETURN 2324 SANCHEZ'S MARKET GPO HAI-8541 2326 LARRY'S BARBER SHOP 471-9862 2328 VACANT --SOUTHWEST BLVD INTERSECTS ---W 24TH ST INTERSECTS

VACANT VACANT TRAFFICWAY FOOD MART GRO JE1-6220 PEEVES LELA MRS ◆ PL3-6789 SHAY MABEL G MRS PL3-4986 MARLER MATTIE E MRS MARLER MATTIE E MRS LO1-7653 LUNDY MARY DUPIN ERMA MRS LO1-4368 THOMAS FLORENCE T MRS PL3-3895 CABLER PETER LO1-7749 PHANEUF EDW A

3317 STAR TROPHY CO UNIT OFC
3319-21 STAR TROPHY CO WEI-4580
3319 NEWCOMER ENTERPRISES CABT
COUNTERS & BAR TOPS
LOI-8199
3320 SULLIVAN JOHN J • LOI-6975
3323 VACANT COUNTERS 6 BAR TOPS
LO1-B199
3320 SULLIVAN JOHN J • LO1-6975
3323 VACANT
3324 VILLA SALVADOR •
3325 APARTHENTS
1 BAEZ JOSE C
2 VACANT
3 WORMAN VINCENT B JE1-4680
4 DIEMERE EVERETT L
JE1-0785
5 VACANT
6 REASON RUTH
7 VACANT
8 REINHARDT LURA
5TREET CONTINUED
3326 VACANT
3327 FRANK'S DE LUXE SANDWICH
CO WHOL JE1-5339
3329 SUMMIT WASHERTTE PL3-9580
3334 PUGA FRANK •
3334 PUGA FRANK •
L01-3231
3340 WUCIK STANLEY • JE1-0830
3341 DE WEESE FRANCES MRS •
JE1-4972
3346 NO RETURN 3346 NO RETURN
3416 INTERSECTS
3401 IGLESIA BAUTISTA MEXICANA
CHURCH LO1-5175
3409 STUEMMEL HANS G
3411 ANDRES MANUEL V
3415 CAVAZOS JOE G REV
FRANANO ROSE M MRS •
3417 SHEA JOHN J • PL3-4529
SMITH ARTH WEI-8514
3419 BARNES FRANCIS W •
PL3-8477
3421 HERZIG FRANK • L01-4493
3423 ELIAS WM • 531-8268
3425 BEBERMEYER JACK A •
WEI-0436 3455 BEBERMEYER JACK A • WEI-0436
3427 BARRY JAMES L • PL3-B320
3433 TRENT EDWARD J WEI-4391
3433A STALL ROBERTA
3435 HUTCHINSON WM + • L01-7607
3437 YOCKEY STEWART = •
L01-0640
3438 JDY BLANCHE M • L01-5357
3439 SPEAR LEWIS C •
3440 VACANT
3441 VACANT
3444 VACANT
3444 LONALDSON BERTHA J MRS •
L01-S038 3441 VACANT
3444 DONALDSON BERTHA J MRS •
L01-5038

---W 35TH ST INTERSECTS
3512 ALEXANDER FLORENCE E MRS
WE1-9741
3516 CRESTHAVEN CONVALESCENT
HOME WE1-4024
NOLSON RUBY
---W 36TH ST INTERSECTS
3600 ENDICOTT JOHN V • WE1-3192
3604 HOUCHEN JAMES V • L01-9840
3605 VALENTINE APARTMENTS
103 KARTRUDE CHARLES E •
WE1-8258
201 VACANT
202 THOMAS JAMES E •
PL3-1231
203 DESNOYER F
3607 APARTMENTS
102 WAY HAROLD WE1-5910
202 VACANT
301 VACANT
301 VACANT
303 VACANT
301 VACANT
303 VACANT
303 FARRAH MINNIE MRS WE1-3270
ILLILINGWORTH NAOMI
RUF DAVE JR WE1-4706
WHITE ESTHER MRS WE1-8980
3625 BROWN ERNEST A PL3-0573
KOEHLER CLAUDINE JE1-7899
WATSON EDITH
RUF DAVE JR WE1-4706
WHITE ESTHER MRS WE1-8980
3629 SMITH WM • L01-6683
NELSON EDITH MRS JE1-8129
MARS MARTON B L01-3783
GORHAM VERA L MRS WE1-4483
PEARMAN VIRGINIA L MRS
L01-8914
ALLGOOD WADE W L01-6449
---VALENTINE RO INTERSECTS
85MT VACANT
103 ATKINSON CATH E
101 WASMER THOMAS
102 HENDRICKSON GARY
103 ATKINSON CATH E
201 CREEK EVERETT G
202 TOMLIN JAMES R JE1-3075
204 BRISTON MARGUERITE E
201 CREEK EVERETT G
302 PICHER OATH
303 NO RETURN
303 NO RETURN
303 NO RETURN
304 VACANT
305 PILKINGON CARDLA B MRS
WE1-3788
202 KRAUSS BETTY L LEGAL
SWE1-753-8
202 KRAUSS BETTY L LEGAL
SWE1-753-8
204 GRANTHAM GARY B
WE1-6252 301 BUTONT DORA MRS
302 PICKARD M
3642 AMHERST APARTMENTS
103 PILKINGTON CAROLA B MPS
PL3-0940
104 GRANTHAM GARY B
WE1-6252
203 SHIELDS BLANCHE
WE1-0604
204 SEIFERT ROY R JE1-4622
303 ENRIGHT EDNA MRS
304 ANDREWS JOHN A MRS
304 ANDREWS JOHN A JE1-4628
3653 JE1-1065
3654 AYERS DICK G WE1-8050
3655 DOWNS MARGT H MRS JE1-5087
KING GEO B D JE1-6868
3653 JSSEN MAX C PL3-8130
3655 DOWNS MARGT H MRS JE1-5087
KING GEO B D JE1-6868
3657 DOWNS MARGT H MRS JE1-5087
KING GEO B D JE1-5087
3657 JORDAN FRED D
3658 ROANOKE COURT APARTMENTS
KUMPER INEZ JE1-7153
HENNESSY NELL M JE1-5057
BSMT JOLLIFF DEAN
3660 ROANOKE NURSING HOME
WE1-1019
3661 MC CARTER MARIE MRS
WE1-1019
3661 MC CARTER MARIE MRS
WE1-1019
3661 MC CARTER MARIE MRS
WE1-1268
WE1-1269
3663 LEE M FRANCES L01-3451
HODKINS ROSELEE PL3-6178
VAUGAUN STERLING D
JE1-1963
3667 BARGAR EUNYCE JE1-4538
HALL RUBY M MRS L01-7397
KECK MIAMMA C L01-4778
3667 DEUSER WALTER WE1-9015
HURLBERT DOROTHY WE1-3037

3669 ANDERSON MAYNARD L
PL3-7490
HORNE JESSIE W MRS
WE1-3495
SANSKA JIM WE1-7257
3671 SMITH RALPH L01-2629
GREENQUIST EDNA S JE1-9299
RITTER GEORGE WE1-6798
3673 WHEELER KAY WE1-0217
FYFE GRETA C MRS L01-6824
3675 BISWICK AMY JE1-7537
MC DADE MARJORIE MRS
JE1-7537
PARR LERDY JE1-5024
3677 PARR LERDY JE1-5024
3677 PARR LERDY JE1-5024
3679 PARR LERDY JE1-5024
3679 PARR LERDY JE1-5024
3679 PARR LERDY JE1-5024
3679 REEN VIVIAN M L01-7217
3681 HORCHER IRENE 931-2651
WISERNER ROSETTA 753-4858
FORD FRED W PL3-7124
3683 VALENTINE APARTMENTS
107 O'NEAL MARQUITA
107 O'NEAL MARQUITA
107 O'NEAL MARQUITA
107 O'NEAL MARQUITA
109 DINKLAGE MYRTLE M MRS
WE1-4166
201 KINNEY GEORGIA PL3-4254
203 PENISTON GRACE MRS
L01-6521
205 MC BRIDE ALBERTA H MRS
206 TERRY INA MRS L01-6082
207 JENREE M CORINNE MRS
JE1-4737
209 BRACKEEN TRUMAN
L01-1848
301 TOLLE THOS
303 REDDING JANE
305 BAUER G
306 TURNER EMILY M L01-1670
309 VACANT
3685 VALENTINE APARTMENTS
10 HACKBARTH MARY M
753-2730
101 HERRICK LORNA A MRS
WE1-4384
106 SCHAD MYRTLE J JE1-7543
108 SCOTT CLAUD JE1-5288
200 DAY GRACE L PL3-6896
202 SAMPSON EILEEN JE1-5022
204 VACANT
208 WEBSTER ETHEL M MRS
JE1-1736
300 CHANDLER MARY H
753-2088
300 CHANDLER MARY H
753-2088
300 CHANDLER MARY H
753-2088
304 JOHNSON DOROTHY
JE1-6806 CRETHEL M MR

1-1736
CHANDLER MARY H
753-2088
302 COMBS MICHAELENE H
WE1-8844
304 JUHNSON DOROTHY
JE1-6806
308 VACANT
10 ° CONNER THOS
2 MILKS ELLA MRS PL3-4970
3 STEINKIRCKNER R A
4 GERRITSEN LEONA M
WE1-3370
5 VACANT
7 VACANT
8 VACANT
9 VACANT
9 VACANT
125 ADKINS T 9 VACANT
25 ADKINS TERRI A 753-3473
29 MONTGOMERY L ROY
WE1-3082
31 HIGHLAND BRUCE
33 VACANT
35 OUDERKIRK LILA
39 ROBERTSON JESSAMINE
WE1-4897
3689 SUMMIT ARMS APARTMENTS
6 VACANT
10 CARPENTER LENA B
JE1-6012
20 LICHTY GRACE WE1-3504
21 FERGUSON VERA L WE1-6508
22 JONES HOWARD WE1-33453
23 ZURGA MARGT A MRS
JE1-3150
24 ZIMMERMAN R TOM
26 VACANT
27 PECK MARTHA L MRS
PL3-30676
28 WILEFORD MARGT MRS
JE1-0751
30 FRANKLYN JESSIE L
PL3-6130
32 HEYRMAN CATHERINE T MRS
34 VACANT
36 BENDERT MELBA L01-7720
37 LUNDELIUS MASON 531-7273
38 FRAZIER CATH MRS
JE1-6133
37H ST INTERSECTS
3700 APARTMENTS
1 MARSHALL ALYCE MR
2 KING BIRDIE B MRS
PL3-3589
3 SUTTON FLOY W WE1-2607
4 PIPER WAY
370 DURA BUSINESS MACHINES CO
MACKEY RAYMOND JE1-8296
3703 LA FRANCAISE BEAUTY SHOP
JE1-2944
3705 DURA BUSINESS MACHINES CO
1NC PL3-7778
3707 LAW ENFORCEMENT EQUIPMENT
CO POLICE EQUIP L01-3544
3708 APARTMENTS
101 HARTMAN HAP JE1-0103
102 NININGER MYRTLE B MRS
PL3-2230
103 NO RETURN
104 DAVIS N E
201 ANDERSON FLORA I
204 CASEY THAN SHOP
310 ANDERSON FLORA I
205 ANDERSON FLORA I
206 ANDERSON FLORA I
207 ANDERSON FLORA I
208 ANDERSON FLORA I
208 ANDERSON FLORA I
209 ANDERSON FLORA I
201 ANDERSON FLORA I
201 ANDERSON FLORA I
202 ANDERSON FLORA I
203 LABERT HELBA M JE1-3938
BSMT ENGLISH THELMA M JE1-3938
BSMT ENGLISH THELMA M JE1-3938
BSMT ENGLISH THELMA M JE1-3938
BSMT ENGLISH FARENCY WE1-1959
301 NO RE TURN
3713 WHITTIER PAPARTMENTS
BSMT ENGLISH RICHD
3713 WHITTIER APPARTMENTS
BSMT ENGLISH RICHD
3714 WASFIELD MARY
3713 WHITTIER APPARTMENTS
BSMT ENGLISH RICHD
101 PETERSON MARY E
WE1-7445
102 WILDERSON MARY E
201 MONSTIELD MARY
3713 WHITTIER APPARTMENTS
BSMT ENGLISH RICHD
101 PETERSON MARY E
201 MANSFIELD MARY
3713 WHITTIER APPARTMENTS
BSMT ENGLISH RICHD
101 PETERSON MARY E
201 MANSFIELD MARY
3713 WHITTIER APPARTMENTS 104 VACANT
201 MEYES IRIS A ME1-4583
202 KARYCKI STANLEY J
PL3-3225
203 SHAFFER MARVIN L
761-7814
204 TRUDEN JULIA JE1-7984
301 JACKS MARGUERITE MRS
JE1-2404

#### BARRET, FITCH, NORTH & CO.

Members New York Stock Exchange 1006 BALTIMORE AVE.

**INVESTMENT BANKERS — BROKERS** 

Offering a Complete Investment Service Stocks — Bonds — Mutual Funds

And Other Leading Stock Exchanges

PHONE GRAND 1-8600

SUMMIT—From 800 W 10th south beyond W 105 St ter (not open between ½ block south of W 11th and W 12th, between W 39th and W 43d, between W 39th and Westport rd changed to Waddell av between W 48th and W 49th St ter, between W 53t and W 52d, between W 63d and W Gregory blvd and between W 79th and W 80th)

of n and W BOth)
W 11th intersects
(Not open between 1/2 block south
of W 11th and W 12th)

W 12th intersects W 13th intersects

1305 Ladd Robt L 1307 Casey Claude △ BA 1-5498 Nicholson Dollie Mrs McLean Victor

Nicholson Dollie Mrs
McLean Victor
Tabres Jesse R
Hornback Loren
Brown Geo S \( \triangle \trian

Rees May Mrs & GR 1-1488 Masuch Lindy Snyder Geo S @ △ HA 1-7893 Frisbee O D Luna Ramon R

Δ HA 1-2798

1419 Green John P Λ BA 1-4682

1421 Medley Arth F

1422 Victen Cora E Mrs ⊚
Δ HA 1-7114

1423 Cook Bert E ⊚ trucking
Δ BA 1-9225

Kuhl Justine Δ GR 1-0861

Swarnes Alf

1424 Brace John M ⊚
Biggs Edgar C

1425 Coen Russell H ⊚ Δ BA 1-1247

1426 LeVon Ants

Biggs Edgar C

1425 Coen Russell H ⊕ △ BA 1-1247

1426 LeVon Apts

bent Alley Ralph

1 Cacek Dorsie △ HA 1-3989

2 Fox Dana D △ HA 1-4749

3 Clousson Martha

4 McWilliams

5 Coulter John

6 Jones Maudie C Mrs

7 Clemens Bud

8 Montgomery Mary

91 Calhas O Hla

10 Calhas O Hla

12 Whitehurch Clas B △ HA 1-3308

13 Balkley Sherman

15 Matzke Joe

16 Norris Rebeaca Mrs △ HA 1-7983

17 Johnson Leona

18 Bush J W

19 Fairchild Wm

20 Vacant

21 Todd Roy

22 Walton Ernest

23 McIntire Frank

24 Thomas Rosie

25 Penny C H

26 Martin Earl

27 Howard Thos

28 Jones John

THIS Eug
bant Vacant
1625 Rea Venancio (i) A GR 1-4852
1626 Pruitt Rose L Mrs (ii)
A GR 1-0178
Pruitt Ven A
1627 Robertson Howard (ii)
A 2-0071
1628 Carlew Munice E (iii)
A Hannon Bessle Mrs A VI 2-7014
1629 Hanson Geo
1630 Wilson John E (ii) hauling
A GR 1-6589
Wilson Gilbert
1631 Greer Homer
1633 Reedle Wilbur W (iii)
Frazier Edw L A HA 1-0573
Frazier Edw L A HA 1-0573 1631 Greer Homer
1633 Breeile Wilbur W ⊕ Δ HA 1-0573
Frazler Edw L Δ HA 1-0573
Frazler Edw L Δ HA 1-0573
1635 Watters Vernie ⊕
1637-39 Konsek Anna B Mrs
Δ GR 1-6258
Decker Phillip
Rogers Lucy M
Perdue E Virginia
Bailey Bennie
bant Rowland Ellen
1638 Gomez Bonny V ⊕ Δ GR 1-7464
1642 Gonez Bonny V ⊕ Δ GR 1-7464
1642 Gonez Bonny V ⊕ Δ GR 1-7464
1643 Gonez Bonny V ⊕ Δ GR 1-7464
1644 Alten John E ⊕ Δ BA 1-3380
1645 Shoftner Freeman Δ GR 1-4620
Kipn Irna
1647 Duffey Francis S Δ GR 1-5135
Dunean Gerirude Mrs
bonner Flegius Hillman P
Δ GR 1-4443
1648 Bond Class H ⊕ Δ GR 1-1170
Willis Albert tree tran
1649 Shoeffner Freeman Δ GR 1-4620
1651 McNeefy Albert Δ Δ GR 1-527
Belk Oliver W Δ GR 1-1284
1652 Smith Elsie Mrs ⊕ furn rms
Δ GR 1-8678
1653 Toyne Harry E ⊕
1657 Flowers Tonny ⊕ furn rms
Flowers Jas Δ HA 1-7244
1659 Hill Air Conditioning
Δ GR 1-1508
1662 Phillip's Dry Gds & Shoes
Δ HA 1-1008
1663 Neiderhoff Clyde Δ HA 1-9916
1663 Velzber Wm L
1666 True's Tavern Δ GR 1-9150
1666 Martin Grace H Δ GR 1-1527
Davis Ruby M Mrs Δ BA 1-9156
1666 Tys Market Δ GR 1-9252
1666 Graham Drug Co No 2
Δ GR 1-9423
1700 Phil's Cafe
1700 Phil's Cafe
1700 Phil's Cafe

A GR 1-9423

A GR 1-9423

1700 Phil's Cafe
1701-03 Excello Cicaners Δ HA 1-2151
1702 Wyatt Electric radio repr
Δ VI 2-4064
1702½ Evans Harold F
1704 Bingham Wm
McLain Wayne Δ BA 1-2127
1705 Emmett Wm furn rms Δ VI 2-8321
1706 Hill Bill
1710 Garcia Jos A Φ Δ GR 1-3898
1714 West Side Beauty Shop
Bravo Inaclo Δ BA 1-6851
1715 Kansas City Sign Supplies
Δ BA 1-4126
1718 Chavez Martin M Φ Δ HA 1-8278
1719 Casa De Rosa Hotel Apts
1 Qujas Vincent
2 Chaddock Rosella Mrs
bsmt Garcia Lola Mrs
bsm

2000-02 Bonita Apts 2000 Wilson Clyde W Taylor Thos 2002 Carmack Pauline Mrs bsmt Ambler Marion 2004 Harvey Anna Mrs 2005 Clavez Candido 2005 Vacant

2006 Howlett Carter E @ A GR 1-1389

2005 Vicami
2006 Vicami
2007 Vicami
2007 Vicami
2009 McKey Marion L
2011 Juarez Jos H ⊕ △ GR 1-0271
2011 Morgan Vance ⊕ △ BA 1-0465
2015 Garcia Henry △ HA 1-1487
2016 Newton Mary Mrs
2017 Molina Joel △ GR 1-4607
2018 Folsom Joe
bemt Hernandez Harry
2019 Parra Adolph ⊕ △ VI 2-8008
2020 Lopez Christopher ⊕ △ GR 1-1109
biant Espinosa Miguel △ BA 1-7946
rear Lopez David
2021 Rhodd Harvey △ BA 1-5071
2021 Rhodd Harvey △ BA 1-5071
2022 Alelson David R
rear Lopez David
2024 Alelson Bevid R
2025 Sifurnies Gis ⊕ △ GR 1-2038
2024 Alelson Boxid R
2025 Sifurnies Gis ⊕ △ GR 1-2038
2029 Jerrecos Augustin ⊕
2031 Cook Chas V ⊕ △ BA 1-4654
2032 Aguilar Alfonzo
2034 Agarthan
2035 Aguilar Alfonzo
2034 Agarthan
3 Fiedler Leatha Mrs △ HA 1-3617
4 Beaman Rolland H
5 Smith Chas
6 Vacant

Street continued
2035 Group Louis ⊕ △ GR 1-2886

6 Vacant Street continued 2035 Corona Louis (i) A GR 1-2886 2037 Sanchez Antonio (ii) 2039 Vacant

2037 Sanchez Antonio @
2039 Vacant

West Pennway intersects
2100 Penn Market gro Δ GR 1-9175
2100 V2Carter Harold Δ VI 2-1659
2100 V2 Rose Jas
2108 Yerlan A Guy @ Δ HA 1-1817
Roberts Laura Mrs
2112 Yerlan Wm V @ Δ VI 2-6892
2116 Martinez Jos @ Δ HA 1-5877
2118 dePeralta Concepiction
Δ BA 1-5658
2119-37 Shirley Apts
2119a Humphrey Pauline
2119b Simmons Omer
2119e Parksey John
2119d Harris John S
2120 Rodriquez Ignasio Δ HA 1-5962
2121a Vacant
2121b Bakr Otto
Rhea Anna Mrs

21216 Bakr Otto
Rhea Anna Mrs
Whitmore D
2121e Wilson John
2121d Ingram Virgil
2122 Lopez John S Φ Λ VI 2-6313
2123a Brown Harry E Λ VI 2-0774
2123b Sullivan Edgar
2123c Cammerlilo Manuel
Cass Kenneth
2123d Vacant
2124 Munoz Jose Φ Λ GR 1-2799
2125a Goins Martin
2125b Burch Frank
2125c Wood Alviba Λ BΛ 1-1252
2125d Vacant

2127a LaBella Anthony G
2127b Mays Robt
Marshall Adell
2127e Preston Wm
2127d Whitman Raymond
2128 Ortega Mercedes Mrs
Δ VI 2-7619
2129a Hunter Andrew H
2129b Priec Chas
2129c Cortez Ramon
2129d Ingram Virgil
Garcia Nick
2130 Gomez Albert ©
2131a Frisch David
2131b Vesigel Joe Δ HA 1-4993
2131c Wasson Harold
2131d Vacant
2132 Briseno Jesus © Δ GR 1-4758
2133a Gunter Kenneth D Δ VI 2-4498
2133a Gunter Kenneth D Δ VI 2-4498
2133b Webb Harold R
2135b Vacant
2135c Colstion Wm J
2135d Richardson Jas A
2137a Cordray Lovell C
2137 Vacant
2137c Morris Hugh Δ GR 1-7455
2137d Smith Vada Δ BA 1-6298
Street continued
2139 UCM Hall Δ VI 2-7719
UCM Credit Union Δ VI 2-7719
Union Cultural Mexiciana Club
Δ VI 2-9917
2141 Munoz Grocery Δ GR 1-8859
2143 Rodeo Club tavern Δ GR 1-9739
Δ VI 2-9917
2141 Munoz Grocery Δ GR 1-8859
2301 ½ Vacant
2305 ½ Vacant
2305 Vacant
2305 Vacant
2307 Rivera Ygnacio ⑥ Δ BA 1-7868
2309 Rios Babriela Mrs ⑥
Δ BR 1-6008
2311 Sanchez Jesus ⑥ Δ GR 1-1229
Lozano Rafael
2314 LaAurora Bakery Δ HA 1-9481
2314½ Gonzales Sylvia
2315 Anchez Jesus ⑥ Δ GR 1-1229
Lozano Rafael
2314 LaAurora Bakery Δ HA 1-9481
2314 ½ Gonzales Sylvia
315 Sanchez Jesus ⑥ Δ GR 1-1229
Lozano Rafael
2316 Cook D H West Side Fix-It cabt mkrs Δ GR 1-3873
rear Cook Delmar
2316½ Ramierez Jos R ⑥
2322 Apartments
1 Vacant
2 Molano Jose F
3 Vacant
4 Renfroe John
5 Vacant
6 Masson Jack C
Street continued
2324 Gabriel Clurs Δ GR 1-9420
Gabriel Lillian I Mrs
A GR 1-8892

5 Vatan.
6 Mason Jack C

Street continued
2324 Gabriel Clurs A GR 1-9420
Gabriel Lillian I Mrs
A GR 1-892
2326 Angel's Barber Shop
2328 Vacant

Southwest blvd intersects
W 24th intersects
- mark Leasing Corp

2328 Vacant

Southwest blvd intersects

W 24th intersects

A VI 2-5557

2459 General Outdoor Advertising

Co Inc Δ VA HA 1-5720

2500 Cook Chemical Co mfrs

Kan-Jax Co (ofc insecticides

Δ VI 2-8092

Real-Kill Co (Div of Cook Chemical Solvents Co (genl ofc)

mfrs Δ VI 2-8092

Bakan Plastics Inc Δ VI 2-8092

Chemical Solvents Co (genl ofc)

mfrs Δ VI 2-8092

2514 Slater Tile & Mantel Co

Δ HA 1-6265

2516 K C Ornamental Plaster &

Stone Co plaster ornaments

mfrs Δ HA 1-6751

Ulrich Arlon K bkpg serv

Δ HA 1-6332

Bradbury Gilhert V research eng

Δ HA 1-6332

Bradbury Gilhert V research eng

Δ HA 1-6364

2522 Freight Rate Service Co

Δ GR 1-6141

2524 Mosale Tile of Missouri

Δ GR 1-5826

2525 Armstrong Contracting & Supply

Corp insulation ΔVI 2-2991

2530 Schroeger Lena A Mrs @

Δ HA 1-0326

2534 Cano Pyro @

2536 Tejeda Luis @ Δ HA 1-2554

2538 Drees Lawrence J @ Δ BA 1-2046

2542 Percz Martin V Δ HA 1-7415

2544 Bennett A Claude @

Δ BA 1-9261

2550 Vacant

2550 Vacant

2600 Summit Market Δ VA 1-9177

W 26th intersects

2600 Summit Market Δ VA 1-9177

2600a Pena Albert F

2602 Lopez Florence
2602½Florez Veronica
2608 Knaus Frank ⊚ Δ LO 1-1448.

2610 Ramos Jesus W ⊚ Δ VA 1-0588

2614 Raya Clement Δ HA 1-3179

Andrede Jesse

**AUTOMOBILE CLUB OF MISSOURI** 

SERVICE AND PROTECTION FOR MOTORISTS WHO QUALIFY 2525 Gillham Rd. Call HArrison 1-4177



S. W. **NOGGLE** CO., INC. Supplies For

BAKERS CONFECTIONERS

ICE CREAM **MAKERS** 

**PUBLIC INSTITUTIONS** 

HOTEL AND RESTAURANT EQUIPMENT

OVEN EQUIPMENT AND **SUPPLIES** 

PHONE VICTOR 2-2698

5TH AND WASHINGTON



# RICH-CON Everything in HARDWARE

KELVINATOR DISTRIBUTORS

STATE LINE-Contd STATE LINE—Contd
4315 Needham Ida Mrs @
4317 Trinity Church of the
Nazarene.
4323 Burns John R
4325 ARichter Geo W @
4329 AWilliams Howard W
4333 Dushek Franklyn C @
4335 ACOX Edmond C @
4355 ACOX Edmond C @

Tresson Paul A
4339 Miller A E
4334 Maragala Leo M ②
4345 Wirth Jos
Forty-fourth intersects
4401 Molotsky Ely ③
4405 Alhenry Patk ③
4411 Misenhelter Edna B Mrs ③
4411 Misenhelter Edna B Mrs ③
4412 Misenhelter Edna B Mrs ③
4415 Lowery Clarence L ③
4419 Avincent Wm E ②
4421 Johnston Thos
4425 APeace John
4427 Spencer Sue A Mrs ③
4428 Young Anna J Mrs ③
4433 Agnasted John C
4435 Seigler John A
Forty-fifth intersects
4513 Ormsby Julia Mrs ③
4515 Gabrielson Wm ③
Wittse John
4517 Vacant
4519 McBratney Richd S ④
4623 Verstyn Jos
4525 AGood Erskin ④
4527 Aketcham Dale
Forty-sixth intersects
4607 AFoster Lee F ⑥
4613 Killingsworth Earl W ⑥
4633 Ogden Kenneth
4607 AFoster Lee F ⑥
4613 Killingsworth Earl W ⑥
4633 Ogden Kenneth
4605 Jacobson Edw C
Forty-seventh intersects
4800 Jenkins Wm W ⑥
Stockbauhr Albert
Harmon John W dairy
products
4802 Jenkins Elza E ⑥
AStewart Claude E
4806 Miller Lona White Mrs
4807 Meyers W C
4811 Brown Milton P
4817 AHays Myron E
4821 Vacant
Forty-ninth intersects
4901 AHeath Otho J ⑥
4914 Achristopher Hearne ⑥
491

5100 DeFord Dinwiddie W clng
Dlant
5111ΔNault Clifford A ®
5115ΔMoore Hugh C ®
5116 Westwood Dairy Store gro
5119ΔCamp Saml H ®
5120ΔGreen Parrott Inn restr
ΔDowd John B
Fifty-second intersects
5200ΔWalters Dean Service fill
sta

5301\(^2\)Mission Hills Country Club
Mission dr begins
5400\(^3\)Stote Arch B \(^0\)
5410\(^3\)Graham Edwin H \(^0\)
5440\(^3\)Shepard Clarence E \(^0\)

Fifty-fifth intersects
5530\Dicket Hiram S \( \bar{0} \)
5550\Dicket Walthall Damon \( \bar{0} \)

Fifty-sixth intersects
56004Conway Gerald G ©
56204Hellings Jas M ©
562204Hellings Jas M ©
57284Washburn F R ©
57204Cowden Geo R ©
57254Wolferman Fred ©
57404Kuhn Henry H ©

5740ΔKuhn Henry H 

Fifty-eighth intersects

5800ΔJones Lillian Mrs

5811ΔVardeman Alma Mrs 

5815ΔGordon Geo L 

5820ΔWarrick Dupuy G 

5825ΔBerger Homer H 

5840ΔGregg S Boone 

Fifty-ninth intersects

5916ΔMohr Paul M

5924\( \Delta\) Burns Linford V \( \text{\text{0}}\)
Stratford rd intersects
6024\( \text{\text{F}}\) Ford Ida C Mrs \( \text{\text{0}}\)
6025 Fiquet Louis A

Huntington rd intersects
6150\( \text{Calcase}\) And Ways Susan Mrs \( \text{\text{0}}\)
6550\( \text{Calcase}\) Hann Frank A \( \text{\text{0}}\)
7345\( \text{Calcase}\) Mathis Harold J \( \text{\text{0}}\)
7419 Vacant
7419 Vacant
7443\( \text{Calcase}\) Hickok Harrison S \( \text{\text{0}}\)
7444\( \text{Calcase}\) Hickok Harrison S \( \text{\text{0}}\)
7444\( \text{Calcase}\) Hickok Harrison S \( \text{\text{0}}\)
7500\( \text{Culcase}\) University of K C Golf
Club

Club

Club
Stewart Jack
Stewart Jack
T509 Kurzweil Floyd W
7701\[Delta Meadow Lake Riding Academy T723 Matthey Chas \( \emptysee \)
Ameadow Lake Riding Academy
7723 Matthey Chas \( \emptysee \)
Ameadow Lake Greenhouses
Seventy-ninth intersects
F022\[Delta Lectury se Julia Mrs
79221 Vacant
79221 Vacant
7923 Monahan Grover C
7941 Vacant
Fighty-first intersects
8141 Dunn John F chiropractor
8145\[Delta Johnston Louisa P \( \emptysee \)
8149\[Delta Heathman Homer V \( \emptysee \)

STEPTOE-(Changed to W 43d

STERLING PRICE AV—(Changed to W 53d)

STONE—From Dowden pl south two blocks, 2 east of N Mon-

STRATFORD RD — From W Fifty-ninth and Ward Park-way southwest across State Line to Oakwood rd (Mission Hills)

way southwest across State Line to Oakwood rd (Mission Hills)
1200AEddy Ned A
1206AKincaid Marvin B
1207ANotzon B A ®
1208AOppenheimer Geo ®
1211ACarpenter Emily K Mrs ®
1215ARobertson Earl E ®
1216ADowning Blatchford ®
1216ADowning Blatchford ®
1216AOcurtis Geo E ®
1221ACconnor John J ®
1224AChristopher Max A ®
1225AWoodbury Frank H ®
1225AWoodbury Frank H ®
1227 Vacant
1232AMurray Everett B ®
1241AChristopher Max A ®
1224AChristopher Max A ®
1225AWoodbury Frank H ®
1227 Vacant
1232AMurray Everett B ®
1241AChowles Howard Partin P ®
1245AWoods Robt P ®
1241AChowles Howard Partin P ®
1256ADavidson Hyman
1256ADavidson Hyman
1259ASmith Chester C ®
1262AHealey Michl J ®
1263ARoss Chas C ®
1263ARoss Chas C ®
1241ALuce Pauline M Mrs ®
1416AStewart Stanley G
1411AChieger Jack ©
1416AStewart Stanley G
1421ALuce Pauline M Mrs ®
1426APlickering Zoe C Mrs
1430ACasey Wm T
High dr intersects
1430ACasey Wm T
1500ABlack A Herbert @
1500ABlack A Herbert @
1500AGustafson Clarence W @
1516ASchopflin Helen Mrs @
1426ALINAN AV—(Changed to E
141th)

SULLIVAN AV-(Changed to E

SUMMIT—From 719 W Tenth south to E Eighty-third (From Thirty-ninth to Westport rd changed to Waddell av)

Thirty-ninth to Westport rechanged to Waddell av)

1003 Vacant
1005 Vacant
1007 Turner W Clyde
1009 Vacant
1011 Vest Della L Mrs
1015 Stengel Grant
Young Noah W
Dick Gerald R
Frame J Harry
bsmtAJones Maudie L
1017 Huff Eug S @
1025-31 Apartments
1025 Limerick Chester
ADeines Anna E Mrs mgr
Johnson Roy M
Duncan Harry I
1027 Reynolds Dorsey
Tatum Jas
Caldwell Thos C
Bickett Paul B
1028 Happy Grover C
1029 Peterson Carl
Kallas Louis
George Ludwig E
1031 Hinkel Seth L

Knight Carl
Dowell Jack
Owens Robt
Retheford Henry
Maisch Carl P
Cavender Geo
Bolle Henry
Simpson Virgil
Thompson Isaac
Cheek Harry
Dean Jas
Hunt Lionel
Simpson Michl

Hunt Lionel
Simpson Michl
Astewart John A
1036 Ferguson Ruth Mrs
Naughton Jas P
Dickerson Georgia Mrs
Watford Carl B
1100 Gladys Apts
ADavis Rose Mrs mgr
Fountain Alf N
Hickerson S Roy
bsmt Showalter Elinora Mrs
1102 Grandview Apts
Apartments:

1102 Grandview Apts
Apartments:
101\(\text{Alivers}\) Helen A Mrs mgr
102 Brown Eva Mrs
103 Miller Everett E
104 Coghill E S
201 Meade Albert G
202 Wallace John
203 Coleman Jas E
204 Pinkerman Russell
301 Hayes Geo
302 Beckham Floyd L
303 Vacant
401\(\text{Awadsworth}\) Perry D
402 Wadsworth Lawrence
403 Nelson Harry
404 Vacant
500 Sol Janitor

402 Wadsworth Lawrence
403 Nelson Harry
404 Vacant
bsmt Dyson Sol janitor
Street continued
1110 Wagner Geo

Twelfth intersects
1305-07 Cox Chas V furn rms
1308ΔTharp Anna Mrs
1309 Weisbrod Fred ②
1309½ Terrett Fred D
1311 Vacant
1312 McCabe Mary ③
1313ΔSullivan Mary M ④
1313ΔSullivan Mary M ①
1314 Star of Hope Temple
Spiritualist Church
1315 Vacant
1316 Westlake Hotel
1323 Stahl Ernest A
1327 Vacant
1330 Robertson Clara M Mrs
Fourteenth intersects
1400ΔTriple A Food Market
1400½ Kurtis Michi
1402 Hatchel Wilburt L
1405 Long Thos
Reischman John H
Hanley Carl O
rearAFord Ernest H
1408 Osborne Wm H
1410 Vacant
1411ΔLatham John C ③
1412 Vacant
1413ΔCollins Robt F

1411\(\Delta\)Latham John C \(\emptyrearrow\)
1412 Vacant
1413\(\Delta\)Collins Robt F
1415 Dennis Louis D \(\emptyrearrow\)
1417\(\Delta\)Morris Ambrose F \(\emptyrearrow\)
1418 Hunter David G \(\emptyrearrow\)
1419 Beaver Logan C
1421\(\Delta\)Mendenhall Geo W
1422 Kirkley R Meivin \(\emptyrearrow\)
1423 Cook Bert E
Little Louis
1424 Brace John M \(\emptyrearrow\)
1425 Lamberta Dominico \(\emptyrearrow\)
1426\(\Delta\)Lewaughn \(\Delta\)pts
4partments:

Apartments:
1 Matthews Gladys Mrs mgr
2 Vacant Backett Carl

Backett Carl
Bedenbender Irene
Mills Walter W
Carson Caid
Hurtt C Euell
Mitchell J J
Vacant
Vacant

10 Vacant
11 Cooley Alpha T
12 Vacant
13 Blakeley Sherman
14 Vacant
15 Bond Chas L
16 Maxwell Frank
17 Thomas Bernie
18 Newell Harry J
19 Francis Dale
20 Fisher Thos
21 Cook Ralph H
22 Getz Emma Mrs
23 Vacant
24 Slaton Herman J
25 Johnson Beulah Mi

24 Slaton Herman J
25 Johnson Beulah Mrs
26 Livingston G L
27 Neal Frank E
28 Stout Theo
29 Gibbons Helen
30 Anderson Alex J
31 Kurtze David E
bsmt McLaurian Thos
8treet continued
1427\(^2\)Moorhead Earl E @
1429\(^2\)Letcher Jack L
1431\(^2\)Goodell Louise Mrs @

SUMMIT—Contd rear Ward Henry Braden Mordica L 1432 Goodell Robt 1434 ACconey Jos P ® 1438-40 ASherman Wm W ®

**PHONE VICTOR 7600** 

furn rms

Sixteenth intersects

1603 Vacant

1604 Self Edwin J

1605 Bruno Saml shoe repr

1607 Walsh Wallace radio repr

1609 Vacant

1610 Medae Dillie Mrs @

1612 Sheehan Lawrence D

1613 Wiese Jas A

1614 Hayslip John W

1615 O'Bryan Ina Mrs

1616 Sheldon Fred

1617 Alrwin Ollie E

1618 Cecil Chas L

1619 ABrown Chas E

1620 AForeman Marion E

1621 Erwin Floyd

Walker Jas

Carpenter Acel A

1622 Church of God

1623 Large Anna Mrs furn rms

1625 ALittle Clara J Mrs

1626 APruitt Wm A @

1627 Martin Wm C

1628 ALynch John C @

1631 Enlow Archie W

1633 Bryant Mayme L @

1631 Bnlow Archie W

1633 Bryant Mayme L @

1635 Berrey Joel A

Toyne Ralph

bent Vacant

1637 Adcock Stanley H

Thompson Howard

1638 Woods Jos

1639 ACordova Jos L

AChernikoff Mayor

1642 Walker Lottie L Mrs

1644 Conner Wm H @

1645 Haas Albert J

Tooker Teresa Mrs

Griggs Mildred

ARedwine Hoilis

1646 Hixson Ray

1647 Bougher Albert L

AStretton Herbert

AScheetz John R

bent Lofil Phillips David T

bent Vacant

1649 ABougher Lon @

1650-52 ALogeman Geo

1651 Phillips David T

bent Vecant furn rms Sixteenth intersects 1603 Vacant

1659-E2\(\text{Logeman}\) Geo
1651 Phillips David T
bent Vacant
1653 Wise Aubrey
1657\(\text{Sharp}\) Albert \(\text{\text{\$\text{0}\$}}\)
1659\(\text{Apark}\) Reginald L
1661 Roark Reginald L used

1669ΔRoark Reginald L
1661 Roark Reginald L used
cars
1662 Wells Wm T dry gds
1663 Connor Gerald J beer
1663½ O'Connor Gerald J
1664ΔWonder Bar liquor
1666ΔWest Side Realty Co
ΔSheldon Hervey E dentist
ΔBishop John D
1667ΔChernikoff & Co
1668ΔGraham Drug Stores
Seventeenth intersects
1700ΔMabry Saml A phys
ΔMcDermit & Weise
billiards
Allison Clifford
Daugherty Edw G
1701-03ΔStern & Co dry gds
1702ΔPlayer Roscoe C jwlr
1704ΔMossom Marie Mrs ⑥
1705ΔHerring Lon furn rms
1706ΔBuckley Edw M ⑨ plmbr
1710 Molineux Jos W
1713 Summit Theatre
1714ΔAnderson Andrew ⑩
1715 Coffey Vlasta Mrs confr
1718ΔPardue E G ⑩
1719ΔBoener John B ⑩ furn
rins
1700 Cole Winford

1718ΔPardue E G ®
1719ΔPardue E G ®
1719ΔPacener John B ® furn
rms
1720 Tole Winford
1721 Vacant
1724 Grammens Edw ®
1726ΔLarkin John B ®
ΔFlahive Thos P
1728 Wilson Hazel E Mrs
1729ΔRowden Wm C
1731 Wright Sarah Mrs
VanHorn Ralph D
1735 Jewell Wm Baptist Church
1736 Bruno Sami
1737ΔPhares Jos
1740 Baker Geo
1742 Driver Anna Mrs
1745ΔReber Clara A Mrs ®
1747 Williams Elsie Mrs
Dern Geo ®
1748ΔPope Lula M Mrs ®
1752 Poland Wm H ®
Eighteenth intersects
1800 Vacant

1800 Vacant 1800 Vacant
1802 Vacant
1804 Vacant
1806 McCampbell Otis
1811AWhite Carrie H Mrs
Hinecker Rex
1815 Hamby Gus ©
1817 Kronar Tillie furn rms
1819ACuningham Mary I Mrs

#### REEDER **INSURANCE AGENCY**

"The Agency Known for Its Friendly Service"

Save 25% on Your Fire Windstorm and Automobile Insurance

1009 **Baltimoré** Avenue

TELEPHONE VICTOR 2608

Paper BOOK Ruler MANUFACTURERS W ercla" Binding **LOOSI** 

DERS

## MORTGAGE LOANS TEL. HARRISON 1311 1 - INSURANCE MANAGED œ | REALT RENTALS ESTATES N = 6 ш ESTATE — LONG BLDG. ☎. 6 ينا ¥

#### E. F. PIERSON & CO. **INSURANCE** Automobile Bonds Liability Compen-

#### Accident ٠ REAL **ESTATE**

sation Burglary Life

Sales Rentals Loans Leases Appraisals Property Management

311 COMMERCE BUILDING K. C., MO.

HA. 6717

Kansas City, Mo.

1101 McGEE NORTH - MEHORNAY VICTOR 3366 FURNITURE COMPANY

"Everything for Everyroom in Everybome!"

**EASY TERMS!** 

Liberal Trade-Ins!

**EASY TERMS!** SUMMIT—Contd
1822 Wall John R
ΔKranichfield Andrew H
1824 Sheahan Nora
Fiedler Leatha Mrs
Hosey Albert H
1833 Garcia Rafael
1835ΔHickey Jennie M Mrs
1837 Arnold Tandy J
nw cor TwentiethΔWest Junior
High School
ΔPublic Library (West Br)
Twentieth intersects High School
APublic Library (West Br)

Twentieth intersects

2000-22 Bonita Apts
2000-22 Bonita Apts
2000-24 H contr
Beach Gilbert
VanDolah Floyd
bent Lewis Arth janitor
2002 Masters Dessa Mrs
ASpyres Claude E
Stevens Earl F
2004 Tinsley Marshall
2005 Shappell John J
Bennett Whorton N
2006 Smith Harvey S @
2007 Canning Francis O @
2007 Canning Francis O @
2009 Duff Margt Mrs
2011 Rogers Chas B @
2013 Laughrey Clyde
2014 Beades Wm @
Terrell Wolford C
2016 Graham Edw @
2016 Newton Mary E Mrs @
2017AYoung Jos K
Root Jas A
2018 Clay Lawson @
2019 Wagner Edw G
2020 Baker Hess
2021 Whitaker Edw L
AKnapp Jess G
2023 Paul John K
Trehilcott Wm jr
2024 Scruggs A Jennie Mrs @
2026 Crow Roxie Mrs
2026 Crow Roxie Mrs
2027 Haggard Robt E
2030 Vacant
2031ARobertson John
2022AHardin Jas E clnr 2029 Haggard Robt E
2030 Vacant
2031\(^{\text{Acobertson}}\) John
2032\(^{\text{Acobertson}}\) John
2032\(^{\text{Acobertson}}\) John
2033 Gentry Frank
2034 Stiles E Paul
Orahood Etta M Mrs
Kincaide Kenneth
Carey John
Ketter Louis
2035 Loomis Raymond H
Cook Martha E Mrs
2037 Wood Jas A
Stand Berne S Mrs

Twenty-first intersects
West Pennway intersects
2100\(^{\text{Acober Color Note The Note The

2100 A Oglivie Pharmacy A Dicuss Cleo AShenk Ethel Mrs
2106 Kee Anth
2108 A Verian Emma J Mrs ©
2112 Yerian W Verle
2116 Conway Stella N Mrs A VanCamp Jerry F
2118 Ramirez Jos R
2119-3 Terminal Block Apts
2119a Bloom Wm
2119b Mattson Jack
2119a Bloom Wm
2119b Mattson Jack
2119c A Kunz Ruth Mrs
2119d Lehmer Richd A
Watkins Stanley
2120 Rhodes Elmer L
2121a Barlow Freda Mrs
2121b Holiman M Elbert
2121c Vacant
2121c Vacant
2121d Sinclair May
2122 A Lopez John ©
2123a Remley Jas
2123b Vacant
2123b Vacant
2123c Smith Clyde
2123d Nichols Matilda Mrs
2124 Carreon Carlos Rev
2125c Wood Patk
2125c Wood Patk
2125c Wood Patk
2125d Vacant
2127a A Hammack Geo
Hammack Mary Mrs mgr
Office of Apts
2127b Hearn Lonnie E
Elliott Benj
2127c Whitacre Eug K
2127d Taylor Chas M
Valdepena Bernard
2128A Frogue Arth J ©
2129a Estes Harold
2129b Pearson Geo E
Winterhalter G Wm
2129c Grubb Jos W
2131b Moore Laura Mrs
2131c Wood Russell W
2131a Davis Ray V
2131b Moore Laura Mrs
2131c Wood Russell W
2133b Farrow Henry
2133b Farrow Henry
2133c King Elbert B
2133d Turner Maggie V Mrs
2135b Vacant
2135c Vacant
2135c Vacant
2135c Vacant

2137a Cates Zelpha Mrs
Cavner Frances M Mrs
Estes Clyde
2137b Bresnahan Jas
2137c Smith Ella Mrs
2137d Newhouse Robt
2139\(\Delta\) Swedish N N & E Hall
Facklan Independent Order
of Vasa
Astrid Independent Order
of Svitiob
Danish Brotherhood
Danish Brotherhood
Winnekee Council of Pocahontas

hontas
Thowald Independent Order of Vikings
Swedish Pioneer Society of K C

der of Vikings
Swedish Pioneer Society of
K C
Gotha Independent Order
of Svitiob
K C Lodge No 220 (O of
R M)
Nytta Noje & Enighet
Lodge
Brotherhood of Locomotive
Engineers No 824
Brotherhood of Locomotive
Firemen & Enginemen
Roanoke Lodge No 692
Brotherhood of Railway
Trainmen No 732
Brotherhood of Railway
Carmen No 439
Royal Neighbors
Brotherhood of Railway
Firemen & Eng No 231
Vacant

2141 Vacant 2143 Vacant

yards
Twenty-fifth intersects
2516\( \) C Ornamental Plaster &
Stone Co
\( \) Slater Tile & Mantel Co
\( \) ABradbury Gilbert V
research eng
252\( \) C Shelmandine Pauline \( \) Mrs
2524 Gilbern \( \) Ars

2520JSneimandine Pauline Mrs 2524 Gibson Asa 2525 Vacant 2526 Groom Cecil E 2527 Daws Dallas H @ 2529 Wilborn Andrew D 2530ASchroeger Lena A Mrs @ 2532AStromer Wm @

2530∆Schroeger Lena A Mrs
2532∆Stromer Wm ⊕
2533 Vacant
2534 Magnuson Ernest F
2535 Mith Dennis G
2536∆Walsh Wm P
2537 Riggs Jos C
Hauber Josie E Mrs ⊕
2538∆Wallace Fred G
2538½ Walsh Wm F
2539 Fleming Patk J ⊕
2541 McCrary Herbert K
2542 Kupersmith Julius J ⊕
2541 McCrary Herbert K
2542 Kupersmith Julius J ⊕
2543 Williams Jas R
2544 Leftwich Frank
2545 Close Hubert
2546 Baker Frank W
2547 Beaman Amos W
2548 Rawson Orville B
Richardson Geo L
2549∆Kupersmith J J restr
2550½ Rounds Bert
Twenty-sixth interse

Bagby Wm R

2550½ Rounds Bert

Twenty-sixth intersects
26002\( \text{Memsch} \) Antone gro
26002\( \text{Memsch} \) Antone gro
26002\( \text{Memsch} \) Accant
2610 Hicks Mollie Mrs
2614 Gomez Jos G
2616 Terrones Andreco
2618 Chagoyan Salvadore
26216 Fisher Robt L
\( \text{AMersch} \) Antone
2620 Fisher Robt L
2000 Hisher Robt L
2001 Knights of Columbus Hall
2628 White Thos T
2630 Knights of Columbus Hall
2635 K of C
McNellis Anthony J
2632\( \text{Memsch} \) Authory J
2632\( \text{ASullivan John J @ } \)
2636\( \text{AHeuser Herman J } \)
2640 Archer Geo R

2642 Worrel Albert H AGillam Geo A

Twenty-seventh interse

2700 Lacey Augusta C Mrs

2704\(^\text{Newby}\) Chas E @

2706 Thompson Ray W

2708 Hawkins Geo C

2710 Davenport Edgar B

2712 Miles Russell W

2714 Nolan Ann Mrs

2716 Kelley Jas J

2718 Davis Edgar J

27120\(^\text{Weaver John E}\)

27220\(^\text{Weaver John E}\)

27224 Vaughan Roy E @

2728 Vacant

2730 Laird Albert E

\(^\text{ABoyer Carrie E Mrs}\)

2734 \(^\text{Vacant}\)

2736 Brittain Ora H

2736 Brittain Ora H

2738 Vacant

2740\(^\text{MmcDonnell Alex J}\)

Watts John J

2742\(^\text{MmcDonnell Mayme Alale Edgar E}\)

bomt Collins Myytle Mrs

Twenty-eighth interse Twenty-seventh intersects

Twenty-eighth intersects

Twenty-eighth inte

2802 Liberty Arth R

2804 Kreisel Herman L

2806 Vacant

2808 Moran Frank P ©

2810 Pickett Michi J ©

2812 AHeinze Jos E

ABarron Marie Mrs

2814 Lynch Jas W

2826 Qualis Ershel D

2828 Clarkson Ella Mrs

Rothberger Leo A

2836 ABrown Roy

2840 Brown Norman

2842 APatterson Earl ©

2844 Wright Mary E Mrs

2846 Bolin Strother D

2846 Vacant

2848 Martin Etta J Mrs

2848 Martin Etta J Mrs

2850 ½ Reed John L

Twenty-ninth inte

Twenty-ninth intersects
2900\( \Delta \text{Stov}\_2 \) Reed John L

Twenty-ninth intersects
2900\( \Delta \text{Stov}\_1 \) Claude D \( \text{@ gro} \)
2901\( \Delta \text{Sthmidt Lena Mrs} \text{ \text{@ Brown Mary Mrs}} \)
2914\( \Delta \text{Stell Granville S} \text{ \text{@ 2919 Bibbs Alpha O}} \)
2921 Vacant
2925 Vacant
2925 Vacant
2927 Jackson Wilbur
2928 New Hope Missionary
Colored Baptist Church
2932\( \Delta \text{Briggs} \text{Wm H} \text{ \text{@ 0}} \)
2934 Ezell Wayman
2936 Williams Harvey A
2938 Boyd Chester L
2942\( \Delta \text{Hatcher Herbert T} \text{ \text{@ 0}} \)
2008 Vacant
3010 Lacy Chas
3040\( \Delta \text{Arrics blvd intersects} \)

3008 Vacant
3010 Lacy Chas
3040 Arvidson Harold B fill sta

Karnes blvd Intersects
31050 Alexidson Kath M Mrs (a)
31050 Alexidson Kath M Mrs (a)
31050 Alexidson Kath M Mrs (a)
31010 Alexidson Kath M Mrs (a)
31110 Alering J Carl
31110 Alering J Carl
31110 Alexidson Mrs (a)
31110 Alexidson Mrs (a)
31110 Alexidson Floyd L
3115 McIntyre Leo J (b)
3116 Kells Arth W
ASchwartz Esta Mrs
3117 Mageri John
3118 Acolgan Floyd L
3119 Alilier Evan E
31200 Mason Dica A Mrs (a)
31210 Alarson Hedda Mrs (a)
3122 Alarson Hedda Mrs (a)
3125 Colwell Geo R
3127 Alarks Harriett L Mrs (a)
3126 Alarson John J
3129 Alexidson John J
3132 Donaldson Ernest L (a)
3133 Alexidson Ernest L (a)
3133 Alexidson Michi J (a)
3134 Alexidson Michi J (a)
3141 Bishop Wm H
3143 Thompson Leroy (a)
3144 Murray John T (a)
3146 Aldolan Margt Mrs (a)
3203 Vacant
3204 Alare Wiley J (a)
3215-17 Moley's Apts
3215 Waters Wm A mgr
ABath Jos S
3216 Alareh Wiley J (a)
3217 Acaulfield Wm E
ASchwan Nannie G Mrs
Alynch Kathryn Mrs
3219 Dempsey Verne
3220 Alareh Prank (a)
3221 Alareh Prank (a)

3237AOrgan Jack C
3231 Vacant
3241 Vacant
3241 Vacant
3243 Huoni Mary E Mrs ②
3247ΔRoanoke Cleaners
Thirty-third Intersects
3301ΔStack's Pharmacy
3303ΔGodler Saml shoe repr
3305 Vacant
3307ΔLutz Wm Plumbing &
Heating Co
3309ΔFuller Cleaners
3311ΔTsugawa Seichi
3312ΔPalmer Bertha T Mrs ③
3311ΔTsugawa Seichi
3312ΔPalmer Bertha T Mrs ④
3316 Apartments
1 ΔBarthelson Hildur C mus
tchr
2 Cousins Harold
3 Plumberg Leo A
4 ΔGrooms Kath
3316ΔSmith Anna M ④ drsmkr
3317ΔJackson Estella M
ΔPetite Beauty Salon
319ΔMagee Electric Co
Morris Chas E barber
3320ΔSuilivan John J ⑥
3321ΔMartha Beauty Shop
3323 Graham Eva W Mgs
women's wear
Graham Chas E ⑥
3325 Apartments
1 Gavin John F
2ΔSegrist Urna F Mrs
3 Anderson Thos E
4 Ahlenstorf Roy
5 Nelson Oscar R
6 Rosenberg Elsie
7ΔHunt Birch
8 Chapman F G
8treet continued
3226ΔKelley Wm ⑥
3327ΔFletcher Ray A gro
3324Δashe Michl J ⑥
3334ΔAshe Michl J ⑥
3334ΔAshe Michl J ⑥
3334ΔAshe Michl J ⑥
3334ΔNurphy Jos W ⑥
3346ΔBurkhardt Edw A ⑥ phys
Thirty-fourth intersects
3401 Kearney Frank J
Smith Quantrell
3411 Vacant
3415ΔMullin Michl E ⑥
3419 Vacant
3415 Murphy Jos W ⑥
3346ABrink Eliz B
3417 Houlihan Edw J
ΔRing Robt E
3419 Vacant
3415 Murler Clarence L
3425 McConnell Harold S
3427 Cole Berla Mrs
343 Miller Clarence L
3435 Hart Cornelius A
ΔSheppard Robt W
3437ΔTobin Edw T ⑥
3438ΔHiggins May Mrs ⑥
3438ΔHiggins May Mrs ⑥
3434ΔHurgins May Mrs ⑥
3444ΔDonaldson John E ⑥
Thirty-fifth intersects
3414 Thoulihan Clarence H ⑥
3444ΔDonaldson John E ⑥
Thirty-fifth intersects
3414 Thoulihan Clarence H ⑥
3444ΔDonaldson John T ⑥

3512\Davis Dean T @
3516\Davis Dean T @
Thirty-sixth intersects

ne cor 36th Norman School
3605-07 Valentine Apts
Akaiser David D
Brooks Laura M Mrs
Sells Genevieve Mrs
3607\David Gilliat Ralph
AFleeman Pearl M Mrs
Asykes Geo B
Bennett Jas F
3617\David Vouart Harry A @
3621\David Evans Elijah J E @
3621\David Evans Elijah J E @
3623\David Farrah Wm Y
\[ \David AHObbs Zacheus A \]
\[ \David AHObbs Alenie Benj F \]
\[ \David Schik Harrison \]
\[ \David Williams Edgar B \]
\[ \David Avesecky Steph \]
\[ \David Gorham John F \]
\[ \begin{align\*} \David Benile Janitor \]
3636-38 Brighton Apts
\[ \David Apts Alteson Wilma \]
\[ \David Quackenboss F Wm \]
\[ \David Alteson Wilma \]
\[ \David Quackenboss F Wm \]
\[ \David Alteson Wilma \]
\[ \David Alteson

fur ca · 1113 ·

FURS OF DEPENDABLE QUALITY

SUMMIT—Contd 1426 LeVaughn Apts

SUMMIT—Contd

1426 LeVaughn Apts

Apartments:

1 Jackson Walker E 
3 Laird Theo
4 Price Frank
5 Dorsey Leo
6 Setarlee Fred
7 Roberts Louise
8 Mangio Nellie Mrs
9 Vacant
10 Kelly Lula Mrs
11 Fitzgerald Owen J
12 Vacant
13 Scott Edw
14 Vacant
15 Monger Thos
16 Vacant
17 Walls Roy
18 Lowman Robt
19 Vacant
20 Dudley Jack
21 Cook Ralph
22 Moss Clarence
23 Smith Mildred V
24 Slayton John
25 Maxadeen Chas
26 Brown Herschel
27 Blattman Homer
28 Morrison Wm
29 Cravens John

23 Smith Mildred V
24 Slayton John
25 Maxadeen Chas
26 Brown Herschel
27 Blattman Homer
28 Morrison Wm
29 Cravens John
30 Denton Jas E
31 Coen Robt D
bsmt Craig Erwin janitor
Street continued
1427 Moorehead Earl E ©
1429 Basta Michl
1431 Goodell Lou Mrs furn rms
1432 Fry Andrew
1432 Fry Andrew
1434 Cooney Jos P ®
1438 Sherman Wm W furn rms
1440 Plank Jack

Sixteenth intersects

Sixteenth intersects

Sixteenth intersects

Wall Mattie Mrs beauty

Shop

1604 Forrest Griss

1605 Vacant

1607 Hardin Jas E clnr

1609 Vacant

1610 Medae Dillie Mrs

1612 Sheehan Lawrence D

1614 Dellinger W F @

1615 Hurshey Steven A

1616 Sheahan Wm J

1617 Garnett David H @

1618 Grantham Jos F

1619 Nitchy Augusta H @

1620 Young Wm L

1621 Vacant

1622 Summit St M E Church

1623 Large Nannie Mrs furn

1624 Vacant

1625 Neitling Selina Mrs

1626 Pruitt Wm A

1627 Pruitt Harley H @

1628 Lynch John C

1629 Hanson Jas J @

1630 Peterson Albin E

1631 Beasley Gertrude @

1632 Morrison Bessie Mrs

1633 Green Cardia

1635 Lotz Elmer

1637 Davis A May Mrs

1638 Berger Anna C Mrs

1637 Bovis A May Mrs

1641 Murphy Wm V

1642 Scheetz John R

1644 Holloway Elmer R

1644 Holloway Elmer R

1645 Glass Maurice B

1646 Glass Maurice B

1647 Morrell Frank

1647 Morrell Frank

1648 Bell John C

1649 Beugher Lon @

1640 Crockett Marshall A

1641 Murphy Mr O

1642 Collins Birdie Mrs

1653 Bradfield W M @

1654 Vacant

1655 Clonnial Dining Room

1656 West Side Realty Co

1657 Sherlow A Sararath Sararath

1656 Coroder Clifton C drugs

1657 Moss Fred B gro

1650 Coroder Clifton C drugs

Seventeenth intersects
Graham Wm V drugs
Mabry S A phys
Mathews Frank
701-03 Stern & Co dry gds

1702 Player R C jwlr
1704 Mosson John B
1705 Spitzer Floyd furn rms
1706 Buckley E M @ plmbr
1710 Bayless Lewis E @
1714 Anderson Anderso @
1715 Summit Theatre
Summit Confy
1718 Pardue May Mrs @
1719 Boener John B @ furn
1718 Pardue May Mrs @

Summit Conty
1718 Pardue May Mrs ®
1719 Boener John B ® furn
1720 Williamson Ivan
1721 Vacant
1721 Vacant
1724 Gammens Edw ®
1725 McNulty H J
Clark Francis M
Larkin Maude E ®
1728 Hayslip John H
1729 Rowden W C
1731 Braden Hugh
Graham Ornan E
Letcher Jack S
1735 Jewell Wm Baptist Ch
1736 Williams John A
1737 Bodenhamer Harry E ®
Sandlin Jos
1740 Callison Chauncey S ®
rear Hill Mary J Mrs
1742 Holman Genamer Harry E
1742 Johnson Leonard W
1745 Reber Clara A Mrs ®
1744 Pope Lula M Mrs ®
1748 Pope Lula M Mrs ®
1890 Border John W
1890 Border John W
1802 Hildreth Carrie M Mrs
1804 Saunders Jas H
1806 McCampbell Otis
1811 White Carrie Mrs
Harris Clifford
1815 Hamby Gus ®
1817 Gilliland John E
1819 Vacant
1822 Wilkerson Myrtle M Mrs
1824 Duff Margt Mrs
Hovis Lowry
1833 Vacant
1835 Hickey Jennie M Mrs ®

1833 Vacant 1835 Hickev Jennie M Mrs @ 1837 Arnold Wm R 1839 Hasten Wm H nw cor Twentieth West Junior High School

High School

Twentieth intersects

2000-02 Bonita Apts
2000 Turley Robt H
Spurgin Walter E
2002 Doering Emil L
2004 Vacant
2005 Dodson Stella Mrs
Curts Bert H
2006 Smith Harvey S
2007 Canning Paul ©
2009 Wenne Edw
2010 Christian Jos
2011 Doyle Thos L
2013 Spaulding Frank
2014 Beades Wm ©
2015 Bolling Wm S
2016 Newton Mary E Mrs
2017 Hasenritter Grace Mrs

2016 Newton Mary E Mrs

2017 Hasenritter Grace Mrs
Eberhardt Earl D

2018 Clay Lawson ®
2019 Simpson Fred E
2020 Harris Lula Mrs
2021 Paul John P
2023 Young Jos K

2024 Bryant Gus
rear Cruggs Jennie A Mrs
2025 Hayward Jay T
2026 Crow Roxie Mrs ®
2027 Laughrey Clyde
2028 Davis Cornelia Mrs
2027 Laughrey Clyde
2028 Davis Cornelia Mrs
2029 Zito Jas S
2031 Ade Harry C
2022 Burke C Michl confr
2032% Vacant
2033 Bayless Lawrence C
2034 Misenhelter Emma Mrs
2035 Nichols Jas P
Heimovitch Morris ®
2035 Schwartz John
2037 Hammack Geo V ®
Wimmer Agnes Mrs
Ade Harry
Twenty-first intersect
West Pennway intersect

Ade Harry

Twenty-first intersects

West Pennway intersects

2100 Ogilvie Benj L drugs

2100 Renz Stacy

2106 Higgins Wm D

2108 Yerian Emma J Mrs ©

Yerian Arlie G

2110 Vacant

2112 Yerian W E

2118 Guerra Jos

2119-37 Terminal Block Apts

2119A Snyder Edw C

2119B Crandal Robt B

Terminal Block Apts—Contd
2119C Matthey Thos—M
Hankins Nathaniel B
2119D Warrenburg Wilton E
2120 Bates Jack L
Lauten Carl
2121B Young Paul
McGaughey Carl W
2121C Vacant
2121D Banning Eliz Mrs
2122 Bair Lester C
2123A Vacant
2123B Jones Clarence A
2123C Crabtree Marie Mrs
2124S Nagles Corbet A
2125E Nagles Corbet A
2125B Nagles Corbet A
2125C Vacant
2127B Armstrong Thos
2127B Armstrong Thos
2127C Cramer Wm H
2127D Vacant
2128 Frogue Arth J ©
2127B Cramel Wm H
2129D Bradley Wm H
2129D Bradley Wm H
2130D Staveley Robt E
2131A Brown Chas F
Turner Margt V Mrs
2131B Vacant
2131D Barnes Ray
Ewing Roy
Boren Jos
2132B Barnard Wm E ©
Bloom Oscar L
2133A Fitzgerald John
Hill Harry H
Chatham Jack
2133B Vacant
2133C Woodward Jas W
Taylor Ida Mrs
Thomas Glenn
2133D Mathews Ollie Mrs
Riedl John
2135A Adkins Frank L
Cate Zylpha Mrs
2135B Nickels Lodema Mrs
2135B Nickels Lodema Mrs
2137D Barnes Ray
2137A Ross Virginia Mrs
2137D Barnes Ray
2137A Ross Virginia Mrs
2137D Barnes Ray
2137A Ross Virginia Mrs
2137D Barnes Ray
2137B Smith Henry
2137C Bradley Nettie Mrs
Crumpacker Chas
2137D Hayes John C
2138 Rumbley John P
2139 Swedish N N & E Hall
Nytta Noje & Enighet
Society
211 Trabon R J gro
2121 Stainbrook Sherman
2314 Southwest Cleaners
2314 Survez Jusho
2315 Stainbrook Sherman
2314 Southwest Cleaners
2314 Survez Marshall R
2316 Vacant
2316 Vacant
2316 Vacant
2316 Vacant
2316 Vacant

2314 Southwest Cleaners 23144/Suarez Marshall R 2316 Vacant 2318 Vacant 2320 Vacant 2320 Vacant 2322 Sullivan Wm 2324 Beswick Harold 2d hd

furn Biechel N J barber

Vacant Southwest blvd intersects
Twenty-fourth intersects
2401 Barnett Fuel Co
O K Coal Co
American Fuel Co

American Fuel Co Liberty Coal Co People's Coal Co K C Power & Light Co yards 2435 K

Twenty-fifth intersects
2516 K C Ornamental Plaster
& Stone Co
Vermiculite Insulating Corp Slater Tile & Mantle Co whse

whise
Bradbury Gilbert V contr
Chrisman Jas W
Bowen Fred
Downey Fred
Groom Thos D
Wagner John E  $\frac{2520}{2524}$ 2525

Victor 1583 ROOFS OVERHAULED 1007 Waldheim

Fire, Plate Glass, ņ ٦٩

PHONES HARRISON 3441-3442 916 WALNUT ST. BLDG. R. FIDLAR, Branch I WRITING Bonds and Au Automobile

KANSAS CITY,

nch Manager

S

## Gescent Electrical Company

Phones VI 8002-8003 CONTRACTING ENGINEERS and Lighting Installations, Mo-tors, Supplies & Repairs.

808 Delaware St.

Gargotto Chas
O'Neill Jas J
Bishop J L
Johnson Bertha Mrs
Huff Eug S 1015 Huit Eugs
Vacant
McKimm Jas
Brown Claude L
Gabriel Alex
Lanning J
Lindahl Wm
O'Brien Myrtle M
Yingling Chas H
Harmon Berry
Boles Grace Mrs
Deines John J
Mosby Ernest
Mills Fred
Dobbins May
Jacoby John
Clark Daisy
Cole Eliz
Lynd Thos

Eleventh Intel 1024 Vacant 1025 1027 1028 Mrs 1029 1031 1034 1036 Eleventh Intersects Gladys Apts
Maloney J M
Pollock Willie Mrs
Lurker J P 1100 Lurker J P
Huntington Fred
Troxell Mary L
Kersey Mary L
Moore Jesse
Ott Roy
Edmond Paul
Brice Wm
Hill Hazel Mrs
Shelton Thos W
Grandview Apts  $\frac{1427}{1429}$ Apartments ents
Hart Ernest
Vacant
McAdoo Alva R
Taylor Frank
O'Brien H J
Vacant Ridenour Jas M Ridenour Jas M
McAdoo Fred
Gosney Josef
Winningham Char
Colvert A J
Allen C F
Carlyle Farris R
Vacant Chas 15 Johnson Andrew 16 Seaton Robt L 1110 Volbracht J P 1110½ Leonard Hazel Mrs Twelfth Intersects Tweitin Intersects

1221 Vacant
Thirteenth Intersects

1305-07 Chileut I Doolin
furn rms

1308 Rich Edw furn rms

1309 Oulrey Helen Mrs

1309 Vweisbrod Fred

1311 Weisbrod Fred

1312 McCabe Mary

1313 Sullivan Mary M

1314 Hart & Hart whse

1315 Brown Claude

1316 Riverview Hotel
Campbell Martha J
Mrs

1323 Jones Jos E Jones Jos E Hodgden Glenn R Conser Chas Plank John Ryan W J 1323 Plank John
Ryan W J
Counsell C M phys
Rex Bessie Mrs
Fourtethin Intersects
Asner Clarence gro Fourtesth intersects
1400 Maner Clarence gro
1400½ Williams Annie Mrs
1402 Hardin Jas E
1405 Chambers Clarence
Eatherton Harry E
1408 Paullin Nannie B Mrs
1410 Vacant
1411 Deem Wm J
1412 Hale Douglas C
1413 Carlson John
Downs John
1415 Kurzweil Mamie Mrs
1417 Morris Ambrose F
1418 Hunter D G
1419 Smith Arth
1421 Collins R F
1422 Kirley R M
1423 Williams John
Kelley Lucy
1424 Brace J M
1425 Dominico Lamberta
1426 Jackson Walker E

Apartments ents
Scannell Paul
Moore Edith
Epard Elberta
Nichols Gladys
Bangle Mike
Todd Paul 6 Todd Paul
7 Bowman Jos
8 Vinyard Ralph
9 Custer Martha
10 Biliman Henry
11 Smithers Theo
12 Brown J A
13 Lersman Raymond A Lersman Raymond Price Chas F Schraeder Claude Batman Hettie Passler Warren T Mackey Leo Vacant Vacant
Black Chester A
Vacant
Leonard Francis Stubblefield Clarence Snyder Frances Parker Bradley Vacant Cantrell Barbara Mrs MIS
28 Dowell Frank
29 Warnsfro Wm
30 Greenway Geo W
31 Heath Clarence R
bsmt Johnson Benj
Moorhead Earl
Van Deusen Millard A Van Deusen Miliard A O'Connor John Goodell Lou furn rms Wade Clara F Cooney Jos Sherman Wm W 1431 1432 1434 Sixteenth Intersects Vacant Roy Edgar E Zawada John Vacant 1603  $1604 \\ 1605$ 1607 1609 Whittington Joel C barber
Medae C E
Scott Albert D
Wiese J A
Dellinger W S 1610 1612 1613 1614 1615 1616 acant Sheahan Wm J Garnett D H Greene Scott W Luppens Francis  $\begin{smallmatrix} 1617\\1618\end{smallmatrix}$ 1619 Nitchy Augusta H Kessinger Nettie E Mrs Mrs
Garrett Chas H
Summit St M E
Church
Large Naunie Mrs
Cooper Lena
Snell Ralph
Andrews Delmer L
Moore Hub
Vacant
Pruitt W A
Higgins Jas
Wright J B
Lynch John C
Hanson Jas
Lower Flora G Mrs
Howell Clarence
Gardner Jas W
Shepherd Claude
Vacant 1621 1622 1624 1625 1626 1627 1630 1631 1632 1633 Vacant 1635 Jameson Jos F Worthen Horace 1637 McGriggs Stella Klifer Wm Butts B H Eman Delia Butts B H
Eman Delia
Robbins Sarah Mrs
Greer B H
Davis May
Lockhead Wm R
Faherty Henry
Scheetz J R
Lowe J W
Neal Waiter
Mitchell Clifford R
Black Orville
Black Wm O
Bosch Herman
Kaechele Geo M
Morrell Frank S
McDonald Jas A
Bougher H A
Murray Edw
Howard Daisy Mrs
Combs Granville 1639  $1641 \\ 1642$ 1646 1647 1648 1650

Grant Roy L
McMillan Mildred Mrs
Bradfield W M
Nichols F P
Sharp Albert
Hasson Allen L
Smith Morris G
Herman Robt L
Bridgeman Jesse E
Wells Wm T dry gds
Richardson Edw restr
Stone A C billiards
Lockhead Wm R
Bishop J D real est
Weinberg Grocery Co
No 8  $\frac{1651}{1652}$ 1659 1662 1663 1665 1666 1667 No 8 Hutchason Drug Co Burnworth Milo J dentist
Bailey J Gordon
chiropractor 1702 trist
Player Roscoe C
Goss Ellen
Buckley E M plmbr
Cobb J R furn rms
Summit Theater
Anderson Andrew
Thompson F E
Boener John B furn 1704 1705 1706 1710 1720  $\frac{1724}{1726}$ 1731 1735 1736 Silkenat Walter
Reber Frank
Pope Lula M Mrs
Bosch Herman
Myers Märgt Mrs
Dern Geo J
Poland W H
Duff J W 1745 1748 1747 1752

Seventeenth Intersects
Gratny's Pharmacy
Mabry S A phys
Loman John H
3 Stern Vic dry gds
Player R C optometrist Boener John B furn
rms
Dover Mattie E Mrs
Grammens Edw
McNulty H J
Mitchell Kathryn Mrs
Chrisman Chas W
Finney Fred
Wm Jewell Baptist Ch
Ryhart A J
Antic Sally Mrs
Fenton Minerva Mrs
Silkenat Walter
Reber Frank Eighteenth Intersects Sonnenberg Jennie F 1800 Sonnenberg Jennie 1 Mrs Storey Delilah Mrs Sager Harry Gardner Emmett C Gracey Wm Peterson Isaac Gibson Bart A McCampbell Otis 1802 1804 1806 1810 1811 Peterson Isaac
Gibson Beat A
McCampbell Otis
Hamby Gus
Gillland J E
Mason Fred Mrs
Marsh Robt A
Perkins Martha J
Woods G L
Warner Phillip F
Meyer Chas
Vacant
Davis Loraine
Hickey Jennie M Mrs
Little Clara Mrs
Newhart Saml T
or 20th West Junior
High School
Twentisth Entersects
02 Bonita Apts
Plumberg C Steph
McKinney Wm A
Teagarden L W
Conklin Frank T
Quick Jane nurse
Vacant
Conner Addison D
Smith Harvey S
Canning Paul
Conklin Frank T
Jr
Shippy Arth J
Motter Chas
Snell Frank
Beades Wm
Norman Harry
Schumacher Henry C
Distefano Chas
Newton E J
Turner Marion
Clay Lawson 1819 1822 1835 1839 nw cor 2000-02 2004 2005 2006 2007 2009 2010 2013 2014 2015









Iron Fireman Division The Darby Corp. 2016 Grand Ave

Make-Up, **HARRISON** 

 $\begin{array}{c} 1325 \\ 1325 \\ 1327 \end{array}$ 

1424

 $\frac{1425}{1427}$ 1499

 $\frac{1423}{1431}$   $\frac{1432}{1432}$ 1432

| 503   | Chas F Russell - |
|-------|------------------|
| 506   | Harry A Anderson |
| 508   | Scott Smith      |
| 510   | Chas W Smith     |
| 511   | Saml Smith       |
| 512   | Mary Walker      |
| 513   | June B Collins   |
| *     | PENNSYLVANIA     |
| 600   | Laura Boaz       |
| 600   | Virgil Bradshaw  |
| 602 - |                  |
| 607   | Sarah Walker     |
| 608   | Lucy Haithman    |
| 669   | Isaac Drew       |
| 610   | Henry Elliott    |
| 611   | Geo D Thomas     |
| 612   | Benj J Givens    |
| 612   | Wayman Sinclair  |
| 614   | Ernest Ewing     |
| 616   | Cyrus Birch      |
| 617   | Robt O Ransom    |
| 622   | Frank Locke      |
| *     | JEFFERSON        |
| 706   | Perry West       |
| 714   | Flora E Gales    |
| 714   |                  |
| 715   |                  |
| *     | SUMMIT           |
|       | STONE            |

Second e of Monroe from Dowden Pl s 2 blks

#### STRATFORD ROAD

First s of 50th from Ward Parkway to State Line

| 1212 | R S McClintock     |
|------|--------------------|
| 1215 | Harry E Clark      |
| 1216 | J M Daniels        |
| 1218 | James P Ellison    |
| 1220 | Geo E Curtis       |
| 1221 | Leo V Burnett      |
| 1221 | John J Connor      |
| 1224 | Max A Christopher  |
| 1225 | Frank Woodward     |
| 1237 | Howard Knowles     |
| 1240 | Morton Jones       |
| 1241 | Amos C Erdman      |
| 1245 | James E Nugent     |
| 1252 | Stewart H Richards |
| 1500 | Harold M Stunz     |

#### SULLIVAN AVENUE

First s of Fourteenth from Cleve-land e to Jackson av \* CLEVELAND

NORTON JACKSON

#### SUMMIT

From 801 W Seventh to Fifty-ninth

```
From 801 W Seventh to Fifty-ninth

* SEVENTH
EIGHTH
NINTH
TENTH
1003 James M De Witt
1005 Opie C Reid
1007-09 Calvert
1011 Alta Arnold
1015 A M Badgley
1015 Sol Luster
105 Chas Gargatto
1015 Floyd A Kelly
1015 Ployd A Kelly
1015 Dani Asiba
1025 Thos A Casey
1027 Leslie E Allen furn rms
1028 Chas E Eagan
1029 Aaron D Harmon
1029 Julius H Rains
1031 Herman Hatcher
1031 David Johnson
1034-36 Jennie Taylor furn rms
ELEVENTH
1100 Gladys Apts
1100 Eugene W Gregory
1100 Esther S Monreau
1100 John K Burns
1100 Geo Sarros
1100 Lee Courtney
1102 Grandview Apts
1102 W Bryan Davis
1102 W Bryan Davis
1102 W Bryan Davis
1102 W C Patterson
1104 Joseph Volbracht furn rms
* TWELFTH
1213 Amanda Hunter
1217 Lula Wijkins
* THIRTEENTH
1305 Homer H McCray furn rms
1308 Edw Rich
1309 % And C Knudson
1319 Tred Weishod
1311 Fred Weishod
1313 Timothy J Sullivan
1315 Fred Shivers
```

1656 Robt C Young
1657 Hugo Lund
1659 Hugo Lund
1659 John R Sheetz
1659 John R Sheetz
1659 Bobt J Herman garage
1662 Union Pacific Tea Co
1663 W C Salyer restr
1664 A C Stone billiards
1666 John D Bishop real est
1666 Jesse J Spencer
1668 B L Cgilvie drugs
1668 Desider Rosenberg phys
1700 Saml A Mabry phys
1701 Edna Kaechele
1702 Roscoe C Player jeweler
1706 Roscoe C Player jeweler
1706 Roscoe C Player
1706 Edward M Buckley plumber
1710 J R Cobb
1710 Andrew D Partee
1714 Andrew Anderson
1718 Hannah Lundine
1720 Mattie E Dover
1724 Edward M Buckley plumber
1725 Mattie E Dover
1724 Edward M Buckley
1725 James A Malcom
1724 Edw Grammens
1726 Harry J McNulty
1728 James A Malcom
1731 Albert T Finney
1735 Wm Jewell Baptist Church
1736 Clara Summers
1736 Andrew J Ryberd
1737 Lawrence Antic
1740 Saml J Feuton
1741 Chas H Burkey
1743 Bridget O'Connell
1745 Frank Reber
1747 John H Myers
1748 Leo' V Roper
1748 Lawrence A Pope
1750 W F McLain
1752 Wm H Poland
1752 Wm H Poland
1752 Wm H Poland
1753 Wm C Weinert Saml Adler Thos Kimbrough Wm J Ryan Chester M Counsell phys Cleve Daud Chester M Counsell phys
Cleve Daud
FOURTEENTH
Clarence Asner grocer
Leonard E Hale
Wm L Sage
Wm A Goff
Fred Lacer
Hugh Counninghem
James Johnson
rear Elmer Hyatt
rear Joseph C Allen
rear Frank Burns
Nannie B Paullin
Chas Kunkle
Roy W Lumpkin
Douglas Hale
John A Carlson
Wm C Cross
John Peterson
A L Morris
David G Hunter
Chas Leat
Otis Hills
James A Hughey
Tobin L Courtney
Robt N Kirtley
John Williams
Elisha Morgan
John L Smith
Saml R McCarty
Joseph B Carlton contr
Floyd Miller
Robt Hepper
Mrs Frank P Delaney furn rms
Frank P Delaney
Hervey W Jones
James F Clark furn rms
James Daug-erty
Rachael Bain
Henry Herman
Roy Gary
SIXTEENTH
Arch C Robb FOURTEENTH 1748 Lawrence A Pope
1752 W F McLain
1752 B F Henry

\* EIGHTEENTH
1800 Bertha V Weaver
1800 Edward A Baxter
1804 Elzie R Douglas
1806 Elizabeth Block
1810 Jeff Langford
1811 Joris Walker
1812 Augustus Martin
1815 Gus Hanby
1816 Joseph Sears
1816 James Martin
1817 John E Gilliland
1819 Irene Williams
1822 Grant L Woods
1822 Joseph S Trotter
1824 Dennis Ready
1824 Henry Kohlbeck
1827 John W Bougher
1839 J E Blundon

\* TWENTIETH
2000-02 Bonita Apts
2000 Rolt Blumberg
2002 Chas Melendez
2004 Geo Watson
2005 Watson
2006 Harvey S Smith
2007 Paul Caning
2007 Paul Caning
2009 Wiehl J Rogerson
2011 Margaret Doyle
2013 James W Stout
2014 Reese G Stump
2015 Henry C Shumacher
2016 Elijah J Newton
2017 Roy Larmore
2018 Clay Lawson
2019 Jennie Norling
2020 Ichak Bennett
2021 Geo Stanleton furn rms
2021 Frank S Morrell
2023 Jack Bennett
2024 Geo Canbes
2021 Geo Stanleton furn rms
2021 Frank S Morrell
2023 Jack Bennett
2024 Zach Hutt
2025 Clarence E Sheffield
2025 Clie Stanley
2026 Chas Ellis
2027 Clara Rockers
2027 Clara Rockers
2028 Chas Ellis
2029 Wm H Monahan
2030 Mt Sindi Baotist Church
2031 Ewis Freiling shoe rept
2032 Louis Freiling shoe rept
2032 Grover C Monahan

| inge<br>Gras                                | . 89<br>. 96                             | 816<br>816                      | -842<br>-842                         | 2 – 8463<br>2 – 8463   | }<br>} |
|---|--|---------------------------------|--------------------------------------|--|--------|
| NTS   | . 96<br>. 97<br>. 97                     | 816<br>816                      | -47<br>-22<br>-42                    | 1 - 3738<br>1 - 7756<br>1 - 8263   |        |
| tty .<br>ra .<br>oney<br>te .               | .97<br>.98<br>.97<br>.98                 | 816<br>816<br>816               | -42<br>-42<br>-47                    | 1 - 7845<br>1 - 1384<br>1 - 5540<br>1 - 1467<br>2 - 8764                                     |        |
|   | .98<br>.11<br>.97                        | 816                             | -42                                  | 2 – 6967<br>1 – 7084<br>1 – 7152<br>1 – 4557   |        |
| on .<br>Idress<br>son                       | 98<br>96<br>98                           | 816<br>816<br>816<br>816<br>816 | -22<br>-22<br>-84<br>-84<br>-42      | 1 – 7363<br>1 – 6813<br>2 – 3683<br>2 – 0626<br>1 – 7954                                     | A      |
| tosh  | . 98<br>. 11<br>. 97                     | 816<br>816<br>816               | -28;<br>-22<br>-47                   | 3 – 3427<br>1 – 9865<br>1 – 1386   | D      |
| nson  | . 96<br>. 98                             | 816<br>816<br>816               | -42<br>-42<br>-42                    | 1 - 0258<br>1 - 5822<br>1 - 6243   |        |
|   | .96<br>.98<br>.98<br>.96                 | 816<br>816<br>816               | -42<br>-22<br>-47                    | 2 – 8401<br>1 – 6325<br>2 – 9619<br>1 – 6973<br>1 – 1936<br>1 – 8683<br>2 – 0128             | S      |
| lton<br>cott<br>ner                         | . 98<br>. 98<br>. 96<br>. NI             | 816<br>816<br>816               | -221<br>-421                         | 2 - 0686<br>2 - 0799<br>1 - 8374<br>1 - 4840<br>1 - 8562                                     |        |
| LR Ind<br>NTS<br>ply Co<br>is Inc<br>is Inc | 2 91<br>2 97<br>2 87<br>2 66<br>95<br>73 | 816<br>816<br>816<br>816        | -871<br>-483<br>-241<br>-241<br>-241 | 4127<br>  -4350<br>  -7588<br>  -7588<br>  -5030<br>  -0588<br>  -1939<br>  -6150<br>  -6585 |        |
| s<br>ilk Co<br>L DR                         |  | 816                             | -483<br>-483                         | 5-5/6/<br>3-8200   |        |

| នា   | 2000 KANSAS CITY CC  | LE PAGE 29  |
|--|--|---|
| LY AVE INTS  | 175 185 195 NP<br><b>BUNKER AVE INTS</b>   | 215★ Film Row Pctrs Crp ロ 816-474-<br>★ Film Scty Grtr Ks ロ 816-474-  |
| Mark Angels MC 98 913-621-2123   | 199 KAW Valley Inn<br>Motel  | * Hess Newmark Owns 98 816 - 474 -<br>* Hill Sidney W Atty 96 © 816 - 421 - ;   |
| Conneth Jackson . A 913-321-5752   | * Eagle Inn 96 913 – 342 – 8592<br>* Eagle Inn Rsrvtns 94 913 – 342 – 5332   | * Madrigal M Jr Attn 11 816 - 471<br>* Magee L R Atty . 96 816 - 221 - 0  |
| NP  Sorge Byrd   | 1  | ★ Mangan Productions 97 816 - 421 -<br>★ The Mrtnz Frm Lic □ 816 - 221 - 9  |
| McCon  | 201 203  | I I Matthouse Atty 95 ⊕ 915 221 6   |
|  | ★ Ke City Trok Trond 72 913_321_7257   | * Morse M J Attny II 816-842-<br>* Morse M J Attny II 816-842-<br>* Nastasi Joe Atty 96 816-221-  |
| Amon Clay 73 913 – 321 – 1796<br>Bigune R Orth 84 913 – 321 – 0593<br>518 2519 2520 . NP   | * Ks City Trck Trmn 72 913-321-7076 218* Reeds Pish&At RPR II 913-342-7707 251 NP  | * Reagan J R Aty . □ 816 -221 -<br>* Regan EJ Aty . □ 9816 -221 -<br>A * Regan Firm The Lic □ 9816 -221 -   |
| 523 2525 NP<br>lay Peggy Anderson 98 913 –371 – 6511   | - HOMER AVE INTS   | A * Regan Firm The Lic II © 816 – 221 –<br>* Rigby Pictures Crp 95 © 816 – 474 –  |
| 522 2525 NP INP Pergy Anderson 98 913 – 371 – 6511 60 2602 2605 NP 1   | 840 Dennis S Margrave 96 913 –371 –7941<br>* Margrave Dennis 92 913 –371 –7941<br>1021* Ks City Hrdwd Crp 95 913 –621 –1975  | A ★ Negan Him Ine Lic 10 98 to -221 -  ★ Rigby Pictures Crp 95 9816 -474 -  ★ Rigby V H Jr Atty 95 0 816 -421 -  ★ Scowles D K Atty 95 0 816 -472 -  ★ Thank You Wit Dsny 95 0 816 -474 -  ★ Unvrsl Music&Vid 11 816 -471 -  ★ Waren Simone Atty 96 0 816 -421 -  ★ Waren Fingth 97 816 -283 -  ★ Wheeler B Atty 98 816 -884 -  ★ Winterbern Office 96 816 -421 - |
| No. 1 1 1 1 1 1 1 1 1 1 1 1 1 1 1 1 1 1 1  | 1021 * Ks City Hrdwd Crp 95 913-621-1975   | * Thank You Wit Dany 95 9 816 -474 - 6  |
| Connell 80 913-281-4062  | - METROPOLITAN AVE INTS  | * Warren Simone Atty 96 © 816 – 421 – 2  * Weather County 97 816 – 283 – 3  |
| entia Piatt 87 913 – 321 – 4416  | 1509 1510 1512 ND  | * Wheeler B Atty .98 816 -842 - 6<br>* Winterberg Office 96 816 -421 - 5  |
| Wooderd 92 913 – 371 – 4405  | 1514 John J Merino 89 913 - 371 - 0354<br>1516 NP<br>1517 C D OHara 98 913 - 342 - 1363<br>1519 NP<br>1520 Oscar Herrera 97 913 - 342 - 1792<br>1521 Miriam K Devore II 913 - 342 - 0708 | 219★ Art Lithocraft Co 816 - 421 - 8<br>220★ American Vacuum 97 816 - 471 - 3   |
| 540 2641 NP  | 1519<br>1520 Oscar Herrera 97 913 –342 – 1792  | - CENTRAL ST INTS - MCGEE ST INTS   |
| Recodure Paschall .74 913 –321 – 0308  | - HODE AVE INTS  | - OAK ST INTS<br>- BROADWAY ST INTS   |
| 718 2714 NP<br>Edition Watson 95 913 -342 - 1558   | SHEARER RD INTS   2011    Joe Smith  | 400 402 404 406 NP<br>408 410 NP  |
| Temara Lamy , 91 913 – 621 – 4540  | 2012 D Moore 96 913 –677 – 1147<br>2018 NP<br>2019 Woodell J Clock 70 913 225 E003   | 1 412 R Hernandez ir 17 4 916 221 2   |
| 440  | 2019 Wendell J Clark . 79 913 – 236 – 5093<br>2023 NP<br>2026 R Garcia 913 – 722 – 6692  | 414 Mary L Arreguin 73 • 816 - 221 - 416 A R Gonzales 73 • 816 - 221 - 422 J Hernandez 91 816 - 471 - 5   |
| Shord Logan  | 2027 NP<br>2031 Chas O Harney II 88 913 –677 – 3710  | - WASHINGTON ST INTS  |
| NUMBER OF THE STATE OF THE STAT | Shawn Harney 95 913 -677 - 0343 2032 Juliet Moore  | - E 18TH ST INTS - SUMMIT ST INTS   |
| NP 913 - 342 - 2849 NP 913 - 281 - 5262 NP 913 - 281 - 5262  | 2037 Elizabeth Gamino . 1 913-722-4995<br>2061 2063 2065 NP  | 811 Enrique Talavera . 96 • 816 – 421 – 5<br>814 Thomas Garcia . 94 • 816 – 842 – 8   |
| BE MCCAROS   | - STEELE RD INTS<br>2109 2111 2120 NP  | 13 RESIDENCE 44 BUSINE  |
| NP 913 -621 - 5994 NP NP NP NP   | - STEELE RU INTS<br>2109 2111 2120 . NP<br>2125 Anna Andrade . 86 913 -432 - 7932<br>2136 2139 2140 NP<br>- SHAWNEE DR INTS  | ■ E 18TH TER 64   |
| 37 MTS 36 NP 36 NP 36 NP 37 NP 38 NP   |  | 4800- 4999 CT 22 \$EI<br>6300- 6599 CT 21 \$EI  |
| Marison 80 913 –342 – 7255   | 2205 Vernon Hourke 96 913 - 262 08/3/<br>2209 2217 NP  | 4809 4816 4820 4822 NP<br>4832 NP<br>4834 Royal McMillon 94 816 – 231 – 6   |
| 862 3074 3078 NP   | 2220 Alfonso Reyes 93 913 – 236 – 9713<br>2221 Shawn King 98 913 – 831 – 3247<br>2305 S.C. Bustamente 88 913 – 236 – 7096  | 4832 NP<br>4834 Royal McMillon . 94 816 –231 – 6<br>4842 NP   |
| Marice E Brazeal 82 913-371-4794   | 2315 Toni Lovelace   | 6325 John P Barbarich . 95 816 – 241 – 1  |
|  | MATNEY AVE INTO  | - FREMONT AVE INTS  |
| REW AVE INTS<br>AND INTS<br>INTERPRETATION   | 2400 NP<br>2408 Ruby Hare 96 913 –362 – 3687   | 6401 Leon King Jr 93 816 -483 -5<br>6409 My Lam II 816 -231 - 6<br>6410 Larry D Dobson 87 • 816 -483 - 6<br>6411 NP   |
| NP   | 2409 Raymond Gochenour 88 913 – 262 – 1804 2417 NP   | I - FULLER AVE IN 15  |
| RESIDENCE 62 BUSINESS  | 2418 A Shepherd 74 913 - 432 - 3346<br>2428 Edward Whiles 93 913 - 384 - 8968  | 6500  |
| TN ST 66102  | 1 7436 Frank Δ Brown 57 913 _ 263 _ 9542   | 6507 Lewis W Friedly . 66 • 816 -483 -4   |
| 1- 57 CT 416 \$E.C23<br>2- 258 CT 422 \$E.D23  | 2441 Jack Gipson 81 913 – 322 – 8127<br>2446 Paul E Rogers 98 913 – 236 – 7132<br>2447 NP<br>2455 Allan Blaskowski 92 913 – 384 – 6960   | 6511 NP<br>6517 William Mays  |
| 217- 215 CT 423 \$ED24<br>217- 399 CT 425.02 \$ED23  | 2447<br>2455 Allan Blaskowski .92 913 –384 – 6960  | 6521 NP<br>6525 Hoa B Tran 96 • 816 – 483 – 3   |
| 1695 CT 425,02 \$E.D23<br>169- 1595 CT 450 \$E.F24   | 2307 NF  | 6526 Randy Eidson 98 • 816 -241 - 6<br>22 RESIDENCE   |
| 209- 2099 CT 428 \$DD15<br>200- 3199 CT 434 \$ED15   | 2511 Benj F Lewis Jr . 56 913 – 262 – 9253<br>2514 Charles A Chase . 81 913 – 262 – 4404<br>2517 2523 NP   | ● E 19TH AVE 64   |
| Coo F&Sons 96 913 –621 – 6400<br>Coo F&Sons 96 9 913 –621 – 6400<br>Coo F&Sons 96 913 –371 – 3257  | 2525 D A Lacefield . 91 913 - 236 - 9348<br>2530 Bill Miller 84 913 - 262 - 8067   | From 1900 Burlington E<br>North Kansas City   |
| Mortuary 96 913-371-3257<br>Mortuary 96 913-371-3224<br>Mortuary 97 913-321-1429   | Gracie Miller 87 913 - 262 - 8053 - HAGEMANN ST INTS   | 400- 599 CT 200 \$EH  |
| Tate Amer Ks Cty II © 913 –321 –1429<br>Mas Armitr&Elec 913 –371 –9999   | 2601 NP<br>2604 Delbert Hilt 97 913 – 362 – 7443   | 405 ★ Kavanaugh C C Do 97 816 -471 - 2<br>★ Mullins B L MD . 98 © 816 -471 - 2  |
| Mas Sheiric 78 © 913 – 371 – 9999  | 1 2608 NP  | ★ Robinson A R DPM 98 816-471-0<br>★ Robinson Dvd A DPM 98 © 816-471-0  |
| Met Catchow . 97 913 - 371 - 4164 NP   | 2610 * Light Marvin  | * Robinson S C DPM 98 © 816 -471 - 0<br>* Cicero Steven M . 97 © 816 -471 - 2   |
|  | 2632 D M Hilt 90 913 – 722 – 0148<br>2633 2635 NP<br>2637 D A McKenzie   | * Haley Ted M MD 63 © 816 -471 -2<br>* Nrthtwn Medci Grp 69 © 816 -471 -2   |
| P Riley 97 913 - 321 - 5177  | * McKenzie Dbrh DC 98 913 - 722 - 2424   2646 Robert L Pendleton 69 913 - 362 - 2172   | * Nrthtwn Medci Grp 69 © 816 - 471 - 2  * Pileggi Felix A 90 © 816 - 471 - 2  * Roberts Procruts 63 816 - 471 - 2  * Roberts Procruts 63 816 - 471 - 0  * Roberts Procruts 63 816 - 471 - 0   |
| Scardo Bustamarte 11 913 – 321 – 4671<br>Scardon McKinney 98 913 – 371 – 6799  | - ALMA AVE INTS  | × nonsn uvu a urwis/ © 810 –4/1 – U   |
| Seven 98 913 – 342 – 6188  | 2707 Harvey Smith  | ★ Rbnsn S C DPM N97 © 816 –471 – 0<br>★ Smooth Silhouettes □ 816 –421 – 7<br>520★ Sanford-Brown Clg 97 816 –472 – 7   |
|  | 2718 Wesley Smith 87 913 – 262 – 7315<br>2721 Ada Roberts 56 913 – 722 – 3689  | 522★ Access Svc □ 816 -842-6  |
| Rangel 11 913 – 371 – 1164   | 2735 Weivin Diasiedis . 30 313-230-0332  | ● W 19TH AVE 64   |
| J Remotis Jr . 21 913 – 342 – 6215<br>Barry E Winslow 81 913 – 321 – 7962  | 2745 Zetilla Mack 70 913 – 236 – 4254<br>William J Vanoy 70 913 – 236 – 4254<br>2747 Roy Williams 66 913 – 722 – 6378  | New Street-1998.<br>1- 299 CT 200 \$EH  |
| Transkino 80 913 – 281 – 3366<br>NP  | 2/33 NP  | 200 ★ ADM Soybean Prcsg 98 816 –221 – 2<br>1 BUSINES  |
| M Rodriguez II 913-321-4319<br>Ro Schulz 94 913-342-7045   |  | ● E 19TH ST 64  |
| Bory L. Morgan   | W 18TH ST 64108<br>From 1800 Main W  | From 1900 Main E  |
| 90 913-281-3168<br>NP  | 0 1- 199 CT 31 \$E.E27<br>E 2- 198 CT 28.02 \$E.D26  | 1- 1099 CT 31 \$E.E<br>1100- 1799 CT 32 \$E.E<br>1800- 2399 CT 32 \$E.E<br>3000- 3199 CT 23 \$E.E<br>3200- 3299 CT 33 \$E.E<br>3300- 3499 CT 23 \$E.E<br>3600- 3799 CT 33 \$E.E   |
| E Windoman .59 913 – 371 – 0228<br>NP<br>1000 J. Junez . II 913 – 321 – 7985   | 200- 299 CT 200 \$E.H 7<br>E 300- 398 CT 28.02 \$E.D26<br>O 301- 399 CT 31 \$E.E27   | 1800- 2399 CT 32 \$EE<br>3000- 3199 CT 23 \$EE  |
| Figure C Edwards 89 913 -621 - 2779 13 -621 - 3486   | 0 301- 399 CT 31 \$EE27<br>E 400- 498 CT 200 \$EH 7<br>401- 998 CT 29 \$ED26   | 3200- 3299 CT 33 \$EE<br>3300- 3499 CT 23 \$EE<br>3600- 3799 CT 33 \$EE   |
| 913 – 281 – 4089<br>96 – 913 – 321 – 1104  | 110 * HrtInd Laser Mkg 98 816 - 842 - 4894<br>112 * H & H Embroidery 97 816 - 474 - 7007   | 1 3880 4/33 CI 23 3EE   |
| 3 - 321 - 110/   | BALTIMORE AVE INTS     WYANDOTTE ST INTS   | 4800- 4999 CT 22 \$E.E<br>5800- 5899 CT 22 \$E.E  |
| 2 Richardson 80 913 – 321 – 0140<br>Mark Richardson . 22 913 – 321 – 4717  | 113★ Promail Serv Inc . 87 816 - 283 - 3247 119★ Bay Leather Corp 816 - 421 - 7165   | 6600 6799 CT 21 \$ED<br>8500 8698 CT 109.02 \$ED<br>7* Jif Products Co .91 816-421-0  |
| NP 913-342-3779  | 128 * Y Js Snack Bar 96 816 - 472 - 5533<br>130 * Visds B&W Presq 81 816 - 421 - 1077  | * Mrrsy Jhn Indstrs 91 © 816 -421-0  * WALNUT ST INTS   |
| 93 913 - 321 - 6304<br>NP:   | * Visds Pht Std Ofc 80 ⊙ 816 – 421 – 1077<br>* Vieisides Pht Std 96 816 – 421 – 5019   | - GRAND BLVD INTS - MCGEE ST INTS   |
| 6 1 BehAfint Co 92 913 - 321 - 1772<br>1 1 1 1 1 1 1 1 1 1 1 1 1 1 1 1 1 1 1   | 214 ★ Alice MIIr Intrrs . 87 816 –472 –6474<br>★ Miller Interiors . 95 © 816 –472 –6474<br>215 Building  | - OAK ST INTS<br>- LOCUST ST INTS   |
| 84 913 - 371 - 8058<br>NP  | * Bonney S Atty 97 816 -221 - 2868<br>* Rigby Sue Atty 95 816 -421 - 2200  | CHERRY ST INTS 619 * Dairy&Creamery Co 98 816 -842 - 9  |
| Service 97 913 -342 - 4081   | ★ Williams Alan Aty 11 816 - 421 - 3400  <br>★ Bushy Group Inc. 96 816 - 283 - 3244  | - HOLMES ST INTS 804 NP   |
|  | * Connelly Firm Atty 97 816 - 471 - 4224<br>* Dill Susan L Atty 97 816 - 221 - 9199  | 814 x C&D Auto Sivg Inc 66 816 -421 - 3<br>x Carrs Inc 93 816 -421 - 3  |
| O Copyright information on this page   | e may not be reproduced or entered into any computer systematically  | ens in any manner whatsoever except with the prior w  |
| M. Haw Lieti   | ne To Dispotone Many Lieting To Count O  | E Of Etn . Vans Circo Lintard 1000 Of Etn   |

| LE PAGE 29   | E 19TH ST  |
|--|--|
| 215★ Film Row Pctrs Crp II 816-474-7100<br>★ Film Scty Grtr Ks II ◎ 816-474-7100   | 819 * Tension Env Corp 816 -471 - 3800<br>* Tension Env Corp 97 816 -471 - 1846  |
| * Hess Newmark Owns 98 816-474-9995<br>* Hill Sidney W Atty 96 ○ 816-421-2200<br>* Madrigal M Jr Attn 11 816-471-7335  | ■ CAMPBELL ST INTS ■ BALTIMORE AVE INTS 1014 ★ Western CE Inc . □ 816 - 421 - 6699   |
| * Madrigal M Jr Attn 11 816 -471 - 7335<br>* Magge L R Atty .96 816 -221 - 6333<br>* Mangan Productions 97 816 -421 - 7575<br>* The Mrtnz Frm Llc 11 816 -221 - 9967       | - W 19TH ST INTS<br>- TROOST AVE INTS  |
| * Mangan Productions 97 816 - 421 - 1575  * The Mrinz Frm Lic II 816 - 221 - 9967  * Matthews Atty   | ■ FOREST AVE INTS  1212 Marsha Rajacich .98 816 -421 - 7937  ★ Ryder Stdnt Trans 98 816 -474 - 7787  |
| * Nastasi Joe Atty 96 816 -221 - 1896<br>* Reagan J R Aty . II 816 -221 - 5357   | * Ryder Inf&Rsrvtns - 816 -474 - 9004<br>* Ryder Stdnt Ctrl . 89 816 -842 - 8403<br>1320 * Maico Steel Inc . 93 816 - 221 - 6633                                       |
| * Regan EJ Aty □ © 816 – 221 – 5357  A * Regan Firm The Lic □ © 816 – 221 – 5357  * Rigby Pictures Crp 95 © 816 – 474 – 7100   | 1411 ★ K C Iron&Metal Co 75 816 -471 - 2854<br>  ★ Ks Iron&Metal Co ◎ 816 -471 - 2854  |
| * Rigby Pictures Crp 95 © 816 - 474 - 7100<br>* Rigby V H Jr Atty 95 © 816 - 421 - 2200<br>* Scc & Associates 96 816 - 283 - 3222<br>* Sowles D K Atty 96 816 - 472 - 6633 | * Expo Serv Grp Inc 94 816-474-1342<br>1419* Martin Mechl Corp 97 816-842-2900   |
| * Thank You WIt Dsny 95 © 816 -474-7100<br>* Unvrs! Music&Vid ☐ 816-471-1212<br>* Warren Simone Atty 96 © 816-421-2200   | — PASEO BLVD INTS 1508★ Schfid Dsgns Inc 96 816-221-2011 1529 NP   |
| * Weather Cmpttn 97 816 -283 - 3442<br>* Wheeler B Atty 98 816 -842 - 6262<br>* Winterberg Office 96 816 -421 - 5999   | ■ VINE ST INTS<br>1600 ★ Birdland Lounge .89 816 -842 - 8463<br>★ Club Mardi Gras .96 0 816 -842 - 8463  |
| 219 * Art Lithocraft Co 816 – 421 – 8335<br>220 * American Vacuum 97 816 – 471 – 3030  | 1625   |
| - CENTRAL ST INTS - MCGEE ST INTS - OAK ST INTS  | I - INGINERAL MEL INIIS  |
| - BROADWAY ST INTS 400 402 404 406 NP 408 410 NP   | 1633 Apartments  B Salathia Beatty   |
| 400 402 404 406  | L C Jones  |
| 422 J Hernandez 91 816 -471 - 5478   | 1 1635 Anartments  |
| E 18TH ST INTS SUMMIT ST INTS  | Joyce A Lee  |
| 811 Enrique Talavera   | A Jeanine Carson 98 816 - 221 - 7363<br>C Adrienne Childress 96 816 - 221 - 6813   |
| ● E 18TH TER 64127   | Alan D Johnson 98 816 -842 - 3683<br>S Johnson - 816 -842 - 0626<br>Cherrie Kemp - 12 816 - 421 - 7954   |
| 1 BI S of 3800 18th E<br>4800- 4999 CT 22 \$EE29<br>6300- 6599 CT 21 \$ED30  | 1639   Apartments   D   Tamika McIntosh   98   816 - 283 - 3427   J   Prim   II   816 - 221 - 9865   T   Roberts   97   816 - 471 - 1386                               |
| 4809 4816 4820 4822 . NP<br>4832 NP<br>4834 Royal McMillon   | T Roberts 97 816 - 471 - 1386  1641 Apartments F R Dawson 96 816 - 421 - 0258  |
| 4842 NP  | Antonia Johnson . — 816 –421 – 5822<br>J Smith 98 816 –421 – 6243<br>1643 Apartments   |
| 6325 John P Barbrich 95 816 -241 - 1183 - FREMONT AVE INTS 6401 Leon King Jr 93 816 -483 - 5229  | Bertha Cade — 816-842-8401<br>C Y Davis 96 816-421-6325<br>Tina Harris — 816-842-9619<br>Cynthia Kemp II 816-421-6973  |
| 6409 My Lam  | Cynthia Kemp   |
|  |  |
| — FULLER AVE INTS 6500 NP 6501 Minth Lam98 ● 816 - 483 - 5344 6503 NP 6507 Lewis W Friedly .66 ● 816 - 483 - 4445  | F L A Acklin 98 • 816 - 842 - 0686<br>M M Acklin 98 816 - 842 - 0799<br>1653 Pamela Hamilton - 816 - 221 - 8374<br>1655 Tommie Prescott 96 816 - 421 - 4840            |
| 6511 NP 6517 William Mays 68 • 816 – 483 – 3733 6518 Bruno Wrzesien 71 • 816 – 241 – 0418  | 1707 Dianne Fletcher 816 - 221 - 8562  |
| 6521   | - HOODDAID AVE INTO  |
| 22 RESIDENCE <b>E 19TH AVE</b> 64116   | 1818 * Attucks Annex 93 816 – 871 – 4350<br>1912 * Mason Corp Mdwst 80 816 – 483 – 7500  |
| From 1900 Burlington E<br>North Kansas City  | 1919 * Auto Body CLR Inc 91 816 - 241 - 7588<br>* Auto Body CLR Inc 97 816 - 241 - 5030<br>* Auto Body CLR Inc 87 816 - 241 - 0588                                     |
| 400- 599 CT 200 \$E.H 7  FAYETTE ST INTS  405 * Kavanaugh C C Do 97 816 -471 - 2414  * Mullins B L MD 98 © 816 -471 - 2414   | ■ BROOKLYN AVÉ INTS<br>2007★ Western Supply Co 66 816 -483 - 1939<br>2010★ Toblers Flwrs Inc 95 816 -241 - 6150  |
| * Mullins B L MD .98 © 816 -471 -2414<br>* Robinson A R DPM 98 © 816 -471 -0077<br>* Robinson Dvd A DPM 98 © 816 -471 -0077<br>* Robinson S C DPM 98 © 816 -471 -0077      | * Toblers Flwrs Inc 73 816-231-6585<br>2016 * Coroca Press   |
| * Cicero Steven M .97 © 816 –471 – 2414<br>* Haley Ted M MD 63 ⊙ 816 –471 – 2414   | - PARK AVE INTS<br>- OLIVE ST INTS   |
| * Nrthtwn Medcl Grp 69 ⊙ 816 –471 –2414<br>* Pileggi Felix A 90 ⊙ 816 –471 –2414<br>* Roberts Prscrptns 63 816 –471 –4149  | - AGNES AVE INTS - BERNARD POWELL DR INTS - E 18TH ST INTS   |
| * Rbnsn A R DPM N 97 © 816 -471-0077<br>* Rbnsn Dvd A DPM 97 © 816 -471-0077<br>* Rbnsn S C DPM N 97 © 816 -471-0077   | ■ WALROND AVE INTS<br>3101 ★ Jackson M F W B 816-483-3726  |
| ★ Smooth Silhouettes II 816 – 421 – 7546<br>520 ★ Sanford–Brown Cig 97 816 – 472 – 7400  | 3105 3113 NP<br>— COLLEGE AVE INTS<br>3210 3217 3219 3220 . NP<br>3221 Ola Saunders 56 ● 816 – 241 – 4583  |
| 522 ★ Access Svc 日 816 -842 - 6003<br>16 BUSINESS  | ■ E 19TH TER INTS<br>3301 P V Ashford 62 • 816 - 241 - 1927<br>3302 3305 3308 3311 NP<br>3315 3319 3325 3327 NP<br>3329 3331 NP  |
| ● W 19TH AVE 64116<br>New Street-1998.<br>1- 299 CT 200 \$EH 7   |  |
| 200 * ADM Soybean Prcsg 98 816 -221 - 2117<br>1 BUSINESS   | ■ INDIANA AVE INTS<br>■ ASKEW AVE INTS<br>3601 ★ Galilee Baptist95 816 -231 -6894  |
| ● E 19TH ST 64108<br>From 1900 Main E  | 3608 NP<br>3612 Herbert Martin 93 ● 816 –231 – 7729<br>— MONROE AVE INTS   |
| Also See Indep<br>1- 1099 CT 31 \$EE27<br>1100- 1799 CT 32 \$EE28  | - CLEVELAND AVE INTS 3800 Robyn Reynolds   |
| 1800- 2399 CT 32 \$EE28<br>3000- 3199 CT 23 \$EE29   | Louis Bell   |
| 3300- 3499 CT 23 \$EE29  | - MERSINGTON CT INTS   |
| 3800- 4799 CT 23 \$E.E29<br>4800- 4999 CT 22 \$E.E29<br>5800- 5899 CT 22 \$E.E29<br>6600- 6799 CT 21 \$E.D30   | 3900 Frederick Smith Sr 82 ● 816 – 231 – 8825<br>3904 R S Snead  |
| 8500- 8698 CT 109.02 \$ED17<br>7★ Jif Products Co .91 816-421-0042<br>★ Mrrsy Jhn Indstrs 91 © 816-421-0042  | - MYRTLE AVE INTS<br>4100 C Johnson - 816-483-1543<br>J Johnson - 94 • 816-241-1607<br>4101 I B Burgette 97 • 816-920-5934<br>4104 Danny Jefferson - 95 • 816-231-4347 |
| ■ WALNUT ST INTS ■ GRAND BLVD INTS   | - JACKSON AVE IN1S   |
|  | 4206 William Tuckness .95 • 816 -231 - 3896<br><b>SPRUCE AVE INTS</b><br>4301 Guadalupe Cuellar . ☐ 816 -483 -2379   |
| — CHERRY ST INTS<br>619★ Dairy&Creamery Co 98 816-842-9090<br>— HOLMES ST INTS   | 4303 NP  KENSINGTON AVE INTS  CYRRECS AVE BUTS   |
| 804  | - CYPRESS AVE INTS 4501 4505 NP 4507 Atta Savage II 816 -483 - 8732 4508 4509 NP 4510 Juan Perez - 815 - 483 - 1993  |
| * Carrs Inc  | 4508 4509 NP<br>4510 Juan Perez • 815 - 483 - 1993   |

| N 18TH ST PAGE 28 C  | OLE'S 1997-1998 KANSAS CITY E 18TH TER   |
|--|--|
| 211 ★ One Stop Video . 93 621 – 1213<br>221  | 062  |
| 221  |  |
| 224 M Rodriguez  | 3021   James Harrison  |
| 22/ Leo M Furr 86 342-6499 V Smith 342-  | 161 3084 Maurice E Brazeal . 82 371-4794 2455 Allan Blaskowski 92 384-6960 ■ BRYN MAWR ST INTS   |
| 235 Lacrisha Kellum  | 7/8 3223×Mmrl Cmtry&sunset /6 321-5100 2511 Ben; F Lewis Jr  |
|  | 877     3908     William R Renne     . 65     342-3982     2525     D A Lacefield     . 91     236-9348       351     3910     . NP     2530     Bill Miller     . 84     262-8067       310     246     RESIDENCE     59     BUSINESS     Gracie Miller     . 87     262-8053   |
| 249 250 * Fritzs Union Sta   | 310 246 RESIDENCE 59 BUSINESS Gracie Miller  |
| 307 NP 1216 NP   | 390 10 × Allen Armtr&Elec 371 – 9999 2610 × Light Marvin 96 262 – 3876   |
| 308 * Premier Petro Inc  | 585 17 NP 2630 17 18 Robert Cutchlow - 371 - 0399 2614 * Calvary Chapel  |
| 314 Mai Trinh  | 24 OUTE THE BURES 34 341 2444   2022 D 14 111. 00 222 0146   |
| 319 Ron Curry 88 342-3637<br>320 Raymundo Briseno 89 321-0704<br>321 325 326 NP NP NP  | ★ Butlers Jsph A Sns     ○ 321-2222     2052     U M Hitt     . 90     722-0148       23 James P Riley     — 321-5177     2635     Hollis H Smiley     . 76     384-0094       25 Vernon Cahill     □ 621-7410     2635     Anna Doblan     □ 831-2396       29★ Elim Motors     . 92     371-4841     2637     Robert   Pendleton     69     362-2172   |
| 321 325 326 NP<br>327 Don McLaughlin 95 321-6448 1305 Cora Gilbert 77 321-<br>329 NP NP 1305 Futton Net Smith Sm               | = HOMER AVE INTS 2646 Robert L Pendleton 69 362-21/2   |
| 330 C Brooks   | 40 × NUCKBDY ANSWERING OU 3/(-13//   5266 6264 526 526   |
|  | 51 * J BS Auto Service 93 342 - 5356 2709 M Vanoy 84 384 - 1768 52 Stephanie Goodrick 95 371 - 8037 2718 Wesley Smith 87 262 - 7315  |
| 8 Richard Bloss 95 321-9164 1503 Robert Norfort Jr 17 371-66 Edward J Brazell 80 371-6243 Ruth Privett 11 621-4681 1505 Linda Shepard 96 621-  | 085 54 55 57 NP 2721 Ada Hoberts   |
| Roosevelt Scover 96 621-3286 1507 Mark Horn 321-   | 177 60 62 NP 2/45 Zetilla Mack70 236 - 4254 65 Tim Schultz 94 342 - 7045 William J Vanoy70 236 - 4254  |
| Aletha Wheeler   | 432 66 James Bunce Jr. 55 342-9232 2747 Roy Williams   |
| - Opers Remodeling95 3/1-3131   1555★ Prssnl Rhb Svcs 以 321-   | 731 71 Howard Baker 90 281-3168 72   |
| 400★ Prssni Hab Svcs   | 76 Thomas H Kemp 84 281-0879 W 18TH ST M 64108   |
| 406  | 987 78   |
| 415 Apartments NP  | 82 Melvin Enloe  |
| Frank Kollman  | C Farnsworth .96 321-1107 115★Dust Spprssn Div .91 471-1538   85 Hugo Frescas . 耳 281-9155 ★ KCR Services91 421-3300   ★ N American Stt Inc91 ○ 471-1539   ★ K A Spressn Div91 ○ 471-1539   ★ K A Spressn Div91 ○ 471-1539   ★ K A Merican Stt Inc91 ○ 471-1539  |
| Carmellam M Fledos   | 87 Lavon Clemens   |
| 422 Billy U Sims   | 880 2 Larry Webb 93 321−6304 ★ Visds Pht Std Ofc 80 0 421−1077   |
| 2 C A Olveda 90 342 – 7322 1832 ODell Latting 95 281 –   | 549 113 * Heartland Re-Appl  |
| Schuler   90 3/1-0981   GARFIELD AVE INTS   1834   1836   NP   1844   E King   371-8502   WOOD AVE INTS   321-   |  |
| Erma Kendig  | 121 NP   |
| Trina Rendig   | 926 - LOWELL AVE INTS  |
| Mahromari  |  |
| 204 Bruce Campbell   | Jose Garay   |
| H Holistrom  | 368 Motel  |
| 433 Edward B Rodina 71 371—1735 — SHORT AVE INTS 435 B L Hall 89 342—0695 1929 Nathan Shelby 321—281—  | '480   ★ Ks City Tatton Co 95 321 - 3166   ★ Matthews Atty 96 ⊙ 221 - 6333 .   |
| 437 438 439 445 NP 449 Chris Parra 95 321-7522 1932 1933 NP Delbert Parra  | 201 203 NP   |
| 451 Tina Edwards 90 342-9006<br>456 Mildred M Clark  | 215 x Dial-A-Truck Inc 90 321-0548   |
| 608 * Donnelly College 83 621 - 6070 2046 * Firelight Lounge 86 371 -  | 1743 ★ Ks Cty Trck Trmnl 72 321 - 7076 ★ Sowies D K Atty 96 472 - 6633 ★ Thank You Wit Dany 95 ○ 474 - 7100  |
| 508 ± Donnelly College   | **Undrgrad Advtsng   |
| BANNETT AVE IN15   | 840 x Margrave Dnns Shp  |
| 707 P E Newell   | 1500   |
| 701 703 705 NP 707 P E Newell . 71 342-4143 708 * Bishop Wrd Hgh Mn 92 371-1201  | 1514 John J Merino 89 371-0354 BROADWAY ST INTS 1516 1517 NP 402 404 406 408 NP  |
| 711 NP 2506 NP 715 Shubert W Green   | 1519 C Christian   |
| 715 Shubert W Green 79 371-0659 2508 George Byrd 87 342-717 NP 2510 J McCon 92 321-719 Mary E Bradish 96 371-0968 2512 NP 2513 Roger A Anderson 1321-800 AND AVE INTS 2514 Vernon Clay 73 321-719 Clay 2515 Cl | 1520   Uscar Herrera   11   342 - 1792   1521   Eunice Fradine   93   342 - 0708   1521   Eunice Fradine   93   342 - 0708   1521   1 |
| = ANN AVE INTS   2514 Vernon Clay   73 321-<br>800 * Sisters Srvnts Mry   371-3423   2515 Eugene R Orth   84 321-<br>801   802   84 321-<br>802   803   804   804   805   80   | Type   |
| - ANN AVE INTS  800 * Sisters Srvnts Mry .   | 2011   Joe Smith   94   722   3998   2012   D Moore   96   677   1147   2018   NP   2019   Wendell J Clark   79   236   5091   31   NTS   SUMMIT ST INTS   |
| 811 Michael Estell — 321 – 0348 — ROWLAND AVE INTS<br>812 813 815 817 . NP<br>840 Dennis S Margrave  | 2022 E M Disc 02 362 3200   811 Enrique Talayera 96 421 5343   |
| A DESCRIPTION OF THE PROPERTY  | 2031   Chas 0 Harney   1   |
| 900 ★ Select Dry Clars . □ 371 - 2804   2612 Ruby Fears  | 1651   2032 2037 2061 2063   NP   2065   NP   2065   NP   NP   181 S of 3800 18th E   2109 2111 2120   NP    |
| Ana Venegas . ☐ 321-0614 2630 Lyndia Platt   | 2109 2111 2120 NP   6300   |
| 905         Apartments         2633         J Woodard         92         371-37           3         Charles E King         88         371-4582         2636         Arretta L Bey         72         371-5157           Enrique Morales         11         321-5157         2639         2640         2641         NP  | * Werner Mortuary 96 371-3224  |
| 906 Anartments I = 10NGW000 ΔVF INTS   | 2204 John W Singleton 64 432-8683 4809 4816 4820 NP 2205 Vernon Rourke 96 26208737 4822 J Croft II 483-6540 4830 2209 2217 NP NP 483-6540  |
| ½         Hong C Truong         II         342-2075         2700         Theodore Paschall         .74         321-908 ★ Hollywood Nails         .94         281-0938         2706         2708         .NP           920         NP         2710         Alice L Boswell         .66         321-808           HOEL PKWY INTS         2714         .87         .74         .74         .74  | 1405   2140  |
| - STATE AVE INTS 2718 Tamara Larry   | 1558 2305 S C Bustamente   |
| 1110 × Christs Ch The Jss 73 371 - 7853 - YECKER AVE INTS  |  |
| * Davis Russell W  |  |
| 1114 Kelly Smith 281-3981 - QUINDARO BLVĎ INTS   | 4556 2400 NP 6410 Larry D Dobson 87 • 483 – 6753   |
| 1114 Kelly Smith   | 127   2330   |



# Columbia Glass and Window Co.

22

1600 NORTH JACKSON • KANSAS CITY, MISSOURI 64120 (816) 241-5800 • Toll Free 1-800-892-8703 • FAX (816) 241-5809

#### 

E 18TH ST-Contd
300 BLACK ECONOMIC UNION OF
GREAT KANSAS CITY (unit
ofc) 474-1080

315 BLACK PAGES publ 421-0400 340 STATE COMMISSION ON HUMAN RIGHTS 889-2491

350 Vacant 360 UNITED SERVICES OF

GREATER K C emp agcy 221-5023 UNITED SERVICES OF GREATER K C (GENL OFC)

221-5023 380 BLACK CHAMBER OF

380 BLACK CHAMBER OF
COMMERCE organ-busn civil &
pro 474-9901
1602-1604 Vacant (2 Businesses)
1606 EIGHTEENTH STREET SHINE
AND BILLARDS PARLOR game
room 471-8585
1610 EL CAPITAN RESTAURANT
421-7377
1613-1627 Vacant (5 Businesses)
HIGHLAND AV INTERSECTS
1701 Vacant

HIGHLAND AV INTERSECTS
1701 Vacant
1705 Vacant
1707-1709 Vacant (2 Businesses)
1715 KANSAS CITY CALL INC publishers 842-3804
1725 K C Call Inc (Addl Sp)

• WOODLAND AV INTERSECTS
• ZIP CODE 64127
• MICHIGAN AV INTERSECTS
• EUCLID AV INTERSECTS
• EUCLID AV INTERSECTS
• GARFIELD AV INTERSECTS
1900 Lucas Ernestine 9+ 842-8446
1902 Not Verified
1904 Thompson Marion & Lillie 3
471-6594
1906 Not Verified
1908 Mc Keithen Rose 9+ 474-7547
1910 Cox B E 8 474-5778
1911 TENSION ENVELOPE CORP mfrs
471-3800
1912 Vacant
1914 Coleman Mary M 9+ 474-3221
Coleman Tracy 474-3221
1916 Brodie 2
1918 Perkins Dennis 3

1916 Brodie 2

1918 Perkins Dennis 3

1920 Godley Vivian 9+ 474-3514
Roberson Sarah E 474-3514

1922 Sampson Delores K 9+

1951 SCHROEN MANUFACTURING CO
veterinary hosp 471-0488

2021 JETALUM CORP mfr doors &
windows 231-7011

2100 Vacant

2104 Vacant

2104 Vacant

2104 Vacant BROOKLYN AV INTERSECTS 2200 Not Verified 2202 Vacant 2204 KATHY'S TRAVEL AGENCY 241-0000

2204 KATHY'S TRAVEL AGENCY
241-0000
2206 STUDIO EIGHTEEN beauty
consultants 231-1808
2207 Vacant
2208 WINGS 'N THINGS UNLIMITED
restr 241-2500
PARK AV INTERSECTS
2300 BOSSERT CO indus sup distr
241-0123
2307 CITY OF K C PUB WKS DEPT
(PARKING LOT)
2318 CITY OF K C PUB WKS DEPT
(PARKING LOT)
- OLIVE INTERSECTS
2409 City of K C Water Dept 274-2558
• WABASH AV INTERSECTS

PROSPECT AV INTERSECTS
 2601-2607 Vacant (4 Businesses)
 MONTGALL AV INTERSECTS

• BENTON BLVD INTERSECTS

2814 Vacant

• KANSAS AV INTERSECTS

• AGNES AV INTERSECTS

• WALROND AV INTERSECTS

COLLEGE AV INTERSECTS
 3208 CALDERON MANUEL CO
 blacksmith 483-6730
 3232 ALBERT TAMM LUMBER CO

231-7221
• INDIANA AV INTERSECTS
• BALES AV INTERSECTS

• ASKEW AV INTERSECTS
3601 A-J MANUFACTURING CO
231-5522
• MONROE AV INTERSECTS
3701 SHUR START BATTERY MFG CO 241-9400

3711 Vacant 3715 SHOW & TELL CUSTOM PAINT 483-1805

3722 Dynamic Porch & Patio Inc (whse

sp) 3723 Not Verified 3727 Not Verified

• CLEVELAND AV INTERSECTS
3806 MOTOR VAMP small eng repr sls &

3806 MOTOR VAMP small eng repr sls & serv 483-3707
3909 Vacant

• NORTON AV INTERSECTS
• JACKSON AV INTERSECTS
• JACKSON AV INTERSECTS
• JACKSON AV INTERSECTS
4209 Breen Mary E 7 @ 241-5779
• SPRUCE AV INTERSECTS
4300 BETHEL BAPTIST CHURCH
241-0160
• KENSINGTON AV INTERSECTS
4412 Not Verified
• CYPRESS AV INTERSECTS
4412 Not Verified
• CYPRESS AV INTERSECTS
4501-4509 Vacant (3 Hses)
4511 Morgan Ernie F & Evelyn M 9+ @
241-5693
• ELMWOOD AV INTERSECTS

4601 Vacant 4609★Busick Mark W @ 231-2155 4615 Walker Ruth L ⑨ + Ø 231-0538 - LAWN AV INTERSECTS 4705★Wilson Beverly 231-5598

• LAWN AV INTERSECTS
4705 ★Wilson Beverly 231-5598
4706 Vacant
4708 ★Kent Ed W 241-4376
4710 Not Verified
4714 ★Milford Robt J ② 231-4864
4715 Flavell David A ⑨+ ③ 483-5723
4716 Tinsley Hattie Y ② 231-4455
• LISTER AV INTERSECTS
4809 Ballou Donald L ⑨+ ③ 241-1976
4815 Wright Russel W ④ ③ 241-0040
4816 4819 Vacant (2 Hses)
4820 Wells Lorne L ⑨
4821 Anderson Jerome ⑨+
4822 Wymore Douglas J ④ ③
4823 Vacant
4828 Nelson I B ⑨+ ③ 483-5371
4831 Chism ℚ G ⑨+ 241-0633
4832 Not Verified
4835 Thomlin Marjorie ⑨+
4843 Rose Dan ③ 483-1560
4845 4847 Vacant (2 Hses)
4851 Gray Eddie A & Mary L ② ⑥
231-5521
4853 Purcell John ② 483-9511
4940 Trader Ethel L ⑨+ ⑥ 231-5141
4946 Vacant
4950 Mc Closkey D ②

4940 Trader Ethel L ( 19 + ② 231-5141 4946 Vacant 4950 Mc Closkey D ( 2 )

• HARDESTY AV INTERSECTS
• (NOT OPEN BET BRIGHTON AV • AND HARDESTY AV)

5502 Chavez John R ( 9 + ③ 241-1613 5508 Perryman Wilburn R ( 4 ) ⑤ 5512 Malone Irene ( 9 + ③ 231-7178 5514 Knutter David F ( 4 ) ⑤

6700 Apartments
1★Bazzell Cecilia 483-5688

161

241-7453 6717 Davidson Wm T & Verda 🗐 + 🕲 483-4484 • EWING AV INTERSECTS 6808 Not Verified • CAMBRIDGE AV INTERSECTS

6917 Szturo Barny & Marie 📵 + ⊚ 241-2364 Szturo Maria 241-2364 • WINCHESTER AV INTERSECTS

WINCHESTER AV INTERSECTS
 BRISTOL AV INTERSECTS
 CORRINGTON AV ENDS
 CRYSTAL AV INTERSECTS
 HOUSEHOLDS

55 BUSINESSES

18TH ST W -FROM 1800 MAIN WEST

• ZIP CODE 64108 • MAIN ST INTERSECTS

BALTIMORE AV INTERSECTS
 110 Hotz Company (Addl Sp) 842-4931
 112 Hotz Company Inc (whse)
 113 PROMAIL SERVICES direct mail 283-3247
 114 HOTZ COMPANY INC ofc sup 842-4931
 115 Vacant
 116 DOWNTOWN NEON sign mfg 472-1190

116 DOWNTOWN NEON sign mig 472-1190 118 Downtown Neon (Addl Sp) 119 BAY LEATHER CORP 421-7165 124 Vacant 128 Y J SNACK BAR restr 472-5533 130 VLEISIDES PHOTO STUDIO 421-1077

WYANDOTTE ST INTERSECTS
214 ROTO ROOTER SERVICES 924-0855
 MILLER ALICE INTERIORS int
 designer 472-6474
215-217 Vacant (2 Businesses)
219 ART LITHOCRAFT CO printing
 plates 421-8335
 CENTRAL ST INTERSECTS

400 Buckley Kenney L **2** 421-0924 402-412 Vacant (2 Hses) 414 Arrequin Mary L **4** © 221-4758 416 Gonzales Salvador & Antonia R **9**+

© 221-2497
2nd Fl Hernandez Robt J & Marie
roofer 472-6793
422 Hernandez Joachim & Josephine 9+
© 471-5478
Hernandez Michl 471-5478
• WASHINGTON ST INTERSECTS

• JEFFERSON ST INTERSECTS
• SUMMIT ST INTERSECTS

1101 Vacant

• (NOT OPEN BET THREE

• FOURTHS BLK WEST OF SUMMIT
• AND MADISON AV)
• MADISON AV INTERSECTS
• BELLEVIEW AV INTERSECTS
• W PENNWAY ST INTERSECTS
• JARBOE ST INTERSECTS
Not Verified
1102 Sipho Maxine 2
1103 Shockley Carol D 3
1104 Gordon Trina 2
1105 Vacant
1106 Long Florence 2
1107-1108 Not Verified (2 Hses)
1109 Brown Teresa 2
1110 Mayes Rhonda 2
1111 Vacant
1112 Not Verified

1112 Not Verified

• ZIP CODE 64102 • HOLLY ST INTERSECTS • MERCIER ST INTERSECTS 13 HOUSEHOLDS

10 BUSINESSES

18TH TER E -FROM OPP 1814 CLEVELAND AV EAST

• ZIP CODE 64127 • MYRTLE AV INTERSECTS

• ZIP CODE 64126
6320 Wise Chas S III 9+ © 231-5684
6325 Vacant
6401 Not Verified
• E 50TH TER INTERSECTS
6409 Sysavath Toonkeo ② 231-2507
6410 Not Verified
6411 Archvieta Robt ⑤ ◎

6413 Buga Mike & Jane 🗓 + © 231-7942 6417 Cutler Loren L & Phyllis 🗓 + © 6500 ★De Atley Christine © Guard Roy 6501 Ewing Robt L & Martha 🗓 + © 6503 Altis Jeff & Marie 🗓 + © 6507 Friedly Lewis & Mildred I 🖲 © 483-4445 6508 Willis Pau F © 1-44 F 👼 483-4445 6508 Willis Ray E & Letha E ⑨ + ⊚ 6511 Oliver Mable E ⑨ + ⊚ 241-2423 6517 Mays Wm J & Genevieve L ⑨ + ⊚ 483-3733

19TH ST E -FROM 1900 MAIN EAST

40

50

56

106

• ZIP CODE 64108 • MAIN ST INTERSECTS

7 Vacant
• WALNUT ST INTERSECTS

114 Vacant
• GRAND AV INTERSECTS

· MC GEE ST TREWY INTERSECTS

• MC GEE ST INTERSECTS
• OAK ST INTERSECTS

• LOCUST ST INTERSECTS 525 Crane Supply (LOT) 604 Kansas City Power & Light Co

604 Kansas City Power & Light Co (Substation) • CHERRY ST INTERSECTS 619 KRAFT TOOL CO cement & drywall finish tools 474-4555 620 Kansas City Power & Light Co

(Substation)
• HOLMES ST INTERSECTS

707 BETCO SCAFFOLD 474-0000
KANSAS CITY TROLLEY CO
transportation 221-3399
720 Vacant
• CHARLOTTE ST INTERSECTS
814 C & D AUTO SALVAGE INC
421-3802
819 TENSION ENVELOPE BUILDING

93

101

192

471-3800
Floors
3d Fl TENSION ENVELOPE CORP
mfrs 471-3800
5th Fl Tension Envelope Corp
(Personnel) 471-3800
9th Fl Tension Envelope Corp (Plant
Operations) 471-3800
• CAMPBELL ST INTERSECTS
901 Vacant 221-6292
906 Vacant
919 GLASCO ELECTRIC CO elec equip
421-7020
• HARRISON ST INTERSECTS
1014 SENTRY PROTECTIVE ALARMS
472-5858 471-3800

• TROOST AV INTERSECTS

1114 Precision-Bilt Parts Co (Employee

Parking Lot)
FOREST AV INTERSECTS
1212 MID-AMERICA PARTS &
EQUIPMENT 471-2298
RYDER TRUCK &
TRANSPORTATION sch bus

TRANSPORTATION sch bus
842-8403
1219 BELGER CARTAGE SERVICE
472-0000
• TRACY AV INTERSECTS
• LYDIA AV INTERSECTS
1411 KANSAS CITY IRON & METAL
salvage yard 471-2854
• GROVE ST INTERSECTS
1414 WINDOW FACTORY THE custom
made repl windows 471-5558
1419 TIMBERLINE INC wholesale lbr &
bldg matis 421-0117

bldg matls 421-0117
• THE PASEO INTERSECTS

THE PASEO INTERSECTS
1510 Vacant
1512 Vacant
1516-1610 Vacant (4 Hses)
VINE ST INTERSECTS
HIGHLAND AV INTERSECTS
1707 Vacant
1711 Vacant
1713 Vacant
1717 Vacant

• WOODLAND AV INTERSECTS • ZIP CODE 64127 1818 ATTUCKS SCHOOL 421-8233

(816)

931-1000

101

192

224

221

801 Westport Rd.

Corporate

Complimentary Continental Bre

Tal Breakfast

Tal Available

Tansas

Kansas City, Mo 64111

1-800-228-5150

100

VARIETY

9

DELUXE

436-6062

Fins & Foliage
FULL LINE PET SHOP
Exotic Birds • Fish • Puppies • Small Animals • Reptiles

7022 N. Locust, Gladstone, Mo. 64118

nopke Brothers Contractors Supply Co (Addl Sp) nopke Brothers Contractors Supply INDEED FOR THE CONTRACTOR SU CO (AddI Sp)

IPBELL INTERSECTS

nopke Bros Contractor Supply
(Serv Dept) 221-7788

acant acant olden Gate Liquors 842-2275

TH ST-Contd

1653 Joiden Guer 221-88 o Return 221-88 RRISON INTERSECTS Mirror (Parkir Central Mirror (Parking Lot) Central Mirror & Glass Works 471-0582

Marshall Tool Co 474-3737
Seven-Eleven Stores (Service Dept)
The Dept Marshall Spring Mfg Co 842-1771 122

REST AV INTERSECTS
Uni Guard Security Co 842-9881
B-G Maintenance 421-8088
K C Area Trans Authority (garage exit gate)
E PASEO INTERSECTS
City Of Ke City Area Trans Authority City Of Ks City Area Trans Auth (Garage Ent Gate) 346-0200 vacant Pendleton Edw L lwyr 221-5980 Metro Energy Experts 471-2945 Newhouse Of Hits record shop 283-3398

Vacant Vacant Jones John A Billiard Parlor Jones Barber Shop 471-9784 NE INTERSECTS

Vacant Eblon's Tavern drinking establishment 221-6612 Building 100 Vacant

100 Vacant 116 Vacant 120 Vacant 140 Johnson W H & Associates architect 421-7482 150 Allen Charles H dentist 474-9975 Artline Agency modeling 472-4999 170 Share-A-Fare transportation 274,1803

274-1803

200 Univ Of Missouri (Extension) info 472-0227230 Black Chamber Of Commerce

474-9901

Naacp 421-1191
Minority
Kansas City publications 482-0118
New Horizon Assistance Corp 221-1860

200 Vacant 300 Black Economic Union Of Great Kansas City (unit ofc) 474-1080 310 Vacant

315 Black Pages publ 421-0400 340 State Commission On Human Rights 472-2491

rugnts 472-2491 350 Supreme Life Ins 221-6732 360 United Services Of Greater K C emp agcy 221-5023 370 United Services Of Greater K C (Genl Ofc) 221-5023 Vacant

Vacant

Hickory Smoked Barbeque 471-8585 El Capitan Restaurant 471-8585 Vacant Eighteenth Street Electronics 421-0180

GHLAND AV INTERSECTS

Vacant

Kansas City Call Inc publishers 842-3804

OODLAND AV INTERSECTS TP CODE 64127
MICHIGAN AV INTERSECTS
ZUCLID AV INTERSECTS
GARFIELD AV INTERSECTS

AMPIELD AV INTERSECTS

J Lucas Ernestine Mrs 842-8446

Johnson Amos

#Thompson Martin 471-6594

Gordon Roberta 221-4958

Mc Keithen Rose 474-7547

Cox B E 474-5778

Tension Envelope Corp mfrs 471-3800

11 Tension Envelope Corp mfrs 471-3800
12 No Return
14 Coleman Mary M 474-3221
15 Gassoway Edna G Mrs
15 Gassoway Edna G Mrs
15 Gassoway Edna G Mrs
15 Godley Vivian 842-4840
25 Sampson Delores K
15 Schoer Cast Mfg metal stamping co
231-7136
11 Jetalum Corp mfr doors & windows
231-7011

231-7011 Valspar Corp chemical mfrs 471-3866

2104 Valspar Corp (Addl Sp) 471-3866 BROOKLYN AV INTERSECTS 2200 Famous Flavor Ice Cream Co

353-1348 2202 Boulevard Express Cleaners 231-5181 2204 Kathy's Travel Agency 241-0000 2206 Studio Eighteen beauty consultants 231-1808

231-1808
2207 Vacant
2208 Wings 'n Things Unlimited restr
241-2500
PARK AV INTERSECTS
2300 Bossert Co industrial sup distr
241-0123
2307 City Of K C Pub Wks Dept
(Parking Lot) 254-1625
2318 City Of K C Pub Wks Dept
(Parking Lot)
OLIVE INTERSECTS
2409 City Of K C Water Dept 274-2558

2409 City Of K C Water Dept 274-2558 WABASH AV INTERSECTS

PROSPECT AV INTERSECTS 2801 Nicholson Lounge tavern 231-9645 2605 Master Video-Master Tapes & Records 241-2030 MONTGALL AV INTERSECTS

BENTON BLVD INTERSECTS BENTON BLVD INTERSECTS
2814 Watkins Brothers Memorial Chapels
Inc 241-2300
Watkins Bros Burial Plan 241-2300
KANSAS AV INTERSECTS
AGNES AV INTERSECTS
WALROND AV INTERSECTS

COLLEGE AV INTERSECTS 3208 Vacant 3232 Albert Tamm Lumber Co 231-7221 INDIANA AV INTERSECTS BALES AV INTERSECTS

ASKEW AV INTERSECTS
3601 A-J Manufacturing Co 231-5522
MONROE AV INTERSECTS
3701 Shur Start Battery Mfg Co 241-9400
Battery Cable & Terminals Co
battery sup 241-9400
3711 Vacant
3715 Nick's Auto Body auto body repair
241-8002
3722 Dynamic Porch & Patio Inc (whee

3722 Dynamic Porch & Patio Inc (whse

sp)
3723 A & L Small Engine Clinic rprs & sls 231-9121

3727 Vacant

192 CLEVELAND AV INTERSECTS

CLEVELAND AV INTERSECTS
3806 Motro Vamp small eng repr sis & serv 483-3707
3909 Vacant
NORTON AV INTERSECTS
JACKSON AV INTERSECTS
4209 Breen Mary © 241-5779
SPRUCE AV INTERSECTS
4300 Bethel Baptist Church 241-0160
KENSINGTON AV INTERSECTS
4412 Copenhaver Charles © 231-6884
CYPRESS AV INTERSECTS
4501 Thompson Edie 483-2199
4505 No Return
4509 Ballew Harry A © 483-4058

4509 Ballew Harry A @ 483-4058 4511 Morgan Ernie F @ 241-5693 ELMWOOD AV INTERSECTS

4601 No Return 4609 Townsend De Etta ⊚ 4615 Walker Ruth ⊚ 231-0538 LAWN AV INTERSECTS 4705 ★Rogers Billey J 4706 Vacant 4708 ★Johnson Barbara N 231-6676

4710 Vacant 4710 Vacant 4714 Eversole Wm G ⊚ 241-2943 4715 Flavell David A ⊚ 483-5723 4716 Layman Steven 231-4455 LISTER AV INTERSECTS

LISTER AV INTERSECTS
4807 Vacant
4809 Ballou Donald L © 241-3486
4811 Cubbage Wm J © 241-1976
4815 Wright Russel W ©
4816 Gray Eddie A © 231-5521
4818 Nelson Eleanore M ©
4819 Hart
4820 Wells Lorne L

4820 Wells Lorne L
4821 Anderson Jerome
4822 Wymore Douglas J ⊚
4823 Stimmel A Margaret
4824 Peuster Lois N ⊚
4828 Nelson I B ⊚
4831 Chism Quay ⊚ 241-0633
4832 Wortman Sherry ⊚
4835 Thomlin Marjorie Mrs
4837 Holder Dorthy F

4837 Holder Dorthy F 4843⊅Rose Dan 483-1560 4845 Vacant 4847 Turner Sandra E 231-2028 4851 Mc Laughlin Etta M @ 483-4179

4940 Trader Ethel L © 231-5141
4946 Landes Paul J © 231-1347
4950 No Return
HARDESTY AV INTERSECTS
(NOT OPEN BET BRIGHTON AV
AND HARDESTY AV)
5502 Chavez John R © 241-1613
5508 Perryman Wilburn R ©
5512 Malone Irene Mrs © 231-7178
5514 Knutter David F ⊚

TOPPING AV INTERSECTS
ZIP CODE 64126
BELLAIRE AV INTERSECTS
5900 Moore J L ®
5904 Jacobs Chris ® 231-4957
5906 Benett Raynard W ® 231-6337
WHITE AV INTERSECTS
6500 Repezyk Mike ® 241-4281
6501 Caldarella Anthony S ®
6506 Kelly Angelina ® 483-2067
6507 Gardner Wayne ® 483-0743
6508★Cathlina Joe 231-3157
6513 Falco Joe M ® 483-6959
6519 Dec Tad J ® 241-3505
BENNINGTON AV INTERSECTS
6603 Hodges Douglas P ® 483-5688
6607 Hodges Marvin P ® 231-7967
6609 Brandon Anna Mrs ® 241-6498
6611 Harvision Jas E 241-7313
6617 Storms John K ®
6621 Wilson Chas ® 241-1117
NEWTON AV INTERSECTS
6700 Apartments
1 No Return
2★Odle Barbara K
6701 Braden Jas M ® 483-0853
6703★Driller Timothy C Jr 241-2729
6705 Davidson's Automatic Washer Repair
241-0388
Davidson Le Roy ® 241-5949
6715 Turner Wm ® 241-7453
6717 Davidson Wm T ® 483-4484
EWING AV INTERSECTS
6808 Saint Stanislaus Church 231-1668
Faller Henry E Rev
CAMBRIDGE AV INTERSECTS
6917 Szturo Barny ® 241-2364
WINCHESTER AV INTERSECTS

160

(NOT OPEN BET WINCHESTER AV (NOT OPEN BET WINCHESTER AND BRISTOL AV)
BRISTOL AV INTERSECTS
CORRINGTON AV ENDS
CRYSTAL AV INTERSECTS
K C S R R INTERSECTS
MANCHESTER AV INTERSECTS
SKILES AV INTERSECTS

18TH ST W -FROM 1800 MAIN WEST

ZIP CODE 64108

BALTIMORE AV INTERSECTS

BALTIMORE AV INTERSECTS
110 Hotz Company (Addl Sp)
112 Hotz Company Inc (whse)
114 Hotz Company Inc ofc sup 842-4931
115 A M P Prntrs printing shop
116 Downtown Neon sign mfg 472-1190
118 Downtown Neon (Addl Sp)
119 Bay Leather Corp 421-7165
124 Neale Printing 842-5038
128 Y J Snack Bar restr 472-5533
130 Vleisides Photo Studio 421-1077

WYANDOTTE INTERSECTS
214 Roto Rooter Services 924-0855
215 United Artists Theatre Circuit
474-3050
219 Art Lithocraft Co printing plates
421-8335
Bsmt Burd & Fletcher Co (W E P M
Div) (Whse) 842-2261
220 Sebring & Co whol & distr 842-8141
CENTRAL INTERSECTS

400 Vacant 402 Vacant 412 Hernandez Antoinette @ 474-0811

412 Hernandez Antoinette ⊚ 4/4-0811 Hernandez Bernardo 221-7877 414 Arrequin Ramon M ⊚ 221-4758 416 Gonzales Salvador ⊚ 221-2497 Hernandez Robert roofer 421-1015 422 Hernandez Joachim ⊚ 471-5478 WASHINGTON ST INTERSECTS 504 Vacant

JEFFERSON INTERSECTS SUMMIT ST INTERSECTS

(NOT OPEN BET THREE FOURTHS BLK WEST OF SUMMIT AND MADISON AV) MADISON AV INTERSECTS

BELLEVIEW AV INTERSECTS W PENNWAY ST INTERSECTS JARBOE ST INTERSECTS 1102 Harris Karen 421-1364 1103 Shockley Carol D 1104 Morris Jane 1104 Morris Jane 1105 Vacant 1106 Vacant 1107 ★ Hardin Wytossie I 221-9408 1108 Alexander M H 1109 Bishop Rod 1111 ★ Moore Margt A 471-1780 1112 ★ Porter Felica D 421-5914

ZIP CODE 64102 HOLLY INTERSECTS MERCIER INTERSECTS

18TH TER E -FROM OPP 1814 CLEVELAND AV EAST

ZIP CODE 64127 MYRTLE AV INTERSECTS

CHELSEA AV INTERSECTS 4820 Vacant Vacant 4832 Hansuld Wilbur V @ 483-6799 4834 Cooper 4842 Ford Laura B @ 231-1457 POPLAR AV INTERSECTS

ZIP CODE 64126 6320 Wise Chas S III **©** 231-5684 6325 No Return 6325 No Return
6401 Bright Vera Mrs © 231-3934
6409 Sysavath Toonkeo Mrs © 483-6892
6410 Dobson Larry © 483-1475
6411 Archvieta Robt ©
6413 Buga Mike © 231-7942
6417 Cutler Loren L ©
6500 No Return
6501 Ewing Robt L © 231-7949
6503 Altis Jeff R ©
6507 Friedly Lewis © 483-4445
6508 Willis Ray E ©
6511 Oliver Charles G © 241-2423
6517 Mays Wm J © 483-3733
6518 Wrzesien Katherine Mrs © 241-0418
6521 Rose Arth R © 241-5847
6525 Adkins Vera © 483-1094
6526 Winters Wayne ©

115 19TH AV E (NORTH KANSAS CITY)-FROM 1900 ERIE EAST TO HOWELL

ZIP CODE 64116 405 Medical Center 471-2414 Suites

Suites
A Mullins Pileggi & Haley Md's Inc phys 471-2414
A Mullins Bernard L phys 471-2414
A Pileggi Felix A phys 471-2414
A Haley Ted M phys 471-2414
B Robert's Prescriptions 471-4149
C Thompson Frederick E phys 781-3371

781-3371
D Nourbakhsh Mahmoud M surgeon 471-0909
E Vacant
FAYETTE ST INTERSECTS
520 Hallmark Market Research 274-4728
522 Bob's I G A Two 421-6176
State Motor Vehicle & Drivers
License (N K C Br) 471-5280
HOWELL ST INTERSECTS

107 19TH AV W (NORTH KANSAS CITY)-FROM 1900 BURLINGTON

ZIP CODE 64116 200 A D M Soybean Processing 221-2117

45 19TH ST E -FROM 1900 MAIN EAST ZIP CODE 64108

Vacant WALNUT INTERSECTS 40 114 Vacant GRAND AV INTERSECTS

MC GEE ST TRFWY INTERSECTS

54 MC GEE ST INTERSECTS OAK INTERSECTS

LOCUST ST INTERSECTS 511 Glorified Pride auto body shop 221-3335 525 Crane Supply (LOT)

43

93

MAI Member FDIC

屉 531-7500

Kansas City, M.

64110

### A OLD AMERICAN INSURANCE COMPANY

TEL. (816) 753-4900

4900 Oak St., P.O. Box 573

1701 Vacant 1707 Vacant

E 18TH ST—Contd 1619 Eighteenth Street T V Repair 421-0180 421-0180 1627 Eighteenth St TV Repair (Addl Space) 4'.1-0180 HIGHLAND AV INTERSECTS 1715 Kansas City Call Inc publishers 842-3804 1725 Vacant WOODLAND AV INTERSECTS ZIP CODE 64127 MICHIGAN AV INTERSECTS EUCLID AV INTERSECTS GARFIELD AV INTERSECTS 1900 Lucas Ernestine Mrs 842-8446 1902**★**Johnson Amos 1904 Sain Stella L 471-6594 1904 Sain Stella L 471-6594 1906 Gordon Roberta 221-4958 1908 Mc Keithen Rose 474-7547 1908 Mc Keithen Rose 474-7547
1910 No Return
1911 Tension Envelope Corp 471-3800
1912 Warren Dale C 842-0654
1914 Coleman Mary M 474-3221
1916 Gassoway Edna G Mrs
1918 Bandy Theresa
1920 Godley Vivian 842-4640
1922 Sampson Delores K
1951 Schroer Cast Mfg metal stamping co
231-7136

231-7136 2021 Jetalum Corp mfr doors & windows 231-7011 2100 Valspar Corp chemical mfrs 471-3866 2104 Valspar Corp (Addl Sp) 471-3866 BROOKLYN AV INTERSECTS 2200 Vacant 2202 Express Cleaners 231-5181 2204 Kathy's Travel Agency 241-0000 2204 Kathy's Travel Agency 241-0000
2206 Vacant
2207 Vacant
2208 Wings 'n Things Unlimited restr
241-2500
PARK AV INTERSECTS
2300 Bossert Co Inc industrial sup distr
241-0123
2307 City Public Works Dept (Parking
Let 254-1695

Lot) 254-1625 2318 City Public Works Dept (Parking Lot)
OLIVE INTERSECTS
2409 City Water Dept (garage & meter shop) 274-2558
WABASH AV INTERSECTS

PROSPECT AV INTERSECTS 2601 Nicholson Lounge tavern 231-9645 2605 Nicholson Albert © 231-8229 MONTGALL AV INTERSECTS BENTON BLVD INTERSECTS

BENTON BLVD INTERSECTS 2814 Watkins Brothers Memorial Chapels Inc 241-2300 Inc 241-2300 Watkins Bros Burial Plan 241-2300 KANSAS AV INTERSECTS AGNES AV INTERSECTS WALROND AV INTERSECTS

COLLEGE AV INTERSECTS 3208 Calderon Manuel Co blacksmith 483-6730 3232 Albert Tamm Lumber Co 231-7221 INDIANA AV INTERSECTS BALES AV INTERSECTS

ASKEW AV INTERSECTS
3601 A-J Manufacturing Co air conditioning sups 231-5522
MONROE AV INTERSECTS
3701 Shur Start Battery Mfg Co 241-9400
Battery Cable & Terminals Co battery sup 241-9400
3722 Lawless & Johnson rug clns 231-7135
3723 A & L Small Engine & Lawn Mower Repair 231-9121
3727 Golden Auto Service auto repr & serv 241-0094

CLEVELAND AV INTERSECTS CLEVELAND AV INTERSECTS
3806\*Grover John
3909 Williams John J © 231-2796
NORTON AV INTERSECTS
JACKSON AV INTERSECTS
4209 Breen Mary © 241-5779
SPRUCE AV INTERSECTS
4300 Bethel Baptist Church 241-0160
KENSINGTON AV INTERSECTS
4412 Copenhaver Charles © 231-6884
CYPRESS AV INTERSECTS
4501 Vacant 4501 Vacant 4505 Phillips 4509 Ballew Harry A © 483-4058 4511 Morgan Ernie F © 241-5693 ELMWOOD AV INTERSECTS

4609 Townsend De Etta ⊚ 4615 Walker Ruth ⊚ 231-0538 LAWN AV INTERSECTS LAWN AV INTERSECTS
4705 James
4706 ★Snow Levi
4708 ★Brault R Robt
4710 ★Sterling Mildard A Mrs
4714 Eversole Wm G ② 241-2943
4715 Flavell David A ③ 483-5723
4716 Tinsley Ann 231-4455
LISTER AV INTERSECTS
4809 Ballou Donald L ② 241-7158 4809 Ballou Donald L ⊚ 241-7158 4810 Vacant 4811 Cubbage Wm J © 241-1976 4815 Vacant 4816 Gray Eddie A © 231-5521 4816 Gray Eddie A ⊚ 231-5521
4818 Nelson Eleanore M ⊚ 241-4843
4820 Wells Lorne L
4821 Anderson Jerome
4822\*Forrester John
4823\*Stimmel Henry
4824\*Teuster Lois N ⊚
4828 Nelson Ina B ⊚ 483-5371
4831 Chism Quay ⊚ 241-0633
4832\*Wortman Sherry ⊚
4835 Thomlin Marjorie Mrs
4843 Roland Shirley J ⊚ 231-3301
4845\*Wallins Dennis
4847\*Turner Sandra
4851 Mc Laughlin Etta M ⊚ 483-4179
4853 Vacant 4853 Vacant 4940 Trader John D © 231-5141 4946 Landes Paul J © 231-1347 4950 Bears Paul D © 231-4881 HARDESTY AV INTERSECTS
(NOT OPEN BET BRIGHTON AV
AND HARDESTY AV) 5502 Chavez John R © 5508 Sugg Patk G © 5512 Malone Irene Mrs © 231-7178 5514 Hardiman Gladys M © TOPPING AV INTERSECTS
ZIP CODE 64126
BELLAIRE AV INTERSECTS
5900 Moore J L ©
5904 Jacobs Chris © 231-4957
5906 Bennett Raynard W © 231-6337
WHITE AV INTERSECTS
FULLER AV INTERSECTS
6500 Rzepczyk Mike 241-4281
6501 Caldarella Anthony S ©
6506 Kelly Gerald R © 483-2067
6507 Gardner Wayne © 483-0743
6508 Vacant

6507 Gardner Wayne ⊚ 483-0743
6508 Vacant
6513 Falco Joe M ⊚ 483-6959
6519 Dec Tad J ⊚ 241-3505
BENNINGTON AV INTERSECTS
6603 Hodges Douglas P ⊚ 483-5688
6607 Hodges Marvin P ⊚ 231-7967
6609 Brandon Dale P ⊚ 241-6498
6611★Harvision James 241-7313
6617 Storms John K ⊚
6621★Wilson Chas ⊚ 241-1117
NEWTON AV INTERSECTS
6700 Vacant 6700 Vacant 6701 Braden James M © 483-0853 6701 Braden James M ⊚ 483-0853 6703 ★Robinson Nancy ⊚ 231-7738 6705 Davidson's Automatic Washer Repair 241-0388 Davidson Le Roy ⊚ 241-0388 6711 Kreeger Bernice N 241-5949 6715 Turner Wm ⊚ 241-7453 6717 Davidson Wm T ⊚ 483-4484 EWING AV INTERSECTS 6808 Saint Stanislaus Church 231-1668 EWING AV INTERSECTS
6808 Saint Stanislaus Church 231-1668
Faller Henry E Rev
CAMBRIDGE AV INTERSECTS
6917 Szturo Barny © 241-2364
WINCHESTER AV INTERSECTS

(NOT OPEN BET WINCHESTER AV AND BRISTOL AV)
BRISTOL AV INTERSECTS
CORRINGTON AV ENDS
CRYSTAL AV INTERSECTS
(NOT OPEN BET CRYSTAL AV AND SKILES AV)
K C S R R INTERSECTS
MANCHESTER AV INTERSECTS
SKILES AV INTERSECTS

192 18TH ST W -FROM 1800 MAIN WEST

ZIP CODE 64108

BALTIMORE AV INTERSECTS
110 Hultz Company (Addl Sp)
112 Hotz Company Inc (whse)
114 Hotz Company Inc ofc sup 842-4931
115 Graphic Arts 421-3879
116 Downtown Neon neon sign mfg
472-1190
118 Vacant
119 Bey Louther Corp 421 7165

119 Bay Leather Corp 421-7165
 124 Neale Printing 842-5038
 128 T J Snack Bar restr 472-5533
 130 Vleisides Photo Studio 421-1077

214 Roto Rooter Services 924-0855 215 Commonwealth Amusement Corp 474-3050 474-3050
Commonwealth Theatres Inc 474-3050
Commonwealth Theatres Inc (film leasing dept) 474-3050
Commonwealth Theatres Inc (concession dept) 474-3050
217 Commonwealth Theaters Inc (adv ofc) ofc)
219 Art Lithocraft Co printing plates 421-8335
Bsmt Burd & Fletcher Co (W E P M
Div) (Whse) 842-2261
220 Sebring & Co whol & distr 842-8141
CENTRAL INTERSECTS 400 Schuber Jos W 421-0605 402 Castro Michael

412 Hernandez Tony © 474-0811 412 Hernandez Tony © 474-0811 Hernandez Bernardo 221-7877 414 Arreguin Raymond M © 221-4758 416 Gonzales Salvador 221-2497 Hernandez Robert roofer 421-1015 422 Hernandez Joachim © 471-5478 WASHINGTON ST INTERSECTS 504 Nottingham Apartments 221-8546 Rsmt Vacant Bsmt Vacant 101★Albright Chas 101 \* Albright Chas 102 Vacant 103 \* Williams Richd E 104 \* Burriss Tim 105 \* Chorn Roy 106 \* Hager Matthew 107 \* Adams Charles 108 Magdaleno Philip 109 \* Bryant William 110 \* Johnston Viola 110 ★ Johnston Viola
111 Vacant
112 Vacant
114 ★ Taylor Wayne
115 Murphy Patk H 842-8599
116 Garcia Julian
117 ★ Mc Donald Alan
201 Carter D 221-8546
202 Vacant
203 ★ Dickerson Bernard

203★Dickerson Bernard 204 Dominguez Roy 205★Baker Christopher 206★Thomas Lester 207★Matzler Rinehart 208★Wilcox Laird 209★Cartee Grace 210★Nitchey Hal 211 Vacant 211 Vacant
212\*Fitzpatrick Calvin
214\*Stringer Darlene
215\*Dunnahay Jim
216\*Torres Mario H
217\*Lynch Joseph
301\*Casey Claude
303 Scurlock David
303 Vacant
304 Vacant 304 Vacant 305 x Rodriguez Ed 306 Vacant 307 Squires Ruby M Mrs 471-3699 308 Flores Bill
309 Vacant
310 \* Willis Willie
311 Vacant
312 Vacant 312 Vacant
314\*Manarca Jose
315 Edwards Leslie
316\*Johnson Kenneth
317\*Roberson Victoria
PENNSYLVANIA AV INTERSECTS

JEFFERSON INTERSECTS STREET CONTINUED SUMMIT ST INTERSECTS

(NOT OPEN BET THREE
FOURTHS BLK WEST OF SUMMIT
AND MADISON AV)
MADISON AV INTERSECTS
BELLEVIEW AV INTERSECTS
W PENNWAY ST INTERSECTS
JARBOE ST INTERSECTS
1102 Harris Karen 421-1364
1103 Herrera Manuel
1104\*Morris Jane
1104 Alexander M H
1109\*Bishop Rod
1111\*Strozier Cynthia Y 472-0119
1112 No Return

ZIP 20DE 64102 HOLLY INTERSECTS MERCIER INTERSECTS

18TH ST TER E —FROM OPP 1814 CLEVELAND AV EAST

ZIP CODE 64127 MYRTLE AV INTERSECTS

CHELSEA AV INTERSECTS 4820 Ace Moving & Storage 483-5760

Overman Delbert © 483-576 4832 Hansuld Wilbur V © 483-674 4834 Cooper 4842 Ford Laura © 231-1457 POPLAR AV INTERSECTS

ZIP CODE 64126
6320 Wise Chas S III © 231-5684
6325 Mansker Larry © 231-1062
6401 Payne Alvin L © 483-3177
6409 Turowski Joseph ©
6410 Dobson Larry © 483-475
6411\*Archvieta Robt ©
6413 Buga Mike © 231-7942
6417 Cutler Loren L ©
6500\*De Atley Christine Mrs ©
6500 \*De Atley Christine Mrs ©
6501 Ewing Robt L © 231-7949
6503 Altis Jeff R © 483-8599
6507 Friedly Lewis © 483-4445
6508 Willis Ray E ©
6511 Oliver Charles G © 241-242
6517 Mays Wm J © 483-3733
6518 Wrzesien Bruno © 241-0418
6521 Rose Arth R © 241-5847
6525 Adkins Wm H © 483-1094
6526 Winters Wayne ©

19TH AV E (NORTH KANSAS FROM 1900 ERIE EAST TO HOWELL

ZIP CODE 64116 405 Medical Center 471-2414 Medical Center 471-2414
Suites
A Mullins Pileggi & Haley Maphys 471-2414
A Mullins Bernard L phys 471-2414
A Pileggi Felix A phys 471-2414
B Robert's Prescriptions 471-414
C Vacant

C Vacant
D Nourbakhsh Mahmoud M 471-0909
E Vacant
FAYETTE ST INTERSECTS

FAYETTE ST INTERSECTS
520 Hallmark Market Research 20
522 Bob's I G A Two gro 421-612
State Motor Vehicle & Drives
License (N K C Br) 471-520
HOWELL ST INTERSECTS

19TH AV W (NORTH KANSAS ( FROM 1900 BURLINGTON ST

ZIP CODE 64116 200 A D M Soybean Proces

19TH ST E -FROM 1900 MAIN

ZIP CODE 64108 Vacant WALNUT INTERSECTS

114 Vacant GRAND AV INTERSECTS

MC GEE ST TRFWY INTE

MC GEE ST INTERSECTS
OAK INTERSECTS

LOCUST ST INTERSECTS Vacant 525 Propane Industrial prope 241-4200 604 Kansas City Power & Light C (Substation) CHERRY ST INTERSECTS 619 Vacant 619 Vacant 620 Kansas City Power & Light C (Substation)

HOLMES INTERSECTS
707 Betco Scaffold 474-000
CHARLOTTE INTERSECTS
814 C & D Auto Salvage Inc 421819 Tension Envelope Building

Floors
3d Fl Tension Envelope Co
5th Fl Tension Envelope Co
(Personnel)
9th Fl Tension Envelope Co 9th Fl Tension Envelope
Operations)
CAMPBELL INTERSECTS
901 Waco Scaffolding & Equicontr sup 221-0747
906 Barco Inc whse 471-5784
910 Barco Inc (Store Rm)
919 Glasco Electric Co elected
HARRISON INTERSECTS
1014 Sentry Protective Alexander 1014 Sentry Protective Alarma 1023 B R W Liquidations (Who 421-7644 TROOST AV INTERSECTS

4601 Van Stratten Alta M ⊚

WYANDOTTE INTERSECTS

**VOTARY PUBLIC - SECRETARIAL SERVICE** 

S

نى

نِ

 $\mathbf{\alpha}$ 

M

Ш

0

Z 0

 $\alpha$ 

Ō

SERVICE

ESTATE

REAL Ш

INVESTMENT

COMMERCIAL

COMPLETE

**662**1

Kansas

邕

Street,

\*

<del>1</del>80

Building,

Services

913-341-4200

Phone :

E 18TH ST—Contd 3341 Limpus Mfg Co Inc 241-2982 INDIANA AV INTERSECTS BALES AV INTERSECTS ASKEW AV INTERSECTS 3601 A-J Mfg Co air conditioning registers 231-5522 MONROE AV INTERSECTS 3701 Vacant 3722 Lawless & Johnson rug clns & installed 231-7135
Western International Delivery Inc 241-6513

CLEVELAND AV INTERSECTS NORTON AV INTERSECTS
JACKSON AV INTERSECTS
4209 Breen M E Mrs ©
SPRUCE AV INTERSECTS SPRUCE AV INTERSECTS
4300 Bethel Baptist Church 241-0160
KENSINGTON AV INTERSECTS
4412 Copenhaver Charles © 231-6884
CYPRESS AV INTERSECTS
4501 Allen David W © 483-6037
\*Eckinger Linda C 241-6907
4505 White Eug Mrs ©
4509 Ballew Harry A © 483-4058
4511 Morgan Ernie F © 241-5693
EI MUCOD AV INTERSECTS ELMWOOD AV INTERSECTS

4601 Van Stratten Alta M @ 483-8915 4609 Vacant 4615 Walker Ruth LAWN AV INTERSECTS
4703 Mitchell Jack S workshop
4705 Mitchell Jack S © 241-0512 4706 ★Bernol Aurelia 4708★Mc Cubbin Roy E 241-1720 4710 Hart 4710 Hart
4714 Eversole Wm G ⊚ 241-2943
4715 Flavell David A 483-5723
4716★Tinsley Hattie ⊚ 231-4455
LISTER AV INTERSECTS
4809 Ballou Donald L ⊚ 241-7158
4810 Herring Chas W ⊚ Rear Vacant
4811 Cubbage Wm J © 241-1976
4815 Wright Russell © 4816 Gray Eddie A © 241-0153
4818 Nelson Eleanore M Mrs © 241-4843
4819 Compas Miguel
4820 Vacant 4821 Anderson Jerome 4822★Patswald Beryl D 231-4612 4823★Holland Bonnie 483-6120 4824 Vacast

4824 Vacant 4827★Flood David W 483-1840 482 / Mriood David W 483-1844 4828 Nelson Ina B 483-5371 4831 Siren Dawn M 241-7570 4832 No Return 4835 Thomlin Marjorie Mrs 4837 Vacant 4842 Vacant 4843 Roland Lyle D © 483-2958 4845 Adams Garnett H ©

4845 Adams Garnett H ©
4847 Adams Geneive © 241-2155
4851 Mc Laughlin Bernard A © 4834853 Collier James E © 241-4961
4940 Trader John D © 231-5141
4946 Landes Paul J © 231-1347
4950 Bears Paul D © 231-4881
HARDESTY AV INTERSECTS
(NOT OPEN BET BRIGHTON AV
AND HARDESTY AV)
5412a Vacant 5412a Vacant
5412a Wilson David 483-0197
5502 Chavez John R @ 241-1613
5508 Sugg Patk @ 483-7247
5512 Malone Irene Mrs @ 231-7178
5514 Vacant

483-4179

TOPPING AV INTERSECTS
ZIP CODE 64126
BELLAIRE AV INTERSECTS
5900 Moore J L © 483-2472
5904 Jacobs Chris © 231-4957
5906 Bennett Raynard W © 231-6337
5907 Gardner Richd R © 483-6321
WHITE AV INTERSECTS
(NOT OPEN BET WHITE AND
FULLER AV)
FULLER AV INTERSECTS
6500 Repezyk Mike 241-4281
6501 Caldarella Anthony S ©
6506 No Return
6507 Gardner Wayne © 483-0743
6508 Vacant 6508 Vacant
6513 Falco Joe M ⊚ 483-6959
6519 Dec Tad J ⊚ 241-3505
BENNINGTON AV INTERSECTS
6603 Hodges Douglas ⊚ 483-5688
6607 Stahley Home Products 231-8433
Hodges Marvin P ⊚ 231-7967
6609 Brandon Dale P ⊚ 241-6498
6611 Haskell Marie 241-0559
6617★Starhm John ⊚ 6508 Vacant 6621★Hickman Jarry L ⊚ NEWTON AV INTERSECTS

6700 Broski Frank B © 231-8913 6701 Adamczak Andrew J © 483-0853

6703 Vacant 6705 Davidson's Automatic Washer Repair 241-0388

241-0388
Davidson Le Roy © 241-0388
6711 Kreeger Bernice N 241-5949
6715 Turner Wm ©
6717 Davidson Wm T © 483-4484
EWING AV INTERSECTS
6808 Saint Stanislaus Church 231-1668
Faller Henry E Rev 231-1668
CAMBRIDGE AV INTERSECTS
6917 Szturo Barny © 241-2364
WINCHESTER AV INTERSECTS

(NOT OPEN BET WINCHESTER AV AND BRISTOL AV) (NOT OPEN BET WINCHESTER AV AND BRISTOL AV) BRISTOL AV INTERSECTS CORRINGTON AV ENDS CRYSTAL AV INTERSECTS (NOT OPEN BET CRYSTAL AV AND SKILES AV)
K C S R R INTERSECTS
MANCHESTER AV INTERSECTS
SKILES AV INTERSECTS

18TH ST W -FROM 1800 MAIN WEST

ZIP CODE 64108

192

BALTIMORE AV INTERSECTS BALTIMORE AV INTERSECTS
109 Graphic Arts Services 421-3879
110 One Ten Building ofc bldg
J & J Typesetting 471-6243
112 Hotz Company Inc whse
114 Ofc Building
Hotz Company Inc 842-4932
115 Paragon Products Inc souveniers
842-0696
116 Vacant 118 Vacant 119 Bay Leather Corp 421-7165
 124 Neale Printing 842-5038
 128 Vacant
 130 Vleisides Photo Studio 421-1077

WYANDOTTE INTERSECTS 214 Gelco Courier air cargo 474-8944 Gelco Courier del serv 474-8944 215 Commonwealth Amusement Corp 474-3050 474-3050
Commonwealth Theatres Inc 474-3050
Commonwealth Theatres Inc film
leasing dept 474-3050
Commonwealth Theatres Inc
concession dept 474-3050
217 Commonwealth Theaters Inc adv ofc

217 Commonwealth Theaters Inc adv ofc 219 Art Lithocraft Co 421-8335 Bsmt Burd & Fletcher Co (W E P M Div) (Whse) 842-2261 220 Sebring & Co whol & mfg 842-8141 CENTRAL INTERSECTS

1st Fl Wolfe Viola 842-1563 2d Fl Vacant 1st Fl Haugen Harry 471-8583 406 Vacant 1st Fl Haugen Harry 471-8583
406 Vacant
2d Fl Ford Alma Mrs 842-5205
408 Fitzpatrick Calvin 221-8197
1st Fl Jordan Nancy
2d Fl Schuber Jos W 420-0605
412 Hernandez Antonio ⊚
414 Arreguin Raymond M ⊚ 221-4758
416 Gonzales Salvador 221-2497
Hernandez Robt 421-1015
422 Hernandez Joachim ⊚ 471-5478
WASHINGTON ST INTERSECTS
500 Vacant
504 Nottingham Apartments 221-8546
Bsmt\*Lutes Emette 221-3029
101 Hyden Kenneth 421-7294
102 Riggs L
103 Loza
104 Hontz J

104 Hontz J 105 Chorn Buvena V 842-8517 106 Cabrea 107 Luis 108 Magdalino Philip 109\*Atkisson Dennis 221-8546

110 Vacant 111★Manig T 842-4126 112★Marks Carl

114 Vacant 115 Murphy Patk H 842-8599 116 Vacant 117 Wilhamson Louis 421-2897 201\*Price Charles 842-4314

202 Vacant 203 Vacant 204 Mc Carty Catherine 421-1762 205 Vacant 206 Ramond

207 Zavala 208 Vacant 209★Paulson Ronnie 210\*Ramirez L 211 Dugent 212★Wester Les 214 Vazquez

215 Ross L 216 Singer 301 Chadd Gladys 842-8674 302 Lopez 303 Santillian 303 Santillan 304 Finkle Lester 221-8056 305\*Snyder Deleros 471-4921 306 Sanchez Paul J 307 Squires Ruby M Mrs 471-3699 308 Spangly 308 Snavely
309 Mulhollan Ruth E Mrs 221-9572
310\*Salazar Robt 471-7399
311 Padilla 312★Lopez M 314 Monarca
316 Anderson Kenneth L
317\*Hardin B 474-3038
PENNSYLVANIA AV INTERSECTS

JEFFERSON INTERSECTS 711 Seven Eleven Apartments 1 Vacant STREET CONTINUED
SUMMIT ST INTERSECTS

(NOT OPEN BET THREE
FOURTHS BLK WEST OF SUMMIT
AND MADISON AV)
MADISON AV INTERSECTS
BELLEVIEW AV INTERSECTS
W PENNWAY ST INTERSECTS
JARBOE ST INTERSECTS
1100 Blackmon Carol A 474-3387
1101 Coleman Donna Mrs 842-1754
1102 Vacant
1103 Herrera Manuel 474-5748
1104 Shelby Cheryl Mrs 474-8302
1106 Vacant

1106 Vacant 1105 Vacant 3★Everheart Amelia 1111★Ledesma Jose 1112 Vacant

1114 Lewis Francis L 421-0826 1129 Hall Brookie M 221-5288 1131 Johnson L George 1133 ★ Brigs Twila 421-6824

ZIP 20DE 64102 HOLLY INTERSECTS MERCIER INTERSECTS

18TH ST TER E —FROM OPP 1814 CLEVELAND AV EAST

ZIP CODE 64127 MYRTLE AV INTERSECTS (NOT OPEN BET MYRTLE AV AND ½ BLK WEST OF CHELSEA AV)

CHELSEA AV INTERSECTS
4809 Hamby Ralph ⊚ 231-5604
4820 Overman Delbert ⊚ 483-5760
4832 Hansuld Charles W ⊚ 231-1868
4834 Mc Million James 483-5696
4842 Cooper
POPLAR AV INTERSECTS

ZIP CODE 64126
6320 Wise Chas S III 231-5684
6325 \* Mansker Larry © 231-1082
6401 Payne Alvin L © 483-5140
6409 Turowski Joseph © 241-3644
6410 \* Dobson Larry © 483-1475
6411 Locascio Leonard © 483-8410
6413 Buga Mike © 231-7942
6417 Cutler Loren L ©
6500 Yingling Floyd C © 483-7142
6501 \* Ewing Robt L © 231-7949
6503 Altis Jeff ©
6507 Friedly Lewis W © 483-44445 6503 Altis Jeff ©
6507 Friedly Lewis W © 483-4445
6508 Willis Ray E © 241-8062
6511 Oliver Charles G © 241-2423
6517 Mays Wm J © 483-3733
6518 Wrzesien Bruno © 241-0418
6521 Rose Arth R © 241-5847
6525 Adkins Wm H © 483-1094
6526 Winters Wayne ©

19TH AV E (NORTH KANSAS CITY) FROM 1900 ERIE EAST TO HOWELL

ZIP CODE 64116 405 Medical Center 471-2414 Suites A Mullins Pileggi & Haley Md's Inc

A Mullins Pileggi & Haley Md's Inc phys 471-2414 A Mullins Bernard L phys 471-2414 A Pileggi Felix A phys 471-2414 A Haley Ted M phys 471-2414 B Robert's Prescriptions 471-4149 C Hodge Richd M dentist 221-3255 D Nourbakhsh Mahmoud M phys 471-0909 471-0909 FAYETTE ST INTERSECTS (NOT

522 Northland Justrite gro 421-6176 HOWELL ST INTERSECTS

19TH AV W (NORTH KANSAS CTT) FROM 1900 BURLINGTON ST VI

ZIP CODE 64116 110 State Hwy Dept (ENG) 421-4780 200 A D M Milling Co elev (soy beans process plant) 221-2117

19TH ST E -FROM 1900 MAIN EAST

ZIP CODE 64108
7 National Fabrics Co Inc 421-5220 WALNUT INTERSECTS

GRAND AV INTERSECTS

MC GEE ST TRFWY INTERSECTS

MC GEE ST INTERSECTS OAK INTERSECTS

93

LOCUST ST INTERSECTS 511 American Auto Parts Inc stge

515 Vacant
525 Bowman Constn Co parking lot
604 Kansas City Power & Light Cons.
Substation
CHERRY ST INTERSECTS

619 Vacant
620 Kansas City Power & Light Co.
Substation

HOLMES INTERSECTS
707 Seers Crane Rentals 471-3284
708 J T Supply Co Inc tooling sup
842-3734
722 D's Bar & Grill tavern 471-9555
CHARLOTTE INTERSECTS
800 Tension Envelope parking let
805 Better Foods Wholesale Grocery Co
842-6850
809 Friction Materials Inc brake shee
rebuilding 471-2682
814 C & D Auto Salvage Co 421-3802
819 Tension Envelope Building
Floors HOLMES INTERSECTS

Floors
3d Fl Tension Envelope Corp 471-380
5th Fl Tension Envelope Corp Unit
9th Fl Tension Envelope Corp Unit
CAMPBELL INTERSECTS

CAMPBELL INTERSECTS
901 Waco Scaffolding & Equipment Cocontr sup 221-0747
906 Barco Office Equipment Co whee
471-5784

910 Barco Office Equipment Co (Stora Rm) 919 Glasco Electric Co elec equip 421-70 HARRISON INTERSECTS

narrison intersects
1014 Sharp Bros Contracting Co 474513,
1023 Renner Supply & Millwork Co
(Millwork Facility) 842-6041
TROOST AV INTERSECTS

1114 Precision-Bilt Parts Co (Employed Parking Lot)
FOREST AV INTERSECTS
1212 Merchants Delivery Co express parcel del 221-4141
Merchants Contract Del Inc contract furniture del 221-4141
1219 Belger Cartage Service (Bp. Ofc)
474-3250

1219 Belger Cartage Service (Br. Oct.)
474-3250
TRACY AV INTERSECTS
1316 Martin Mech Co boiler repr & 471-0543
LYDIA AV INTERSECTS
1411 Kansas City Iron & Metal salvage yard 471-2854
GROVE ST INTERSECTS
1414 Regal Aluminum Window & Door 421-3625
1419 Timberline Inc wholesale lbr & Martin 421-0117
1433 Vacant
PASEO INTERSECTS
1500 Dixie-Lan Bar-B-Que (whse)

1500 Dixie-Lan Bar-B-Que (whse)
421-8759
1510 F & G Auto Service 471-8687
1512 Vacant
1514 Vacant
1516 Vacant

1518 Dixie-Lan Bar-B-Cue 421-8939 1520 Vacant VINE ST INTERSECTS

VINE ST INTERSECTS
1601 Blankinship Distributors What
1602 Arnolds Place 471-9119
1604 Vacant
Rear No Return
1608 No Return
Baxter Frank 921-5623
1608½ No Return
1610 Vacant
Rear Vacant
1612 Baxter Emma Rev 474-8515
1614 Church Of The Living God The

1614 Church Of The Living God The HIGHLAND AV INTERSECTS

Professional

Over 58 Years With Never A Loss To Any Investor, • Never A Dividend Missed • Accounts Insured To \$40 July

DOWNTOWN KANSAS CITY, MO. 1001 Walnut

NORTH KANSAS CITY OFFICE, 1804 Swift

E 18TH ST—Contd
5412\*Hamilton C K © 241-8951
5502 Upp Ethel A Mrs © 483-6141
5508\*Sugg Patk
5512 Malone Ossie B © 231-7178 Rear Vacant 5514 Goldsmith John C ⊚ 241-7511

TOPPING AV INTERSECTS
ZIP CODE 64126
BELLAIRE AV INTERSECTS
5900 Moore Jackson L @ 483-2472
5903 Sanders Raymond 231-1626
5904 Jacobs Chris 231-4957
5906 Bennett Raynard W @ 231-6337
5907 Gardner Richd R 483-6321
WHITE AV INTERSECTS
(NOT OPEN BET WHITE AND
FULLER AV)
FULLER AV INTERSECTS
6500 Rzepczyk Mike 241-4281
6501 Caldarella Anthony S @
6506 No Return
6507 Daniel James M @
6508 Vacant 6508 Vacant 6513 Falco Joe M © 6519 Wood John O © BENNINGTON AV INTERSECTS

BENNINGTON AV INTERSECTS
6603 Hodges Douglas ⊚
6607 Hodges Marvin P ⊚ 231-7967
6609 Brandon Dale P ⊚ 241-6498
6611 No Return
6617 Bates John ⊚ 241-0832
6621 Wilson Rose Mrs ⊚ 241-1117
NEWTON AV INTERSECTS
6700 Broski Mary M Mrs ⊚ 231-8913
6701 Adamczak Andrew J ⊚ 483-0853
6703 Fairbairn Noah ⊚ 483-2369
6705 Davidson's Automatic Washer Repair
241-0388
Davidson Le Roy ⊚ 241-0388 241-0388
Davidson Le Roy © 241-0388
6711\*Haskell Marie L Mrs 241-0559
6715 Turner Bill R ©
6717\*Davidson Wm © 483-4484
EWING AV INTERSECTS
6808 Sain Stanislaus Church 231-1668
Faller Henry E Rev 231-1668
CAMBRIDGE AV INTERSECTS
6917 Sytup Berry © 241-2364

6917 Szturo Barny © 241-2364 WINCHESTER AV INTERSECTS

(NOT OPEN BET WINCHESTER AV AND BRISTOI AVA (NOT OPEN BET WINCHESTER AV AND BRISTOL AV) BRISTOL AV INTERSECTS CORRINGTON AV ENDS CRYSTAL AV INTERSECTS (NOT OPEN BET CRYSTAL AV AND (NOT OPEN BET CRISTAL AV A SKILES AV) K C S R R INTERSECTS MANCHESTER AV INTERSECTS SKILES AV INTERSECTS

18TH ST W -FROM 1800 MAIN WEST

ZIP CODE 64108

BALTIMORE AV INTERSECTS 110 One Ten Building ofc bldg Stone Enterprises film exhibitor 842-5814
Thomas & Shipp Films Inc 421-1692
112 Key Intl Film Distributors Inc whse
113 Market-Masters electronics 474-5870 113 Market-Masters electronics 474-5870
114 Ofc Building
Hotz Company Inc 842-4932
115 Daragon Prod soveneirs 842-0696
116 Ambrosi-Bros Cutlery distr-nut & bolt fasteners 421-1277
118 Kays D W Co 471-0154
119 Bay Leather Corp HA1-7165
124 Neale-Prntg 842-5038
128 A Printing Establishment 421-5780
130 J&J Typesetting 471-6243

WYANDOTTE INTERSECTS 214 Apollo Airways air cargo 474-8944 Bankers Dispatch Corp del serv 474-8944
International Air Courier air cargo
474-8944 215 Commonwealth Amusement Corp

474-3050
Commonwealth Theatres Inc 474-3050
Commonwealth Theatres Inc film
leasing dept 474-3050
Commonwealth Theatres Inc
concession dept 474-3050
Tarkio Popcorn Contracting Corp
popcorn distr 474-3050
217 Commonwealth Theaters Inc adv ofc
219 Art Lithcoraft Co 421-8335
Besmt Burd & Fletcher Co (W E P M Div)
(Whee) 842-2261
220 Sebring & Co window coverings
842-8141
CENTRAL INTERSECTS

CENTRAL INTERSECTS

402 Kingsbury Wm 404★Martin Irene

406 Haugen Harry 471-8583 Starling Jean
Rea Leslie A 842-8062
408 Lewis J D
410 Jordan Bonnie Mrs 421-2236
412 Hernandez Sarah Mrs ⊚ 471-7213

413 R & J Parking Lot
414 Arreguin Raymond M © 221-4758
416 Gonzales Salvador 221-2497

\*Hernandez Robt 421-1015
422 Hernandez Joachim © 471-5478
WASHINGTON ST INTERSECTS
500 Vacant WASHINGTON ST INTERSECTS
500 Vacant
504 Nottingham Apartments
Bsmt\*Lutes Emmett
101 Goheen Mary Mrs 421-7294
102 Vacant

★Buck Richd 104 Vacant 105★Chorn Buvena V 842-8517 106\*Strohrich James 107 Atterbury Charles E 471-2837 108\*Magdalino Philip 109 Simcoe Jane Mrs 110 Vacant

111**★M**arques Roberto 112 Vacant

112 Vacant
114 Store Rm
115\*Murphy Patk
116 Troeger Wm L
117\*Boin Larry 471-2506
201\*Magdaleno Aurolio 474-3027
202 Vacant
203\*Kerns Leroy Jr 203★Kerns Leroy Jr

204

Johnson Marvin 2005\*Tahach Jacqueline 474-6527 206 Shell S W 207 Vacant 208\*Donovan Lawrence 474-8168

ZUS\*LONOVAN LAWRENCE 474-816 209 Buitron Josephine 471-6357 210\*Ross Lee 211 Kerns Duane 842-1492 212\*Webster John J 214 Correa Jose L 215\*Tores Mario

216 Vacant 217 Vacant 301★Hutson Richd 305 Vacant

306 Store Rm 307 Squires Ruby M Mrs 471-3699 308 Mc Allister Geo E 221-3993 309 Mulhollan Ruth E Mrs 221-9572 310 Vacant

310 Vacant 315\*Vchoa Ted 316 Anderson Kenneth L 317\*Jorgensen Mary L 221-5496 505 Eighteenth Street Apartments 1stfl Vacant

Vacant
Vacant
507 Apartments
1stfl Vacant
3d Fl Vacant

509 Murphy Patk H 842-8599 511 Smith Chester F PENNSYLVANIA AV INTERSECTS

JEFFERSON INTERSECTS 711 Seven Eleven Apartments
1\*Reny Ronnie D 474-6276
2 Vacant 3★Rhoads F 474-9166

4 Pasada Delores 5\*Holt Bill 6\*Waidlon Sandra 7 Vacant 8 Vacant 9 Vacant 10 Vacant 11 Vacant 12 Vacant

13 Vacant

14 Vacant
STREET CONTINUED
SUMMIT ST INTERSECTS

(NOT OPEN BET THREE
FOURTHS BLK WEST OF SUMMIT
AND MADISON AV)
MADISON AV INTERSECTS
BELLEVIEW AV INTERSECTS
W PENNWAY ST INTERSECTS
JARBOE ST INTERSECTS
1100 Blackmon Carol A 471-7861
1101 Coleman Donna Mrs 474-8021
1102 Vacant
1103 Vacant
1104 Shelby Cheryl Mrs 474-8302
1105 Vacant
1111 Brown Sarah 471-7438
1112 Vacant
1133 Kaufman Pamela 474-5426

ZIP 20DE 64102 HOLLY INTERSECTS MERCIER INTERSECTS

18TH ST TER E —FROM OPP 1814 CLEVELAND AV EAST

ZIP CODE 64127

MYRTLE AV INTERSECTS (NOT OPEN BET MYRTLE AV AND ½ BLK WEST OF CHELSEA AV)

CHELSEA AV INTERSECTS 4809 Hamby Ralph © 483-6245 4820 Overman Delbert 483-5760 4832±Saltkill Clyde © 483-7123 4834 Johnson Mariann 4842 Ford Laura 231-1457 POPLAR AV INTERSECTS

ZIP CODE 64126 ZIP CODE 64126
6320 Monteleone Dominick T © 241-6014
6325 Cravens Jerry © 483-0123
6401 Payne Alvin L © 483-5140
6409 Tourowski Joseph © 241-3644
6410 Jones Lawrence A ©
6411 Locascio Leonard © 483-8410
6413 Buga Mike ©
6417 Cutler Loren L ©
6500 Vacant
6501 O'Dell W Vernon © 231-6665
6503 Altis Jeff ©
6507 Friedly Lewis W © 483-4445 6503 Altis Jeff ©
6507 Friedly Lewis W © 483-4445
6508 Willis Ray E © 241-8062
6511 Oliver Charles G © 241-2423
6517 Mays Wm J © 483-3733
6518 Wrzesien Bruno © 241-0418
6521 Rose Arth R © 241-5847
6525 Adkins Wm H 483-1094
6526 Winters Wayne ©

19TH AV E (NORTH KANSAS CITY) FROM 1900 SWIFT EAST TO RIPLEY

ZIP CODE 64116 ERIE INTERSECTS 405 Medical Center 471-2414 Suites

Suites
A Mullins & Pileggi Medical Center phys 471-2414
A Mullins Bernard L phys 471-2414
A Pileggi Felix A phys
A Perico Carlos J phys 471-2414
A Haley Ted M phys 471-2414
B Robert's Pharmacy 471-4149
C Hodges Richd M dentist 221-3255
D Colorite Inc distr films 471-2377
FAYETTE ST INTERSECTS (NOT OPEN)

OPEN) 22 Northland Thriftway gro (br) 421-6176 GENTRY ST INTERSECTS (NOT HOWELL ST INTERSECTS

HOWELL ST INTERSECTS (NOT OPEN)
OPEN)
OZARK ST INTERSECTS (NOT OPEN)
POLK ST INTERSECTS (NOT OPEN)
QUEBEC ST INTERSECTS (NOT OPEN) RIPLEY ST INTERSECTS (NOT OPEN)

19TH AV W (NORTH KANSAS CITY) FROM 1900 BURLINGTON ST WEST

110 State Hwy Dept (ENG) 421-4780 200 Tabor Milling Co mill-elev 221-2005

19TH ST E -FROM 1900 MAIN EAST

ZIP CODE 64108 7 National Fabrics Co Inc 421-5220 WALNUT INTERSECTS

114 Comet Printing Service 842-7285 116 Leonard Donald L GRAND AV INTERSECTS

MC GEE ST TRFWY INTERSECTS

OAK INTERSECTS

LOCUST ST INTERSECTS 511 American Auto Parts Inc stge 515 Vacant 525 Bowman Constn Co parking lot 604 Kansas City Power & Light Co Substation CHERRY ST INTERSECTS 619 Vacant

620 Kansas City Power & Light Co Substation

HOLMES INTERSECTS

HOLMES INTERSECTS
706 Vacant
707 Seers Crane Rentals crane rental
471-3282
708 J T Supply Co Inc 842-3734
714 Vacant
718\*Lumpkins Mary
722 Mary's Bar & Grill 471-9158
CHARLOTTE INTERSECTS
800 Tenging Envelope parking lot 800 Tension Envelope parking lot

805 Better Foods Wholesale Groomy Ca 842-6850

842-6800
809 Friction Materials Inc brake show rebuilding 471-2682
814 C & D Auto Salvage Co auto wreckers 421-3802
819 Tension Envelope Building

819 Tension Envelope Building
Floors
3d Fl Tension Envelope Corp 471-077
3d Fl Tension Envelope Foundation
471-0979
5th Fl Tension Envelope Corp Unit
9th Fl Tension Envelope Corp Unit
CAMPBELL INTERSECTS
901 Waco Scaffolding & Equipment Co
contr sup 221-0747
906 Barco Office Equipment Co when
471-5784

471-5784
910 Barco Office Equipment Co (8

910 Barco Office Equipments
Rm)
919 Glasco Electric Co elec equip 4214
HARRISON INTERSECTS
1014 Sharp Bros Contracting Co 474-513
1023 Sharp Bros Stge Lot
TROOST AV INTERSECTS

1114 Vacant
FOREST AV INTERSECTS
1212 Mistletce Express Service 221-4141
Merchants Delivery Co 221-4141
1219 Belger Cartage Service (Rr) and applications of the control of

221-4141

1219 Belger Cartage Service (Br) cap as 474-3250

TRACY AV INTERSECTS

1316 Martin Midwest repr blrs & widg 471-0543

LYDIA AV INTERSECTS

1411 Kansas City Iron & Metal 471-364

1418 Regal Aluminum Co storm down 421-3625

1419 Timberline Inc wholesals Br 421-0117

1433 Vacant

PASEO INTERSECTS

1500 Dixie-Lan Bar-B-Que Parking Let
1510 Bagby & Sons auto repr 421-761

1512 Vacant

1514 Vacant

1514 Vacant

1516 Dirie-Lan Bar-B-Que 421-633 1520 Vacant VINE ST INTERSECTS

1600 Blankinship Distributors When 1602 Arnold's Place 471-9119 1604 Vacant 1606 Haskins John @ 421-7631 1606 Williams Ernie @ 1608 Scott Randolph

Rear Vacant 1608½ Vacant 1610 Stovall Mollie

1610 Stovall Mollie
Rear Knighton Lois Mrs
1614 Church Of The Living God Tas
1612 Baxter Emma Rev 474-8515
HIGHLAND AV INTERSECTS
1701 Vacant
1711 Colum Lula Mrs @ 842-2537
1711½ Miller Estella Mrs 421-3318
1713½ Vacant
1715½ Williams John 471-5597
1717 Vacant

1717 Vacant

WOODLAND AV INTERSECTS
ZIP CODE 64127
1818 Attucks School 421-8235
1912 Mason Aluminum Prod 423-7240
1913 Manning Metals Products Inc
231-3379
2000 Jetalum Corporation mfg storm
windows & doors 231-7011
2002 Howmet Corporation home
improvement 231-2800
EUCLID AV INTERSECTS
2007 Western Engineering & Supply 5
483-1939
2008 Vacant

2008 Vestern Engineering & Supply
483-1939
2008 Vacant
2010 Toblers Flowers Inc wholesals
flowers 241-6150
2011 Schooley Printing & Stationary
2016 Nasco K C wholesals wide or 241-4566
2019 Quality Roofing Co (Whee)
2022 Roberts Door & Window mig or & windows 231-4343
2035 Quality Roofing Co contre 211Donovan R W Co mfr agt 211-4
2039 Grace Temple Church
BROOKLYN AV INTERSECTS
2208 Meek Fannie L Mrs © 455-68
2211 Davis Waterproofing Co 231-77
PARK AV INTERSECTS
2313 Mitchell Building Material
OLIVE ST INTERSECTS
(NOT OPEN BET OLIVE AND
AGNES AV)
2411 No Return

agnes av intersects 3007 Regency Carpet 483-2240 3009 Williams Rosie B Mrs © 488-

Where To Buy?

Consult the Classified **Business** Lists This

Directory

# NO. 1 LOCAL TION OF LABO BROTHE (ERS LC) AN FEDERATIO J Skilled Cro WORKE AMERICAN F presenting : INTERNAT -ECTRICAL AFFILIATED WITH

0.

ż

103d

تب

EASTER CLEANING FOR CARS, TRUCKS NEEDSCOMMERCELL | 531-1415 RAILERS, BUSES ...ANY OR Ш ZO STRLIL Ĭ 0



# NORTHWESTERN MUTUAL LIFE INSURANCE CO.

OF MILWAUKEE, WISCONSIN

32

4707 Belleview Av. (K.C., Mo.)

W 18TH ST—Contd
215 Commonwealth Amusement Corp
471-2390
Commonwealth Theatres Inc 471-2390
Commonwealth Theatres Inc film

Commonwealth Theatres Inc film leasing dept 471-2390
Commonwealth Theatres Inc concession dept 471-2390
Tarkio Popcorn Contracting Corp popcorn distr 471-2390
Victor Cinematic Importing & Distributing Corp film distrs 842-6649
Art Lithocraft Co 421-8335 on Burd & Fletcher Co (W. F. P. M.

Bsmt Burd & Fletcher Co (W E P M Div)
(Whse) 842-2261 220 Sebring & Co window coverings 842-8141 CENTRAL INTERSECTS

402 Starling Jean
404 Hughes Daryl 221-1643
406 Haugen Harry 471-8583
Ford Alma Mrs 842-0883
★Rea Leslie A 842-8062
408★Connatzer Lemuel 221-4897
410 Jordan Bonnie Mrs 421-2236
412 Hernandez Sarah Mrs ⑨ 471-7213
413 R & J Parking Lot
414 Arreguin Raymond M ⑨ 221-4758
416 Gonzales Salvador 221-2497
422 Hernandez Joachim ⑨ 471-5478
WASHINGTON ST INTERSECTS
500 Vacant
504 Nottingham Apartments 421-8763
Bsmt★Bedford A R
101 Goheen Mary Mrs 421-7294
102★Barlow S

101 Goheen Mary Mrs 421-7
102★Barlow S
103 Vacant
104★Reedy M
105★Chorn Buena
105 ★Chorn Buena
107 Dennis James 471-3395
108 Auen Geo F 474-5369
109★Simcoe Jane Mrs
110★Sotello S
110★Sotello S

114 Vacant 115 Mc Kenna L 842-5328

114 Vacant
115 Mc Kenna L 842-5328
116 Troeger Wm
117 ★ Leonard I
201 ★ Drounette Hardy R
202 ★ Auer Geo F 474-5369
203 ★ Jorgenson Kenneth 221-9653
204 ★ Jimenez R
205 Martin Frank M 471-3699
206 Shell S H
207 Baumer R
208 Stegner Wm
209 Lay Rosalie Mrs
210 ★ Rios Joe
211 ★ Egbert D
212 Vacant
214 ★ Fisher L W
215 ★ Woods V
216 Hood W R 842-4907
217 Merritt Joy
301 Vacant
302 ★ Floyd R

111 Vacant 112 ★Conaghan J E

114 Vacant

302★Floyd R

304 ★Boin Larry 305 Concannon Howard 306 Lusten H J 842-3763

308 \* Perez D 309 Milliman Alleta Mrs 221-0935 310 Vacant 311 \* Owens M

314 ★ Brewer Larry 421-6949

1stfl Savage Phoebe Mrs 842-7876

lstfl Vacant 3d Fl Vacant 509 Murphy Patk H 842-8599 511 Mulhollan Ruth E Mrs 221-9572 PENNSYLVANIA AV INTERSECTS

315 Vacant 316 Anderson K L

317★Shouse A N 505 Eighteenth Street Apartments 2dfl Vacant

612 Bartlow Court Apartments 24 Fulmer John E 471-6590

618 Apartments
17\*Karns Maria
18 Hess Eliz M Mrs 471-7631

19 Vacant 20 Miller Wm 421-0364 21 Vacant

24 Fulmer John E
614 Apartments
23 Miller James
Bsmt Vacant
616 Apartments
25 Vacant
26 Vacant
27 Turner Everett
28 Vacant

29 Vacant 30 Vacant 31 Vacant

32 Vacant

303 Vacant

307 Vacant

RON E. SCHERMACHER, C. L. U., General Agent

Tel. 531-6500

#### 22 Stearns Charles T

22 Stearns Charles 1 620 Apartments 11 Brown Robt E 471-4381 12 Dever Andrew 13 Hewett Ronnie 14 Hewett Le Lavern

15 Vacant 16 Vacant 622 Apartments 3★Simerly Lester 4 Miller Wm

Vacant 6 Vacant

Vacant Vacant Vacant Vacant

10 Babb James
624 Apartments
2 Vacant
626 Apartments
1 Vacant
JEFFERSON INTERSECTS

711 Seven Eleven Apartments
1 Miller Bonnie
2★Conklin Harley E
3★Dinwiddie Don

4 Vacant 5 ★ Ford Lester 6 ★ Hankins Edgar 7 Vacant 8 Vacant 9 Vacant

10 Vacant

12 Erwin K
13\*Weaver Bill
14 Vacant
STREET CONTINUED

721 \* Franse Carol Mrs 471-3986 SUMMIT ST INTERSECTS

(NOT OPEN BET THREE (NOT OPEN BET THREE FOURTHS BLK WEST OF SUMMIT AND MADISON AV) MADISON AV INTERSECTS BELLEVIEW AV INTERSECTS W PENNWAY ST INTERSECTS W PENNWAY ST INTERSECTS JARBOE ST INTERSECTS 1100 Wilson Constance 1101 Coleman Donna Mrs 474-8021 1102 Rodriquez Marqarita 221-2123

1103 Vacant

1103 Vacant 1104 Shelby Cheryl 474-8302

1104 Shelby Cheryl 474-8302 1105 Vacant 1106 Jacobs Rose 421-7742 1107 Johnson Linda M 1108 Jones Brenda 221-2319 1109★Garrett Karen 471-4547 1110 Canaday Sarah A Mrs 471-3352 1111★Robinson Maurice 221-1335 1112 Greenwood Rutha Mae 474-4998 1114★Nickerson Barbara

1114 Naterson barbara 1115 Hardin Mable 1117 Vacant 1119 Swan Wanda Mrs 221-4578 1121 Vacant 1123 Reed Christina 221-2120

1125 Vacant 1127 Vacant

1129 Wells Brookie 221-5288

1131 Vacant 1133 Vacant

ZIP 20DE 64102 HOLLY INTERSECTS MERCIER INTERSECTS

#### 18TH ST TER E —FROM OPP 1814 CLEVELAND AV EAST

ZIP CODE 64127 MYRTLE AV INTERSECTS
(NOT OPEN BET MYRTLE AV
AND ½ BLK WEST OF CHELSEA AV)

CHELSEA AV INTERSECTS 4816 Vacant. 4816 Vacant 4820★Rainey Roy ⊚ 241-9593 4832★Sugs Robt L 241-3812 4834 Vacant 4842★Ford Laura 231-1457 POPLAR AV INTERSECTS

ZIP CODE 64126
6320 Monteleone Dominick T ⊚ 241-6014
6325 ★ Craven Jerry ⊚ 483-0123
6401 Payne Alvin L ⊚ 483-5140
6409 Touroski Joseph ⊚ 241-3644
6410 Jones Lawrence A ⊚
6411 Locascio Leonard ⊚ 483-8410
6413 Buga Mike ⊚

6417 ★ Cutler Loren L 6500 Love Galen M ⊚ 6501 O'Dell Wm V ⊚ 231-6665 6503 ★ Altis Jeff ⊚ 6507 Friedly Lewis W @ 483-4445

6508 Willis Ray E ⊚ 6511 Oliver Charles G ⊚ 241-2423 6517 Mays Wm J ⊚ 483-3733 6518 Wrzesien Bruno ⊚ 241-0418 6521★Rose Arth R ⊚ 241-5847

6525 Vacant 6526★Winters Wayne ⊚

# 19TH AV E (NORTH KANSAS CITY) FROM 1900 SWIFT EAST TO RIPLEY

ZIP CODE 64116 ERIE INTERSECTS

405 Medical Center Suites A Mullins & Pileggi phys 471-2414 A Mullins Bernard L phys 471-2414 A Mullins Bernard L phys 471-2414 A Pileggi Felix A phys 471-2414 A Perico Carlos J phys 471-2414 A Haley Ted M phys 471-2414

B Robert's Pharmacy 471-4149 C Whitehead Wayne C dentist 221-3255

D Vacant FAYETTE ST INTERSECTS (NOT

522 Kroger Co The br 221-8117 GENTRY ST INTERSECTS (NOT

OPEN) HOWELL ST INTERSECTS NODAWAY INTERSECTS (NOT OPEN)
OZARK ST INTERSECTS (NOT OPEN)

POLK ST INTERSECTS (NOT OPEN) QUEBEC ST INTERSECTS (NOT OPEN) RIPLEY ST INTERSECTS (NOT OPEN)

#### 19TH AV W (NORTH KANSAS CITY) FROM 1900 BURLINGTON ST WEST

ZIP CODE 64116 200 Tabor Milling Co mill-elev 221-2005 B N RY CROSSES

#### 19TH ST E -FROM 1900 MAIN EAST

ZIP CODE 64108 National Fabrics Co Inc 421-5220 WALNUT INTERSECTS

114 Comet Printing Service 842:7285 116 Leonard Donald L GRAND AV INTERSECTS

MC GEE ST TRFWY INTERSECTS

#### OAK INTERSECTS

LOCUST ST INTERSECTS 511 American Auto Parts Inc 515 Trucker's Inn restr 471-9560

525 Bowman Constn Co parking lot 604 Kansas City Power & Light Co

Substation CHERRY ST INTERSECTS

619 Vacant 620 Kansas City Power & Light Co Substation

HOLMES INTERSECTS

HOLMES INTERSECTS
704 Vacant
706 J & T Supply Co Unit
707 Seers Co crane rental 221-5686
708 J & T Supply Co 842-3734
714 Vacant
722 Costello Bar & Grill 471-9158
CHARLOTTE INTERSECTS

800 Tension Envelope parking lot 801 Vacant 805 Better Foods Wholesale Grocery Co

842-6850

Rear Friction Materials Inc brake shoe rebuilding 471-2682

814 C & D Auto Salvage Co auto wreckers 421-3802

819 Tension Envelope Building Flors

819 Tension Envelope Building
Floors
1st Fl Tension Envelope Corp 471-3800
5th Fl Tension Envelope Foundation
471-3800
5th Fl Bewes C Co Inc real est
471-3800
9th Fl Vacant
CAMPBELL INTERSECTS
901 Waco Scaffolding & Equipment Co
contr sup 221-0747
906 Barco Office Equipment Co whse
471-5784

910 Barco Office Equipment Co (Store

917 Seers Crane Rentals Unit 221-5686

919 Glasco Electric Co elec equip 421-7020 HARRISON INTERSECTS 1002 Vacant 1014 Sharp Bros Contracting Co 221-2747 1023 Vacant TROOST AV INTERSECTS

1114 Vacant FOREST AV INTERSECTS

1212 Mistletoe Express Service 221-4141 Merchants Delivery Co package delivery 221-4141 Merchants Contract Deliveries Inc del serv 221-4141 1219 Belger Cartage Service (Br) exp co.

1219 Belger Cartage Service (Br) exp co
421-0441
TRACY AV INTERSECTS
1316 Martin's Midwest Boiler & Welding
Co 471-0543
1319 Vacant
LYDIA AV INTERSECTS
1411 Kansas City Iron & Metal 471-2854
1414 Regal Aluminum Co storm doors
421-3625
1419 Timberline Inc wholesale lbr
421-0117

421-0117
PASEO INTERSECTS
1500 Vacant
1510 Bagby & Sons auto repr 421-7421

1512 Vacant 1514 Vacant

1516 Dixie-Lan Bar-B-Que 421-8939 1510 Vacant
1520 Vacant
VINE ST INTERSECTS
1600 O K Furniture Whse

1602 Vacant

1604 Vacant 1606 Haskins John 421-7631 1606½ ★Williams Ernie 1608★Hyner Hazel 842-3989

1608 # Hyner Hazel 842:3989
Rear Vacant
1608½ Vacant
1610 Stovall Mollie
Rear Oliver Wendall T
1610½ Morrison Mollie J
HIGHLAND AV INTERSECTS
1701 Vacat

1701 Vacant 1701 Vacant
1705 Vacant
1705½ Vacant
1705½ Vacant
1707½ Syers E
1707½ Mackey Charles P 471-6418
1709 Vacant
1711 Colum Lula Mrs ⊚ 842-2887
1711½ Miller Estella Mrs 421-3216
1713 Hancock Fannie M 471-2642
1713½ Barnes Leah L 842-7896
1715★Smith Rose T 421-5113
1717★Odom Afton
1717½ Vacant

1717½ Vacant 1719 Epps Leonard 1719½ ★Davis Eva B 471-2856 1721 ★ Wilson Willie 1721½ Centenial United Methodist Church

WOODLAND AV INTERSECTS

WOODLAND AV INTERSECTS ZIP CODE 64127 1818 Attucks School 421-8233 1919 Manning Metals Products Inc 231-3379 EUCLID AV INTERSECTS

2007 Western Engineering & Supply Co 483-1939
Wesco Sales Co air filter mfg 483-2688
Wesco Manufacturing spiral pipe mfg 483-2688

483-2688

2011 Pax Distributing Co livestock feeding equip mfrs 231-8877

2019 Quality Roofing Co (Whse)

2035 Quality Roofing Co 231-4400

Donovan R W Co mfr agt 231-4400

2039 Vacant

039 Vacant BROOKLYN AV INTERSECTS

2208 Meek Fannie L Mrs © 483-0806 2211 Davis Waterproofing Co 231-7104 2216 Mrs Meek's Mortuary 241-1177

2216 Mrs Meek's Mortuary 241 2219 Vacant 2219 Vacant 2221 Smith Lewis 241-6249 22214 Vacant 2223 Clark Patricia R 483-3815

2223 Vacant
PARK AV INTERSECTS
2313 Mitchell Building Material 231-4526
OLIVE ST INTERSECTS
(NOT OPEN BET OLIVE AND

AGNES AV)

AGNES AV INTERSECTS
3009 Williams Rosie B Mrs © 483-5284
3013 Mc Kinnis Robt C © 483-8572
3017 Hall Etta C Mrs © 483-8572
3029 Hall E L Rev
WALROND AV INTERSECTS 3101 Jackson Memorial Free Will Baptist Church 483-3726 3105 Steele H D Mrs © 231-1867

3108 Vacant
3113 Vacant
3210 Turner Sarah Mrs ⊚ 241-3108
3216 Vacant

3217 Stovall Guy @ 241-4207

3218 Vacant 3219 Rhea Louis 3220 Williams Rosalie L 231-2023 3221 Saunders Ola S Mrs ⊚ 241-4583 COLLEGE AV INTERSECTS

3301 Ashford Pete V ⊚ 241-1927 3302 Blankinship Minnie M Mrs ⊚ 483-5235

2935

149

ESTABLISHED SEPTEMBER FIFTEENTH 1908

Member Federal Deposit Insurance Corporation, Member Federal Reserve System

Tel. GRand 1-4828

Walnut at Sixth 18TH ST W--CONTD

620 APARTMENTS
11 BROWN ROBT E
12 VACANT
14 HEWETT LEVERVE
15 VACANT
16 FUNK RICHD

622 APARTMENTS
3 GARCIA JOSEPH
4 BROWN THOMAS
5 SITES EARL
6 MILLER GERRY
7 CHISP LONNIE
8 DAY HERMAN
9 BUNK CLAUDE L
10 BABB JAMES
624 APARTMENTS
626 APARTMENTS
626 APARTMENTS
626 APARTMENTS
711 SEVEN ELEVEN APARTMENTS
1 WALDRUP MARY MRS HAI-1527
2 RODS GENE
3 HAMMER JAMES
4 YEAGER IRENE MRS
5 GREEN ROBT
6 BROWN JOHN W 18TH ST W--CONTD 4 YEAGER TRENE MRS
5 GREEN ROBT
6 BROWN JOHN W
7 SMITH LORETTA MRS
8 LYBARBER MARGARET MRS
9 HARRIS DONALD
10 WEAVER GEORGIA A MRS
11 NEWSOME RICHD
12 MORGAN CHARLES B
13 VACANT
5TREET CONTINUED
721 LUTHERAN MISSION OF THE
GOOD SHEPHERD
---SUMMIT INTERSECTS 474-9826 1117 CHEADLE NATH 1119 SWAN WANDA MRS BA1-0690 1121 REEVES HOBART R VI2-9139 1123 VACANT 1125 GRAVES THOMAS 474-8087 1127 SLOAN CLAUDE GRI-7952 1129 HOLLIMAN DELORES MRS GRI-3816 1131 HUDSON THEODIS 1204 RODRIGUEZ SOCORRO MRS 
BA1-B829
---HOLLY INTERSECTS
---MERCIER INTERSECTS
1800 RIVERA'S BEAUTY SALON
GR1-2242 18TH ST TER E -FROM OPP 1814 CLEVELAND AV EAST CLEVELAND AV EAST

---IP CODE 64127
3800 NOW THOS! BE1-8872
3801 REED JESSIE MRS • CH1-6143
REAR GERKIN ALVIN E
3802 JEFFERY EDDIE • CH1-8997
3803 VACANT
3806 MC GINTY J T • CH1-6642
3807 ERSERY JAMES O • HU3-6866
3808 VACANT
3810 HALL WM E • CH1-9947
3811 WILSON FLOYD R • HU3-0377
3812 HARDY MANUEL L REV •
CH1-1691
3813 JONES LOUIS B REV •
CH1-17!1 SHELBY HU3-4846
3903 BASKIN LUELLA MRS HU3-7671
3904 VACANT
3905 VACANT
3905 VACANT
3905 VACANT
3905 DANE BUS • HU3-5494 3903 BASKIN LUELLA MRS HU3-7671
3904 VACANT
3905 VACANT
3907 DRANE GUS ● HU3-5494
3908 ROSS EUG ● BEI-2982
3909 ADMSON ROBT L ● CH1-2699
3910 WILLIAMS LEON ● BEI-4981
3911 FRAZER CHARLES A JR ●
CH1-0564
3914 EKSTROM ELMER J ● BEI-3848
3915 JOHNSON KENNETH
3916 HARRIS CHARLES L ●
HU3-2667
3919 BROWN HARVEY L ● HU3-1532
3920 BANKS FANNIE L MRS
3921 VACANT ●
--MYRTLE AV INTERSECTS
---(NOT OPEN BET MYRTLE AV
--AND & BLK WEST OF CHELSEA ---CHELSEA AV INTERSECTS
4809 HANBY RALPH • 4816 CORNSHUCKER BILL 241-7074
4816 ASINEY ROY A • CHI-9593
4832 LIGGETT E D • CHI-8980
4834 MC CLINTICK ORA 0 • BEI-1848
4842 BISHOP FREDK S JR • CHI-5713
---POPLAR AV INTERSECTS
4848 GRAHAM JOE S •

6500 NO RETURN 6501 O'DELL WM V • BE1-665 6503 ALTIS GERALD M • HU3-9405 6507 FRIEDLY LEWIS W • HU3-4445

6508 WILLIS RAY E • CH1-8062 6511 OLIVER CHARLES G CH1-2423 6517 MAYS WM J • HU3-3733 6518 JANES FRED J • BE1-7048 \_\_\_\_\_ 115 19TH AV E (NORTH KANSAS CITY)-FROM 1900 SWIFT EAST TO RIPLEY -----19TH AV W (NORTH KANSAS CITY)-FROM 1900 BURLINGTON WEST ---ZIP CODE 64116 30 FLOUR MILLS OF AMERICA INC 8A1-2009 110 VACANT, ---CBEGRR CROSSES 38 19TH ST E -FROM 1900 MAIN EAST ---ZIP CODE 64108
7 AMERICAN HOUSE & WINDOW CLEANING CO SIDE INT 114 VACANT 116 VACANT ---GRAND AV INTERSECTS ---MC GEE ST TRFWY INTERSECTS --- OAK INTERSECTS ---LOCUST ST INTERSECTS
511 DUNN CHAPLES MACHINERY INC
CONSTN EQUIP VIL2-8200
515 TRUCKER'S INN RESTR
HA1-9763
525 KANSAS CITY EAGLE BOTTLING
CO PARKING LOT
---CHERRY ST INTERSECTS
619 COHEN I J & CO INC STEEL
HA1-2160 1
---HOLMES INTERSECTS
704 MARTIN MIDWEST BOILER & WELDING CO GRI-0543
706 JOHNSON TOOL & SUPPLY CO STORE ROOM
707 KANSAS CITY PIPE & STEEL (DIV OF I J COHEN & CO) STEEL PRODUCTS DLRS HAI-2160
708 JOHNSON TOOL & SUPPLY CO DIE MKRS EQUIP VI2-3734
714 VACANT (714-16)
714% CARTER JAMES
716% VACANT
718 COSTELLO BAR & GRILL GRI-9158
718% LEE GERTRUDE GRI-3316
720% RILEY ROOSEVELT
---CHARLOTTE INTERSECTS
800 TERNSION ENVELOPE PARKING LOT
801 VACANT BOO TENSION ENVELOPE PARKING

LOT NO ENVELOPE PARKING

BOS BETTER FOODS WHOLESALE
GROCERY CO VI2-6850

B14 C & D AUTO SALVAGE CO AUTO
WRECKERS HAI-3802 CO AUTO
WRECKERS HAI-3802 CO AUTO
FENSION ENVELOPE BUILDING
FLOORS
1STFL VACANT
5THFL TENSION ENVELOPE
FOUNDATION GRI-3800
5THFL BEWES C CO INC REAL
9THFL VACANT
9THFL VACANT
9THFL VACANT
901 WACO SCAFFOLDING &
EQUIPMENT CO CONTR SUP
BAI-0747

904 GOODWILL INDUSTRIES STORE BAI-0747

904 GODDWILL INDUSTRIES STORE

906 BARCO OFFICE EQUIPMENT CO
WHSE GRI-5784

910 BARCO OFFICE EQUIPMENT CO
(STORE RM)

919 GLASCO ELECTRIC CO ELEC
EQUIPMENT STORE
---HARRISON INTERSECTS

1002 JAMAR-DLMEN ENGINEERING CO
SHI MIL WKS HAI-2853

1014 SHARP BROS CONTRACTING CO
SHI MIL WKS HAI-2853

1014 SHARP BROS CONTRACTING CO
SHI MIL WKS HAI-2747

1023 UNITED AUTO PARTS CO INC
(STORAGE)
---TROOST AV INTERSECTS 1114 BANKS LUCY
1116 BANKS RALPH
1118 VACANT
1120 GORDON WALTER • BA1-0525
1122 VACANT
1124 VACANT
---FOREST AV INTERSECTS
1212 MERCHANTS DELIVERY CO
PACKAGE DELIVERY BA1-4141
MERCHANTS CONTRACT
DELIVERIES INC DEL SERV
BA1-4141

--TRACY AV INTERSECTS

1311 VACANT
1315 REGUNDOD LILLIE MRS •
GR1-4578

1316 BELLANTI CONSTRUCTION CO
1317 VACANT
1319 VACANT
1319 VACANT
1319 VACANT
1402 AMALCO-UNITED STATES
WRECKING CO INC BLDG
WRECKING COINC BLDG
WRECKING
WRCCKING
WRECKING
WRCCKING
WRCCKIN 1721% VACANT

146

---WOODLAND AV INTERSECTS
1818 ATTUCKS SCHOOL HA1-8233
1901 VACANT
1905 RICHARDSON LLOYD •
1907 VACANT
1913 MANNING SCREW PRODUCTS CO
8E1-9379
1917 VACANT
2--EUCLID AV INTERSECTS
2007 WESTERN ENGINEERING 6
SUPPLY CO HU3-1939
WESCO SPIRAL PIPE MFG
2011 PAX DISTRIBUTING CO METAL
AWNINGS BEI-8877
2019 QUALITY ROOFING CO
DONGVAN R W CO MFR AGT
8E1-4400
2039 MITCHELL'S AUTO PARK NO 1
--BROOKLYN AV INTERSECTS
2200 MITCHELL'S PARKING
2208 MEK FANNIE L MRS •
CH1-1177
211 DAVIS WATERPROOFING CO
SAND BLASTING BE1-7104
2219 VACANT
2219 VACANT
2219 VACANT
2219 SACANT
2219 BARTLETT THOMAS E CH1-0188
2223 BARTLETT THOMAS E CH1-0188
2223 BARTLETT THOMAS E CH1-0188
2305 HARLEY WAYNE BAPTIST CHURCH
BEI-7468
2301 BROOKS PINK TRUCKER •
8E1-75468
2305 HARLEY WAYNE •
2307 WASHINGTON LUSTER •
2307 WASHINGTON LUSTER •
2307 PATTERSON HATTIE MRS •
2307 PATTERSON HATTIE MRS •
2309 YACANT
2309 PATTERSON HATTIE MRS •
2309 YACANT 2308 PATTERSON HATTIE MRS •
BEI-8973
2309 YEAGER EVA W MRS BEI-7993
2309% VACANT
2310 MOORE LEROY CHI-7589
SHELBY DINAH MRS HU3-4087
2311 JENKINS FRANCES MRS
HU3-4384
2311% STEVENSON RUTH MRS
2313 MITCHELL BUILDING MATERIAL
BEI-4526
---OLIVE ST INTERSCTS
--(NOT OPEN BET OLIVE AND
---AGNES AV) 269
3005 VACANT
3007 JONES JAMES
3009 WILLIAMS LEROY • HW3-3890
3013 MC KINNIS ROBT C •
HU3-8572
3015 EMERY FRANK BEI-2969
3017 HALL ETTA C MRS • HU3-0760
3019 VACANT
3029 GLEESE SPENCER R 241-9736
--WALROND AV INTERSECTS
3101 JACKSON MEMORIAL FREE WILL
BAPTIST CHURCH HU3-3726 BAPTIST CHURCH HU3-3726
3105 NG RETURN
3106 VACANT
31108 VACANT
3113 BUTLER BESSIE C MRS •
BEI-1978
3210 TURNER ALBERT • CH1-3108
3214 VACANT
3216 STOVALL GUY • CH1-4207 3218 MORROW ANNIBE MRS BE1-2175
3219 EVANS MATTHEW A • CH1-1544
3220 WILLIAMS PINKIE G MRS •
BE1-0235
3221 SAUNDERS OLA S MRS •
CH1-4583
---COLLEGE AV INTERSECTS

3301 ASHFORD P V • CH1-1927
3302 BLANKINSHIP WM C •
HU3-5235
3305 STEWART JAMES E BE1-5954
3311 HUPP BUDDIE L HU3-7236
3315 BENNETT CARRIE C MRS •
CH1-608
3317 VACANT
3319 DAVIS BESSIE • CH1-4674
3320 YEAGER SCHOOL BE1-4653
3323 VACANT
3325 WASHINGTON OZIE
3327 THOMPSON ANDREW • BE1-2431
3327 THOMPSON ANDREW • BE1-2431
3329 DUNN ERMAN L • CH1-3073
3331 ROY CLIFFIE MRS HU3-2640
3333 NELSON CHARLOTTE MRS
3333A NO RETURN
---INDIANA AV INTERSECTS ---ASKEW AV INTERSECTS
3601 SMALLS MELVIN • CH1-7950
3603 RICHARDSON JAMESETTA MRS •
3607 JACKSON ORVILLE E •
CH1-7967
3608 WORD INEZ B MRS
3612 MARTIN DELORES MRS •
BE1-7056
---MONROE AV INTERSECTS 192
3806 OWENS HELEN V MRS • 192
HU3-3126
3807 KEATH MARIE MRS • CH1-6275
3811 TRIGG ROBT L •
3812 BROWN STEVE •
3812 BROWN STEVE •
HU3-0956
3816 VACANT
3817 PAULY DELLA E MRS •
HU3-7318
3818 WILLIAMS ABR B • HU3-5397
3819 BRADFORD CHARLES J •
CH1-4933
3820 VACANT 3819 BRADITUTE CHI-4933 3820 VACANN 3821 WARTIN THOS F • CHI-7656 3821 WARTIN THOS F • CHI-75505 ---MERSINGTON AV INTERSECTS 3900 ALTHOF WALTER F • CHI-4714 3821 MARTIT TO THE SEAT OF THE STATE OF THE 4011 BLACKBURN WILLIE H JR CHI-5540
4013 VACANT
4015 SEALS KATE MRS •
4017 ARMSTRONG JOHN D •
BEI-2121
--NORTON AV INTERSECTS
4101 THOMPSON CHARLIE C •
HU3-4665
4103 LOUIS HENRY • BEI-5628
4105 PARKS BEULAH B BEI-2970
4109 JONES RODSEVELT •
4111 HENNEPIN DIANA
4111½ JEFFRIES ARISTEN •
CHI-3534
--JACKSON AV INTERSECTS
4204 MUCKEY EMMA MRS •
4206 TUCKNESS WM V • BEI-3896
--SPRUCE AV INTERSECTS
4301 GROSS HURLEY D • BEI-1401
4303 DE SCHEPPER W • BEI-2046
4305 O'HARE LOIS MRS
4307 LUSK JAMES E • HU3-4413
--KENSINGTON AV INTERSECTS
--CYPRESS AV INTERSECTS
4501 TALLY. WALTER
4505 VACANT
4507 PIERROW HIRAM • HU3-4964
4509 VACANT
4510 ESHLEMAN ANNA MRS •
HU3-4671
---ELMWOOD AV INTERSECTS ---LAWN AV INTERSECTS ---LISTER AV INTERSECTS 4810 EADS J C ● 241-5663 ---BRIGHTON AV INTERSECTS ---BRIGHTON AV INTERSECTS
---CHELSEA AV INTERSECTS
---POPLAR AV INTERSECTS
---BRIGHTON AV INTERSECTS
---(NOT OPEN BET BRIGHTON AND
---OAKLEY AV)
---OAKLEY AV INTERSECTS ---TOPPING AV INTERSECTS
---BENNINGTON AV INTERSECTS
---NEWTON AV INTERSECTS
---(NOT OPEN BET EWING AV
---AND SKILES AV)
---CAMBRIDGE AV INTERSECTS
---(NOT OPEN) ---SKILES AV INTERSECTS 35 19TH ST W -FROM 1900 MAIN WEST ---ZIP CODE 64108
6 VACANT
7 SPENCER PRINTING CO VI2-1961
8 CLEVENGER THOS M BARBER
GRI-9769
8 MONGOLD'S HAROLD A-AARON OFC
MACHINES SLS & SERV
HAL-6085 MACHINES SLS & SERV
HAI-6085
9 SOLBERG FRED M BARBER SUPPLY
VI2-330
10 LEE ELECTRIC MOTOR SERVICE
REPR HAI-5999
10% GILLESPIE EDW
11 VACANT ---BALTIMORE INTERSECTS
---SOUTHWEST BLVD BEGINS
103 NINETEENTH & BALTIMORE
BUILDING OFCS
COOL RITE ENGINEERING CO
REGER & REPRS BAI-2030





hone

342-0985

Expect

You

From

More

**STANDARD** 

And

You

Get It



#### P. W. HANICKE MFG. CO.

Orthopedic and Surgical Appliances Fracture Appliances

 Braces • Trusses

a Artificial Limbs · Foot Supports

• Elastic Hosiery

1009 McGee

Tel. VIctor 2-4750

# 1-7161

BONDING

SERVICE

HOUR

ui 609

# FIREPROOF WAREHOUSE CO. -you can't FORGET PLAZA 3-OI

118 Stromberg Time Corp time clocks
Δ BA 1-9693
120-22 United Film Exch film distr
Δ HA 1-1490-VI 2-8544
126-28 Vacant
130 Allied Artist Pictures Inc (br)
film distr Δ HA 1-2305 Oakley av intersects

218

Topping av intersects

5809 Jodoin Sylvio A ⊕ A C H 1-2916

5900 Moore Jacson L ⊕ A HU 3-2472

5902 Dopp Frank ⊕ A BE 1-8345

5903 Hudson Clarence C ⊕ A HU 3-26892

5904 Driskell Abner L ⊕

5996 Bennett Raynard W ⊕

A BE 1-6337

5907 Melton John R ⊕ A CH 1-0888

5909 Eagan Wm ⊕ A BE 1-8899

5911 Kilough Chas S ⊕ A HU 3-5595 buting Corp A GR 1-2109 Lowe's Inc film distra Lowe's Inc film distrs

221-23 Film Center Bidg

National Theatre Supply Co
Δ BA 1-0858

RCA S rvice Co Inc Δ HA 1-6953

Art Litheraft Co Inc
Δ HA 1-8325

S & S operating Co ofc
Δ HA 1-6364

E & S Theatre Enterprises Inc
(0fc) (ofc)
A Mobile Microwave Communications Δ GR 1-2508
Broadway intersects White av intersects (not open)
(Not open between White
and Fuller av)
Fuller av intersects
Bennington av intersects 400 Hogan Jas Δ BA 1-3207
Koppitz Maurice L
Δ BA 1-8219
402 Lahey John P Δ BA 1-2724
Riley Arth
404 Scott Chas E Δ VI 2-8635
404 Grechus Belva J Δ BA 1-8739
406 Pickering Frank E Δ BA 1-2136
Wingo Thos Δ HA 1-2670
Duff Arnold J Δ HA 1-1279
Sanders Herbert D
408 Reid Leona Mrs
Cominetti Adolph D Δ BA 1-4961
Munger Chester
409 Sprifte Alfred I 

6917 Szturo Barny ®
Winchester av intersects
av and Bristol av
216

(Not open between Winehester av and Bristol av Bristol av intersects Corrington av ends Crystal av intrsects (Not open between Crystal av intersects (Not open) Manchester av intersects Skiles av intrsects City Ilmits

18TH W—From 1800 Main west to Mercier (not open between 3/4 blk west of Summit and Madison av)

Mercier (not often between 3, 31 keyest of Summit and Madison av)

Baltimore av intersects

109 Kansas City Tieket Co prints
Δ HO 1-5199

110 Fremen Paper & Specialties
Δ BA 1-7736

Mercury Advertising Co (recording serv) Δ VI 2-8722

112 Merchants Brondeasting System
Δ VI 2-7944

G&R S's steel and plastic
Δ VI 2-7944

113 Ascher B F & Co pharmacultical A BA 1-9634
Δ BA 1-9634
Δ BA 1-9634

Missouri Uniform Cap Co Inc
mfrs Λ VI 2-4940

114 Melcher Bidg

Hollywood Serv-master Co hot
dog mach mfrs Δ HA 1-6856
L & L Popcorn Co confectioners
sups Λ HA 1-6856

Poppers Supply Co confectioners Supply Co confectioners sups Λ HA 1-6856

Buena-Vista Film Distribution
Co Inc Δ BA 1-6929

115 Missouri Theatre Supply Co br
Δ BA 1-3070

116 HOWCO Film Exchange

Sprifke Alfred I Birch Ione

104 Smith Ray
105 Rumsey Forest Λ
106 Indgier Jerry J,
107 Vacant
108 Vacant
109 Kok Dale D
110 Hathorn Thos D Λ BA 1-5287
111 Whitten Fred E Λ BA 1-7285
112 Beck Killian F
114 Vacant
115 Dougan Robt W
116 Vacant
117-18 Jaramillo David
201 Simpson John D Λ HA 1-6215
202 Langenhorst Jas W
203 Norman Gerald A
204 Marsh Vernon G
205 Gregory Revel L Λ BA 1-8261
206 Trowbridge Donald E
207 Davis Wayne F
208 Harrison Wayne
209 Dickey Willard D Λ BA 1-1682
210 Stille Larry
211 Brotherton C Glenn
212 Thomas Chas R Λ BA 1-5231
214 Aguirre Jesse Λ BA 1-0771
215 Barrera Frank
216 Vacant
217 Vacant
217 Vacant
218 Obeen Hubert R Λ HA 1-7294
302 Snider Demnis
303 Crittenden Fred W
304 Wiggins Ronald J
305 Graham Jas R Λ BA 1-7896
306 Dragoo Jerry
307 Clark Ronald E
308 Vacant
310 Vacant
311 McKay Phillip D Λ HA 1-1879
312 Treaster Richd
314 Vacant
315 Vacant
315 Vacant
317 Schieber Loren W
505-11 Vincent Apts
505 Dilbeck Ernest H
Moody Ethan
507 McFarland Wm L Λ HA 1-6136
509 Spurgeon John W Λ GR 1-8249
511 Manbeck Glen H Λ HA 1-1247

511 Ware Chester L Pennsylvania av intersects 43

32 Levin Rosalie

Jefferson intersects

711 Seven Eleven Apartments
1 Davis Wm C Δ GR 1-8430
2 Vacant
3 Vacant
4 Vacant
5 Vacant
6 Woodward J L
7 Jaeger Cath
8 Smith Charlene
9 O'Neal Iva
10 Freedman Maude Δ HA 1-2504
11 Lawrence Neil
12 Vacant
13 Vacant
14 Vacant
15 Vacant
16 Vacant
17 Vacant
18 Vacant
19 Vacant
19 Vacant
19 Vacant
11 Vacant

14 Vacant
Street continued
715 Smith Alma Mrs A GR 1-7889
719 Gonzales Robt
721 Cabot Richd Club Clinic
A GR 1-0191
Summit intersects
93

(Not open between 3/4 blk west of Summit and Madison av) Madison av intersects Belleview av intersects West Pennway intersects Jarboe intersects

Conard Earl
Vacant
Rodriquez Edith
Vacant
Maherry Sara Mrs A BA 1-6063
Vacant
Lopez Guillermo
Vacant
Sanare L sweepen

Vacant
Vacant
Alaniz Jesse A
Vacant
Rodriquez Ernest
Cotton Sullivan C
Vacant
Vacant
Vacant
Vacant

1204 Deason Fred

Helly intersects Mercier intersects

192
18TH ST TERRACE E—From Opposite
1814 Cleveland av east to Brighton
av (not open between Myrtle av and
1/2 blk west of Chelsea av)

3800 Snow Thos I ∧ BE 1-8872 3801 Reed Saml C ⊚ ∧ CH 1-6143 rear Gerkin Alvin

3902 Harralson Hubert J @ Δ HU 3-1633
3903 Cooper John L @ Δ HU 3-1371
3904 Williams Annie M
3905 Throat Eug @ Δ BE 1-7367
3907 Drane Gus Δ HU 3-5494
3908 Ross Eug @ Δ BE 1-2982
3909 Adamson Robt L @ Δ CH 1-2699
3910 Williams Leon @ Δ BE 1-4981
3919 Williams Leon @ Δ BE 1-4981
3914 Ekstrom Elmer J @ Δ BE 1-3848
3915 Lankford Helen Mrs @ Δ HU 3-4555
3916 Harris Chas L @ Δ HU 3-5087
3919 Brown Harvey @
3920 Banks Kenneth L @
Δ HU 3-4275
3921 DeHart Lewis G @ Δ HU 3-2860
Myrtie av intersects
(Not open between Myrtie av
and ½ blk west of Chelsea av)
4809 Nixon David O

4809 Nixon David O Chelsea av intersects

4816 Allen John W ©
4816 Allen John W ©
4820 Stafford W ©
4832 Cruickshank Arth ©
A HU 3-0530
4842 Bishop Fredk S Ir ©
A CH 1-5713 Poplar av intersects
4848 Hyland Floyd C © A BE 1-1617
Brighton av intersects

19TH E—From 1900 Main east to City
limits (not open Between Olive and
Agnes av, between Brighton av and
Newton av and between Ewing av
and Skiles av)
7 Unit Service Exchange
Co clutch re-bldrs
Q GR 1-6329
15 Goldblatt Tool Co side eng
Walnut intersects
40

114 Vacant 116 Reed Jas F phys 118-20 White's Cafe A HA 1-9524 Grand av intersects 50

McGee St trfwy intersects

Oak intersects

Cherry intersects
619 Cohen I J & Co Inc new and used
steel A HA 1-2160

Holmes intersects

7141-2811 Edw A HA 1-3271
7161-2Larthridge J ®
718-20 Costello Bar & Grill
A GR 1-9158
7201-2Shelton Clara Mrs
Charlotte i 800-12 K C Power & Light Coparking lot Charlotte intersects

PERRING NO.

801-09 Vacant.
814 C & D Auto Salvage Co auto
repr A H 1-3802
819 Southwest Warehouse Bidg
1st fl Southwest Fountain Grill
A HA 1-8905
PS Sta No 39

PS Sta No 59
2d-3d fls Vacant
4th 5th 6th fls Tension Envelope
Corp Δ HA 1-0092
5th fl Bewes C Irc real est
Δ HA 1-0092
5th fl Britley Mach Co Δ HA 1-0092
Walbert Machine Co
What Vacant
Campbell interse

Campbell intersects

Campbell intersects

900 Vacant
901 Air Filter Sales & Service Co
Inc ventilation equip
\( \Lambda \) VI 2-2850

902 Vacant
904 Hanks Stanley Painting Corp whse
905-08 Barco Office Equip whse
910-12 Reliance Paper Co
\( \Lambda \) GR 1-8338

916 Wiedenmann W C & Sons whse
916-25 mith Luther \( \Lambda \) R-1.6208

918 Wiedenmann W C & Son Inc
hole print room
918-25 mith Luther \( \Lambda \) R-1.6208

918 Wiedenmann W C & Son Inc
hole print room
918-25 mith Luther \( \Lambda \) R-1.6208

918 Wiedenmann W C & Son Inc
hole print room
918-25 mith Luther \( \Lambda \) R-1.6208

918 Wiedenmann W C & Son Inc
hole print room
918-25 mith Luther \( \Lambda \) R-1.6208

918 Wiedenmann W C & Son Inc
hole print room
918-25 mith Luther \( \Lambda \) R-1.6208

918 Wiedenmann W C & Son Inc
hole print room
918-25 mith Luther \( \Lambda \) R-1.6208

918 Wiedenmann W C & Son Inc
hole print room
918-25 mith Luther \( \Lambda \) R-1.6208

918 Wiedenmann W C & Son Inc
hole print room
918-25 mith Luther \( \Lambda \) R-1.6208

918 Wiedenmann W C & Son Inc
hole print room
918-25 mith Luther \( \Lambda \) R-1.6208

918 Wiedenmann W C & Son Inc
hole print room
918-25 mith Luther \( \Lambda \) R-1.6208

918 Wiedenmann W C & Son Inc
hole print room
918-25 mith Luther \( \Lambda \) R-1.6208

918 Wiedenmann W C & Son Inc
hole print room
918-25 mith Luther \( \Lambda \) R-1.6208

## MACK'S EMPLOYMENT SERVICE

CAFE HELP—CAR WASHERS—PORTERS—DOMESTIC HELP OF ALL KINDS

2909 PROSPECT AVE.

BONDED AND LICENSED

TEL. WA 3-6300

PRACTICAL AND THOROUGH
COURSES IN
Gregg Shorthand. Touch
Typewriting, Houble Entry
Bookkeeping, Higher Acr, Public Speaking, Advertising.
PHONE VICTOR 1348 Salesmanship, Business Commercial Art

## **Oldsmobile**

Oldsmobile Sales and Service

Kansas City Motor Co. 1626 McGee PHONE **HARRISON** 2277

Fine Used Cars



# THE MINNESOTA MUTUAL LIFE INSURANCE COMPANY AGENCY STAFF L. RUSSELL MCKEE J. E. LYNN ORGANIZED IN 1880 O. K. FEARING ORGANIZED IN 1880 O. K. FEARING ORGANIZED IN 1880

AGENCY STAFF

L. RUSSELL MCKEE J. E. LYNN
Joplin, Missouri Kansas City, Missouri

A. H. FEARING
Luwrence, Kansas Kansas City, Missouri O. K. FEARING Kansas City, Missouri Kansas City, Mo.

224 BOARD OF TRADE BUILDING Tel. HArrison 3858 O. K. FEARING. A. P. ALLEN,

18TH W—Contd 113∆Metro Premium Co adv agcy 115ΔIndependent Theatre Sup-

ply Co
Atlantic Pictures
116ΔPostal Teleg-Cable Co (br)
118ΔFilm Club The restr
126 Vacant
128 Vacant
130ΔMonogram Film Distrib-

utors Inc

ACentral Theatre Equipment
Co

Wyandotte intersects

213-15 Commonwealth Midwest Bldg 213ACommonwealth Amuse-

ment Corp
ARCA Mfg Co sound equip
215\( \text{ARepublic Pictures Midwest} \)
Film Distbrs
217\( \text{Amidwest Advertising Services} \)

AK C Theatre Advertisers
219\( \Delta \) Columbia Pictures Corp
220\( \Delta \) Metro-Goldwyn-Mayer Distributing Corp
221-23 Film Center Bldg
\( \Delta \) National Theatre Supply

Co

AUnited Artists Corp

AGrand Natl Pictures Inc

AAmerican Desk Mfg Co

AKans-Mo Theatre Assn

Central intersects

319 U S PO Employees Garage

Broadway intersects

Broadway interset
400 Marlett Nellie Mrs
Pickett Frank
402 VanBibber Kenneth
Stites Fred C
404 Ballow Benj A
Cowell Donald H
406 Hink Maggie G Mrs
Roddy Luke J
408 Mitchell Maude M Mrs
Enochs Hartley B
410 Gehring Lula M Mrs
Stewart Lawrence H
412 McKenzie Floyd H
412½ Bernard Jas T
414 Taylor Delia A Mrs
bsmt Vacant
416 Agnodgrass Cecil C

114 Taylor Delia A Mrs bsmt Vacant 4162Snodgrass Cecil C AGregory Hazel D Mrs 422 Gardner Arth V AAnderson Thos Ramsey Donald S

Washington intersects

500\Delta Eyssell Court Market 501-09 Vincent Apts 501 Well Jos 504\Delta Eysselt Court Apts

504AEysseli Court Apts
Apartments:

1 Gibson Harry C
2 Donaldson Earl
4 Vacant
6 Hargraves Gilbert
7 Waight Roy
8 Cook Avery
9 Gee Leo F
Gee Rose A Mrs mgr
10 Leppert Geo E
11 Blalack Zona Mrs
12 Gregg Alvin J
14 Armon Emory L
15 Kissinger W A
16 Jones Wm
18 Morris John
19 Robinson Harold

15 Kissinger W A
16 Jones Wm
18 Morris John
19 Robinson Harold
20 Lamb Harold
21 Champion Jos
22 Finch Boyd
24 Maupin Jack
26 Gilham Chas
27 Bass Albert E
28 Davis J Wesley
30 Vacant
31 Jackson Fern Mrs
32 Helmquist Kay
33 Coghlin Thos F
34 Carey Hal
35 Birkes Geo W
36 Vacant
37 Smith Wm O
38 Dalley Thos W
40 Shaw Wm R
41 Blattler Paul
42 Hutchinson Benj
44 Martin Robt F
47 Vacant
48 Cornehl Henry
50 Blackburn Albert J
51 Robinson Harry J
52 Taylor Frank
53 Tometie Chas
54 Salmon John L
55 Beck Bessie Mrs
56 Weddle Naomi
57 Steele Saml H
58 Phelps Arlie
60 Pine Nola Mrs
treet continued
505 Cannon Chas F

Street continued Street continued
505 Cannon Chas F
Cannon Naomi M Mrs mgr
Hopkins Laura B Mrs
507 Lowder Nadine Mrs
Whitworth Archie D
McKee John R
509 Jackson Beatrice
Chappell Theo E
Arnold Bovard
510 Sutton Danl L

511 Schriefer Louis G Carter Mollie Mrs Smith L R Pennsylvania intersects 614-26 Bartlow Court Apts

Smith L R
Pennsylvania intersects
614-26 Bartlow Court Apts
Apartments:
1\Delta\Slavens Elmer H
2\Delta\Knight Clarence R
3 York John J
4\Delta\Adams Jesse J
5 Gammet Clarence A
6 Strom Roy L
7 Graham Granville H
8\Delta\Bair Pauline
9 Henderson M T
10 Dodson Chas M
11 Bruce Deo L
12 Brock Bert
13 Gann D Elbert
14 Deeter Harry J
15 Richardson Ernest
16 Connelly Wm J
17 Tibbetts Thos A
18 Hayward Wm C
19-20\Delta\Bartlow Jas H
Bartlow Lelia Mrs mgr
21\Delta\Baechele Geo M
22\Delta\Boxed\Boxed\Boxed
22\Delta\Boxed\Boxed\Boxed
123 Masevero John
24 Doyle John
25 Klebenston Roy D janitor
26 Quigley Jos
27 Considine John F
28 Vacant
29 McCorkendale Milton
30 Craig Geo W
31 McCorkendale Milton
32\Delta\Boxed\Boxed\Boxed
11\Delta\Boxed\Boxed\Boxed
11\Delta\Boxed\Boxed
11\Delta\Boxed\Boxed
11\Delta\Boxed\Boxed
11\Delta\Boxed
11\Delta\Boxed
124\Delta\Boxed
135\Delta\Boxed
145\Delta\Boxed
155\Delta\Boxed
157\Delta\Boxed
165\Delta\Boxed
165\Delta\Boxed
171\Delta\Boxed
171\Delta\Boxed
171\Delta\Boxed
171\Delta\Boxed
171\Delta\Boxed
171\Delta\Boxed
171\Delta\Boxed
171\Delta\Boxed
172\Delta\Boxed
171\Delta\Boxed
173\Delta\Boxed
174\Delta\Boxed
174

Apartments:

1 Roberts Lewis E @ mgr
2 Vacant
3 Vacant
Companial Dora Mrs Campbell Dora Mrs Hamlett Claude

Hamlett Claude
Vacant
Masters Ted E
Shuitz Edw S
Spuehler Harry C
Vacant

sphenier Harry C
10 Vacant
11 Belt Preston
12 Saunders T Gordon
13 Vacant
Street continued
715 A Minor Leonard L
719 A McLaughlin Vena Mrs
721 A West Side Health Center
A Cabot Richd Club
Summit intersects
811 Sonnenberg Jennie Mrs
813 A Henderson Frank E
Madison av intersects
910 Gibson Raymond
Belleview av intersects

910 Gibson Raymond

Belleview av intersects

Jarboe Intersects

1110 Sevedge Wm I

1110 ½ AHines Chas J

1111 Young Paul
Beadles Harvey L

1112 Connelly Sarah E

1112½ Hodges Harry H

1114 Vacant

1116 Vacant

1118 Paynter John S

Holly intersects

1204 Shepherd Claude M @ 1208 Vacant

Mercier intersects

Mercier intersects

18TH ST TER E—From Cleveland av east to Myrtle av (Formerly Hammond Pl), and from Chelsea av east to Brighton av (Formerly Montrose av) I south of E 18th 3800∆Snow Thos I

Thomas Hollis S phys Fielding Geo B
3801 Kennedy Jacob N
3802 Cooper Willis A
3803 Stewart Clifford E
3804 Vacant
3805 Shanabarger Chas E
3806 Van Gorkon John
3807 Mingauw Gus
3808 Gaston Harry E
3809 McHone Bernard E
3810 Ahall Wm E
3811 Eisele Clifford E
3812∆Adams Louis P ⊚
3813 Taggart Orville B
3814 Wilmore Allen B ⊚
3815 Vacant
3902 Harris Eustace J
Harris J Edw
3903∆Herrick Wm O ⊚
3904∆Workizer Chas J ⊚
3905 Walker Robt D
3908 James Claude
3909△McNicol May Mrs ⊚
3910 Vacant
3911∆Mills Piercie

3909AMcNicol May Mrs (
3910 Vacant
3911AMills Piercle
3914ABuck Clement C (
3915 Vacant
3916ARyle Corle E (
3919AJackson John A (
3920 Cheatham Fay H
3921 DeHart Lewis G (

Myrtle av intersects Lister av intersects 4809 Nixon Orville F @

4816 Beamon Emily Mrs
4818 Williams Edw @
4820 Metzler Louis H @
4832 Stewart Wm L @
4842 Weiland Arth H
4848 Russum Jos E
Chelsea av Intersects
Poplar av intersects
Brighton av intersects

18TH AV (NKC) — From 1800
Burlington east to Swift av
150 ABernie's Garage
ASundahl Sheet Metal Shop
154 Sundahl Clarence
200 ANorth Town Feed Co

19TH E — From 1901 Main east to Topping av Main intersects 4 Robertson Vernon D restr 6 Payne Cecil S barber 7-9\(\Delta\)Automotive The auto

ANational Pumps Corp
AForeman W D Co axles
ASteelcote
paints

Walnut intersects
114 Chemical Specialties Co

polish 116\( \text{Postal Teleg-Cable Co br} \) 120 Rebori John restr 122 Vacant

120 Vacant
121 Stephens Presley B barber
Grand av intersects
214\( \text{Detter Piston Ring & Service Co} \)
McGee intersects
315-21\( \text{Denne Eagle Salvage & Parts Co} \)
Oak intersects

409 Vacant Locust intersects

511-13\Data Tobias Machine Works
523 Vacant

Cherry intersects 619∆Shaw J Coal & Material

619\( \Delta \) Shaw J Coal & Material Co

Co

Holmes to Cherry Holmes
Square Park
Holmes intersects

701 Martin Oil Co fill sta
707-09\( \Delta \) Dean Coal Co

708\( \Delta \) Campbell M L Co paint
mfrs
\[ \Delta \) Adams & Elting Co paint
mfrs
\[ \Delta \) Cown Spray Gun Co
\[ \Delta \) Bradshaw-Prager Co
shellac mfrs

ABradshaw-Prager Co shellac mfrs 710 Glenn John E 714 Slaughter Albert 716 Brown Helen Mrs AJohnson David 718 Nelson Gertrude Mrs 720 Burney David 722∆Casanova Cafe

Charlotte intersects 800 Vacant 801-09△K C Power & Light Co trans dept 802\( \Delta\) Missouri & Kansas Coal Co Sears Roebuck & Co fuel

Sears Roebuck & Co Added
dept
814-34\Delta Ingersoll Corp auto
accessories
819 Southwest Warehouse
Bldg
1st fl\Delta Southwest Warehouse
(dept of K C P & L Co)
Witschner Sadie L Mrs
olgars cigars AInnis Speiden & Co

AInnis Speiden & Co
fumigants
P O Sta No 39
Edmonson Robt B notary
public
AArco Co The paints
2d, 3d and 4th firs K C Power
& Light Co
4th flΔReliance Jobbers Inc

tires

AMerco-Nordstrom Valve Co Pittsburgh Equitable Meter

Co whse ABabson Bros Co dairy

equip 5th fl\Derkowitz Envelope Co 5th flΔBerkowitz Envelope Co
Baltimore Paper Co
Bewes C Inc real est
Berkit Corp auto Indry
oprs office
6th flΔGeneral Electric Co whse
service dept and refrigeration dept
7th and 8th flrs M B A Rifle &
Gun Club
9th flΔNatl Carbon Co Inc
ΔK C Power & Light Co
service dept
Street continued

Campbell intersects 900∆Shores Arch M restr

900ΔShores Arch M restr 902 Vacant 902 VaCSmith Emily Mrs 904ΔDeady Chemical Co ΔSodium Sales Co water treating chemicals 906-08 Vacant

910 \( \Delta \) Vogl Tool Co
916 \( \Delta \) Anderson-Near Iron Works
916 \( \Delta \) Reese Aline Mrs
917 \( \Delta \) Evers Works
917 \( \Delta \) Evers Works
Harrison intersects
1002 Bennett Edw H Rev
StGeorge's Holy Catholic
Church
1002 \( \Delta \) Russell Wm
1007 \( \Delta \) Curry Geo R Rev
1014 Schaffer Theobalt blksmith
1015 Smith Eldridge
1017 Mackin Perry
1020 Shelton Elmer C auto repr
1023 Vacant
1023 \( \Delta \) Vacant
1023 \( \Delta \) Vacant
1024 \( \Delta \) Arcade Hotel
Arnold Howard
1025 Vacant
1026 Vacant
1100 StMary's Baptist Church
(col)
1101-07 \( \Delta \) Class

1100 StMary's Baptist Church
(col)
1101-07\(\Delta\)Central Mirror & Glass
Works
1104 Spann Virginia Mrs restr
1104\(\frac{1}{2}\) Spann Virginia Mrs
1106 Vacant
1106\(\frac{1}{2}\) Walker Jack
1107\(\frac{1}{2}\) Bridges Bertha furn

1106 Vacant
1106 Walker Jack
1107 Bridges Bertha furn
1108 Thomas Elnora Mrs
1110 Thomas Elnora Mrs
1111 Vacant
1114 Cook Alice Mrs
1115 Vacant
1115 Vacant
1116 APleasure Mary Mrs
1118 Rainwater Lillian Mrs
1120 Rogers Ida
1122 Roper Susie Mrs
1124 Hudson Mary Mrs
1126 Vacant
1128 Fleming Jos
1128 Fleming Jos
1128 Fleming Jos
11219 Britton Andrew
1212 Britton Andrew
1212 Britton Andrew
1214 Hale Mack
1219 ARiverside Coal Co
Anderson David H
Toracy av Intersects
1216 Coleman Earl
1310 Welch-Sandler Cement Co
Gate City Trucking Co
Awelch-Sandler Sand Co
1311 Awelch-Sandler Sand Co
1315 Coleman Earl
1317 Wesley Kath
Moore Mamie
1319 Smith Fred
Greer Willis
1400Acme Can Co
1408 Harvey Minnie Mrs
Raybon Louise drsmkr
Daniel Pearl Mrs 2d hd clo
1409-11 AGrove Iron & Metal Co
1409-11 AGrove Iron & Metal Co
1410 Hubbard Stella Mrs minr
and dresses
1412 Thomas Wm
Eagle Georgia Mrs
Grove Intersects
1414AK C Exchange Co bottles
International Spiritual
Church of Christ (e)
1429-31 Vacant
1431a Perry LeRoy
1431b Vacant
1433 APaseo Tire & Supply Co
1433a Parks John
14330 Vacant
Paseo intersects
1501A Paseo Branch YWCA (col)

Paseo intersects
1501ΔPaseo Branch YWCA (col)
1510-12ΔNineteenth Street.
Garage
1514 Vacant
1516 Ida Mae Print Shop
Lemmons Robt W
1518 Allen A Perry
1520-22ΔKentucky Barbecue
Wine intersects
1600ΔPorters Social Club
1602ΔEuthola Beauty Shoppe
1604 Sojourner John M printer
1606 Williams Morris
1606 Williams Morris
1607 Gray Lillian
Gienn Miles
1608 Barnett John
1608½ Wintield Mamie Mrs
1608 Barnett John
1608¼ Wintield Mamie Mrs
1609 Johnson Geo
1610 Sanders Chas
Perkins Jas
1610½ Jackson Tunsil
McCoy John E
1613-16ΔWilson Jas W gro
1613a Murrell Wiley
1615a Johnson Martha Mrs
1617 Vacant
1619 Williams Sarah Mrs
1627 Perry Henry barbecue
Highland av intersects
1701ΔWalls John

Highland av intersects
1701 \( \Delta \) Walls John
Cannon Herschel
Hinton Carl
1705 Centennial Cleaners
White Glenn D
1705 \( \Delta \) Mason Mattle
1706 Vacant
1707 Colum Lulu Mrs confr

Stinson-Stanley

Fidelity

# **Loose Leaf Binders** 面

#### Business Men's

LIFE-ACCIDENT-HEALTH GROUP ALL-WAYS INSURANCE



#### Assurance Co.

B. M. A. Building Tel. MAin 7323

| W—Contd                 | 418 Vacant   |
|-------------------------|--|
| Stanford Laura B Mrs    | Locust intersec  |
| West Side Health Center | 511-13 Tobias Machine Wor<br>523-25 Myer's Auto Wrecki |
| Cabot Richd Club        | 523-25 Myer's Auto Wrecki                              |
| Summit intersects       | Co   |

|      | Summit intersects     |
|------|-----------------------|
| 811  | Sonnenberg Peter      |
| 8.13 | Henderson Frank E     |
|      | Madison av intersects |
| 905  | Ramsey John L         |
| 907  | Braden Louis          |

907 Braden Louis 909 Wood Hazel Mrs 910 Gibson Raymond 911 House Geo W jr Belleview av intersects Jarboe intersects

1110 Vacant 1110½ Williams Chester L 1111 Dykes Jas A May Frank 1112 Jones John A Connelly Wm J

1112½ Vacant 1114 Vacant 1116 Vacant 1118 Vacant

1118 Vacant
1204 Shepherd Claude
1208 Morgan Benj F
Mercier intersects

18TH ST TER E—From Cleve-land av east to Myrtle av (Formerly Hammond Pl), (Formerly Hammonu A), and from Chelsea av east to Brighton av (Formerly Montrose av), 1 south of E

18th
3800 Snow Thos I pntr
3801 Buck Ellis
3802 Hicks Jas I ©
3803 Stewart Clifford E
3804 Thomas Arth O ©
3805 Cummins Wilfred M
3806 Shanabarger Chas E
3807 Figge Felix
3808 Gaston Harry E
3809 Biddle Loretta C Mrs
3810 Hall Wm E
3811 Baker Mildred Mrs
3812 Adams Louis P ©
3813 Vacant
3814 Bilmore Allen B

3815 Vacant 3815 Vacant Mersington av intersects

3902 Wright Alf 3903 Herrick Wm O © 3904 Kistler Nathan 3903 Herrick Wm O ©
3904 Kistler Nathan ©
3905 Barlac Rudolph
3907 Shields Rollin R
3908 Reynolds Franklin E ©
3908 McNicol May Mrs ©
3910 Oakey Thos M © pntr
3911 Vacant
3914 Buck Clement C ©
3915 Vacant
3916 Ryle Corle E ©
3919 Jackson John A ©
3920 Rountree Aaron D
3921 DeHart Wm H
Myrtle av intersects
Lister av intersects
4809 Barron Rose C Mrs
4816 Beemon Franklin R ©
4818 Williams Edw ©
4826 Runyon Eli ©
4826 Vacant
4832 Stewart Wm L ©
4842 Welland Arth H
4848 Green Arth F
Chelsea av intersects
Poplar av intersects
Brighton av intersects
19TH E—From 1901 Main east

19TH E—From 1901 Main east to Topping av Main intersects 4 Taylor M L lunch 6 Hartman Van H barber 7-9 Automotive Warehous-ing Corp.

ing Corp
Walnut intersects
114 Barfnet Henry E mfrs

agt 116 Postal Teleg-Cable Co

(br) 120 Rebori John restr 122 Vacant

124 Stephens Presley B barber Grand av intersects 214 Vacant 216 Vacant

McGee intersects
315 Bratt Jacob auto wrecker
317 Vacant
321 Lone Eagle Auto Wrecking Co

Co Cherry intersects
619 Schermes Fuel Service Co
Holmes intersects
Holmes to Cherry Holmes
Square Park
707-09 Kinney-Katzmaier
Coal Co
708 Campbell M L Co furn
finshrs
710 Whitmire Madison
714 Nelson Gertrude Mrs
716 Green Ida Mrs
718 White Pearl Mrs
720 Long Clarence L
720A Vacant
722 Vacant

720 A Vacant 722 Vacant Charlotte intersects 800 Vacant 801-11 K C Power & Light Co

801-11 K C Power & Light of garage 802 Vacant 814 Vacant Campbell intersects 819 Southwest Warehouse

819 Southwest Warehouse
Bidg
Southwest Warehouse
1st fl Witschner L L cigars
Edmonson Robt B
notary
Innis Seiden & Co
P O Sta No 39
Hersey Mfg Co whse
2d, 3d and 4th firs K C Power
& Light Co stores dept
5th fl Berkowitz Envelope Co
Baitimore Paper Co
Bewes C Inc
6th fl General Electric Co
whse

6th fl General Electric Co whse 7th fl Vacant 8th fl Merco-Nordstrom Valve Co whse Pittsburgh Equitable Meter Co whse 9th fl Natl Carbon Co Wilson Chas H mfrs agt Street continued Campbell intersects

Wilson Chas H mfrs agt
Street continued
Campbell intersects
900 Miller Paula A Mrs restr
900 ½ Hays Dorothy
902 Vacant
902½ Cole Frank
904 Deady Chemical Co
906-08 Crook Paper Box Co
910 Vogl Tool Co
916 Anderson-Near Iron
Works
916 ½ Reese Aline Mrs
917 Eureka Petroleum Co
918 Peters Wm C restr
Harrison intersects
1002 Foley Geo E plmbr
1002 Foley Geo E plmbr
1002 Foley Geo E Rev
1014 Schaffer Theobalt blk

smith 1015 Vacant 1017 Oliver Jas

1017 Oliver Jas 1019-21 Vacant 1020 Vacant 1023 Frick Leo P boxes 1023½ Woods Ruth Mrs 1024 Arcade Hotel Roemer E L cabt wks

1025 Vacant

Troost av intersects
1100 True Vine Baptist Church
1101-05 Central Mirror & Glass
Works
1104 Booker John H restr
11041½ Love Virginia Mrs
1106 Ruckman Alex
11061½ Moore Marion
1107 Vacant
11071½ Turner Wm R
1108 Childers Jesse H
1109-11 K C Art Glass Wks
1110 Williams Armatha Mrs
1110 Williams Armatha Mrs
1113 Stricker Wm inventor
1114 Buchanan Della Mrs
1115 Vacant
1116 Pelesure Mary Mrs

1214 Hale Mack
1216 Perty Katie Mrs
1219 Riverside Coal Co
1222 Scott Wm
1224 Douglas Edw tinshop
Tracy av intersects
ne cor Tracy Lincoln High
School
1301 McClelland Hosea
1311 Welch-Sandler Cement
Co
1315 Dolton Ernest

1315 Dolton Ernest 1315 Dolton Ernest
Lee Juanita
McDaniel Jane Mrs
Wiggins Forney
1317 Forter Sylvester
1319 Mitchell Samantha Mrs
Jermany Jesse
Greer Willis
Royal Chas
Lydia av intersects
1400 Kitchen & Robinson auto
reprs

reprs 1402 Newman Edw D 1408 Smith Geo H 1409-11 Agron Kessel junk 1410 Wallace Ophelia Mrs

restr 1412 Evans Line Mrs Whisiter Susie Mrs 1413 Vacant

Grove intersects

1414-18 K C Exchange Co bottle exch bottle exch
1426 Vacant
1427-31 Vacant
1431A McBain Jack
1431B Jones Vica Mrs
1433 Paseo Tire & Supply Co
1433A Brooks Ruth Mrs
1433B Thomas Luvenia Mrs
Paseo intersects
1500 Hayter Lettie Mrs
1501-03 Paseo Branch Y W C A

1501-03 Paseo Branen i W C (cd) 1502 Dillard Sallie Mrs 1508 Murphy Saml 1508 Dimery Emanuel 1510 19th St Garage McGill Cecil radio repr 1514 Vacant

1514 Vacant 1516 Bethlehem Baptist Church 1518 Allen Anna G beauty

shop 1520-22 Vacant

1520-22 Vacant

Vine intersects

1600 West Appleton & Jones
undtkrs

1602 Jackson Gwendolyn
beauty shop

1604 Sojourner J M printer

1606 Thomas Marguerite Mrs
Boss Lee

1606 Thomas Marguerite Mr.
Ross Lee
Williams Chas W
1607 Williams Thos
Patterson Saml
Glenn Miles
1608 Bradley Martha Mrs
Bryant Bessie Mrs
1609 Thompson Marion Mrs
Burnett Alma Mrs
1610 Simpson Jas M
Harris Mattie Mrs
1612 Lippman Louis gro
1613 Snell Ketchum E Indry
aggy

1613 Snell Ketchum E Indry
agcy
1613A Johnson Geo
1614 Chism Thos G
1615 Wilson Jas
1615A Johnson Martha Mrs
1616 Hall Elmer
1617 Vacant
1618 Staton Earl
1619 Wilson John used clo
1620 Carreathers Elijah
1627 Perry Henry barbecue

Hiehland av intersec

Main intersects
L lunch
Van H barber
ve Warehousalnut intersects
enry E mfrs
eg-Cable Co
In restr

resley B barber
ind av intersects
li122 Williams Cecil
li22 Williams Cecil
li24 Jirner Arth
li263 Carreathers Elijan
1063 Carreathers
Highland av intersects
1107 Wacant
1107 Vacant
1107 Vacant
1108 Childers Jesse H
1109-11 K C Art Glass Wks
1110 Williams Armatha Mrs
1113 Stricker Wm inventor
1114 Buchanan Della Mrs
1115 Vacant
1116 Pleasure Mary Mrs
1118 Rainwater Leon R
1120 Vacant
1122 Williams Cecil
1124 Jirner Arth
1126 Vacant
1126 Vacant
1126 Vacant
1128 Fleming Jos
1130 Vacant
1118 Landon Rose Mrs
1715 Vacant
1716 Vacant
1717 Logan Addie Mrs cosmetics
1717 Logan Addie Mrs cosmetics
1718 Reinhart Chas W clnr
Wilson Norma L Mrs
1721 Briscoe Jasper W gro

#### 110-12 Famous Players Lasky Corp 111 Standard Film Co 111 Western Union Tel Co 111 Western Union Tel Co 111 Western Union Tel Co 111 U S Army Motion Picture Service 111 KC Film Board of Trade 111 Exhibitors Film Delivery & Service Co 113 Exhibitors Poster Exchange 115 Wm Flynn cigars 115 Enterprice Distributing Corp 116 Postal Tel Co breh 120 Motion Picture Theater Owners of K C Mo 122-24 Wm Flynn restr 128 Motion Picture Theater Owners of Kanass Inc 130-32 A H Blank Film Enterprises 130-32 Midwest Educational Film Exchange \* WYANDOTTE 213 Channey P Storm 213B Joseph A Blau 215A Clarence A Tracy 215B Geo W Taylor 217 Dani Cheesman 217 Allie Whitehead 219 Harry Kennett 221 Ellis Mount 224 Oda Shepard 225 Andy G Warren \* CENTRAL BROADWAY 400 Wiley W Bennett 400 David Woodward 402 Clinton C Byrn 404 Joseph E Huntington 406 Chas A Hendricks 406 Chas A Hendricks 406 Sam Blankenship 407 Frank Chilton 410 Margaret Hackleman 410 Anthony Weber 411 Lloyd M Keon 412 Lloyd M Keon 413 Llows Chenoweth chiropractor 414 Clyde C Lynn 416 Willis F Darr 416 Geo E Doty 417 Homer H Hughes 419 Lowise Chenoweth chiropractor 414 Clyde C Lynn 416 Willis F Darr 417 Homer H Hughes 419 Lowise Chenoweth chiropractor 414 Clyde C Lynn 416 Willis F Darr 417 Homer H Hughes 419 Lowise Chenoweth chiropractor 414 Clyde C Lynn 415 Geo E Doty 416 Wilfred C Gibbs 507 Archie D Whitworth 507 Don Kerst 508 Margaret V Turner 505 Wiffred C Gibbs 507 Archie D Whitworth 508 A J Brown 509 Danl M Westfall 510 Joseph Essellinger 510 Laura A Smith 511 Andrew O Hamm \* PENNSYLVANIA 602 Minnie Ryan 602 Thos Clarkin \* Darry E Sukatz 511 Andrew O Hamm \* PENNSYLVANIA 602 Minnie Ryan 603 Harry E Sukatz 610 Laura A Smith 611 H Johnson 612 Heart I Rowland 613 Geo A McCall 614 Fearl I Rowland 615 Heart Johnson 616 Chas R Teague 617 Geo Stoldard 618 Geo A McCall 619 Ford Herring 619 Chas R Teague 619 Ghas 18TH EAST-CONT'D Vernon C Johnston Danl Finney Martha C Marcus Nathan C Carter Chas Wilson MERCIER 1204 3912 Christian J Crumm 3913 Erastus Scheilabe;ger 3919 Julia J Goremer 3921 Emmett P Kegin \* MYRTLE 1208 $\frac{1208}{1208}$ MYRTLE 4000 Frank Ginsberg grocer 4000½ R A Abbott clur 4002 Jake Brenner 4004 James R Harris 4008 Eno. h Pickett 4010 Willis E Martin 4012 Elmer Selby 4014 Ernest C Skuse NORTON 4138 Gus Sears restr JACKSON SPRUCE 19TH (EAST) From 1901 Main e to City Limits \* MAIN 4 Mark L Taylor lunch 6 Martin Hartman barber 7 Southwest Electric Supply Co 9 Valley Electric Co 14 Gateway Station Post Office \* WALNUT \* John Petropulos restr y Valley Electric Co 14 Gateway Station Post Office WALNUT 114 John Fetropulos restr 116 David Marzel taflor 120 John Rebori restr 121 Joseph E Starla restr GRAND AV 204-206 Otto Schulz grocer 208 Wm G Lantelhie auto repr 214 Postal Tel-Cable Co McGEE 212 John A Garrick 214 Jacobs Iron & Metal Co 215 Colenan Coll & Feed Co 317 John A Garrick 216 John A Garrick 217 John Coleman tires OAK 401 Edgar Buckingham soft drinks 401 Julia Banks 405 St Luke's Zion Church 407 Louis Webb 409 Benj Washington LOCUST 510 Wm Summers 511-13 W O Phillips 514 Wm Webs 525 W M Underwood garage \* CHERRY \* HOLMES 500 Wm Underwood garage \* CHERRY \* HOLMES 501 Wm Webb 502 Wm Underwood garage \* CHERRY \* HOLMES 503 Sw cor Holmes Schermes Fuel Service Co 504 Wm Bobien 504 Juseph Humphries 507-09 Kinney Coal Co 508 Builders Cabinet Co 509 Builders Cabinet Co 500 Wm Heck 514 Nama White 518 Ray Bunch 520 Ethel Dunlap 520 Joseph Zimmerman soft drinks 510 CAMPBELL Sw Cor Campbell SOUTHWEST 501 WAREHOUSE BLDG \* JACKSON \* SPRUCE Myra B Payne ne cor Spruce av Oakhurst M E Church 4412 Alfred M Fernald \* KENSINGTON 4511 Harry E Karcher \* CYPRESS \* ELAMAGO CIFRESS ELMWOOD EARI McManus John H Everett LAWN Fred E Heath Clarence C Millison Geo Phillips Eugene O Jarman August Mcenlebach Wm J O'Connor LISTER Lavid Sutherlin Chas F Satuerlin Sterne H Gartrell Chas R Chafice Gertrude A. Ferkenhoff Thurman Molder Cleve.and W Robinson Manuel R Rodriguez Wm L Waguer Rout F Bell Carl Tolle Wm R Briscoe Darius B Lunsy Lernest N Locke Carl C Crawford John W Peuster Glenn R Roberts Thos V Tave.er Fred C Ernest Herbert L Tackett Eidert F Smith Robt L Hasten CHELSEA John W Stanley Danil G Morgan Tim McCarthy Pak J Quinn BRIGHTON Geo Winterberger Frank M Filson DENVER CULORADO HARDESTY DRURY AV OAKLEY TOPPING 4809 4810 4811 4812 4815 4819 4:21 4:22 4 .37 4843 4845 4853 4934 sw cor Campbell SOUTHWEST WAREHOUSE BLDG se cor Campbell TRADERS BUILD-ING bsmt K C Oxygen Gas Co 1st fl L L Witschner cigars 2d fl K C Power & Light Co 5th fl Berkowitz Envelope Co 5th fl General Electric Co OAKLEY TOPPING WHITE David H Langley CECIL Edw S Barnett Peter D Sutto. Olenza McCook FREMONT BENNINGTON Chas Snow Albert R Stewart Edw E Robinson John L Hobson Kanley Maeskenski NEWTON Mike Broski grocer Lee Heinke Geo Davidson Thos W Stewart John H Miller Thos Courtney EWING Frank L Polcyn CAMBRIDGE WINCHESTER BRISTOL CORRINGTON 711 711 711 711 711 711 715 715 719 719 719 729 5809 oth H General Electric Cowaranhouse 6th fi Seiberling Rubber Co 7th fi Southwest Warehouse Corp 7th fi National Carbon Co (Inc) 7th fi Pittsburgh Meter Co 8th fi Saml Sideman dress gds 8th fi Abram Rosenberger real Sth fl Abram Rosenorge. est Sth fl Sharpless Separator Co Sth fl R M Hollingshead Co auto supplies 9th fl United States Appraiser 9th fl Bradly-Vrooman Paint Co 9th fl J R Watkins Co household goods 6700 S11 Peter Sonnenberg S13 John Powell \* MADISON 905 Harry C Bray 907 Clissie Luckenga 909 Vernon New 910 Carnett M Barnes 911 James Warbington 913 Noah Abernathy 914 Wm Womack \* BELLEVIEW AV 1017 Clarence Jones 110 Joseph F Kollerman 1110 Edw M Dolan 1110 Edw M Dolan 1110 Edw M Dolan 1110 Edw M Dolan 1110 Expert C Young 1110 Sylvester V Helm 1111 Ernest Thornsberry 1112 Noah R Crossly 1116 Chas H Hauley 1118 Saml M Chaille 1118 Saml M Chaille 1118 Thos E Porter 1115 C G Romme \* JARBOE \* HOLLY STREET CONTINUED 1000 L. M. Creel drugs 1002 Kansas City Soldering Works 1003 Kansas City Soldering Works 1004-12 W. E. Murray Transfer & Storage 101-12 Vogel Tool Co 1014 James W. Maynaid blksmith 1016 Frank Starks 1017 Katzmaier Cool Co 1018 Frank G. Miller restr 1018 HARRISON 1028 Cor Harrison St. Joseph Catholic Church 1028 Cor Harrison Freidson-Greenman 1028 Sw. cor Harrison Freidson-Greenman CORRINGTON CRYSTAL AV EASTERN OAKLAND RICHMOND 18TH (WEST) Church sw cor Harrison Freidson-Greenman Coal Co 1002 Geo E Foley plumber 1007 Rev Leo E McCormack 1008 John Phillips 1012 Joseph Arnold 1014 Theobalt Schaffer blksmith From 1800 Main w to Mereier MAIN BALTIMORE Yale Theatre Supply Co W W Hodkinson Corp films Cole Theatre Supply Co

OTH 8 41-204 83-616

20-54**6** 83-**3316** 31-17**8** 

3-1088
54126
0-6717
3-6426
0-6717
3-6426
0-6737
3-6436
0-6553
3-4437
0-6554
0-6554
0-6554
0-6554
0-6554
0-6554
0-6554
0-6554
0-6554
0-6554
0-6554
0-6554
0-6554
0-6554
0-6554
0-6554
0-6554
0-6554
0-6554
0-6554
0-6554
0-6554
0-6554
0-6554
0-6554
0-6554
0-6554
0-6554
0-6554
0-6554
0-6554
0-6554
0-6554
0-6554
0-6554
0-6554
0-6554
0-6554
0-6554
0-6554
0-6554
0-6554
0-6554
0-6554
0-6554
0-6554
0-6554
0-6554
0-6554
0-6554
0-6554
0-6554
0-6554
0-6554
0-6554
0-6554
0-6554
0-6554
0-6554
0-6554
0-6554
0-6554
0-6554
0-6554
0-6554
0-6554
0-6554
0-6554
0-6554
0-6554
0-6554
0-6554
0-6554
0-6554
0-6554
0-6554
0-6554
0-6554
0-6554
0-6554
0-6554
0-6554
0-6554
0-6554
0-6554
0-6554
0-6554
0-6554
0-6554
0-6554
0-6554
0-6554
0-6554
0-6554
0-6554
0-6554
0-6554
0-6554
0-6554
0-6554
0-6554
0-6554
0-6554
0-6554
0-6554
0-6554
0-6554
0-6554
0-6554
0-6554
0-6554
0-6554
0-6554
0-6554
0-6554
0-6554
0-6554
0-6554
0-6554
0-6554
0-6554
0-6554
0-6554
0-6554
0-6554
0-6554
0-6554
0-6554
0-6554
0-6554
0-6554
0-6554
0-6554
0-6554
0-6554
0-6554
0-6554
0-6554
0-6554
0-6554
0-6554
0-6554
0-6554
0-6554
0-6554
0-6554
0-6554
0-6554
0-6554
0-6554
0-6554
0-6554
0-6554
0-6554
0-6554
0-6554
0-6554
0-6554
0-6554
0-6554
0-6554
0-6554
0-6554
0-6554
0-6554
0-6554
0-6554
0-6554
0-6554
0-6554
0-6554
0-6554
0-6554
0-6554
0-6554
0-6554
0-6554
0-6554
0-6554
0-6554
0-6554
0-6554
0-6554
0-6554
0-6554
0-6554
0-6554
0-6554
0-6554
0-6554
0-6554
0-6554
0-6554
0-6554
0-6554
0-6554
0-6554
0-6554
0-6554
0-6554
0-6554
0-6554
0-6554
0-6554
0-6554
0-6554
0-6554
0-6554
0-6554
0-6554
0-6554
0-6554
0-6554
0-6554
0-6554
0-6554
0-6554
0-6554
0-6554
0-6554
0-6554
0-6554
0-6554
0-6554
0-6554
0-6554
0-6554
0-6554
0-6554
0-6554
0-6554
0-6554
0-6554
0-6554
0-6554
0-6554
0-6554
0-6554
0-6554
0-6554
0-6554
0-6554
0-6554
0-6554
0-6554
0-6554
0-6554
0-6554
0-6554
0-6554
0-6554
0-6554
0-6554
0-6554
0-6554
0-6554
0-6554
0-6554
0-6554
0-6554
0-6554
0-6554
0-6554
0-6554
0-6554
0-6554
0-6554
0-6554
0-6554
0-6554
0-6554
0-6554
0-6554
0-6554
0-6554
0-6554
0-6554
0-6554
0-6554
0-6554
0-6554
0-6554
0-6

|                        | • • • • • • • 66102   |   | 400             | NO. D. E.L.   | Т                  | N 21ST PL   |
|------------------------|---|---|-----------------|---|--------------------|---|
| 100                    | NP  | 31 Ken Wacker 93 913 - 371 - 8037   | 420             |   |                    | 5 1037NP<br><b>ACON ST INTS</b>   |
|                        | MALE AVE INTS<br>MARKIN AVE INTS  | 33 Toribio Moran 98 913 - 342 - 6753<br>34 W G Hitchcock 89 913 - 321 - 7471  |                 | Joseph Davis  | 120                | 0 Jacky King 11 816-471-7376  |
| - Service<br>- Service | MINISKY AVE INTS  | D L Nicholson 89 913 –342 – 4130  |                 | Joseph H Davis - 816 - 231 - 6859<br>39 RESIDENCE   | 120<br>120         |   |
|                        | STONEE AVE INTS   | 37 Brad Lytch 913 -342 -3262<br>40 41   |                 | MI AATH TER   | 120                | 3 M Allen 816 - 471 - 3374  |
|                        | Baniel Kuhicki 27 913 - 342 - 0519  | 1 42 W URIZ LL 913-3/1-3102   |                 | W 20TH TER 64108<br>BI S of 1200 20th W   | 1                  | William T Eckart . 11 816-471-8233<br>Andy Hanson 98 816-471-4886   |
|                        |   | 45 C Vaughn   | i               | 1200- 1399 CT 30 \$EE26   | 1                  | Chas E Houston Jr - 816 - 283 - 3628  |
|                        | Mesandra Corral . 98 913 –321 – 0670  | 48 NP   | - HO            | DLLY ST INTS  | 120                |   |
|                        | ######################################  | 49 Apartments A Ron Russell 11 913 -621 - 4981  | 120             | 11 S A Harris 96 • 816 - 283 - 0844   | 120                | 5 D Luse  |
|                        |   | - RIDGE AVE INTS  | 120<br>120      | 13 1205NP   | 1200               | David Luse  |
|                        |   | 50 Martin Paz   | 120             | 17 NP   | 1207               | 7 Carl N Darr 91 816 – 472 – 7386   |
|                        | Dop S Yeon II 913-621-2611  | 54 M C Canady 98 913 – 342 – 5158   | 120<br>121      | 9 Kenneth Peddycoart 89 ● 816 –842 – 5547<br>0 1211 1212 1213 . NP  | 1208               |   |
|                        | Fiber 10 Sufa   | 57 Nick Latas71 913 – 281 – 2095<br>58 64 67 68 70 NP   | 121             | 4 1216 1217 NP  | 1210               | 0 Greg Ripee 98 816 -421 - 3169   |
| No trans               | NP  | 71 Robin Sullivan 98 913 - 371 - 7104   | 121<br>121      | 8 M E Sparks 97 • 816 -842-2053   | 1211               | Lee Rippee 88 816 -474 - 7697<br>1 C C Hendricks 95 816 -221 - 3459   |
|                        | Honry H. Hunter 71 913 - 342 - 7418   | 74 NP<br>77 Lloyd M Ruttan 60 913 –281 – 0597   | 122             | NP  | 1 :2:5             | 2 P htzgerald 92 816 – 221 – 3779   |
|                        | , , , , , , , NP  | 80 62   | 122<br>122      | 1 Samuel Ibarra 97 • 816 –471 – 5652<br>5 Samuel Ibarra   |                    | 5 Jeff H Miller - 816-421-3363  |
|                        | ######################################  | 85 William M King 65 913 - 342 - 3417   | 122             | 6 Emma L Sparks 86 • 816 -471 - 1289  | 1216               | 6 H J Thornsberry .70 816 -842 - 5395   |
| alos ada               | Att M Jones   | 86 James J Mullins 90 913 – 281 – 2930<br>89 Erika Jackson 96 913 – 321 – 1792  | - M             | <b>ERCIER ST INTS</b><br>3. Julian Florez Jr., 94 • 816 -842 - 9175   | 1218               | 8 V B Martin 89 816 -421 - 3484   |
|                        | W 6 Jones 96 913 –342 ♦ 5585  | Raymond Jackson . 86 913 - 321 - 3463   | 130             | 6 1307 NP   | 1219<br>1220       | 9 Elbert C Tennison .95 ● 816 –842 – 9089   |
|                        | NP  | I 94 Dawn Deichler 98 913 – 371 – 7334  | 131<br>131      | 1 Alma R Garcia 97 816 – 421 – 0767   | 1222               | 2 James Tennison . 65 816 -842 - 6646   |
|                        | MANAGEON BLVD INTS  | 96 J Winters 1 913 - 371 - 7617<br>100 * Ks-State Nati Grd 92 913 - 621 - 2134  |                 | 7   | 1223               | 3 1224 1225 NP  |
|                        | W JERSEY AVE INTS   | * Ks Army Natl Grd 94 913 -342 - 9143<br>* National Grd St . 92 ⊙ 913 -621 - 2134   |                 | 2467 AVF  | 1227               | Wendy S Schindler 11 816-842-3424   |
|                        | ••••• 66104   | - BUNKER AVE INTS   | From            | E 21ST AVE 64116<br>m 2100 Burlington E   | 1228<br>1229       | 3 John H Jones 88 816 – 221 – 9276  |
|                        | # Stoon   | • 66106   |                 | North Kansas City   | 1231               | Howard 0 Wills 97 816 -842 - 5598   |
|                        | NP NP 13 Fichardson 84 913 – 371 – 6099   | 2000 Hurley Cook71 913-236-7739   |                 | 1- 1499 CT 201 \$DH 7 *1st Untd N Ks Cty 97 816-842-3944  | 1232<br>1234       | Z 1233 NP   |
|                        | France L Whiters . II 913-342-5924  | - SHEARER RD INTS<br>2001 Todd Rickels 96 913-362-2964  | - CL            | AY ST INTS  |                    | D McDaniel  |
|                        | Final Whiters II 913-3/1-6099<br>1 Convey   | 2008 G Mills 95 913 – 262 – 7532  | 20              | 1 × McConnell J L DDS 97 816-842-2235<br>4 × Paks Altrins&Dry 83 816-221-3219   | 1235<br>1237       | 5 Homer H Stoltzfus 83 816 – 474 – 5677   |
|                        | Tai M Smith 88 913 - 371 - 1151   | 2012 Raymond G Lova 69 913-236-5315   | 30              | 6× Avaion Mssq Thrpy 98 816-221-0511  | 1400               | F C Johnson Jr . 92 • 816 -842 ◊3263  |
|                        | * * * * * * * * NP  | 2015 Robert A Webber 68 913-831-1127  | - SV            | 8★ Milinum Technology 97 816-471-6385<br>VIFT AVE INTS  | 1401               | NP  |
|                        | VAE MIS   | 2020 J W Stone 97 913 – 262 – 7157  | 31.             | 5 Jeff Barton 816 - 421 - 4177  | 1405               | Judith Mendenhall 98 816 - 221 - 1907   |
|                        | Mortis Leapheart 68 913 -371 - 0137   | I lack \#/ Stone  |                 | G L Norton  | 1408               |   |
|                        | Maris Leapheart .68 913 -281 -0743 Maris Leapheart .68 913 -371 -0137 The A Brower Jr .71 913 -342 -7617 See 2512 NP  | 2033 leff Lumley 89 913 921 0044  | 40              | 5 Eual O Ray 91 816 – 842 – 9383  | 1413               | 8 Victoria Meier 🞞 816 –842 – 0087 - 💆  |
|                        | Marcy J Carrillo . II 913 –342 – 1597   |   | - FA            | YETTE ST INTS<br>NTRY ST INTS   | 1416               |   |
|                        | Milory J Carrillo . II 913 – 342 – 1597<br>Milory   | 2038 Gregory Quaas . 78 913 -432 -4194<br>2042 J E Mendenhall . 96 913 -432 -2406   | - HO            | WELL ST INTS  | 1420               | Eldon Sexton 92 816 -842 - 6465   |
|                        | Broke Brown = 913 – 321 – 4914  | 62 RESIDENCE 3 BUSINESS   | = IR(           | ON ST INTS<br>OX ST INTS  | 1421               | Haydee Bird 98 816 - 421 04427<br>Lynn E Arnett 72 816 - 421 03728  |
|                        | NP Nacine Johnson .93 913-342-8722  | ● W 20TH ST 64108   | 80              | 5 806 NP  | 1425               | Lynn E Arnett 72 816 - 421 03728 Wm Biggerstaff 86 816 - 474 - 0593   |
|                        | Manual Waterlaneous 147 012 271 4671  | From 2000 Main W  | 807             | 5 806   | 1428               | Eladio M Estrada . 74 816 -842 - 3059   |
|                        | Ala Livis   | 400- 949 CT 29 \$ED26   | 000             | 3 NP  | 1432               | Horene Estrada . 74 816 – 842 – 3059 (  |
|                        | Corrick Table   | 950— 1299 CT 30 \$EE26<br>117★J&E Products Inc 97 816—842—1914  | 809             | Jeff Barton 816 -421 - 4168<br>R A Hendrickson . 93 816 -842 - 5507   | 1433               | NP  |
|                        | Corrick Tallie 98 913 - 342 - 6991  | ★ Office Care96 816 –221 –6680  | 812             | 2 K L Freed   | 1436<br>1437       | Harry L Nolte60 816 – 221 – 9749 ■  |
|                        | Marie A Thompson 88 913 -342 - 2431   | ★ Rainen Bus Intrrs 97 816 -842 - 7368<br>★ Rainen Office Care 97 © 816 -221 - 6680   | 813             | K E Hollis 70 816 –842 – 3069<br><b>3 Apartments</b>  | 1440               | S L Martin 90 816 -474 - 6571   |
|                        | Se E Fowler 77 913 – 281 – 0319<br>834 2628 2629 . NP   | * US Ofc Furn Cirnc II 816 -471 -6200<br>* US Ofc Furn Rntls 98 ⊙ 816 -842 -7368  | 3               | S E Epperson 94 816 - 471 - 6965  | 1441               | W K Fronk 93 • 816 -842 - 7218<br>Twyla H Wood 84 816 - 283 - 3121  |
|                        |   | × US DIC Furn Antis 98 © 816 -842 -7368<br>- WYANDOTTE ST INTS  | 814             | E M Louthain 95 816 – 421 01425<br>Herald A Martin 64 816 – 842 – 4176  | ''''               | 154 RESIDENCE 5 BUSINESS  |
|                        | McGriney Jr 71 913-621-5048   | 222★ Aust Jim Advtg . 89 816 – 421 – 1000<br>★ Charter Mktg Grp 89 © 816 – 421 – 1000   | 817<br>818      | Charles Sioan 97 816 - 421 - 1645   |                    | 24.07.07  |
|                        | 6.7 Johnson 96 913 -342 - 5722  | * Charter Mktg Grp 89 © 816 – 421 – 1000  <br>* Charter Rsrch Corn 92   816 – 221 – 1014  | 820             | L Keltner 97 816 - 221 - 3595   |                    | 21ST CT 66106<br>W of 1900 21st S   |
|                        | 2842 2849 NP  | * Charter Rsrch Corp 92 816 - 221 - 1014<br>* Kit Lueg Design 90 816 - 221 - 7700   | 821<br>F        | Apartments  | ' "                | 1900- 2099 CT 428 SDD15   |
|                        | NP 913 -342 - 3927  | - SOUTHWEST BLVD INTS<br>- CENTRAL ST INTS  | 823             | J A Breen 96 816 -842 - 2116<br>Greg Duran  | 1901               | 3000- 3099 CT 434 \$ED15  |
|                        | Male Price 97 913 – 342 – 3927  | 300 NP<br>316★ Aries Installation 74 816 – 471 – 5885   |                 | Raymond L Frump 11 816 -471 - 7825<br>V W Richardson . 97 816 -842 - 9688   | 1904               | Josef P Meditz 79 913 -831 ◊4283  |
|                        | NP 913 -621 - 0731  | - BROADWAY ST INTS  | 825             | Apartments  | 1905<br>1909       | Dolores Herrera 98 913 - 722 - 5253<br>Frank R Blazevic . 80 913 - 831 - 3517   |
|                        | 0 C Ha  | - WASHINGTON ST INTS  | 4               | William Bright 96 ● 816 – 842 – 3288<br>L A Hammond 94 ■ 816 – 421 – 3415   | 1912               | Lawrence J Bale . 60 913-831-4284   |
|                        | NP 313 343 7550   | 500 NP<br>502 Jose Beltran 95 816 – 221 – 1442  | 826             | .leff Rarton  | 1917<br>1918       | R W Stambaugh 82 913 - 262 - 0057<br>Roscoe I Dean 66 913 - 831 - 4282  |
| . /                    | NP   913 - 342 - 7559   NP   913 - 342 - 7559   NP   913 - 321 - 6985   NP   913 - 321 - 6985   NP   NP   NP   NP   NP   NP   NP   N  | 504 Mana Mova 96 816-471-3608 I   |                 | Delores Becker 98 816 -221 - 0219<br>Ken Cross 11 816 -842 - 8411   | 1924               | Thomas E Wagner 94 913-677-5071   |
|                        | Branch Mosley 98 913 – 321 – 6985   | 506 NP<br>508 R Ortiz 97 816 -471 - 0971<br>510 Alegandro Beltran . 94 816 - 842 - 6004   | 827             | Apartments  | 1925<br>1930       | Charles U Weldon . 61 913 – 831 – 4287  |
| - Standard             | C Michigan  | 510 Alegandro Beltran .94 816 -842 - 6004   | 3               | A Betancourt 816 - 842 - 5985<br>Barbara Floyd 97 816 - 842 - 4393  | 1936<br>1941       | Donald Pluff 84 913 -677 - 2429   |
|                        | Lance Brown Jr . 88 913 – 321 – 5209  | 512 Antonio Guillen 98 816 - 842 - 8057<br>514 Martin Gomez 95 816 - 471 - 8528<br>516 518  | ,               | Barbara Floyd . 97 816 -842 - 4393<br>Brooke Lewellen . 11 816 -842 - 4889<br>B Presley . 75 816 - 221 - 1554   | 1946               | Andrea Thornton 97 913 -262 - 3736  |
|                        | Carta Ecitiey 95 913 - 371 - 0165   | 516 518 NP - PENNSYLVANIA AVE INTS  | 828             | Jeff Smith 95 816 -471 - 0065   | 1952<br>3014       | Wayne Holwick 69 913 - 831 - 2721   |
|                        | <b>8 E Parker</b>   | - W PENNWAY ST INTS   | 829             | Jeff Smith  | 3019               | Randy Humphrey 11 913 789 9872  |
|                        | NP Shine Reed   | - JEFFERSON ST INTS   | 830             |   | 3020<br>3021       | ⊔sa Monsees • 913 -671 - 8018   |
| Ž.                     | NP 913 –342 – 7084<br>NP 913 –342 – 1511  | 713 John H Goodson 70 816 -421 - 1427   | 2               | Shannon Cousins . 38 816 -842 - 2027<br>Shannon Cousins . 1 816 -842 - 7821   | 3024               | Leon Demoret 85 913 – 362 – 1281  |
| - %                    | WESTINE Strimons . 72 913 -342 - 1511   | 715 Hosa M Corona 98 816 – 842 – 6284   717 Mayola Arquello 95 816 – 221 – 7908   | 5               | Wayne Ebert 94 816 - 471 - 3742<br>C. Filenbarger 98 816 - 471 - 3742   | I 3030             | David W Carey 73 913 - 236 - 6112<br>Jas F Millholland . 76 913 - 831 - 0477  |
| 1                      | NP 913 -621 -3418 10 8cot 80 913 -621 -6725   | - SUMMIT ST INTS  |                 | Amanda Cousins 98 816-842-2027<br>Shannon Cousins II 816-842-7821<br>Wayne Ebert 94 816-471-3731<br>C Ellenbarger 98 816-471-1331<br>Mark Parker - 816-421-4103 | 3036               | 3037 NP<br>23 RESIDENCE   |
| 46500                  | NP 913-621-6725   | 820 * Ks City Lbry&MD 93 816-871-7910<br>* Ks City Lbry&MD 93 816-871-7912  | <b>832</b><br>C | Eugene P Asav Sr 97 816 – 221 – 4464  |                    | LO REGIOEIVEE   |
| - 1                    | NP . NP   | ★ Ks City Mssr Pub 94 © 816 -871-7912  - MADISON AVE INTS   | В               | B Baldwin   |                    | 21ST PL 66102   |
|                        | NP 913 -621 - 6847  | = RAITIMORE AVE INTO  |                 | S Blough 97 816 - 221 - 2015  | 1 Bi               | W of 1000 10th N<br>1000- 1099 CT 416 \$E.C23   |
|                        | NP BUY BUY  | - HOLLY ST INTS 1201 1203 1205 1207 NP 1211 F Moreno  | D<br>833        | S Blough 97 816 - 471 - 0097<br>Margaret Porter 98 816 - 842 - 6940<br>Apartments   | 1000               | 2600- 2899 CT 404 SF R23  |
|                        | 300 3011 3013 . NP  | 1211 F Moreno 96 816 -221 -7251   | 4               | Reed Braden 94 816 -471 - 3046  | 1010               | 1011 NP   |
|                        | 504 5035 NP   | 1214 1215 NP  |                 | Reed Braden   | 1014               | K S Ham 89 913 – 321 – 9424   |
|                        | 3011 3013 NP<br>17 5119 3023 NP<br>17 5219 3023 NP<br>17 5219 3023 NP<br>18 913 -621 - 4733<br>Williams 96 913 -321 -2271<br>18 92 913 -371 - 2617<br>18 92 913 -371 - 2617 | 1217 Maria Martinez = 816-221-9162 I  | 1               | David P Simpson . 93 816 -842 - 6132  | 1018               | NP<br>Edward C Welty . 63 913 – 371 – 5965  |
|                        | Williams 92 913 – 321 – 2271  | 1221 1223 NP<br>26 RESIDENCE 14 BUSINESS  | 835             | Margaret Hunter . 85 816 - 283 - 0918   | 1028               | Edward C Welty 63 913 - 371 - 5965<br>Emma J Grant 89 913 - 321 - 5073<br>S Williamson 98 913 - 621 - 0790                |
|                        | 3943 3044 NP  |   | 836<br>1000     | NP  | - STAT             | 5 Williamson 98 913 –621 – 0790<br>TE AVE INTS  |
|                        | NR 913 -321 - 3282<br>3057 3060 . NP<br>172 3075 3094 . NP<br>189 3090 3094 . NP  | E 20TH TER 64127  |                 | Susan I Bays 85 816 -472 -4349  | •                  | 66104   |
| - 3                    | W/: 5084 NP   | 3000- 3399 CT 33 SE.E28   | 1001<br>1005    | K G Weeks 83 816 - 221 - 7951   | 2609               | Sarbaick Harris NP 012 242 0200   |
|                        |   | 3002 Alonzo Williams93 ● 816 – 483 – 8836<br>3008 3009 3012 NP  | 1006            |   | 2636               | Sherl Canady  |
|                        | AVE BUTS NP   | 3014 Francisco Camacho 98 816 -231 - 3679   | 1007<br>1008    | leff Foreschler 90 916 471 5063   | 2637<br>2647       | Eric Barnett  |
|                        | 2 BUSINESS  | 3015 3017 NP<br>3018 Frank Buford 64 • 816 – 231 – 5573   | 1010            | M Smith 816-471-3468  | 2703               | Sedwick Harris  |
|                        | <b>2011 ST</b> 66102  | 3019 3022 NP  | 1011            | M Smith . — 816-471-3468 NP Sherri Mayhle . 97 816-471-4197 John Moore . 81 816-421-1257 Pat Merrill . 79 816-421-0131  | 2706<br>2708       | U HERIGERSON 85 913 – 342 – 0058<br>D Locke   |
|                        | Control Ave S   | 3023 3027 3030 3033 . NP  | 1014<br>1015    | John Moore 81 816 – 421 – 1257<br>Pat Merrill   | 2711<br>2712       | D Locke   |
|                        | 200 CT 422 \$ED23   | WALROND AVE INTS  | 1016            | Lisa Gonzalez 94 816 -471 - 3544  | 2712               | S Looney - 913 -281 -4386   |
|                        | NP \$0015   | 3200 NP<br>3202 Quneasha L Cole II 816 –483 – 1925<br>3206 3207 3208 3211 NP  | 1017<br>1018    | Annelia M Wallace 98 816 421 _ 2072   |                    | S Looney - 913 - 281 - 4386<br>Brenda Stallings 96 913 - 342 - 4339<br>Clarence Barnhardt 98 913 - 321 - 9062             |
|                        | NP 13-281-4339  | 3206 3207 3208 3211 . NP<br>3214 3216 3217 3227 . NP  | 1019            | 1020 1021 NP<br>Todd Schram 93 816 -283 - 0943  | 2716               | Jessie Fairrow 11 913-321-9062  |
|                        | 913-371-8083  | - COLLEGE AVE INTS  | 1022<br>1023    | David Maloy = 816 - 421 - 1904  |                    |   |
|                        | Larry R Smith 93 913 -621 - 3848  | 3301  | 1024<br>1025    | David Maloy = 816 - 421 - 1904<br>Richard Wright = 816 - 842 - 5245<br>NP   | 2724               | Tony Kelley   |
|                        | Courtel Are S   | 2206  | 1026            |   | 2728               | Wilda Mitchell 95 913 – 281 – 4019 D Noel 1913 – 371 – 1580 Tracy Butcher 1913 – 342 – 5210 A K Paige 71 913 – 371 – 0874 |
|                        | NP 513-342-5169   | 3307 Joelonda Gallagher II 816 - 241 - 5067 3315 NP Birdie Jackson 74 816 - 231 - 3387 3319 Josh C Young 64 • 816 - 483 - 2082 3321 Sharon Bailey II 816 - 920 - 5283 3326 L E Webb II 816 - 231 - 1391 | 1027<br>1028    | NP<br>Duane Marusarz88 ◆ 816 –221 – 6835  | 2730<br>2740       | Tracy Butcher   |
|                        | McColum .85 913-621-0043  | 3317 Birdie Jackson .74 816 –231 – 3387<br>3319 Josh C Young .64 • 816 –483 – 2082  |                 | Mike Marusarz 98 816 – 421 – 5614 [   | 2744               |   |
|                        | 913-621-2699  | 3321 Sharon Bailey 1 816 -920 -5283   | 1029<br>1030    | Jennifer Waters 96 816 – 221 – 1217<br>1031 1032 NP   | 2746<br>2748       | Versie Wilson   |
|                        | 62 913 -321 -8730 NP  | 3326 L E Webb   | 1033            | 1031 1032 NP<br>J R Pritchard 94 • 816 -842 - 7443<br>Jerry Bresheam 916 471 5035   | 2752               | Versie Wilson II 913 - 281 - 5639<br>2750 NP<br>Scliea Christwell II 913 - 342 - 3815<br>D E Jones 79 913 - 342 - 6872    |
|                        | Copyright Information on this page  | may not be reproduced or entered into any computer system   | in any          | Jerry Breshears 91 ● 816 –471 – 6076<br>manner whatsoever except with the prior written   | 2754<br>authorized | consent of the publisher.   |

| E 20TH ST  | PAGE 30 CO   | LE'S 1997-1998 KANSAS CITY   | E 21ST AVE   |
|--|--|--|--|
| 3316 NP •  | 334 NP<br>336 Dale E Maupin  | ● S 20TH ST K 66102  | 3008 3009 3012 3014 . NP<br>3015 NP •<br>3017 NP   |
| 3324NP<br>3327 Lawrence Flemons \( \mu \) 920-5853<br>3328NP   | 339 Frank Jaksa 59 621-7111<br>341 NP<br>- ORVILLE AVE INTS  | From 2000 Central Ave S<br>1- 199 CT 422 \$ED23<br>2000- 2099 CT 428 \$DD15  | 3018 Ella Anthony  |
| 3329 NP<br>3330 Margie Adams 61 241-6385<br>•• INDIANA AVE INTS  | - SANDUSKY AVE INTS - TAUROMEE AVE INTS 610 V Unseld   | 7 4 6 NP 1   | 3019 T Dillard   |
| - BALES AVE INTS - ASKEW AVE INTS  | 812 K Norbury - 342-0519<br>616 NP<br>622 Max E Wines Jr   | 14 Larry R Smith 93 621–3848<br>17 NP  | Jarnes Longmyer □ • 231-7738<br>3025 3027 3030 3033 . NP<br>3200 Rodney Carter □ 241-4055  |
| 3600 3602 3603 NP<br>3604 William H Reynolds 88 • 241-2044<br>3605 NP  | I - BAKNEII AVE INIS   | 19 Wayne Richardson64 342-5169<br>20 NP<br>22 Georgia McCollum85 621-0043  | - WALROND AVE INTS   |
| 3605   | 701 Latia Bailey   | 20   | 3211   |
| - CLEVELAND AVE INTS - JACKSON AVE INTS - SPRUCE AVE INTS  | Sandra Charles   | 25 Robert B Hinkle 68 371 – 7981 31 Ken Wacker 93 371 – 6863 33  | 3227 NP  - COLLEGE AVE INTS  3301 NP   |
|  | Hisashi Ishii  | 31 Ken Wacker  | 3301 NP<br>3303 E Brown - 241-8333<br>3305 3307 3315 NP<br>3317 Birdie Jackson 74 • 231-3387   |
| 4304 Spanes Keys   | Siwook Kim   | 37 Cc Clark  | 3319 Josh C Young 64 483 – 2082<br>3321 NP 9326 Rev E D Brazil 94 483 – 3131<br>3330 NP  |
| 4400 Patricia Becker 78 231 – 1788<br>4401   | Burt Newman  | 45 NP  - WILSON BLVD INTS - OAKLAND AVE INTS   | 3326 Rev E D Brazil 94 483-3131<br>3330 NP<br>- INDIANA AVE INTS   |
| 4400 Patricia Becker   | Mike Schneller   | 48 NP 49 Apartments  | - JACKSON AVE INTS<br>4200 NP<br>4208 Roy Crossland  |
| 4417 NP  - CYPRESS AVE INTS  | Brandy Stroble   | A Dorothy Frazier  | 39 RESIDENCE   |
| 4510 C Green 231-6524<br>4511 4512 4513 4514 . NP<br>4515 Bobbie Johnson 92 241-9573<br>4516 4517 4519 NP  |  | 58 64 67 68 70 71 NP   | W 20TH TER M 64108  1 BI S of 1200 20th W 1200— 1399 CT 30 \$EE26  |
| - IAWN AVE INTO  | * Dnnlly Intrntl Ctr   | 74 NP 77 Lloyd M Ruttan 60 281 – 0597 80 Shelby Bailey II 281 – 1083 82 NP   | - HOLLY ST INTS  |
| 4807 V L Brandenburg   | 800   Henry H Hunter   |  | 1201 S A Harris 96 283-0844<br>1203 NP<br>1205 NP  |
| 4811   | 1315 Wayman Howell 90 321-1814<br>1316 Alice M Jones 96 321-3826   | 85 William M King 65 342-3417<br>86 James J Mullins 90 281-2930<br>89 Amanda Jackson 96 321-1792<br>Raymond Jackson , 86 321-3463<br>96 NP   | 1206 John S Harris   |
| - CHELSEA AVE INTS<br>4900 Alfred D Brubeck  | 1316 Alice M Jones 96 321 – 3826<br>Joey Jones 11 342 – 5585<br>W G Jones 96 321 – 0394  | Raymond Jackson 86 321-3463 96 NP  | 1210 1211 NP<br>1212 NP •<br>1213 1214 1216 . NP   |
| ## CHELSEA AVE INTS  #900 Alfred D Brubeck #901 4902 NP  #904 Ervin Fish 86 ● 231 – 3352  #906 Y Neele Gonzalez II 241 – 6964  #907 #911 4915 4920 NP  #922 4 927 NP  #923 J Myers − 231 – 1095  #933 4937 NP  #943 Jack Slane 81 241 – 8440  ### BRIGHTON AVF INTS  | - WASHINGTON BLVD - WASHINGTON AVE INTS - INTS   | 100 ★ Ks. State Natl Grd 96 342-7498   | ■ HOLLY ST INTS  1200  1201  S A Harris  . 96  283 – 0844  1203  NP  1206  1206  John S Harris  . 71  221 – 8472  1207  Cesar Ceniceros  1209  Kenneth Peddycoart  1210  1211  NP  1212  1217  Mary J Hernandez  1218  MP  1218  MP  1219  MP  1218  MP  1219  MP  1219  MP  1211  MP  1211  MP  1212  NP  1213  1214  1216  NP  1217  Mary J Hernandez  14  421 – 8065  1218  1218  ME  1220  NP  1221  Samuel ibarra  1226  Erica Muzquiz  1225  Erica Emma L Sparks  86  471 – 1289  ■ MERCIER ST INTS  |
| 4925 4927 NP<br>4929 J Myers 231-1095  | - OAKLAND AVE INTS<br>- FREEMAN AVE INTS   | * Ks State Natl Grd  | 1220 NP<br>1221 Samuel Ibarra  |
| 4933 4937 NP<br>4943 Jack Slane 81 241-8440<br>— BRIGHTON AVE INTS   |  | ★ Ntnl Guard St Ks 92 © 621 – 2134<br><b>— BUNKER AVE INTS</b>   | 1225 Erica Muzquiz   |
| POPLAR AVE INTS QUINCY ST INTS 5103 C Serrone  | 2400 2404 NP<br>2405 R J Richardson 84 371-6099<br>2406 Brenda Whiters 93 321-4566   | 2000 Hurley Cook   | No.   No.   No.  |
| DENVER AVE INTS     VAN BRUNT BLVD INTS  | 2407 S Conway 621-6252   | 2001 Todd Rickels  | 1311 Alma R Garcia   |
| <ul> <li>HARDESTY AVE INTS</li> <li>DRURY AVE INTS</li> <li>LAWNDALE AVE INTS</li> </ul>   | 2413 Betty Briggs 96 621 – 2197<br>2414 Nikia D Smith 88 371 – 7416<br>Taj M Smith 88 371 – 1151<br>2416 Bennie Lawrence 88 281 – 3749 | 2012 Raymond G Loya  |  |
| 5502 Van Baxley 80 ● 483-1068  | 2416 Bennie Lawrence 88 281-3749  — ROWLAND AVE INTS 2501 Hazel Black 65 281-0743  | - SHEARER RD INTS  2001 Todd Rickels 96 362 - 2964 2008 G Mills 95 262 - 7532 2009 N J Hoffman 84 262 - 2717 2012 Raymond G Loya 69 236 - 5315 2015 Robert A Webber 68 831 - 1127 2019 Donald I Rowland 65 262 - 8078 2020 J W Stone II 262 - 7157 Jack W Stone 81 262 - 9204 2039 Seff Lumley 89 831 - 0944 2034 E C McGill Jr 78 262 - 1892 2038 Gregory Quaas 78 432 - 4194 2042 J E Mendenhall 96 432 - 2406 60 RESIDENCE 6 BUSINESS | ● E 21ST AVE M 64116<br>From 2100 Burlington E<br>North Kansas City  |
| - TOPPING AVE INTS   | 2503 Morris Leapheart 68 371 – 0137<br>2505 Wm A Brewer Jr 71 342 – 7617<br>2507 2509 2512 2514 . NP                                   | 2029 NP<br>2033 Jeff Lumley 89 831-0944<br>2034 F.C. McGill Jr 78 262-1892   | 1 1499 CT 201  |
| 5801 Fawn Cutchlow 483-3895<br>5802 NP<br>5803 Linda Bowls 93 483-8428<br>5804 5805 5806 NP  | 2516 M Kirk  | 2038 Gregory Quaas   | 201 ★ McConnell J L DDS  |
| 580/ Eriana P Flanagan   | 2520 2522 2602 2604 . NP<br>2608 Angeline Johnson 93 342-8722<br>2609 2610 NP  | W 20TH ST M 64108  | * Jrma Archtets Inc 94 471-6800  |
| 5811 S Manny   | 2612 Alla Lewis  | From 2000 Main W 1 - 398 CT 31 \$EE27 400- 949 CT 29 \$ED26 950- 1299 CT 30 \$EE26   | 308★ Milnnm Technology . ☐ 471-6385<br>315 G L Norton ☐ 471-3172<br>■ ERIE ST INTS   |
| 5814 5815 5816 5817 . NP<br>5818 5819 5820 5821 . NP<br>5822 Gary Edwards 88 231-4950  | 2619 Mattie A Thompson   | 15★Gantt-Thms&Assoc 92 842-7272  | 405 Eual O Ray 91 842-9383<br><b>FAYETTE ST INTS</b>   |
| 5822         Gary Edwards         .88         231-4950           Mae E Edwards         .95         241-8186           5823         .NP         .231-4816           5824         P L Carpinter             5825         Angela Robins             5826         Angela Robins             5827         F Clemmons              5828         5829               5830         A T Sasser           241-4138            5831         Gioria Tatum <td>2624 Esther Anderson</td> <td>= BALTIMORE AVE INTS<br/>117★J &amp; E Products inc 842-1914<br/>★ Office Care</td> <td>GENTRY ST INTS     HOWELL ST INTS     IRON ST INTS</td> | 2624 Esther Anderson   | = BALTIMORE AVE INTS<br>117★J & E Products inc 842-1914<br>★ Office Care   | GENTRY ST INTS     HOWELL ST INTS     IRON ST INTS   |
| Dawn Kopecky 11 231-4816<br>5825 Angela Robins96 483-6748<br>5826  | 2629 2630 2632 2635 . NP<br>2636 NP<br>2639 Jesse McKinney Jr 71 621-5048  | * Office Care  | 805 806 NP<br>807 David S Bringus  |
| 5827 F Clemmons 96 483-1339<br>5828 5829 NP  | 2640 2642 NP<br>2643 Maggie McDaniel 68 621-1615<br>2645 C V Johnson 96 342-5722   | ■ WYANDUTE ST INTS  222 * Aust Jim Advig   | Ralph H Martin   |
| 5830 A T Sasser  | 2645 C V Johnson 96 342-5722<br>2646 2648 2649 NP<br>— LONGWOOD AVE INTS   | ★ Charter Risch Corp 92 221-1014<br>★ Kit Lueg Design 90 221-7700<br>★ Michael Buckley 90 842-0959<br>■ SOUTHWEST BLVD INTS  | Chaila M Jahreson 77 942 6911  |
| 5836 Hilton Simien Jr <b>-</b> 920-6065<br>5838 NP<br>5840 Bernice Gipson 96 231-8634  | 2700   | - CENTRAL ST INTS  | 812 K E Hollis . 70 842 - 3069<br>Larry T Johnston - 471 - 1003<br>813 S E Epperson . 94 471 - 6965<br>E M Louthain . 95 42101425<br>814 Herald A Martin . 64 842 - 4176   |
| 5840 Bernice Gipson  | 2706 Sheryl Willis   | 300 NP 316 * Aries Installation 74 471 – 5885  — BROADWAY ST INTS  |  |
| 5848 Lynn Coleman  | 2711 2712 2713 2720 NP<br>2724 Calvin Green  | - WASHINGTON ST INTS 500 Maria Perez   | 2N     M     A     Poore     II     842 – 7939       Charles     Sloan     -     421 – 1645       818     C     D     Hewitt     96     221 – 2394       820     L     Keltner     II     221 – 3595   |
| ● N 20TH ST K 66102  | 2710 FR Lee  | 500 Maria Perez  | - MACUN SI INIS<br>821 Sharon Ross 96 221-6959   |
| Int At 2000 Central Ave N<br>200 224 CT 422 \$ED23<br>225 1699 CT 416 \$EC23   | 2728 Douglas Phillips  | 510 Alegandro Beltran  | B W Richardson II 842-9688   |
| 200- 224 CT 422 \$ED23<br>225- 1699 CT 416 \$EC23<br>1700- 1799 CT 413 \$EC23<br>2400- 2999 CT 404 \$EB23<br>3000- 3099 CT 403 \$EA23  | 2729 Suggias Filmings 33 251 - 3525 251 - 3525 2730 G E Parker 96 281 - 3531 2731 Herbert Gunnels - 342 - 1854 2801                    | 514 Martin Gomez 95 471-8528<br>516 NP<br>518 Luis M Guzman 95 471-5974  | L A Hammond 94 421-3415<br>826 Edward Kowinski 96 842-4575   |
| 200 L M Krulic . 69 342-4978<br>206 Joseph Billaci . 68 281-0283<br>208 L Gosserand . 96 371-2321  | 2803   | 615 Ana G Jaco   | David A Pine   |
| - CENTRAL AVE INTS 210 Gary Busby  |  | 711  | Serve   Serv |
| 219 Felix Urbina   | 2816 Rebecca Morton 84 321-4046<br>2817 NP   | = SUMMIT ST INTS<br>820 ★ Ks City Lbry&MO  | 1 B Presley  |
| 239 L.M. Covey   | 2818 S Nichols 321-6342<br>2820 M Dawson   | - MADISON AVE INTS   | 829 Anartments   |
| CENTRAL AVE INTS   210 Gary Busby  | 3007 3009 3011 3013 . NP<br>3014 3017 3019 3023 . NP<br>3026 3034 3035 NP  | - W PENNWAY ST INTS - HOLLY ST INTS 1201 1203 1205 NP  | 2 Bernard Sewell   |
| 300 Infomas L Lynch  | 3038 Denise Williams 96 321-2271<br>3040 F Williams 92 371-7265<br>3041 3042 3043 3044 NP  | 1207   Carlos Mendez   94   421 - 8271   1211   F Moreno   96   221 - 7251   1213   Gerardo G Mendez   H   842 - 5743   1214   NP  | Steve Burns  |
| 316 Vicki Tilden   | 3041 3042 3043 3044 NP<br>3047 Raweena Marks 96 281-3923<br>3053 3056 3057 NP  | 1214 NP 1215 Michelle Munoz  | 832 Apartments C Eugene P Asay Sr  |
|  | 1 0000 0000 0000 0004 . 141  |  | ### Apartments  ### C  |
| 327 Aniceto Lopez  | - KIMBALL AVE INTS   | E 20TH TER M 64127  1 BI S of 3000 20th E 3000- 3399 CT 33 \$EE28  | 4 Reed Braden  |
| © COPYRIGHT INFORMATION ON THIS PAGE   | 182 RESIDENCE 3 BUSINESS MAY NOT BE KEY PUNCHED ENTERED INTO A COMPUT  | TER OR PHOTOGRAPHED IN ANY MANNER WHATSOEVER   | EXCEPT AS AUTHORIZED BY THE PUBLISHER.   |
| от — осная таст — \$A\$B,Etc — Census Tract We   | ealth Rating 🛪 — Business Listing · ⊙ — Duplicate  | rnone Number At This Business Address • No P   | rone Solicitation 💠 — No Phone/Mail Solicitation   |

221

#### HOMEOWNER

E 20TH ST-Contd
5802 Williams Kelvin 3
5803 Dorsey Leandee & Carla 2
5804 Davis Callie 2
5805 Young La Tanya 2
5806 Wells Vivian 2
5807 ★Bass Ann 483-8476
5808-5809 Not Verified (2 Hses)
5810 Conway Kathy 2
5811 Murray Reginia 2
5812 Scott Michelle 2
5813 Lewis Vera 4 483-5107
5814 Walls Peggy 12 231-5819
5815 Frazier Johnny 2
5816 Not Verified
5817 Owens Kelvin & Thelma 2
5818 Hill Georgett 2
5819 Lee Wm M & Racine 9 + 231-0186
5820 Haley Roselyn 2
5821 Dedner Betty 3
5822 Edward Gary M & Mae E 3
231-4950
5823 Love Mamie 2 5821 Dedner Betty □
5822 Edward Gary M & Mae E □
231-4950
5823 Love Mamie ②
5824 Canada Jimmy ③
5825 Not Verified
5826 Monica Rayford ②
5827-5330 Not Verified (4 Hses)
5831 Shears Deborah ②
5833 Not Verified
5833 Not Verified
5835 Norton Earline ②
5836 Norton Earline ②
5836 Norton Earline ②
5840 Davis Esperanza ②
5840 Davis Esperanza ②
5842 Cheffen Vernell ②
5846 ★Crim Shanar L 241-9743
5848 Ransburg Martha ②
5850 Vacant 5848 Ransburg Martha (2)
5850 Vacant
5852 Hilltop Town Home (Ofc) 483-1080
• (NOT OPEN)
• NEWTON AV ENDS
• (NOT OPEN)
• EWING AV INTERSECTS
• CAMBRIDGE AV ENDS

20TH ST W -FROM 2001 MAIN WEST

• ZIP CODE 64108 • MAIN ST INTERSECTS

• (NOT OPEN)
• BLUE RIVER CROSSES 108 HOUSEHOLDS 9 BUSINESSES

• BALTIMORE INTERSECTS

WYANDOTTE ST INTERSECTS
 SOUTHWEST BLVD INTERSECTS
222 CHARTER MARKETING GROUP
 INC 421-1000
 CENTRAL ST INTERSECTS
300 Independent Electric Machines
 (Parking Lot) 471-2610
310 Independent Electric Machines
 (Whse) 471-2610
316 ARIES INSTALLATION cabt instirs
 471-2885

• BROADWAY ST INTERSECTS

414 K C Association for the Blind 421-0141 • WASHINGTON ST INTERSECTS

PENNSYLVANIA AV INTERSECTS 615 Floors 1st Fl★Castro Alicia G 471-5932

Upper Laco And Goria
Upper Laco An Gloria
Upper Laco An Gloria
Upper Laco An Gloria
Upper Laco Structure S 715 Vacant

717 Munoz Joe & Alicia 3 @ 421-4239 719 RUTH'S CONFECTIONERY

convenience store
SUMMIT ST INTERSECTS

MADISON AV INTERSECTS
 WEST PENNWAY ST INTERSECTS
 BELLEVIEW AV INTERSECTS
 (NOT OPEN TO TRAFFIC BET
 BELLEVIEW AV AND JARBOE)
 JARBOE AV INTERSECTS
900 EDCOR SAFETY EQUIPMENT CO

• HOLLY INTERSECTS
1201 Lopez E 2
1203-1207 Vacant (2 Hses)
1211 Moreno J A 9 + ©
1213 Navarro Juan 2 ©
1214 Rivera Louis R 9 + ©
1215 Rangel Consuelo 9 + © 221-8736
1217 Deleon R 2

1221 Mora Raiphel S 9+ ©
1223 Not Verified
• MERCIER ST INTERSECTS
13 HOUSEHOLDS
4 BUSINESSES

269 20TH TER E -FROM 201 AGNES AV EAST

3025 Vacant
3027 Franklin Mary Lou 4
3030 Celestine B Mary 6 231-6014
Maxwell Machelle D
231-6014
• WALROND AV INTERSECTS

• WALROND AV INTERSECTS
3200 Vacant
3202 Bowman Thelma 3
3203 Vacant
3208 Not Verified
3211-3215 Vacant (3 Hses)
3217 Steward Harper & Etta 4
483-6178
William Emmit 483-6178
3227 Vacant
E 20TH TER
3201 Not Verified

3301 Not Verified 3303 Shepherd R E 2 3305 Not Verified 3307 Blair Donna J 2 3315 Vacant

• JACKSON AV INTERSECTS
4200 Not Verified
4201 Vacant
4205 Morris Issac E 4 @

1208 Vacant 22 HOUSEHOLDS

20TH TER W -FROM 2010 HOLLY WEST

• ZIP CODE 64108

1200 Pecina Marshall 9+
1201 Harris Dennis C 6 474-1521
1203 Vacant
1205 Dyke Wm 9+ 421-0005
1206 Harris John 9+ 221-8472
1207 Dobbins Mary 3
1208 Gill Alfred 9+ 9

1207 Bobolin Maired (□) → © 421-5624
1208 Gill Alfred (□) → © 421-5624
1210 Vacant
1211 Florez Julian (□) © 0
1212 Ruiz Arth & Mary Lou (□) + © 472-4031
1213 Sparks A L (□) © 0
1214 ★Hernandez Manuel 472-0649
1216 Peddycoart Russell (□) + © 1217 ★Sparks Raymond E 842-8247
1218 Not Verified
1219 Chavez John (□) + © 221-3237
Chavez Candido Sr & Vita 221-3237
1220 ★Vasquez Quanita

221-3237 1220★Vasquez Quanita 1221 Porras Faustino 🖲 ⊚ 1225★Musquez Bill & Della ⊚ 471-2529

21ST ST E -FROM 2100 WALNUT EAST

• ZIP CODE 64108
• GRAND AV OVERPASS
• MC GEE STREET TRFWY
• INTERSECTS
• (NOT OPEN BET MC GEE STREET
• TRFWY AV AND ½ BLK WEST OF
• CHARLOTTE)

• CHARLOTTE INTERSECTS 800 Board of Education (Facilities & Transport Dept) 871-7000

Board of Education (Eng Dept)
871-7841
Board of Education (mtce mgmt)
Board of Education (Security Dept)
871-7809
827 Delden Garage Doors (Addl Sp)
• CAMPBELL ST INTERSECTS
900 Delden Garage Doors (Parking Lot)
915 Vacant
• HARRISON ST INTERSECTS
• TROOST AV INTERSECTS

• FOREST AV INTERSECTS
• TRACY AV INTERSECTS
• NOT OPEN BET TRACY AV AND

NOT OPEN BET TRACT AV
 FLORA AV)
 FLORA AV INTERSECTS
1516 Vacant
 VINE ST INTERSECTS
 HIGHLAND AV INTERSECTS

WOODLAND AV INTERSECTS
 (NOT OPEN BET WOODLAND AV
 AND BROOKLYN AV)
 ZIP 20DE 64127
 BROOKLYN AV INTERSECTS

21 Wroten Teresa 3

• PROSPECT AV INTERSECTS
• MONTGALL AV INTERSECTS
• BENTON BLVD INTERSECTS
2820 Lucas Randolph 9 + ⊚
2822 Vacant
2824 \*Manning Gloria J 483-5235
2825 Not Verified
• KANSAS AV INTERSECTS
2900 White Paula A 9 + ⊚ 231-1477
2902 Shorts Anita 9 + ⊚
2904 Not Verified
2906 Barbour Bridget 2
2908-2912 Not Verified (3 Hses)
• AGNES AV INTERSECTS
3002 Heard Izola 9 + ⊚ 231-0556
3008 Hunter Beulah 9 + ⊚ 483-5489
3012 Pearson James R & Anna L 9 + ⊚
241-6423
Pearson Richard L 241-6423
Pearson Richard L 241-6423
3018 ★Watts James L ⊚ 241-1908
3020 Vacant
3026 HOLY DELIVERANCE CHURCH OF
GOD IN CHRIST 483-4181
3032 Garth Irene 9 + ⊚ 231-5587
Garth Anthony P 231-5587
• WALROND AV INTERSECTS
3200 Not Verified
3202 Vacant
3210 \*\*More Roseberry W B 241-4954
3214 Vacant
3216 Bell Eliz A 9 + ⊚ 241-8170
3217 Not Verified

3214 Vacant 3216 Bell Eliz A **9**+ **⊚** 241-8170 217 Not Verified COLLEGE AV INTERSECTS

3308 Harris Henry C & Sharon M 2 @ 241-8501

241-8501
3311 Vacant
3312 Dunmore Alonzo & Alva 9+ @
231-5658
3313 Crabtree Osceola 9+ @ 241-8260
3315 Smith J D & Ollie B 9+ @ 241-4034 3316★Webb Pearl M @ 241-5376

3316 Webb Pearl M © 241-5376
3317 Vacant
3318 Hicks Fred B & Viola B 🗐 + ©
483-3424
• INDIANA AV INTERSECTS
3410 Washington Mae Birdie 🗐 + ©
231-1548

231-15<sup>48</sup>
3412 King Alma R 9+ 241-7407
3415-3416 Not Verified (2 Hses)
3417 Smith Helen M 9+ © 231-2615
3419 Vacant
421★Price Gerald R 483-5124
• BALES AV INTERSECTS

• ASKEW AV INTERSECTS
• MONROE AV INTERSECTS
3711 Not Verified
3715 Duncan Jennie L ⑨+ ⊚ 483-6759
3717 Crawford Bobby ⑨+ ⊚
• CLEVELAND AV INTERSECTS

OAKLEY AV INTERSECTS

- ZIP CODE 64126

5801 HILLTOP TOWN HOMES 483-1080
Not Verified
5803 Smith Clifton A 9+ 231-0174
5805 Smith Debra 2
5807 Coker Verdell 2
5809 Robinson Mary 3
5811★Hamm Barbara Y 241-8352
Hamm Elliott W 241-8352
Hamm Elliott W 241-8352
Hamm Elliott W 241-8352
5813-5815 Not Verified (2 Hses)
5817 Ransburg Barbara [2]
5819 Robinson Deborah 2
5821 Baker Celestine 2
5825★Alford Faye 231-8761
Williams Brian M 231-8761
5829 Black Janice 2
5831 Not Verified
5833 Coker Michelle 2
5833 Scroggins Vivian 2
5837 ★Mc Arn Erica 231-2742
5839 Avery Shielda 3
5841 Grey Barbara 2
5843 Kent Ola 9+
5845 Vample Jerry 8 483-4733
5847 Whatley Juanita 4
5845 Vample Jerry 8 483-4733
5847 Whatley Juanita 4
5855 Robe Rowena 2
5855 Rowe Rowena 2
5857 Hall Octavia 2
5858 Price Peggy 9+ 241-3758
5861 Cowan Mitchell 2
5863 Brown Claud 9+ 241-0318
5865 Struthers Lillian 3 483-7255
5865½ Williams Dianna 2
5867 Rimson De Amos 2 483-2009
5867½ Northcutt Sandra 3
5869½ Andrews Natalie 2
5871 Jacob Jas [3]
5871 Jacob Jas [3]
5871 Jacob Jas [3]
5871 Jacob Jas [3]
5875 Vacant
5875 Vacant
5875 Plingberg Clara [3]
5879 Lora Carol [2]
5881 Vacant
5887 Ellingberg Clara [3]
5879 Lora Carol 2
5885 Williams Kevin L & Annouse K
483-2308
Wright Jeanette 483-2308
5885 Butler David 231-1931
5887 Radley Olivia 2 241-3434 • ZIP CODE 64126 5801 HILLTOP TOWN HOMES 483-1080 Not Verified

483-2308 Wright Jeanette 483-2308 5885★Butler David 231-1931 5887 Radley Olivia 2 241-3434 87 HOUSEHOLDS 2 BUSINESSES

21ST ST W -FROM 2100 BALTIMORE WEST

• ZIP CODE 64108
• BALTIMORE ST INTERSECTS
• WYANDOTTE ST INTERSECTS
214 Central Insulation & Supply (Whse)
• CENTRAL ST INTERSECTS
• NORTHWESTERN AV INTERSECTS
• BROADWAY ST INTERSECTS
• SOUTHWEST BLVD INTERSECTS
520 Vacant

520 Vacant
• SUMMIT ST INTERSECTS

• MADISON AV INTERSECTS • BELLEVIEW AV INTERSECTS • JARBOE ST INTERSECTS

101

• HOLLY INTERSECTS

1200 Rodriguez Raul ③ 471-3077

1202 Ramos Horacio R & Laura ④ 474-8583

Ramos Eduardo 474-8583

Ramos Horacio Jr 474-8583

1208 Segura Manuel ⑨ + ⑤

1210 ★Carmona D

1214 Vacant

1217 Moser Dorma L ⑨ + ⑥ 471-3922

1218 Flores Tina ②

★Flores Tina ② 471-2360

1220 Martinez Maria ⑨ + 1211 ★Romero Mary J 471-5104

1223 Vacant

1220 Martinez Maria 1221 ★Romero Mary J 471-5104

1223 Vacant

1224 Arroyo Salvador R & Lucy H 124

1225 Not Verified

1226 Gallegos Fredico 125

1225 Not Verified

1226 Gallegos Fredico 125

125 MERCIER ST INTERSECTS

1300 Bayless Orpha A 125

127 Marez Jos M & Theresa M 126

128 Alvarez Jos M & Theresa M 127

1304 Rodriguez Joseph 127

1304 Rodriguez Joseph 127

1316 Broyles Ervin B & Rubie E 127

1316 Broyles Ervin B & Rubie E 137

1316 TERRACE ST INTERSECTS

1316 HOUSEHOLDS

**COMMERICAL REAL ESTATE** 

913 / 894-2400

25

```
20TH ST-Contd
  483-3416 Quehl Glendon ● 483-3416 Gloom Jeff E ● 483-7768
  300 Jones Jeff E ● 483-7768
3054Brown R A
KENSINGTON AV INTERSECTS
400 Becker Patricia ● 231-1788
405 Lindsey Juanita Mrs ● 241-3291
407 Johnson Walter M ● 241-4641
406 Holmes John ● 483-7413
  4409 Vacant
4411 Vacant
411 Vacant
CYPRESS ST INTERSECTS
610 Overman Etta A Mrs ● 231-5450
611 Van Dyke Larry ● 241-4420
612 Murphy Laura R 241-9110
613 Vacant
614 Atwood Ira R ● 241-9836
615 Johnson Keith ●
617 Vacant
            Eskridge Marva 741-4350
```

ELMWOOD AV INTERSECTS
LAWN AV INTERSECTS
4712 Ortiz Manuel A
LISTER AV INTERSECTS 4906 Guilmette Richd A 4907 Arbuckle Florence © 241-2184 4911 ★Kaserman Emil O 4915 Vacant POPLAR AV INTERSECTS

POPLAR AV INTERSECTS

#920 Porter Thos L 
#920 Porter Thos L 
#921 Stallone Brent A

#927 Vacant

#929 Card Margt M 
#929 231-5039

#933 Hudson Harold L 
#924-0751

#937 Quiner Emmitt 241-4389

#943 Slane John M 
#9 241-8440

BRIGHTON AV INTERSECTS

QUINCY AV INTERSECTS

1003 Vacant

5103 Vacant
DENVER AV INTERSECTS
5220 Public Library (East Branch)
231-2338
S VAN BRUNT BLVD INTERSECTS
HARDESTY AV INTERSECTS
DRURY AV INTERSECTS
(NOT OPEN)
5502 Baxley Lindy L © 231-3407
(NOT OPEN BET & BLK EAST
OF DRURY AV AND BLUE RIVER)
OAKLEY AV INTERSECTS
(NOT OPEN)

TOPPING AV INTERSECTS ZIP CODE 64126 21P CODE 64120 5800 Hilltop Town Homes apts 483-1080 5801 No Return 5802★Williams Kelvin 5803★Smith Robin 5804 Walker Esther 5805★Rosell Meledy 5806 Vacant 5807★Coates R 5808★Robinson Jas 5809 ★Lovelady Judy 5810 ★Henderson Lucien 5811 Vacant 5811 Vacant 5812 Mackey Patsy 231-3912 5813 Lewis Vera 483-5107 5814#Harron Pamela 5815#Love Erania 5816 Bass Ann 483-8476 5817 Vacant 5818 No Return 5819 Lee Wm M 231-0186 5820 Vacant 5821 ★ Dedner Betty 5822★Edward Gary 5823 No Return 5824★Canada Jimmy 5824★Canada Jimmy 5825★King Sonda 5826★Taylor Jacqueln 5827 Love Betty 231-1968 5822★Shannon Jerry 5829 No Return 5830 No Return 5831 No Return 5832★Burt Alma 241-0566 5833 No Return 5834★Riley Willie 5835 Vacant 5836 No Return 5838 Vacant 5838 Wacant 5838 Wac Donald Dolores 2

5838 Vacant 5840 Mc Donald Dolores 231-5386 5842 Hamp Florence 241-8710 5844 No Return 5846★Kelley Jas 5848★Easley Vera

5850 Vacant 5852 Hilltop Town Home (Ofc) (NOT OPEN) NEWTON AV ENDS (NOT OPEN) EWING AV INTERSECTS CAMBRIDGE AV ENDS

5850 Vacant

(NOT OPEN) BLUE RIVER CROSSES

#### 35 20TH ST W -FROM 2001 MAIN WEST

ZIP CODE 64108

BALTIMORE INTERSECTS

WYANDOTTE INTERSECTS SOUTHWEST BLVD INTERSECTS 222 Charter Marketing Group Inc 421-1000
CENTRAL INTERSECTS
300 Independent Electric Machines
(Parking Lot) 471-2610
310 Independent Electric Machines
(Whse) 471-2610
316 Aries Installation cabinet instlrs
471-5885
BROADWAY INTERSECTS 421-1000

414 Assn For The Blind (stge & whse) 414 Assn For The Blind (stge of 421-0141)
WASHINGTON INTERSECTS
500 Castro Alicia
502 Vacant
504 Vacant 504 Vacant 506 Rodriquez Beto 421-3052 508 No Return 510 Rodriguez Hope 471-2971 512 Mhistler Tony 514 Rodriguez Sabas 516 No Return

PENNSYLVANIA AV INTERSECTS 615\*Francisco Albor 842-6086 Upper\*Lindquist K JEFFERSON INTERSECTS JEFFERSON INTERSECTS
711 Vargas Maria Mrs @ 421-1419
713 Goodson John H @ 421-1427
715 Esquivel Blas @ 421-1492
717#Munoz Joe 421-4239
719 Ruth's Confectionery
SUMMIT INTERSECTS

MADISON AV INTERSECTS MADISON AV INTERSECTS
WEST PENNWAY ST INTERSECTS
BELLEVIEW AV INTERSECTS
(NOT OPEN TO TRAFFIC BET
BELLEVIEW AV AND JARBOE)
JARBOE AV INTERSECTS 900 Edcor Safety Equipment Co 221-7678

HOLLY INTERSECTS
1201 Vacant
1207 Eobeins Mary A 471-4117
1211 Moreno J A ●
1213 Zarate Ramon ● 842-2881
1214 Rivera Louis R ●
1215 Rangel Consuelo O ● 221-8736
1217 Vacant 1217 Vacant 1221 Mora Ralphel S ⊚ 1223 No Return MERCIER INTERSECTS

HOLLY INTERSECTS

221

#### 20TH TER E -FROM 201 AGNES AV

ZIP CODE 64127 3002★Williams Alonzo 3008 Vacant 3012 Vacant 3014 Thomas Wallace C @ 241-0860 3015 Vacant 3015 Vacant
3017 Wilson Hattie B ● 231-1279
3018 Buford Francis ● 231-5573
3019 Mc Coy Lawrence ● 241-8219
3024 Carroll Evalena Mrs ● 241-9666 3025 Vacant 127 Franklin Mary Lou 130 Celestine Mary © 231-6014 WALROND AV INTERSECTS WALKUND AV INTERSECTS
3200★Hicks Roosevelt
3202★Bowman Thelma
3208 Gilmore Helen E 241-4740
3211 Vacant
3214 Vacant 3215 Vacant 3217 Steward Harper **©** 483-6178 3227 Vacant

3301★Moze Lou Anna 3303★Owen Rainll 231-6085 3305 Alexander Jean 241-1694 3307 Stanford Regina 3315 Vacant
3317 Jackson Birdie C 231-3387
3319 Young Alice ● 483-2082
3321★Montgomery Beatrice 241-2921
3326 Hudson Tyree R ● 483-7652
INDIANA AV INTERSECTS

JACKSON AV INTERSECTS

4200 Vacant 4201 Vacant 4205 Morris Issace **⑤** 4208 Williams Geo E **⑥** 483-5758

#### 101 20TH TER W -FROM 2010 HOLLY WEST

ZIP CODE 64108 21P CODE 64108
1200 Pecina Marshall G ● 842-0765
1201 Harris Dennis C ● 474-1521
1203 Moreno Lucy G Mrs ●
1205 Dyke Wm ● 421-0005
1206 Harris John ● 221-8472 1207 

Dobbins Mary 1208 Gill Alfred @ 1208 Gill Alfred ●
1209 Penticourt Ken ●
1210 Vacant
1211 Florez Tricia ●
1212 Ruiz Arth ●
1213 Stubbs Nita ● 471-6804
1214 Florez Julian 1 ●
1216 Peddycoart Russell ● 47 1216 Peddycoart Russell • 474-8366 1216 Peddycoart Russell ● 474-8366
1217 Strainberg Robt ●
1218 Sparks L Gene ●
1219 Chavez John ● 221-3237
1220 Musquez Bill 472-6074
1221 Porras Faustino ●
1225 Chavez Louis ● 421-6010
1226 Sparks Raymond W ● 471-1289
MERCIER INTERSECTS
1302★Louis Floyd ● 221-2878 MERCIEN INTERSECTS
302mLong Floyd © 221-2878
1303 Gill Alfred Jr © 471-3641
1305 Wyrick Cecil P ◎ 474-5773
1306 Garcia Joseph ⑤
1307 Vacant
1311 Vacant 1313 Vacant 1317 Garner Henry •

#### 228-A 21ST AV E (NORTH KANSAS CITY)-FROM 2100 BURLINGTON EAST

ZIP CODE 64116
BUCHANAN INTERSECTS
CLAY INTERSECTS
201 Mc Connell James L dentist 842-2235
SWIFT INTERSECTS
304 Pak's Alteration Service 221-3219
306 Mc Call Architects & Assoc 474-9300
K M P M Inc constr managemnt
firm 474-6900
315 Apartments
1 No Return
2 No Return
3 No Return 3 No Return ERIE INTERSECTS

FAYETTE AV INTERSECTS
GENTRY INTERSECTS
HOWELL INTERSECTS
Mc Elroy Dagg School Annex
or City Playgrounds
IRON INTERSECTS IRON INTERSECTS

805 Apartments
R★Heiman Gail 471-3014

1f Strickland Larry A 471-0594
2★Murray Linnie A 842-2872
2r★Musacchio Mark
2b Light Robert 474-4748

806 First Bapt Church Of North Ks City
(Parking Lot)

807 Apartments 807

Apartments
le Cossey Paralee 221-3628
lw Eddins Harold
2emO'Connor Robt
2wmHawkins Jennifer Zwwniawkins Jennifer
3f#Hirtle Marlene
Bsmt#Giles Judy
808 First Bapt Church Of N Kansas City
(Prkg Lot) Apartments

1 m K Kinley James

W Davidson Richd 474-0653

Em Whiteaker Tom

2f Slater Earl Jr ZI Slater Earl Jr
1b★Brown Karen 221-2014
810 First Bapt Church Of N Kansas City
(Parking Lot)
812 Hollis Charles V ● 842-3069
913 Apartments 813 Apartments

13 Apartments

1 Greene Patricia L 842-3652

2 Mc Call Larry M ● 421-1230

3 Epperson Sandra E 474-6392

4 Claussen S L 471-3262

814 Martin Harold A ● 842-4176

816 Pratt John M 474-5904

817 Apartments

1 Moss Jeanne A 474-0726

2★Mc Fail James 421-4177

3 Mc Call William ● 221-1630

4 Chapman Joel B 474-8234

818★Schneielsiepen Janet

820 Keltner E Wayne ● 221-8214

821 Honeycutt M E 842-1851

Rear★Street Earl 842-1698

Street Eunice 842-1698

823 Apartments Apartments
1\*Rhodes Leroy G Moore Josephine 871-4729 Williamson

Bsmt★Mc Call L 472-7981 STREET CONTINUED

Apartments
1★Mc Bride Gaye 1 mmc Bride Gaye 2 mCadman Kenneth 3 mLambert Curtis 4 mBright Wm J ● 474-2120 Apartments 1 Reese Leo L ● 842-9825 2 Chandlee Mini 221-0657

3 Vogt Velma Bsmt Vacant 827 Apartments
1 Presley P
2mGoff Deborah
3mAllen Todd 421-3241
4mFitch Troy J
828 Apartments

Apartments
1 Robinson Deborah S 221-4129
2 m Jim Ronald 221-3381 3 Vacant 3 Vacant 4★Wright Linda S Apartments 1st Fl Mc Daniel 2d Fl Vacant 829

1 Rainwater Harold 2\*Libeer Larry 221-3409 3\*Chadwick Maxx Apartments

1\( \)Kelley F 2\( \)Coyle Michl E 421-5160 3\( \)Hollingsworth Gloria L 4\( \)Roscher Bill 5 Robinson Cory M Apartments
1\*Richardson Wayne 9
2\*Quick Hugh 474-1558
3 Vacant 4 No Return

Bsmt No Return
833 Apartments
1★Mc Cleery Robyn 842-6132
2★Hanson Jonnie 2nHanson Jonnie 3nJolliff Roger 4nBraden Reed 5nSmith Jerome 472-0556 6 Roach Myron 421-2925 7 Mc Laughlin Maudie B 8nSommerville Sandy 9nBaker Gail 835 Hunter Margt 283-0918 KNOX INTERSECTS

KNOX INTERSECTS
1000 Bays Susan L ● 472-4349
1001 No Return
1002★Lammers Margt S ●
1003★Beaman Dorothy ●

1003 No Return 1004 No Return 1005 Apartments Bb Weeks Kevin G 221-7951 If Shols Paul Bf Vacant

229-A

If Shols Paul
Bf Vacant
1b★Pezhouhi Hamid
1006 Parsons Mildred H Mrs 221-3525
1007 Hosier Homer G 221-8675
1008 Foerschler Jeff 471-6962
1009 Mead Letha A 1010 McCampbell V P 221-7761
1011★Richardson Paul 842-5757
1012 Nash Thelma O 474-8638
1014 Moore John 421-1257
1015 Merrill Patk 421-0131
1016 No Return
1017 No Return
1018★Hudson Frank D 221-3292
1019★Yates Thos A 421-0272
1020★Veach John
1021 Thatcher Geo E 1022 Quinn Ervin B 842-5128
1023 Timmons Donald A 421-6258
1024★Eddy Barrie L
1025 Lovins Steve E 221-4954
1026 Mc Intosh Dorothea 221-0389
1027★Hiatt Bruce

1027★Hiatt Bruce 1028★Marusarz Duane ② 221-6835 1029 No Return 1030★Chapman J M ③ 472-1749

1031 Vacant

1032 Ferguson Nancy 1033 Pritchard Charles T constn wkr © 1034 Clayton Myrtle M Mrs © 842-6843 1035 Green Hobert W © 842-5006

1037 Apartments
A Swindell Steve
A No Return
MACON INTERSECTS MACON INTERSECTS
1200 Apartments
1 Vacant
2★Elliott Hiram J
3 No Return
1201★Wimsatt Sharon 471-1047

1201★Wimsatt Sharon 471-1047
1202★Harper Bill
1203 Apartments
1 No Return
2★Piller Sr
3★Hogue L 221-7128
4 Molder James
5 No Return
1204★Braun Joe 421-6283
1205 Williams Norman E ② 221-8875
1206 Nanneman Charlene M ③ 842-5143
1207 Westman Benj L ② 472-7224
1208 Scobee Donald E ③ 842-8905
1209 Chappell Bob ③ 471-2960
1210★Rippee Lee 474-7697
1211 Bibb Ronald D II ③ 842-1850

commerce of Clay **FDIC • EQUAL OPPORTUNITY LENDER** County Bank

MEMBER

110 Barry Rd.
K.C. Mo.
436-8770
300 West Broadway a
134 No. Crown Hill R
637-5581
Excelsior Springs, M

0982 West 74th Terrace

(913) 268 1100

Your Full Service Travel Agency

Shawnee,

Kansas

뀰

얉

#### **MO-KAN CONCRETE CO. INC.** READY MIXED CONCRETE

26

TEL. 782-3333

MARTIN CITY TEL. 942-2432

SANTA FE TEL

229.4

E 20TH ST—Contd LAWN AV INTERSECTS LAWN AV INTERSECTS
4701+Nash
4712 Ortiz Manuel A
LISTER AV INTERSECTS
4807 Brandenburg Louise L © 241-9681
4809 Riddle Doyle G © 483-3336
4811 Mason James R © 241-9826
4815 Wood Edgar L © 231-5544
4817 White Albert © 483-1224
4900 Brubeck Alf D © 241-9774
4902 Vacant
4904+Fish Eriven G © 231-3352
4906 Martinez Linda
4907 Arbuckle Florence © 241-2184
4911 Crimmer
4915 Vacant
POPLAR AV INTERSECTS
4920 Porter Thos L © 483-5187
4925 Lawson
4929 Card Margt M seamstress ©
231-5039
4933 Hudson Harold L © 241-0751 4701 + Nash

4929 Card Margt M seamstress ⊚ 231-5039

4933 Hudson Harold L ⊚ 241-0751

4937 Vacant

4943 Slane John M ⊚ 241-8440

BRIGHTON AV INTERSECTS

QUINCY AV INTERSECTS

5103 Calvert Larry E ⊚ 241-0274

DENVER AV INTERSECTS

5220 City Public Library (east branch)

231-5481

S VAN BRUNT BLVD INTERSECTS

HARDESTY AV INTERSECTS

DRURY AV INTERSECTS

(NOT OPEN)

5502 Baxley Lindy L ⊚ 231-3407

(NOT OPEN BET ½ BLK EAST

OF DRURY AV AND BLUE RIVER)

OAKLEY AV INTERSECTS

ZIP CODE 64127

(NOT OPEN)

TOPPING AV INTERSECTS ZIP CODE 64126 5800 Park Tower Gardens apts Eubanks Janice 5801\*Parker Paul R 5801 ★Parker Paul R
5802 Johnson Joann
5803 ★Loveall Tina
5804 ★Williams L A
5805 Goudeaux Paul
5806 No Return
5807 ★Belonte Paul 241-8846
5808 Wooden Denise
5809 Vacant
5810 ★Ports V 5811 Coburn Ernestine 5812 Robins P 5813 Roe Barbara J 231-1367 5814 Rand Marquita 5815 Vacant 5816 Bass Ann 483-8476 5817 \* Mills J 241-5140 5817 ★Mills J Z41-5140 5818 Vacant 5819 Lee Wm M 231-0186 5820 Fortune Phobe 5821 Deroughrous Larry 231-3138 5822 Vacant 5823 \* Willard Ken 5824 Vacant 5825 \* Thomas W J 5826 Young Roberta M 231-3002 5827 Hayslett Priscilla A 5828 Potter Joycetta Mrs 5829 Smity 5330 \* Carson James R 231-1822 5831 Washington Cynthia 241-4596 5832 Smith 5833 Collins

5835 Collins 5834 Nichols Sharon L 241-1466 5835 Williams Tammy E 5836 Vacant 5838 Vacant 5840 Mc Innis Patricia A 5842 No Return 5844\*Reed Bill 241-0862 5846 Vacant 5848 Vacant 5848 Vacant
5850 Reid Myron
5852 Park Tower Gardens (Ofc) 483-1080
(NOT OPEN)
NEWTON AV ENDS
(NOT OPEN)
EWING AV INTERSECTS
CAMBRIDGE AV ENDS (NOT OPEN) BLUE RIVER CROSSES

20TH ST W -FROM 2001 MAIN WEST

ZIP CODE 64108

BALTIMORE INTERSECTS

WYANDOTTE INTERSECTS SOUTHWEST BLVD INTERSECTS
22 Vacant
CENTRAL INTERSECTS 300 Independent Electric Machines
(Parking Lot)

310 Independent Electric Machines (Whse) 471-2610 316 Aries Installation cabinet instlrs 471-5885 BROADWAY INTERSECTS 414 Assn For The Blind (stge & whse) 421-0141 WASHINGTON INTERSECTS 500 Castro Alicia 221-6742 502 Ahorn G 474-1944 504 No Return 506 Vacant 508 No Return 500 No Neturn 510\*Gomez Steven 512\*Holland R C 514\*Rodriguez Sabas 516 Chad Gladys 518 Schneider Myrle H 471-1389

PENNSYLVANIA AV INTERSECTS 615 Vacant JEFFERSON INTERSECTS JEFFERSON INTERSECTS
711 Vargas Maria Mrs © 421-1419
713 Goodson John H © 421-1427
715 Esquivel Blas © 421-1492
717 Bustamante Gil Michael 842-1365
719 Ruth's Confectionery
SUMMIT INTERSECTS

MADISON AV INTERSECTS
WEST PENNWAY ST INTERSECTS
BELLEVIEW AV INTERSECTS
(NOT OPEN TO TRAFFIC BET
BELLEVIEW AV AND JARBOE)
JARBOE AV INTERSECTS
900 Edcor Safety Equipment Co 221-7678

HOLLY INTERSECTS

1201 Lopez Erie R © 474-0224

1207 Vacant

1211 Morenos J A © 421-1319

1213 Zarate Ramon © 842-2881

1214 Rivera Louis R ©

1215 Rangel Consuelo O © 221-8736

1217 Leon Adam N 474-6745

1221 Mora Rasael Jr © 421-2826

1223 Mora Concepcion 471-6971

MERCIER INTERSECTS

#### 20TH ST TER E —FROM 201 AGNES AV EAST

ZIP CODE 64127 3002 No Return 3008 Williams L Saml 3008 Williams L Saml
3012★Simmons Anna N
3014 Thomas Wallace C ⊚ 241-0860
3015 No Return
3017 Wilson Hattie B ⊚ 231-1279
3018 Buford Francis ⊚ 231-5573
3019 Mc Coy Lawrence ⊚ 241-8219
3024 Carroll Evalena Mrs ⊚ 241-9666
3025 Vacant
3027 Shannon L Crebell 3027 Shannon L Crebell 502/ Snannon L Crebell 3030★Celestine Mary © 231-6014 WALROND AV INTERSECTS 3200★Goodloe Eric 3202★Shannon Carl W 231-4632 3208 No Return 3211 Vacant 3214 Vacant 3215 Vacant 3217 Mc Intire Rita 3227 Vacant 3301★Stanford Janet L 483-2481 3301 ★Stanford Janet L 483-2481
3303 No Return
3305 Alexander Jean 241-1694
3307 Stanford Regina 231-3336
3315 Vacant
3317 No Return
3319 Young Alice ⊚ 483-2082
3321 Kennedy Rose M
3326 Hudson Tyree R ⊚ 483-7652
INDIANA AV INTERSECTS

JACKSON AV INTERSECTS 4200 Vacant 4201 No Return 4204 Vacant 4204 Vacant 4205 \*Stark Leonard 4208 Williams Geo E @ 483-5758

20TH ST TER W —FROM 2010 HOLLY WEST

ZIP CODE 64108

1200 Pecina Marshall G ⊚ 842-0765

1201★Harris Dennis C ⊚ 474-1521

1203 Moreno Lucy G Mrs ⊚

1205 Dyke Wm ⊚ 421-0005

1206 Harris John ⊚ 221-8472

1207 No Return

1208 Gill Alfred ⊚

1209 Penticourt Ken ⊚ 1209 Penticourt Ken © 1210 Ruiz Jesse ©

1211★Florez Julie ◎ 221-5153
1212 Ruiz Arth ◎
1213 Stubbs Nita ◎ 471-6804
1214 Florez Julian I ◎
1216 Peddycoart Russell ◎ 474-8366
1217 Strainberg Robt ◎
1218 Sparks L Gene ◎
1219 Chavez Candido ◎ 221-3237
1220 Musquez Bill
1221 Porras Faustino ◎
1225 Chavez Louis ◎
1226 Sparks Raymond W ◎
MERCIER INTERSECTS
1302 Vacant MERCIER INTERSECTS

1302 Vacant

1303 Gill Alfred Jr ⊚ 471-3641

1305 Wyrick Cecil P ⊚

1306 Garcia Joseph ⊚

1307 Vacant

1311 Vacant

1313 Ojeda Modesto S ⊚ 421-0487 1317 Garner Henry ◎

21ST AV E (NORTH KANSAS CITY) FROM 2100 BURLINGTON EAST ZIP CODE 64116
BUCHANAN INTERSECTS
CLAY INTERSECTS
201 Mc Connell James L dentist 842-2235
SWIFT INTERSECTS
304 Pak's Alteration Service 221-3219
306 Mc Call-Brown Architects 474-9300
K M P M Inc constn managemnt
firm 474-6900
308 Bell Toll Marketing 472-6858
315 Apartments

315 Apartments 1★Johnson Gloria 2 Vacant 3\*Merritt Gregg ERIE INTERSECTS

ZIP CODE 64116 FAYETTE AV INTERSECTS GENTRY INTERSECTS HOWELL INTERSECTS
Mc Elroy Dagg School Annex
or City Playgrounds
IRON INTERSECTS R\*Murray Linnie A 221-1061
1 Strickland Larry A 471-0594
2\*Slater Darlene

2★Slater Darlene
3 Vacant
4★Light Robert
First Bapt Church Of North Ks City
(Parking Lot)
Apartments
1★Cossey Paralee 221-3628
2★Eddins Harold 474-7156
3★Easley Betty 283-3113
4★Hook Warren

5 Vacant
Bsmt★Cardiff T
808 First Bapt Church Of N Kansas City

808 First Bapt Church Of N Kansas City
(Prkg Lot)
809 Apartments
1★Sherman Ethel
2 Vacant
3 Slater Earl Jr
4 Schoonover Marcia
810 First Bapt Church Of N Kansas City
(Parking Lot)
812 Hollis Charles V ⊚ 842-3069
813 Apartments

812 Hollis Charles V ⊚ 842-3069
813 Apartments
1 Greene Patricia L 842-3652
2★Mc Calls Larry M ⊚ 421-1230
3 Epperson Sandra E 474-6392
4 Claussen S L 471-3262
814 Martin Harold A ⊚ 842-4176
816 Pratt John M 474-5964
817 Apartments Apartments 1 Moss Jeanne A 474-0726

1 Moss Jeanne A 474-0726 2★Street Earl 3 Mc Call William ⊚ 221-1630 4 Chapman Joel B 474-8234 820 Keltner E Wayne ⊚ 221-8214 821 Sefers Cletus E 221-5231 Honeycutt M E 842-1851 Rear Kenington

Rear Kenington 823 Apartments
1 Karns Gordon 472-6109
2★Moore Josephine 871-4729
4 Barnett Betty 283-3367

Bsmt Vacant STREET CONTINUED

STREET CONTINUED

825 Apartments

1\*Marcel Karen

2\*Worley Faegal

3\*Fitch Troy

4 Johnson G Keith © 474-2120 4 Johnson G Keith © 474-2 Apartments 1 Reese Leo L © 842-9825 2 Chandlee Mini 221-0657 3 Vogt Velma 826

Sandlin Brian 828 Apartments
1 Robinson Deborah 221-4129
2 Lammers Margt S

3★Mendel Vicki C 4★Cambell Linda J 472-0317 4\*Campen Linua, 7

829 Apartments

1st Fl\*Burns L Ruth 471-4

2d Fl Scott Wynonia

1 Rainwater Harold 842-693

2\*Circo Richard

3 Vacant 830 Apartments
1 Kelly Freda
2 Vacant
3 No Return 3 No Return
4 No Return
5★Robinson Cory Mark
832 Apartments
1 Geenens Margt L Mrs ©
2★Hiller Robt F II 474-1558
3★Coffee Eli Bsmt Mc Lane Harvey 421-5480 4 Vacant 4 Vacant
833 Apartments
1★Owens R
2★Betty J 474-6189
3★Hartman Mark
4★Smirl Richard 4\*Smirl Richard
5\*Still Harold 472-0556
6 Loyd Steve
7 Mc Laughlin Maudie B
8\*Mort William
9\*King G
835 Hunter
KNOX INTERSECTS
1000\*Bays Tom @ 472-4349
1001 Russell Bobby R @ 471-043
1002 Hughes Glen @ 842-9362
1003 Cordell Edgar @
1004 Woody Dorothy Mrs @
1005 Weeks Kevin G 221-7951
Bsmt Shols Paul
1006 Parsons Mildred H Mrs @ 2
1007 Hosier Homer G 221-8675
1008 Foerschler Jeff @ 471-6952
1009 Mead Letha A @
1010 Hardin Jack A @ 221-7089
1011 Wilber Lawrence P @ 842-57
1012 Nash Thelma O @
1014 Moore John 421-1257 5\*Still Harold 472-0556 1012 Moore John 421-1257 1015 Merrill Patk © 421-0131 1016\*Eber Kenneth M 221-2889 1017\*Cranford Glenn 474-3585 1017★Cranford Glenn 474-3585 1018★Werkowitch Thomas 421-153 1019 Vacant 1020 Veatch John 474-9769 1021 Thatcher Geo E @ 842-323 1022 Quinn Ervin B @ 842-5128 1023 Timmons Donald A @ 1024 Joiner Georgie 1025 Lovins Steve E 221-4954 1026 Mc Intosh Dorothea @ 221-4 1027 Vacant 1028 House Durward E @ 221-635 1029★Singtol Randy 472-4385

1029 ★Singtol Randy 472-4385
1039 ★Singtol Randy 472-4385
1030 Rigley Carol ◎
1031 Labonte Dorothy
1032 Brown Beverly
1033 Pritchard Charles T ◎
1034 Clayton Myrtle M Mrs ⑧ 842-500
1037 ★Swindell Steve 221-4629
MACON INTERSECTS
1200 Vacant
1201 ★Tubbesing Joyce E
1202 Vacant

1201 ¥ Tubbesing Joyce L 1202 Vacant 1203 Apartments 1 Mc Claskey Bertha E Mrs 2 2★Wimsatt Sharon 454-7635

1 Mc Claskey Bertha E Mn
2\*Wimsatt Sharon 454-7635
3 Vacant
4\*Molder James
5 No Return
1204 No Return
1205 Williams Norman E ◎ 221-85
1206 Nanneman Charlene M ⑥ 8
1207 Westman Benj L ② 221-1412
1208 Scobee Donald E ◎ 842-890
12109 Chappell Bob ◎ 471-2960
1210 No Return
1211 Bibb Ronald D II ◎ 842-1850
1212 Fitzgerald Pauline P ◎ 221-31
1214 \*\*Green Ronald 474-48753
1215 Beard Dan C 471-2386
1216 Thornsberry Henry J ◎ 842
1217 Pope Wm E ◎
1218 Stevens Wm T ◎ 421-6413
1219 Alderman Frank F 842-903
1220 Vacant
1221 Irwin Carl ◎
1222 Tennison Elbert C ◎ 842-86
1223 Ingram Wm F ◎ 221-4384
1224 Misenhelter Don ◎ 421-618
1225 Snipes Lavon 842-0419
1226 Vacant
1227 Bryant John ◎ 474-1502
1228 Jones John H ◎ 221-9276
1229 Vacant
1231 Pennington James W 221-3431
1231 Pennington James W 221-341
1232 Vacant

1231 Pennington James W 221-2 1232 Vacant 1233 Vacant 1234 Park Pauline R 842-6738 Vacant tt Vacant Apartments 1 Presley Beverly Mrs 221-1554 2★Norton Donna 3 Mosher Lillian L 471-1981

vacant
Bsmt\*Seek Francis
1235 Stoltzfus Homer H @ 4743
1237 Pope Wm A @ 2214242
OZARK INTERSECTS
1400\*Phillips Bess Mrs @ 47478

TEL. 556-0303

E 20TH ST-Contd

4519 Vacant

Vacant

9

231-1684

4510 Overman Etta M Mrs ⊚ 231-5450

4510 Overman Etta M Mrs © 231-5450 4511 Vacant 4512 Van Gorkom Una K © 231-6982 4513 Simpson Doris L © 231-4695 4514 Atwood Ira R © 241-9836 4515 Johnson Keith © 4517 Hunnacutt Billy M 483-0610

ELMWOOD AV INTERSECTS 604 No Return LAWN AV INTERSECTS

4701 Connely's Self Service Market gros 231-6752

231-6752
4703 Vacant
4712 Ortiz Chico A ©
LISTER AV INTERSECTS
4807 Brandenburg Virgil L © 241-9681
4809 Riddle Doyle G © 483-3336
4811 Mason James 241-9826
4815 Wood E Leroy © 231-5544
4817 White Albert 483-1684
4900 Brubeck Alf D © 241-9774
4901 No Return
4902 Vacant
4904 Fisher Ervin G © 231-7678
4906 Vacant

4907 Arbuckle Florence Fur Shop 241-2184 Arbuckle Florence © 241-2184

4920 Fitzpatrick Hugh D © 231-0422 4925 Vacant

vacant 4927 Baldwin Jim J ⊚ 241-9167 4929\*Card Margt C ⊚ 231-5394 4933 Hudson Harold L ⊚ 241-0751

4937 Howard Marie R © 241-4389 4943★Slane John M © BRIGHTON AV INTERSECTS QUINCY AV INTERSECTS

QUINCY AV INTERSECTS
5103 Calvert Insurance 241-0274
Calvert Larry E @ 241-0274
DENVER AV INTERSECTS
5220 Public Library (East Br) 231-5481
S VAN BRUNT BLVD INTERSECTS
HARDESTY AV INTERSECTS
DRURY AV INTERSECTS
(NOT OPEN)
5502 Baylay Lindy L @ 231,3407

(NOT OPEN)

5502 Baxley Lindy L ② 231-3407
(NOT OPEN BET ½ BLK EAST
OF DRURY AV AND BLUE RIVER)
OAKLEY AV INTERSECTS
ZIP CODE 64127
(NOT OPEN)

TOPPING AV INTERSECTS
ZIP CODE 64126
5800 Park Tower Gardens
Dye Jaequline P 483-8254
5801 \* Johnson Barbara 231-8167
-5802 Taylor Murtha Mrs 241-1779
5803 \* Pickens Melvin 483-0506

5805 Vacant 5805 Vacant 5806 Jordan Billie R 241-7588

5806 ★Jordan Billie R 241-7588 5807 ★ Davis Joyce M 483-7762 5808 Evans Virgie 5809 ★ Roeland Deborah 483-0677 5810 Wiggins Lyla J Mrs 231-3851 5811 ★ Coburn Ernestine 483-1390 5812 Robins Pearline 241-8842 5813 Roe Barbara 231-1367 5814 No Return 5815 ★ Elmer Pamela 483-6499 5816 Ross App

5817 Vacant 5818\*Garlington Lolita M 231-7696 5819 Lee Wm M 483-2893 5820 Vacant 5821 Deroughrous Larry 231-3138

5825 Vacant
5826 Robinson Lois
5827 Jackson Ivory 241-8470
5828 Taylor Sandra
5829 Howard Sherrell 241-7991
5380 Hall Xanthanese D 231-4121
5831 Washington Cynthia 241-4596
5832\*Alford J J 231-1558
5833 Law Debrah
5834 Nichols Sharon L 241-1466

5833 Law Debrah
5834 Nichols Sharon L 241-1466
5835 Vacant
5836 Hicks Anna R 231-0082
5838 White Shirley J 483-9357
5840 Fulson Robt 241-0945
5842 Torrence Dorothy L 231-6497
5844 Stewart Danl B 231-5536
5846 Vacant
5848 Vacant
5850 Kidd Jerald

5850 ± Vacant 5850 ± Kidd Jerald 5852 Park Tower Garden Apts Ofc 483-1080 (NOT OPEN) NEWTON AV ENDS (NOT OPEN)

EWING AV INTERSECTS CAMBRIDGE AV ENDS

5821 Wynn Richd 483-7773 5823 Sparks Debbie 483-0648 5824 Vacant

5816 Bass Ann

5825 Vacant

4911 Kaserman Emil O 4915 Vacant POPLAR AV INTERSECTS

# KANSAS CITY SOUTHERN RAILWAY CO

114 W. 11th ST.

LOUISIANA AND ARKANSAS LINES GENERAL OFFICES

4201 Bullard Rosie 4204 Daws Bill 4205 Vacant

(NOT OPEN) BLUE RIVER CROSSES

20TH ST W -FROM 2001 MAIN WEST

ZIP CODE 64108

BALTIMORE INTERSECTS 117 Hallmark Cards whse

WYANDOTTE INTERSECTS WYANDOTTE INTERSECTS
SOUTHWEST BLVD INTERSECTS
222 Midwest Creamery & Dairy Supply Co
421-1177
CENTRAL INTERSECTS
300 Independent Elec Mach Parking Lot
310 Independent Elec Mach (Whse)
471-2610
316 No Return
BROADWAY INTERSECTS

414 Assn For The Blind (stge & whse) 421-5848 WASHINGTON INTERSECTS

500 Castro Alicia 221-6742 502 King Joan 842-8523 504\*Morales Jesusa 471-7168 506 Padilla Mauricio 474-9754 508 Spence Don 842-4394 510 Vacant 512 Morris Kathy 842-4394

514 Durrman Ralph A 421-6584 516\*Wendleton Clyde E 474-0698 518 Schneider Myrle 471-1389 PENNSYLVANIA AV INTERSECTS

PENNSYLVANIA AV INTERSECTS
615★Gutierrez Valencia Mrs ⊚
JEFFERSON INTERSECTS
711 Vargas Maria Mrs ⊚ 421-1419
713 Goodson John H ⊚ 421-1427
715 Esquivel Blas ⊚ 421-1492
717 Bustamante Gilbert A ⊚ 842-1365
719 Ruth's Confectionery ret 471-1978
SUMMIT INTERSECTS

MADISON AV INTERSECTS
WEST PENNWAY ST INTERSECTS
BELLEVIEW AV INTERSECTS
(NOT OPEN TO TRAFFIC BET
BELLEVIEW AV AND JARBOE)
JARBOE AV INTERSECTS
900 Edcor Safety Equipment Co 221-7678

HOLLY INTERSECTS 1201 Lopez Eri Jr ⊚ 1203 Krantz Earl ⊚ 221-0773 1205 Vacant
1207 Tapia Pete A ⊚ 421-0566
1211 Moreno Francis
1213 Zarate Ramon ⊚ 842-2881
1214 Rivera Louis R ⊚ 421-5325
1215 Rangel Consuelo O ⊚ 221-8736
1217★Leon Adam N 474-6745
1221 Mora Rasael Jr ⊚
1223 Mora Ralph 471-7478
MERCIER INTERSECTS

#### 20TH ST TER E —FROM 201 AGNES AV EAST

3307 Ivy Lee 3315 No Return 3315 No Return
3317 Jackson Birdie Mrs 231-3387
3319 Young Alice ⊚ 483-2082
3321 Lowery Robt E ⊚ 241-6675
3326 Hudson Tyree R ⊚ 483-7652
127 Apartments
INDIANA AV INTERSECTS
(NOT OPEN BET INDIANA AV
AND JACKSON AV)

4208 Williams Geo E ◎ 483-5758 20TH ST TER W —FROM 2010 HOLLY WEST

JACKSON AV INTERSECTS

4200 ★ Richardson Eric © 231-3930

ZIP CODE 64108
1200 Pecina Marshall G 842-0765
1201 Lopez Anthony 471-7369
1203 Moreno Lucy G Mrs 1205 Dyke Wm 421-0005
1206 Harris John 221-8472
1207 Holderby Michl L 421-5649
1208 Gill Alfred 1209 Archylete Robt 1

1209 Archuleta Robt ©
1210 Ruiz Jesse ©
1211 Pecina Nacho 421-0617
1212 Ruiz Arth

1212 Ruiz Arth
1213 Stubbs Nita 471-6804
1214 Florez Julian I @ 441-1683
1216 Peddycoart Russell @ 474-8366
1217 Strainberg Robt @ 842-2540
1218 Sparks Elgean @ 221-5893
1219 Chavez Martina @ 842-2157
1220 Vacant
1225 Chavez Louis @ 421-6010
1226 Sparks Raymond Jr
MERCIER INTERSECTS
1302 Chisam Johnnie 471-6539
1303 Vacant
1305 Wyrick Cecil P @ 421-7236

1305 Wyrick Cecil P ⊚ 421-7236 1306 Garcia Joseph © 421-73 1306 Garcia Joseph © 1307 Harris Charles 471-8238 1310 Vacant 1313 Ojeda Modesto S © 1317 No Return

#### 21ST AV E (NORTH KANSAS CITY) FROM 2100 BURLINGTON EAST

ZIP CODE 64116 BUCHANAN INTERSECTS CLAY INTERSECTS 201 Mc Connell James L dentist 842-2235 SWIFT INTERSECTS
308 Ed Minor Dental Laby dental laby
842-7255

306 Vacant ERIE INTERSECTS

ZIP CODE 64116 FAYETTE AV INTERSECTS GENTRY INTERSECTS HOWELL INTERSECTS

HOWELL INTERSECTS
Mc Elroy Dagg School Annex
cor City Playgrounds
IRON INTERSECTS
805 Apartments
1 Strickland Larry A 471-0594
2\*Phillips Donald 471-1618
3\*Trundles Russell
4\*Johnson Floyd
Bsmt\*Boles Frances
806 First Baptist Church Of N K C
(Parking Lot)

Ober First Daptist Church Of N
(Parking Lot)
807 Apartments
1★Hector Alvarado
2★Fierro Ricardo 842-1759
3 Kooker Tom B
4 Vacant
5 Vacant

5 Vacant
5 Vacant
Bsmt\*Samples John
808 First Baptist Church Of N K C

(Parking Lot)
809 Apartments
1★Sefers Cletus E 221-5231
2★Slater Earl Jr
3★Ames Michael 234-2692
4★Schoonover Marcia 474-1656

4★Schoonover Marcia ...

Bsmt Vacant
810 First Baptist Church Of N K C
(Parking Lot)
Bsmt Craig Willard A 842-9380
812★Hollis Charles V ⊚ 842-3069

816 Boring Edith E Mrs © 842-716
817 Apartments
1★Moss Jeanne
2 Mc Call Wm © 221-1630
3★Morrow Sandra
4 Woodard Clara 221-6996
818 Petree Bina M © 842-9546
820 Keltner E Wayne © 221-8214
821 Apartments
1 Honeycutt Mary E 842-1851
2 Aithors Kay

1 Honeycutt Mary E 842-185 2 Aitkens Kay Rear No Return 823 Apartments 1 Karns Carolyn K 2 Moore Josephine 471-4729 4 Chastain Henry 221-4532 Bsmt★Herron Gary 474-5615 Rear Williams H B 471-1965

STREET CONTINUED

STREET CONTINUED

825 Apartments

1\*Blanton Larry

2 Gargia Julian

3\*Kaner Richd B

4\*Johnson Keith

826 Reese Leo L © 842-9825

Apt\*Bell Essie

Apt Vogt Velma

Bsmt Gray Delbert N 421-8397

827 Apartments

1 Presley Beverly Mrs 221-1554

2 Mosher Cheryl

3 Mosher Lillian L

4\*Greggs Shirley

4\*Greggs Shirley
Apartments
Robinson Deborah 221-4129

2 Lammers Margt S 3 Seek Frances M

3 Seek Frances M
4 Harvey Mary
9 Apartments
1st Fl Chaney Bessie Mrs © 842-549
2d Fl\*Scott Wynonia
1 Rainwater Harold 842-6934
2\*Smith Frank
3 Burns Ruth 471-4079

3 Burns Run 417-4073
830 Apartments
1 Dollins James W 221-2358
2 Stephenson
3 \*Shannon William M
4 \*Gough Arth W 474-6469
5 \*Ponzer Laura 474-0364

832 Genens Margt Mrs © 842-1735
2 Coffee Eli
Bsmt Mc Lane Harvey

2 Domann Stephen 842-1727 833 Apartments
1\*Owens Rhonda M 474-9783
2\*Caine Wade L
3\*Dove Dale

4 Vacant

5★Morris James ⊚ 6★Fukri Andrew 7 Mc Laughlin Maudie 8 Vacant

8 Vacant
9★Spruell Ann
835 Vacant
Rear Vacant
Rear Vacant
KNOX INTERSECTS
1000 Crockett Clyde F ⊚ 221-8571
1001★Soper Steven
Bsmt Vacant
1002 Kanabel Mary E Mrs ⊚ 842,9362

1002 Kanabel Mary E Mrs © 842,9362 1003 Vacant 1004 Woody Dorothy Mrs © 1005 Apartments 1\*Sholes Paul 221-1794 2 Mankins Betty Mrs Bsmt\* Ehrthart Beverly 1006 Parsons Mildred H Mrs © 221-3525 1007 Vacant 1008 Foerschler Jeff © 471-6962

1009 Mead Letha A ⊚ 1010 Hardin Jack A ⊚ 221-7089 1011 ★Wilber Lawerence P ⊚ 842 1012 Nash Robt J ⊚

1014 No Return 1015 Merrill Patk ◎ 421-0131

1015 Merrill Patk ⊚ 421-0131
Bsmt Vacant
1016 Engel Roger 221-7838
1017 Houk Fred A ⊚ 842-1349
1018 Cline Cliff 421-2694
1019 Vacant
1020 Hileman Dennis D ⊚
1021 Thatcher Geo E ⊚ 842-3233
1022 Quinn Ervin B ⊚ 842-5128
1023 Timmons Donald A ⊚ 421-6258
1024 ★Crawford Gary C
Bsmt Vacant
1025 Edgell Donald 221-1487
1026 Mc Intosh D ⊚ 221-0389

1025 Edgell Donald 221-1487
1026 Mc Intosh D ⊚ 221-0389
1027 No Return
1028 House Durward E ⊚ 221-6835
1029\*Lemke Mark A ⊚ 842-2978
1030 Rigley Carol ⊚
1031 Terrill Donald L 221-3584
1032 Bryant Jeffrey 421-7094
1033 Pritchard Charles T ⊚
1034 Clayton Myrtle M Mrs ⊚ 842-6843
1035 Green Hobert W ⊚ 842-5006
1037 Apartments
1 Hedrick James B 221-3845
2 Matiry A L ⊚ 842-3785
MACON INTERSECTS
1200 Apartments

1200 Apartments
1★Carpenter Fern 471-8087
2★Zook Golda I 842-3947

3\*Hawkins Kathy 471-8087 1201\*Kincaid Kenneth D 842-7801

1202 No Return 1203 Apartments 1 Mc Claskey Bertha E Mrs 842-8327 2 Vacant

3 Hamilton E A 221-4574

3 Hamilton E A 221-4574
4★Carter K
5 Vacant
1204 Tester Sheila ⊚ 842-4860
1205 Williams Norman E ⊚ 221-8875
1207 Johnson Paula ⊚
1206 Nanneman Charlene M 842-5143
1208 Scobee Donald E ⊚ 842-8905
1209★Slowen Betty A ⊚ 471-2960
1210 Mc Clanahan Alice L Mrs ⊚
842-9654

3207 Vacant 3208 Williams Anna M Mrs ⊚ 483-8979

3211 Ferguson Roberta L © 241-3983 3214 Mitchell Clemmie © 231-0138 3217 Stewart Harper © 483-6178

3301★Alexander Elma J 3303 Moseley Richd 3305 Alexander Jean

631

Kansas

Shawnee,

Road,

and

S.

**63rd** 

and

Johnson Drive

S Answered by the Classified Business Lists in this Directory

#### **BOB OWEN & CO., INC. REALTORS**

7121 W. 79th ST., P.O. BOX 4308, OVERLAND PARK, KS. 13001 W. 95th ST. • SUITE 100, LENEXA, KS. 9546 NALL, OVERLAND PARK, KS. 1234 E. SANTA FE, OLATHE, KS.



TEL. (913) 642-4261 TEL. (913) 888-8260 TEL. (913) 649-4880 TEL. (913) 782-6464



E 20TH ST—Contd

4937 Howard Marie R © 241-6257

4943 Fortune Wm E © 231-6617

BRIGHTON AV INTERSECTS

QUINCY AV INTERSECTS

103 Calvert Insurance broker 241-0274

Calvert Larry E © 241-0274

DENVER AV INTERSECTS

5220 Public Library (East Br) 231-5481

S VAN BRUNT BLVD INTERSECTS

HARDESTY AV INTERSECTS

CNOT OPEN

5502 Mahurin Louis C © 231-8106

(NOT OPEN BET ⅓ BLK EAST

OF DRURY AV AND BLUE RIVER)

OAKLEY AV INTERSECTS

ZIP CODE 64127

(NOT OPEN)

(NOT OPEN) TOPPING AV INTERSECTS
ZIP CODE 64126
5800 Sawyer Ernest 241-0296
5801 Neal Johnnie Mrs 231-5971
5802 Taylor Murtha Mrs
5803 Jordan Mario 5804\*Harris Harrietta 5805 Gray Linda 5806 Andrews Frankie 5807 Vacant 5807 Vacant 5808 Evans Virgie 5809 Marshall Roy 241-4611 5810 Wiggins Lyla J Mrs 231-3851 5811 ★Johnson Shirley 483-7388 5811\*Johnson Shirley 483-7388
5812\*Robins Timothy
5813 Mathews Henry A 241-2471
5814 Cummings Hayward 231-4505
5815 Vacant
5816 Vacant
5817 Vacant
5818 Vacant
5819 Wheat P P 241-4932
5820\*Jackson Lozo 5820 x Jackson Lozo
5821 Larry Deroughrous 231-3138
5822 Vacant
5823 x Billings Ronnie
5824 Calhoun Henry E 231-1333
5825 Mallory Don D 483-5880
5826 Vacant 5827 Vacant 5827 No Return 5828 Vacant 5829 Howard Serrell 241-7991 5829 Howard Serrell 241-7991
5830★Gipson Alberta
5831★Mc Gee Pamela 231-6942
5832★Frank Rozene
5833 Vacant
5834 Nichols Sharon L ⊚ 241-1466
5835 Roberts Gertrude 483-4913
5836 Hunter Mary
5838★Caldwell Carlton Rev 241-8457
5840 Fulson Robt 241-0945
5842 Vacant
5844 Saunders Wanda 241-0786

5844 Saunders Wanda 241-0786 5846 Vacant 5848\*Williams Donald 483-6042 5848+Williams Donald 483-6042
5850+Nevels Eurma
5850+Nevels Eurma
683-1080
(NOT OPEN)
NEWTON AV ENDS
(NOT OPEN)
EWING AV INTERSECTS
CAMBRIDGE AV ENDS
(NOT OPEN)
BLUE RIVER CROSSES

20TH ST W -FROM 2001 MAIN WEST

ZIP CODE 64108

BALTIMORE INTERSECTS 117 Hallmark Cards whse

WYANDOTTE INTERSECTS SOUTHWEST BLVD INTERSECTS 222 Midwest Creamery & Dairy Supply Co 421-1177 CENTRAL INTERSECTS

300 No Return 310 Independent Elec Mach (Whse) 471-2610 316 Aries Installation & Remodeling 471-5885

BROADWAY INTERSECTS

414 Assn For The Blind stge & whse WASHINGTON INTERSECTS
500 Castro Alicia 221-6742
502 King Joan 842-8523
504\*Quintane Isabel 221-8297
506 Padilla Mauricio 474-9754
508 Vacant
510\*Flynn Paul
512 Vacant 514 Durrman Ralph A 421-6584 516 Tate James 518 Schneider Myrle 471-1389

PENNSYLVANIA AV INTERSECTS

615 Garcia Aurora L Mrs ©
JEFFERSON INTERSECTS
711 Vargas Maria Mrs © 421-1419
713 Goodson John H @ 421-1427
715 Esquivel Blas © 421-1492
717 Lopez Edw 474-8623
719 Ruth's Confectionery
SUMMIT INTERSECTS

MADISON AV INTERSECTS
WEST PENNWAY ST INTERSECTS
BELLEVIEW AV INTERSECTS
(NOT OPEN TO TRAFFIC BET
BELLEVIEW AV AND JARBOE)
JARBOE AV INTERSECTS 900 Edcor Safety Equipment Co 221-7678

HOLLY INTERSECTS 1201 Lopez Eri Jr © 1203 Krantz Earl © 221-0773 1205\*Thomas Robt 1207 Tapia Pete A © 421-0566 1211 Vacant 1211 Vacant
1213 Zarate Ramon ⊚ 842-2881
1214 Rivera Louis R ⊚ 421-5325
1215 Rangel Consuelo O ⊚ 221-8736
1217 Cortez Julio Jr ⊚ 221-4684
1221 Mora Ralph Jr ⊚ 421-0869
1223 Mora Ralph 471-7478
MERCIER INTERSECTS

20TH ST TER E -FROM 201 AGNES AV EAST

ZIP CODE 64127 3002 Vacant 3008 Vacant 3012 Simmons Ersulene 483-8489 2d Fl Vacant 3014 Creer David ⊚ 231-5408 3015 Malone Nathl ⊚ 241-8784 Henderson Priscilla M Mrs © 3208 Williams Anna M Mrs © 483-8879 3211 Ferguson Roberta L © 241-3983 3214 Vacant 3215 Smith Esau ©

3217 Stewart Harper @ 483-6178 3227 No Return 3301★Oliver Mable 3303★Cole Darlene 241-1516 3305 Alexander Jean 3307 Vacant 3315 Vacant 3317 Jackson Birdie Mrs 231-3387 3319 Young Alice Mrs ⊚ 483-2082 3321 Lowery Robt E ⊚ 241-6675 3326 Hudson Tyree R ⊚ 483-7652 127 Apartments
INDIANA AV INTERSECTS
(NOT OPEN BET INDIANA AV
AND JACKSON AV)

JACKSON AV INTERSECTS 4200 Kreglingen Eugene © 4201 No Return 4204 \*\*Carter Jimmie L 4205 Williams Cath Mrs © 4208 Williams Geo E © 483-5758

20TH ST TER W —FROM 2010 HOLLY

ZIP CODE 64108 1200 Pecina Marshall G @ 842-0765 1201 Summers S H @ 1203 Moreno Lucy G Mrs @ 1205 Dyke Wm @ 421-0005 1206 Harris John @ 221-8472 1207 No Return 1208 Gill Alfred ⊚ 1209 Archuleta Robt ⊚ 1210 Ruiz Jesse ⊚ 1211\*Pecina D 1212\*Ruiz Arth 1212\*Ruiz Arth
1213 Sparks Nita 471-6804
1214 Fforez Julian I @
1216 Peddycoart Russell @ 474-8366
1217 Strainberg Robt @ 842-2540
1218 Sparks Elgean @ 221-5893
1219 Chavez Urbano @ 842-2157
1220 Archuleta Alf B @ 421-5068
1221 Aguilar Alfred @
1225 Chavez Louis @ 421-6010
1226 Sparks Raymond 474-4292
MERCIER INTERSECTS

1302 Chisam Johnnie 471-6539 1303 Vacant 1305 Vacant 1306 Garcia Louie © 42I-6368 1307 Hooker James A © 842-7157 1308 Sparks Ronnie © 421-0695 1309 Vacant 1310 Salled Phillis 1310 \ Salled Phillis
1311 Vacant
1312 \ Olden Preston
1313 Ojeda Severo G @ 221-3496
1315 Vacant
1317 Vacant

21ST AV E (NORTH KANSAS CITY) FROM 2100 BURLINGTON EAST

ZIP CODE 64116
BUCHANAN INTERSECTS
CLAY INTERSECTS
201 Mc Connell James L dentist 842-2235
SWIFT INTERSECTS
308 Minor Laboratory dental laby
842-7255
306 Vacant
ERIE INTERSECTS

ZIP CODE 64108
FAYETTE AV INTERSECTS
GENTRY INTERSECTS
HOWELL INTERSECTS Mc Elroy Dagg School Annex cor City Playgrounds IRON INTERSECTS 805 Apartments 1 Austin Sandra K 842-5648

1 Austin Sandra K 842-5648
2 Strickland Larry A
3 Hobbs Lawrence
4 Brown Beverly 421-6120
Bsmt Vacant
306 Slavens Jim F Rev 842-5282
807 Apartments
1 Vacant
2 Ross Robt
3\*Delaney L B
4 Sahni S K
5 Kinder M Helen 221-1360

4 Sanni S K 5 Kinder M Helen 221-1360 6★Newman Linda 808 Soul's Harbor Tabernacle Annex

S08 Soul's Harbor Tabernacle Annex
809 Apartments

1 Crisp Lyman 221-6894

2 Skinner Zula B 421-0639

3 Mc Gatha Helen
Bemt\*England Betty 471-1294
Bemt\*Morgan Becky
810 Soul's Harbor Tabernacle 842-5282
812 Hollis Charles V © 842-3069
813 Apartments

1\*Coreen Lena ©
2\*Shirley C J
3\*Ghott R
4\*Lentz Wm 221-2773
814 Middleton Mary E Mrs © 842-4176
816 Boring Edith E Mrs ©
817 Apartments

1\*Sloan Lois
2 Mc Call Wm © 221-1630
3 Tinney Oneta

2 Mc Call Wm ⊚ 221-1630
3 Tinney Oneta
4 Woodard Clara 221-6996
818\*Petree Brian 842-9546
820 Keltner E Wayne ⊚ 221-8214
821 Apartments
1 Honeycutt Mary E 842-1851
2\*Greer Ida L 842-3670
Rear Bellew Hazel Mrs 221-2755
823 Apartments
1 Covey Alice Mrs 221-5136
2 Moore Josephine 471-4729

1 Covey Alice Mrs 221-5136
2 Moore Josephine 471-4729
4\*Smith Patricia 421-7114
Bsmt Williams Helen B 471-1965
Rear Watson
STREET CONTINUED

STREET CONTINUED

825 Apartments

1 Young Lucille Mrs

2\*Martin M H 221-4819

3 Wray Marie W 221-3146

5\*Chhosehi Susumu

6 Norris Connie 221-9367

826 Reese Leo L @ 842-8625

Bsmt Gray Delbert N 421-8397

827 Apartments

1 Presley Beverly Mrs 221-1554

2\*Black Retta 221-1562

3\*Mosseer Lillian

3★Mosser Lillian 4 Lind Gregg W 842-6389 828 Apartments
1 Robinson Deborah 221-4129
2 Lammers Margt S

Vacant Marrs Linda J 4 Marrs Linua v
829 Apartments
1st Fl Chaney Bessie Mrs ② 842-5949
2d Fl★Mc Gonnigal Susan 474-9126
1★Esgleman Harold
2 Rowland James E 474-4652
3 Burns Ruth 471-4079

330 Apartments
1★Barnett Lisa
2★Henderson Jerry
3★Cordry J A
4★Adney Richd 842-2279
5★Anderson Vicki 842-6463
★Lauerty Elaine L 474-3474

2d Fl\*Domann Steve

833 Apartments
1 Mc Pheeters Alvin L 221-7733

Wilson 4★Fischer Joni 4 WFISCHET JOHN
5 Bell Jennie
6 Copeland W
7 Edwards Rosa L Mrs
8 Coffey Gary
9 Vacant
835 Creason Julia F Mrs 221-3446
Rear Richards Wm F 221-3448

Rear Richards Wm F 221-3498
KNOX INTERSECTS
1000 Crockett Clyde F © 221-8571
1001\*Taylor Dan 842-1565
Bemt\*Sopeer Steve
1002 Kanabel Mary E Mrs © 842-968

1001\*Taylor Dan 842-1565
Bamt\*Sopeer Steve
1002 Kanabel Mary E Mrs © 843-302
1003\*Lanery F
1004 Woody Dorothy Mrs ©
1005 Apartments
1\*Lowe Hugh
2 Mankin Betty Mrs
Bamt\*Shepard Alice A
1006 Parsons Clarence E © 221-325
1007 Funkhouser Tom A © 843-002
1008 Williamson Gwendolyn H Mrs ©
842-6936
1009 Mead Alva R ©
1010 Bethel Gwendolyn ©
1011\*Spark Melvin L © 474-005
1012 Nash Robt J ©
1014 Moore John 421-2564
1015 Routh Clarence H © 842-517
Bamt Tilton Yolanda A
1016 Engel Roger 221-7838
1017\*Erdman Albert Jr 421-112
1018\*Cantrell Pamela
1019\*Johnson Pauline 842-504
1021 Cook Charles A © 221-304
Bamt Lehnhart John
1022 Quinn Ervin B © 842-513
1023 Timmons Donald A © 431-421
1024 No Return
Bamt Samborski Debra 843-000
1025 Edgell Donald 221-1457
1026 Mc Intosh Dorothes Mrs © 302-402
1027 Carroll Martha R Mrs © 303-402
1031 Vacant
1032 Vacant
1033 Pritchard Charles T ©
1035 Green Hobert W © 442-403
1037 Apartments
1 Biggs Mary C Mrs 62-773
2 Matthews Harnold W 443-403
2 Matthews Harnold W 443-403

1037 Apartments

1 Biggs Mary C Mrs 842/188 2 Matthews Harold W 0 42-MACON INTERSECTS

MACON INTERCORPA 1 No Return 2 Carpenter Fern Mrs 6716 Bemt+Zook Golda I 843-847 1201 \* Haldiman Freds 671-871 1202 Fowler Evelyn

Meyer Boulevard at Prospect

# & S SEWER SERVICE 24 HOUR SERVICE - 365 DAYS PER YEAR

NO OVERTIME CHARGES ON NIGHTS, WEEKENDS OR HOLIDAYS

34

35 WEST

37

2607 Drury Av.

Tel. 921-9425

| E 20TH ST—Contd   |      |
|---|------|
| 4411 Diels Edith Mrs ⊚ 231-5215                           |      |
| 4417 Strahan Georgia Mrs ⊚ 241-2<br>CYPRESS ST INTERSECTS | 2901 |
| 4510 Overman Etta M Mrs ⊚                                 |      |
| 4511 Vacant   |      |
| 4512 Van Gorkom Una K 231-6982                            |      |
| 4513 Simpson Virgil H @ 231-4695                          |      |
| 4514 Atwood Ira R ⊚ 241-9836                              |      |
| 4515 Webster Bobbie ⊚                                     |      |
| 4516 Vacant   |      |
| 4517 Keeney S A 241-4636                                  |      |
| 4517½ ★ Cheek Day   |      |
| 4519 Mills Lee Jr   |      |
| 45191/2 Vacant  |      |
| ELMWOOD AV INTERSECTS                                     |      |
|   |      |
|   |      |

| ELMWOOD AV INTERSECTS                   |
|---|
| 2                                       |
| ELMWOOD AV INTERSECTS                   |
| 4604 Dockter Donald J 231-8837          |
| LAWN AV INTERSECTS                      |
| 4701 Connely's Self Service Market gros |
| 231-6752                                |
| 4703 No Return                          |
| 4712 Mc Dougal Floyd L ⊚ 483-2991       |
| LISTER AV INTERSECTS                    |
| 4807 Brandenburg Virgil L @ 241-9681    |
| 4809 Riddle Doyle G © 483-3336          |
| 4811 ★ Nelson Eunice                    |
| 4815 Wood E Leroy @ 231-5544            |
| 4817 Hape E N 483-7125                  |
| 4900 Brubeck Alf D @                    |
| 4902 ★ Feazell Betty Jo                 |
| 4904 ★ Nelson Audrey                    |
| 4906★Griffin Wm F 483-9240              |
| 4907 Eureka Dress Shop 241-2184         |
| Arbuckle Florence Mrs @ 241-2184        |
| 4911 Delph Gladys I Mrs ⊚               |
| 4915 Fisher Don ⊚                       |
| POPLAR AV INTERSECTS                    |
| 4920 ★ Fitzpatrick Hugh D ⊚             |
| 4925 ★ Holloway Bert 483-2521           |
| 4927 Vacant                             |
| 4929 ★ Mc Ilvene Steve 483-8418         |
| 4933 ★ Hudson Harold L © 241-2761       |
| ★Howell Mary 241-2761                   |
| 4937 Howard Marie R @ 241-6257          |
| 4943 Fortune Wm E @ 231-6617            |
| BRIGHTON AV INTERSECTS                  |
| QUINCY AV INTERSECTS                    |
| 5103 Calvert Larry E @ 241-0274         |

| 4943 Fortune Wm E @ 231-6617           |  |
|--|--|
| BRIGHTON AV INTERSECTS                 |  |
| QUINCY AV INTERSECTS                   |  |
| 5103 Calvert Larry E ⊚ 241-0274        |  |
| DENVER AV INTERSECTS                   |  |
| 5220 Public Library (East Br) 231-5481 |  |
| S VAN BRUNT BLVD INTERSECTS            |  |
| HARDESTY AV INTERSECTS                 |  |
| DRURY AV INTERSECTS                    |  |
| (NOT OPEN)                             |  |
| 5502 Mahurin Louis C @ 231-8106        |  |
| (NOT OPEN BET 1/2 BLK EAST             |  |
| OF DRURY AV AND BLUE RIVER)            |  |
| OAKLEY AV INTERSECTS                   |  |
| ZIP CODE 64127                         |  |
| (NOT OPEN)                             |  |
|  |  |
| 221                                    |  |
| TOPPING AV INTERSECTS                  |  |
| ZIP CODE 64126                         |  |
| 5800 Vacant                            |  |
| 5801 Neal Johnnie Mrs 231-5971         |  |
| 5802 ★ Taylor Murtha Mrs               |  |

| ZIP CODE 64126                      |
|-------------------------------------|
| 5800 Vacant                         |
| 5801 Neal Johnnie Mrs 231-5971      |
| 5802 ★ Taylor Murtha Mrs            |
| 5803 Vacant                         |
| 5804 Vacant                         |
| 5805 Vaughn Phillip D 231-8712      |
| 5806 ★ Andrews Frankie 231-6166     |
| 5807 ★ Davidson P F 483-0997        |
| 5808 Vacant                         |
| 5810 Wiggins Terry 231-3851         |
| 5811 Wright L W 231-3048            |
| 5812★Morris Robt E                  |
| 5813 Mathews Henry A 241-2471       |
| 5814 Cummings Hayward 231-4505      |
| 5815 Vacant                         |
| 5816★Miller Marva                   |
| 5817 Vacant                         |
| 5818 Vacant                         |
| 5819 ★ Williams Norma 231-0450      |
| 5820 Park Tower Apartments 483-1080 |
| 5821 Larry Deroughrous 231-3138     |
| 5822 Vacant                         |
| 5823 Jones Terrance D               |
| 5824 Vacant                         |
| 5825 ★ Mallory Don 483-5880         |
| 5826 Vacant                         |
| 5827 ★ Denmon Marion 231-8320       |
| 5828 ★ Watkins John 483-1677        |
| 5829 Vacant                         |
| 5830 Lorin Kathy 483-0342           |
| 5831 Vacant                         |
| 5832 Vacant                         |
| 5833 Templeton Willie F 483-0076    |
| 5834 Martinez Tom J @ 483-2651      |
| 5835 Vacant                         |
| 5836★Simmons Eric                   |
| 5838 ★ Caldwell Chas 241-4379       |
| 5840 Vacant                         |
| 5842 Holliman Mary 241-7702         |
|                                     |

| 5844★Howard Rosetta Mrs 241-3125<br>5846 Vacant         |
|---|
|   |
| 5848 Vacant   |
| 5850 Hanson Marie 483-2974                              |
| 5852 Park Tower Garden Apts Ofc<br>483-1080             |
| (NOT OPEN)  |
| NEWTON AV ENDS  |
| (NOT OPEN)  |
| EWING AV INTERSECTS                                     |
| CAMBRIDGE AV ENDS                                       |
| (NOT OPEN)  |
| BLUE RIVER CROSSES                                      |
|   |
| 20TH ST W -FROM 2001 MAIN V                             |
| ZIP CODE 64108  |
| ZII CODE 04108  |
| DATE MANAGEMENT AND |

| BALTIMORE INTERSECTS                  | ٠. |
|---------------------------------------|----|
| 117 Hallmark Cards unit ofc whse      |    |
|                                       | 39 |
| WYANDOTTE INTERSECTS                  |    |
| SOUTHWEST BLVD INTERSECTS             |    |
| 222 Midwest Creamery & Dairy Supply   | Co |
| 421-1177                              |    |
| CENTRAL INTERSECTS                    |    |
| 300 Curt's Auto Service repr 842-0313 |    |
| 310 Vacant                            |    |
| 316 Aries Installation & Remodeling   |    |
| 471-5885                              |    |
| BROADWAY INTERSECTS                   |    |
|                                       |    |
| 414 Vacant                            | 45 |
|                                       |    |

| 414 Vacant                    |
|-------------------------------|
| WASHINGTON INTERSECTS         |
| 500 Vacant                    |
| 502 Vacant                    |
| 504★Meyers Colleen M          |
| 506★Padilla Mauricio 474-9754 |
| 508 Pavlovich Wm E 842-6569   |
| 510 Vacant                    |
| 512 Vacant                    |
| 514 Durrman Ralph A           |
| 516 No Return                 |
| 518 Schneider Myrle 471-1389  |
| -y                            |
|                               |

| PENNSYLVANIA AV INTERSECTS    |
|-------------------------------|
| 615 Garcia Aurora ®           |
| JEFFERSON INTERSECTS          |
| 711 Vargas Maria Mrs          |
| 713 Goodson John H @ 421-1427 |
| 715 Esquivel Blas © 421-1492  |
| 717 Lopez Edw 471-5230        |
| 719 Ruth's Confectionery      |
| SUMMIT INTERSECTS             |

| MADISON AV INTERSECTS                |
|--------------------------------------|
| WEST PENNWAY ST INTERSECTS           |
| BELLEVIEW AV INTERSECTS              |
| (NOT OPEN TO TRAFFIC BET             |
| BELLEVIEW AV AND JARBOE)             |
| JARBOE AV INTERSECTS                 |
| 900 Edcor Safety Equipment Co 221-76 |
|                                      |

|                                     | 10 |
|-------------------------------------|----|
| HOLLY INTERSECTS                    |    |
| 201 Lopez Eri Jr ⊚                  |    |
| 203 Krantz Earl © 221-0773          |    |
| 205 Harris Gerald J                 |    |
| 207 Tapia Pete D © 421-0566         |    |
| 211 Naranjo Margarita Mrs © 842-679 | 5  |
| 213 Zanata Ramon                    |    |
| 214 Rivera Louis R @ 421-5325       |    |
| 215 Rangel Consuelo O © 221-8736    |    |
| 217 Cortez Julio Jr ⊚ 221-4684      |    |
| 221 Mora Ralph Jr                   |    |
| 223 Mora Ralph 471-7478             |    |
| MERCIER INTERSECTS                  |    |

| 207711 | C/TP /TPIND | D DDOM  |     | 269   |
|--------|-------------|---------|-----|-------|
| AV     | EAST        | E —FROM | 201 | AGNES |
| AV     | EAG1        |         |     |       |

| ZIP CODE 64127                          |
|---|
| 3002 Schwitzer Margt @ 231-5066         |
| 3008 Isom Susie F @ 241-5161            |
| 3012 Simmons Ersulene 483-8489          |
| ★Kearney Mamie 241-3553                 |
| 3014 Creer David ⊚ 231-5408             |
| 3015 Malone Nathl ⊚ 241-8784            |
| 3016 Vacant                             |
| 3017 Malone Daniel F ⊚ 483-8174         |
| 3018 Buford Frances Mrs @ 231-5573      |
| 3019 Mc Combs Bessie Mrs © 241-821      |
| 3022 ★ Showers H E 483-0470             |
| 3024 Carroll Evalena Mrs @ 241-9666     |
| 3025 No Return                          |
| 3027 Nance James B @ 241-6160           |
| 3030 Foster Robbie Mrs ⊚ 241-2491       |
| Wilson Elmer A @ 231-1279               |
| 3033 Woods Alphonso @ 483-9545          |
| = |

| Guyer James W 231-0661                 | - 8 |
|--|-----|
| WALROND AV INTERSECTS                  |     |
| 3200 ★Gross Edna Mae 241-0875          |     |
| 3202 Vacant                            |     |
| 3203 Vacant                            |     |
| Vacant                                 | 80  |
| 3206 Dean Elvin N @ 241-0328           | 80  |
| 3207 Henderson Priscilla M Mrs ⊚       |     |
| 3208 Williams Anna M Mrs © 483-8979    |     |
| 3211 Ferguson Roberta L Mrs ⊚ 241-3983 |     |
| 3214 Vacant                            |     |
| 3215 Smith Esau ⊚                      |     |
| 3216 Ramzy Rubin 241-2078              | 80  |
| 3217 Stewart Harper @ 483-6178         | 80  |
| 3227 Banks Mayne S Mrs @ 483-6621      |     |
|  |     |
| 271                                    |     |
| 3301 ★ Mc Neal Ruby L 231-8371         | Bs  |
| 3303 Vacant                            | 81  |
| 3305 ★ Alexander Jean                  | 81  |
| 3307 Vacant                            | 81  |
| 3319 Young Alice Mrs © 483-2082        |     |
| 3321 Laurey Robert E @ 241-6675        |     |
| 3326 Hudson Tyree R ⊚ 483-7652         |     |
| INDIANA AV INTERSECTS                  | 81  |
| (NOT OPEN BET INDIANA AV               | 81  |
| AND JACKSON AV)                        | 81  |
|  |     |
| 192                                    |     |
| JACKSON AV INTERSECTS                  |     |
| 4200 Kreglingen Eugene ⊚               |     |
| 4201 Owens Dick                        | 81  |
| 4204 Humphrey Wm © 241-3288            | 82  |
| 4205 Williams Cath Mrs ©               | 82  |
| 4207 Vacant                            |     |
|  |     |

#### 10

4208 Williams Geo E @ 483-5758

|   | o=o .rpartments               |
|---|-------------------------------|
| 20TH ST TER W -FROM 2010 HOLLY                | 1 Covey Alice Mrs 221-5136    |
| WEST  | 2 Cain Daisy Mrs 842-1904     |
| RID CODD ALLES                                | 3 Williams H B 471-1965       |
| ZIP CODE 64108                                | 4★Gerger Steve 221-0352       |
| 1200 Vacant                                   | 5 Vacant                      |
| 1201 Summers Olive ⊚                          | ★Turner Viola I 474-9291      |
| 1203 Moreno Lucy G Mrs ⊚                      | STREET CONTINUED              |
| 1204 Vacant                                   | 825 Apartments                |
| 1205 Dyke Wm 421-0065                         | 1 Young Lucille Mrs           |
| 1206 Harris John © 421-7496                   | 2 Park Pauline                |
| 1207 No Return                                | 3 Wray Marie W 221-3146       |
| 1208 Gill Alfred ®                            | 5 Igarashi Tohrie             |
| 1209 Archuleta Robt © 221-1268                | 6 Norris Robt E 221-9367      |
| 1210 Ruiz Jesse @ 471-3228                    | 826 Reese Leo L © 842-9825    |
| 1211 ★ Doyle Frances © 221-5897               | ★Garnett Anna Mrs 474-88      |
| 1212 Larimore Ray E ⊚                         | 827 Apartments                |
| 1213 White Gary 474-5528                      | 1★Cook Peggy M 221-5283       |
| 1214 Florez Julian I Jr ⊚                     | 2 Ortell Guelda N 221-5653    |
| 1216 Peddycoart Russell                       | 3★Ortega Golda                |
| 1217 Strainberg Robt © 842-2540               | 4★De Jager Floy               |
| 1218 Sparks Elgean © 221-5893                 | 828 Apartments                |
| 1219 Chavez Urbano © 842-2157                 | 1 Lammers Margt S 842-833     |
| 1220 Archuleta Alf ©                          | 2 ★ Houghton Jacqueline 221   |
| 1221 Ortega Glafira Mrs ⊚                     | 3 ★ Robinson D 221-4129       |
| 1225 Chavez Louis © 421-0147                  | 4 Davis Bernadine             |
| 1226★Gill Richd 421-5931                      | 829 Apartments                |
| MERCIER INTERSECTS                            | Bsmt Vacant                   |
| 1302 Chisam Johnnie 471-6539                  | 1 Chaney Bessie Mrs ⊚ V       |
| 1303 Vacant                                   | 2 Burns Ruth 471-4079         |
| 1305 Vacant                                   | 3★Munkers Pam S 471-787       |
| 1306 Garcia Joseph J © 42I-6368               | 4 Stafford Roy                |
| 1307 Hooker James A © 842-7157                | 830 Apartments                |
| 1308 Sparks Ronnie ®                          | 1★Emmerich S 471-0537         |
| 1309 Vacant                                   | 2 Sanford James               |
| 1310 Vacant<br>1311 Vacant                    | 3 Copeland Duane 842-0003     |
| 1311 Vacant<br>1312 Vacant                    | 4 Vacant                      |
|   | 5 Vacant                      |
| 1313 Ojeda Severo G ⊚ 221-3496<br>1315 Vacant | 832 Geenens Charles ⊚ 842-173 |
| 1315 vacant<br>1317★Rivera Gus                | Bsmt ★ Coffee Eli             |
| 1017 # nivera Gus                             | ★Hawkins Susie 221-6838       |
|   | 833 Apartments                |
| 228   | 1 Vacant                      |

#### 21ST AV E (NORTH KANSAS CITY)

| FROM 2100 BURLINGTON EAST            |
|--------------------------------------|
| ZIP CODE 64116                       |
| BUCHANAN INTERSECTS                  |
| CLAY INTERSECTS                      |
| 201 Fotopoulos Chris K phys 471-2226 |
| Hendren Thomas H phys 471-2226       |
| SWIFT INTERSECTS                     |
| 304 Minor Laboratory dental laby     |
| 842-7255                             |
| 306 Agee Sales 221-6844              |
| 308 Merchandise International Inc    |
| 474-8083                             |
| ERIE INTERSECTS                      |
| FAYETTE INTERSECTS                   |
|                                      |
| ZIP CODE 64108                       |
| 505 ★Grouse Jerry A 842-6714         |
| CENTRY INTERSPORS                    |

| ZIP CODE 64108                       | _ |
|--------------------------------------|---|
| 505★Grouse Jerry A 842-6714          |   |
| GENTRY INTERSECTS                    |   |
| HOWELL INTERSECTS                    |   |
| 716 North Kansas City High Sch Annex |   |
| study hall building                  |   |
| or City Playgrounds                  |   |
| IRON INTERSECTS                      |   |
|                                      |   |

| - 1   |
|---|
| 805 Apartments                              |
| 1 Austin C 1 M Company                      |
| 1 Austin Sandra K 842-5648<br>2 Vacant      |
| 3 Mc Glothlin Monroe E 221-5                |
| 4★Elrod Geo C 221-8873                      |
| 806 ★ Ferguson Berney Rev 221-86            |
| 807 Apartments                              |
| 1★Cave Mable B 471-0282                     |
| 2 Bratcher C                                |
| 3 George John                               |
| 4 Burge David                               |
| 5★Kinder M Helen 221-1360                   |
| 808 Vacant                                  |
| 609 Apartments                              |
| 1★Mc Quinn Donna<br>2 Skinner Zula HA1-0639 |
| 3 Mc Gatha Helen                            |
| Bsmt Samborski Debbie                       |
| 810 Grace Temple                            |
| 812 Hollis Charles V @ 842-3069             |
| 813 Apartments                              |
| 1 Mc Call Larry M ⊚                         |
| 2 Vacant                                    |
| 3 Hess P L 421-7849                         |
| 814 Middleton Mary E Mrs @ 842              |
| 816 Boring James W ⊚                        |
| 817 Apartments                              |
| 1★Forrester Jennie                          |
| 2 Mc Call Wm © BA1-1630<br>3 Tinney Oneta   |
| 4 Woodard Clara 221-6996                    |
| 818 Petree Lloyd F © 842-9546               |
| 820 Keltner E Wayne © 221-8214              |
| 821 Apartments                              |
| 1 Honeycutt Mary E 842-1851                 |
| 2 Mc Williams Geo N Jr 421-62               |
| Rear Bellew Hazel 221-2755                  |
| 823 Apartments                              |
| 1 Covey Alice Mrs 221-5136                  |
| 2 Cain Daisy Mrs 842-1904                   |

| 620 Keitner E Wayne © 221.8214   |
|----------------------------------|
| 821 Apartments                   |
| 1 Honeycutt Mary E 842-1851      |
| 2 Mc Williams Geo N Jr 421-62    |
| - Rear Bellew Hazel 221-2755     |
| 01 823 Apartments                |
| Y 1 Covey Alice Mrs 221-5136     |
| 2 Cain Daisy Mrs 842-1904        |
| 3 Williams H B 471-1965          |
| 4★Gerger Steve 221-0352          |
| 5 Vacant                         |
| ★Turner Viola I 474-9291         |
| STREET CONTINUED                 |
| 825 Apartments                   |
| 1 Young Lucille Mrs              |
| 2 Park Pauline                   |
| 3 Wray Marie W 221-3146          |
| 5 Igarashi Tohrie                |
| 6 Norris Robt E 221-9367         |
| 826 Reese Leo L © 842-9825       |
| ★Garnett Anna Mrs 474-8832       |
| 827 Apartments                   |
| 1★Cook Peggy M 221-5283          |
| 2 Ortell Guelda N 221-5653       |
| 3★Ortega Golda                   |
| 4★De Jager Floy                  |
| 828 Apartments                   |
| 1 Lammers Margt S 842-8338       |
| 2 ★ Houghton Jacqueline 221-1794 |
| 3★Robinson D 221-4129            |
| 4 Davis Bernadine                |
| 829 Apartments                   |
| Bsmt Vacant                      |
| 1 Chaney Bessie Mrs ⊚ VI2-59     |
| 2 Burns Ruth 471 4079            |
| 3★Munkers Pam S 471-7876         |

| 832 Geenens Charles @ 842-1735   |
|----------------------------------|
| Bsmt *Coffee Eli                 |
| ★Hawkins Susie 221-6838          |
| 833 Apartments                   |
| 1 Vacant                         |
| 2 Mc Pheeters Alvin L 221-7732   |
| 3 Linder Ettie M 221-5198        |
| 4 Honeycutt Jo Ann 842-1499      |
| 5 + Thomas Wayna 849 0214        |
| 6 Jones Wm H 421-5127            |
| 7 Bendercook Ron                 |
| 8 Stephens Kathy                 |
| 9 Frazier Donald K 221-2395      |
| 835 Richards Wm F 221-3498       |
| Creason Walter Mrs 221-3892      |
| KNOX INTERSECTS                  |
| 1000 Crockett Clyde F ⊚ 221-8571 |
| 1001 ★ Detmer Nellie M 221-5195  |

1001 ★ Detmer Neme w 221-0100 Bsmt Vacant 1002 Kanabel Mary E Mrs ⊚ 842-9362 1003 ★ Shepard Ruby ⊚ 842-2748 1004 ★ Woody Dorothy Mrs 1004 ★ Woody Dorothy Mrs

1005 Apartments
1 ★ Russell Ruth 842-8453
2 Vacant

1006 Parsons Clarence E © 221-3525
1007 Funkhouser Tom A © 842-0352
1008 Williamson Gwendoln H Mrs © 842-6936
1009 Mead Alva R ⊚



2525 Gillham Rd. 1509 S. Noland Rd.

# **AUTOMOBILE CLUB OF MISSOURI**

# SERVICE BUREAU CORPORATION A SUBSIDIARY OF IBM DATA PROCESSING SERVICES In Street Kansas City, Missouri Tel. PLaza 3-214

# Company Lumber Tamm

# CENTRAL BANK of Kansas City, Mo.

**3030 TRUMAN ROAD** 

TEL. HUmboldt 3-1210

|  | _ |
|--|---|
| 19TH ST WCONTD   |   |
| 1911 S1 W-CUNITY  106 FRANCO MANUFACTURING CO WHSE HAI-3634 GUARANTEED PARTS CO INC WHSE HAI-3634 KANSAS CITY WAREHOUSE SERVICE CO HAI-3634 MC CORD CORP WHSE HAI-3634 108 SWETNAM & GRIER ILLUSTRATIVE PHOTOGRAPHY COML PHOTOGRAPHY HAI-6484 110 K C WAREHOUSE SERVICE CO |   |
| WHSE HAI-3634 KANSAS CITY WAREHOUSE SERVICE CO HAI-3634 MC CORD CORP WHSE HAI-3634   |   |
| 108 SWETNAM & GRIER ILLUSTRATIVE PHOTOGRAPHY COML PHOTOGRAPHY HA1-6484   |   |
| 110 K C WAREHOUSE SERVICE CO<br>WHSE HA1-3634<br>111 VACANT  |   |
| WYANDOTTE INTERSECTS 202 VACANT  |   |
| 208 FEDERAL LETTER CO INC<br>LETTER SERV HAI-5164  |   |
| WHOL RETAIL FLOUR SUPPLIES GRI-1511 211 KANSAS CITY WELDING & MACHINE WORKS HAI-540B 215 CITY FIRE DEPT STA NO 3   |   |
| CENTRAL INTERSECTS   |   |
| 311 ANDERSON H F ENGRAVING CO<br>HAI-1111<br>BROADWAY INTERSECTS   |   |
|  |   |
| (NOT OPEN BET BROADWAY STAND LIBERTY ST)ALLEN ST INTERSECTSLIBERTY ST INTERSECTSWYOMING ST INTERSECTS(NOT OPEN BET GENESSE ST(NOT OPEN BET GENESSE STSTATE LINE INTERSECTS   |   |
| WYOMING ST INTERSECTSGENESEE ST INTERSECTS(NOT OPEN BET GENESEE ST   |   |
| STATE LINE INTERSECTS  |   |
| 19TH ST TER E -FROM 1901<br>WOODLAND AV EAST   |   |
| ZIP CODE 64127<br>BROOKLYN AV INTERSECTS<br>2100 STANDARD LINEN SUPPLY   |   |
| HU3-6680   |   |
| AGNES INTERSECTS<br>3005 MOORE EARLINE CH1-8421<br>3007 KEITH PHILIP J   |   |
| CH1+6365   |   |
| 3012 VACANT  |   |
| 3014 MAYES IDA L MRS BE1-3655<br>MC CLENDON CLARA MRS<br>HU3-B824<br>3015 VACANT   |   |
| 3023 SEALS ROBT K • CH1-5936<br>3025 VACANT  |   |
| WALROND AV INTERSECTS<br>3101 MC CALLOP LEON ● HU3-7565<br>3102 HARRISON ELIZ HU3-3898<br>3103 CHARLES E T ● CH1-5594  | - |
| 3108 LUMPKINS WILL • HU3-8046  |   |
| 3110 EVANS RUBY L MRS • 3111 MATTHEWS WILLIE • BE1-3897 3117 VACANT 3119 MACK RUBY MRS •   |   |
|  |   |
| 3120 DAVIS OPHELIA MRS 6<br>BEL-1420<br>3122 GRIFFIN JOHNNY HU3-1535<br>3126 VACANT<br>COLLEGE AV INTERSECTS   |   |
| 271  |   |
| 3303 VACANT<br>3307 VACANT<br>3309 GRAY PEARL MRS<br>3310 COATS ELLEN MRS • CH1-4460   |   |
| 3311 BEASLEY LEE • HU3-0340<br>3312 MC NEAL ONITA MRS BE1-1231   |   |
| 3314 GRANGER ROBT<br>3315 VACANT<br>3316 KITCHEN MABLE H ● BE1-2932<br>DAVIS ELMAL MRS BE1-2932<br>3317 TIGER ROSALIE MRS  |   |
| 3317 TIGER ROSALIE MRS 3318 ANTWINE LUGENIA MRS  BE1-6467  |   |
| 3316 ANTWINE LUGENIA MRS • BEI-6467 3319 WILLIAMS ROSELLE MRS 3320 HAYSLETT WM T CH1-4051 3321 LANDON B LOUISE MRS •   |   |
| 3322 NOCILLA EMMANUEL •  |   |
| 3326 NU RETURN   |   |
| 3327 WELLS M BEATRICE MRS • CHI-3134 3328 MC CULLOUGH ANN M MRS • 3329 REED ARWILDA HU3-1053INDIANA AV INTERSECTS  |   |
| 70 TATE AV INTERSECTS  |   |
| 19TH ST TER W -FROM 1920<br>WYANDOTTE WEST<br>ZIP CODE 64108   |   |
| ZIP CODE 64108 209 KANSAS CITY MANTEL & TILE CO TILE CONTR VI2-2338 210 COLONIAL FIXTURE CO INC CABINET MAKERS VI2-0177  |   |
| 215 VACANT<br>217 GENERAL DIAPER SERVICE   |   |
| VI2-6336 218 VETERINARY LABORATORIES INC VI2-0114CENTRAL INTERSECTS  |   |
| CENTRAL INTERSECTSBROADWAY INTERSECTS  |   |

20TH AV E (NORTH KANSAS CITY)-FROM 2000 BURLINGTON EAST

EAST

---ZIP CODE 64116
---BUCHANAN INTERSECTS
---CLAY INTERSECTS
216 ART'S PACKAGE LIQUOR STORE
BA1-0010
218 PERRY'S TAVERN GR1-8715
222 VACANT
--SWIFT INTERSECTS
---(NOT OPEN BY SWIFT)
---ZIP CODE 64116
---NODAWAY INTERSECTS
---OZARK INTERSECTS (NOT OPEN)

Control of the Control of the Control of the

| AD         | MEMBI  | ER F.D.I.C.   |
|------------|--|---|
|            |  | 32  |
|            | QUEBEC INTERSECTS (NOT OPEN)RIPLEY INTERSECTS (NOT OPEN)   | 3602 VACANT<br>  3603 WHITE FRANK HU3-4137<br>  3604 REYNOLDS JOE L   |
| 34         | 20TH AV W (NORTH KANSAS<br>CITY)-FROM 2000 BURLINGTON<br>WEST  | 3605 DAVIS JESSE CH1-4025<br>3606 MOSLEY CORA E MRS •<br>BE1-7510<br>3607 VACANT<br>3609 FARR SADIE L MRS •     |
| Y<br>84    | ZIP CODE 64114   | BE1-5951MONROE AV INTERSECTS  |
|            | 20TH ST E -FROM 2000 MAIN EAST   | CLEVELAND AV INTERSECTSMERSINGTON AV INTERSECTS   |
| 39         | ZIP CODE 64108<br>2 HEREFORD HOUSE RESTR VI2-1080<br>WALNUT INTERSECTS   | MYRTLE AV INTERSECTSNORTON AV INTERSECTSJACKSON AV INTERSECTS 4203 VACANT 4209 WHITTINGTON JACK                 |
| со         | 100 ANHEUSER-BUSCH INC DIV OFC VI2-9533 ANHEUSER-BUSCH INC BEER DISTR VI2-4177GRAND AV INTERSECTS  | 4217 BILLINGS BERTHA A MRS 4219 WILHELM REBA 0 BE1-2322 4221 LOCKE ROBT D WRITER 0 CH1-3867SPRUCE AV INTERSECTS |
|            | 215 CAPITAL SERVICES INC OFC 50  | 4306 BLAU LEONIDE MRS • CH1+2192  |
| )          | EQUIP HA1-0123 CLUNE ROBT E LEASE BROKER HA1-0123MC GEE ST TREWY INTERSECTS  | 4310 JACKSON JOHN F • BE1-4292<br>4311 MOBERLY LUCILLE M MRS •<br>CH1-5826<br>4315 NO RETURN                    |
| 99         | OAK INTERSECTS   | KENSINGTON AV INTERSECTS<br>4400 RIDDLE GORMAN • HU3-3797<br>4401 BOLING BILL<br>4403 VACANT                    |
|            | 401 VACANTLOCUST ST INTERSECTSCHERRY ST INTERSECTS   | 4405 LINDSEY JUANITA MRS • CH1-3291 4407 BRAIUCA VICTOR F • HU3-3399  |
|            | TRACY AV INTERSECTS  | 4408 KANG JUNG<br>4409 THIEMER EVERETT W •<br>HU3-8223  |
| 46         | (NOT OPEN BET TRACY AV ANDBROOKLYN AV)   | 4411 DIELS EDITH MRS 6 BE1-5215<br>4415 LOVAELL ANN L MRS 6<br>4417 STRAHAN SAML P 6 CH1-2901                   |
|            | 2202 EVANS JAMES R BE1-5775 146<br>2204 WILSON JAMES L BE1-5221<br>2206 STEWART HAMPTON D JR<br>2208 STOVALL AUDITE BE1-8704<br>WALLACE EVA A MRS CH1-7716   | CYPRESS ST INTERSECTS 4510 OVERMAN ETTA M MRS 6 BE1-5450 4511 SMITH JACK A 6 CHI-1890                           |
|            |  | 4511 SMITH JACK A • CH1-1890<br>4512 HICKS CARL R HU3-3276<br>4513 SIMPSON VIRGIL H •<br>BE1-4695               |
| 269        | PARK AV INTERSECTS<br>2306 VACANT<br>2308 VACANT   | 4514 ATW 1D IRA R • CH1-9836<br>4515 CRU /LEY JERRY D •<br>CH1-8272   |
|            | 2309 TOWNSELL MABEL MRS • BE1-9040OLIVE INTERSECTS   | 4516 WILLIAMS WM M 6<br>4517 MILLS LEE JR<br>4517% ELLISON CHARLES L  |
| 3 1        | 2411 EWIN LALLNETTEWABASH AV INTERSECTS 2503 VACANT 2509 JONES JOHN E JONES CURTIS C   | 4519 HINKEN HARRY M HU3-6445<br>4519% CREEDS WILBURN W BE1-3519   |
| 5          | JONES CURTIS C<br>2515 BAUSBY MYRTLE MRS HU3-2137<br>2517 LOCKETT BETTY J  | ELMWOOD AV INTERSECTS 4604 VERNON PANSY P MRS • BEI-8371LAWN AV INTERSECTS                                      |
|            | PROSPECT AV INTERSECTS(NOT OPEN BET PROSPECT AVAND AGNES AV) 3003 BRIDGES JAMES E CH1-6755   | 4701 CONNELY'S SELF SERVICE<br>MARKET GRO BE1-6752<br>4703 OGLE JOHN  |
| 5          | BE1-5620   | 4712 MC DOUGAL FLOYD L • HU3-2991LISTER AV INTERSECTS   |
|            | 3006 ABERCROMBIE JAMES BE1-8491<br>3007 BROOKS EVERETT •   | 4801 VACANT<br>4803 VACANT<br>4807 BRANDENBURG VIRGIL L •<br>CHI-9681   |
|            | 3009 ANDERSON COURTNEY L • CHI-8579 3011 VACANT 3013 FREYERMUTH ELSIE MRS •  | 4809 RIDDLE DOYLE G • HU3-3336<br>4811 VACANT<br>4815 WOOD F LERDY • BE1-5504                                   |
| 97         | BE1-5801<br>3015 GARNER RUBY MRS • CH1-7394<br>3016 VACANT   | 4817 RINKENBAUGH ROGER K • HU3-2321<br>4900 BRUBECK ALF D • CH1-1322<br>4902 LAMB WM                            |
|            | 3017 NO RETURN 3018 LARS BARBARA P 3019 BUSSEY ROBT D • CH1-7493 3020 TURNLEY MARJORIE MRS •   | 4904 REED DONALD B<br>4906 HOLDER CLAUDIA MRS •<br>4907 EUREKA DRESS SHOP CH1-2184                              |
|            | 3021 STRONG LAWRENCE J • HU3-4672 3022 BANKS WILLIE M MRS  | ARBUCKLE FLORENCE MRS • CHI-2184 4911 DELPH GLADYS I MRS • 4915 HUMPHREY ANNA M MRS •                           |
| 71         | BE1-0063   | BE1-3796<br>POPLAR AV INTERSECTS<br>4920 SINK WM H ♥ BE1-7264   |
| 60<br>31   | 3032 REEVES CLED HU3-0936<br>WALROND AV INTERSECTS<br>3200 NO RETURN   | 4925 BINGHAM TONY E HU3-5286<br>4927 MURPHY ROY<br>4929 HEDGES WM R • BE1-1515                                  |
|            | 3201 HARRIS BARBARA J MRS<br>3202 BYERS ARSBY • HU3-3215<br>3203 WILLIAMS VIRGINIA MRS<br>BEI-4157   | 4933 MORITZ JEROLD<br>4937 BRADBURY OLGA J MRS •<br>CH1-5171<br>4943 FORTUNE WM E • BE1-6617                    |
| 32<br>2    | WILLIAMS GINA 3204 LACY JAMES W ● CH1-6538 3205 BRADLEY GERNARD  | BRIGHTON AV INTERSECTS  |
|            | 3206 JONES CHESTER A BE1-3222<br>3207 THOMAS HENRY C<br>3208 VACANT  | OUINCY AV INTERSECTS 5103 CALVERT LARRY E CH1-0274DENVER AV INTERSECTS 520 PUBLIC LIBRARY (EAST BR) BE1-5481    |
|            | 3210 BEARD GENTRY • CH1-9149 3211 GREEN EATHYL MRS 3212 DAVIS HARRY L • HU3-1127 3213 WOODARD MARY A MRS •   | S VAN BRUNT BLVD INTERSECTSHARDESTY AV INTERSECTSDRURY AV INTERSECTS(NOT OPEN)                                  |
|            | HU3-3570  3215 GRIDDINE NADINE MRS  HU3-4108   | 5502 MOULDER DONALD(NOT OPEN BET % BLK EASTOF DRURY AV AND BLUE RIVER)OF AKLEY AV INTERSECTS                    |
|            | 3217 GRIDDINE SAML T • CH1-7693<br>3218 VACANT<br>JOHNSON MARTINE MRS  | OAKLEY AV INTERSECTS(NOT OPEN)  |
|            | BE1-1489<br>3219 CUNNINGHAM JASPER L<br>BE1-1415<br>3220 TAPP MARY MRS   | TOPPING AV INTERSECTS(NOT OPEN)   |
| 39         | 3220 TAPP MARY MRS BRANDON ALONZOCOLLEGE AV INTERSECTS   | NEWTON AV ENDS(NOT OPEN)EWING AV INTERSECTSCAMBRIDGE AV ENDS  |
|            | 271<br>3301 MC FADDEN WM D • HU3-6181<br>3302 VACANT   | (NOT OPEN)BLUE RIVER CROSSES  |
|            | 3305 MORRIS ROBT H • HU3-4096<br>3306 MITCHELL THELMA MRS •<br>3306% COLE PAUL A HU3-0071  | 35<br>20TH ST W -FROM 2001 MAIN WEST  |
| 1C         | 3306% COLE PAUL A HU3-0071<br>3307 JENKINS ULYSSES MU3-5143<br>BSMT SHAMP RODSEVELT 231-2318<br>3309 FINDLEY JOHN L @ CH1-6914<br>3310 JONES MYRA D HU3-0731 | ZIP CODE 64108  |
|            | DUMAS BIRDIE D BE1-2072<br>3312 NOLEN THOS J ● BE1-6044<br>3315 SUBER WILLIF I ●   | BALTIMORE INTERSECTS<br>117 HALLMARK CARDS WHSE   |
| . <u> </u> | 3316 NAPIER WM HAULER HU3-1036<br>REAR VACANT<br>3316% VACANT<br>3317 VACANT   | WYANDOTTE INTERSECTSSOUTHWEST BLVD INTERSECTS   |
|            | 3324 HOLLOWELL SADIE • BE1~4632<br>CLARK MATTIE<br>3327 VACANT   | 222 MIDWEST CREAMERY & DAIRY<br>SUPPLY CO HAI-1177<br>CENTRAL INTERSECTS<br>300 CURT'S AUTO SERVICE             |
|            | 3328 OWENS OZELL MRS CH1-8594<br>3329 GODWIN ROENA MRS •<br>CH1-7995   | VI2-0313 310 ZAHNER MFG CO KITCHEN UTENSILS HAI-7545  |
|            | 3330 ADAMS MARGIE H MRS •<br>CH1-6385<br>INDIANA AV INTERSECTS   | 316 ZAHNER MANUFACTURING CO (FCTY)BROADWAY INTERSECTS   |
|            | BALES AV INTERSECTSASKEW AV INTERSECTS   | 414 KANSAS CITY ASSN FOR THE<br>BLIND HA1-5056  |
|            | 3600 FAULKNER FAITH MRS • HU3-1905   | 418 MODRE BETTY J MRS BA1-0006<br>420 VACANT  |
|            |  |   |

```
424 THOMPSON LILY M MRS

HA1-5273

---WASHINGTON INTERSECTS
500 VACANT
502 VACANT
504 VACANT
506 GONZALEZ JESUS U
508 VACANT
510 VACANT
512 PRESSLEY PAUL
514 VACANT
514 VACANT
516 VACANT
                                                                                                                                                                                                           9:
---MADISON AV INTERSECTS
---WEST PENNWAY ST INTERSECTS
---BELLEVIEW AV INTERSECTS
---(NOT OPEN TO TRAFFIC BET
---BELLEVIEW AV AND JARBOE)
---JARBOE AV INTERSECTS
900 EDCOR SAFETY EQUIIPMENT CO
BAI-7680
                                                                                                                                                                                                        ---HOLLY INTERSECTS
1201 MEAD ROBT R • GR1-4159
1203 KRANTZ CARL • HA1-5148
1205 WODDARD KENNETH 474-9224
1207 TAPIA PETE •
1209 KASSACK JAMES
1210 BRAIN W JOHN
1211 NARANJO LOUIS •
1212 PIPER A CHARLES
1213 CASTRO ANTHONY
1214 RIVERA LOUIS R •
1215 RANGEL CONSUELO • BA1-8736
1217 CORTEZ JULIO JR • HA1-7832
1219 STRAHL J EDW
1221 ARCHULETA ALFRED 221-1025
1223 MORA RAFAEL GR1-7136
                                                                                                                                                                                                          20TH ST TER E -FROM 201 AGNES
AV EAST
                                                                                                                                                                                                     201 H ST TER E -FROM 201 AGNES
AV EAST

--ZIP CODE 64127
3002 SCHWITZER MARGT •
3008 ISOM SUSIE F • CH1-5161
3009 BRYANT ERIE B MRS •
CH1-4033
3012 LANE IDA B MRS • HU3-9180
TITTLE GEO JR CH1-3702
3014 CREER DAVID • BE1-5408
3015 SOIL JOHN H • CH1-3423
3016 VACANT
3017 MALONE DANIEL F • HU3-8174
3018 BUFORD FRANK • BE1-5573
3019 MC COMBS BESSIE MRS •
CH1-6219
3022 WORLEY FARIS BE1-5806
3023 VACANT
3024 CARROLL DAVID L • CH1-9666
3025 PENISTON ERNESTINE S REV
BE1-7317
3027 NANCE JAMES B • CH1-6160
3038 FOSTER ROBBIE MRS •
CH1-2491
WILCOM ELMED A • RE1-1270
                                                                                                                                                                                                   3303 MORRIS ELLA MRS HU3-4006

3301 VACANT
3303 PATTON JEANNETTE MRS
CHI-6141
3305 LONGMYER ERA MRS HU3-0614
3315 STUCKEY LORENA E MRS •
HU3-1745
3317 REYNOLDS NETTIE M
3318 CLEMMONS EMMA MRS
3319 YOUNG JOSH C • HU3-2082
3321 LORPY ROBERT E • CHI-6675
3326 HUDSON TYREE R • HU3-7652
3330 THOMAS CORENE MRS 241-6697
JONES JOSEPH HU3-6218
---INDIANA AV INTERSECTS
---(NOT OPEN BET INDIANA AV
---AND JACKSON AV)
                                                                                                                                                                                                    192
4200 KREGLINGEN EUGENE 
4201 JOHNSON FRANK S CH1-4081
4204 HUMPHREY WM • CH1-3288
4205 VACANT
4207 VACANT
4208 WELLS CARL
                                                                                                                                                                                                    20TH ST TER W -FROM 2010 HOLLY WEST
                                                                                                                                                                                               414 KANSAS CITY ASSN FOR THE
BLIND HA1-5056
418 MOORE BETTY J MRS BA1-0006
420 VACANT
```



BIBLES AND NEW TESTAMENTS

All Versions IMITATION LEATHER GENUINE LEATHER MOROCCO ZIPPERS

COLORS Red, White, Blue, Black, Brown, Maroon

MASONIC EASTERN STAR REBECCA PULPIT

BAPTIST **BOOK** STORE

1017-19 GRAND AVE. **Phone Victor** 2-3282

General Office 7110 WYANDOTTE JAckson 3-5090

n 3-5090 City, JAckson Kansas C

ndotte, Tel. J wift, North k 1-4730 Wyando and Swif GRand 1 RDS:

ETAIL

X



### O. T. CLEMONS REALTY CO.

— Complete Realtist Service —

Tel. WAbash 1-59<u>72</u>

19TH ST TERRACE—Contd 3024 Murray Bobbie Mrs Φ Δ CH 1-4321 3025 Fowler Leonard R Φ Δ BE 1-3330 Walrond av intersects

Walrond av interse 3101 McCallop Leon © 3102 Gray Jessle M Mrs © 3 DE 1-4685 3103 Sims Herbert B © 3107 Charles Jas Δ CH 1-5594 Charles Elza T 3108 Staples Arth © Δ CH 1-1143 3109 Vacant 3110 Evans Ruby L Mrs © Δ DE 1-5444 3111 Hunter J B © Δ DE 1-3897 3117 McKenzie Chas Ith Emma R © Δ HU 3-3657 3119 Mack Ruby Mrs © Δ DE 1-65-

Ith Emma R ⊕ △ HU 3-3657

3119 Mack Ruby Mrs ⊕ △ BE 1-6545

3120 Davis Corie ⊚ △ BE 1-1420
Rowe Emino △ BE 1-7301

3122 Waltoh Etta M Mrs ⊕
△ △ CH 1-3898

3126 Williams Bessle Mrs ⊕
△ HU 3-4169

College av intersects

3303 Gregory Edw U △ BE 1-0498

3307 Vacant

3309 Jones Betty Mrs ⊕
3310 Coats Albert B ⊕ △ CH 1-4460

3311 Sparkman Otls △ HU 3-0340
Warren Henry A

3312 Vacant

Δ BE 1-6467
3319 Taylor Chas R ⊕ Λ HU 3-5922
3320 McFarland Ella M
Hayslett Wm T
3321 Landon Louise ⊕ Λ CH 1-2964
3322 Nocilla Emanuel ⊕ Λ CH 1-2340
3323 Chamberlain Mosie Λ BE 1-3525
3323a Jordan Oble
3324 Rector Eug ⊕ Λ CH 1-5803
3326 Williams Lorraine Mrs ⊕
Λ HU 3-3397

3327 Smith Jasper D & A HU 3-2969
328 Terry Edgar A @ A BE 1-5609
3329 Shurmon Melvina A Mrs
A CH 1-7379
Indiana av intersects

39

19TH ST TERRACE W —From 1920
Wyandotte west te Broadway (formerly Goodrich pi)
209 United Upholstered Furniture
Co Δ BA 1-7687
210 Colonia Fixture Co Inc cabt mkrs
Δ VI 2-0177 Δ VI 2-0243
215 Central Brass Works & Commercial Refrigeration
Δ HA 1-0649
217 General Diaper Serv Δ VI 2-6336
218 Veterinary Laboratories Inc
Δ VI 2-0114
Central intersects
308 Hudson Truck Service
Δ VI 2-5299
Broadway intersects

20TH E — From 2000 Main east to Blue River (not open between Cherry and Tracy av, between Tracy av and Brooklyn av, between Prospect av and Agnes av and between 1/2 block east of Drury av and Blue River)

Walnut intersects

215 Gate City Petroleum Cofuel oil A HA 1-4210
215 Service Heating CoA HA 1-4210
Pyramid Petroleum CoA VI 2-1072
McGee St trfwy intersects

Oak intersects

GR 1-0300 Locust intersects Cherry Intersects (Not open between Cherry and Tracy av) 122

Tracy av intersects

cor National Paper box Co Inc Δ HA 1-4530 (Not open between Tracy av and Brooklyn av) 146

2403 Steiner Brunswick D (1) Vacant

2411 Vacant

Wabash av intersects

253 Short David W Rev

A CH 1-4668

2509 Williams Willie
Eubanks Virginia Mrs

2515 Tate Louis L

2517 Upshaw Eddie

2517 Upshaw Eddle

Prospect av intersects
(Not open bet Prospect av and Agnes av)

Agnes av intersects
3003 Bridges Jas E @ A CH 1-6755
3005 Turner Janie Mrs A BE 1-5620
3006 Abercromble Audrey L Mrs @
A CH 1-5396
3007 Lister Rose Mrs @
A CH 1-5805
3008 Burton Eddle @ contr
A BE 1-0732
3009 Anderson Courtney L @
A CH 1-7915
3011 Parker John M @
3013 Freyermuth Elste Mrs @
A BE 1-5801
3014 Jenkins Nellie B Mrs @
3015 Garner Melvin @ A CH 1-7394
Jenkins Nellie B Mrs @
3015 Garner Melvin @ A CH 1-7394
3017 Sabrin Wilbert M @
3018 Thomas Andrew @ A HU 3-1400
3019 Johnson Mattle M Mrs @
3020 Tunley Jas W @ A HU 3-6900
3021 Strong Lawrence J @
3020 A CH 1-5908
Roberts Theo A CH 1-5734
3023 Ashley Morris @
3024 Vacant
3026 Washington Frank L @
A BE 1-0063
Walf Henry L
3201 Herring Melha Mrs
Walfond av intersects
3200 Wolff Henry L

3024 Vacant

Washington Frank L 

A BE 1-0063

Washington Frank L 

Walrond av intersects

3200 Wolff Henry L

3201 Herring Melba Mrs

3202 Byers Arsby 

A HU 3-3215

3203 Moss F L

3204 Hasley Robt 

A CH 1-1437

Lee Alberta Mrs

3205 Milligan Mary Mrs

A CH 1-1437

Lee Alberta Mrs

3206 Williams Stella B Mrs

Morris Chestine

3208 Guess Savannah 

A CH 1-6801

3210 Beard Gentry 

A CH 1-9749

3211 McCail Anna M Mrs

A HU 3-8177

3212 Daris Harry L 

A HU 3-1457

3212 Daris Harry L 

A HU 3-1457

3217 Gridden Sami T 

A CH 1-7893

3218 Boyd Georgia M Mrs

A HU 3-4096

Jameson Aaron

3219 Yocum Lula Mrs 

A CH 1-6559

3220 Brandon Alonzo 

A CH 1-6559

3301 McFadden Wm D

A CH 1-6559

3302 Haynes Thes 

A CH 3-6181

3302 Haynes Thes 

Morris Robt H 

A BE 1-8153

Mitchell Nathan 

A BE 1-7873

3307 Jenkin Clivses 

Mitchell Nathan 

A BE 1-1376

3311 Chambers Julia A HU 3-3618

McDowell Willie 

A BE 1-1375

3312 Nolen Thos J 

A A HU 3-8151

3313 Asthord P V 

A A HU 3-8617

3313 Asthord P V 

A A HU 3-8617

3314 Ammons Curtis

A HU 3-9647

Cleveland av intersects
Mersington av intersects
Myrtie av intersects
Norton av intersects
Jackson av intersects

4203 Chartier Geo © 4209 Vacant 4217 Wilhelm Raymond E © Δ HU 3-3952

Δ CH 1-7261
4417 Straham Saml P ⊕ Δ CH 1-2901
Cypress av intersects
4510 Overman Etta M Mrs ⊕
Δ BE 1-5450
4511 Smith Jack A ⊕ Δ CH 1-1890
4512 Thompson T Earl ⊕ Δ HU 3-6057
4513 Hughes Paul L ⊕
Δ BE 1-3021

à BE 1-302Ĭ
4514 Atwood Ira R @ Λ CH 1-9836
4515 Crumpley Joe W @ Λ CH 1-8272
4516 Williams Wm M @
4517 McLaughlin Margt Mrs
Λ HU 3-7780
4517√2Nelson Marjorle M Mrs
Λ HU 3-8958
Spickler Ray L jr
Λ CH 1-0075
4519 Hinken Harry M Λ HU 3-6445
Elmwood av intersects

224

Elmwood av intersects
4604 Vernon Chas W @ Δ BE 1-8371
Lawn av intersects
Δ BE 1-6752
4703 Geren Michl A Δ HU 3-0629
4712 McDougal Floyd L @
Δ HU 3-2991
Lister av intersects

↑ CH 1-2541
4902 Vacant
4904 Fincher Lyle E ↑ CH 1-4407
4906 Holder Claudie Mrs ⊚
↑ CH 1-3881
4907 Eureka Dress Shop
↑ CH 1-2184
Arbuckle Florence Mrs ⊚
↑ CH 1-2184
4911 Delph Gladys I ⊚ ↑ CH 1-7165
4915 Vacant

Popular av Intersects

as 2206 E. 31st

5220 Public Library (East br)

\$\triangle \text{BE 1-5481}\$

\$\triangle \text{VanBrunt blvd intersects}\$

\$\triangle \text{Mardesty av intersects}\$

Drury av intersects (not open)

5502 Davis Edwin W \( \text{M} \text{AE 1-3211}\$

(Not open bet \( \text{V} \text{-2 blk east of} \)

Drury av and Blue River)

Oakley av intersects (not open)

All the state of the state

20TH W — From 2001 Main west Mercier (not open to traffic Belleview av and Jarboe)

Baltimore intersects
Wyandotte intersects
117 Lee H D Co Inc overall mfrs
A HA 1-4568

Wyandotte intersects
Southwest blvd intersects
222 Midwest Creamery & Dairy
Supply Co A HA 1-1177
300 Curt's Auto Service
A VI 2-0313
310 Zahner Mig Co ofe kitchen
utensils A HA 1-7545
311 Vacant

11 Vacant
11 Vacant
11 Vacant
11 Vacant
11 Vacant
11 Vacant
11 Vacant
11 Vacant
11 Vacant
11 Vacant
11 Vacant
11 Vacant
11 Vacant
11 Vacant
11 Vacant
11 Vacant
11 Vacant
11 Vacant
11 Vacant
11 Vacant
11 Vacant
11 Vacant
11 Vacant
11 Vacant
11 Vacant
11 Vacant
11 Vacant
11 Vacant
11 Vacant
11 Vacant
11 Vacant
11 Vacant
11 Vacant
11 Vacant
11 Vacant
11 Vacant
11 Vacant
11 Vacant
11 Vacant
11 Vacant
11 Vacant
11 Vacant
11 Vacant
11 Vacant
11 Vacant
11 Vacant
11 Vacant
11 Vacant
11 Vacant
11 Vacant
11 Vacant
11 Vacant
11 Vacant
11 Vacant
11 Vacant
11 Vacant
11 Vacant
11 Vacant
11 Vacant
11 Vacant
11 Vacant
11 Vacant
11 Vacant
11 Vacant
11 Vacant
11 Vacant
11 Vacant
11 Vacant
11 Vacant
11 Vacant
11 Vacant
11 Vacant
11 Vacant
11 Vacant
11 Vacant
11 Vacant
11 Vacant
11 Vacant
11 Vacant
11 Vacant
11 Vacant
11 Vacant
11 Vacant
11 Vacant
11 Vacant
11 Vacant
11 Vacant
11 Vacant
11 Vacant
11 Vacant
11 Vacant
11 Vacant
11 Vacant
11 Vacant
11 Vacant
11 Vacant
11 Vacant
11 Vacant
11 Vacant
11 Vacant
11 Vacant
11 Vacant
11 Vacant
11 Vacant
11 Vacant
11 Vacant
11 Vacant
11 Vacant
11 Vacant
11 Vacant
11 Vacant
11 Vacant
11 Vacant
11 Vacant
11 Vacant
11 Vacant
11 Vacant
11 Vacant
11 Vacant
11 Vacant
11 Vacant
11 Vacant
11 Vacant
11 Vacant
11 Vacant
11 Vacant
11 Vacant
11 Vacant
11 Vacant
11 Vacant
11 Vacant
11 Vacant
11 Vacant
11 Vacant
11 Vacant
11 Vacant
11 Vacant
11 Vacant
11 Vacant
11 Vacant
11 Vacant
11 Vacant
11 Vacant
11 Vacant
11 Vacant
11 Vacant
11 Vacant
11 Vacant
11 Vacant
11 Vacant
11 Vacant
11 Vacant
11 Vacant
11 Vacant
11 Vacant
11 Vacant
11 Vacant
11 Vacant
11 Vacant
11 Vacant
11 Vacant
11 Vacant
11 Vacant
11 Vacant
11 Vacant
11 Vacant
11 Vacant
11 Vacant
11 Vacant
11 Vacant
11 Vacant
11 Vacant
11 Vacant
11 Vacant
11 Vacant
11 Vacant
11 Vacant
11 Vacant
11 Vacant
11 Vacant
11 Vacant
11 Vacant
11 Vacant
11 Vacant
11 Vacant
11 Vacant
11 Vacant
11 Vacant
11 Vacant
11 Vacant
11 Vacant
11 Vacant
11 Vacant
11 Vacant
11 Vacant
11 Vacant
11 Vacant
11 Vacant
11 Vacant
11 Vacant
11 Vacant
11 Vacant
11 Vacant
11 Vacant
11 Vac

| Sinch | State | Min | Sinch | Min | Min

Pennsylvania av Intersects 615 Garcia Manuel

615 Garcia Manuel

711 Vargas Jennie △ HA 1.8455

713 Goodson John H ⊕ △ HA 1.3296

715 Esquivel Bias ∅ △ HA 1.1492

717 Lopez Erie ⊚ △ GR 1.6944

719 Rudy's Confectionery

Koch Mary Mrs △ HA 1.7527

Summit intersects

93

Madison av intersects
West Pennway intersects
Belleview av intersects
(Not open to traffic between
Belleview av and Jarboe)
Jarboe av intersects

20TH ST TERRACE E — From 201
Agnes av east beyond Jackson av (net open between Indiana av and Jackson av)
3002 Schwitzer Margt ⑤
3008 Isom Suste F ⑥ Δ CH 1-5161
3009 Bryant Alonzo L ⑥ Δ CH 1-4033
3012 Lane Harvey ⑥ Δ HU 3-0091
Davis Suste Mrs
3014 Creer David ⑥ Δ BE 1-5408
Smith Carlin Δ BE 1-5057
3018 Hamlett Luther E
3017 Malone Dani F ⑥ Δ CH 3-3583



# MERCANTILE BANK & TRUST CO.

Kansas City's Convenient Bank In the Heart of the Downtown Shopping District



AVE

BALTIMORE

# Hotel **LaSalle**

ON HIGHWAYS 40 AND 71 LINWOOD BLVD. AT HARRISON

"Kansas City's Largest Apt. Hotel"

Perfect Appointment for Resident or Transient Guests

Kensington av inte 4400 Nicholas M H @ 4401 ARex Frank M 4403 Graham Garland G 4405 AGarcia Henry 4407 Moody Eug 4408 ANelson Arth J 4408 APorbis Wallace R 4411 Gillette Hazel A 4415 Thomas Jas E 4417 Rogers Francis M @

4417 Rogers Francis M ®
Cypress av intersects
4510 \( \Delta\) Overman Edgar A
4511 \( \Delta\) Smith Jack A @
4512 \( \Delta\) Aindra Frank @
4513 \( \Delta\) Hugher Paul L
4514 Burgard Frank S
4515 \( \Canpbell\) Eva Mrs @
4516 Vacant
4517 \( \Leva\) Levaugh Wm C
4517 \( \Leva\) Awilliams Roy L
4519 \( \Delta\) Schaeffer E T & Sons gros
Schaeffer Thos E
4519 \( \Leva\) Vaughn Adolphus L
Elmwood av intersects

Elmwood av intersects Lawn av intersects

Hotel Service

\* **PHONE** LOgan 5262



#### A Complete Cleaning and Dyeing Service GARMENT AND FUR STORAGE

3600 TROOST AVE.

TEL VALENTINE 3232

| CLEANERS & DY  | ERS 1 3600 TROOST AV   |
|--|--|
| 20TH E—Contd   | 4604 George Eug E  |
| 2515 Locke Beulah T Mrs<br>2517 Jackson Evans T  | Lister av intersects 4701 Vacant   |
| Prospect av intersects Agnes av intersects   | 4703\Doswell Faye H Mrs confr<br>4705 Boswell Robt F barber                  |
| 3005 Bickel Anton  | 4801∆Williams Pearl Mrs ©  |
| 3006 Shannon Nellie T Mrs ©<br>3007ΔMays Creighton M ©   | 4807 Heinig Max @<br>4809 Porter W Gordon                                    |
| 3009 Pennington Audie  | 4811 Earl Henry L @  |
| 3009 Pennington Audie<br>3011 White Jas J @<br>3013 Mandeville Anna Mrs<br>3014 Moore Wm P @                                     | 4815∆Day Ernest H @<br>4817 Moore Elmer J                                    |
| 3014QMoore Wm P @<br>3015 Westmoreland Jesse L @   | AMoore Harold A<br>Chelsea av intersects                                     |
| 3015 Westmoreland Jesse L @<br>3016 Leonard Cecil M<br>3017 Downing Jennie Mrs @   | 4900 Weaver Homer P<br>4902 AHodges Jos G                                    |
| 3018 Binns Robt E<br>3019 Ferril Hiram O   | 4904⊅McFarland Hiram ◎   |
| 3021QPoush Clyde A   | 4906 Vacant<br>4907 Arbuckle Claude M ©                                      |
| 3021APoush Clyde A<br>3022ARiley Thos F ©<br>3023 Lodge John E   | Arbuckle Florence E Mrs<br>ΦEureka Dress Shop                                |
| 3024 Whetstine Nicholas M<br>3026 Taylor Lonnie ©  | 4911 Guillou Louis A   |
| Walrond av intersects  | 4915 Daniels Chas C<br>Poplar av intersects                                  |
| 3100 Wolff Henry L ©<br>3102 Berry Clarence B  | 4920 Jaggi Anna Mrs ◎<br>4925众Kirsch Herman J ◎                              |
| 3102 Berry Clarence B<br>3104△Bullis Anna M Mrs<br>2106 Hamburg John A   | 4927∆Hill Roy V ◎  |
| 3106 Hamburg John A<br>McReynolds Benj   | 4929 Vacant<br>4933∆Bradbury Harry   |
| Williams Chas E<br>Nicholas Benj jr<br>31104Nicholas Benj B @  | 4937 Gaw Leonard A   |
| 3110ANicholas Benj B @<br>3111ADuncan Muriel R Mrs mus   | 4943\Delta Seiff Harry L \( \text{\text{0}} \) <b>Brighton av intersects</b> |
| tchr<br>3112 Taylor Tete   | 5502∆Davis Hubert P ⊚  |
| 3113 Vacant<br>3115ASnyder Theo K  | 20TH W—From 2001 Main west<br>to Mercier                                     |
| 3117 Walrond Chas M<br>3118 Lalla Thos A   | Main intersects<br>5∆Davis Auto Body Repair                                  |
| 3120 O'Connell Wm J<br>Swank Randall W   | Co   |
| Wairond av intersects  | 14 Hite Florence L Mrs restr<br>18ΔMuzzy Marion S fill sta                   |
| College av intersects<br>3301 Warren Saml C<br>3305 Ocrews Silas S   | Baltimore intersects<br>se cor Wyandotte↓Lee H D                             |
| 3305ACrews Silas S<br>3306AWeedman Harvey A @  | Merc Co gro <b>Wyandotte intersects</b>                                      |
| 3306 A Weedman Harvey A © 3307 Vacant 3309 Purinton Roy L © 3309 ½ Jackson Roy W 3310 Sommerhauser Lena B                        | 201AK-B Supply Co bakers   |
| 3309 Furnton Roy L @<br>3309½ Jackson Roy W  | supplies Southwest blvd intersects   |
| 3310 Sommerhauser Lena B<br>rear Vacant  | 222-24APen-Jel Corp<br>Central intersects                                    |
| 3311 Burton Toy L<br>Workman Oscar A   | 300∆Twenty-Four Hour Service<br>Garage                                       |
| 3312∆Lawson Henry C  | 311 Lyle Dudley  |
| ∆Weinstein Louis   | McCoy Cleo Mrs<br>James Weldon H   |
| 3314 Riley Cyrus W<br>3315 Vacant  | 3114 Curtis Perry  |
| 3316\Delta Powell Florist Gladden Carrie E Mrs 3   | Pruitt Rosie Mrs<br>Dixon Clara<br>313 White Georgia Mrs                     |
| 3317 McNally Mary E Mrs @  | Strickland Arie Mrs  |
| Girolami Max T   | 316\Danner Mfg Co hotel equip factory  |
| Gladden Carrie E Mrs @ 3317 McNally Mary E Mrs @ 3324AGfrolami Diomede @ Girolami Max T 3327AWarner Milton 3328APascutti Mario @ | 318 Vacant<br>Broadway intersects  |
| 3329 Spencer Raymond ◎<br>3330△Brown Frank P ◎   | 412 Holden John pntr   |
| indiana av intersects  | 412½ Bolden Salina Mrs<br>414QWilliams Arth                                  |
| Bales av intersects<br>3500 Hendrix David D  | 416 Smith Eliz Mrs<br>Goza Homer D   |
| 3500 Hendrix David D<br>3540 Snyder Chris W @<br>Askew av intersects   | 418 Basey Amanda Mrs<br>420 Jones Odie                                       |
| 3600 Neal Jas O @  | 422 Shelby Paul S  |
| 3602 Dean Harry E<br>3603 Tripp Benj J   | 424 Barnes B C Washington intersects   |
| 3604△Burleson Kenneth T ⊚<br>3605 Vacant   | 500 Vacant   |
| 3606 Davis Jos   | 502∆Atkinson Jas G<br>504 Hale Geo H   |
| 3607 Vacant<br>3609 Grobman Barnett  | 506 Joy Frank<br>508 Ross J Belle Mrs<br>510 Nelson Fred                     |
| Monroe av intersects   | 510 Nelson Fred  |
| 3714 Cain Edw J<br>Cleveland av intersects   | 512 McKinstry Margt Mrs AMcKinstry David 514 Vacant                          |
| Mersington av intersects   | 514 Vacant<br>516 Hunt Glenn H   |
| Norton av intersects<br>Jackson av intersects  | 518 Vacant<br>Pennsylvania av intersects                                     |
| 4201 Sooter Mark gro<br>4203 Sooter Mark   | 600¢Penn Market gro  |
| 4209 Williamson Belle Mrs @  | 603 Vacant<br>604 Summers Perry A barber                                     |
| 4212 Fergueson Mamie Mrs<br>4217 Harned D Esten  | 605∆Fent Doris E Mrs<br>606∆Parrish Jos R                                    |
| 4219 Williamson Mary E Mrs<br>4221 Wood Lee O  | 607 Vacant   |
| Spruce av intersects   | 608 McCormick Margt Mrs<br>609 McMahan Edw J                                 |
| 4304∆Dutoit W Gale<br>4306∆Blau Wm M ⊚   | 610 Nale Sterling P  |
| 4310 Jackson Mary E Mrs @  | 611 Vacant<br>611b Schafer Harry F   |
| 4315ФSwan Paul P   | 612 Vacant<br>615AHoffman Jack gro   |
| Kensington av intersects   | 624 Maddock Hugh   |

| 4701 Vacant<br>4703ΔBoswell Faye H Mrs confr<br>4705 Boswell Robt F barber  | ı  |
|---|--|
| 4 (USA) DUSWELL PAYE II MIS CULLI   |  |
| 4005 December Dobt D bonbon   | ı  |
| 4801∆Williams Pearl Mrs ©   | L  |
| 4807 Hainig May @   | ı  |
| 4807 Heinig Max @<br>4809 Porter W Gordon   | ı  |
| 4809 Porter W Gordon<br>4811 Earl Henry L ◎<br>4815 Day Ernest H ◎  | 1  |
| 4815∆Day Ernest H @   | ı  |
| 4817 Moore Elmer J<br>AMoore Harold A   |  |
| AMoore Harold A   | 1  |
| Chelses av intersects   | 1  |
| 4900 Weaver Homer P   | ı  |
| 4902AHodges Jos G<br>4904AMcFarland Hiram ©   | t  |
|   | ŀ  |
| 4906 Vacant<br>4907 Arbuckle Claude M ©   | 1  |
| Arbuckle Florence E Mrs   | l  |
| AFuraka Dross Shop  | ı  |
| 4911 Guillou Louis A  | 1  |
| 4911 Guillou Louis A 4915 Daniels Chas C Poplar av intersects 4920 Jaggi Anna Mrs   | ١  |
| Poplar av intersects  | 1  |
| 4920 Jaggi Anna Mrs ©   | 1  |
| 4925AKirsch Herman J @  | L  |
| 4927∆Hill Roy V @<br>4929 Vacant  | ļ  |
| 4933 Abradbury Harry 4937 Gaw Leonard A 4943 ASeiff Harry L Brighton av intersects 5502 ADavis Hubert P   | 1  |
| 4937 Gaw Leonard A  | ı  |
| 4943∆Seiff Harry L @  | 1  |
| Brighton av intersects  | 1  |
| 5502∆Davis Hubert P ◎   | 1  |
|   | 1  |
| 20TH W-From 2001 Main west  | 1  |
| to Mercier  | 1  |
| Main Intersects   | 1  |
| 54Davis Auto Body Repair<br>Co  | 1  |
| 14 Hite Florence L Mrs restr  | İ  |
| 14 Hite Florence L Mrs restr<br>18∆Muzzy Marion S fill sta  | 1  |
| Baltimore intersects  | 1  |
| se cor WyandotteALee H D  | ı  |
| Merc Co gro<br>Wyandotte intersects   | 1  |
| Wyandotte intersects  | 1  |
| 2014K-B Supply Co bakers  | ł  |
| supplies  |  |
| Southwest blvd intersects<br>222-24\Delta Pen-Jel Corp  | ı  |
| Central intersects  | ı  |
| 300∆Twenty-Four Hour Service  | ı  |
| Garage  | ı  |
| 311 Lyle Dudley McCoy Cleo Mrs James Weldon H   | ı  |
| McCoy Cleo Mrs  | ı  |
| James Weldon H<br>311½ Curtis Perry<br>Pruitt Rosie Mrs   | 1  |
| 311 ½ Curtis Perry  | 1  |
| Pruitt Rosie Mrs  | 1  |
| Dixon Clara<br>313 White Georgia Mrs  | 1  |
| Strickland Arie Mrs   | 1  |
| 316AZahner Mfg Co hotel   | 1  |
| equip factory   | 1  |
| 318 Vacant  | 1  |
| Broadway intersects   | 1  |
| 412 Holden John pntr  | ı  |
|   |  |
| 412 1/2 Bolden Salina Mrs   | 1  |
| 414QWilliams Arth   | l  |
| 414QWilliams Arth<br>416 Smith Eliz Mrs   | -  |
| 414QWilliams Arth<br>416 Smith Eliz Mrs<br>Goza Homer D   |  |
| 414QWilliams Arth<br>416 Smith Eliz Mrs<br>Goza Homer D   | -  |
| 4140Williams Arth 416 Smith Eliz Mrs Goza Homer D 418 Basey Amanda Mrs 420 Jones Odie   |  |
| 4140Williams Arth 416 Smith Eliz Mrs Goza Homer D 418 Basey Amanda Mrs 420 Jones Odie   |  |
| 4140Williams Arth 416 Smith Eliz Mrs Goza Homer D 418 Basey Amanda Mrs 420 Jones Odie 422 Shelby Paul S 424 Barnes B C Washington intersects  |  |
| 4140Williams Arth 416 Smith Eliz Mrs Goza Homer D 418 Basey Amanda Mrs 420 Jones Odie 422 Shelby Paul S 424 Barnes B C Washington intersects 500 Vacant   |  |
| 4140Williams Arth 416 Smith Eliz Mrs Goza Homer D 418 Basey Amanda Mrs 420 Jones Odie 422 Shelby Paul S 424 Barnes B C Washington intersects 500 Vacant 5020Atkinson Jas G  |  |
| 4140Williams Arth 416 Smith Eliz Mrs Goza Homer D 418 Basey Amanda Mrs 420 Jones Odie 422 Shelby Paul S 424 Barnes B C Washington intersects 500 Vacant 5020Atkinson Jas G  |  |
| 4140Williams Arth 416 Smith Eliz Mrs Goza Homer D 418 Basey Amanda Mrs 420 Jones Odie 422 Shelby Paul S 424 Barnes B C Washington intersects 500 Vacant 5020Atkinson Jas G 504 Hale Geo H 506 Joy Frank   | The second secon |
| 4140Williams Arth 416 Smith Eliz Mrs Goza Homer D 418 Basey Amanda Mrs 420 Jones Odie 422 Shelby Paul S 424 Barnes B C Washington intersects 500 Vacant 5020Atkinson Jas G 504 Hale Geo H 506 Joy Frank 508 Ross J Belle Mrs  | And the second s |
| 4140Williams Arth 416 Smith Eliz Mrs Goza Homer D 418 Basey Amanda Mrs 420 Jones Odie 422 Shelby Paul S 424 Barnes B C Washington intersects 500 Vacant 5020Atkinson Jas G 504 Hale Geo H 506 Joy Frank 508 Ross J Belle Mrs 510 Nelson Fred  | Martin Committee of the |
| 414\(\Delta\) Williams Arth 416 Smith Eliz Mrs Goza Homer D 418 Basey Amanda Mrs 420 Jones Odie 422 Shelby Paul S 424 Barnes B C Washington intersects 500 Vacant 502\(\Delta\) Atkinson Jas G 504 Hale Geo H 506 Joy Frank 508 Ross J Belle Mrs 510 Nelson Fred 512 McKinstry Margt Mrs  | The second secon |
| 414\(\Delta\) Williams Arth 416 Smith Eliz Mrs Goza Homer D 418 Basey Amanda Mrs 420 Jones Odie 422 Shelby Paul S 424 Barnes B C Washington intersects 500 Vacant 502\(\Delta\) Atkinson Jas G 504 Hale Geo H 506 Joy Frank 508 Ross J Belle Mrs 510 Nelson Fred 512 McKinstry Margt Mrs \(\Delta\) Amk Kinstry David   | The second secon |
| 414\(\Delta\) Williams Arth 416 Smith Eliz Mrs Goza Homer D 418 Basey Amanda Mrs 420 Jones Odie 422 Shelby Paul S 424 Barnes B C Washington intersects 500 Vacant 502\(\Delta\) Atkinson Jas G 504 Hale Geo H 506 Joy Frank 508 Ross J Belle Mrs 510 Nelson Fred 512 McKinstry Margt Mrs \(\Delta\) Akckinstry David 514 Vacant 516 Hunt Glenn H  |  |
| 4140Williams Arth 416 Smith Eliz Mrs Goza Homer D 418 Basey Amanda Mrs 420 Jones Odie 422 Shelby Paul S 424 Barnes B C Washington intersects 500 Vacant 5020Atkinson Jas G 504 Hale Geo H 506 Joy Frank 508 Ross J Belle Mrs 510 Nelson Fred 512 McKinstry Margt Mrs AMcKinstry David 514 Vacant 516 Hunt Glenn H 518 Vacant  |  |
| 4140Williams Arth 416 Smith Eliz Mrs Goza Homer D 418 Basey Amanda Mrs 420 Jones Odie 422 Shelby Paul S 424 Barnes B C Washington intersects 500 Vacant 5020Atkinson Jas G 504 Hale Geo H 506 Joy Frank 508 Ross J Belle Mrs 510 Nelson Fred 512 McKinstry Margt Mrs AMcKinstry David 514 Vacant 516 Hunt Glenn H 518 Vacant  |  |
| 414\(\Delta\) Williams Arth 416 Smith Eliz Mrs Goza Homer D 418 Basey Amanda Mrs 420 Jones Odie 422 Shelby Paul S 424 Barnes B C Washington intersects 500 Vacant 502\(\Delta\) Atkinson Jas G 504 Hale Geo H 506 Joy Frank 508 Ross J Belle Mrs 510 Nelson Fred 512 McKinstry Margt Mrs \(\Delta\) McKinstry David 514 Vacant 516 Hunt Glenn H 518 Vacant Pennsylvania av intersects 600\(\Delta\) Penn Market gro   |  |
| 414\(\Delta\) Williams Arth 416 Smith Eliz Mrs Goza Homer D 418 Bassy Amanda Mrs 420 Jones Odie 422 Shelby Paul S 424 Barnes B C Washington intersects 500 Vacant 502\(\Delta\) Atkinson Jas G 504 Hale Geo H 506 Joy Frank 508 Ross J Belle Mrs 510 Nelson Fred 512 McKinstry Margt Mrs \(\Delta\) McKinstry David 514 Vacant 516 Hunt Glenn H 518 Vacant Pennsylvania av intersects 600\(\Delta\) Pennsylvania av intersects 600\(\Delta\) Penn Market gro 603 Vacant   |  |
| 414\(\Delta\) Williams Arth 416 Smith Eliz Mrs Goza Homer D 418 Bassy Amanda Mrs 420 Jones Odie 422 Shelby Paul S 424 Barnes B C Washington intersects 500 Vacant 502\(\Delta\) Atkinson Jas G 504 Hale Geo H 506 Joy Frank 508 Ross J Belle Mrs 510 Nelson Fred 512 McKinstry Margt Mrs \(\Delta\) McKinstry David 514 Vacant 516 Hunt Glenn H 518 Vacant Pennsylvania av intersects 600\(\Delta\) Pennsylvania av intersects 600\(\Delta\) Penn Market gro 603 Vacant   |  |
| 414\(\Delta\) Williams Arth 416 Smith Eliz Mrs Goza Homer D 418 Bassy Amanda Mrs 420 Jones Odie 422 Shelby Paul S 424 Barnes B C Washington intersects 500 Vacant 502\(\Delta\) Atkinson Jas G 504 Hale Geo H 506 Joy Frank 508 Ross J Belle Mrs 510 Nelson Fred 512 McKinstry David 514 Vacant 514 Vacant 516 Hunt Glenn H 518 Vacant 604\(\Delta\) Pennsylvania av intersects 600\(\Delta\) Pennsylvania proper intersects 600\(\Delta\) Pennsylvania proper 604 Summers Perry A barber 605\(\Delta\) Fent Doris E Mrs  |  |
| 414 \( \Delta \) Williams Arth 416 Smith Eliz Mrs Goza Homer D 418 Basey Amanda Mrs 420 Jones Odie 422 Shelby Paul S 424 Barnes B C 500 Vacant 502\( \Delta \) Atkinson Jas G 504 Hale Geo H 506 Joy Frank 508 Ross J Belle Mrs 510 Nelson Fred 512 McKinstry Margt Mrs \( \Delta \) McKinstry David 514 Vacant 516 Hunt Glenn H 518 Vacant 604 Pennsylvania av intersects 600\( \Delta \) Corons 603 Vacant 604 Summers Perry A barber 606\( \Delta \) Perry A barber 606\( \Delta \) Perry Hors 606\( \Delta \) Perry |  |
| 414 \( \Delta \) Williams Arth 416 Smith Eliz Mrs Goza Homer D 418 Basey Amanda Mrs 420 Jones Odie 422 Shelby Paul S 424 Barnes B C Washington intersects 500 Vacant 502\( \Delta \) Atkinson Jas G 504 Hale Geo H 506 Joy Frank 508 Ross J Belle Mrs 510 Nelson Fred 512 McKinstry Margt Mrs \( \Delta \) McKinstry David 514 Vacant 516 Hunt Glenn H 518 Vacant Pennsylvania av intersects 600 \( \Delta \) Pennsylvania av intersects 600 \( \Delta \) Vacant 604 Summers Perry A barber 605 \( \Delta \) Fennsylvania Doris E Mrs 606 \( \Delta \) Perrish Jos R 606 \( \Delta \) Parrish Jos R 607 Vacant  |  |
| 414 \( \Delta \) Williams Arth 416 Smith Eliz Mrs Goza Homer D 418 Basey Amanda Mrs 420 Jones Odie 422 Shelby Paul S 424 Barnes B C Washington intersects 500 Vacant 502\( \Delta \) Atkinson Jas G 504 Hale Geo H 506 Joy Frank 508 Ross J Belle Mrs 510 Nelson Fred 512 McKinstry Margt Mrs \( \Delta \) McKinstry David 514 Vacant 516 Hunt Glenn H 518 Vacant Pennsylvania av intersects 600 \( \Delta \) Pennsylvania av intersects 600 \( \Delta \) Vacant 604 Summers Perry A barber 605 \( \Delta \) Fennsylvania Doris E Mrs 606 \( \Delta \) Perrish Jos R 606 \( \Delta \) Parrish Jos R 607 Vacant  |  |
| 414 \( \Delta \) Williams Arth 416 Smith Eliz Mrs Goza Homer D 418 Basey Amanda Mrs 420 Jones Odie 422 Shelby Paul S 424 Barnes B C Washington intersects 500 Vacant 502\( \Delta \) Atkinson Jas G 504 Hale Geo H 506 Joy Frank 508 Ross J Belle Mrs 510 Nelson Fred 512 McKinstry Margt Mrs \( \Delta \) McKinstry David 514 Vacant 516 Hunt Glenn H 518 Vacant Pennsylvania av intersects 600 \( \Delta \) Pennsylvania av intersects 600 \( \Delta \) Vacant 604 Summers Perry A barber 605 \( \Delta \) Fennsylvania Doris E Mrs 606 \( \Delta \) Perrish Jos R 606 \( \Delta \) Parrish Jos R 607 Vacant  | The second secon |
| 414 \( \Delta \) Williams Arth 416 Smith Eliz Mrs Goza Homer D 418 Basey Amanda Mrs 420 Jones Odie 422 Shelby Paul S 424 Barnes B C Washington intersects 500 Vacant 502\( \Delta \) Atkinson Jas G 504 Hale Geo H 506 Joy Frank 508 Ross J Belle Mrs 510 Nelson Fred 512 McKinstry Margt Mrs \( \Delta \) McKinstry David 514 Vacant 516 Hunt Glenn H 518 Vacant Pennsylvania av intersects 600\( \Delta \) Pennsylvania av intersects 600\( \Delta \) Pennsylvania av intersects 604 Summers Perry A barber 605\( \Delta \) Fent Doris E Mrs 606\( \Delta \) Perrish Jos R 607 Vacant 608 McCormick Margt Mrs 609 McCormick Margt Mrs 609 McMahan Edw J 611 Vacant 611 Vacant   | The second secon |
| 414 \( \Delta \) Williams Arth 416 Smith Eliz Mrs Goza Homer D 418 Basey Amanda Mrs 420 Jones Odie 422 Shelby Paul S 424 Barnes B C Washington intersects 500 Vacant 502 \( \Delta \) Atkinson Jas G 504 Hale Geo H 506 Joy Frank 508 Ross J Belle Mrs 510 Nelson Fred 512 McKinstry Margt Mrs \( \Delta \) McKinstry Margt Mrs \( \Delta \) McKinstry David 514 Vacant 516 Hunt Glenn H 518 Vacant Pennsylvania av intersects 600 \( \Delta \) Pennsylvania av intersects 600 \( \Delta \) Pennsylvania pro 603 Vacant 604 Summers Perry A barber 605 \( \Delta \) Fent Doris E Mrs 606 \( \Delta \) Pennsylvania Narket 606 \( \Delta \) Cormick Margt 608 McCormick Margt 610 Nale Sterling P 611 Vacant 611 Vacant 611 Schafer Harry F 612 Vacant   | The second secon |
| 414 \( \Delta \) Williams Arth 416 Smith Eliz Mrs Goza Homer D 418 Basey Amanda Mrs 420 Jones Odie 422 Shelby Paul S 424 Barnes B C Washington intersects 500 Vacant 502 \( \Delta \) Atkinson Jas G 504 Hale Geo H 506 Joy Frank 508 Ross J Belle Mrs 510 Nelson Fred 512 McKinstry Margt Mrs \( \Delta \) McKinstry Margt Mrs \( \Delta \) McKinstry David 514 Vacant 516 Hunt Glenn H 518 Vacant Pennsylvania av intersects 600 \( \Delta \) Pennsylvania av intersects 600 \( \Delta \) Pennsylvania pro 603 Vacant 604 Summers Perry A barber 605 \( \Delta \) Fent Doris E Mrs 606 \( \Delta \) Pennsylvania Narket 606 \( \Delta \) Cormick Margt 608 McCormick Margt 610 Nale Sterling P 611 Vacant 611 Vacant 611 Schafer Harry F 612 Vacant   | The second secon |
| 414 \( \Delta \) Williams Arth 416 Smith Eliz Mrs Goza Homer D 418 Bassy Amanda Mrs 420 Jones Odie 422 Shelby Paul S 424 Barnes B C Washington intersects 500 Vacant 502\( \Delta \) Atkinson Jas G 504 Hale Geo H 506 Joy Frank 508 Ross J Belle Mrs 510 Nelson Fred 512 McKinstry Margt Mrs \( \Delta \) Atkinstry Margt Mrs \( \Delta \) Atkinstry David 514 Vacant 516 Hunt Glenn H 518 Vacant Fennsylvania av intersects 600\( \Delta \) Pennsylvania av intersects 600\( \Delta \) Pennsylvania ev intersects 600\( \Delta \) Pennsylvania for Secondo 604 Summers Perry A barber 605\( \Delta \) Fenn Market gro 605\( \Delta \) Pennsylvania for Secondo 604 Summers Perry A barber 605\( \Delta \) Pennsylvania (Mrs 606\( \Delta \) Parrish Jos R 607 Vacant 608 McCormick Margt Mrs 609 McCantan Edw J 610 Nale Sterling P 611 Vacant 611 Vacant 615\( \Delta \) Hoffman Jack gro 624 Maddock Hugh   | The state of the s |
| 414 \( \Delta \) Williams Arth 416 Smith Eliz Mrs Goza Homer D 418 Basey Amanda Mrs 420 Jones Odie 422 Shelby Paul S 424 Barnes B C Washington intersects 500 Vacant 502 \( \Delta \) Atkinson Jas G 504 Hale Geo H 506 Joy Frank 508 Ross J Belle Mrs 510 Nelson Fred 512 McKinstry Margt Mrs \( \Delta \) Atkinson Fred 512 McKinstry Margt Mrs \( \Delta \) Atkinstry Margt Mrs \( \Delta \) Atkinstry Margt Mrs \( \Delta \) Atkinstry David 514 Vacant 516 Hunt Glenn H 518 Vacant \( \Delta \) Pennsylvania av intersects 600 \( \Delta \) Pennsylvania av intersects 600 \( \Delta \) Pennsylvania av intersects 604 Summers Perry A barber 605 \( \Delta \) Fennsylvania for 605 McCormick Margt 605 McCormick Margt 607 Vacant 608 McCormick Margt 609 McMahan Edw J 610 Nale Sterling P 611 Vacant 611 Schafer Harry F 612 Vacant 615 \( \Delta \) Hotch and 615 \( \Delta \) Hotch ffman Jack gro 624 Maddock Hugh  Jefferson intersects   | The second secon |
| 414 \( \Delta \) Williams Arth 416 Smith Eliz Mrs Goza Homer D 418 Bassy Amanda Mrs 420 Jones Odie 422 Shelby Paul S 424 Barnes B C Washington intersects 500 Vacant 502\( \Delta \) Atkinson Jas G 504 Hale Geo H 506 Joy Frank 508 Ross J Belle Mrs 510 Nelson Fred 512 McKinstry Margt Mrs \( \Delta \) McKinstry David 514 Vacant 516 Hunt Glenn H 518 Vacant Fennsylvania av intersects 600\( \Delta \) Pennsylvania av intersects 600\( \Delta \) Pennsylvania for 603 Vacant 604 Summers Perry A barber 605\( \Delta \) Form 605\( \Delta \) Pennsylvania 606\( \Delta \) Pennsylvania 607 Vacant 608 McCormick Margt Mrs 608 McCormick Margt Mrs 609 McMahan Edw J 610 Nale Sterling P 611 Vacant 611b Schafer Harry F 612 Vacant 615\( \Delta \) Hoffman Jack gro 624 Maddock Hugh Jefferson intersects 711 Vacant   | The second secon |
| 414 \( \Delta \) Williams Arth 416 Smith Eliz Mrs Goza Homer D 418 Bassy Amanda Mrs 420 Jones Odie 422 Shelby Paul S 424 Barnes B C Washington intersects 500 Vacant 502\( \Delta \) Atkinson Jas G 504 Hale Geo H 506 Joy Frank 508 Ross J Belle Mrs 510 Nelson Fred 512 McKinstry Margt Mrs \( \Delta \) Ackinstry Margt Mrs \( \Delta \) Ackinstry David 514 Vacant 516 Hunt Glenn H 518 Vacant \( \Delta \) Pennsylvania av intersects 600\( \Delta \) Pennsylvania av intersects 600\( \Delta \) Pennsylvania for Sector 603 Vacant 604 Summers Perry A barber 605\( \Delta \) Fenn Doris E Mrs 606\( \Delta \) Parrish Jos R 607 Vacant 608 McCormick Margt Mrs 609 McConmick Margt Mrs 609 McConmick Margt Mrs 609 McConmick Margt Mrs 6010 Nale Sterling P 611 Vacant 615\( \Delta \) Hoffman Jack gro 624 Maddock Hugh \( \Delta \) Jefferson intersects 711 Vacant 715\( \Delta \) Claxton Robt W 715\( \Delta \) Claxton Robt W  |  |
| 414 \( \Delta \) Williams Arth 416 Smith Eliz Mrs Goza Homer D 418 Bassy Amanda Mrs 420 Jones Odie 422 Shelby Paul S 424 Barnes B C Washington intersects 500 Vacant 502\( \Delta \) Atkinson Jas G 504 Hale Geo H 506 Joy Frank 508 Ross J Belle Mrs 510 Nelson Fred 512 McKinstry Margt Mrs \( \Delta \) Ackinstry Margt Mrs \( \Delta \) Ackinstry David 514 Vacant 516 Hunt Glenn H 518 Vacant \( \Delta \) Pennsylvania av intersects 600\( \Delta \) Pennsylvania av intersects 600\( \Delta \) Pennsylvania for Sector 603 Vacant 604 Summers Perry A barber 605\( \Delta \) Fenn Doris E Mrs 606\( \Delta \) Parrish Jos R 607 Vacant 608 McCormick Margt Mrs 609 McConmick Margt Mrs 609 McConmick Margt Mrs 609 McConmick Margt Mrs 6010 Nale Sterling P 611 Vacant 615\( \Delta \) Hoffman Jack gro 624 Maddock Hugh \( \Delta \) Jefferson intersects 711 Vacant 715\( \Delta \) Claxton Robt W 715\( \Delta \) Claxton Robt W  | The second secon |
| 414 \( \Delta \) Williams Arth 416 Smith Eliz Mrs Goza Homer D 418 Bassy Amanda Mrs 420 Jones Odie 422 Shelby Paul S 424 Barnes B C Washington intersects 500 Vacant 502\( \Delta \) Atkinson Jas G 504 Hale Geo H 506 Joy Frank 508 Ross J Belle Mrs 510 Nelson Fred 512 McKinstry Margt Mrs \( \Delta \) Ackinstry Margt Mrs \( \Delta \) Ackinstry David 514 Vacant 516 Hunt Glenn H 518 Vacant \( \Delta \) Pennsylvania av intersects 600\( \Delta \) Pennsylvania av intersects 600\( \Delta \) Pennsylvania for Sector 603 Vacant 604 Summers Perry A barber 605\( \Delta \) Fenn Doris E Mrs 606\( \Delta \) Parrish Jos R 607 Vacant 608 McCormick Margt Mrs 609 McConmick Margt Mrs 609 McConmick Margt Mrs 609 McConmick Margt Mrs 6010 Nale Sterling P 611 Vacant 615\( \Delta \) Hoffman Jack gro 624 Maddock Hugh \( \Delta \) Jefferson intersects 711 Vacant 715\( \Delta \) Claxton Robt W 715\( \Delta \) Claxton Robt W  | Management of the Company of the Com |
| 414 \( \Delta \) Williams Arth 416 Smith Eliz Mrs Goza Homer D 418 Bassy Amanda Mrs 420 Jones Odie 422 Shelby Paul S 424 Barnes B C Washington intersects 500 Vacant 502\( \Delta \) Atkinson Jas G 504 Hale Geo H 506 Joy Frank 508 Ross J Belle Mrs 510 Nelson Fred 512 McKinstry Margt Mrs \( \Delta \) Atkinstry Margt Mrs \( \Delta \) Atkinstry David 514 Vacant 516 Hunt Glenn H 518 Vacant Fennsylvania av intersects 600\( \Delta \) Pennsylvania av intersects 600\( \Delta \) Pennsylvania for Second 604 Summers Perry A barber 605\( \Delta \) Frent 605\( \Delta \) Pennsylvania 606\( \Delta \) Pennsylvania 606 \( \Delta \) Pennsylvania 607 Vacant 608 McCormick Margt Mrs 609 McComick Margt Mrs 609 McMahan Edw J 610 Nale Sterling P 611 Vacant 611 Vacant 6110 Schafer Harry F 612 Vacant 615\( \Delta \) Hoffman Jack gro 624 Maddock Hugh  Jefferson intersects 711 Vacant 713\( \Delta \) Claxton Robt W 715\( \Delta \) Montgomery Monty 717 Wolfgeher Frank J 719 Koch Mary restr Summit intersects  | The second secon |
| 414 \( \Delta \) Williams Arth 416 Smith Eliz Mrs Goza Homer D 418 Basey Amanda Mrs 420 Jones Odie 422 Shelby Paul S 424 Barnes B C 500 Vacant 502\( \Delta \) Atkinson Jas G 504 Hale Geo H 506 Joy Frank 508 Ross J Belle Mrs 510 Nelson Fred 512 McKinstry Margt Mrs \( \Delta \) Americant 514 Vacant 516 Hunt Glenn H 518 Vacant 616 Vacant 604 Summers Perry A barber 603 Vacant 604 Summers Perry A barber 605\( \Delta \) Fennsylvania av intersects 606\( \Delta \) Pernsylvania Perry 607 Vacant 608 AParrish Jos R 607 Vacant 608 McCormick Margt Mrs 608 McCormick Margt Mrs 609 McMahan Edw J 610 Nale Sterling P 611 Vacant 611b Schafer Harry F 612 Vacant 615\( \Delta \) Cocant 615\( \Delta \) Cormick Margt 6110 Vacant 711\( \Delta \) Cacant 713\( \Delta \) Claxton Robt 711 Vacant 713\( \Delta \) Claxton Robt 717 Wolfgeher Frank J 719 Koch Mary restr Summit intersects Madison av intersects   | The second secon |
| 414 \( \Delta \) Williams Arth 416 Smith Eliz Mrs Goza Homer D 418 Basey Amanda Mrs 420 Jones Odie 422 Shelby Paul S 424 Barnes B C Washington intersects 500 Vacant 502\( \Delta \) Atkinson Jas G 504 Hale Geo H 506 Joy Frank 508 Ross J Belle Mrs 510 Nelson Fred 512 McKinstry Margt Mrs \( \Delta \) Atkinstry David 514 Vacant \( \Delta \) Pennsylvania av intersects 600 \( \Delta \) Pennsylvania av intersects 604 Summers Perry A barber 604 Summers Perry A barber 605 \( \Delta \) Fennsylvania Edw J 606 \( \Delta \) Parrish Jos R 607 Vacant 608 McCormick Margt Mrs 609 McMahan Edw J 610 Nale Sterling P 611 Vacant 612 Vacant 615 \( \Delta \) Hoffman Jack gro 624 Maddock Hugh  Jefferson intersects 711 Vacant 713 \( \Delta \) Cataton Robt W 715 \( \Delta \) Montgomery Monty 717 Wolfgeher Frank J 719 Koch Mary restr Summit intersects \( \Delta \) Atkinson av intersects   | The second secon |
| 414 \( \Delta \) Williams Arth 416 Smith Eliz Mrs Goza Homer D 418 Bassy Amanda Mrs 420 Jones Odie 422 Shelby Paul S 424 Barnes B C 500 Vacant 502\( \Delta \) Atkinson Jas G 504 Hale Geo H 506 Joy Frank 508 Ross J Belle Mrs 510 Nelson Fred 512 McKinstry Margt Mrs \( \Delta \) McKinstry David 514 Vacant 514 Hunt Glenn H 518 Vacant 604 Pennsylvania av intersects 600\( \Delta \) Cernsylvania av intersects 600\( \Delta \) Cernsylvania Perry A 605\( \Delta \) Fennsylvania Perry 606\( \Delta \) Fennsylvania Perry 607\( \Delta \) Cacant 608 McCormick Margt Mrs 609 McMahan Edw J 610 Nale Sterling P 611 Vacant 615\( \Delta \) Hoffman Jack gro 624 Maddock Hugh  Jefferson intersects 711 Vacant 713 Vacant 713 Vacant 713 Koch Mary restr  Summit intersects 900 Vacant 900 & Kissell Clara M Mrs                                       | And the second s |
| 414 \( \Delta \) Williams Arth 416 Smith Eliz Mrs Goza Homer D 418 Bassy Amanda Mrs 420 Jones Odie 422 Shelby Paul S 424 Barnes B C 500 Vacant 502\( \Delta \) Atkinson Jas G 504 Hale Geo H 506 Joy Frank 508 Ross J Belle Mrs 510 Nelson Fred 512 McKinstry Margt Mrs \( \Delta \) McKinstry David 514 Vacant 514 Hunt Glenn H 518 Vacant 604 Pennsylvania av intersects 600\( \Delta \) Cernsylvania av intersects 600\( \Delta \) Cernsylvania Perry A 605\( \Delta \) Fennsylvania Perry 606\( \Delta \) Fennsylvania Perry 607\( \Delta \) Cacant 608 McCormick Margt Mrs 609 McMahan Edw J 610 Nale Sterling P 611 Vacant 615\( \Delta \) Hoffman Jack gro 624 Maddock Hugh  Jefferson intersects 711 Vacant 713 Vacant 713 Vacant 713 Koch Mary restr  Summit intersects 900 Vacant 900 & Kissell Clara M Mrs                                       | AND THE RESIDENCE AND ADDRESS OF THE PROPERTY  |
| 414 \( \Delta \) Williams Arth 416 Smith Eliz Mrs Goza Homer D 418 Bassy Amanda Mrs 420 Jones Odie 422 Shelby Paul S 424 Barnes B C Washington intersects 500 Vacant 502\( \Delta \) Atkinson Jas G 504 Hale Geo H 506 Joy Frank 508 Ross J Belle Mrs 510 Nelson Fred 512 McKinstry Margt Mrs \( \Delta \) McKinstry David 514 Vacant 516 Hunt Glenn H 518 Vacant 616 Vacant 604 Summers Perry A barber 605\( \Delta \) Fred 605\( \Delta \) Fred 605\( \Delta \) Fred 605\( \Delta \) Fred 606\( \Delta \) Pernsylvania av intersects 600\( \Delta \) Fred 605\( \Delta \) Fred 605\( \Delta \) Fred 606\( \Delta \) Fred 607 Vacant 608 McCormick Margt Mrs 608 McCormick Margt Mrs 608 McCormick Margt Mrs 608 McCormick Margt Mrs 609 McMahan Edw J 610 Nale Sterling P 611 Vacant 611b Schafer Harry F 612 Vacant 615\( \Delta \) Hodis Greferson intersects 624 Maddock Hugh  \( \Delta \) Jefferson intersects 711 Vacant 713\( \Delta \) Claxton Robt W 715\( \Delta \) Montgomery Monty 717 Wolfgeher Frank J 719 Koch Mary restr  \( \Delta \) Summit intersects 900 Vacant 900 Vacant 900 Vacant 902 Vocant 904 Vacant 904 Vacant 904 Vacant   | THE RESERVE THE PROPERTY OF TH |
| 414 \( \Delta \) Williams Arth 416 Smith Eliz Mrs Goza Homer D 418 Bassy Amanda Mrs 420 Jones Odie 422 Shelby Paul S 424 Barnes B C Washington intersects 500 Vacant 502\( \Delta \) Atkinson Jas G 504 Hale Geo H 506 Joy Frank 508 Ross J Belle Mrs 510 Nelson Fred 512 McKinstry Margt Mrs \( \Delta \) McKinstry David 514 Vacant 516 Hunt Glenn H 518 Vacant 616 Vacant 604 Summers Perry A barber 605\( \Delta \) Fred 605\( \Delta \) Fred 605\( \Delta \) Fred 605\( \Delta \) Fred 606\( \Delta \) Pernsylvania av intersects 600\( \Delta \) Fred 605\( \Delta \) Fred 605\( \Delta \) Fred 606\( \Delta \) Fred 607 Vacant 608 McCormick Margt Mrs 608 McCormick Margt Mrs 608 McCormick Margt Mrs 608 McCormick Margt Mrs 609 McMahan Edw J 610 Nale Sterling P 611 Vacant 611b Schafer Harry F 612 Vacant 615\( \Delta \) Hodis Greferson intersects 624 Maddock Hugh  \( \Delta \) Jefferson intersects 711 Vacant 713\( \Delta \) Claxton Robt W 715\( \Delta \) Montgomery Monty 717 Wolfgeher Frank J 719 Koch Mary restr  \( \Delta \) Summit intersects 900 Vacant 900 Vacant 900 Vacant 902 Vocant 904 Vacant 904 Vacant 904 Vacant   | The second secon |
| 414 \( \Delta \) Williams Arth 416 Smith Eliz Mrs Goza Homer D 418 Bassy Amanda Mrs 420 Jones Odie 422 Shelby Paul S 424 Barnes B C Washington intersects 500 Vacant 502\( \Delta \) Atkinson Jas G 504 Hale Geo H 506 Joy Frank 508 Ross J Belle Mrs 510 Nelson Fred 512 McKinstry Margt Mrs \( \Delta \) McKinstry David 514 Vacant 516 Hunt Glenn H 518 Vacant 616 Vacant 604 Summers Perry A barber 605\( \Delta \) Fred 605\( \Delta \) Fred 605\( \Delta \) Fred 605\( \Delta \) Fred 606\( \Delta \) Pernsylvania av intersects 600\( \Delta \) Fred 605\( \Delta \) Fred 605\( \Delta \) Fred 606\( \Delta \) Fred 607 Vacant 608 McCormick Margt Mrs 608 McCormick Margt Mrs 608 McCormick Margt Mrs 608 McCormick Margt Mrs 609 McMahan Edw J 610 Nale Sterling P 611 Vacant 611b Schafer Harry F 612 Vacant 615\( \Delta \) Hodis Greferson intersects 624 Maddock Hugh  \( \Delta \) Jefferson intersects 711 Vacant 713\( \Delta \) Claxton Robt W 715\( \Delta \) Montgomery Monty 717 Wolfgeher Frank J 719 Koch Mary restr  \( \Delta \) Summit intersects 900 Vacant 900 Vacant 900 Vacant 902 Vocant 904 Vacant 904 Vacant 904 Vacant   |  |
| 414 \( \Delta \) Williams Arth 416 Smith Eliz Mrs Goza Homer D 418 Bassy Amanda Mrs 420 Jones Odie 422 Shelby Paul S 424 Barnes B C 500 Vacant 502\( \Delta \) Atkinson Jas G 504 Hale Geo H 506 Joy Frank 508 Ross J Belle Mrs 510 Nelson Fred 512 McKinstry Margt Mrs \( \Delta \) McKinstry David 514 Vacant 514 Vacant 516 Hunt Glenn H 518 Vacant 604 Pennsylvania av intersects 600\( \Delta \) Pennsylvania av intersects 600\( \Delta \) Cacant 604 Summers Perry A barber 605\( \Delta \) For Doris E Mrs 606\( \Delta \) Pennsylvania Brs 606\( \Delta \) Pennsylvania Brs 606\( \Delta \) Pennsylvania 608 McCormick Margt Mrs 609 McMahan Edw J 610 Nale Sterling P 611 Vacant 611b Schafer Harry F 612 Vacant 615\( \Delta \) Hoffman Jack gro 624 Maddock Hugh  Jefferson intersects 711 Vacant 713\( \Delta \) Cacant 715\( \Delta \) Cacant 717 Wolfgeher Frank J 719 Koch Mary restr  Summit intersects 900 Vacant 9004 Vacant 904 Vacant  | The second secon |
| 414 \( \Delta \) Williams Arth 416 Smith Eliz Mrs Goza Homer D 418 Bassy Amanda Mrs 420 Jones Odie 422 Shelby Paul S 424 Barnes B C 500 Vacant 502\( \Delta \) Atkinson Jas G 504 Hale Geo H 506 Joy Frank 508 Ross J Belle Mrs 510 Nelson Fred 512 McKinstry Margt Mrs \( \Delta \) McKinstry David 514 Vacant 514 Vacant 516 Hunt Glenn H 518 Vacant 604 Pennsylvania av intersects 600\( \Delta \) Pennsylvania av intersects 600\( \Delta \) Cacant 604 Summers Perry A barber 605\( \Delta \) For Doris E Mrs 606\( \Delta \) Pennsylvania Brs 606\( \Delta \) Pennsylvania Brs 606\( \Delta \) Pennsylvania 608 McCormick Margt Mrs 609 McMahan Edw J 610 Nale Sterling P 611 Vacant 611b Schafer Harry F 612 Vacant 615\( \Delta \) Hoffman Jack gro 624 Maddock Hugh  Jefferson intersects 711 Vacant 713\( \Delta \) Cacant 715\( \Delta \) Cacant 717 Wolfgeher Frank J 719 Koch Mary restr  Summit intersects 900 Vacant 9004 Vacant 904 Vacant  | The second control of  |
| 414 \( \Delta \) Williams Arth 416 Smith Eliz Mrs Goza Homer D 418 Bassy Amanda Mrs 420 Jones Odie 422 Shelby Paul S 424 Barnes B C 500 Vacant 502\( \Delta \) Atkinson Jas G 504 Hale Geo H 506 Joy Frank 508 Ross J Belle Mrs 510 Nelson Fred 512 McKinstry Margt Mrs \( \Delta \) McKinstry David 514 Vacant 514 Vacant 516 Hunt Glenn H 518 Vacant 604 Pennsylvania av intersects 600\( \Delta \) Pennsylvania av intersects 600\( \Delta \) Cacant 604 Summers Perry A barber 605\( \Delta \) For Doris E Mrs 606\( \Delta \) Pennsylvania Brs 606\( \Delta \) Pennsylvania Brs 606\( \Delta \) Pennsylvania 608 McCormick Margt Mrs 609 McMahan Edw J 610 Nale Sterling P 611 Vacant 611b Schafer Harry F 612 Vacant 615\( \Delta \) Hoffman Jack gro 624 Maddock Hugh  Jefferson intersects 711 Vacant 713\( \Delta \) Cacant 715\( \Delta \) Cacant 717 Wolfgeher Frank J 719 Koch Mary restr  Summit intersects 900 Vacant 9004 Vacant 904 Vacant  | The second secon |
| 414 \( \Delta \) Williams Arth 416 Smith Eliz Mrs Goza Homer D 418 Bassy Amanda Mrs 420 Jones Odie 422 Shelby Paul S 424 Barnes B C 500 Vacant 502\( \Delta \) Atkinson Jas G 504 Hale Geo H 506 Joy Frank 508 Ross J Belle Mrs 510 Nelson Fred 512 McKinstry Margt Mrs \( \Delta \) McKinstry David 514 Vacant 514 Vacant 516 Hunt Glenn H 518 Vacant 604 Pennsylvania av intersects 600\( \Delta \) Pennsylvania av intersects 600\( \Delta \) Cacant 604 Summers Perry A barber 605\( \Delta \) For Doris E Mrs 606\( \Delta \) Pennsylvania Brs 606\( \Delta \) Pennsylvania Brs 606\( \Delta \) Pennsylvania 608 McCormick Margt Mrs 609 McMahan Edw J 610 Nale Sterling P 611 Vacant 611b Schafer Harry F 612 Vacant 615\( \Delta \) Hoffman Jack gro 624 Maddock Hugh  Jefferson intersects 711 Vacant 713\( \Delta \) Cacant 715\( \Delta \) Cacant 717 Wolfgeher Frank J 719 Koch Mary restr  Summit intersects 900 Vacant 9004 Vacant 904 Vacant  | Annual Section Control of the Contro |
| 414 \( \Delta \) Williams Arth 416 Smith Eliz Mrs Goza Homer D 418 Basey Amanda Mrs 420 Jones Odie 422 Shelby Paul S 424 Barnes B C 500 Vacant 502\( \Delta \) Atkinson Jas G 504 Hale Geo H 506 Joy Frank 508 Ross J Belle Mrs 510 Nelson Fred 512 McKinstry Margt Mrs \( \Delta \) Americant Mrs 514 Vacant 515 Vacant 516 Hunt Glenn H 518 Vacant 604 Summers Perry A barber 603 Vacant 604 Summers Perry A barber 605\( \Delta \) For Doris E Mrs 606\( \Delta \) Pennsylvania av intersects 600\( \Delta \) Pennsylvania Penry A 607 Vacant 608 Aparrish Jos R 607 Vacant 608 McCormick Margt Mrs 609 McMahan Edw J 610 Nale Sterling P 611 Vacant 611b Schafer Harry F 612 Vacant 615\( \Delta \) Holder Hoffman Jack gro 624 Maddock Hugh Jefferson intersects 711 Vacant 713\( \Delta \) Calcaton Robt W 715\( \Delta \) Montgomery Monty 717 Wolfgeher Frank J 719 Koch Mary restr Summit 900 A Kissell Clara M Mrs 902 Vacant 904 Vacant 904 Vacant 904 Vacant 904 Vacant 904 Vacant 905\( \Delta \) Sumer Summit 905\( \Delta \) Sucant 907\( \Delta \) Sucant 908 Vacant 908 Vacant 908 Vacant 909 Vacant 901 Vacant 901 Vacant 901 Vacant 901 Vacant 902 Vacant 903 Vacant 904 Vacant 905\( \Delta \) Butler Georgia Mrs West Pennway intersects 1015 Clark Missouri Mrs 1015\( \Delta \) Bunes Myrtle Mrs 1017 Basey John                               | The state of the s |

Jarboe intersects

1114 Scott Jas E
Packham Robt E

1116 Aldred John
Compton Carl

1118 Vacant
1120\( \Delta \text{Carlson C LeRoy printer Holly intersects} \)
1201\( \Delta \text{Savernick Frank J @ 1203 Jennings Lee D 1205 Pore Geo H @ 1205\( \Delta \text{Sakelton Jas F 1207 Hembree John L @ 1209 Vacant 1210 Veilbig Jos Beagle Theo R 1211\( \Delta \text{Katskee Herman @ 1212 O'connell Wm G @ 1213 Harris Jack 1214\( \Delta \text{McPherson Florence Mrs 1215 Gillapp Wm H 1216 Vacant 1217 Wilson Fay J 1219 Todoroff Constantine 1220 Leathers Robt G 1221\( \Delta \text{Brown Rose B Mrs @ 1223 Bonar Benj C \) 1223 Bonar Benj C

20TH ST TER E—From 2023
Agnes av east to Indiana av
(Formerly Matthews av) and
from 2100 Jackson av east 150
feet (Formerly Winchester Ct)
3002 Vacant
3008Δ1som Laura A Mrs ③
3008Δ1som Laura A Mrs ③
3008Δ1som Laura A Mrs ③
3012ΔBruns Walter O
3014ΔJordan Henry Z ③
3016ΔRandall Grover O
3016ΔRandall Grover O
3017ΔFisher Chas J ⑤
3017ΔFisher Chas J ⑥
3018 Jacks Shelton A
3019ΔPuff Michl J
3022ΔSpaur Fannie M Mrs ③
3023 Swann Ethel B Mrs
3024 Summers Rothie H
3025ΔHuggins Wm A ⑥
3027 Dobes Jos S
3028 Clarke Edw B ⑥
3030 Jones Virginia B Mrs ⑥
ΔSumits Rosa Mrs
3031 Stufflebeam Etfie F Mrs
⑥ ASSImits Rosa Mrs

3031 Stufflebeam Effie F Mrs

3032 APrintz Albert N
McNew Clara V Mrs ®

3033 AThomas Wm N
Jackson Wm R
Bellefontaine intersects

3103 Ridenour Stewart J

3106 ABain E Virgil

3107 Ridenour Wm H ®

3110 Brownlee Fredk A ®

3111 APROPOINT Luther A ®

3112 Morris Cyril S
McCahon Clifton R

3114 Patterson Robt S

3115 AGreenberg Barney ®

3116 Higginbotham Lafayette E

3117 AGriffith Saml H ®

Walrond av intersects

3227 AYounger John F ®

College av intersects

3311 ASchrader Jos C

3311 ASchrader Jos C

3311 Rogers Chas C

3318 Warren Wm E

3319 Wooldridge Jane M

3321 Kimes Zella Mrs ®

3326 Vacant

3330 Duby Leonard L

Indiana av intersects

Jackson av intersects

Jackson av intersects

Jackson av intersects Indiana av intersects
Jackson av intersects
4200 Hartman Edwin C
4201 Walter Frank E
4204 Combs Jess B
4205 Potter Geo V
4207 Brackenridge Jas
4208 Norvell Wm H 207H ST TER W—From 2012
Holly west to Terrace (Formerly Reservoir pl)
1200 Eastin Jas F
1201 Nelson Wm O
1203\(\Delta\) Givens Lenus E \(\theta\)
Higgins LaVerne
1204 Burns Varenah F \(\theta\)
1205 Sparks W Brody
1206\(\Delta\) Holor an Jas F \(\theta\)
1206 Aboran Jas F \(\theta\)
1206 Johnson Walter A \(\theta\)
1208 Johnson Walter A \(\theta\)
1208 Johnson Walter A \(\theta\)
1209 Schellman John C \(\theta\)
1210 \(\Delta\) Stimpfel Mary Mrs \(\theta\)
1211 Doyle John F \(\theta\)
1212 Vacant
1213 Wallace Jas
1214 Stimpfel Fred A
1216 Larson Edna F \(\theta\)
1216 Harson Edna F \(\theta\)
1217 Means Sarah Mrs \(\theta\)
1218 Berglund Oscar R
1219\(\Delta\) Todd Robt M \(\theta\)
1220\(\Delta\) Engelbrecht Frank E \(\theta\)
1221 Dykes Noah J
1225 Myers Esther J Mrs
Velaer John E
1226 McQueen Wm T

Mercler intersects
1302 Jones Hervey W Mercier intersects
1302 Jones Hervey W
1303 AHuestis Harry A ⊚ CSP
1305 Koelling Arth B
1306 Swaithes Alta S Mrs
1307 AHayman Wm G ⊚
1308 Hull Arth J
1309 Cain Jas J ⊚
1310 AWiggins Ernest E
1311 Hudson Eli S
1312 Bauer Andrew J ⊚ Mercier intersects

1313 Vajdic Jos P 1315 Sullivan Edw 1317 Wolfe Cath T Mrs 20TH AV (NKC)—From 20 Burlington east to Swift av 216 Vacant rear Vacant 218 Vacant 220&Cooper Cleaners 222 Givens John N billiards 222 Glvens John N billiards

21ST E—From 2101 Walnut east
to Cleveland av
Walnut intersects
Grand av intersects
McGee intersects
Holmes intersects
T13 Washington Ollie
Lee Sampson
715 McCullough Minnie Mrs
719 Underwood Emmett
721 Caldwell Chester
Charlotte intersects
814 Williams Artie
815-17AAcme Sign Hanger Co
816 Childress Kenneth
Campbell intersects
900AKansas City Ice Co
ACity Ice Co of K C
AWestern Ice Service Co
907 Myers Chas J
909 Rose Martin
911 Vacant
917 Vacant
919 Vacant
919 Vacant
9105 Vacant
Harrison intersects Harrison intersects Harrison intersect
1005 Vacant
1006-08\(\text{Acnsing Furn Mfg Co}\)
1007 Vacant
1009 Burns Sallie Mrs
Wright Wm Wright Wm

1011 Vacant

Troost av intersects

1110 Davis Jerry
Barnett Anna B Mrs

1112 Edwards Cornelia Mrs
Wardlow Wm

1114 Jeffries Jas J

1119 True John B @

1123 Caraham Pearl @

Forest av intersects

1211 Apartments 1119 True John B ©
1123AGraham Pearl ©
Forest av intersects

1211 Apartments

(A) Smith Chester
(B) Jenkins Curley
(C) Caldwell Arol
(D) Garrett Eunious
(E) Miller Geo
(F) Mitchell Wistaria
1212 Moore Sophia Mrs
Tracy av intersects
Fasco Intersects
1509 Jerusalem Spiritual Church
1510 Bess Robt
Arnold Trueman
1511 Jacko Edw
1512 Lacy Ted
Artis Lawrence
1513 Ewin John
1516 Thatcher Moses
Wine
Highland av intersects
Woodland av intersects
Brooklyn av intersects
Woodland av intersects
Ucody Mary Mrs
Alogan Wyatt L
ACuby Hattie
2208 Fox Aaron W ©
2210AMiles Henry ©
2212AMiles Henry ©
2212AMiles Henry ©
2215 Davis Leroy
2216 Davidson John I
2217 Rainbow Otis R
2219AGarrett Blanche
2221 Thomas Mary A
Park av intersects
2414ADavis T Odell
2415 Enth Wester Olive intersects

2414\Davis T Odell

2414a DeFoe Richd C

2415\Davis Nelson Geo W

2416 Smith Harley

24164 Sapp Arth J

2418 Johnson Jas E

2418a Fuller Kath Mrs

2420\Davard Sami

2420a\Jones Sarah Mrs

2422a Clair Lillie Mrs

24224 Clair Lillie Mrs

24244 Chandler Evans F

2424a\Davard Gordon Tony

Wabash av intersects

2501\Davard Lombardino Louis gro

2502 Burton Geo A

2504 Johnson Sallie Mrs 

2504 Johnson Sallie Mrs 

2505 Lombardino Louis @

2506 Robinson Ida N Mrs 

ANicholson Gussye M

2509\Davard Monroe John

2509\Davard Monroe

2820ΔPratt Henry R 2822ΔDrake H Alex 2824 Young Herbert V 2825ΔFitten Ella J Mrs

# Clothing for Men and Women BUY ON THE MACE-RYER PLAN—Cash Prices—Easy Terms

MACE-RYER CO. GRAND AVE **BRANCH** 2421 McGEE

20TH W—Contd
se cor Wyandotte H D Lee
Merc Co gro
Wyandotte intersects
200 Atlantic Pacific & Gulf
Oil Co fill sta
201 K-B Supply Co
Southwest blvd intersects
222-24 Pen-Jel Corp
Central intersects
300 Twenty-Four Hour Service Garage
311 Carter Ida M Mrs
311 Moten Viola Mrs
313 Moten Viola Mrs
313 Moten Viola Mrs
316 Zahner Mfg Co hotel
equip factory
318 Wear-U-Well Shoe Co
Broadway intersects
414 Williams Arth
416 Stevens Sallie Mrs
418 Vacant
420 Vacant
421 Rogers Florence Mrs 3008 Isom Laura A Mrs @ 3009 Hanley Michl J @ 3012 Bruns Walter O 3008 Isom Laura A Mrs ©
3009 Hanley Michl J ©
3012 Bruns Walter O
3012A Summers Rothie H
Phillips Verna E osteo
3014 Jordan Henry Z ©
3016 Vacant
3017 McDonald Harry E
3018 Jacks Shelton A
3019 Puff Michl J
3022 Spaur Fannie M Mrs ©
3023 Davis Geo A
3024 Theiss Wm L ©
3025 Irvine Thos G
3027 Holman W Riley
3028 Clarke Edw B ©
3030 Jones Virginia B Mrs ©
3031 Center Lucy Mrs ©
3031 Center Lucy Mrs ©
3031 Thomas W N

Bellefontaine intersects
3103 Vedder Chas C ©
3106 Bain E Virgil
3107 Ridenour Wm H ©
3116 Reynolds Luther A ©
3111 Reynolds Luther A ©
3112 Phillips Jos F ©
3114 Doyle Pearl Mrs
3115 Greenberg Barney ©
3116 Upton Wm
317 Griffith Saml H ©
318 Vacant

Walrond av intersects
327 Beard Robt H ©
3316 Schrader Jos C
3315 Stansberry Thos
3316 Ross Jos
3317 Butler Jas W 420 Vacant
422 Vacant
422 Rogers Florence Mrs

Washington intersects
500 Pack Billie
502 Atkinson Jas G
504 Fowler Virgil
506 Boyd Wm H
508 Ross Belle Mrs
510 Bernard Jas T
512 McKinstry Wm J
514 Ewart Cecil
516 Collins Chas O
518 Parrish Enlow B

Pennsylvania av Intersects
600 Penn Market
602 Browner Serum Co
603 Vacant
604 Hardy Jay barber
605 Williams Champ C
606 Parrish Jos R
607 Masters Dessa Mrs
608 Raskin Saml S
609 Pripps John M
610 Boatright Walter S
611 Proctor Dale K
611B Vacant
612 Vacant
615 Hansen Albert S
624 Vacant
624 Vacant
635 Hansen Albert S
636 Rashin Saml S
637 Owings Wm
638 Roskin Saml S
649 Pripps John M
650 Boatright Walter S
6511 Proctor Dale K
6511 Broctor Dale K
6512 Brock
6513 Brock
6514 Brock
6515 Brock
6515 Brock
6515 Brock
6516 Brock
6516 Brock
6516 Brock
6517 Brock
6516 Brock
6517 Brock
6517 Brock
6517 Brock
6518 Bro 424 Rogers Florence Mrs 902 Vacant
904 Vacant
West Pennway intersects
Belleview av intersects
1013 Bason Andrew
1013½ Vacant
1015 Clark Missouri Mrs
1015½ Vines Wm
1017 Drayton Rufus
1017½ Douglas Wm
Jurboe intersects

3315 Stansberry Thos
3316 Ross Jos
3316 Ross Jos
3317 Butler Jas W
3318 Warren Eug W ®
3318 Warren Eug W ®
3319 De Mar Paul
3321 Kimes Zella Mrs ®
3326 Hopkins Curtis C
3330 Rosen Benj
Indiana av intersects
Jackson av intersects
4200 Proctor Wm R
4201 Holland Sidney S ®
4204 Wagner Grover O
4204 Wagner Grover O
4205 Prather Edwin L
4207 Williams Everett E ®
4208 Keeler Harry F ®

2007 Williams Everett E @ 4208 Keeler Harry F @ 4208 Keeler Harry F @ 2012 Holly West to Terrace (Formerly Reservoir pl) 1200 Evans E R @ 1201 Nelson Wm O 1203 Givens L E @ 1204 Burns Varenah F @ 1204 Burns Varenah F @ 1205 Woods Russell W 1206 Horan Jas @ 1207 Powers Arch L @ 1208 Johnson Walter A @ 1208 Johnson Walter A @ 1209 Schellman John C @ 1210 Stimpfel Matthew @ 1211 Doyle John F @ 1212 Riley Michi J 1213 Chasman John J 1214 Stimpfel Fred A 1216 Shields Walter C 1217 Loughlin Edw Means Sarah Mrs 1218 Buckley Geo W 1219 Todd Robt @ 1220 Engelbrecht Frank E @ 1221 Dale Chas F 1223 Elledge Wm H 1225 Erohamer Bessie Mrs 1226 Vacant Mercier intersects 1302 Jones Hervey W 1303 Huestis Harry @ 1305 Gallagher T G @ 1306 Swaithes Alta Mrs 1307 Hayman Ellza Mrs @ 1308 Phipps Frank G 1309 Wright Jas C 1310 Plourd Jos @ 1311 Acton Robt H 1312 Crabtree Grover C 1313 Vacant 1315 Villalobos Sebastian 1317 Wolf Cath T Mrs 21ST E — From 2101 Walnut east to Cleveland av

Jarboe intersects
and Jarboe Observation Park
1114 Miller Evan E
1116 Shelton Jas

Holly intersects

1201 Savernick Frank J ®
1203 Suiter John K
1205 Pore Geo H ®
1207 Hembrey John
1209 Cleeton J W ®
1210 Day Martha Mrs
1211 Katskee Herman ®
1212 O'Connell Wm G ®
1213 Harris Jack
1214 Askew John W
1215 Onan Jas
1216 Vacant
1217 Vacant
1219 Vacant
1219 Vacant
1219 Vacant
1220 Eveather's Hebt G

1219 Vacant 1220 Leathers Robt G 1221 Brown Rose Mrs © 1223 Brockman Baw E

20TH ST TER E From 2023
Agnes av east to Indiana av
(Formerly Matthews av),
and from 2100 Jackson av
east 150 feet
Winchester Ct)
3002 Evans Jesse L

21ST E—From 2101 Walnut
east to Cleveland av
Walnut intersects
Grand av intersects
McGee intersects
Holmes intersects
713 Halls Benj F
Edwards Donald
715 Tolliver Bessie Mrs
719 Amos Nero
721 Smith Bertha Mrs

Charlotte intersects
ne cor Charlotte Board of
Education Repair Dept
812 Hill Jas
814 Hamilton Randall M
816 Childress Kenneth
817 Vacant
Campbell intersects
904 City Ice Co of K C
Kansas City Ice Co
905 Shwaesdall Mary Mrs
907 Myers Chas J
911 Vacant
917 Vacant
917 Vacant Charlotte intersects

919-23 Heck Conard Co toilet preparation mfrs 921 Vacant Harrison intersects

1005 Vacant Vacant Vacant  $\frac{1006}{1007}$ 

1008 Rensing Furn Mfg Co 1009 Wright Wm 1011 Vacant

1011 Vacant Troost av intersects
1110 Douglas Aaron
1112 Young Jay
1114 Colton Geo E @
1119 True John B @
1123 Graham Pearl @
Forest av intersects
1211 Miller Lloyd
1211A Vacant
1211B Vacant
1211D Vacant
1212 Moore Sophia Mrs
1215 Vacant
1216 Vacant

1215 Vacant
Tracy av intersects
Paseo intersects
Flora av intersects
1509 Ethiopian Spiritual
Church
1510 Armstead Elrina Mrs
Lebrach Haraca M

Johnson Horace M Jackson Leota Mrs Harris Leola Mrs 1511 Brutchfield Oscar Mitchell Granville 1512 Chipley Geo Lewis Edw

Lewis Edw 1516 Gudger Alf Vine intersects Highland av intersects

Highland av intersects

Woodland av intersects

Brooklyn av intersects

2200 McCarthy Geo ®
2204 Malone John H
2206 Harris Arth
2208 Fox Aaron W ®
2210 Purnell G H ®
2212 Smalls Wm R
2215 Chandler Jas W
2216 Cooper Carl
2217 Rainbow Otis ®
2219 Nelson Argetrix G ® real
est

est 2221 Thomas Mary @

Park av intersects Olive intersects

Park av intersects
Olive intersects
2414 Cobb Ira
Drake Geo W
2415 Brown Edw
2415 Brown Edw
2416 Washington Dock
2418 Freeman Lee
2418A White Arth
2420 Gunn Guy
2420A Green Floyd
2422 Jones Saml R
24222 Spruell John H
2424 Chandler Evans F
24244 Winfield Wm R

Wabash av intersects
2500 Patterson David
2501 Lombardino Louis gro
2502 Fisher Wm F
2504 Johnson Sallie Mrs ®
2505 Lombardino Louis ®
2506 Robinson Ida Mrs ®
2507 Thompson Luda Mrs
2509 Beeks Jas
2511 Boyd Wm

Propect av intersects

2511 Boyd Wm
Prospect av intersects
Montgail av intersects
Benton blvd intersects
Senton blvd intersects
2820 Myers Henry J
2822 Drake H A
2824 Young Herbert V ®
2825 Duncan Cath Mrs
Kansas av intersects
2900 Bogert Wm R
2902 Kiser Saml
2904 Hochstedler Arth N
2906 Hawkins Albert F ®
2908 Mauck Walter C ®
2910 Dudley John L
2912 Friedman Saml ®
Agnes av intersects



CONTAINS A Synopsis OF THE

Banking Laws OF EACH STATE Revised to Date

Also An

Up-to-Date Map of each state as well as the

PRINCIPAL RESERVE CITIES

FOR SALE BY R. L. POLK & CO. DETROIT

CONNECTIGUT MUTUAL LIFF



515 LATHROP

VICTOR 2944

sects sects

sects

cts

0

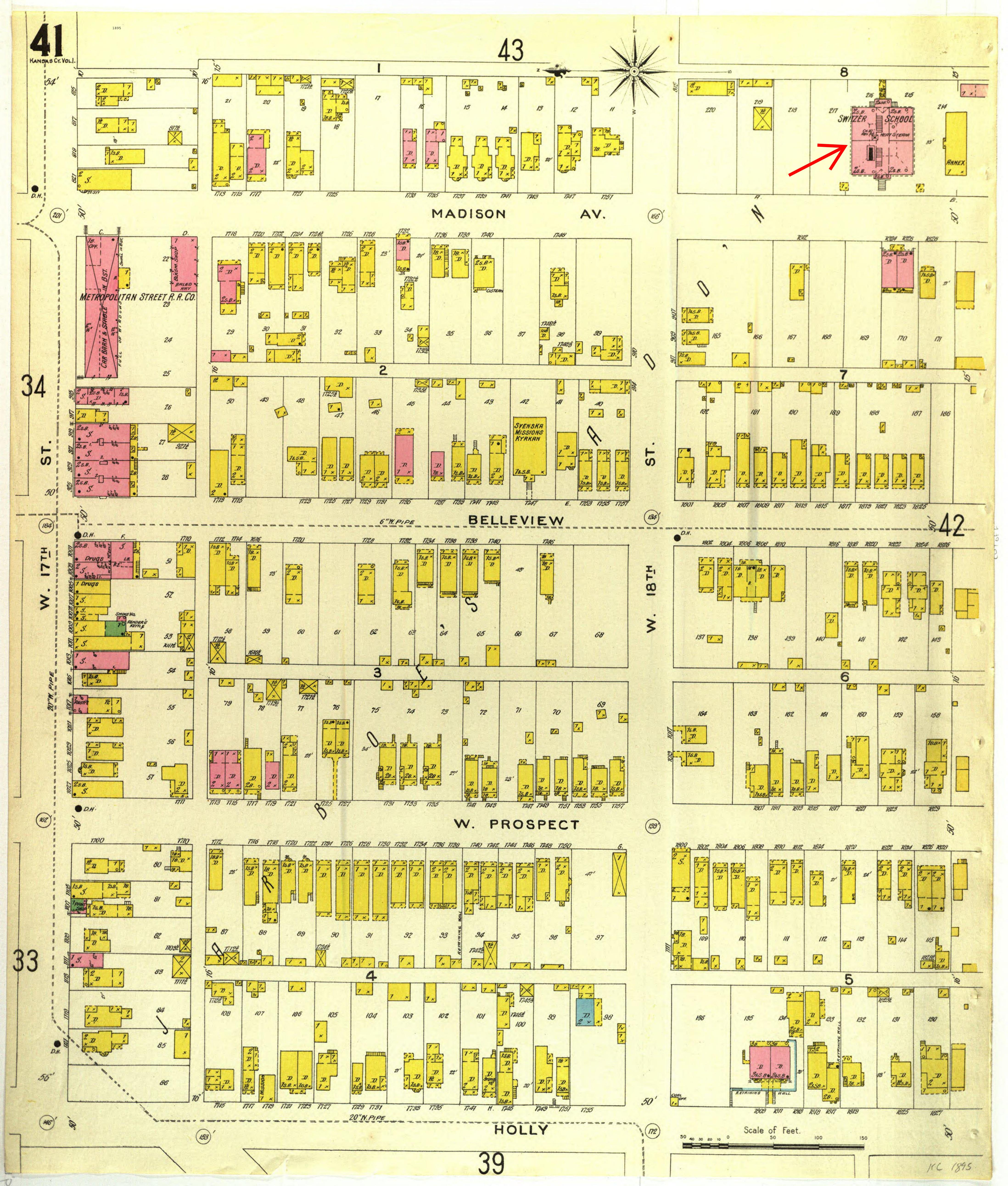
rts

ts



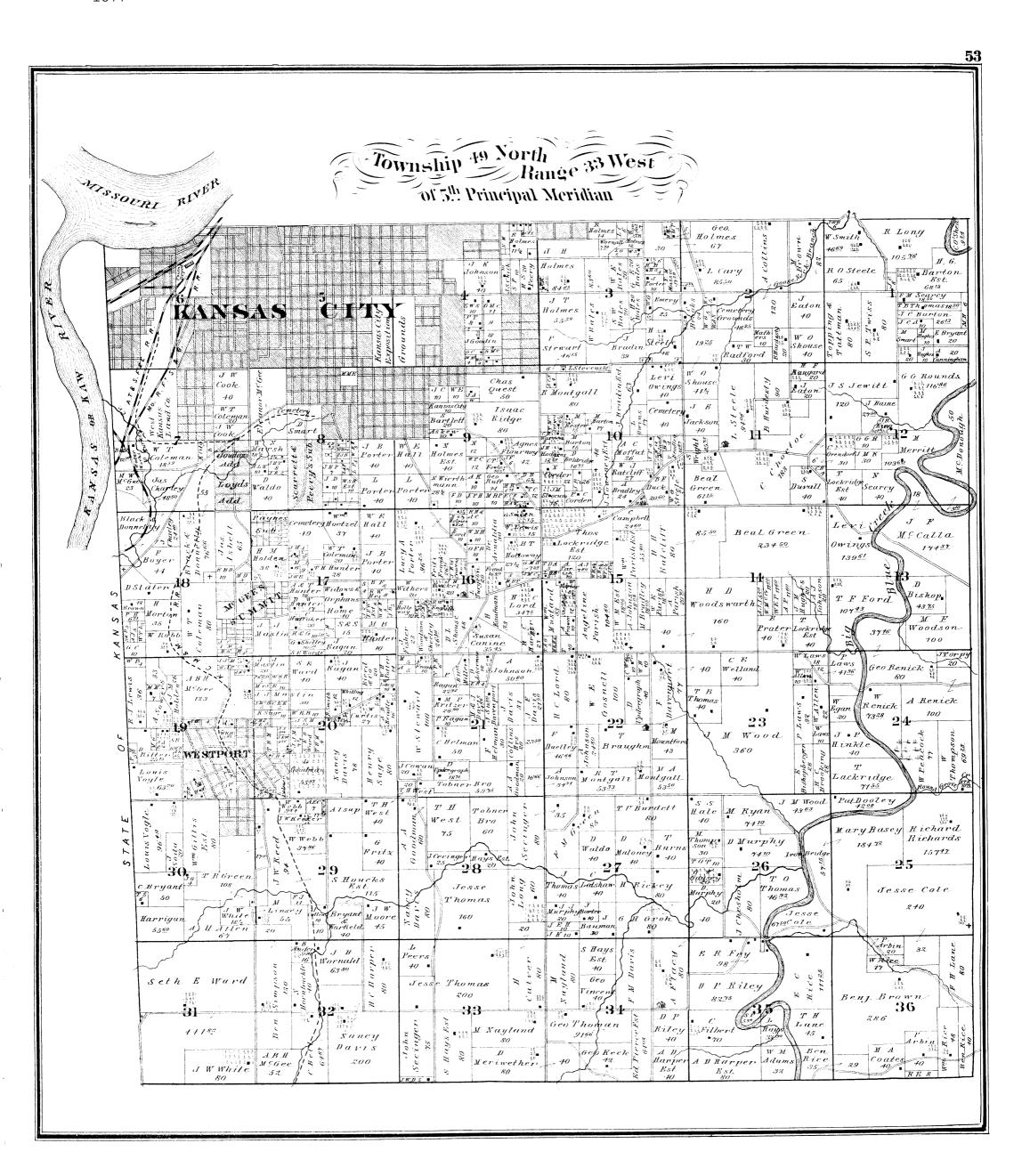
BLDG.

| · · · · · · · · · · · · · · · · · · ·  |   |  |  |
|--|---|--|--|
| 318 Wear U Well Shoe Co  | 921   | Wm H Lee   | 3020 Vincent H Eimer   |
| * BROADWAY   | 922   | Paul Whyte   | 0032 Joseph T Kopp   |
| 412 Sami W K'dd  | 924   | Walter C Clay  | * WALROND  |
| 414 Arthur Williams  | 924   | Andrew Boozer  | 3200 Carvie H Brown  |
| 416 Elijah W Williams  | se (  | or Harrison Androws & Durton   | 3202 Chas E Embich   |
| 418 Fred R Schneider   |   | Co   | 3210 John A Gordon   |
| 420 Mand E Thompson  | 1000  | Viking Refrigerators Inc   | 3214 James L McCown  |
| 424 Saml Bogard  | 1000  | Saml Moten   | 3216 Park J Morris   |
| * WASHINGTON   | 3011  | Alex Stolov tin  | * COLLEGE  |
| 504 Archie N Gove  | 1011  | TROOST   | 3308 Henry L Martin  |
| 566 E L Cummings   | 1110  | Chas M Warfield  | 3311 Wm D Tave   |
| 503 Anna Walton  | 1110  | John Frye  | 3312 Joseph B Funkhouser   |
| 510 Frank E Thompson   | 1112  | Jacob. H. Philpot  | 3313 Elmer E Curts   |
| 512 Wm McKinstry   | 1112  | Henry W Frye   | 3314 Cornelius Henderson   |
| 516 Sue E Scott  | 1119  | Wm A Dolong  | 3315 Wm W Castle   |
| 516 Ethel Miller   | 1123  | Pearl Graham   | 3317 Geo V Buckner   |
| 518 Harry W Nims   | 1123  | Wm P Wise  | 3317 Fred Natar  |
| * PENNSYLVANIA   | *   | FOREST AV  | 3318 Edw M Doninger  |
| 604 Chas P Anderson furniture  | 1211  | Joseph Howard  | * INDIANA AV   |
| 605 Fred W White   | 1911  | Clarance F Jones   | 3410 Alonzo V Barton   |
| 607 Claude Poindexter  | 1211  | Thos Harrison  | 2414 Lewis Tucker  |
| 609 Lillian Conklin  | 1212  | Robt Cantieberry   | 3414 David Fisher  |
| 610 Francis J Rush   | *   | TRACY  | 3416 J W Clemons   |
| 611 B Andrew Elder   | *   | FLORA  | 3417 John Mitchell   |
| 6121/2 Betty Cavender bakery   | se  | cor Flora Immunual Dantist   | * RALES  |
| 615 M D Sadler grocer  |   | Church Baptist   | * MONROE   |
| * JEFFERSON  | 1503  | Louise Gray  | * CLEVELAND  |
| 713 Reni Mathon  | 1505  | wm W Williams  | and Manchester Black Steel & Wire  |
| 715 Frank Floyd  | 1500  | Wm Green   | and Manahastan on II C 7 3 3500  |
| 717 Sarah E Coombes  | 1510  | Henry Wynn   | Co Co  |
| 717 Aaron North  | 1510  | Allen Shepherd   | 3715 C L Brown   |
| * SUMMIT   | 1510  | Horace M Johnson   | 3717 Geo Wheeler   |
| 804 Leander Peterson   | 1511  | Eva Green  | 04.000   |
| * MADISON  | 1519  | Frank Stokes<br>Geo. Chipler   | ZIST (WEST)  |
| 900 Leonard Johnson  | 1516  | John Bush  | From 2101 Main or to Hall-   |
| 900 Perry Schwartz confy   | *   | VINE   | A TOTAL WIGHT W TO FIGHT   |
| 902 Herman Witt  | 1611  | Chauncey S Tull transfer   | * MAIN   |
| 904 Fred Harvey furn repr  | 1500  | HIGHLAND   | * CENTRAL  |
| 1010 Lizzie Morgan   | 1700  | Albert Neal  | * NORTHWESTERN   |
| 1012 John Green  | 1702  | Frank P Tucker   | 214 Keipper-Cooping Co<br>217 1000 Washer Co   |
| 1013 Saml Coleman  | 1704  | Delia Irvin  | * BROADWAY   |
| 1015 Saml Young  | 1706  | Elizabeth Careathers   | * SOUTHWEST BOUL   |
| 1015 Pelix H Baskins   | 1708  | Henry Cole   | * WASHINGTON   |
| 1017 16 Rose Celdwell  | 1710  | Osoon Harris   | * PENNSYLVANIA   |
| * JARBOE   | *   | WOODLAND   | 809-19 Igener Ants   |
| 1114 Wm Scantling  | *   | BROOKLYN   | 809 James Jackson  |
| 1114 Ernest Kirk   | 2200  | Michl Shimack  | 809 Christy Young  |
| 1116 Ed McGinnis   | 2200  | James M McVay  | 811 Archie Luton   |
| 1118 Ad Bulletin Press   | 2204<br>2206  | J Frank Gunn   | 811 Leslie F Ranger  |
| * MERCIER  | 2208  | Howard I Word  | 813 F.C. Mimor Chacon phys   |
| 1201 Wm L Graham   | 2210  | Danl A Hanley  | 813 Wm J Minges  |
| 1203 Thomas Berrigan   | 2212  | Abner W Hamilton   | 815 J L Phillips   |
| 1205 Sylvia Pore   | 2115  | Gilbert Taggart  | 815 Clarence A Harvey  |
| 1207 Will H Gillaspy   | 9917  | Wm C Skaggs  | 815B Edw W Wagner  |
| 1209 John W Cleeton  | 2219  | V Tenhoff  | 817 Panda Poterson   |
| 1209 Beulah E Gann   | 2221  | Michl Lillis   | 819 Rafael Ruiz  |
| 1210 James J Day   | *   | PARK   | 819A Mary M Walters  |
| 1211 Geo A James   | 9414  | OLIVE  | 819B Raymond G Alvarez   |
| 1213 Henry H Roark   | 2414  | Fred Forme   | * MADISON AV   |
| 1214 Walter Plourd   | 2415  | Alex Margolia  | 908 Belle Gardner  |
| 1215 Clarence E Sharp  | 2416  | Harry Rubin  | 909 B H Batcheler  |
| 1216 Gilbert W Hall  | 2416  | M Bramble  | 910 Simon Keene  |
| 1217 Jerome E Holtzman   | 2418  | John Corcoran  | 911 Wilford Rogers   |
| 1221 Elmer Norman  | 2420  | C McShane  | 911 Ross M Duncan<br>911 Austin Cummings   |
| 1223 Louis Hadley  | 2422  | A P McGuire  | 912 Saml M Johnson   |
| 1223 Theo E Hadley   | 2424  | G Schmidt  | 10020  |
| 1 LINE   | 2424  | Pov H Hunn   | 916 Ben H Luton  |
|  | 9500  | WABASH<br>David H Butler   | * BELLEVIEW  |
| 21ST (EAST)  |   |  | 1012 Corneline Sher  |
| 21ST (EAST) From 2101 Main e to Cleveland  |   |  | 1012 Cornelius Shay<br>1014 Milton T Harper  |
| From 2101 Main e to Cleveland  | 2502  | Geo D Harver   | 1012 Cornelius Shay<br>1014 Milton T Harper<br>1015 Sterling Johnson   |
| * MAIN   | 2501<br>2502<br>2504  | Geo D Harvey   | 1014 Milton T Harper<br>1015 Sterling Johnson<br>1016 Chas D Dobbins   |
| * MAIN * WALNUT * GRAND  | 2502<br>2504<br>2505  | Geo D Harvey Geo W Palmer Lovis Lombardino   | 1014 Milton T Harper<br>1015 Sterling Johnson<br>1016 Chas D Dobbins   |
| * MAIN  * WALNUT  * GRAND  * MGEE  | 2502<br>2504<br>2505<br>2506<br>2507  | Geo D Harvey Geo W Palmer Lovis Lombardino Andrew W Galler   | 1014 Milton T Harper<br>1015 Sterling Johnson<br>1016 Chas D Dobbins   |
| * MAIN  * WALNUT  * GRAND  * McGEE  and McGee Globe Coal Co  | 2502<br>2504<br>2504<br>2505<br>2506  | louis forbardino grocer Geo D Harvey Geo W Palmer Louis Lombardino Andrew W Galler A B Nance John M Stokley  | 1014 Milton T Harper<br>1015 Sterling Johnson<br>1016 Chas D Dobbins<br>1017 Patk Allen<br>1020 Geo Washington<br>1022 Rena Whittaker<br>* JARBOE  |
| * MAIN * WALNUT * GRAND * MGGEE and McGee Globe Coal Co * HOLMES   | 2502<br>2504<br>2505<br>2506<br>2506<br>2507<br>2511  | louis forbardino grocer Geo D Harvey Geo W Palmer Louis Lombardino Andrew W Galler A B Nance John M Stokley PROSPECT   | 1014 Milton T Harper<br>1015 Sterling Johnson<br>1016 Chas D Dobblus<br>1017 Patk Allen<br>1020 Geo Washington<br>1022 Rena Whittaker  |
| * MAIN  * WALNUT  * GRAND  * McGeE  and McGee Globe Coal Co  * HOLMES  713 Awanda Clearter   | 2502<br>2504<br>2505<br>2506<br>2507  | louis forbardino grocer Geo D Harvey Geo W Palmer Lovis Lombardino Andrew W Galler A B Nance John M Stokley PROSPECT   | 1014 Milton T Harper 1015 Sterling Johnson 1016 Chas D Dobbins 1017 Patk Allen 1020 Geo Washington 1022 Rena Whittaker  * JARBOE  * HOLLY  |
| * MAIN  * WALNUT  * GRAND  * McGeE  and McGee Globe Coal Co  * HOLMES  713 Awanda Clearter   | 2502<br>2504<br>2505<br>2506<br>2507<br>2511<br>*   | Tombardino grocer Geo D Harvey Geo W Palmer Lovis Lombardino Andrew W Galler A B Nance John M Stokley PROSPECT MONTGALL BENTON BOUL  | 1014 Milton T Harper<br>1015 Sterling Johnson<br>1016 Chas D Dobbins<br>1017 Patk Allen<br>1020 Geo Washington<br>1022 Rena Whittaker<br>* JARBOE  |
| * MAIN  * WALNUT  * GRAND  * McGeE  and McGee Globe Coal Co  * HOLMES  713 Amanda Cleayton  715 Albert Brecheisen  715 George Holman  721 Marie Gray   | 2501<br>2502<br>2504<br>2505<br>2506<br>2507<br>2511<br>*<br>*  | louis forbardino grocer Geo D Harvey Geo W Palmer Louis Lombardino Andrew W Galler A B Nance John M Stokley PROSPECT SCOTT MONTGALL BENTON BOUL Edw D Cavender   | 1014 Milton T Harper 1015 Sterling Johnson 1016 Chas D Dobbins 1017 Patk Allen 1020 Geo Washington 1022 Rena Whittaker  * JARBOE  * HOLLY  22D (EAST)  |
| * MAIN  * WALNUT  * GRAND  * McGEE and McGee Globe Coal Co  * HOLMES  713 Abanda Cleayton 715 Albert Brecheisen 715 George Hollman 721 Marie Gray  * CHARLOTTE   | 2501<br>2502<br>2504<br>2505<br>2506<br>2507<br>2511<br>*<br>*<br>*<br>2520<br>2522   | Tombardino grocer Geo D Harvey Geo W Palmer Lovis Lombardino Andrew W Galler A B Nance John M Stokley PROSPECT SCOTT MONTGALL EMNTON BOUL Edw D Cavender Geo F McFall  | 1014 Milton T Harper 1015 Sterling Johnson 1016 Chas D Dobbins 1017 Patk Allen 1020 Geo Washington 1022 Rena Whittaker  * JARBOE  * HOLLY  22D (EAST)  From 2201 Locust e to Hardesty av   |
| * MAIN  * WALNUT  * GRAND  * McGEE  and McGee Globe Coal Co  * HOLMES  713 Amanda Cleayton  715 George Holman  721 Marie Gray  * CHARLOTTE  cor Charlotte Poard of Education   | 2501<br>2502<br>2504<br>2505<br>2506<br>2507<br>2511<br>*<br>*<br>*<br>2520<br>2522<br>2524   | Tombardino grocer Geo D Harvey Geo W Palmer Lovis Lombardino Andrew W Galler A B Nance John M Stokley PROSPECT SCOTT MONTGALL EMNTON BOUL Edw D Cavender Geo F McFall  | 1014 Milton T Harper 1015 Sterling Johnson 1016 Chas D Dobbins 1017 Patk Allen 1020 Geo Washington 1022 Rena Whittaker  * JARBOE  * HOLLY  22D (EAST)  From 2201 Locust e to Hardesty av se cor Grand av Carnie-Goudie Mfg   |
| * MAIN  * WALNUT  * GRAND  * McGEE  and McGee Globe Coal Co  * HOLMES  713 Amanda Cleavton  715 George Holman  721 Marie Gray  * CHARLOTTE  re or Charlotte Poard of Education  Remain Department  | 2501<br>2502<br>2504<br>2505<br>2506<br>2507<br>2511<br>*<br>*<br>*<br>2520<br>2522   | Tombardino grocer Geo D Harvey Geo W Palmer Lovis Lombardino Andrew W Galler A B Nance John M Stokley PROSPECT SCOTT MONTGALL RENTON BOUL Edw D Cavender Geo F McFall Herbert V Young Robt J Johnston  | 1014 Milton T Harper 1015 Sterling Johnson 1016 Chas D Dobbins 1017 Patk Allen 1020 Geo Washington 1022 Rena Whittaker  * JARBOE  * HOLLY  22D (EAST)  From 2201 Locust e to Hardesty av se cor Grand av Carnie-Goudie Mig Co tents  |
| * MAIN  * WALNUT  * GRAND  * McGEE and McGee Globe Coal Co  * HOLMES  713 Amanda Cleavton 715 Albert Brecheisen 715 Georre Holman 721 Marie Gray  * CHARLOTTE ne cor Charlotte Poard of Education Ronair Department 812 Geo Goodrich 814 Chas Williamson   | 2502<br>2504<br>2505<br>2506<br>2506<br>2507<br>2511<br>*<br>*<br>2520<br>2522<br>2524<br>2825<br>2900  | Tous forbardino grocer Geo D Harvey Geo W Palmer Lovis Lombardino Andrew W Galler A B Nance John M Stokley PROSPECT SCOTT MONTGALL BENTON BOUL Edw D Cavender Geo F McFall Herbert V Young Robt J Johnston KANSAS AV   | 1014 Milton T Harper 1015 Sterling Johnson 1016 Chas D Dobbins 1017 Patk Allen 1020 Geo Washington 1022 Rena Whittaker * JARBOE * HOLLY  22D (EAST)  From 2201 Locust e to Hardesty av se cor Grand av Carnie-Goudie Mig Co tents 207 J R Scott restr  |
| * MAIN  * WALNUT  * GRAND  * McGEE and McGee Globe Coal Co  * HOLMES  713 Amanda Cleavton 715 Albert Brecheisen 715 George Holman 721 Marie Gray  * CHARLOTTE ne cor Charlotte Poard of Education Record Holman  812 Geo Goodrich 814 Chas Williamson 815-23 Golden Star Polish Mfg Co   | 2502<br>2504<br>2505<br>2506<br>2506<br>2507<br>2511<br>*<br>*<br>2520<br>2522<br>2524<br>2825<br>2900  | Tous forbardino grocer Geo D Harvey Geo W Palmer Lovis Lombardino Andrew W Galler A B Nance John M Stokley PROSPECT SCOTT MONTGALL BENTON BOUL Edw D Cavender Geo F McFall Herbert V Young Robt J Johnston KANSAS AV   | 1014 Milton T Harper 1015 Sterling Johnson 1016 Chas D Dobbins 1017 Patk Allen 1020 Geo Washington 1022 Rena Whittaker * JARBOE * HOLLY  22D (EAST)  From 2201 Locust e to Hardesty av se cor Grand av Carnie-Goudie Mig Co tents 207 J R Scott restr  |
| * MAIN  * WALNUT  * GRAND  * McGEE  and McGee Globe Coal Co  * HOLMES  713 Amanda Cleayton  715 George Holman  721 Marie Gray  * CHARLOTTE  ne cor Charlotte Poard of Education  Royal Department  812 Geo Goodrich  814 Chas Williamson  815-23 Golden Star Polish Mfg Co  816 Alten Robinson   | 2501<br>2504<br>2504<br>2505<br>2506<br>2507<br>2511<br>*<br>*<br>2°20<br>2°22<br>2°24<br>2825<br>*<br>2900<br>2902<br>2902                         | Tombardino grocer Geo D Harvey Geo W Palmer Lovis Lombardino Andrew W Galler A B Nance John M Stokley PROSPECT SCOTT MONTGALL BENTON BOUL Edw D Cavender Geo F McFall Herbert V Young Robt J Johnston KANSAS AV Walla Leviston Stephen B Hutchings Corl A Hallen   | 1014 Milton T Harper 1015 Sterling Johnson 1016 Chas D Dobbins 1017 Patk Allen 1020 Geo Washington 1022 Rena Whittaker  * JARBOE  * HOLLY  22D (EAST)  From 2201 Locust e to Hardesty av se cor Grand av Carnie-Goudie Mfg Co tents 207 J R Scott restr 211 W J Birrell used cars se cor Oak Journal Post se cor Oak Kansas City Janual                  |
| * MAIN  * WALNUT  * GRAND  * McGEE and McGee Globe Coal Co  * HOLMES  713 Amanda Cleavton 715 Albert Brecheisen 715 George Holman 721 Marie Gray  * CHARLOTTE ne cor Charlotte Poard of Education Recommended Commended 812 Geo Goodrich 814 Chas Williamson 815-23 Golden Star Polish Mfg Co 816 Alten Robinson  * CAMPBELL   | 2501<br>2504<br>2504<br>2505<br>2506<br>2507<br>2511<br>*<br>*<br>2°20<br>2°22<br>2°24<br>2825<br>*<br>2900<br>2902<br>2902                         | Tombardino grocer Geo D Harvey Geo W Palmer Lovis Lombardino Andrew W Galler A B Nance John M Stokley PROSPECT SCOTT MONTGALL BENTON BOUL Edw D Cavender Geo F McFall Herbert V Young Robt J Johnston KANSAS AV Walla Leviston Stephen B Hutchings Corl A Hallen   | 1014 Milton T Harper 1015 Sterling Johnson 1016 Chas D Dobbins 1017 Patk Allen 1020 Geo Washington 1022 Rena Whittaker  * JARBOE  * HOLLY  22D (EAST)  From 2201 Locust e to Hardesty av se cor Grand av Carnie-Goudie Mfg Co tents 207 J R Scott restr 211 W J Birrell used cars se cor Oak Journal Post se cor Oak Kansas City Janual                  |
| * MAIN  * WALNUT  * GRAND  * McGEE and McGee Globe Coal Co  * HOLMES  713 Amanda Cleavton 715 George Holman 721 Marie Gray  * CHARLOTTE ne cor Charlotte Poard of Education Remain Department 812 Geo Goodrich 814 Chas Williamson 815-23 Golden Star Polish Mfg Co 816 Alten Robinson  * CAMPBELL  or Campbell City Lee & Storage Co  | 2501<br>2504<br>2505<br>2506<br>2506<br>2511<br>*<br>*<br>*<br>2522<br>2524<br>2825<br>2904<br>2902<br>2904<br>2908<br>2908                         | Tombardino grocer Geo D Harvey Geo W Palmer Lovis Lombardino Andrew W Galler A B Nance John M Stokley PROSPECT SCOTT MONTGALL BENTON BOUL Edw D Cavender Geo F McFall Herbert V Young Robt J Johnston KANSAS AV Walla Leviston Stephen B Hutchings Corl A Hallen   | 1014 Milton T Harper 1015 Sterling Johnson 1016 Chas D Dobbins 1017 Patk Allen 1020 Geo Washington 1022 Rena Whittaker  * JARBOE  * HOLLY  22D (EAST)  From 2201 Locust e to Hardesty av se cor Grand av Carnie-Goudie Mfg Co tents 207 J R Scott restr 211 W J Birrell used cars se cor Oak Journal Post se cor Oak Kansas City Janual                  |
| * MAIN  * WALNUT  * GRAND  * McGEE and McGee Globe Coal Co  * HOLMES  713 Amanda Cleavton 715 Albert Brecheisen 715 George Holman 721 Marie Grav  * CHARLOTTE ne cor Charlotte Poard of Education Remain Department 812 Geo Goodrich 814 Chas Williamson 815-23 Golden Star Polish Mfg Co 816 Alten Robinson  * CAMPBELL cor Campbell Civ Ice & Storage Co 907 Arthur Campbell 911 John A Kennedy  | 2502<br>2504<br>2505<br>2506<br>2506<br>2507<br>2511<br>*<br>*<br>2°20<br>2°22<br>2°24<br>2825<br>*<br>2900<br>2902<br>2904<br>2906<br>2906<br>2916 | Tombardino grocer Geo D Harvey Geo W Palmer Lovis Lombardino Andrew W Galler A B Nance John M Stokley PROSPECT SCOTT MONTGALL BENTON BOUL Edw D Cavender Geo F McFall Herbert V Young Robt J Johnston KANSAS AV Walla Leviston Stenhen B Hutchings Cerl A Hallen Albert F Hawkins Walter C Manck Arthur Hanneman                       | 1014 Milton T Harper 1015 Sterling Johnson 1016 Chas D Dobbins 1017 Patk Allen 1020 Geo Washington 1022 Rena Whittaker * JARBOE * HOLLY  22D (EAST)  From 2201 Locust e to Hardesty av se cor Grand av Carnie-Goudie Mfg Co tents 207 J R Scott restr 211 W J Birrell used cars se cor Oak Kansas City Journal * LOCUST 608 Sherman Cohn 610 James Adams |
| * MAIN  * WALNUT  * GRAND  * McGEE and McGee Globe Coal Co  * HOLMES  713 Amanda Cleavton  715 Ceorre Holman  721 Marie Gray  * CHARLOTTE ne cor Charlotte Poard of Education  812 Geo Goodrich  \$14 Chas Williamson  \$15-23 Golden Star Polish Mfg Co  \$16 Alten Rebinson  * CAMPBELL  cor Cannbell City Ice & Storage Co  907 Arthur Campbell  911 John A Kennedy  914 Ora Davis  | 2502<br>2504<br>2505<br>2506<br>2506<br>2507<br>2511<br>*<br>*<br>2°20<br>2°22<br>2°24<br>2825<br>*<br>2900<br>2902<br>2904<br>2906<br>2906<br>2916 | Tombardino grocer Geo D Harvey Geo W Palmer Lovis Lombardino Andrew W Galler A B Nance John M Stokley PROSPECT SCOTT MONTGALL BENTON BOUL Edw D Cavender Geo F McFall Herbert V Young Robt J Johnston KANSAS AV Walla Leviston Stenhen B Hutchings Cerl A Hallen Albert F Hawkins Walter C Manck Arthur Hanneman                       | 1014 Milton T Harper 1015 Sterling Johnson 1016 Chas D Dobbins 1017 Patk Allen 1020 Geo Washington 1022 Rena Whittaker * JARBOE * HOLLY  22D (EAST)  From 2201 Locust e to Hardesty av se cor Grand av Carnie-Goudie Mfg Co tents 207 J R Scott restr 211 W J Birrell used cars se cor Oak Kansas City Journal * LOCUST 608 Sherman Cohn 610 James Adams |
| * MAIN  * WALNUT  * GRAND  * McGEE and McGee Globe Coal Co  * HOLMES  713 Amanda Cleavton 715 Albert Brecheisen 715 George Holman 721 Marie Gray  * CHARLOTTE ne cor Charlotte Poard of Education R12 Geo Goodrich 814 Chas Williamson 815-23 Golden Star Polish Mfg Co 816 Alten Robinson  * CAMPBELL cor Campbell City Ice & Storage Co 907 Arthur Campbell 911 John A Kennedy 914 Ora Davis 914 Chas Obannon  | 2502<br>2504<br>2505<br>2506<br>2506<br>2507<br>2511<br>*<br>*<br>2°20<br>2°22<br>2°24<br>2825<br>*<br>2900<br>2902<br>2904<br>2906<br>2906<br>2916 | Tombardino grocer Geo D Harvey Geo W Palmer Lovis Lombardino Andrew W Galler A B Nance John M Stokley PROSPECT SCOTT MONTGALL BENTON BOUL Edw D Cavender Geo F McFall Herbert V Young Robt J Johnston KANSAS AV Walla Leviston Stenhen B Hutchings Cerl A Hallen Albert F Hawkins Walter C Manck Arthur Hanneman                       | 1014 Milton T Harper 1015 Sterling Johnson 1016 Chas D Dobbins 1017 Patk Allen 1020 Geo Washington 1022 Rena Whittaker * JARBOE * HOLLY  22D (EAST)  From 2201 Locust e to Hardesty av se cor Grand av Carnie-Goudie Mfg Co tents 207 J R Scott restr 211 W J Birrell used cars se cor Oak Kansas City Journal * LOCUST 608 Sherman Cohn 610 James Adams |
| * MAIN  * WALNUT  * GRAND  * McGEE  and McGee Globe Coal Co  * HOLMES  713 Amanda Cleayton  715 Albert Brecheisen  715 George Holman  721 Marie Gray  * CHARLOTTE  ne cor Charlotte Poard of Education  812 Geo Goodrich  \$714 Chas Williamson  815-23 Golden Star Polish Mfg Co  816 Alten Robinson  * CAMPBELL  cor Campbell City Ice & Storage Co  907 Arthur Campbell  911 John A Kennedy  914 Ora Davis  914 Chas Obannon  916 Anna Parr   | 2502<br>2504<br>2505<br>2506<br>2506<br>2507<br>2511<br>*<br>*<br>2°20<br>2°22<br>2°24<br>2825<br>*<br>2900<br>2902<br>2904<br>2906<br>2906<br>2916 | Tombardino grocer Geo D Harvey Geo W Palmer Lovis Lombardino Andrew W Galler A B Nance John M Stokley PROSPECT SCOTT MONTGALL BENTON BOUL Edw D Cavender Geo F McFall Herbert V Young Robt J Johnston KANSAS AV Walla Leviston Stenhen B Hutchings Cerl A Hallen Albert F Hawkins Walter C Manck Arthur Hanneman                       | 1014 Milton T Harper 1015 Sterling Johnson 1016 Chas D Dobbins 1017 Patk Allen 1020 Geo Washington 1022 Rena Whittaker * JARBOE * HOLLY  22D (EAST)  From 2201 Locust e to Hardesty av se cor Grand av Carnie-Goudie Mfg Co tents 207 J R Scott restr 211 W J Birrell used cars se cor Oak Kansas City Journal * LOCUST 608 Sherman Cohn 610 James Adams |
| * MAIN  * WALNUT  * GRAND  * McGEE  and McGee Globe Coal Co  * HOLMES  713 Amanda Cleayton  715 Albert Brecheisen  715 George Holman  721 Marie Gray  * CHARLOTTE  ne cor Charlotte Poard of Education  * Romair Department  812 Geo Goodrich  \$14 Chas Williamson  \$15-23 Golden Star Polish Mfg Co  \$16 Alten Robinson  * CAMPBELL  cor Campbell City Ice & Storage Co  907 Arthur Campbell  911 John A Kennedy  914 Ora Davis  914 Chas Obannon  916 Anna Parr  917 Dauglas W Moad restr  918 Louise Robinson          | 2502<br>2504<br>2505<br>2506<br>2506<br>2507<br>2511<br>*<br>*<br>2°20<br>2°22<br>2°24<br>2825<br>*<br>2900<br>2902<br>2904<br>2906<br>2906<br>2916 | Tombardino grocer Geo D Harvey Geo W Palmer Lovis Lombardino Andrew W Galler A B Nance John M Stokley PROSPECT SCOTT MONTGALL BENTON BOUL Edw D Cavender Geo F McFall Herbert V Young Robt J Johnston KANSAS AV Walla Leviston Stenhen B Hutchings Cerl A Hallen Albert F Hawkins Walter C Manck Arthur Hanneman                       | 1014 Milton T Harper 1015 Sterling Johnson 1016 Chas D Dobbins 1017 Patk Allen 1020 Geo Washington 1022 Rena Whittaker * JARBOE * HOLLY  22D (EAST)  From 2201 Locust e to Hardesty av se cor Grand av Carnie-Goudie Mfg Co tents 207 J R Scott restr 211 W J Birrell used cars se cor Oak Kansas City Journal * LOCUST 608 Sherman Cohn 610 James Adams |
| * MAIN  * WALNUT  * GRAND  * MeGEE  and McGee Globe Coal Co  * HOLMES  713 Amanda Cleayton  715 Albert Brecheisen  715 George Holman  721 Marie Gray  * CHARLOTTE  ne cor Charlotte Poard of Education  Romair Denartment  812 Geo Goodrich  814 Chas Williamson  815-23 Golden Star Polish Mfg Co  816 Alten Robinson  * CAMPBELL  cor Cammbell City Ice & Storage Co  907 Arthur Campbell  911 John A Kennedy  914 Ora Davis  914 Chas Obannon  916 Anna Parr  917 Dauglas W Moad restr  918 Louise Robinson  919 D W Moad | 2502<br>2504<br>2505<br>2506<br>2506<br>2507<br>2511<br>*<br>*<br>2°20<br>2°22<br>2°24<br>2825<br>*<br>2900<br>2902<br>2904<br>2906<br>2906<br>2916 | Tombardino grocer Geo D Harvey Geo W Palmer Lovis Lombardino Andrew W Galler A B Nance John M Stokley PROSPECT SCOTT MONTGALL BENTON BOUL Edw D Cavender Geo F McFall Herbert V Young Robt J Johnston KANSAS AV Walla Leviston Stenhen B Hutchings Cerl A Hallen Albert F Hawkins Walter C Manck Arthur Hanneman                       | 1014 Milton T Harper 1015 Sterling Johnson 1016 Chas D Dobbins 1017 Patk Allen 1020 Geo Washington 1022 Rena Whittaker * JARBOE * HOLLY  22D (EAST)  From 2201 Locust e to Hardesty av se cor Grand av Carnie-Goudie Mfg Co tents 207 J R Scott restr 211 W J Birrell used cars se cor Oak Kansas City Journal * LOCUST 608 Sherman Cohn 610 James Adams |
| * MAIN  * WALNUT  * GRAND  * McGEE and McGee Globe Coal Co  * HOLMES  713 Amanda Cleavton 715 Albert Brechelsen 715 George Holman 721 Marie Gray  * CHARLOTTE ne cor Charlotte Poard of Education 812 Geo Goodrich 814 Chas Williamson 815-23 Golden Star Polish Mfg Co 816 Alten Robinson  * CAMPBELL cor Campbell City Ice & Storage Co 907 Arthur Campbell 911 John A Kennedy 914 Chas Obannon 914 Chas Obannon 915 Anna Parr 917 Dauglas W Moad restr 918 Louise Robinson 919 D W Moad 920 Edw E Thomas                  | 2502<br>2504<br>2505<br>2506<br>2506<br>2507<br>2511<br>*<br>*<br>2°20<br>2°22<br>2°24<br>2825<br>*<br>2900<br>2902<br>2904<br>2906<br>2906<br>2916 | Tombardino grocer Geo D Harvey Geo W Palmer Lovis Lombardino Andrew W Galler A B Nance John M Stokley PROSPECT SCOTT MONTGALL BENTON BOUL Edw D Cavender Geo F McFall Herbert V Young Robt J Johnston KANSAS AV Walla Leviston Stenhen B Hutchings Cerl A Hallen Albert F Hawkins Walter C Manck Arthur Hanneman                       | 1014 Milton T Harper 1015 Sterling Johnson 1016 Chas D Dobbins 1017 Patk Allen 1020 Geo Washington 1022 Rena Whittaker * JARBOE * HOLLY  22D (EAST)  From 2201 Locust e to Hardesty av se cor Grand av Carnie-Goudie Mfg Co tents 207 J R Scott restr 211 W J Birrell used cars se cor Oak Kansas City Journal * LOCUST 608 Sherman Cohn 610 James Adams |
| * MAIN  * WALNUT  * GRAND  * MeGEE  and McGee Globe Coal Co  * HOLMES  713 Amanda Cleayton  715 Albert Brecheisen  715 George Holman  721 Marie Gray  * CHARLOTTE  ne cor Charlotte Poard of Education  Romair Denartment  812 Geo Goodrich  814 Chas Williamson  815-23 Golden Star Polish Mfg Co  816 Alten Robinson  * CAMPBELL  cor Cammbell City Ice & Storage Co  907 Arthur Campbell  911 John A Kennedy  914 Ora Davis  914 Chas Obannon  916 Anna Parr  917 Dauglas W Moad restr  918 Louise Robinson  919 D W Moad | 2502<br>2504<br>2505<br>2506<br>2506<br>2507<br>2511<br>*<br>*<br>2°20<br>2°22<br>2°24<br>2825<br>*<br>2900<br>2902<br>2904<br>2906<br>2906<br>2916 | Tombardino grocer Geo D Harvey Geo W Palmer Lovis Lombardino Andrew W Galler A B Nance John M Stokley PROSPECT SCOTT MONTGALL, BENTON BOUL Edw D Cavender Geo F McFall Herbert V Young Robt J Johnston KANSAS AV Walla Leviston Stenhen B Hutchings Corl A Hallen Albert F Hawkins Walter C Manck Arthur Hannemann Saml Priedman AGNES | 1014 Milton T Harper 1015 Sterling Johnson 1016 Chas D Dobbins 1017 Patk Allen 1020 Geo Washington 1022 Rena Whittaker * JARBOE * HOLLY  22D (EAST)  From 2201 Locust e to Hardesty av se cor Grand av Carnie-Goudie Mfg Co tents 207 J R Scott restr 211 W J Birrell used cars se cor Oak Kansas City Journal * LOCUST 608 Sherman Cohn 610 James Adams |









# **KCMO Map**



#### **Disclaimer**

While the City of Kansas City, Missouri makes every effort to representations of any kind are made regarding information, data or services provided. In no event shall the City of Kansas City, MO, be liable in any way to the users of this data. Users of this data shall hold the City of Kansas City, MO, harmless in all matters and accounts arising from the use and/or accuracy of this data.

data.

Flood Plains - The flood plains portrayed on this graphic represent the approximate boundaries of the floodway and flood fringe shown within the Federal Emergency Management Agency National Flood Insurance Program Q3 Flood Data digital maps. The graphics were developed by custom fitting flood plain boundaries, one watershed at a time, to stream centerlines delineated on GPS controlled mapping, which had accuracies of plus or minus 12 feet. Although this graphical depiction may be useful for highlighting proximity to potential flooding, it cannot be used to assess the necessity for flood insurance or the certainty that a parcel or building lies within the floodway or flood fringe. Primary-(100 year) Secondary-(500 year)

#### **KCMO Map**

#### Legend

CityLimit

#### Streets

#### LAYER

- ZIP Code boundary
- Vacated roads
- Streets & roads in public ROW
- State highways
- Section line
- School District boundary
- Rivers and lakes
- Railroads, active
- Railroads, Mainline
- Railroads abandoned
- RFlag
- Public Streets, Non-addressable
- Private streets and drives, stadium roads, levee roads not network connected
- Private streets and drives
- Private road public traffic
- Police Division boundary
- Parkways and boulevards
- Park roads
- Park boundary
- Outer roads, frontage roads
- Non-street addressable features
- Non-addressable Non-street features
- Minor water features, unnamed
- Minor water bodies, unnamed
- Minor stream courses
- Major named tributaries
- MCD/Township boundary
- Limited access freeways
- LFlag
- Interstate Highway System
- Highway construction
- Fire District boundary
- Election Precinct boundary
- County highways and roads
- City boundary
- Airports roadways non-public
- Airport runways and taxiways
- Airport boundary
- 1990 Census Tract boundary
- 1990 Census Block boundary
- Parcels

#### Disclaimer

While the City of Kansas City, Missouri makes every effort to representations of any kind are made regarding information, data or services provided. In no event shall the City of Kansas City, MO, be liable in any way to the users of this data. Users of this data shall hold the City of Kansas City, MO, harmless in all matters and accounts arising from the use and/or accuracy of this data.

Flood Plains - The flood plains portrayed on this graphic represent the approximate boundaries of the floodway and flood fringe shown within the Federal Emergency Management Agency National Flood Insurance Program Q3 Flood Data digital maps. The graphics were developed by custom fitting flood plain boundaries, one watershed at a time, to stream centerlines delineated on GPS controlled mapping, which had accuracies of plus or minus 12 feet. Although this graphical depiction may be useful for highlighting proximity to potential flooding, it cannot be used to assess the necessity for flood insurance or the certainty that a parcel or building lies within the floodway or flood fringe. Primary-(100 year) Secondary-(500 year)

#### **KCMO Map**

Parcel Address: 1829 MADISON AVE

Parcel PIN (City Number): 123698

Parcel APN (County Number): JA29410120502000000

Owner Info: THE SCHOOL DISTRICT OF KC

**1211 MC GEE** 

KANSAS CITY, MO 64106-

Council District: 4

School District: KANSAS CITY MISSOURI 110

1990 Census Neighborhood: Westside North

Bulky item day (month): 1st (every)

Trash day: Monday

Subdivision: JARBOES ADD

Assessed Land Value: 14984

Assessed Improvement Value: 122324

Zoning: R4

Legal Description: /JARBOES ADD LOTS 213 THRU 217& LOT 218 S 107


FT BLK 8 & VACALY E OF & ADJ

#### **Disclaimer**

While the City of Kansas City, Missouri makes every effort to representations of any kind are made regarding information, data or services provided. In no event shall the City of Kansas City, MO, be liable in any way to the users of this data. Users of this data shall hold the City of Kansas City, MO, harmless in all matters and accounts arising from the use and/or accuracy of this data.

data.

Flood Plains - The flood plains portrayed on this graphic represent the approximate boundaries of the floodway and flood fringe shown within the Federal Emergency Management Agency National Flood Insurance Program Q3 Flood Data digital maps. The graphics were developed by custom fitting flood plain boundaries, one watershed at a time, to stream centerlines delineated on GPS controlled mapping, which had accuracies of plus or minus 12 feet. Although this graphical depiction may be useful for highlighting proximity to potential flooding, it cannot be used to assess the necessity for flood insurance or the certainty that a parcel or building lies within the floodway or flood fringe. Primary-(100 year) Secondary-(500 year)




UNITED STATES GEOLOGICAL SURVEY 7.5 MINUTE SERIES TOPOGRAPHIC MAP 1:31,680 SCALE




| 0 | 0.25     | 0.5    | 0.75 1   | 1 1.2 | 25 1.5        | 1.75<br>Miles |
|---|----------|--------|----------|-------|---------------|---------------|
| 0 | 7501,500 | 3,000  | 4,500    | 6,000 | 7,500<br>Feet | IVIIIes       |
| 0 | 0.25 0.5 | 0.75 1 | 1.25 1.5 |       |               |               |

KANSAS CITY, MISSOURI 1940




UNITED STATES GEOLOGICAL SURVEY 7.5 MINUTE SERIES TOPOGRAPHIC MAP 1:24,000 SCALE





KANSAS CITY, MISSOURI 1957




UNITED STATES GEOLOGICAL SURVEY 7.5 MINUTE SERIES TOPOGRAPHIC MAP 1:24,000 SCALE



| 0 | 0.125 0.2 | 25    | 0.5   | 0.75  | 1     | 1.25<br>Miles |
|---|-----------|-------|-------|-------|-------|---------------|
| 0 | 5001,000  | 2,000 | 3,000 | 4,000 | 5,000 | 6,000<br>Feet |
| • | 0.25      | 0.5   | 1     |       | Kilor | meters        |

KANSAS CITY, MISSOURI 1964



UNITED STATES GEOLOGICAL SURVEY 7.5 MINUTE SERIES TOPOGRAPHIC MAP 1:24,000 SCALE



| 0 | 0.125 0.2 | 25    | 0.5   | 0.75  | 1            | 1.25<br>Miles |
|---|-----------|-------|-------|-------|--------------|---------------|
| 0 | 5001,000  | 2,000 | 3,000 | 4,000 | 5,000        | 6,000<br>Feet |
| 0 | 0.25      | 0.5   | 1     |       | Kilor<br>1.5 | meters        |

KANSAS CITY, MISSOURI 1970

# Jackson Co.

# Wells of Missouri

**Groundwater Well** 

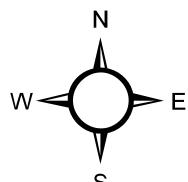
Digital Compilation and Cartography by Kevin James Water Resources Center - Rolla, MO February 2007

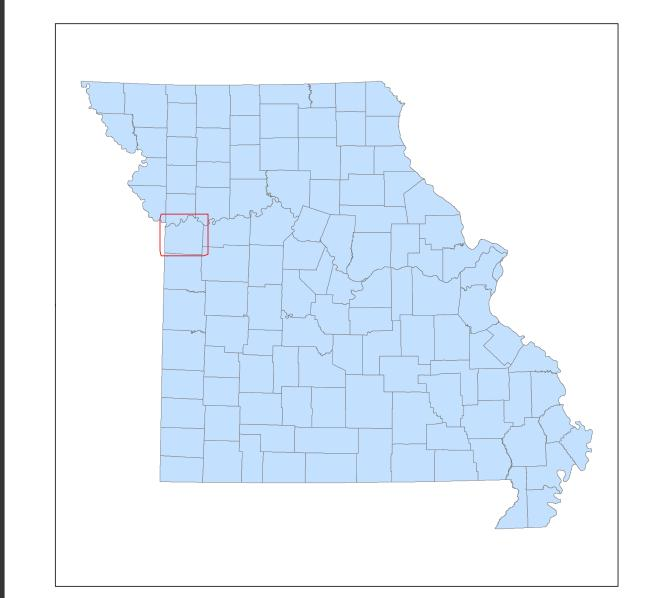
# Instructions:

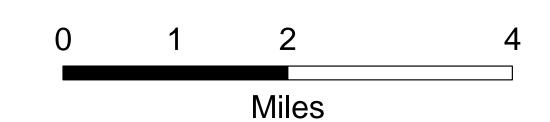
This map is best viewed in Adobe Acrobat Reader Version 7.0 or later.

Hyperlinks to well strip log files can be activated by clicking below the groundwater well points found on the map.

Zoom to area of interest to view logs in that area.

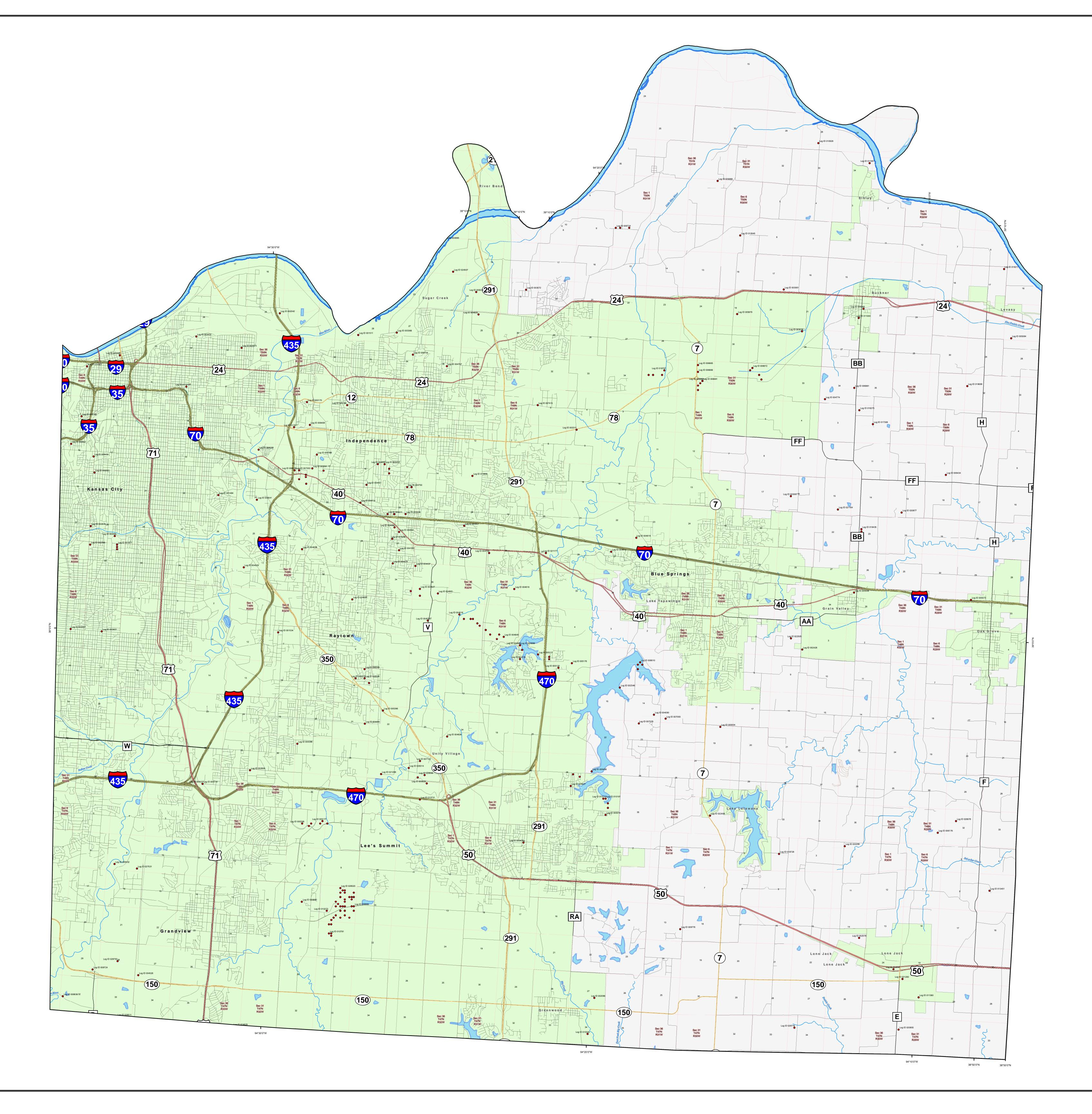








Although all data in this data set have been compiled by the Missouri Department of Natural Resources, no warranty, expressed or implied, is made by the department as to the accuracy of the data and related materials.



# APPENDIX D ASSESOR AND ENVIRONMENTAL PROFESSIONAL RESUME



#### Rachel T. Norton

#### **Environmental Scientist/Project Manager**

Tetra Tech EM Inc.

#### EDUCATION/SPECIAL TRAINING

B.A., Environmental Science and Policy, University of Kansas, Lawrence, 1998

Tetra Tech Project Management I Online Training Course

Tetra Tech Project Management II Training

Department of Homeland Security-IS-200 Incident Command System Training for Federal Disaster Workers

Field Assessment and Survey Tool (FAST) technology

Field Documentation and Field Screening Training

HazMat ID Portable Instrument

Level A Personal Protective Response Equipment

Clandestine Methamphetamine Laboratory Response Training

**Mold Inspector Training** 

Mold Assessment Workshop

Niton, XRF Spectrum Analyzer Training

RMD, XRF Training

#### REGISTRATIONS/CERTIFICATIONS

40-hour Occupational Safety and Health Administration (OSHA) Health and Safety for Hazardous Waste Operations

8-hour Refresher OSHA Health and Safety for Hazardous Waste Operations

CPR/First Aid

Asbestos Inspector, Hawaii (license number HIASB-2751)

Asbestos Inspector, Pennsylvania

Asbestos Inspector, Iowa

Asbestos Inspector, Kansas

Asbestos Inspector, Missouri (license number 7011082603MOMR8463)

Lead Inspector, Hawaii (license number PB-0133)

Lead Inspector, Kansas (license number KS04-4082)

Lead Inspector, Missouri (license number 040107-3830)

#### PROFESSIONAL EXPERIENCE

Ms. Norton is a Project Manager and an Emergency Responder with a wide range of professional and technical experience. Her technical skills come from her attendance at numerous training sessions and her extensive fieldwork. She has received certificates of completion and proficiency in Level-A Personal Protective Equipment (PPE), the HazMat ID Portable Instrument, the Department of Homeland Security-IS-200 Incident Command System Training for Federal Disaster Workers, and the Tetra Tech Mold Assessment Workshop. Ms. Norton has attended training sessions related to municipal water supply systems and related water quality and system security issues at the Midwest Security and Preparedness conference in 2004. She is trained in emergency response activities for chemical, biological or radiological agents. Ms. Norton is qualified to collect a variety of media including air, water, soil and those affected with asbestos, lead and mold. She can effectively interpret critical analytical data to clients. She is able to develop environmental management plans and provide technical support to environmental policy development initiatives.

#### **Project Management**

Power & Light Redevelopment District - Ms. Norton is the Project Manager at the Power & Light Redevelopment District (Power & Light). Power & Light is a nine-square city block area that has currently undergone massive site clearing initiatives to prepare the sites for the developers. The dynamic nine-block mixed-use development will include more than 3-million square feet of destination entertainment and shopping, in addition to office, residential, and parking facilities. She and her teams are responsible for performing all environmental consulting work at the Power & Light project site, including demolition, and environmental abatement in the existing buildings and parking lots including the remediation of any contaminated soils. Her responsibilities include providing a point of contact to city project managers for any and all work occurring in the field, securing state tax-credits for buildings participating in the Missouri Department of Natural Resources (MDNR) Brownfield's / Voluntary Cleanup Program (BVCP), defining specifications and scope of work and overall oversight for all active blocks. Her team recently won an environmental achievement award from the City of Kansas City, Missouri. This project also won the American Public Works Association (APWA) Project of the Year Award for the Environment Category, 10 to 100 Million for Environmental Abatement and Building Design.

Asbestos Surveys, Caruthersville, Missouri – Ms. Norton was the project manager responsible for the inspection and final report documentation for over 140 residential properties ravished by an F-4 tornado that his the town of Caruthersville, Missouri. She worked closely with the Mayor and Disaster Response Manager as they reported to the Federal Emergency Management Agency. Her work led to ensure adequate funding for clean up and re-building strategies. The damaged properties scheduled for demolition needed asbestos inspections prior to demolition activities, in order to comply with the United States Environmental Protection Agency (EPA) National Emission Standard for Hazardous Air Pollutants – Asbestos (NESHAP) 40 CFR, Part 61, Subpart M—specifically, Section 61.145, Standard for Demolition and Renovation.

Mold Assessment and Remediation – Ms. Norton was the project manager responsible for providing industrial hygiene consulting services at residential barracks for the Fort Riley Army Base, in Ft. Riley, Kansas. She was tasked to identify the presence of mold spores on building materials. The scope of work included providing a summary, recommendations, and conclusions from a visual assessment and sampling event. Remedial recommendations were included in the final report and included goals of remediation that are to remove and/or clean contaminated materials in a way that prevents the emission of fungi and dust contaminated with fungi from leaving the work area and entering an occupied or non-abatement area, while protecting the health of workers performing the abatement. She also acted as the health and safety professional with experience performing microbial investigations for the duration of the project. She has also been the project manager responsible for providing industrial hygiene consulting services at a large retirement village in Prairie Village Kansas. The scope of work consisted of A visual inspection, sampling and remedial design.

#### **Environmental Sampling**

*Hazardous Materials Surveys* – Ms. Norton is certified in Hawaii, Nebraska and Missouri to perform asbestos inspections and is certified in Kansas, Missouri and Nebraska to perform lead based paint inspections. Ms. Norton has performed numerous hazardous materials surveys for American Airlines, the City of Kansas City, Missouri and other municipalities, the University of Missouri – Kansas City (UMKC), Verizon Wireless, commercial property owners throughout the country and on United States Air Force and Naval bases in Hawaii and California. Specific Hazardous Materials Survey's Ms. Norton has participated and/or lead include 150 single family homes damaged by tornados in Caruthersville, Missouri, the 4-story 175,000 square foot Miller-Nichols Library on the UMKC Campus, a 9-story and 3 story, temporary housing structure on the United States Coronado Naval Base in San Diego, California and 70 single and multi-family homes on the United States Hickam Air force Base in Honolulu, Hawaii.

#### Rachel T Norton, Tetra Tech EM Inc.

He has worked with these clients to achieve compliance in order to avoid future litigation and the safety of personnel at these locations. She is experienced with calibrating equipment use in detecting lead and assessing these contaminants.

Asbestos and Lead-Based Paint Inspections and Reporting- Ms. Norton is certified in Hawaii, Kansas, and Missouri to perform asbestos inspections. Ms. Norton has performed numerous asbestos inspections for local municipalities, Verizon Wireless, local government agencies, school districts, property owners and local housing authorities. She is certified in Hawaii, Kansas and Missouri to perform lead-based paint (LBP) inspections. She has performed numerous lead inspections for property owners, local housing authorities and the MDNR BVCP. She has worked with property owners to achieve compliance to ensure tenant safety. She is experienced with calibrating equipment necessary for assessing contaminants. She continues to implement safety protocols and derives at compliance solutions for municipal and private industry clients.

Mold Inspections and Reporting - Ms. Norton has performed numerous inspections for the presence of mold and mold spores, and has sampled outdoor and indoor air for the presence of contaminants, including mold. Ms. Norton is proficient in the use a Delmhorst Moisture Check® moisture meter to determine the percent moisture and/or moisture content of suspect building materials. She is skilled in the use of a hygrometer to determine the relative humidity of the areas assessed. Ms. Norton performed air monitoring and tape sampling, to identify the presence of mold in individual residents, and large commercial and industrial facilities.

Carbon Black- Ms. Norton was an expert witness in a legal case involving Carbon Black; petroleum based carcinogenic dust. She participated in lengthy depositions involving Native American Tribal communities. She led a team of sampling professionals on a multi-location sampling event to identify the presence of Carbon Black. The sampling event was executed to obtain representative particulate samples from several commercial, residential, and government locations in Ponca City, Oklahoma. The samples were characterized for carbon black (a submicron black carbon powder commercially produced under controlled conditions by burning hydrocarbons in insufficient air utilizing Transmission Electron Microscopy [TEM] and Energy Dispersive X-ray [EDX]). The overall goals of particulate sampling were to collect samples that were representative of the contaminated area. To achieve this goal, areas that appeared to contain black particulates were sampled. The purpose of collecting black particulate was to identify if these samples contained materials consistent or inconsistent with manufactured carbon black. Her efforts were instrumental in settling the legal case and for ensuring stricter standards for the Carbon Black manufacturing company.

#### **Environmental Analysis and Permitting**

Environmental Site Assessments- Ms. Norton has performed numerous Phase I and Phase II Environmental Site Assessments (ESA's) for various private and municipal clients including local Brownfield's task groups, the National Parks Service, Verizon Wireless, local city governments, and real estate development companies. She recently participated in the KC Live development project in downtown Kansas City, Missouri where she completed oversight requirements of the contract. Ms. Norton has experience in completing National Environmental Policy Act (NEPA) reports that identify native endangered or threatened species in sensitive areas. She has researched, completed, and implemented an Environmental Impact Statement (EIS) at a public airport in Virginia.

*Environmental Compliance-* Ms. Norton was responsible for bringing a private company into a compliance status with the creation and implementation of a company wide Storm Water Pollution Prevention Plan. Local, state and federal regulations were researched and addressed to cover

#### Rachel T Norton, Tetra Tech EM Inc.

manufacturing processes in place at the facility. Knowledge of state and local environmental regulations was shared with maintenance and truck garage staff to encourage compliance and reduction of hazardous substances. She was responsible for federal and state annual chemical inventory reporting including Form R and Tier II, Material Safety Data Sheet (MSDS) categorization, and permit renewal for Underground Storage Tanks (UST) and boilers.

#### **Emergency Response and Preparedness**

Graniteville Train Collision and Chlorine Release - In 2005, Ms. Norton assisted the Environmental Protection Agency (EPA) as a Superfund Technical Assessment and Response Team (START) member at the Graniteville Train Collision and Chlorine Release in Graniteville, South Carolina. She was responsible for implementing the FAST technology at the site for the rapid transmission of air monitoring data. She worked to establish evacuation and re-occupation zones for displaced residents. Ms. Norton was responsible for calibrating, maintaining, and compiling air-monitoring data from the mobile Area REAS units. She was also responsible for the inventory, calibration and maintenance of all monitoring and personal protective equipment at the site. Ms. Norton was able to quickly interpret air-monitoring results to derive the acceptable PPE (Level B or C) for the job at hand.

Space Shuttle Columbia Disaster, START Team Member - Ms. Norton participated in the N.A.S.A Space Shuttle Columbia STS 107 Mission Recovery Project. Ms. Norton worked in central Texas as an EPA S.T.A.R.T team member and directly supervised up to 42 individuals on a daily basis. She participated in grueling physical activities required in the field. Ms. Norton was directly responsible for digital photographic documentation, GPS coordinates, entering field data into a Personal Digital Assistant, and assigning sample identification numbers to recovered shuttle materials. Ms. Norton worked closely with representatives from the National Forest Service, EPA, the Tennessee Valley Authority and N.A.S.A for the duration of the project

*Mercury Response-* Ms. Norton is proficient in the latest emergency response training techniques; exercises and equipment expertise pertaining to mercury clean up efforts. She is trained and proficient in operation mercury detection devices including the Lumex and Jerome models. She has participated in over ten residential mercury clean-up projects and has participated in numerous mock mercury spill response scenarios. She is familiar with the chain of command on a mercury site that often involves representatives from the local poison control, fire and emergency medical teams.

**Bioterrorism and Homeland Security-** Ms. Norton worked extensively on a statewide Bioterrorism Needs Assessment Survey for the State of Iowa Department of Public Health. Her duties included researching relevant terms and equipment utilized during a bioterrorism attack. She worked closely with numerous health care facilities across the state to validate information and to relay the importance of accurate facility reporting. This high profile project required technical competency to complete tasks and adhere to strict time constraints.

*Emergency Response Directory-* Ms. Norton was the project manager tasked to complete a telephone and informational directory of emergency response agencies and associated contacts across the nation. The directory included detailed contact information for emergency response agencies such as local emergency planning committees; state emergency management agencies, poison control centers and the United States Coast Guard.

#### PROFESSIONAL ORGANIZATIONS/ASSOCIATIONS

"Environmental Management Commission", City of Kansas City, Missouri, Compliance Committee and Membership and Outreach Chair, October 27, 2006 to Present

"Friends of the Kaw", Protecting the Kansas River. Secretary, 2003 to January 1, 2007

Recycling and Resource Conservation Advisory Board, the City of Lawrence, Secretary, 2000 to 2003

"Bridging the Gap", Environmental Excellence Business Network, Kansas City, Missouri

"Household Hazardous Waste", Waste Reduction and Recycling, the City of Lawrence, Kansas City, Kansas and Missouri.

Member, Society of American Military Engineers, Kansas City, Missouri chapter, 2001 to Present

#### **EMPLOYMENT HISTORY**

2002 to present Tetra Tech Incorporated

415 Oak Street Kansas City, MO

2001 to 2002 BRAL Environmental Services, Incorporated

12411 Wornall Road Kansas City, Missouri

1999 to 2001 the Lawrence Paper Company

Lawrence, Kansas

1998 to 1999 PSI, Incorporated

Lawrence, Kansas

#### PROFESSIONAL REFERENCES

Mr. Dennis Murphey, Office of Environmental Quality. Worked together at Power & Light District and on the Environmental Management Commission. Office Phone (816) 513-3460

Mr. Douglas Dreiling, Bucher, Willis & Ratliff. Worked together at the KC Live re-development project in Kansas City Missouri. (Cell) 913-710-0259

Mr. Michael Odrowski, MWH Global, Capital Improvements Managements Office (CIMO), project manager for work at the KC Live re-development project

#### SECURITY CLEARANCES

General Services Administration (GSA), Heartland, Region 6 (as of 2002) DOD "L" security clearance (as of 2000)



#### Stephanie L. Luebbering Environmental Scientist Tetra Tech EM Inc.

#### PROFESSIONAL EXPERIENCE

Ms. Luebbering has a master's degree in environmental science, more than 6 years of consulting experience, and possesses a variety of skills and relevant professional experience.

#### Verizon Wireless Environmental Services

Ms. Luebbering currently serves as a regional program manager for Tetra Tech's Nationwide Service Agreement with Verizon Wireless Inc. and its legacy companies (i.e., Air Touch Cellular). In this capacity, Ms. Luebbering manages technical, administrative, and financial aspects of Verizon Wireless projects performed in five midwestern states. Contract projects include Phase I Environmental Site Assessments (ESAs); limited site investigations; Phase II ESAs; site remediation services; pollution prevention planning; worker health and industrial hygiene surveys; National Environmental Policy Act (NEPA) summary reports, including NEPA Categorical Exclusion checklists, wetland delineations, and biological evaluations; archaeological surveys; historic property or area surveys; and air permitting. Ms. Luebbering's management responsibilities include maintaining relationships with Verizon Wireless regional real estate managers and attorneys, network engineers, site acquisition consultants, state agencies (USFWS, SHPOs, state conservation agencies), tribal entities, and citizens identified through public involvement.

Because construction of cellular communication towers are federally regulated project by the Federal Communications Commission (FCC), new cellular towers and certain collocations project are subject to Section 106 consultation in accordance with the Advisory Council on Historic Preservation – 36 CFR 800 – and the Nationwide Programmatic Agreement for Review of Effects on Historic Properties for Certain Undertakings. Ms. Luebbering has successfully facilitated Section 106 reviews of over 50 cellular projects through consultations with State Historic Preservation Officers for identification of direct of visual effects those projects may impose on historic properties or resources.

**Tenant Audits** – Ms. Luebbering has also performed tenant environmental reviews at 10 properties in the Kansas City area. The purpose of the environmental reviews were to provide assistance to the property owner in evaluating and minimizing potential adverse effects to the property that could result from the presence, use, handling, and storage of hazardous substances by the tenants. During the environmental reviews, a data form was completed for each tenant, and certain observations were recorded. Based on the observations and Ms. Luebbering's judgment, conditions and concerns were identified and reported. In addition, if anomalous conditions were observed that may relate to hazardous substances, or in Tetra Tech's judgment could, in the future, become a condition that could impact the property, these were reported.

Section 128(a) Assessment – Phase I Investigation – For the Nebraska Department of Environmental Quality (NDEQ), Ms. Luebbering conducted an extensive Phase I Section 128(a) Environmental Site Assessment at PCS Nitrogen, an eligible Brownfields site. The site is a former nitrogen fertilizer manufacturing facility that is currently being demolished and the property is slated for redevelopment. Ms. Luebbering's responsibility for the Phase I Section 128(a) ESA included assessing potential RECs, writing a report providing conclusions regarding potential RECs and recommendations for further work. This project included interpretation of an Environmental Data Resources database report, historical aerials, historic topographic maps, city directory and county assessor information. She also conducted a

#### Stephanie L. Luebbering, Tetra Tech EM Inc.

file review at the NDEQ and EPA in order to research the historical use of the property and potential contamination sources on the site and from adjacent properties.

Section 128(a) Assessment - Phase II Investigation — Ms. Luebbering prepared a work plan, cost estimates, and sampling plan for the Section 128(a) Phase II Investigation at the Atlanta Elevator, Inc. site on behalf of NDEQ. The site is a vacant agricultural chemical distribution/mixing building. The purpose of the Phase II Investigation was to evaluate the presence of hazardous and/or toxic materials at the site. The Phase II activities included surveying the property boundaries, collecting samples from the buried tanker, from the aboveground storage tanks formerly used at the site, on-site soil samples, and on and offsite groundwater samples. A Section 128(a) Assessment Phase II report was prepared along with a Brownfields Property Profile Form.

Air Pollution Construction and Operating Permits, Polk County Iowa – Polk County, Iowa requires facilities that will have air emitting equipment such as an emergency generator to obtain a construction and operating permit from the Polk County Public Works Air Quality Division. Ms. Luebbering has prepared permit applications and obtained the permits for numerous private telecommunication towers proposed to be located in Polk County, Iowa.

Resource Conservation and Recovery Act (RCRA) – For the Environmental Protection Agency (EPA), Ms. Luebbering has conducted numerous inspection, evaluations, and assessments. Ms. Luebbering has completed several environmental indicator (EI) reports for facilities in Kansas and Missouri. EI evaluations measure a RCRA corrective action facility's progress toward controlling human exposure and contamination migration. She has also conducted Compliance Evaluation Inspections (CEI) at more than 20 facilities and Compliance Assistance Visits (CAV) at more than 50 junior high and high schools across Iowa. During the course of CEIs and CAVs, Ms. Luebbering interviewed owners, operators, and facility representatives; observed and documented facility operations, with a focus on waste management practices; and prepared reports of potential violations for EPA review.

Hazard Ranking – Ms. Luebbering has prepared a Hazard Ranking Score document record for a former former cast piston manufacturer facility in Nebraska and a former lead and barium mining area in Missouri. She collected and assessed a range of related documents, including previous EPA and state assessments, private evaluations sponsored by the facility, and discovery documents generated by potential responsible parties; wrote descriptions of the nature and extent of contamination and quantified the number of targets and the intensity of their exposure; and calculated a preliminary hazard ranking score. Ms. Luebbering also prepared a hazard ranking assessment for the Richwoods Area 10 in Washington County, Missouri a former mining district for inclusion on the National Priorities List. The assessment included collection and assessment of a range of related documents, including previous EPA and Missouri Department of Natural Resources mining documents and well logs, and interpretation of analytical data collected from the site groundwater, soil, and source areas. A description of the nature and extent of contamination and quantified the number of targets and the intensity of their exposure was determined, and a preliminary hazard ranking score was calculated.

**Preliminary Assessments and Site Investigations:** Ms. Luebbering has also conducted numerous preliminary assessments and site investigations and inspections for the EPA in Iowa, Kansas, and Nebraska. Ms. Luebbering has supervised Geoprobe crews; collected soil and groundwater samples from Geoprobe sample points and groundwater samples from drinking water wells; collected access agreements from property owners; and interpreted analytical results and other documentation to develop recommendations for future action.

*National Environmental Policy Act* – Under the 1969 National Environmental Policy Act (NEPA), any federally-fund project required a study to determine the impact on the surrounding environment prior to

its inception. General Services Administration (GSA) was disposing of the real property at the National Imagery and Mapping Agency site in St. Louis, Missouri. As part of the disposal process, GSA must prepare an Environmental Assessment (EA) to identify the affected environment and the potential environmental consequences of the federal action of the property transaction. Ms. Luebbering researched the affected environment and the environmental consequences of the proposed federal action and, with the Tetra Tech EM Inc. team, prepared the EA for public notice.

#### **EMPLOYMENT HISTORY**

2005 to present – Tetra Tech EM Inc., Environmental Scientist, Kansas City, Missouri 2001 to 2004 – Buchart Horn, Inc., Environmental Scientist, York, Pennsylvania

#### **EDUCATION**

M.S., Environmental Studies, Medical University of South Carolina/University of Charleston, Charleston, SC. 2001

B.A., Environmental Science and Biology, Monmouth College, Monmouth, IL, 1999

#### **CERTIFICATIONS/TRAINING**

Certified Hazardous Materials Manager

40-hour Occupational Safety and Health Administration (OSHA) Health and Safety for Hazardous Waste Operations

The American Heart Association CPR/AED/First Aid Certification

EPA Introductory Preliminary Assessment and Site Inspection Training, April 2005

EPA Refrigerant Compliance Management Training

Hazard Ranking System Training Course

Environmental Management Systems Workshop

Radio Frequency Safety Training

Spill Prevention Control & Countermeasures Training

#### **MEMBERSHIPS**

Local Chapter of Certified Hazardous Materials Managers

# APPENDIX E SITE PHOTOGRAPH



| TETRA TECH<br>PROJECT NO. | DESCRIPTION  | This photograph shows the west entrance side of the West<br>High Complex building on Madison Street. | 1       |
|---------------------------|--------------|--|---------|
| X9004.09.0163.000         | CLIENT       | U.S. Environmental Protection Agency (U.S.EPA)   | Date    |
| Direction: Southeast      | PHOTOGRAPHER | Rachel T. Norton   | 11/9/09 |



| TETRA TECH<br>PROJECT NO. | DESCRIPTION  | This photograph shows the west entrance side of the West<br>High Complex building on Madison Street. | 2       |
|---------------------------|--------------|--|---------|
| X9004.09.0163.000         | CLIENT       | U.S. EPA   | Date    |
| Direction: Southeast      | PHOTOGRAPHER | Rachel T. Norton   | 11/9/09 |



| TETRA TECH<br>PROJECT NO. | DESCRIPTION  | This photograph shows the west entrance side of the West<br>High Complex building on Madison Street. | 3       |
|---------------------------|--------------|--|---------|
| X9004.09.0163.000         | CLIENT       | U.S. EPA   | Date    |
| Direction: North          | PHOTOGRAPHER | Rachel T. Norton   | 11/9/09 |



| TETRA TECH<br>PROJECT NO. | DESCRIPTION  | This photograph shows storm drains located along Madison Street to the southwest of the West High Complex. | 4       |
|---------------------------|--------------|--|---------|
| X9004.09.0163.000         | CLIENT       | U.S. EPA   | Date    |
| Direction: West           | PHOTOGRAPHER | Rachel T. Norton   | 11/9/09 |



| TETRA TECH<br>PROJECT NO. | DESCRIPTION  | This photograph shows 20 <sup>th</sup> Street located south of the West High Complex. | 5       |
|---------------------------|--------------|---|---------|
| X9004.09.0163.000         | CLIENT       | U.S. EPA  | Date    |
| Direction: West           | PHOTOGRAPHER | Rachel T. Norton  | 11/9/09 |



| TETRA TECH<br>PROJECT NO. | DESCRIPTION  | This photograph shows the eastern entrance into the West High Complex (former Switzer School). | 6       |
|---------------------------|--------------|--|---------|
| X9004.09.0163.000         | CLIENT       | U.S. EPA   | Date    |
| Direction: West           | PHOTOGRAPHER | Rachel T. Norton   | 11/9/09 |



| TETRA TECH<br>PROJECT NO. | DESCRIPTION  | This photograph shows the residential property to the north of the West High Complex. | 7       |
|---------------------------|--------------|---|---------|
| X9004.09.0163.000         | CLIENT       | U.S. EPA  | Date    |
| Direction: Southwest      | PHOTOGRAPHER | Rachel T. Norton  | 11/9/09 |



| TETRA TECH PROJECT NO. X9004.09.0163.000 | DESCRIPTION  | This photograph shows the eastern side of the West<br>High Annex located across Madison Street, west of the<br>West High Complex. | 8       |
|--|--------------|---|---------|
|  | CLIENT       | U.S. EPA  | Date    |
| Direction: Northwest                     | PHOTOGRAPHER | Rachel T. Norton  | 11/9/09 |



| TETRA TECH<br>PROJECT NO. | DESCRIPTION  | This photograph shows the location of the former Edcor Safety Equipment building. | 9       |
|---------------------------|--------------|---|---------|
| X9004.09.0163.000         | CLIENT       | U.S. EPA  | Date    |
| Direction: West           | PHOTOGRAPHER | Rachel T. Norton  | 11/9/09 |



| TETRA TECH<br>PROJECT NO. | DESCRIPTION  | This photograph shows the location of the former Edcor Safety Equipment building. | 10      |
|---------------------------|--------------|---|---------|
| X9004.09.0163.000         | CLIENT       | U.S. EPA  | Date    |
| Direction: Southwest      | PHOTOGRAPHER | Rachel T. Norton  | 11/9/09 |



| TETRA TECH<br>PROJECT NO. | DESCRIPTION  | This photograph shows West Side Library located southwest of the subject property. | 11      |
|---------------------------|--------------|--|---------|
| X9004.09.0163.000         | CLIENT       | U.S. EPA   | Date    |
| Direction: South          | PHOTOGRAPHER | Rachel T. Norton   | 11/9/09 |



| TETRA TECH<br>PROJECT NO. | DESCRIPTION  | This photograph shows residential properties southeast of the subject property. | 12      |
|---------------------------|--------------|---|---------|
| X9004.09.0163.000         | CLIENT       | U.S. EPA  | Date    |
| Direction: Southeast      | PHOTOGRAPHER | Rachel T. Norton  | 11/9/09 |



| TETRA TECH<br>PROJECT NO.<br>X9004.09.0163.000 | DESCRIPTION  | This photograph shows four transformers located on the southern portion of the West High Complex. A blue sticker labeled "Non-PCB" can be seen here (red arrow). | 13      |
|--|--------------|--|---------|
| Direction: North                               | CLIENT       | U.S. EPA   | Date    |
| Briceton, With                                 | PHOTOGRAPHER | Rachel T. Norton   | 11/9/09 |



| TETRA TECH<br>PROJECT NO.<br>X9004.09.0163.000 | DESCRIPTION  | This photograph shows four transformers located on between the West High Complex and Annex along Madison Street. A blue sticker labeled "Non-PCB" can be seen here (red arrow). | 14      |
|--|--------------|---|---------|
| Direction: South                               | CLIENT       | U.S. EPA  | Date    |
| Direction. Boutin                              | PHOTOGRAPHER | Rachel T. Norton  | 11/9/09 |



| TETRA TECH PROJECT NO. X9004.09.0163.000 | DESCRIPTION  | This photograph shows 1-gallon containers of cleaners products located on the first floor south hallway of the West High Annex. | 15      |
|--|--------------|---|---------|
|  | CLIENT       | U.S. EPA  | Date    |
| Direction: South                         | PHOTOGRAPHER | Rachel T. Norton  | 11/9/09 |



| TETRA TECH PROJECT NO. X9004.09.0163.000 | DESCRIPTION  | This photograph shows a 55-gallon container of antifreeze located on the second floor east hallway of the West High Annex. | 16      |
|--|--------------|--|---------|
|  | CLIENT       | U.S. EPA   | Date    |
| Direction: West                          | PHOTOGRAPHER | Rachel T. Norton   | 11/9/09 |



| TETRA TECH PROJECT NO. X9004.09.0163.000 | DESCRIPTION  | This photograph shows bulk cleaning chemicals located in a custodians closet on the first floor of the West High Complex. | 17      |
|--|--------------|---|---------|
|  | CLIENT       | U.S. EPA  | Date    |
| Direction: East                          | PHOTOGRAPHER | Rachel T. Norton  | 11/9/09 |



| TETRA TECH<br>PROJECT NO. | DESCRIPTION  | This photograph shows a 5-gallon container of degreaser located in the office area of the West High Complex. | 18      |
|---------------------------|--------------|--|---------|
| X9004.09.0163.000         | CLIENT       | U.S. EPA   | Date    |
| Direction: South          | PHOTOGRAPHER | Rachel T. Norton   | 11/9/09 |



| TETRA TECH<br>PROJECT NO. | DESCRIPTION  | This photograph shows two light ballasts located in a light system in the West High Complex. | 19      |
|---------------------------|--------------|--|---------|
| X9004.09.0163.000         | CLIENT       | U.S. EPA   | Date    |
| Direction: North          | PHOTOGRAPHER | Rachel T. Norton   | 11/9/09 |



| TETRA TECH<br>PROJECT NO. | DESCRIPTION  | This photograph shows light bulbs located throughout the West High Complex (red arrow). | 20      |
|---------------------------|--------------|---|---------|
| X9004.09.0163.000         | CLIENT       | U.S. EPA  | Date    |
| Direction: North          | PHOTOGRAPHER | Rachel T. Norton  | 11/9/09 |



| TETRA TECH<br>PROJECT NO. | DESCRIPTION  | This photograph shows a molded wall located in the basement of the West High Complex. | 21      |
|---------------------------|--------------|---|---------|
| X9004.09.0163.000         | CLIENT       | U.S. EPA  | Date    |
| Direction: South          | PHOTOGRAPHER | Rachel T. Norton  | 11/9/09 |

# APPENDIX F INTERVIEW DOCUMENTATION

Name: Teresa C. Pacheco, Real Estate Specialist

Company: Kansas City Missouri School District (KCMSD)

800 East 21st Street

Kansas City, Missouri 64108

Phone: (816) 418-8025 Fax: (816) 418-8060

E-mail: tpacheco@kcmsd.net Interview Date: November 9, 2009

Name: Sergeant Leonard Brewer, Security Officer Company: KCMSD

Phone: NA

Interview Date: November 9, 2009


# APPENDIX G EDR RADIUS MAP WITH GEOCHECK® REPORT

West High Complex 1829 Madison Avenue Kansas City, MO 64108

Inquiry Number: 2605786.1s

October 02, 2009

# The EDR Radius Map™ Report with GeoCheck®



#### **TABLE OF CONTENTS**

| SECTION  | PAGE      |  |  |
|--|-----------|--|--|
| Executive Summary                                  | ES1       |  |  |
| Overview Map.                                      | <b>2</b>  |  |  |
| Detail Map.  | <b> 3</b> |  |  |
| Map Findings Summary                               | 4         |  |  |
| Map Findings                                       | 7         |  |  |
| Orphan Summary                                     |           |  |  |
| Government Records Searched/Data Currency Tracking |           |  |  |
| GEOCHECK ADDENDUM                                  |           |  |  |
| Physical Setting Source Addendum                   | A-1       |  |  |
| Physical Setting Source Summary                    | A-2       |  |  |
| Physical Setting SSURGO Soil Map.                  | A-5       |  |  |
| Physical Setting Source Map                        |           |  |  |
| Physical Setting Source Map Findings               | A-10      |  |  |
| Physical Setting Source Records Searched           | A-44      |  |  |

**Thank you for your business.**Please contact EDR at 1-800-352-0050 with any questions or comments.

#### **Disclaimer - Copyright and Trademark Notice**

This Report contains certain information obtained from a variety of public and other sources reasonably available to Environmental Data Resources, Inc. It cannot be concluded from this Report that coverage information for the target and surrounding properties does not exist from other sources. NO WARRANTY EXPRESSED OR IMPLIED, IS MADE WHATSOEVER IN CONNECTION WITH THIS REPORT. ENVIRONMENTAL DATA RESOURCES, INC. SPECIFICALLY DISCLAIMS THE MAKING OF ANY SUCH WARRANTIES, INCLUDING WITHOUT LIMITATION, MERCHANTABILITY OR FITNESS FOR A PARTICULAR USE OR PURPOSE. ALL RISK IS ASSUMED BY THE USER. IN NO EVENT SHALL ENVIRONMENTAL DATA RESOURCES, INC. BE LIABLE TO ANYONE, WHETHER ARISING OUT OF ERRORS OR OMISSIONS, NEGLIGENCE, ACCIDENT OR ANY OTHER CAUSE, FOR ANY LOSS OF DAMAGE, INCLUDING, WITHOUT LIMITATION, SPECIAL, INCIDENTAL, CONSEQUENTIAL, OR EXEMPLARY DAMAGES. ANY LIABILITY ON THE PART OF ENVIRONMENTAL DATA RESOURCES, INC. IS STRICTLY LIMITED TO A REFUND OF THE AMOUNT PAID FOR THIS REPORT. Purchaser accepts this Report "AS IS". Any analyses, estimates, ratings, environmental risk levels or risk codes provided in this Report are provided for illustrative purposes only, and are not intended to provide, nor should they be interpreted as providing any facts regarding, or prediction or forecast of, any environmental risk for any property. Only a Phase I Environmental Site Assessment performed by an environmental professional can provide information regarding the environmental risk for any property. Additionally, the information provided in this Report is not to be construed as legal advice.

Copyright 2009 by Environmental Data Resources, Inc. All rights reserved. Reproduction in any media or format, in whole or in part, of any report or map of Environmental Data Resources, Inc., or its affiliates, is prohibited without prior written permission.

EDR and its logos (including Sanborn and Sanborn Map) are trademarks of Environmental Data Resources, Inc. or its affiliates. All other trademarks used herein are the property of their respective owners.

A search of available environmental records was conducted by Environmental Data Resources, Inc (EDR). The report was designed to assist parties seeking to meet the search requirements of EPA's Standards and Practices for All Appropriate Inquiries (40 CFR Part 312), the ASTM Standard Practice for Environmental Site Assessments (E 1527-05) or custom requirements developed for the evaluation of environmental risk associated with a parcel of real estate.

#### TARGET PROPERTY INFORMATION

#### **ADDRESS**

1829 MADISON AVENUE KANSAS CITY, MO 64108

#### **COORDINATES**

Latitude (North): 39.091000 - 39° 5' 27.6" Longitude (West): 94.594600 - 94° 35' 40.6"

Universal Tranverse Mercator: Zone 15 UTM X (Meters): 362090.6 UTM Y (Meters): 4327877.0

Elevation: 895 ft. above sea level

#### USGS TOPOGRAPHIC MAP ASSOCIATED WITH TARGET PROPERTY

Target Property Map: 39094-A5 KANSAS CITY, MO

Most Recent Revision: 1996

#### TARGET PROPERTY SEARCH RESULTS

The target property was not listed in any of the databases searched by EDR.

#### **DATABASES WITH NO MAPPED SITES**

No mapped sites were found in EDR's search of available ("reasonably ascertainable ") government records either on the target property or within the search radius around the target property for the following databases:

#### STANDARD ENVIRONMENTAL RECORDS

#### Federal NPL site list

NPL..... National Priority List

Proposed NPL..... Proposed National Priority List Sites

NPL LIENS..... Federal Superfund Liens

#### Federal Delisted NPL site list

Delisted NPL...... National Priority List Deletions

Federal RCRA CORRACTS facilities list

CORRACTS...... Corrective Action Report

Federal RCRA non-CORRACTS TSD facilities list

RCRA-TSDF..... RCRA - Transporters, Storage and Disposal

Federal RCRA generators list

RCRA-LQG..... RCRA - Large Quantity Generators

RCRA-CESQG...... RCRA - Conditionally Exempt Small Quantity Generator

Federal institutional controls / engineering controls registries

US ENG CONTROLS...... Engineering Controls Sites List US INST CONTROL...... Sites with Institutional Controls

Federal ERNS list

ERNS..... Emergency Response Notification System

State- and tribal - equivalent CERCLIS

MO SHWS\_\_\_\_\_\_ Registry of Confirmed Abandoned or Uncontrolled Hazardous Waste Disposal Sites

KS SHWS\_\_\_\_\_ Identified Sites List

State and tribal landfill and/or solid waste disposal site lists

MO SWF/LF..... Permitted Facility List

KS SWF/LF..... Directory of Sanitary Landfills, Solid Waste Transfer Stations and Collector in

Kansas

State and tribal leaking storage tank lists

KS LUST..... Leaking Underground Storage Tank Data MO LAST..... Leaking Aboveground Storage Tanks KS LAST.... Leaking Aboveground Storage Tanks

INDIAN LUST..... Leaking Underground Storage Tanks on Indian Land

State and tribal registered storage tank lists

INDIAN UST...... Underground Storage Tanks on Indian Land

State and tribal institutional control / engineering control registries

MO AUL..... Sites with Controls

KS INST CONTROL..... Institutional Controls Information

State and tribal voluntary cleanup sites

KS VCP..... Identified Sites List

INDIAN VCP..... Voluntary Cleanup Priority Listing

#### State and tribal Brownfields sites

MO BROWNFIELDS..... Brownfields Site List KS BROWNFIELDS..... Identified Sites List

#### ADDITIONAL ENVIRONMENTAL RECORDS

#### Local Lists of Landfill / Solid Waste Disposal Sites

..... Open Dump Inventory

DEBRIS REGION 9..... Torres Martinez Reservation Illegal Dump Site Locations

MO HIST LF..... Solid Waste Facility Database List

INDIAN ODI...... Report on the Status of Open Dumps on Indian Lands

#### Local Lists of Hazardous waste / Contaminated Sites

..... Clandestine Drug Labs

MO DEL SHWS..... Registry Sites Withdrawn or Deleted

KS AOCONCERN..... Area of Concern

MO CDL..... Environmental Emergency Response System

KS CDL..... Clandestine Laboratory Data

US HIST CDL..... National Clandestine Laboratory Register

#### Local Land Records

LIENS 2..... CERCLA Lien Information

LUCIS.....Land Use Control Information System

#### Records of Emergency Release Reports

HMIRS..... Hazardous Materials Information Reporting System

KS SPILLS..... Kansas Spills Database

#### Other Ascertainable Records

DOT OPS..... Incident and Accident Data DOD...... Department of Defense Sites FUDS..... Formerly Used Defense Sites

CONSENT..... Superfund (CERCLA) Consent Decrees

ROD...... Records Of Decision UMTRA..... Uranium Mill Tailings Sites MINES..... Mines Master Index File

TRIS...... Toxic Chemical Release Inventory System

Act)/TSCA (Toxic Substances Control Act)

HIST FTTS..... FIFRA/TSCA Tracking System Administrative Case Listing

SSTS..... Section 7 Tracking Systems

ICIS...... Integrated Compliance Information System

PADS...... PCB Activity Database System MLTS..... Material Licensing Tracking System RADINFO....... Radiation Information Database

#### **SURROUNDING SITES: SEARCH RESULTS**

Surrounding sites were identified in the following databases.

Elevations have been determined from the USGS Digital Elevation Model and should be evaluated on a relative (not an absolute) basis. Relative elevation information between sites of close proximity should be field verified. Sites with an elevation equal to or higher than the target property have been differentiated below from sites with an elevation lower than the target property.

Page numbers and map identification numbers refer to the EDR Radius Map report where detailed data on individual sites can be reviewed.

Sites listed in **bold italics** are in multiple databases.

Unmappable (orphan) sites are not considered in the foregoing analysis.

#### STANDARD ENVIRONMENTAL RECORDS

#### Federal CERCLIS list

CERCLIS: The Comprehensive Environmental Response, Compensation and Liability Information System contains data on potentially hazardous waste sites that have been reported to the USEPA by states, municipalities, private companies and private persons, pursuant to Section 103 of the Comprehensive Environmental Response, Compensation and Liability Act (CERCLA). CERCLIS contains sites which are either proposed to or on the National Priorities List (NPL) and sites which are in the screening and assessment phase for possible inclusion on the NPL.

A review of the CERCLIS list, as provided by EDR, and dated 06/30/2009 has revealed that there are 2 CERCLIS sites within approximately 0.5 miles of the target property.

| Lower Elevation            | Address             | Direction / Distance      | Map ID | Page |
|----------------------------|---------------------|---------------------------|--------|------|
| BIRCH TELECOM STYRENE ODOR | 2115 CENTRAL AVENUE | ESE 1/4 - 1/2 (0.451 mi.) | 20     | 70   |
| PCB INC - MISSOURI         | 2100 WYANDOTTE ST   | ESE 1/4 - 1/2 (0.492 mi.) | A24    | 78   |

#### Federal CERCLIS NFRAP site List

CERC-NFRAP: Archived sites are sites that have been removed and archived from the inventory of CERCLIS sites. Archived status indicates that, to the best of EPA's knowledge, assessment at a site has been completed and that EPA has determined no further steps will be taken to list this site on the National Priorities List (NPL), unless information indicates this decision was not appropriate or other considerations require a recommendation for listing at a later time. This decision does not necessarily mean that there is no hazard associated with a given site; it only means that, based upon available information, the location is not judged to be a potential NPL site.

A review of the CERC-NFRAP list, as provided by EDR, and dated 06/23/2009 has revealed that there are 4 CERC-NFRAP sites within approximately 0.5 miles of the target property.

| Equal/Higher Elevation                          | Address                    | Direction / Distance                            | Map ID | Page           |
|---|----------------------------|---|--------|----------------|
| KANTEX CORPORATION                              | 1009 W 17TH ST             | NNW 1/8 - 1/4 (0.160 mi.)                       | 4      | 10             |
| HOLLY STREET DRUM SITE                          | 1800 HOLLY ST              | W 1/8 - 1/4 (0.188 mi.)                         | 6      | 15             |
|   |                            |   |        |                |
| Lower Elevation                                 | Address                    | Direction / Distance                            | Map ID | Page           |
| Lower Elevation  INDEPENDENT ELECTRIC MACHINERY | Address 300 SOUTHWEST BLVD | Direction / Distance  ESE 1/4 - 1/2 (0.412 mi.) | Map ID | <u>Page</u> 56 |

#### Federal RCRA generators list

RCRA-SQG: RCRAInfo is EPA's comprehensive information system, providing access to data supporting the Resource Conservation and Recovery Act (RCRA) of 1976 and the Hazardous and Solid Waste Amendments (HSWA) of 1984. The database includes selective information on sites which generate, transport, store, treat and/or dispose of hazardous waste as defined by the Resource Conservation and Recovery Act (RCRA). Small quantity generators (SQGs) generate between 100 kg and 1,000 kg of hazardous waste per month.

A review of the RCRA-SQG list, as provided by EDR, and dated 11/12/2008 has revealed that there is 1 RCRA-SQG site within approximately 0.25 miles of the target property.

| Equal/Higher Elevation | Address       | Direction / Distance     | Map ID | Page |
|------------------------|---------------|--------------------------|--------|------|
| QUALITY HILLS CLEANERS | 606 W 17TH ST | NE 1/8 - 1/4 (0.234 mi.) | 8      | 17   |

#### State and tribal leaking storage tank lists

MO LUST: Leaking Underground Storage Tanks.

A review of the MO LUST list, as provided by EDR, and dated 06/24/2009 has revealed that there are 11 MO LUST sites within approximately 0.5 miles of the target property.

| Lower Elevation  | Address            | Direction / Distance      | Map ID | Page |
|--|--------------------|---------------------------|--------|------|
| OFFICE/WAREHOUSE   | 1710 WASHINGTON    | ENE 1/4 - 1/2 (0.281 mi.) | 10     | 20   |
| J M FORREST TRUSTEE BOATMEN'   | 2130 JEFFERSON     | SSE 1/4 - 1/2 (0.281 mi.) | 11     | 25   |
| FAULTLESS LAUNDRY CO   | 330 W 19TH TERRACE | E 1/4 - 1/2 (0.366 mi.)   | 12     | 28   |
| SARRAN AUTO LEASING (FRANK MOL<br>Date Of NFA Letter From DNR: 7/19/2002 | 400 SOUTHWEST BLVD | SE 1/4 - 1/2 (0.374 mi.)  | 13     | 36   |
| CRAMER & CRUMLEY   | 1800 CENTRAL       | E 1/4 - 1/2 (0.393 mi.)   | 14     | 44   |
| H & S SERVICE CO   | 700 SW BLVD        | SSE 1/4 - 1/2 (0.397 mi.) | 15     | 45   |

| Lower Elevation                | Address              | Direction / Distance      | Map ID | Page       |
|--------------------------------|----------------------|---------------------------|--------|------------|
| CLOSED BUSINESS                | 1704 CENTRAL         | ENE 1/4 - 1/2 (0.409 mi.) | 16     | 53         |
| WEST 23RD CORPORATION PROPERTY | 505-515 WEST 23RD ST | SSE 1/4 - 1/2 (0.434 mi.) | 18     | 59         |
| AUTOBAHN MOTORWORKS            | 216 SW BLVD          | ESE 1/4 - 1/2 (0.440 mi.) | 19     | 66         |
| ROTO-ROOTER SEWER DRAIN SERVIC | 214 W 18TH ST        | E 1/4 - 1/2 (0.457 mi.)   | 21     | 70         |
| ASSOCIATED BEARINGS COMPANY    | 2029 WYANDOTTE ST    | ESE 1/4 - 1/2 (0.479 mi.) | 23     | <i>7</i> 5 |

#### State and tribal voluntary cleanup sites

MO VCP: Voluntary Cleanup Program Site Listing.

A review of the MO VCP list, as provided by EDR, and dated 07/06/2009 has revealed that there are 2 MO VCP sites within approximately 0.5 miles of the target property.

| Equal/Higher Elevation | Address            | Direction / Distance      | Map ID | Page |
|------------------------|--------------------|---------------------------|--------|------|
| DAVE DAMON PROPERTY    | 821 W. 17TH STREET | NNE 1/8 - 1/4 (0.153 mi.) | 3      | 9    |
|                        |                    |                           |        |      |
| Lower Elevation        | Address            | Direction / Distance      | Map ID | Page |

#### ADDITIONAL ENVIRONMENTAL RECORDS

#### Local Brownfield lists

US BROWNFIELDS: The EPA's listing of Brownfields properites addressed by Cooperative Agreement Recipients and Brownfields properties addressed by Targeted Brownfields Assessments

A review of the US BROWNFIELDS list, as provided by EDR, and dated 10/01/2008 has revealed that there is 1 US BROWNFIELDS site within approximately 0.5 miles of the target property.

| Lower Elevation   | Address                 | Direction / Distance    | Map ID | Page |
|-------------------|-------------------------|-------------------------|--------|------|
| WEST SIDE LIBRARY | 2017 WEST PENNWAY BLVD. | S 1/8 - 1/4 (0.134 mi.) | 2      | 8    |

#### Other Ascertainable Records

RCRA-NonGen: RCRAInfo is EPA's comprehensive information system, providing access to data supporting the Resource Conservation and Recovery Act (RCRA) of 1976 and the Hazardous and Solid Waste Amendments (HSWA) of 1984. The database includes selective information on sites which generate, transport, store, treat and/or dispose of hazardous waste as defined by the Resource Conservation and Recovery Act (RCRA). Non-Generators do not presently generate hazardous waste.

A review of the RCRA-NonGen list, as provided by EDR, and dated 11/12/2008 has revealed that there are 5 RCRA-NonGen sites within approximately 0.25 miles of the target property.

| Equal/Higher Elevation | Address      | Direction / Distance  | Map ID | Page |
|------------------------|--------------|-----------------------|--------|------|
| WEST HIGH SCHOOL       | 1810 MADISON | N 0 - 1/8 (0.006 mi.) | 1      | 7    |

| Equal/Higher Elevation        | Address        | Direction / Distance      | Map ID | Page |
|-------------------------------|----------------|---------------------------|--------|------|
| KANTEX CORPORATION            | 1009 W 17TH ST | NNW 1/8 - 1/4 (0.160 mi.) | 4      | 10   |
| JOSEPH MANGIARACINA           | 712 W 17TH     | NE 1/8 - 1/4 (0.184 mi.)  | 5      | 13   |
| TESTING LABORATORY INC        | 1669 JEFFERSON | NE 1/8 - 1/4 (0.230 mi.)  | 7      | 16   |
| ELECTROSATIC EQUIPMENT CO INC | 1665 JARBOE    | NNW 1/8 - 1/4 (0.236 mi.) | 9      | 20   |

MO DRYCLEANERS: A listing of drycleaner facilities that are potentially eligible for reimbursement of department approved cleanup costs under the Drycleaning Environmental Response Trust Fund.

A review of the MO DRYCLEANERS list, as provided by EDR, and dated 07/20/2009 has revealed that there is 1 MO DRYCLEANERS site within approximately 0.25 miles of the target property.

| Equal/Higher Elevation | Address       | Direction / Distance     | Map ID | Page |
|------------------------|---------------|--------------------------|--------|------|
| QUALITY HILLS CLEANERS | 606 W 17TH ST | NE 1/8 - 1/4 (0.234 mi.) | 8      | 17   |

#### **EDR PROPRIETARY RECORDS**

#### **EDR Proprietary Records**

Manufactured Gas Plants: The EDR Proprietary Manufactured Gas Plant Database includes records of coal gas plants (manufactured gas plants) compiled by EDR's researchers. Manufactured gas sites were used in the United States from the 1800's to 1950's to produce a gas that could be distributed and used as fuel. These plants used whale oil, rosin, coal, or a mixture of coal, oil, and water that also produced a significant amount of waste. Many of the byproducts of the gas production, such as coal tar (oily waste containing volatile and non-volatile chemicals), sludges, oils and other compounds are potentially hazardous to human health and the environment. The byproduct from this process was frequently disposed of directly at the plant site and can remain or spread slowly, serving as a continuous source of soil and groundwater contamination.

A review of the Manufactured Gas Plants list, as provided by EDR, has revealed that there is 1 Manufactured Gas Plants site within approximately 1 mile of the target property.

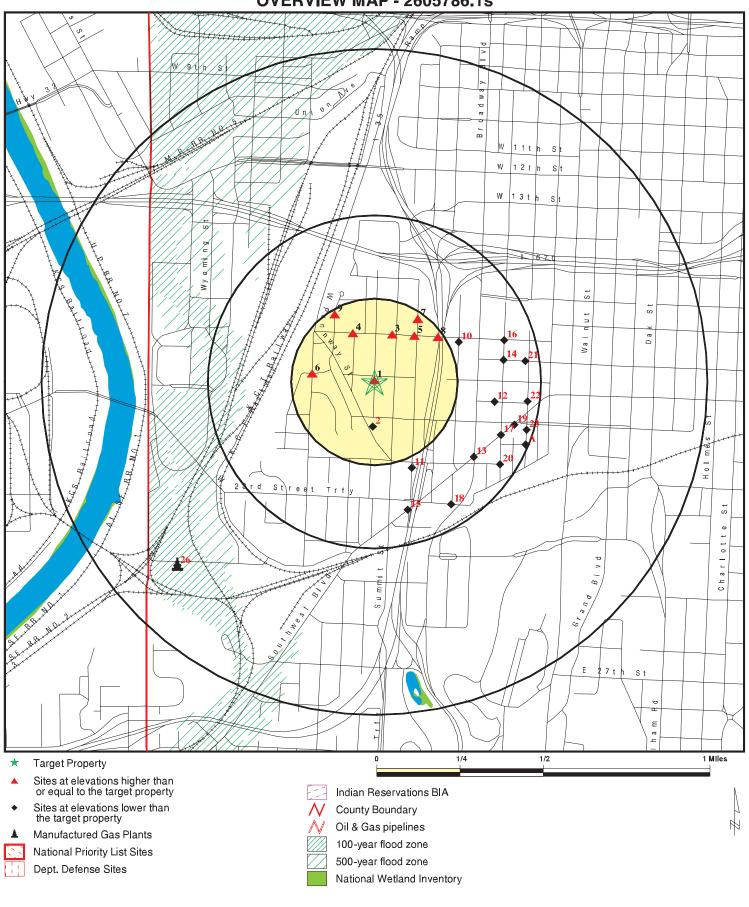
| Lower Elevation     | Address               | <b>Direction / Distance</b> | Map ID | Page |
|---------------------|-----------------------|-----------------------------|--------|------|
| KANSAS CITY FMGP #5 | SOUTHWEST STATION (SO | UTSW 1/2 - 1 (0.809 mi.)    | 26     | 83   |

# **EXECUTIVE SUMMARY**

Due to poor or inadequate address information, the following sites were not mapped:

| Site Name                          | Database(s)           |
|------------------------------------|-----------------------|
| HOPKINS ROBT. L, CLEANER, MITCHELL | MO DRYCLEANERS        |
| POWELL CLEANERS                    | MO DRYCLEANERS        |
| DRY CLEANING MACHINE, INC., FIELDE | MO DRYCLEANERS        |
| CROSS TOWN CLEANERS, H & A CLEANER | MO DRYCLEANERS        |
| GOLDEN GEO CLEANER, GOLDEN CLEANER | MO DRYCLEANERS        |
| WAYNE BOB UNIFORM COMPANY, PARIS C | MO DRYCLEANERS        |
| FERN LAUNDRY AND DRY CLEANERS, GOL | MO DRYCLEANERS        |
| JEFFERSON DRUM SITE                | CERC-NFRAP            |
| COURTNEY RIDGE LANDFILL            | MO SWF/LF, MO HIST LF |
| RUMBLE SLF NO. 2 PHASE IV EXPANSIO | MO SWF/LF, MO HIST LF |
| BAMBOO HUT                         | MO UST                |
| CAMPER'S CORNER                    | MO UST                |
| HALE TRAILER PARK                  | MO UST                |
| CARTER-WATERS (JEFFREY B. HANES)   | MO UST                |
| AMOCO PIPELINE OUTERBELT JUNCTION  | MO VCP                |
| 8TH ST. & SANTE FE IN WEST BOTTOMS | ERNS                  |
| 7 WEST 67TH TERRACE ST.            | ERNS                  |
| BURGER ST. WEST OF 11TH ST.        | ERNS                  |
| NORTH OF HWY 9 & WEST OF GREEN HIL | ERNS                  |
| 1424 NORTH WEST 79TH ST            | ERNS                  |

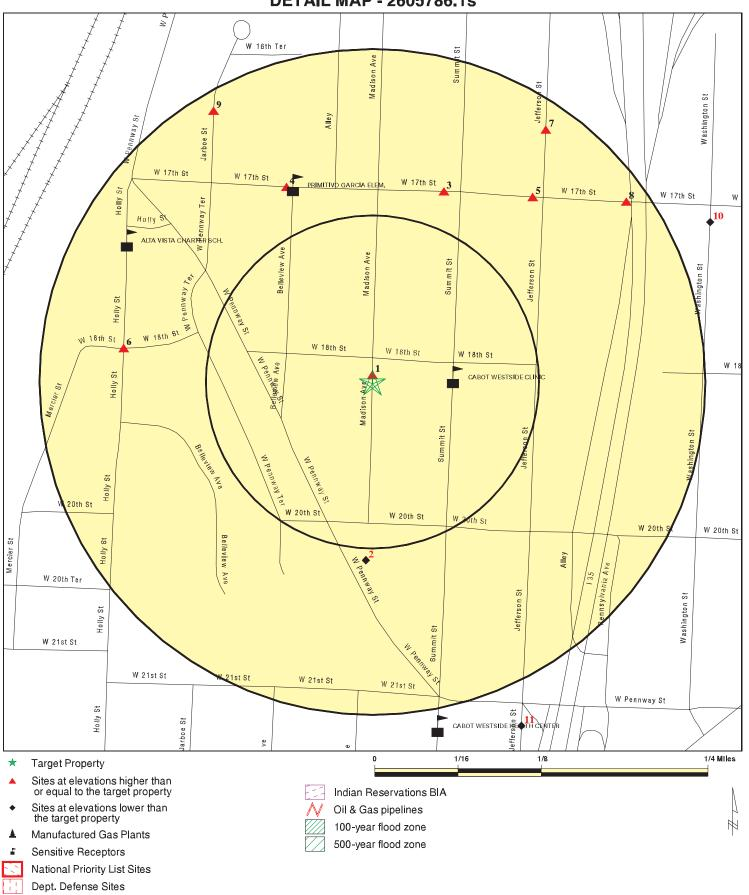
## **OVERVIEW MAP - 2605786.1s**



SITE NAME: West High Complex ADDRESS: 1829 Madison Avenue Kansas City MO 64108 LAT/LONG: 39.0910 / 94.5946 CLIENT: Tetra Tech EMI
CONTACT: Rachel Treanor Norto

INQUIRY #: 2605786.1s DATE: October 02, 2009 4:53 pm

## **DETAIL MAP - 2605786.1s**



SITE NAME: West High Complex ADDRESS: 1829 Madison Avenue Kansas City MO 64108 LAT/LONG:

39.0910 / 94.5946

CLIENT: CONTACT: Tetra Tech EMI Rachel Treanor Norto INQUIRY#: 2605786.1s

DATE: October 02, 2009 4:53 pm

Copyright © 2008 EDR, Inc. © 2008 Tele Atlas Rel. 07/2007.

# **MAP FINDINGS SUMMARY**

| Database   | Target<br>Property | Search<br>Distance<br>(Miles)    | < 1/8            | 1/8 - 1/4        | 1/4 - 1/2         | 1/2 - 1              | >1                   | Total<br>Plotted  |
|--|--------------------|----------------------------------|------------------|------------------|-------------------|----------------------|----------------------|-------------------|
| STANDARD ENVIRONMENT   | AL RECORDS         |                                  |                  |                  |                   |                      |                      |                   |
| Federal NPL site list  |                    |                                  |                  |                  |                   |                      |                      |                   |
| NPL<br>Proposed NPL<br>NPL LIENS                                 |                    | 1.000<br>1.000<br>TP             | 0<br>0<br>NR     | 0<br>0<br>NR     | 0<br>0<br>NR      | 0<br>0<br>NR         | NR<br>NR<br>NR       | 0<br>0<br>0       |
| Federal Delisted NPL site  | e list             |                                  |                  |                  |                   |                      |                      |                   |
| Delisted NPL   |                    | 1.000                            | 0                | 0                | 0                 | 0                    | NR                   | 0                 |
| Federal CERCLIS list   |                    |                                  |                  |                  |                   |                      |                      |                   |
| CERCLIS  |                    | 0.500                            | 0                | 0                | 2                 | NR                   | NR                   | 2                 |
| Federal CERCLIS NFRAM  | site List          |                                  |                  |                  |                   |                      |                      |                   |
| CERC-NFRAP   |                    | 0.500                            | 0                | 2                | 2                 | NR                   | NR                   | 4                 |
| Federal RCRA CORRACT   | TS facilities lis  | st                               |                  |                  |                   |                      |                      |                   |
| CORRACTS   |                    | 1.000                            | 0                | 0                | 0                 | 0                    | NR                   | 0                 |
| Federal RCRA non-CORI  | RACTS TSD fa       | acilities list                   |                  |                  |                   |                      |                      |                   |
| RCRA-TSDF  |                    | 0.500                            | 0                | 0                | 0                 | NR                   | NR                   | 0                 |
| Federal RCRA generator   | s list             |                                  |                  |                  |                   |                      |                      |                   |
| RCRA-LQG<br>RCRA-SQG<br>RCRA-CESQG                               |                    | 0.250<br>0.250<br>0.250          | 0<br>0<br>0      | 0<br>1<br>0      | NR<br>NR<br>NR    | NR<br>NR<br>NR       | NR<br>NR<br>NR       | 0<br>1<br>0       |
| Federal institutional controls / engineering controls registries |                    |                                  |                  |                  |                   |                      |                      |                   |
| US ENG CONTROLS<br>US INST CONTROL                               |                    | 0.500<br>0.500                   | 0<br>0           | 0<br>0           | 0<br>0            | NR<br>NR             | NR<br>NR             | 0<br>0            |
| Federal ERNS list  |                    |                                  |                  |                  |                   |                      |                      |                   |
| ERNS   |                    | TP                               | NR               | NR               | NR                | NR                   | NR                   | 0                 |
| State- and tribal - equivalent CERCLIS                           |                    |                                  |                  |                  |                   |                      |                      |                   |
| MO SHWS<br>KS SHWS   |                    | 1.000<br>1.000                   | 0<br>0           | 0<br>0           | 0<br>0            | 0<br>0               | NR<br>NR             | 0<br>0            |
| State and tribal landfill a solid waste disposal site            |                    |                                  |                  |                  |                   |                      |                      |                   |
| MO SWF/LF<br>KS SWF/LF   |                    | 0.500<br>0.500                   | 0<br>0           | 0<br>0           | 0<br>0            | NR<br>NR             | NR<br>NR             | 0<br>0            |
| State and tribal leaking storage tank lists                      |                    |                                  |                  |                  |                   |                      |                      |                   |
| MO LUST<br>KS LUST<br>MO LAST<br>KS LAST                         |                    | 0.500<br>0.500<br>0.500<br>0.500 | 0<br>0<br>0<br>0 | 0<br>0<br>0<br>0 | 11<br>0<br>0<br>0 | NR<br>NR<br>NR<br>NR | NR<br>NR<br>NR<br>NR | 11<br>0<br>0<br>0 |

# **MAP FINDINGS SUMMARY**

| Database   | Target<br>Property  | Search<br>Distance<br>(Miles)             | < 1/8                          | 1/8 - 1/4                      | 1/4 - 1/2                      | 1/2 - 1                        | > 1                        | Total<br>Plotted      |  |
|--|---|---|--------------------------------|--------------------------------|--------------------------------|--------------------------------|----------------------------|-----------------------|--|
| INDIAN LUST  |   | 0.500                                     | 0                              | 0                              | 0                              | NR                             | NR                         | 0                     |  |
| State and tribal registere   | d storage tai   | nk lists                                  |                                |                                |                                |                                |                            |                       |  |
| MO UST<br>KS UST<br>MO AST<br>KS AST<br>INDIAN UST                       |   | 0.250<br>0.250<br>0.250<br>0.250<br>0.250 | 0<br>0<br>0<br>0               | 0<br>0<br>0<br>0               | NR<br>NR<br>NR<br>NR<br>NR     | NR<br>NR<br>NR<br>NR<br>NR     | NR<br>NR<br>NR<br>NR<br>NR | 0<br>0<br>0<br>0      |  |
|  | State and tribal institutional control / engineering control registries |   |                                |                                |                                |                                |                            |                       |  |
| MO AUL<br>KS INST CONTROL  |   | 0.500<br>0.500                            | 0<br>0                         | 0<br>0                         | 0<br>0                         | NR<br>NR                       | NR<br>NR                   | 0<br>0                |  |
| State and tribal voluntary   | cleanup site  | es  |                                |                                |                                |                                |                            |                       |  |
| MO VCP<br>KS VCP<br>INDIAN VCP   |   | 0.500<br>0.500<br>0.500                   | 0<br>0<br>0                    | 1<br>0<br>0                    | 1<br>0<br>0                    | NR<br>NR<br>NR                 | NR<br>NR<br>NR             | 2<br>0<br>0           |  |
| State and tribal Brownfie  | lds sites   |   |                                |                                |                                |                                |                            |                       |  |
| MO BROWNFIELDS<br>KS BROWNFIELDS   |   | 0.500<br>0.500                            | 0<br>0                         | 0<br>0                         | 0<br>0                         | NR<br>NR                       | NR<br>NR                   | 0<br>0                |  |
| ADDITIONAL ENVIRONMENTAL RECORDS   |   |   |                                |                                |                                |                                |                            |                       |  |
| Local Brownfield lists   |   |   |                                |                                |                                |                                |                            |                       |  |
| US BROWNFIELDS   |   | 0.500                                     | 0                              | 1                              | 0                              | NR                             | NR                         | 1                     |  |
| Local Lists of Landfill / S<br>Waste Disposal Sites                      | olid  |   |                                |                                |                                |                                |                            |                       |  |
| ODI<br>DEBRIS REGION 9<br>MO HIST LF<br>INDIAN ODI                       |   | 0.500<br>0.500<br>0.500<br>0.500          | 0<br>0<br>0<br>0               | 0<br>0<br>0<br>0               | 0<br>0<br>0                    | NR<br>NR<br>NR<br>NR           | NR<br>NR<br>NR<br>NR       | 0<br>0<br>0<br>0      |  |
| Local Lists of Hazardous<br>Contaminated Sites                           | waste/  |   |                                |                                |                                |                                |                            |                       |  |
| US CDL<br>MO DEL SHWS<br>KS AOCONCERN<br>MO CDL<br>KS CDL<br>US HIST CDL |   | TP<br>1.000<br>1.000<br>TP<br>TP<br>TP    | NR<br>0<br>0<br>NR<br>NR<br>NR | NR<br>0<br>0<br>NR<br>NR<br>NR | NR<br>0<br>0<br>NR<br>NR<br>NR | NR<br>0<br>0<br>NR<br>NR<br>NR | NR<br>NR<br>NR<br>NR<br>NR | 0<br>0<br>0<br>0<br>0 |  |
| Local Land Records   |   |   |                                |                                |                                |                                |                            |                       |  |
| LIENS 2<br>LUCIS   |   | TP<br>0.500                               | NR<br>0                        | NR<br>0                        | NR<br>0                        | NR<br>NR                       | NR<br>NR                   | 0<br>0                |  |
| Records of Emergency Release Reports                                     |   |   |                                |                                |                                |                                |                            |                       |  |
| HMIRS  |   | TP  | NR                             | NR                             | NR                             | NR                             | NR                         | 0                     |  |

# **MAP FINDINGS SUMMARY**

| Database  | Target<br>Property          | Search<br>Distance<br>(Miles)   | < 1/8                                     | 1/8 - 1/4  | 1/4 - 1/2   | 1/2 - 1                                | > 1                                   | Total<br>Plotted   |  |
|---|-----------------------------|---|---|--|---|--|---------------------------------------|--|--|
| MO SPILLS<br>KS SPILLS  |                             | TP<br>TP  | NR<br>NR                                  | NR<br>NR   | NR<br>NR  | NR<br>NR                               | NR<br>NR                              | 0<br>0   |  |
| Other Ascertainable Reco  | Other Ascertainable Records |   |   |  |   |  |                                       |  |  |
| RCRA-NonGen DOT OPS DOD FUDS CONSENT ROD UMTRA MINES TRIS TSCA FTTS HIST FTTS SSTS ICIS PADS MLTS RADINFO FINDS RAATS MO UIC KS UIC MO DRYCLEANERS KS DRYCLEANERS KS DRYCLEANERS MO RRC MO NPDES MO AIRS INDIAN RESERV SCRD DRYCLEANERS MO COAL ASH |                             | 0.250 TP 1.000 1.000 1.000 0.500 0.250 TP | 1 N 0 0 0 0 0 0 R R R R R R R R R R R R R | 4<br>NO 0 0 0 0 0 RR RR RR RR RR RR NN NN NN NN NN NN NN | NR<br>NR<br>O O O O O R<br>NR<br>NR<br>NR<br>NR<br>NR<br>NR<br>NR<br>NR<br>NR<br>NR<br>NR<br>NR<br>NR | KK OOOOK KKKKKKKKKKKKKKKKKKKKKKKKKKKKK | N N N N N N N N N N N N N N N N N N N | 5<br>0<br>0<br>0<br>0<br>0<br>0<br>0<br>0<br>0<br>0<br>0<br>0<br>0<br>0<br>0<br>0<br>0<br>0<br>0 |  |
| PCB TRANSFORMER<br>KS COAL ASH  |                             | TP<br>0.500   | NR<br>0                                   | NR<br>0  | NR<br>0   | NR<br>NR                               | NR<br>NR                              | 0  |  |
| EDR PROPRIETARY RECORDS   |                             |   |   |  |   |  |                                       |  |  |
| EDR Proprietary Records  Manufactured Gas Plants  | ;                           | 1.000   | 0   | 0  | 0   | 1                                      | NR                                    | 1  |  |

## NOTES:

TP = Target Property

NR = Not Requested at this Search Distance

Sites may be listed in more than one database

Direction Distance

**EDR ID Number** Elevation Site Database(s) **EPA ID Number** 

**WEST HIGH SCHOOL RCRA-NonGen** 1007107321 MOP00005900

North 1810 MADISON

KANSAS CITY, MO 64108 < 1/8

0.006 mi. 29 ft.

Actual:

908 ft.

RCRA-NonGen: Relative:

Date form received by agency: 07/08/1997 Higher

WEST HIGH SCHOOL Facility name: Facility address: 1810 MADISON

KANSAS CITY, MO 64108 EPA ID: MOP00005900

Mailing address: **MADISON** 

KANSAS CITY, MO 64108

Contact: JOSEPH LAUER Contact address: 2121 CHAROLETTE

KANSAS CITY, MO 64108

Contact country:

Contact telephone: (816) 418-8053 Contact email: Not reported

EPA Region: 07

Classification: Non-Generator

Description: Handler: Non-Generators do not presently generate hazardous waste

Owner/Operator Summary:

KANSAS CITY MISSOURI SCHOOL DIST Owner/operator name:

**1211 MCGEE** Owner/operator address:

KANSAS CITY, MO 64106

Owner/operator country: Not reported Owner/operator telephone: (816) 418-7000 Legal status: Municipal Owner/Operator Type: Owner Owner/Op start date: Not reported Owner/Op end date: Not reported

Handler Activities Summary:

U.S. importer of hazardous waste: Unknown Mixed waste (haz. and radioactive): Unknown Recycler of hazardous waste: No Transporter of hazardous waste: No Treater, storer or disposer of HW: No Underground injection activity: No On-site burner exemption: Unknown Furnace exemption: Unknown Used oil fuel burner: No Used oil processor: No User oil refiner: No Used oil fuel marketer to burner: No Used oil Specification marketer: No Used oil transfer facility: No

Off-site waste receiver: Commercial status unknown

Nο

Hazardous Waste Summary:

Used oil transporter:

NONE Waste code: Waste name: None

No violations found Violation Status:

Direction Distance

Elevation Site Database(s) **EPA ID Number** 

2 **WEST SIDE LIBRARY US BROWNFIELDS** 1008376798 South 2017 WEST PENNWAY BLVD. N/A

1/8-1/4 0.134 mi. 707 ft.

Actual:

832 ft.

**US BROWNFIELDS:** Relative:

KANSAS CITY, MO 64108

Kansas City Office of Environmental Management Recipient name: Lower

> Project name: Kansas City, KS/MO Property name: West Side Library Parcel #: Not reported

Parcel size: Not reported 39.089047 Latitude: -94.594704 Longitude:

Region:

HCM label: Address Matching-House Number

Map scale: 100000

Point of reference: Entrance Point of a Facility or Station North American Datum of 1983 Datum:

ACRES property ID: 14013 Start date: 6/30/2000 6/30/2000 Completed date:

Accomplishment type: Phase I Environmental Assessment

Accomplishment (acres): Not reported Not reported Ownership entity: Current use: Not reported Current owner: Not reported Not reported Future use: Past use flag: Not reported Future use flag: Not reported

Cleanup required: No

Proprietary controls: Not reported Not reported Gov. control: Enforcement permit tools: Not reported Info. devices: Not reported Video available: Not reported Not reported Photo available: Usage type: Not reported Not in state/tribal program: Not reported IC data address: Not reported IC in place date: Not reported IC in place flag: Unknown IC required flag: Not reported NFA issue date: Not reported State and tribal program date: Not reported State and tribal program ID: Not reported Not reported Air contaminated: Air cleaned: Not reported Asbestos found: Not reported Asbestos cleaned: Not reported Controled substance found: Not reported Controled substance cleaned: Not reported Drinking water affected: Not reported Drinking water cleaned: Not reported Groundwater affected: Not reported Groundwater cleaned: Not reported Lead contaminant found: Not reported

Lead cleaned up: None found:

Not reported

Not reported

**EDR ID Number** 

Direction Distance

Elevation Site Database(s) EPA ID Number

### WEST SIDE LIBRARY (Continued)

1008376798

**EDR ID Number** 

None cleaned up: Not reported Not reported No media found: No media cleaned up: Not reported Other found: Not reported Other cleaned up: Not reported Not reported Other metals found: Other metals cleaned: Not reported PAHs found: Not reported PAHs cleaned up: Not reported PCBs found: Not reported PCBs cleaned up: Not reported Not reported Petro products found: Petro products cleaned: Not reported Sediments found: Not reported Sediments cleaned: Not reported Soil affected: Not reported Soil cleaned up: Not reported Surface water affected: Not reported Surface water cleaned: Not reported Unknown found: Not reported Unknwon cleaned: Not reported Unknown media: Not reported Unknown media cleaned: Not reported VOCs found: Not reported VOCs cleaned: Not reported

DAVE DAMON PROPERTY MO VCP S105122009 821 W. 17TH STREET N/A

1/8-1/4 0.153 mi. 808 ft.

3 NNE

Relative: MO VCP:

Higher Facility Status: Cert. of Completion Issued
Activity Use: Not reported

Actual: Manager: Eric Tse
936 ft. Cert. of completion issued: 12/20/1996
Application Received: 7/2/1996
State Funded: Not reported
Federal Funded: Not reported

KANSAS CITY, MO 64108

Acreage: 0.15

 Northing:
 4328310.3360000001

 Easting:
 362110.20883000002

 Operable Unit:
 Dave Damon Property

Site Description: This site was developed by the Red Star Yeast Company in 1932 as a yeast

manufacturing facility. In the late 1950s' Red Star sold the property, and it was subsequently used as a security systems commercial facility and later for

storage. The primaryenv

Contaminant: Not reported

Direction Distance

Elevation Site **EPA ID Number** Database(s)

KANTEX CORPORATION **FINDS** 1000868368 NNW 1009 W 17TH ST **CERC-NFRAP** MO0000034876 KANSAS CITY, MO 64108

1/8-1/4 0.160 mi. 845 ft.

FINDS: Relative:

Higher

Registry ID: 110003934592

Actual: 908 ft.

Environmental Interest/Information System

The MO-DNR (Missouri Department of Natural Resources) program involves a Resource Assessment and Monitoring Program, biological criteria development, monitoring of targeted sites to determine compliance with the designated use of aquatic life protection in the standards, monitoring for 303(3) purposes, and the development of a stream classification framework.

RCRAInfo is a national information system that supports the Resource Conservation and Recovery Act (RCRA) program through the tracking of events and activities related to facilities that generate, transport, and treat, store, or dispose of hazardous waste. RCRAInfo allows RCRA program staff to track the notification, permit, compliance, and corrective action activities required under RCRA.

ICIS (Integrated Compliance Information System) is the Integrated Compliance Information System and provides a database that, when complete, will contain integrated Enforcement and Compliance information across most of EPA's programs. The vision for ICIS is to replace EPA's independent databases that contain Enforcement data with a single repository for that information. Currently, ICIS contains all Federal Administrative and Judicial enforcement actions. This information is maintained in ICIS by EPA in the Regional offices and it Headquarters. A future release of ICIS will replace the Permit Compliance System (PCS) which supports the NPDES and will integrate that information with Federal actions already in the system. ICIS also has the capability to track other activities occurring in the Region that support Compliance and Enforcement programs. These include; Incident Tracking, Compliance Assistance, and Compliance Monitoring.

CERC-NFRAP:

Site ID: 0702809

Federal Facility: Not a Federal Facility NPL Status: Not on the NPL Non NPL Status: **NFRAP** 

CERCLIS-NFRAP Site Contact Name(s):

Contact Title: **BUDGET COORDINATOR** 

TERI HANKINS Contact Name: Contact Tel: (913) 551-7118

Contact Title: **ON-SCENE COORDINATOR** JEFF WEATHERFORD Contact Name: (913) 551-7695 Contact Tel:

CERCLIS-NFRAP Site Alias Name(s):

TIRE & WHEEL SERVICE Alias Name:

**EDR ID Number** 

RCRA-NonGen

Direction Distance Elevation

vation Site Database(s) EPA ID Number

KANTEX CORPORATION (Continued)

Alias Address: Not reported

MO

CERCLIS-NFRAP Assessment History:

Action: DISCOVERY
Date Started: Not reported
Date Completed: 04/01/1993
Priority Level: Not reported

Action: EB

Date Started: Not reported
Date Completed: 11/19/1993
Priority Level: Not reported

Action: UNILATERAL ADMIN ORDER

Date Started: Not reported
Date Completed: 11/19/1993
Priority Level: Not reported

Action: AM

Date Started: Not reported
Date Completed: 11/19/1993
Priority Level: Not reported

Action: REMOVAL ASSESSMENT

Date Started: 10/21/1993
Date Completed: 11/19/1993
Priority Level: Not reported

Action: IO

Date Started: Not reported
Date Completed: 12/02/1993
Priority Level: Not reported

Action: REMOVAL
Date Started: 11/24/1993
Date Completed: 03/31/1994
Priority Level: Cleaned up

Action: OR

Date Started: Not reported
Date Completed: 03/31/1994
Priority Level: Not reported

Action: DD

Date Started: Not reported
Date Completed: 05/14/1997
Priority Level: Not reported

Action: 6I

Date Started: Not reported
Date Completed: 06/17/1997
Priority Level: Not reported

Action: PRELIMINARY ASSESSMENT

Date Started: 01/16/1997 Date Completed: 06/17/1997 **EDR ID Number** 

1000868368

Direction Distance Elevation

evation Site Database(s) EPA ID Number

### KANTEX CORPORATION (Continued)

1000868368

**EDR ID Number** 

Priority Level: NFRAP: No further Remedial Action planned

Action: ARCHIVE SITE
Date Started: Not reported
Date Completed: 04/28/1999
Priority Level: Not reported

Action: 7A

Date Started: Not reported
Date Completed: 04/28/1999
Priority Level: Not reported

RCRA-NonGen:

Date form received by agency: 11/02/1993

Facility name: KANTEX CORPORATION

Facility address: 1009 W 17TH ST

KANSAS CITY, MO 64108

EPA ID: MO0000034876

Mailing address: W 143RD

OLATHE, KS 66062

Contact: Not reported Contact address: Not reported

Not reported

Contact country: Not reported Contact telephone: Not reported Contact email: Not reported

EPA Region: 07

Land type: Facility is not located on Indian land. Additional information is not known.

Classification: Non-Generator

Description: Handler: Non-Generators do not presently generate hazardous waste

Owner/Operator Summary:

Owner/operator name: UNKNOWN

Owner/operator address: NA

NA, MO NA

Owner/operator country: Not reported Owner/operator telephone: Not reported Legal status: Other Owner/Operator Type: Owner Owner/Op start date: Not reported Owner/Op end date: Not reported

Handler Activities Summary:

U.S. importer of hazardous waste: Unknown Mixed waste (haz. and radioactive): Unknown Recycler of hazardous waste: No Transporter of hazardous waste: No Treater, storer or disposer of HW: Yes Underground injection activity: No On-site burner exemption: Unknown Furnace exemption: Unknown

Furnace exemption: Unknot
Used oil fuel burner: No
Used oil processor: No
User oil refiner: No
Used oil fuel marketer to burner: No
Used oil Specification marketer: No

Direction Distance

Elevation Site Database(s) **EPA ID Number** 

**KANTEX CORPORATION (Continued)** 

1000868368

**EDR ID Number** 

Used oil transfer facility: No Used oil transporter: No

Off-site waste receiver: Commercial status unknown

Hazardous Waste Summary:

NONE Waste code: Waste name: None

Facility Has Received Notices of Violations:

Regulation violated: Not reported

Area of violation: Generators - General

08/02/1993 Date violation determined: Date achieved compliance: 02/25/1994 Violation lead agency: State

Enforcement action: WRITTEN INFORMAL

08/02/1993 Enforcement action date: Enf. disposition status: Not reported Enf. disp. status date: Not reported Enforcement lead agency: State

Proposed penalty amount: Not reported Final penalty amount: Not reported Paid penalty amount: Not reported

Regulation violated: Not reported Area of violation: Generators - General

Date violation determined: 08/02/1993 Date achieved compliance: 02/25/1994 Violation lead agency: State

WRITTEN INFORMAL Enforcement action:

11/01/1993 Enforcement action date: Enf. disposition status: Not reported Enf. disp. status date: Not reported Enforcement lead agency: State Proposed penalty amount: Not reported Final penalty amount: Not reported Paid penalty amount: Not reported

**Evaluation Action Summary:** 

Evaluation date: 04/06/1993

COMPLIANCE EVALUATION INSPECTION ON-SITE Evaluation:

Area of violation: Generators - General

Date achieved compliance: 02/25/1994 Evaluation lead agency: State

1008403760 5 **JOSEPH MANGIARACINA RCRA-NonGen** MOP00000212

ΝE 712 W 17TH

1/8-1/4 KANSAS CTY, MO 64108

0.184 mi. 971 ft.

RCRA-NonGen: Relative:

Date form received by agency: 07/27/1987 Higher

Facility name: JOSEPH MANGIARACINA

Actual: Facility address: 712 W 17TH

916 ft. KANSAS CTY, MO 64108

EPA ID: MOP000000212 Mailing address: W 17TH

Direction Distance

Elevation Site Database(s) **EPA ID Number** 

### **JOSEPH MANGIARACINA (Continued)**

1008403760

**EDR ID Number** 

KANSAS CITY, MO 64108

Contact: JOE MANGIARACINA

712 W 17TH Contact address:

KANSAS CITY, MO 64108

Contact country:

(816) 452-2989 Contact telephone: Contact email: Not reported

EPA Region: 07

Classification: Non-Generator

Description: Handler: Non-Generators do not presently generate hazardous waste

Owner/Operator Summary:

Owner/operator name: JOSEPH MANGIARACINA

Owner/operator address: 712 W 17TH

KANSAS CITY, MO 64108

Owner/operator country: US

Owner/operator telephone: (816) 452-3989

Legal status: Private Owner/Operator Type: Owner Owner/Op start date: 07/27/1987 Owner/Op end date: Not reported

Owner/operator name: JOSEPH MANGIARACINA

Owner/operator address: 712 W 17TH

KANSAS CITY, MO 64108

Owner/operator country: US

Owner/operator telephone: (816) 452-3989

Legal status: Private

Owner/Operator Type: Operator Owner/Op start date: 07/27/1987 Owner/Op end date: Not reported

#### Handler Activities Summary:

U.S. importer of hazardous waste: No Mixed waste (haz. and radioactive): No Recycler of hazardous waste: No Transporter of hazardous waste: No Treater, storer or disposer of HW: No Underground injection activity: No On-site burner exemption: Nο Furnace exemption: No Used oil fuel burner: No Used oil processor: No User oil refiner: No Used oil fuel marketer to burner: No Used oil Specification marketer: No Used oil transfer facility: No Used oil transporter: No

Off-site waste receiver: Commercial status unknown

Violation Status: No violations found

Direction Distance

**EDR ID Number** Elevation Site Database(s) **EPA ID Number** 

**HOLLY STREET DRUM SITE CERC-NFRAP** 1000293519 MOD980688626

West 1800 HOLLY ST

1/8-1/4 KANSAS CITY, MO 64108

0.188 mi. 995 ft.

CERC-NFRAP: Relative:

0701338 Higher Site ID:

Federal Facility: Not a Federal Facility Actual: Not on the NPL NPL Status:

896 ft. Non NPL Status: Referred to Removal - NFRAP

CERCLIS-NFRAP Site Contact Name(s):

Contact Title: Not reported

Contact Name: JAMIE BERNARD DRAKEY

Contact Tel: (913) 551-7400

**BUDGET COORDINATOR** Contact Title:

**TERI HANKINS** Contact Name: Contact Tel: (913) 551-7118

Contact Title: SITE MANAGER **RON KING** Contact Name: Contact Tel: (913) 551-7568

Contact Title: SITE MANAGER **ROBERT X-KOKE** Contact Name: (913) 551-7468 Contact Tel:

Program Priority:

GAO Survey (RCED-99-22B) Description:

CERCLIS-NFRAP Assessment History:

**DISCOVERY** Action: Date Started: Not reported Date Completed: 03/01/1983 Priority Level: Not reported

Action: PRELIMINARY ASSESSMENT

10/01/1983 Date Started: Date Completed: 10/01/1983

Priority Level: Low priority for further assessment

Action: SITE INSPECTION Date Started: 10/01/1983 Date Completed: 11/01/1983

Priority Level: Referred to Removal, no further Rmdl Asmt

Action: AM

Date Started: Not reported 01/09/1984 Date Completed: Priority Level: Not reported

Action: REMOVAL Date Started: 01/10/1984 06/29/1984 Date Completed: Priority Level: Cleaned up

Direction Distance

**EDR ID Number** Elevation Site Database(s) **EPA ID Number** 

**HOLLY STREET DRUM SITE (Continued)** 

1000293519

1007107087

MOD990756843

**RCRA-NonGen** 

Action: OR

Not reported Date Started: Date Completed: 12/04/1984 Priority Level: Not reported

DD Action:

Date Started: Not reported 02/09/1989 Date Completed: Priority Level: Not reported

Action: 61

Date Started: Not reported 02/09/1989 Date Completed: Priority Level: Not reported

Action:

Not reported Date Started: 12/14/2001 Date Completed: Priority Level: Not reported

Action: ARCHIVE SITE Date Started: Not reported Date Completed: 04/11/2002 Priority Level: Not reported

7 **TESTING LABORATORY INC** ΝE

1669 JEFFERSON

KANSAS CITY, MO 64108

1/8-1/4 0.230 mi. 1215 ft.

RCRA-NonGen: Relative:

Date form received by agency: 03/03/2003 Higher

**TESTING LABORATORY INC** Facility name: Actual: Facility address: 1669 JEFFERSON

912 ft. KANSAS CITY, MO 64108

MOD990756843 EPA ID:

Mailing address: **JEFFERSON** KANSAS CITY, MO 64108

Contact: NA NA Contact address: **JEFFERSON** 

KANSAS CITY, MO 64108

Contact country: US Contact telephone: NA

Contact email: Not reported

EPA Region: 07

Classification: Non-Generator

Description: Handler: Non-Generators do not presently generate hazardous waste

Owner/Operator Summary:

**TESTING LABORATORY INC** Owner/operator name:

Owner/operator address: Not reported

Not reported

Owner/operator country: Not reported Owner/operator telephone: Not reported Legal status: Private Owner/Operator Type: Operator

Direction Distance

Elevation Site Database(s) EPA ID Number

### **TESTING LABORATORY INC (Continued)**

1007107087

**EDR ID Number** 

Owner/Op start date: 03/03/2003 Owner/Op end date: Not reported

Owner/operator name: TESTING LABORATORY INC

Owner/operator address: Not reported Not reported

Owner/operator country:

Owner/operator telephone:

Legal status:

Owner/Operator Type:

Owner

Owner/Op start date:

Owner/Op end date:

Not reported

Not reported

Owner

Owner

Not reported

Not reported

Handler Activities Summary:

U.S. importer of hazardous waste: No Mixed waste (haz. and radioactive): No Recycler of hazardous waste: No Transporter of hazardous waste: No Treater, storer or disposer of HW: No Underground injection activity: No On-site burner exemption: Nο Furnace exemption: No Used oil fuel burner: No Used oil processor: No User oil refiner: No Used oil fuel marketer to burner: No Used oil Specification marketer: No Used oil transfer facility: No Used oil transporter: No

Off-site waste receiver: Commercial status unknown

Historical Generators:

Date form received by agency: 08/26/1993

Facility name: TESTING LABORATORY INC Classification: Small Quantity Generator

Hazardous Waste Summary:

Waste code: NONE Waste name: None

Violation Status: No violations found

8 QUALITY HILLS CLEANERS RCRA-SQG 1007110515
NE 606 W 17TH ST MO DRYCLEANERS MOR000033142

1/8-1/4 KANSAS CITY, MO 64108 0.234 mi.

0.234 mi. 1235 ft.

Relative: RCRA-SQG:

Higher Date form received by agency: 04/23/2007

Facility name: QUALITY HILLS CLEANERS

 Actual:
 Facility address:
 606 W 17TH ST

 899 ft.
 KANSAS CITY, MO 641081128

EPA ID: MOR000033142

Mailing address: S ARLINGTON

INDEPENDENCE, MO 64052

Contact: NORMA STEINER

Direction Distance

Elevation Site Database(s) EPA ID Number

### **QUALITY HILLS CLEANERS (Continued)**

1007110515

**EDR ID Number** 

Contact address: S ARLINGTON

INDEPENDENCE, MO 64052

Contact country: US

Contact telephone: (816) 304-4847 Contact email: Not reported

EPA Region: 07 Land type: Private

Classification: Small Small Quantity Generator

Description: Handler: generates more than 100 and less than 1000 kg of hazardous

waste during any calendar month and accumulates less than 6000 kg of hazardous waste at any time; or generates 100 kg or less of hazardous waste during any calendar month, and accumulates more than 1000 kg of

hazardous waste at any time

Owner/Operator Summary:

Owner/operator name: QUALITY HILLS CLEANERS/NORMA STEINER

Owner/operator address: 606 W 17TH ST

KANSAS CITY, MO 64108

Owner/operator country: US

Owner/operator telephone: (816) 304-4847

Legal status: Private
Owner/Operator Type: Owner
Owner/Op start date: 01/01/0001
Owner/Op end date: Not reported

Owner/operator name: QUALITY HILLS CLEANERS/NORMA STEINER

Owner/operator address: 606 W 17TH ST

KANSAS CITY, MO 64108

Owner/operator country: US

Owner/operator telephone: (816) 304-4847
Legal status: Private
Owner/Operator Type: Operator
Owner/Op start date: 01/01/0001
Owner/Op end date: Not reported

Handler Activities Summary:

U.S. importer of hazardous waste: No Mixed waste (haz. and radioactive): No Recycler of hazardous waste: No Transporter of hazardous waste: Nο Treater, storer or disposer of HW: No Underground injection activity: No On-site burner exemption: No Furnace exemption: No Used oil fuel burner: No Used oil processor: No User oil refiner: No Used oil fuel marketer to burner: No Used oil Specification marketer: No Used oil transfer facility: No Used oil transporter:

Off-site waste receiver: Commercial status unknown

Historical Generators:

Date form received by agency: 04/25/2002

Facility name: QUALITY HILLS CLEANERS

Direction Distance

Elevation Site Database(s) EPA ID Number

### **QUALITY HILLS CLEANERS (Continued)**

1007110515

**EDR ID Number** 

Site name: QUALITY HILL CLEANERS
Classification: Not a generator, verified

Date form received by agency: 04/19/1999

Facility name: QUALITY HILLS CLEANERS
Site name: QUALITY HILL CLEANERS

Classification: Conditionally Exempt Small Quantity Generator

Hazardous Waste Summary:

Waste code: D001

Waste name: IGNITABLE HAZARDOUS WASTES ARE THOSE WASTES WHICH HAVE A FLASHPOINT OF

LESS THAN 140 DEGREES FAHRENHEIT AS DETERMINED BY A PENSKY-MARTENS CLOSED CUP FLASH POINT TESTER. ANOTHER METHOD OF DETERMINING THE FLASH POINT OF A WASTE IS TO REVIEW THE MATERIAL SAFETY DATA SHEET, WHICH CAN BE OBTAINED FROM THE MANUFACTURER OR DISTRIBUTOR OF THE MATERIAL. LACQUER THINNER IS AN EXAMPLE OF A COMMONLY USED SOLVENT

WHICH WOULD BE CONSIDERED AS IGNITABLE HAZARDOUS WASTE.

Waste code: D035

Waste name: METHYL ETHYL KETONE

Waste code: D039

Waste name: TETRACHLOROETHYLENE

Violation Status: No violations found

**Evaluation Action Summary:** 

Evaluation date: 10/01/2007

Evaluation: COMPLIANCE EVALUATION INSPECTION ON-SITE

Area of violation:
Date achieved compliance:
Evaluation lead agency:
Not reported
State

Evaluation date: 10/31/2001

Evaluation: COMPLIANCE ASSISTANCE VISIT

Area of violation:

Date achieved compliance:

Evaluation lead agency:

Not reported

Not reported

State

DRYCLEANERS:

Plant Number: 095-2173
DC Number: 00386
Facility Tele: 816-471-0866
Facility Contact: Norma Steiner

Site NA: False
Dry Store: False
Facility Status: Abandoned
DC Plant: True
Supplier Id: Not reported
Supplier: False

Direction Distance

**EDR ID Number** Elevation Site Database(s) **EPA ID Number** 

**ELECTROSATIC EQUIPMENT CO INC RCRA-NonGen** 1007105280

NNW **1665 JARBOE** 

1/8-1/4 KANSAS CITY, MO 64108

0.236 mi. 1247 ft.

RCRA-NonGen: Relative:

Higher Date form received by agency: 08/26/1993

ELECTROSATIC EQUIPMENT CO INC Facility name:

Actual: Facility address: 1665 JARBOE

897 ft. KANSAS CITY, MO 64108 EPA ID:

MOD054093430 Mailing address: **JARBOE** 

KANSAS CITY, MO 64108

Contact: Not reported Contact address: Not reported

Not reported

Contact country: Not reported Contact telephone: Not reported Contact email: Not reported

EPA Region: 07

Classification: Non-Generator

Description: Handler: Non-Generators do not presently generate hazardous waste

Handler Activities Summary:

U.S. importer of hazardous waste: Unknown Mixed waste (haz. and radioactive): Unknown Recycler of hazardous waste: Nο Transporter of hazardous waste: No Treater, storer or disposer of HW: No Underground injection activity: No Unknown On-site burner exemption: Furnace exemption: Unknown Used oil fuel burner: No Used oil processor: No User oil refiner: No Used oil fuel marketer to burner: No Used oil Specification marketer: No Used oil transfer facility: No Used oil transporter: No

Off-site waste receiver: Commercial status unknown

Hazardous Waste Summary:

Waste code: NONE Waste name: None

Violation Status: No violations found

**OFFICE/WAREHOUSE MO LUST** 10 U001162846 **ENE** 1710 WASHINGTON MO UST N/A

1/4-1/2 KANSAS CITY, MO 64108

0.281 mi. 1481 ft.

LUST: Relative:

ST0007311 Facility ID: Lower Region: KC

Spill Number: Not reported

Actual: 876 ft. Release Date: 4/25/1991

Release Type: UNDERGROUND STORAGE TANK MOD054093430

Direction Distance

Elevation Site Database(s) EPA ID Number

### OFFICE/WAREHOUSE (Continued)

U001162846

**EDR ID Number** 

Source: Not reported
Media Affected: Not reported
Date Cleanup Started: 4/25/1991
Date Cleanup Finished: 6/12/1992
Expedite: No
Active: No

Date Of NFA Letter From DNR:Not reportedDate Record Meets Archive Criteria:Not reportedRemediation ID:R002452Funding Agency:1

Rank: Not reported
Emergeny Response Date: Not reported
Emergency Cleanup Start: Not reported
Referred To DGLS for Investigation: Not reported
Contractor Performing Clean Up: Not reported
Remediation Techniques: Excavation

RBCA NFA: 0 Project Manager: L

Next Correspondence/Update With Fac: Not reported
Date Added: 6/30/1995
Date Record Edited: 1/25/1999

Person Adding Or Editing Record: NREQHW-RICKK

Facility Sent To State Archive: Yes

Date Remediation Unit Closed The File: Not reported

 Site Affectd By Funding Level From PSTIF: No

 Lust 2a Flag:
 -1

 Lust 2a Flag Date:
 9/30/2003

 Lust 2b Flag:
 -1

 Lust 2b Flag Date:
 9/30/2008

 Lust 3a Flag:
 -1

 Lust 3a Flag Date:
 9/30/2003

 Lust 3b Flag:
 -1

Lust 3b Flag Date: 9/30/2008

Lust 4 Flag: 0

Lust 4 Flag Date: Not reported Lat/Long (dms): Not reported

Comments: Not reported

UST:

Facility ID: ST0007311 Region: KC

Lat/Long: 39.093223821 / -94.589985696

Lat/Long (dms):

Easting:
Not reported
362497.546237
Northing:
4328325.06379
Method Data Was Obtained:
Street Centerline

Accuracy Of Geospatial Data: 8

Owner Of Geospatial Data: Hazardous Waste Program

Amount Of Deviation In Accuracy: 82 Deviation In Meters; Feet; Pdop; Score: Score Geospatial Point Line Area Indicator: 001 Geospatial Horizontal Reference Datum: NAD83 Where Geospatial Data Collected On Site: Not reported Geospatial Source Data Location: **HWP** Geospatial Data Collected By: ROBERTS, J Geospatial Elevation Method: Not reported Geospatial Elevation Refernce Datum: Not reported

Direction Distance

Elevation Site Database(s) EPA ID Number

### OFFICE/WAREHOUSE (Continued)

U001162846

**EDR ID Number** 

Date Gis Data Collected: 1/15/2004

Owner:

Owner ID: OW05426

Owner Name: SELMA S. BLOCK C/O BOATMANS BANK

Owner Address: PO BOX 415038

Owner City, St, Zip: KANSAS CITY, MO 64183

Owner County Code: 95 Owner Phone: 2212800

Mail Was Not Deliverable: No

Is Owner Active?: No

Date Registration Received: Not reported

Date Record Added: 6/30/1995
Date Record Edited: Not reported

Name of Person Editing Record: Not reported

Comments: Not reported

Tank ID: 1
Tank Double Wall: 0

Tank Type: Below Ground
Tank Status: Removed
Meet 98 Update Requirements: No

Date Tank Installed: Not reported Tank Material: Steel

Other Type Of Tank Material: Not reported

Tank Internal Protection: No

Other Tank Internal Protection: Not reported Tank Internal Protection Date: Not reported Tank External Protection: None Other Type Tank Extrn Protec: Not reported Tank External Protec Date: Not reported Date Tank Last Used: 6/16/1992 Date Tank Permanently Closed/ Removed: 6/16/1992 Tank Fees Waived: No Expedite Closure On Tank?: No

Responsible Person Expediting Closure: Not reported Temporary Status Verified Date: Not reported Admin Fee 585: Not reported Date Administratively Closed: Not reported

Registration Fee 586: 0
Date Record Added: 6/30/1995
Date Record Edited: Not reported
Person Adding/Editing Record: Not reported

Amt Assessed By Current Cycle: 0
Amount Curently Due: 0
Date Of NFA Letter: 6/16/1992

Is Tank Used For Emergency Generator: No
Date Closure Notice Received: 4/3/1991
Date Of Aprroval Letter: 6/16/1992

Firm Closing Tank: DRESSLER ENGINEERING

Date Closure Report Received: Not reported Registration End Date: Not reported LockOut Flag: No

Site Useage: Not reported Risk Type: Not reported Soil Type: Not reported GW Flow: Not reported

Direction Distance Elevation

vation Site Database(s) EPA ID Number

### OFFICE/WAREHOUSE (Continued)

U001162846

**EDR ID Number** 

Offsite Impact:

Free Product:

Drinking Water:

Closed Under:

Not reported

Not reported

Not reported

Not reported

 No Drinking Wells:
 0

 No Buildings:
 0

 Vapor Barrier:
 0

 St Louis Mo:
 0

 Special Well Area:
 0

 No Excavation:
 0

Tank Compartment:

Tank Compartment PK: 18515
Tank PK: 18515
Compartment No: 1
Compartment Status: Removed
Compartment Temp Verified Dt: Not reported
Capacity: 10000
Pipe Installation Dt: Not reported
Pipe System: Not reported

Pipe Material: 1

Pipe Material Other:
Pipe Protection:
Not reported
Not reported
Not reported
Not reported

Pipe Double Wall:

Substance:

Substance Other:

Hazardous Substance:

Case Number:

Not reported

Not reported

Mixture: 0

Date of Last Use: 6/16/1992

Spill Protection: 0
Tanks Use: 0

Tank ID: 2
Tank Double Wall: 0

Tank Type: Below Ground
Tank Status: Removed
Meet 98 Update Requirements: No

Date Tank Installed: Not reported

Tank Material: Steel

Other Type Of Tank Material: Not reported

Tank Internal Protection: No
Other Tank Internal Protection: Not reported

Tank Internal Protection Date: Not reported Tank External Protection: None
Other Type Tank Extrn Protec: Not reported Tank External Protec Date: Not reported Date Tank Last Used: 6/16/1992
Date Tank Permanently Closed/ Removed: 6/16/1992

Tank Fees Waived: No Expedite Closure On Tank?: No

Responsible Person Expediting Closure:
Temporary Status Verified Date:
Admin Fee 585:
Date Administratively Closed:
Not reported
Not reported
Not reported

Direction Distance

Elevation Site Database(s) EPA ID Number

### OFFICE/WAREHOUSE (Continued)

U001162846

**EDR ID Number** 

Registration Fee 586: 0

Date Record Added: 6/30/1995
Date Record Edited: Not reported
Person Adding/Editing Record: Not reported

Amt Assessed By Current Cycle: 0
Amount Curently Due: 0

Date Of NFA Letter: 6/16/1992
Is Tank Used For Emergency Generator: No
Date Closure Notice Received: 4/3/1991
Date Of Aprroval Letter: 6/16/1992

Firm Closing Tank: DRESSLER ENGINEERING

Date Closure Report Received: Not reported Registration End Date: Not reported

LockOut Flag: No

Site Useage: Not reported Risk Type: Not reported Soil Type: Not reported GW Flow: Not reported Offsite Impact: Not reported Free Product: Not reported Drinking Water: Not reported Closed Under: Not reported

 No Drinking Wells:
 0

 No Buildings:
 0

 Vapor Barrier:
 0

 St Louis Mo:
 0

 Special Well Area:
 0

 No Excavation:
 0

Tank Compartment:

Tank Compartment PK: 18516
Tank PK: 18516
Compartment No: 1

Compartment Status: Removed
Compartment Temp Verified Dt: Not reported
Capacity: 3000

Pipe Installation Dt: Not reported
Pipe System: Not reported
Pipe Material: 1

Pipe Material Other: Not reported Pipe Protection: Not reported Pipe Protection Dt: Not reported

Pipe Double Wall:

Substance:

Substance Other:

Hazardous Substance:

Case Number:

Not reported

Not reported

Not reported

Mixture: 0

Date of Last Use: 6/16/1992
Spill Protection: 0
Tanks Use: 0

Direction Distance

Distance Elevation Site EDR ID Number Database(s) EPA ID Number

11 J M FORREST TRUSTEE BOATMEN'S FNB MO LUST U002012019
SSE 2130 JEFFERSON MO SPILLS N/A

1/4-1/2 KANSAS CITY, MO 64101 MO UST

0.281 mi. 1485 ft.

 Relative:
 LUST:

 Lower
 Facility ID:
 ST0008911

 Region:
 KC

Actual: Spill Number: 940902-1526-BWH

802 ft. Release Date: 940902-1326-BWH

Release Type: UNDERGROUND STORAGE TANK

Source: Not reported

Media Affected: SOIL, BUILDING

Date Cleanup Started: 8/24/1994

Date Cleanup Finished: 9/22/1994

Expedite: No

Active: No

Date Of NFA Letter From DNR:Not reportedDate Record Meets Archive Criteria:Not reportedRemediation ID:R004918

Funding Agency: 1

Rank: Not reported Emergeny Response Date: Not reported Emergency Cleanup Start: 9/2/1994 Referred To DGLS for Investigation: Not reported

Contractor Performing Clean Up: FINENVIRONMENTAL

Remediation Techniques: Excavation, Site Characterization, Land Fill, Site Characterization, Land Fill, Tank Closure, Land Fill, Tank Closure, Tank Closure

RBCA NFA: 0
Project Manager: L

Next Correspondence/Update With Fac:
Date Added:
Date Record Edited:
Person Adding Or Editing Record:
Facility Sent To State Archive:

Not reported
6/30/1995
4/2/1998
N\$TUFTB
Yes

Date Remediation Unit Closed The File: Not reported

 Site Affectd By Funding Level From PSTIF: No

 Lust 2a Flag:
 -1

 Lust 2a Flag Date:
 9/30/2003

 Lust 2b Flag:
 -1

 Lust 2b Flag Date:
 9/30/2008

 Lust 3a Flag:
 -1

 Lust 3a Flag Date:
 9/30/2003

Lust 3b Flag: -1 Lust 3b Flag Date: 9/30/2008

Lust 4 Flag: 0

Lust 4 Flag Date: Not reported Lat/Long (dms): Not reported

Comments: 1/24/98 MJK All boring samples are nondetect. Site closure approved.

15

MO SPILLS:

Facility ID: 9409021526BWH

Regional Office: KCRO

 Spill Number:
 9409021526BWH

 Date Reported:
 9/2/1994

 Call Date/time:
 3:26:00 PM

Lat/Long: 36.889359 -96.406845

UTM Zone For GPS:

Direction Distance

Elevation Site Database(s) EPA ID Number

### J M FORREST TRUSTEE BOATMEN'S FNB (Continued)

U002012019

**EDR ID Number** 

Discovery Date: 9/2/1994 Fish Kill Involved: False Email: False

Duty Officer That Took The EER Incident Report:
Incident ref to Deq Reg Office as a complaint?:
EER On Site Coordinator:
Is This A Continuous Release To Be Monitered?:

BWH
False
False

Cause: Leaking Tank System

Summary: CALLER REPORTS ENCOUNTERING CONTAMINATED SOIL DURING THE REMOVAL OF AN

UNDERGROUND STORAGE TANK.

Additional Info: Spill Summary: CALLER REPORTS ENCOUNTERING CONTAMINATED SOIL DURING THE REMOVAL

OF AN UNDERGROUND STORAGE TANK. Response Summary: EER REFERRED TO THE LUST UNIT

FOR INVESTIGATION.

UST:

Facility ID: ST0008911 Region: KC

Lat/Long: 39.087228482 / -94.592655611

Lat/Long (dms):Not reportedEasting:362254.973671Northing:4327663.73611Method Data Was Obtained:Street Centerline

Accuracy Of Geospatial Data: 8

Owner Of Geospatial Data: Hazardous Waste Program

Amount Of Deviation In Accuracy: 64 Deviation In Meters; Feet; Pdop; Score: Score Geospatial Point Line Area Indicator: 001 Geospatial Horizontal Reference Datum: NAD83 Where Geospatial Data Collected On Site: Not reported Geospatial Source Data Location: **HWP** Geospatial Data Collected By: ROBERTS, J Geospatial Elevation Method: Not reported Geospatial Elevation Refernce Datum: Not reported Date Gis Data Collected: 1/15/2004

Owner:

Owner ID: OW05852

Owner Name: BOATMENS 1ST NATIONAL BANK OF KC

Owner Address: PO BOX 419038 TRUSTEE Owner City,St,Zip: KANSAS CITY, MO 64183

Owner County Code: 95 Owner Phone: 95

Mail Was Not Deliverable: No

Is Owner Active?: No

Date Registration Received: Not reported

Date Record Added: 6/30/1995
Date Record Edited: Not reported

Name of Person Editing Record: Not reported

Comments: Not reported

Tank ID: 1
Tank Double Wall: 0

Tank Type: Below Ground
Tank Status: Removed
Meet 98 Update Requirements: No
Date Tank Installed: Not reported

Direction Distance

**EDR ID Number** Elevation Site Database(s) **EPA ID Number** 

#### J M FORREST TRUSTEE BOATMEN'S FNB (Continued)

U002012019

Tank Material: Steel

Other Type Of Tank Material: Not reported

Tank Internal Protection: No

Other Tank Internal Protection: Not reported Tank Internal Protection Date: Not reported Unknown Tank External Protection: Other Type Tank Extrn Protec: Not reported Not reported Tank External Protec Date: Date Tank Last Used: 8/1/1994 Date Tank Permanently Closed/ Removed: 2/6/1998 Tank Fees Waived: Yes Expedite Closure On Tank?: No

Responsible Person Expediting Closure: Not reported Temporary Status Verified Date: Not reported Admin Fee 585: Not reported Date Administratively Closed: Not reported

Registration Fee 586:

6/30/1995 Date Record Added: Date Record Edited: 8/27/1996 N\$HOEGR Person Adding/Editing Record:

Amt Assessed By Current Cycle: 0 Amount Curently Due: 0 Date Of NFA Letter: 2/6/1998 Is Tank Used For Emergency Generator: No Date Closure Notice Received: 8/11/1994 Date Of Aprroval Letter: 2/6/1998

Firm Closing Tank: INDUSTRIAL COMPLIANCE

Date Closure Report Received: 11/22/1994 Registration End Date: Not reported LockOut Flag: No

Site Useage: Not reported Risk Type: Not reported Soil Type: Not reported GW Flow: Not reported Not reported Offsite Impact: Free Product: Not reported Drinking Water: Not reported Closed Under: Not reported

No Drinking Wells: 0 No Buildings: 0 Vapor Barrier: 0 St Louis Mo: 0 Special Well Area: 0 No Excavation: 0

Tank Compartment:

Tank Compartment PK: 22172 Tank PK: 22172 Compartment No: Compartment Status: Removed Compartment Temp Verified Dt: Not reported 1000 Capacity:

Pipe Installation Dt: Not reported

Pipe System: 4 Pipe Material: 0

Pipe Material Other: Not reported Pipe Protection: Not reported Pipe Protection Dt: Not reported

Direction Distance

**EDR ID Number** Elevation Site Database(s) **EPA ID Number** 

#### J M FORREST TRUSTEE BOATMEN'S FNB (Continued)

U002012019

U001159711

N/A

**MO LUST** 

MO UST

Pipe Double Wall: Used Oil Substance: Not reported Substance Other: Hazardous Substance: Not reported Case Number: Not reported Mixture:

Date of Last Use: 8/1/1994 Spill Protection: 0 Tanks Use: 0

12 **FAULTLESS LAUNDRY CO East** 330 W 19TH TERRACE KANSAS CITY, MO 64108

1/4-1/2 0.366 mi. 1930 ft.

LUST: Relative:

ST0003036 Lower Facility ID: Region: KC

Actual: Spill Number: Not reported

811 ft. Release Date: 9/27/1995

UNDERGROUND STORAGE TANK Release Type:

Source: Not reported Media Affected: Not reported Date Cleanup Started: 9/27/1995 Date Cleanup Finished: Not reported

Expedite: No Active: No

Date Of NFA Letter From DNR: Not reported Date Record Meets Archive Criteria: Not reported R005400 Remediation ID: Funding Agency: Rank: Not reported

Emergeny Response Date: Not reported **Emergency Cleanup Start:** Not reported Referred To DGLS for Investigation: Not reported Contractor Performing Clean Up: Not reported Remediation Techniques: Other, Tank Closure

**RBCA NFA:** Project Manager:

Next Correspondence/Update With Fac: Not reported Date Added: 6/30/1995 Date Record Edited: 11/10/1999 Person Adding Or Editing Record: NREQHW-GARRV

Facility Sent To State Archive: Yes Date Remediation Unit Closed The File: Not reported

Site Affectd By Funding Level From PSTIF: No Lust 2a Flag: -1 Lust 2a Flag Date: 9/30/2003

Lust 2b Flag: -1 Lust 2b Flag Date: 9/30/2008 Lust 3a Flag: -1 Lust 3a Flag Date: 9/30/2003 Lust 3b Flag:

Lust 3b Flag Date: 9/30/2008

Lust 4 Flag:

Lust 4 Flag Date: Not reported

Direction Distance

Elevation Site Database(s) EPA ID Number

#### **FAULTLESS LAUNDRY CO (Continued)**

U001159711

**EDR ID Number** 

Lat/Long (dms): 39 5 30 / 94 35 11

Comments: 10-31-95 - SJ - AWAINTING FEES PRIOR TO SUBMITTAL OF NFA. Fees waived. Site

closed. 4-15-98 vg. 11-9-99 Lfarm permit terminated.

UST:

Facility ID: ST0003036 Region: KC

Lat/Long: 39.09167 / -94.58639
Lat/Long (dms): 39 5 30 / 94 35 11
Easting: 362805.508075
Northing: 4328147.1812

Method Data Was Obtained: GPS, Carrier Phase, Static Mode (SA Off

Accuracy Of Geospatial Data: 8

Owner Of Geospatial Data: Hazardous Waste Program

Amount Of Deviation In Accuracy: Not reported Deviation In Meters; Feet; Pdop; Score: Not reported Geospatial Point Line Area Indicator: Not reported Geospatial Horizontal Reference Datum: Not reported Where Geospatial Data Collected On Site: Not reported Geospatial Source Data Location: Not reported Geospatial Data Collected By: Not reported Geospatial Elevation Method: Not reported Geospatial Elevation Refernce Datum: Not reported Date Gis Data Collected: Not reported

Owner:

Owner ID: OW06514

Owner Name: FAULTLESS LAUNDRY CO
Owner Address: 330 W 19TH TERRACE
Owner City,St,Zip: KANSAS CITY, MO 64108

Owner County Code: 95 Owner Phone: 4212373

Mail Was Not Deliverable: No

Is Owner Active?: No

Date Registration Received: Not reported

Date Record Added: 6/30/1995 Date Record Edited: 3/24/1999

Name of Person Editing Record: NREQHW-FASTT

Comments: 1-10,000 GAS AWAITING FEES.

Tank ID: 1
Tank Double Wall: 0

Tank Type: Below Ground

Tank Status: Removed

Meet 98 Update Requirements: No

Date Tank Installed: Not reported Tank Material: Steel

Other Type Of Tank Material: Not reported Tank Internal Protection: No

Tank Internal Protection:
Other Tank Internal Protection:
Not reported
Tank Internal Protection Date:
Not reported
Tank External Protection:
Other Type Tank Extrn Protec:
Tank External Protec Date:
Not reported
Not reported
Not reported
Not reported
Date Tank Last Used:
1/1/1986
Date Tank Permanently Closed/ Removed: 1/1/1986

Map ID MAP FINDINGS
Direction

Distance Elevation

Site Database(s) EPA ID Number

### FAULTLESS LAUNDRY CO (Continued)

U001159711

**EDR ID Number** 

Tank Fees Waived: No Expedite Closure On Tank?: No

Responsible Person Expediting Closure:
Temporary Status Verified Date:
Admin Fee 585:
Date Administratively Closed:
Not reported
Not reported
Not reported

Registration Fee 586: 0

Date Record Added: 6/30/1995
Date Record Edited: 5/18/2007
Person Adding/Editing Record: HANSEN, M

Amt Assessed By Current Cycle: 0
Amount Curently Due: 0
Date Of NFA Letter: 1/1/1986
Is Tank Used For Emergency Generator: No

Date Closure Notice Received:

Date Of Aprroval Letter:

Firm Closing Tank:

Date Closure Report Received:

Registration End Date:

Not reported

Not reported

Not reported

Not reported

LockOut Flag: No

Site Useage: Not reported Risk Type: Not reported Soil Type: Not reported GW Flow: Not reported Offsite Impact: Not reported Free Product: Not reported Drinking Water: Not reported Closed Under: Not reported

 No Drinking Wells:
 0

 No Buildings:
 0

 Vapor Barrier:
 0

 St Louis Mo:
 0

 Special Well Area:
 0

 No Excavation:
 0

Tank Compartment:

Tank Compartment PK: 7233 Tank PK: 7233 Compartment No: Compartment Status: Removed Compartment Temp Verified Dt: Not reported Capacity: 6000 Pipe Installation Dt: Not reported Pipe System: Not reported Pipe Material:

Pipe Material Other: Not reported
Pipe Protection: Not reported
Pipe Protection Dt: Not reported

Pipe Double Wall:

Substance:

Substance Other:

Hazardous Substance:

Case Number:

Diesel

Not reported

Not reported

Not reported

 Mixture:
 0

 Date of Last Use:
 1/1/1986

 Spill Protection:
 0

 Tanks Use:
 0

Direction Distance Elevation

ation Site Database(s) EPA ID Number

#### **FAULTLESS LAUNDRY CO (Continued)**

U001159711

**EDR ID Number** 

Tank ID: 2
Tank Double Wall: 0

Tank Type: Below Ground

Tank Status: Permanently Closed in place

Meet 98 Update Requirements: No

Date Tank Installed: Not reported Tank Material: Steel

Other Type Of Tank Material: Not reported

Tank Internal Protection: No

Other Tank Internal Protection: Not reported Tank Internal Protection Date: Not reported Tank External Protection: Unknown Other Type Tank Extrn Protec: Not reported Tank External Protec Date: Not reported Date Tank Last Used: 1/1/1986 Date Tank Permanently Closed/ Removed: 1/1/1986 Tank Fees Waived: No Expedite Closure On Tank?: No

Responsible Person Expediting Closure:
Temporary Status Verified Date:
Admin Fee 585:
Date Administratively Closed:
Not reported
Not reported
Not reported

Registration Fee 586:

Date Record Added: 6/30/1995
Date Record Edited: 5/18/2007
Person Adding/Editing Record: HANSEN, M

Amt Assessed By Current Cycle: 0
Amount Curently Due: 0
Date Of NFA Letter: 1/1/1986
Is Tank Used For Emergency Generator: No

Date Closure Notice Received:

Date Of Aprroval Letter:

Not reported

LockOut Flag: No

Site Useage: Not reported Risk Type: Not reported Soil Type: Not reported GW Flow: Not reported Offsite Impact: Not reported Free Product: Not reported Drinking Water: Not reported Not reported Closed Under:

No Drinking Wells: 0
No Buildings: 0
Vapor Barrier: 0
St Louis Mo: 0
Special Well Area: 0
No Excavation: 0

Tank Compartment:

Tank Compartment PK: 7234
Tank PK: 7234
Compartment No: 1

Compartment Status: Permanently Closed in place

Compartment Temp Verified Dt: Not reported Capacity: 2500

MAP FINDINGS Map ID Direction

Distance Elevation

Site Database(s) **EPA ID Number** 

### **FAULTLESS LAUNDRY CO (Continued)**

U001159711

**EDR ID Number** 

Pipe Installation Dt: Not reported Not reported Pipe System:

Pipe Material:

Pipe Material Other: Not reported Pipe Protection: Not reported Pipe Protection Dt: Not reported

Pipe Double Wall: n Substance: Diesel Substance Other: Not reported Hazardous Substance: Not reported Not reported Case Number:

Mixture: Date of Last Use: 1/1/1986 Spill Protection: 0 Tanks Use: 0

Tank ID: 3 Tank Double Wall: 0

Tank Type: Below Ground **Tank Status:** Removed Meet 98 Update Requirements: No

Date Tank Installed: 1/1/1972 Tank Material: Steel

Other Type Of Tank Material: Not reported

Tank Internal Protection: No

Other Tank Internal Protection: Not reported Tank Internal Protection Date: Not reported Tank External Protection: Present Not reported Other Type Tank Extrn Protec: Tank External Protec Date: Not reported Date Tank Last Used: Not reported Date Tank Permanently Closed/ Removed: Not reported

Tank Fees Waived: No Expedite Closure On Tank?: No

Responsible Person Expediting Closure: Not reported Temporary Status Verified Date: Not reported Admin Fee 585: Not reported Date Administratively Closed: Not reported

Registration Fee 586: 0

Date Record Added: 6/30/1995 Date Record Edited: 5/18/2007 HANSEN, M Person Adding/Editing Record:

Amt Assessed By Current Cycle: 0 Amount Curently Due: 0

Date Of NFA Letter: Not reported

Is Tank Used For Emergency Generator:

Date Closure Notice Received: Not reported Date Of Aprroval Letter: Not reported Not reported Firm Closing Tank: Date Closure Report Received: Not reported Not reported Registration End Date:

LockOut Flag:

Site Useage: Not reported Risk Type: Not reported Soil Type: Not reported

Direction Distance Elevation

on Site Database(s) EPA ID Number

### FAULTLESS LAUNDRY CO (Continued)

U001159711

**EDR ID Number** 

GW Flow: Not reported
Offsite Impact: Not reported
Free Product: Not reported
Drinking Water: Not reported
Closed Under: Not reported

No Drinking Wells: 0
No Buildings: 0
Vapor Barrier: 0
St Louis Mo: 0
Special Well Area: 0
No Excavation: 0

Tank Compartment:

Tank Compartment PK: 7235
Tank PK: 7235
Compartment No: 1
Compartment Status: Removed
Compartment Temp Verified Dt: Not reported
Capacity: 10000
Pipe Installation Dt: 1/1/1972
Pipe System: Not reported

Pipe Material:

Pipe Material Other: Not reported Pipe Protection: Not reported Pipe Protection Dt: Not reported

Pipe Double Wall: 0

Substance: Gasoline, Including Blends

Substance Other: Not reported Hazardous Substance: Not reported Case Number: Not reported

Mixture: 0

Date of Last Use: Not reported

Spill Protection: 0
Tanks Use: 0

Tank ID: 4
Tank Double Wall: 0

Tank Type: Below Ground
Tank Status: Removed
Meet 98 Update Requirements: No
Date Tank Installed: Not reported

Tank Material: Steel

Other Type Of Tank Material: Not reported

Tank Internal Protection: No

Other Tank Internal Protection:

Tank Internal Protection Date:

Not reported
Tank External Protection:

Unknown
Other Type Tank Extrn Protec:

Not reported
Tank External Protec Date:

Not reported
Date Tank Last Used:

4/1/1987
Date Tank Permanently Closed/ Removed: Not reported

Tank Fees Waived: No Expedite Closure On Tank?: No

Responsible Person Expediting Closure: Not reported Temporary Status Verified Date: Not reported Admin Fee 585: Not reported

Direction Distance

Elevation Site Database(s) **EPA ID Number** 

### **FAULTLESS LAUNDRY CO (Continued)**

U001159711

**EDR ID Number** 

Date Administratively Closed: Not reported Registration Fee 586: Date Record Added: 6/30/1995 Date Record Edited: 5/18/2007 Person Adding/Editing Record: HANSEN, M

Amt Assessed By Current Cycle: Amount Curently Due: 0

Date Of NFA Letter: Not reported

Is Tank Used For Emergency Generator: No 9/18/1995 Date Closure Notice Received: 2/16/1996 Date Of Aprroval Letter:

Firm Closing Tank: KINGSTON ENVIRONMENTAL

Date Closure Report Received: 10/17/1995 Registration End Date: Not reported LockOut Flag:

Site Useage: Not reported Risk Type: Not reported Soil Type: Not reported GW Flow: Not reported Not reported Offsite Impact: Free Product: Not reported Drinking Water: Not reported Closed Under: Not reported

No Drinking Wells: No Buildings: 0 Vapor Barrier: 0 St Louis Mo: 0 Special Well Area: 0 No Excavation: 0

Tank Compartment:

Tank Compartment PK: 7236 Tank PK: 7236 Compartment No:

Compartment Status: Removed Compartment Temp Verified Dt: Not reported 10000 Capacity: Pipe Installation Dt: Not reported

Pipe System: Not reported

Pipe Material:

Pipe Material Other: Not reported Not reported Pipe Protection: Pipe Protection Dt: Not reported

Pipe Double Wall: Diesel Substance: Substance Other: Not reported Hazardous Substance: Not reported Case Number: Not reported

Mixture: 0 Date of Last Use: 4/1/1987 Spill Protection: 0 Tanks Use: 0

Tank ID: Tank Double Wall:

Below Ground Tank Type:

Direction Distance Elevation

Site Database(s) EPA ID Number

No

### FAULTLESS LAUNDRY CO (Continued)

U001159711

**EDR ID Number** 

Tank Status: Removed

Meet 98 Update Requirements:

Date Tank Installed: 1/1/1972 Tank Material: Steel

Other Type Of Tank Material: Not reported

Tank Internal Protection: No

Other Tank Internal Protection:

Tank Internal Protection Date:

Not reported
Tank External Protection:

Other Type Tank Extrn Protec:

Tank External Protec Date:

Date Tank Last Used:

Not reported
Date Tank Permanently Closed/ Removed: Not reported

Tank Fees Waived: No

Expedite Closure On Tank?: No

Responsible Person Expediting Closure:
Temporary Status Verified Date:
Admin Fee 585:
Date Administratively Closed:
Not reported
Not reported

Registration Fee 586: 0

Date Record Added: 6/30/1995
Date Record Edited: 5/18/2007
Person Adding/Editing Record: HANSEN, M

Amt Assessed By Current Cycle: 0
Amount Curently Due: 0

Date Of NFA Letter: Not reported

Is Tank Used For Emergency Generator: No

Date Closure Notice Received:

Date Of Aprroval Letter:

Firm Closing Tank:

Date Closure Report Received:

Registration End Date:

Not reported

Not reported

Not reported

Not reported

LockOut Flag: No

Site Useage: Not reported Risk Type: Not reported Soil Type: Not reported GW Flow: Not reported Offsite Impact: Not reported Free Product: Not reported Drinking Water: Not reported Closed Under: Not reported

 No Drinking Wells:
 0

 No Buildings:
 0

 Vapor Barrier:
 0

 St Louis Mo:
 0

 Special Well Area:
 0

 No Excavation:
 0

Tank Compartment:

Tank Compartment PK: 7237
Tank PK: 7237
Compartment No: 1

Compartment Status: Removed
Compartment Temp Verified Dt: Not reported
Capacity: 10000
Pipe Installation Dt: 1/1/1972
Pipe System: Not reported

Pipe Material: 1

Direction Distance

**EDR ID Number** Elevation Site Database(s) **EPA ID Number** 

#### **FAULTLESS LAUNDRY CO (Continued)**

U001159711

U000750994

N/A

MO LUST

**MO UST** 

Pipe Material Other: Not reported Pipe Protection: Not reported Pipe Protection Dt: Not reported

Pipe Double Wall:

Substance: Kerosene Substance Other: Not reported Not reported Hazardous Substance: Case Number: Not reported

Mixture:

Date of Last Use: Not reported

Spill Protection: 0 Tanks Use: 0

13 **SARRAN AUTO LEASING (FRANK MOLLE)** 

**400 SOUTHWEST BLVD** SE 1/4-1/2 KANSAS CITY, MO 64108

0.374 mi. 1975 ft.

Actual:

791 ft.

LUST: Relative: Facility ID: Lower

ST0003239 Region: KC Spill Number: Not reported

Release Date: 5/11/1993 Release Type: UNDERGROUND STORAGE TANK

Source: Media Affected: SOIL 5/11/1993 Date Cleanup Started: Date Cleanup Finished: 7/17/2002 Expedite: No Active: No 7/19/2002 Date Of NFA Letter From DNR:

9/5/2007 Date Record Meets Archive Criteria: R003971 Remediation ID: Funding Agency: Rank: 51

Emergeny Response Date: Not reported **Emergency Cleanup Start:** Not reported Referred To DGLS for Investigation: Not reported Contractor Performing Clean Up: Not reported Remediation Techniques: Excavation

RBCA NFA: 0 Project Manager: 1

Next Correspondence/Update With Fac: Not reported Date Added: 6/30/1995 Date Record Edited: 3/21/2007 Person Adding Or Editing Record: LUTHER, L Facility Sent To State Archive: No

Date Remediation Unit Closed The File: Not reported

Site Affectd By Funding Level From PSTIF: No Lust 2a Flag: Lust 2a Flag Date: 9/30/2003 Lust 2b Flag: -1

Lust 2b Flag Date: 9/30/2008

Lust 3a Flag: -1

3/31/2007 Lust 3a Flag Date: Lust 3b Flag: -1

Direction Distance

Elevation Site Database(s) EPA ID Number

# SARRAN AUTO LEASING (FRANK MOLLE) (Continued)

U000750994

**EDR ID Number** 

Lust 3b Flag Date: 9/30/2008

Lust 4 Flag: (

Lust 4 Flag Date: Not reported Lat/Long (dms): 39 5 16 / 94 35 22

Comments: 01/12/00 HRM Reviewed file for ranking purposes. Sent status update letter.

02/24/00 HRM Reviewed response. Asked for closure documention. 01/20/01 HRM Ranked file using new system. RP has not responded to any update letters. Possible candidate forinvestigations list? 3/13/01 JLG call from Norman Gardner, handling the site - got our status request letter & is preparing to respond with documents regarding closure. Will send them within 30 days.

4/30/01 MAS Rev'd CR and requested add't info for9 items and requested SC work plan. 5/29/01 MAS Rec'd a phone call from Mr. Molley's attorney, John Edgar, asking for a couple of weeks to respond to the closure report review letter. OK 6/14/01 MAS rec'd phone call from Mr. Edgar to inform the dept. that he was intending on hiring a consulting firm to address the site characterization requests and asked that he be given thirty days to turn in a work plan and address the closure items. 11/14/01 MAS: rev'd request for extension for

submittal ofWP, gave them 30 days to respond with WP. Reviewed response letter which took care of items 4,5,6 and 7 of the April 30, 2001 dept letter. 2/5/02 ET Reviewed Dec 18, 2001 letter. Only item #9 is outstanding. Appr'd test in the utility manholes. 7/17/02 ET Reviewed results of vapor testing. Drafted a NFA. 03/21/07 - Entered NFA date in database. Unclear why it was never entered

before. - LL

UST:

Facility ID: ST0003239

Region: KC

Lat/Long: 39.08778 / -94.58861 Lat/Long (dms): 39 5 16 / 94 35 22 Easting: 362605.957926 Northing: 4327718.81801

Method Data Was Obtained: GPS, Carrier Phase, Static Mode (SA Off

Accuracy Of Geospatial Data: 8

Owner Of Geospatial Data: Hazardous Waste Program

Amount Of Deviation In Accuracy: Not reported Deviation In Meters; Feet; Pdop; Score: Not reported Geospatial Point Line Area Indicator: Not reported Geospatial Horizontal Reference Datum: Not reported Where Geospatial Data Collected On Site: Not reported Geospatial Source Data Location: Not reported Geospatial Data Collected By: Not reported Geospatial Elevation Method: Not reported Geospatial Elevation Refernce Datum: Not reported Date Gis Data Collected: Not reported

Owner:

Owner ID: OW00418

Owner Name: BLUE SPRINGS INVESTMENT

Owner Address: 615 W 103RD ST []
Owner City,St,Zip: KANSAS CITY, MO 64114

Owner County Code: 95 Owner Phone: 2298800

Mail Was Not Deliverable: Yes

Is Owner Active?: No

Date Registration Received: Not reported

Date Record Added: 6/30/1995 Date Record Edited: 3/4/1996

Direction Distance

**EDR ID Number** Elevation Site Database(s) **EPA ID Number** 

#### SARRAN AUTO LEASING (FRANK MOLLE) (Continued)

U000750994

Name of Person Editing Record: Not reported

Comments: 4/11/01 MAS Rev'd both CR and requested add't info and a SC work plan. 7/9/07

MAS: Rev'd file and found information on a registration form that UST 1 was not found during closure activities and was thought to have been removed in 1983 at

the time US1983.

Tank ID: Tank Double Wall:

Tank Type: Below Ground Tank Status: Removed Meet 98 Update Requirements: No

Date Tank Installed: Not reported

Tank Material: Not reported

Other Type Of Tank Material: Not reported

Tank Internal Protection:

Other Tank Internal Protection: Not reported Tank Internal Protection Date: Not reported Tank External Protection: Unknown Other Type Tank Extrn Protec: Not reported Tank External Protec Date: Not reported Date Tank Last Used: Not reported Date Tank Permanently Closed/ Removed: 8/2/1993 Tank Fees Waived: No Expedite Closure On Tank?: No

Responsible Person Expediting Closure: Not reported Temporary Status Verified Date: Not reported Admin Fee 585: Not reported Date Administratively Closed: 12/1/1983

Registration Fee 586:

Date Record Added: 6/30/1995 Date Record Edited: 8/14/2007 Person Adding/Editing Record: LIGHT, K Amt Assessed By Current Cycle: Amount Curently Due: 0

Date Of NFA Letter: Not reported

Is Tank Used For Emergency Generator: No Date Closure Notice Received: 7/30/1993 Date Of Aprroval Letter: Not reported

**ENVIRONMENTAL SPECIALISTS** Firm Closing Tank:

Date Closure Report Received: 3/19/2001 Registration End Date: Not reported

LockOut Flag: No

Not reported Site Useage: Risk Type: Not reported Soil Type: Not reported GW Flow: Not reported Offsite Impact: Not reported Free Product: Not reported Drinking Water: Not reported Closed Under: Not reported

No Drinking Wells: No Buildings: 0 Vapor Barrier: 0 St Louis Mo: 0 Special Well Area: 0 No Excavation: 0

Map ID MAP FINDINGS
Direction

Distance Elevation

Site Database(s) EPA ID Number

# SARRAN AUTO LEASING (FRANK MOLLE) (Continued)

U000750994

**EDR ID Number** 

Tank Compartment:

Tank Compartment PK:7807Tank PK:7807Compartment No:1

Compartment Status: Removed Compartment Temp Verified Dt: Not reported

Capacity: 2500

Pipe Installation Dt:
Pipe System:
Pipe Material:
Pipe Material Other:
Pipe Protection:
Not reported
Not reported
Not reported
Not reported

Pipe Protection Dt: Not reported
Pipe Double Wall: 0
Substance: Diesel
Substance Other: Not reported
Hazardous Substance: Not reported
Case Number: Not reported

Mixture:

Date of Last Use: Not reported

Spill Protection: 0
Tanks Use: 0

Tank ID: 2
Tank Double Wall: 0

Tank Type: Below Ground
Tank Status: Removed
Meet 98 Update Requirements: No

Date Tank Installed: 1/1/1990
Tank Material: Not reported

Other Type Of Tank Material: Not reported

Tank Internal Protection: No

Other Tank Internal Protection: Not reported Tank Internal Protection Date: Not reported Tank External Protection: Unknown Other Type Tank Extrn Protec: Not reported Not reported Tank External Protec Date: Not reported Date Tank Last Used: Date Tank Permanently Closed/ Removed: 8/2/1993 Tank Fees Waived: No Expedite Closure On Tank?: No

Responsible Person Expediting Closure:
Temporary Status Verified Date:
Admin Fee 585:
Date Administratively Closed:
Not reported
Not reported
Not reported

Registration Fee 586: 0

Date Record Added: 6/30/1995
Date Record Edited: 7/9/2007
Person Adding/Editing Record: SCOTT, M

Amt Assessed By Current Cycle: 0
Amount Curently Due: 0

Date Of NFA Letter: 7/19/2002
Is Tank Used For Emergency Generator: No
Date Closure Notice Received: 7/30/1993
Date Of Aprroval Letter: Not reported

Direction Distance Elevation

ce EDR ID Number ion Site Database(s) EPA ID Number

# SARRAN AUTO LEASING (FRANK MOLLE) (Continued)

U000750994

Firm Closing Tank: ENVIRONMENTAL SPECIALISTS

Date Closure Report Received: 3/19/2001
Registration End Date: Not reported
LockOut Flag: No

Site Useage: Not reported Risk Type: Not reported Soil Type: Not reported Not reported GW Flow: Offsite Impact: Not reported Free Product: Not reported Drinking Water: Not reported Closed Under: Not reported

 No Drinking Wells:
 0

 No Buildings:
 0

 Vapor Barrier:
 0

 St Louis Mo:
 0

 Special Well Area:
 0

 No Excavation:
 0

Tank Compartment:

Tank Compartment PK: 7808
Tank PK: 7808
Compartment No: 1

Compartment Status: Removed
Compartment Temp Verified Dt: Not reported
Capacity: 2500
Pipe Installation Dt: Not reported
Pipe System: Not reported

Pipe Material: 0

Pipe Material Other: Not reported Pipe Protection: Not reported Pipe Protection Dt: Not reported

Pipe Double Wall: 0

Substance: Gasoline, Including Blends

Substance Other:
Hazardous Substance:
Case Number:
Mixture:
Date of Last Use:
Not reported
Not reported
Not reported
Not reported

Spill Protection: 0
Tanks Use: 0

Tank ID: 3

Tank Double Wall:

Tank Type: Below Ground
Tank Status: Removed
Meet 98 Update Requirements: No

0

Date Tank Installed: 1/1/1993 Tank Material: Steel

Other Type Of Tank Material: Not reported

Tank Internal Protection: No

Other Tank Internal Protection:

Tank Internal Protection Date:

Tank External Protection:

Other Type Tank Extrn Protec:

Tank External Protec Date:

Not reported

Not reported

Not reported

Not reported

Direction Distance

Elevation Site Database(s) EPA ID Number

# SARRAN AUTO LEASING (FRANK MOLLE) (Continued)

U000750994

**EDR ID Number** 

Date Tank Last Used: Not reported
Date Tank Permanently Closed/ Removed: 8/2/1993
Tank Fees Waived: No
Expedite Closure On Tank?: No

Responsible Person Expediting Closure:
Temporary Status Verified Date:
Admin Fee 585:
Date Administratively Closed:
Not reported
Not reported
Not reported

Registration Fee 586: 0

Date Record Added: 6/30/1995
Date Record Edited: 3/21/2007
Person Adding/Editing Record: BOTTOMLEY, B

Amt Assessed By Current Cycle:

Amount Curently Due:

Date Of NFA Letter:

T/19/2002

Is Tank Used For Emergency Generator:

No

Date Closure Notice Received:

Date Of Aprroval Letter:

No T/30/1993

Not reported

Firm Closing Tank: ENVIRONMENTAL SPECIALISTS

Date Closure Report Received: 3/19/2001
Registration End Date: Not reported

LockOut Flag: No

Site Useage: Not reported Risk Type: Not reported Soil Type: Not reported GW Flow: Not reported Offsite Impact: Not reported Free Product: Not reported **Drinking Water:** Not reported Closed Under: Not reported

No Drinking Wells: 0
No Buildings: 0
Vapor Barrier: 0
St Louis Mo: 0
Special Well Area: 0
No Excavation: 0

Tank Compartment:

Tank Compartment PK: 7809
Tank PK: 7809
Compartment No: 1
Compartment Status: Removed
Compartment Temp Verified Dt: Not reported
Capacity: 6000
Pipe Installation Dt: Not reported
Pipe System: Not reported

Pipe Material: 0
Pipe Material Other: Not reported
Pipe Protection: Not reported
Pipe Protection Dt: Not reported

Pipe Double Wall: 0

Substance: Gasoline, Including Blends

Substance Other: Not reported Hazardous Substance: Not reported Case Number: Not reported

Mixture: 0

Date of Last Use: Not reported

Spill Protection: 0

MAP FINDINGS Map ID Direction

Distance

**EDR ID Number** Elevation Site Database(s) **EPA ID Number** 

#### SARRAN AUTO LEASING (FRANK MOLLE) (Continued)

U000750994

Tanks Use: 0

Tank ID: Tank Double Wall: 0

Tank Type: Below Ground Tank Status: Removed Meet 98 Update Requirements: No

Date Tank Installed: 1/1/1993 Tank Material: Steel

Other Type Of Tank Material: Not reported

Tank Internal Protection: No

Other Tank Internal Protection: Not reported Tank Internal Protection Date: Not reported Tank External Protection: Unknown Other Type Tank Extrn Protec: Not reported Tank External Protec Date: Not reported Date Tank Last Used: 8/1/1993 Date Tank Permanently Closed/ Removed: Not reported

Tank Fees Waived: No Expedite Closure On Tank?: No

Responsible Person Expediting Closure: Not reported Temporary Status Verified Date: Not reported Admin Fee 585: Not reported Date Administratively Closed: Not reported Registration Fee 586: Date Record Added: 6/30/1995 Date Record Edited: 3/21/2007 BOTTOMLEY, B Person Adding/Editing Record:

Amt Assessed By Current Cycle: Amount Curently Due: 0 Date Of NFA Letter: 7/19/2002 Is Tank Used For Emergency Generator:

Date Closure Notice Received: Not reported Date Of Aprroval Letter: Not reported Firm Closing Tank: Not reported Date Closure Report Received: Not reported Registration End Date: Not reported

LockOut Flag: No

Site Useage: Not reported Risk Type: Not reported Soil Type: Not reported GW Flow: Not reported Offsite Impact: Not reported Free Product: Not reported Drinking Water: Not reported Closed Under: Not reported

No Drinking Wells: n No Buildings: 0 Vapor Barrier: 0 St Louis Mo: 0 Special Well Area: 0 No Excavation: 0

Tank Compartment:

Tank Compartment PK: 7810 Tank PK: 7810

Direction Distance

**EDR ID Number** Elevation Site Database(s) **EPA ID Number** 

#### SARRAN AUTO LEASING (FRANK MOLLE) (Continued)

U000750994

Compartment No:

Compartment Status: Removed Compartment Temp Verified Dt: Not reported Capacity: 6000 Pipe Installation Dt: Not reported Pipe System: Not reported

Pipe Material:

Pipe Material Other: Not reported Pipe Protection: Not reported Pipe Protection Dt: Not reported

Pipe Double Wall:

Substance: Gasoline, Including Blends

Substance Other: Not reported Hazardous Substance: Not reported Case Number: Not reported

Mixture: 8/1/1993 Date of Last Use: Spill Protection: 0 Tanks Use: 0

Tank ID: 5 Tank Double Wall:

Tank Type: Below Ground Tank Status: Removed Meet 98 Update Requirements:

Date Tank Installed: 1/1/1993 Tank Material: Steel

Other Type Of Tank Material: Not reported

No

Tank Internal Protection: No

Other Tank Internal Protection: Not reported Tank Internal Protection Date: Not reported Tank External Protection: Unknown Not reported Other Type Tank Extrn Protec: Tank External Protec Date: Not reported Date Tank Last Used: 8/1/1993 Date Tank Permanently Closed/ Removed: Not reported

Tank Fees Waived: No

Expedite Closure On Tank?: No

Responsible Person Expediting Closure: Not reported Temporary Status Verified Date: Not reported Admin Fee 585: Not reported Date Administratively Closed: Not reported

Registration Fee 586:

Date Record Added: 6/30/1995 Date Record Edited: 3/21/2007

Person Adding/Editing Record: BOTTOMLEY, B

Amt Assessed By Current Cycle: 0 Amount Curently Due: 0 Date Of NFA Letter: 7/19/2002 Is Tank Used For Emergency Generator: No

Date Closure Notice Received: Not reported Date Of Aprroval Letter: Not reported Firm Closing Tank: Not reported Date Closure Report Received: Not reported Registration End Date: Not reported

Direction Distance

**EDR ID Number** Elevation Site Database(s) **EPA ID Number** 

# SARRAN AUTO LEASING (FRANK MOLLE) (Continued)

U000750994

LockOut Flag: No Site Useage: Not reported Risk Type: Not reported Soil Type: Not reported GW Flow: Not reported Offsite Impact: Not reported Free Product: Not reported Drinking Water: Not reported

Not reported No Drinking Wells: No Buildings: 0 Vapor Barrier: 0 St Louis Mo: 0 Special Well Area: 0 No Excavation: 0

Tank Compartment:

Closed Under:

Tank Compartment PK: 7811 Tank PK: 7811 Compartment No:

Compartment Status: Removed Compartment Temp Verified Dt: Not reported Capacity: 1000 Pipe Installation Dt: Not reported

Pipe System: Pipe Material: 0

Pipe Material Other: Not reported Pipe Protection: Not reported Pipe Protection Dt: Not reported

Pipe Double Wall: Used Oil Substance: Substance Other: Not reported Hazardous Substance: Not reported Case Number: Not reported Mixture: Date of Last Use: 8/1/1993

Spill Protection: 0 Tanks Use: 0

**CRAMER & CRUMLEY East** 1800 CENTRAL

1/4-1/2 KANSAS CITY, MO 64108

0.393 mi. 2076 ft.

14

LUST: Relative:

Facility ID: Lower ST5800312 Region: KC Actual: Spill Number: Not reported 839 ft. Release Date: 9/19/1991

UNDERGROUND STORAGE TANK Release Type:

Source: Not reported Media Affected: Not reported Date Cleanup Started: 9/19/1991 Date Cleanup Finished: 9/25/1991 Expedite: No Active: No

TC2605786.1s Page 44

MO LUST S104395642

N/A

Direction Distance

**EDR ID Number** Elevation Site Database(s) **EPA ID Number** 

#### **CRAMER & CRUMLEY (Continued)**

S104395642

Date Of NFA Letter From DNR: Not reported Not reported Date Record Meets Archive Criteria: R002667 Remediation ID: Funding Agency:

Rank: Not reported Not reported Emergeny Response Date: Not reported **Emergency Cleanup Start:** Referred To DGLS for Investigation: Not reported Contractor Performing Clean Up: Not reported Remediation Techniques: Excavation

**RBCA NFA:** 0 Project Manager: L

Next Correspondence/Update With Fac: Not reported Date Added: 6/30/1995 Date Record Edited: Not reported Person Adding Or Editing Record: Not reported Facility Sent To State Archive: Yes

Date Remediation Unit Closed The File:

Not reported

Site Affectd By Funding Level From PSTIF: No Lust 2a Flag:

Lust 2a Flag Date: 9/30/2003 Lust 2b Flag: -1 9/30/2008 Lust 2b Flag Date: Lust 3a Flag: Lust 3a Flag Date: 9/30/2003 Lust 3b Flag: -1 Lust 3b Flag Date: 9/30/2008 Lust 4 Flag:

Lust 4 Flag Date: Not reported Lat/Long (dms): Not reported

Comments: Not reported

15 **H & S SERVICE CO** SSE **700 SW BLVD** 

1/4-1/2 KANSAS CITY, MO 64108

0.397 mi. 2096 ft.

LUST: Relative:

ST0002002 Facility ID: Lower Region: KC

Actual: Spill Number: 09022-nb-1115 782 ft. Release Date: 9/19/1991

UNDERGROUND STORAGE TANK Release Type:

37

Source: Not reported

SOIL, GROUND WATER Media Affected:

7/19/1991 Date Cleanup Started: Date Cleanup Finished: Not reported Expedite: No

Active: Yes Date Of NFA Letter From DNR: Not reported Date Record Meets Archive Criteria: Not reported R003369 Remediation ID: Funding Agency: 1

Emergeny Response Date: Not reported **Emergency Cleanup Start:** Not reported Referred To DGLS for Investigation: Not reported U000282685

N/A

**MO LUST** 

**MO UST** 

Map ID MAP FINDINGS
Direction

Distance EDR ID Number Elevation Site EDR ID Number Database(s) EPA ID Number

H & S SERVICE CO (Continued)

U000282685

Contractor Performing Clean Up: Fine Environmental

Remediation Techniques: Corrective Action, Free Product Recovery, Monitoring, W

RBCA NFA: 0
Project Manager: H

Next Correspondence/Update With Fac: 5/27/2009
Date Added: 6/30/1995
Date Record Edited: 3/27/2009
Person Adding Or Editing Record: SCOTT, M
Facility Sent To State Archive: No

Date Remediation Unit Closed The File: Not reported

Site Affectd By Funding Level From PSTIF: No
Lust 2a Flag: -1
Lust 2a Flag Date: 9/30/2003
Lust 2b Flag: -1

Lust 2b Flag Date: 9/30/2008

Lust 3a Flag: 0

Lust 3a Flag Date: Not reported

Lust 3b Flag: 0

Lust 3b Flag Date: Not reported

Lust 4 Flag: 0

Lust 4 Flag Date: Not reported Lat/Long (dms): Not reported Not reported Comments: 4/14/95 JM APPROVED CAP MODIFI

4/14/95 JM APPROVED CAP MODIFICATIONS. AWAITING ACTIVITIES UPDATE. 8/9/99 kk sent update letter for CAP plan that was approved on 4/14/95. 12/14/00 kk rev

SC work plan (11/30/00). Approved 10 soil borings to confirm contamination on and off-site. Upto eight of the borings will be converted into gw monitoring wells. 9/14/01 kk rev file. Reg update on SC plan. 12/20/01 kk rev response letter dated November 15, 2001. Sent response back indicating we still need site characterization work. 1/17/03BAS - sent request update letter 1/15/04 MLM- Review add site charact report with recommendations/proposal. 7 borings have benzene or TPH over soil limits. 11 wells have BTEX or TPH over gw limits. Existing well EW-1 has free product. PROPOSAL recomments 1. Perform a short term (four events) high vacuum extraction (HVE) recovery at wells MW-1, MW-2, MW-3, and EW-1 to recover free product and groundwater containing elevated concentrations of BTEX and TPH. 2. Provide a summary report for the HVE.3. Prepare an encroachment permit for drilling in off-site areas in the city right-of-way. 4. Install 5 permanent off-site monitoring wells. 5. Prepare a site characterization report. Approved, but indicated MRBCA data could be collected at the same time. Requested one additional well located SW of EW1 with free product. They can choose for: 60 days for new proposal or may continue with work plan as writing (with extra well) gave 160 days for report. 02/19/04 MLM - Review letter from consultant indicating PSTIF will not cover costs of survey for off-site drilling (\$6000), will only act when MDNR and PSTIF agree. Spoke to Dave Pate and we agree to have them collect MRBCA data and perform initial phases of risk assessment to determine ifoff-site investigation is necessary. Send letter stating so. 04/29/2005 - Found two work plans from different consultants. Contacted Fine Environmental. Received fax of letter from owner representative stating new consultant is Fine Environmental. Approved Work Plan for 10 borings with 6 wells. - LL 9/27/05:HM:revd T-1 and 2 report of July 19, 05. Regestd response to 5 items. 10/25/05 - Reviewed responses to risk assessment comments. All items addressed adequately. Requested GW monitoring report in 90 days, and free product recovery report in 30 days. - LL 8/21/06 MA rev a limited SC/groundwater monitoring report. FP is still present in EW-1, MW-12, MW-14, and MW-18 at a thickness that ranges between 1 to 7 inches. The HVE events have been successful in FP recovery efforts during which most of the FP was recovered from MW-14 and MW-18. However, a measurable amount of FP is still present in EW-1 and MW-12.

Direction Distance Elevation

ion Site Database(s) EPA ID Number

# H & S SERVICE CO (Continued)

U000282685

**EDR ID Number** 

Therefore, concurred with recommendations to continue FP recovery/groundwatermonitoring activities to establish plume stability. 1/10/08 vg rev gwmr, FP still present in EW-1, need to continue FPR activities & GWM. Also advised that their Tier 2 SSTLs were not properly calculated due to use of improper value for FOC. SSTLs need to be recalculated. Also need to determine the usability of gw for future domestic use pathway. Also need to replace or repair MW2 & MW3 because they are in an area where there has been FP and the gw levels have always been several feet above the top of the screened interval. 3/11/08 vg app wp for closure and replacement of MW-2 & MW-3, 3 HVE events for FPR, and 4 gwm events. Also reviewed response regarding FOC analysis, lab confirmed that the reported value has already been converted from organic matter to carbon content. That conversion was built into the lab's reporting method. Therefore the FOC value can be used directly as reported by lab. 10-16-08 VH- Reviewed a GWMR and HVE rpt: including a WP for additional HVE and GWM. Approved HVE and GWM with modifications: LNAPL recovery and GWM should continue untill reaching desired levels. Recommend pending plume stability evaluation untill LNAPL recovery is complete. 3/27/09 MAS: Rev'd a GWMR. MW1 and MW12 contianed free product. Concurred with FINE's plann to complete 3 HVE events and then complete the second round to GW monitoring. Requested a HVE and GWM report within 90 days.

UST:

Facility ID: ST0002002 Region: KC

Lat/Long: 39.08555 / -94.58385

Lat/Long (dms):Not reportedEasting:363013.342995Northing:4327464.1409Method Data Was Obtained:Zip Code Centroid

Accuracy Of Geospatial Data: 8

Owner Of Geospatial Data: Hazardous Waste Program

Amount Of Deviation In Accuracy: Not reported Deviation In Meters; Feet; Pdop; Score: Not reported Not reported Geospatial Point Line Area Indicator: Geospatial Horizontal Reference Datum: Not reported Where Geospatial Data Collected On Site: Not reported Geospatial Source Data Location: Not reported Geospatial Data Collected By: Not reported Geospatial Elevation Method: Not reported Geospatial Elevation Refernce Datum: Not reported Date Gis Data Collected: Not reported

Owner:

Owner ID: OW02007

Owner Name: H & S SERVICE CO
Owner Address: 700 SW BLVD []

Owner City, St, Zip: KANSAS CITY, MO 64108

Owner County Code: 95 Owner Phone: 4210974

Mail Was Not Deliverable: Yes

Is Owner Active?: No

Date Registration Received: Not reported

Date Record Added: 6/30/1995
Date Record Edited: Not reported

Name of Person Editing Record: Not reported

Comments: Not reported

Direction Distance Elevation

on Site Database(s) EPA ID Number

No

# H & S SERVICE CO (Continued)

U000282685

**EDR ID Number** 

Tank ID: 1
Tank Double Wall: 0

Tank Type: Below Ground
Tank Status: Removed
Meet 98 Update Requirements:

Date Tank Installed: Not reported Tank Material: Steel

Other Type Of Tank Material: Not reported

Tank Internal Protection: No

Other Tank Internal Protection:

Tank Internal Protection Date:

Not reported
Not reported
Not reported
Unknown
Other Type Tank Extrn Protec:

Tank External Protec Date:

Not reported
Not reported
Not reported
Not reported
Pate Tank Last Used:

Not reported

Tank Fees Waived: No Expedite Closure On Tank?: No

Responsible Person Expediting Closure:
Temporary Status Verified Date:
Admin Fee 585:
Date Administratively Closed:
Registration Fee 586:
Date Record Added:
Date Record Edited:
Person Adding/Editing Record:
Not reported
Not reported
Not reported
Not reported

Amt Assessed By Current Cycle: 0
Amount Curently Due: 0

Date Of NFA Letter:

Is Tank Used For Emergency Generator:

Date Closure Notice Received:

Date Of Aprroval Letter:

Not reported

8/20/1991

Not reported

Firm Closing Tank: UNDERGROUND ENVIROMENTAL

Date Closure Report Received: Not reported Registration End Date: Not reported LockOut Flag: No

No Site Useage: Not reported Risk Type: Not reported Soil Type: Not reported GW Flow: Not reported Offsite Impact: Not reported Free Product: Not reported Drinking Water: Not reported Not reported Closed Under:

 No Drinking Wells:
 0

 No Buildings:
 0

 Vapor Barrier:
 0

 St Louis Mo:
 0

 Special Well Area:
 0

 No Excavation:
 0

Tank Compartment:

Tank Compartment PK: 4981
Tank PK: 4981
Compartment No: 1

Compartment Status: Removed
Compartment Temp Verified Dt: Not reported
Capacity: 4000

MAP FINDINGS Map ID Direction

Distance

Elevation Site Database(s) **EPA ID Number** 

# H & S SERVICE CO (Continued)

U000282685

**EDR ID Number** 

Pipe Installation Dt: Not reported Not reported Pipe System:

Pipe Material:

Pipe Material Other: Not reported Pipe Protection: Not reported Not reported Pipe Protection Dt:

Pipe Double Wall:

Substance: Gasoline, Including Blends

Substance Other: Not reported Hazardous Substance: Not reported Case Number: Not reported

Mixture:

8/20/1991 Date of Last Use: Spill Protection: Tanks Use: 0

Tank ID: 2 Tank Double Wall: 0

Tank Type: Below Ground **Tank Status:** Removed Meet 98 Update Requirements: No

Date Tank Installed: Not reported Steel

Tank Material:

Other Type Of Tank Material: Not reported

Tank Internal Protection: Yes

Other Tank Internal Protection: Not reported Tank Internal Protection Date: Not reported Tank External Protection: Unknown Not reported Other Type Tank Extrn Protec: Tank External Protec Date: Not reported Date Tank Last Used: 8/20/1991 Date Tank Permanently Closed/ Removed: Not reported

Tank Fees Waived: No Expedite Closure On Tank?: No

Responsible Person Expediting Closure: Not reported Temporary Status Verified Date: Not reported Admin Fee 585: Not reported Not reported Date Administratively Closed:

Registration Fee 586: 0

Date Record Added: 6/30/1995 Date Record Edited: Not reported Not reported Person Adding/Editing Record:

Amt Assessed By Current Cycle: 0 Amount Curently Due:

Date Of NFA Letter: Not reported Is Tank Used For Emergency Generator: Date Closure Notice Received: 8/20/1991 Date Of Aprroval Letter: Not reported

UNDERGROUND ENVIROMENTAL Firm Closing Tank:

Date Closure Report Received: Not reported Not reported Registration End Date: LockOut Flag:

Site Useage: Not reported Risk Type: Not reported Soil Type: Not reported

Direction Distance Elevation

ion Site Database(s) EPA ID Number

# H & S SERVICE CO (Continued)

U000282685

**EDR ID Number** 

GW Flow: Not reported Offsite Impact: Not reported Free Product: Not reported Drinking Water: Not reported Closed Under: Not reported

No Drinking Wells: 0
No Buildings: 0
Vapor Barrier: 0
St Louis Mo: 0
Special Well Area: 0
No Excavation: 0

Tank Compartment:

Tank Compartment PK: 4982
Tank PK: 4982
Compartment No: 1
Compartment Status: Removed
Compartment Temp Verified Dt: Not reported
Capacity: 4000
Pipe Installation Dt: Not reported

Pipe Installation Dt: Not reported
Pipe System: Not reported

Pipe Material: 0

Pipe Material Other: Not reported Pipe Protection: Not reported Pipe Protection Dt: Not reported

Pipe Double Wall: 0

Substance: Gasoline, Including Blends

Substance Other: Not reported Hazardous Substance: Not reported Case Number: Not reported

Mixture: 0

Date of Last Use: 8/20/1991
Spill Protection: 0
Tanks Use: 0

Tank ID: 3
Tank Double Wall: 0

Tank Type: Below Ground

Tank Status: Removed

Meet 98 Update Requirements: No
Date Tank Installed: Not reported

Tank Material: Steel

Other Type Of Tank Material: Not reported

Tank Internal Protection: No

Other Tank Internal Protection:

Tank Internal Protection Date:

Not reported
Tank External Protection:

Unknown
Other Type Tank Extrn Protec:

Not reported
Tank External Protec Date:

Not reported
Date Tank Last Used:

8/20/1991
Date Tank Permanently Closed/ Removed: Not reported

Tank Fees Waived: No Expedite Closure On Tank?: No

Responsible Person Expediting Closure: Not reported Temporary Status Verified Date: Not reported Admin Fee 585: Not reported

Direction Distance

Elevation Site Database(s) EPA ID Number

# H & S SERVICE CO (Continued)

U000282685

**EDR ID Number** 

Date Administratively Closed:
Registration Fee 586:
Date Record Added:
Date Record Edited:
Person Adding/Editing Record:
Not reported
Not reported

Amt Assessed By Current Cycle: 0
Amount Curently Due: 0

Date Of NFA Letter: Not reported

Is Tank Used For Emergency Generator: No
Date Closure Notice Received: 8/20/1991
Date Of Aprroval Letter: Not reported

Firm Closing Tank: UNDERGROUND ENVIROMENTAL

Date Closure Report Received: Not reported Registration End Date: Not reported LockOut Flag: No

Site Useage: Not reported Risk Type: Not reported Soil Type: Not reported GW Flow: Not reported Not reported Offsite Impact: Free Product: Not reported Drinking Water: Not reported Closed Under: Not reported

 No Drinking Wells:
 0

 No Buildings:
 0

 Vapor Barrier:
 0

 St Louis Mo:
 0

 Special Well Area:
 0

 No Excavation:
 0

Tank Compartment:

Tank Compartment PK: 4983
Tank PK: 4983
Compartment No: 1

Compartment Status: Removed
Compartment Temp Verified Dt: Not reported
Capacity: 4000
Pipe Installation Dt: Not reported
Pipe System: Not reported

Pipe Material:

Pipe Material Other:

Not reported

Pipe Protection:

Not reported

Not reported

Not reported

Pipe Double Wall: 0

Substance: Gasoline, Including Blends

Substance Other: Not reported Hazardous Substance: Not reported Case Number: Not reported

Mixture: 0

Date of Last Use: 8/20/1991
Spill Protection: 0
Tanks Use: 0

Tank ID: 4
Tank Double Wall: 0

Tank Type: Below Ground

Direction Distance Elevation

Site Database(s) **EPA ID Number** 

No

# H & S SERVICE CO (Continued)

U000282685

**EDR ID Number** 

**Tank Status:** Removed Meet 98 Update Requirements:

Date Tank Installed: Not reported Tank Material: Steel

Other Type Of Tank Material: Not reported

Tank Internal Protection:

Other Tank Internal Protection: Not reported Tank Internal Protection Date: Not reported Tank External Protection: Unknown Other Type Tank Extrn Protec: Not reported Tank External Protec Date: Not reported 8/20/1991 Date Tank Last Used: Date Tank Permanently Closed/ Removed: Not reported

Tank Fees Waived: No Expedite Closure On Tank?: No

Responsible Person Expediting Closure: Not reported Temporary Status Verified Date: Not reported Admin Fee 585: Not reported Date Administratively Closed: Not reported

Registration Fee 586: 0

Date Record Added: 6/30/1995 Date Record Edited: 10/8/2003 Person Adding/Editing Record: PURVIS. K Amt Assessed By Current Cycle: 0

Amount Curently Due: 0

Date Of NFA Letter: Not reported

Is Tank Used For Emergency Generator: No Date Closure Notice Received: 8/20/1991 Date Of Aprroval Letter: Not reported

UNDERGROUND ENVIROMENTAL Firm Closing Tank:

Date Closure Report Received: Not reported Registration End Date: Not reported

LockOut Flag: No

Site Useage: Not reported Risk Type: Not reported Soil Type: Not reported GW Flow: Not reported Offsite Impact: Not reported Free Product: Not reported Drinking Water: Not reported Closed Under: Not reported

No Drinking Wells: 0 No Buildings: 0 Vapor Barrier: 0 St Louis Mo: 0 Special Well Area: 0 No Excavation: 0

Tank Compartment:

Tank Compartment PK: 4984 Tank PK: 4984 Compartment No: 1

Compartment Status: Removed Compartment Temp Verified Dt: Not reported

Capacity: 550

Pipe Installation Dt: Not reported

Pipe System: 0 Pipe Material:

Direction Distance

Elevation Site Database(s) EPA ID Number

H & S SERVICE CO (Continued)

U000282685

U002012055

N/A

**MO LUST** 

**MO UST** 

**EDR ID Number** 

Pipe Material Other: Not reported Pipe Protection: Not reported Pipe Protection Dt: Not reported

Pipe Double Wall: 0

Substance: Used Oil
Substance Other: Not reported
Hazardous Substance: Not reported
Case Number: Not reported

Mixture: 0

Date of Last Use: 8/20/1991
Spill Protection: 0
Tanks Use: 0

\_\_\_\_

16 CLOSED BUSINESS ENE 1704 CENTRAL

1/4-1/2 KANSAS CITY, MO 64108

0.409 mi. 2162 ft.

Relative: LUST:
Lower Facility ID: ST0008948

Region: KC

Actual: Spill Number: Not reported

863 ft. Release Date: 10/7/1994

Release Type: UNDERGROUND STORAGE TANK

Source: Not reported Media Affected: Not reported Date Cleanup Started: 10/7/1994 Date Cleanup Finished: 10/14/1994 Expedite: No

Expedite: No
Active: No
Date Of NEA Letter From DNR: No

Date Of NFA Letter From DNR:Not reportedDate Record Meets Archive Criteria:Not reportedRemediation ID:R005107Funding Agency:1

Rank: Not reported Emergeny Response Date: Not reported Emergency Cleanup Start: Not reported Referred To DGLS for Investigation: Not reported Contractor Performing Clean Up: Not reported Remediation Techniques: Other RBCA NFA: 0 Project Manager: 1

Next Correspondence/Update With Fac:
Date Added:
Date Record Edited:
Person Adding Or Editing Record:
Not reported
6/30/1995
8/18/1999
NREQHW-PEARJ

Facility Sent To State Archive: Yes

Date Remediation Unit Closed The File: Not reported

Site Affectd By Funding Level From PSTIF: No Lust 2a Flag: -1 Lust 2a Flag Date: 9/30/2003

Lust 2b Flag: -1

Lust 2b Flag Date: 9/30/2008

Lust 3a Flag: -1

Lust 3a Flag Date: 9/30/2003 Lust 3b Flag: -1

Direction Distance

**EDR ID Number** Elevation Site Database(s) **EPA ID Number** 

# **CLOSED BUSINESS (Continued)**

U002012055

Lust 3b Flag Date: 9/30/2008 Lust 4 Flag: Lust 4 Flag Date: Not reported Lat/Long (dms): Not reported

Comments: 1-9-95 - REMOVED ONE 1,000-GALLON GAS TANK. SITE CLOSED.

UST:

Facility ID: ST0008948 Region: KC

Lat/Long: 39.09266361 / -94.587314565

Lat/Long (dms): Not reported 362727.472299 Easting: Northing: 4328258.8505 Method Data Was Obtained: Street Centerline

Accuracy Of Geospatial Data: 8

Owner Of Geospatial Data: Hazardous Waste Program

Amount Of Deviation In Accuracy: 82 Deviation In Meters; Feet; Pdop; Score: Score Geospatial Point Line Area Indicator: 001 Geospatial Horizontal Reference Datum: NAD83 Where Geospatial Data Collected On Site: Not reported Geospatial Source Data Location: **HWP** Geospatial Data Collected By: ROBERTS, J Not reported Geospatial Elevation Method: Not reported Geospatial Elevation Refernce Datum: Date Gis Data Collected: 1/15/2004

Owner:

Owner ID: OW06300

Owner Name: MARGARETT PETRIE/JEANNETTE MOORE

Owner Address: 11409 GLEN ARBOR TERRACE Owner City, St, Zip: KANSAS CITY, MO 64114

Owner County Code: Owner Phone: 9422617

Mail Was Not Deliverable: No

Is Owner Active?:

Date Registration Received: Not reported

Date Record Added: 6/30/1995 Date Record Edited: Not reported

Name of Person Editing Record: Not reported

1-1000 GAL GAS Comments:

Tank ID: Tank Double Wall: 0

Tank Type: Below Ground **Tank Status:** Removed Meet 98 Update Requirements: No

Date Tank Installed: 1/1/1982 Tank Material: Steel

Other Type Of Tank Material: Not reported

Tank Internal Protection:

Other Tank Internal Protection: Not reported Tank Internal Protection Date: Not reported Tank External Protection: Unknown Not reported Other Type Tank Extrn Protec: Tank External Protec Date: Not reported Map ID MAP FINDINGS
Direction

Distance

Elevation Site Database(s) EPA ID Number

#### **CLOSED BUSINESS (Continued)**

U002012055

**EDR ID Number** 

Date Tank Last Used: 8/1/1987
Date Tank Permanently Closed/ Removed: 1/12/1995
Tank Fees Waived: Yes
Expedite Closure On Tank?: No

Responsible Person Expediting Closure:
Temporary Status Verified Date:
Admin Fee 585:
Date Administratively Closed:
Not reported
Not reported
Not reported

Registration Fee 586: 0

Date Record Added: 6/30/1995
Date Record Edited: 7/29/1996
Person Adding/Editing Record: Not reported

Amt Assessed By Current Cycle: 0
Amount Curently Due: 0

Date Of NFA Letter: 1/12/1995
Is Tank Used For Emergency Generator: No
Date Closure Notice Received: 9/21/1994
Date Of Aprroval Letter: 1/12/1995
Firm Closing Tank: DOUBLE CHECK
Date Closure Report Received: Not reported
Registration End Date: Not reported

LockOut Flag: No

Site Useage: Not reported Risk Type: Not reported Soil Type: Not reported GW Flow: Not reported Offsite Impact: Not reported Free Product: Not reported **Drinking Water:** Not reported Closed Under: Not reported

 No Drinking Wells:
 0

 No Buildings:
 0

 Vapor Barrier:
 0

 St Louis Mo:
 0

 Special Well Area:
 0

 No Excavation:
 0

Tank Compartment:

Tank Compartment PK: 22260
Tank PK: 22260
Compartment No: 1
Compartment Status: Removed
Compartment Temp Verified Dt: Not reported
Capacity: 1000
Pipe Installation Dt: Not reported
Pipe System: Not reported

Pipe Material: 1

Pipe Material Other:Not reportedPipe Protection:Not reportedPipe Protection Dt:Not reported

Pipe Double Wall: 0

Substance: Gasoline, Including Blends

Substance Other: Not reported Hazardous Substance: Not reported Case Number: Not reported

Mixture: 0
Date of Last Use: 8/1/1987
Spill Protection: 0

Direction Distance

**EDR ID Number** Elevation **EPA ID Number** Site Database(s)

**CLOSED BUSINESS (Continued)** U002012055

Tanks Use: 0

INDEPENDENT ELECTRIC MACHINERY 1000209493 **FINDS CERC-NFRAP** MOD007121643

**RCRA-NonGen** 

ESE 300 SOUTHWEST BLVD 1/4-1/2 KANSAS CITY, MO 64108

0.412 mi. 2175 ft.

17

FINDS: Relative:

Lower

Registry ID: 110007633784

Actual: 793 ft.

Environmental Interest/Information System

The MO-DNR (Missouri Department of Natural Resources) program involves a Resource Assessment and Monitoring Program, biological criteria development, monitoring of targeted sites to determine compliance with the designated use of aquatic life protection in the standards, monitoring for 303(3) purposes, and the development of a stream classification framework.

RCRAInfo is a national information system that supports the Resource Conservation and Recovery Act (RCRA) program through the tracking of events and activities related to facilities that generate, transport, and treat, store, or dispose of hazardous waste. RCRAInfo allows RCRA program staff to track the notification, permit, compliance, and corrective action activities required under RCRA.

ICIS (Integrated Compliance Information System) is the Integrated Compliance Information System and provides a database that, when complete, will contain integrated Enforcement and Compliance information across most of EPA's programs. The vision for ICIS is to replace EPA's independent databases that contain Enforcement data with a single repository for that information. Currently, ICIS contains all Federal Administrative and Judicial enforcement actions. This information is maintained in ICIS by EPA in the Regional offices and it Headquarters. A future release of ICIS will replace the Permit Compliance System (PCS) which supports the NPDES and will integrate that information with Federal actions already in the system. ICIS also has the capability to track other activities occurring in the Region that support Compliance and Enforcement programs. These include; Incident Tracking, Compliance Assistance, and Compliance Monitoring.

CERC-NFRAP:

Site ID: 0700855

Federal Facility: Not a Federal Facility NPL Status: Not on the NPL Non NPL Status: **NFRAP** 

CERCLIS-NFRAP Site Contact Name(s): Not reported Contact Title:

Contact Name: JAMIE BERNARD DRAKEY

Contact Tel: (913) 551-7400

**BUDGET COORDINATOR** Contact Title:

Contact Name: **TERI HANKINS** 

Direction Distance

Elevation Site Database(s) EPA ID Number

# INDEPENDENT ELECTRIC MACHINERY (Continued)

1000209493

**EDR ID Number** 

Contact Tel: (913) 551-7118

Contact Title: SITE MANAGER
Contact Name: RON KING
Contact Tel: (913) 551-7568

CERCLIS-NFRAP Site Alias Name(s):

Alias Name: INDEPENDENT ELECTRIC (FINDS)

Alias Address: Not reported

MO

CERCLIS-NFRAP Assessment History:

Action: DISCOVERY
Date Started: Not reported
Date Completed: 08/13/1986
Priority Level: Not reported

Action: PRELIMINARY ASSESSMENT

Date Started: 06/29/1987 Date Completed: 07/23/1987

Priority Level: NFRAP: No further Remedial Action planned

Action: ARCHIVE SITE
Date Started: Not reported
Date Completed: 07/23/1987
Priority Level: Not reported

Action: 6H

Date Started: Not reported
Date Completed: 08/05/1987
Priority Level: Not reported

RCRA-NonGen:

Date form received by agency: 07/01/2002

Facility name: INDEPENDENT ELECTRIC MACHINERY CO

Facility address: 300 SOUTHWEST BLVD

KANSAS CITY, MO 64108

EPA ID: MOD007121643
Mailing address: SOUTHWEST BLVD

KANSAS CITY, MO 64108

Contact: DON MACKEY

Contact address: 300 SOUTHWEST BLVD

KANSAS CITY, MO 64108

Contact country: US

Contact telephone: (816) 471-2610 Contact email: Not reported

EPA Region: 07

Land type: Facility is not located on Indian land. Additional information is not known.

Classification: Non-Generator

Description: Handler: Non-Generators do not presently generate hazardous waste

Owner/Operator Summary:

Owner/operator name: DAVID LAUNDER
Owner/operator address: Not reported
Not reported

Direction Distance Elevation

on Site Database(s) EPA ID Number

#### **INDEPENDENT ELECTRIC MACHINERY (Continued)**

1000209493

**EDR ID Number** 

Owner/operator country: Not reported Owner/operator telephone: Not reported Legal status: Private Owner/Operator Type: Owner Owner/Op start date: 01/01/0001 Owner/Op end date: Not reported

Handler Activities Summary:

U.S. importer of hazardous waste: Unknown Mixed waste (haz. and radioactive): Unknown Recycler of hazardous waste: No Transporter of hazardous waste: Nο Treater, storer or disposer of HW: No Underground injection activity: No Unknown On-site burner exemption: Unknown Furnace exemption: Used oil fuel burner: No Used oil processor: No User oil refiner: No Used oil fuel marketer to burner: No Used oil Specification marketer: No Used oil transfer facility: No Used oil transporter:

Off-site waste receiver: Commercial status unknown

Historical Generators:

Date form received by agency: 12/26/1997

Facility name: INDEPENDENT ELECTRIC MACHINERY CO

Classification: Small Quantity Generator

Facility Has Received Notices of Violations:

Regulation violated: Not reported
Area of violation: LDR - General
Date violation determined: 02/14/1989
Date achieved compliance: 02/21/1989
Violation lead agency: State

Enforcement action: WRITTEN INFORMAL

Enforcement action date: 02/14/1989
Enf. disposition status: Not reported
Enf. disp. status date: Not reported
Enforcement lead agency: State
Proposed penalty amount: Not reported
Final penalty amount: Not reported
Paid penalty amount: Not reported

Regulation violated: Not reported
Area of violation: Generators - General

Date violation determined: 02/14/1989
Date achieved compliance: 02/21/1989
Violation lead agency: State

Enforcement action: WRITTEN INFORMAL

Enforcement action date: 02/14/1989
Enf. disposition status: Not reported
Enf. disp. status date: Not reported
Enforcement lead agency: State
Proposed penalty amount: Not reported

Direction Distance

Elevation Site Database(s) **EPA ID Number** 

INDEPENDENT ELECTRIC MACHINERY (Continued)

1000209493

MO UST

N/A

**EDR ID Number** 

Final penalty amount: Not reported Paid penalty amount: Not reported

**Evaluation Action Summary:** 

Evaluation date: 02/14/1989

COMPLIANCE EVALUATION INSPECTION ON-SITE Evaluation:

Area of violation: LDR - General 02/21/1989 Date achieved compliance: Evaluation lead agency: State

Evaluation date: 02/14/1989

Evaluation: COMPLIANCE EVALUATION INSPECTION ON-SITE

Area of violation: Generators - General

Date achieved compliance: 02/21/1989 Evaluation lead agency: State

**WEST 23RD CORPORATION PROPERTY MO LUST** U000282611

ST0003160

SSE 505-515 WEST 23RD ST 1/4-1/2 KANSAS CITY, MO 64108

0.434 mi. 2292 ft.

18

LUST: Relative: Facility ID: Lower

Region: KC Actual: Spill Number: 10211-NB-1201 779 ft.

Release Date: 10/21/1991 UNDERGROUND STORAGE TANK Release Type:

> Source: Not reported Media Affected: SOIL Date Cleanup Started: 10/21/1991 Date Cleanup Finished: 2/7/2000 Expedite: No Active: No

Date Of NFA Letter From DNR: Not reported Date Record Meets Archive Criteria: Not reported R002778 Remediation ID: Funding Agency:

Not reported Rank: Emergeny Response Date: 10/21/1991 **Emergency Cleanup Start:** 10/21/1991 Referred To DGLS for Investigation: Not reported Contractor Performing Clean Up: JK PETROLEUM Remediation Techniques: Excavation

**RBCA NFA:** 0 Project Manager:

Next Correspondence/Update With Fac: Not reported Date Added: 6/30/1995 Date Record Edited: 3/10/2000

Person Adding Or Editing Record: NREQHW-LOVER

Facility Sent To State Archive: Date Remediation Unit Closed The File: Not reported

Site Affectd By Funding Level From PSTIF: No Lust 2a Flag: Lust 2a Flag Date: 9/30/2003 Lust 2b Flag:

Lust 2b Flag Date: 9/30/2008 -1

Lust 3a Flag:

Direction Distance

**EDR ID Number** Elevation Site Database(s) **EPA ID Number** 

#### WEST 23RD CORPORATION PROPERTY (Continued)

U000282611

Lust 3a Flag Date: 9/30/2003 Lust 3b Flag: -1 Lust 3b Flag Date: 9/30/2008

Lust 4 Flag: 0

Lust 4 Flag Date: Not reported Lat/Long (dms): 39 5 20 / 94 35 22

Comments: 7/15/96 JM Requested status update on MDNR letter dated August 14, 1992.

> 3/11/97 MK Requested site status update from owner and Ryder. 5/24/99. HM: Requested site assesemnt report within 60 days. 11/30/99. HM: requested a response to the dept. letter. 1/26/2000. HM: Recvd. second submittal of Jan. 14, 2000 letter which was forwareded to Ken Purvis to review with the ST3160

and R2778 files to link these together in the database. waiting for the database unit response. 2/7/2000. HM: R2778 is linked to ST3160. A closure letter was issued for ST3160 on April 8, 1999. Therefore the R2778 is clsoed.

UST:

ST0003160 Facility ID: Region: KC

Lat/Long: 39.08889 / -94.58944 Lat/Long (dms): 39 5 20 / 94 35 22 362536.325227 Easting: Northing: 4327843.26323

Method Data Was Obtained: GPS, Carrier Phase, Static Mode (SA Off

Accuracy Of Geospatial Data:

Owner Of Geospatial Data: Hazardous Waste Program

Amount Of Deviation In Accuracy: Not reported Deviation In Meters: Feet: Pdop: Score: Not reported Geospatial Point Line Area Indicator: Not reported Geospatial Horizontal Reference Datum: Not reported Where Geospatial Data Collected On Site: Not reported Geospatial Source Data Location: Not reported Geospatial Data Collected By: Not reported Geospatial Elevation Method: Not reported Not reported Geospatial Elevation Refernce Datum: Date Gis Data Collected: Not reported

Owner:

Owner ID: OW01891

WEST 23RD CORPORATION (E R MILLER) Owner Name:

Owner Address: PO BOX 410018

Owner City, St, Zip: KANSAS CITY, MO 64141 0018

Owner County Code: 95 Owner Phone: 8421408

Mail Was Not Deliverable: No

Is Owner Active?: No

Date Registration Received: Not reported

Date Record Added: 6/30/1995 Date Record Edited: 1/7/1999

Name of Person Editing Record: **NREQHW-VIETS** 

Comments: Not reported

Tank ID: Tank Double Wall: 0

Tank Type: Below Ground Tank Status: Removed Meet 98 Update Requirements: No

Direction Distance Elevation

ion Site Database(s) EPA ID Number

#### WEST 23RD CORPORATION PROPERTY (Continued)

U000282611

**EDR ID Number** 

Date Tank Installed: Not reported

Tank Material: Steel

Other Type Of Tank Material: Not reported

Tank Internal Protection: No

Other Tank Internal Protection: Not reported Tank Internal Protection Date: Not reported Unknown Tank External Protection: Other Type Tank Extrn Protec: Not reported Tank External Protec Date: Not reported Date Tank Last Used: 4/1/1988 Date Tank Permanently Closed/ Removed: 1/2/1999 Tank Fees Waived: No Expedite Closure On Tank?: No

Responsible Person Expediting Closure: Not reported Temporary Status Verified Date: Not reported Admin Fee 585: Not reported Date Administratively Closed: Not reported

Registration Fee 586: 0

Date Record Added: 6/30/1995
Date Record Edited: 1/7/1999
Person Adding/Editing Record: NREQHW-VIETS

Amt Assessed By Current Cycle:

Amount Curently Due:

Date Of NFA Letter:

Is Tank Used For Emergency Generator:

Date Closure Notice Received:

Date Of Aprroval Letter:

1/2/1999

Firm Closing Tank: KINGSTON ENVIRONMENTAL SERVICES

Date Closure Report Received: 3/8/1999
Registration End Date: Not reported
LockOut Flag: No

Site Useage: Not reported Risk Type: Not reported Soil Type: Not reported GW Flow: Not reported Offsite Impact: Not reported Free Product: Not reported **Drinking Water:** Not reported Closed Under: Not reported

 No Drinking Wells:
 0

 No Buildings:
 0

 Vapor Barrier:
 0

 St Louis Mo:
 0

 Special Well Area:
 0

 No Excavation:
 0

Tank Compartment:

Tank Compartment PK: 7575
Tank PK: 7575
Compartment No: 1

Compartment Status: Removed
Compartment Temp Verified Dt: Not reported
Capacity: 10000
Pipe Installation Dt: Not reported
Pipe System: Not reported

Pipe Material: 1

Pipe Material Other: Not reported Pipe Protection: Not reported

Direction Distance Elevation

tion Site Database(s) EPA ID Number

#### WEST 23RD CORPORATION PROPERTY (Continued)

U000282611

**EDR ID Number** 

Pipe Protection Dt: Not reported

Pipe Double Wall: 0

Substance: Gasoline, Including Blends

Substance Other: Not reported Hazardous Substance: Not reported Case Number: Not reported

Mixture: 0

Date of Last Use: 4/1/1988 Spill Protection: 0 Tanks Use: 0

Tank ID: 2

Tank Double Wall: 0

Tank Type: Below Ground
Tank Status: Removed
Meet 98 Update Requirements: No

Date Tank Installed: Not reported Tank Material: Steel

Other Type Of Tank Material: Not reported

Tank Internal Protection: No

Other Tank Internal Protection: Not reported Tank Internal Protection Date: Not reported Tank External Protection: Unknown Other Type Tank Extrn Protec: Not reported Tank External Protec Date: Not reported Date Tank Last Used: 4/1/1988 Date Tank Permanently Closed/ Removed: 1/2/1999 Tank Fees Waived: No Expedite Closure On Tank?: No

Responsible Person Expediting Closure:
Temporary Status Verified Date:
Admin Fee 585:
Date Administratively Closed:
Not reported
Not reported
Not reported

Registration Fee 586:

Date Record Added: 6/30/1995
Date Record Edited: 1/7/1999

Person Adding/Editing Record: NREQHW-VIETS

Amt Assessed By Current Cycle:

Amount Curently Due:

Date Of NFA Letter:

I /2/1999

Is Tank Used For Emergency Generator:

No

Date Closure Notice Received:

Date Of Aprroval Letter:

1/2/1999

Firm Closing Tank: KINGSTON ENVIRONMENTAL SERVICES

Date Closure Report Received: 3/8/1999 Registration End Date: Not reported LockOut Flag: No Site Useage: Not reported Risk Type: Not reported Soil Type: Not reported GW Flow: Not reported Offsite Impact: Not reported Free Product: Not reported Drinking Water: Not reported Closed Under: Not reported

Direction Distance Elevation

Site Database(s) **EPA ID Number** 

#### WEST 23RD CORPORATION PROPERTY (Continued)

U000282611

**EDR ID Number** 

No Drinking Wells: 0 No Buildings: Vapor Barrier: 0 St Louis Mo: 0 Special Well Area: 0 No Excavation: 0

Tank Compartment:

Tank Compartment PK: 7576 Tank PK: 7576 Compartment No: Compartment Status: Removed Compartment Temp Verified Dt: Not reported 10000 Capacity: Pipe Installation Dt: Not reported Pipe System: Not reported Pipe Material:

Pipe Material Other: Not reported Pipe Protection: Not reported Pipe Protection Dt: Not reported

Pipe Double Wall:

Gasoline, Including Blends Substance:

Substance Other: Not reported Hazardous Substance: Not reported Case Number: Not reported

Mixture: Date of Last Use: 4/1/1988

Spill Protection: 0 Tanks Use: 0

Tank ID: 3 Tank Double Wall: 0

Tank Type: Below Ground Tank Status: Removed Meet 98 Update Requirements: No

Date Tank Installed: Not reported Tank Material: Steel

Other Type Of Tank Material:

Not reported Tank Internal Protection: No

Other Tank Internal Protection: Not reported Tank Internal Protection Date: Not reported Tank External Protection: Unknown Other Type Tank Extrn Protec: Not reported Tank External Protec Date: Not reported Date Tank Last Used: 4/1/1988 Date Tank Permanently Closed/ Removed: 1/2/1999 Tank Fees Waived: No Expedite Closure On Tank?: No

Responsible Person Expediting Closure: Not reported Temporary Status Verified Date: Not reported Admin Fee 585: Not reported Date Administratively Closed: Not reported

Registration Fee 586:

6/30/1995 Date Record Added: Date Record Edited: 1/7/1999

Person Adding/Editing Record: NREQHW-VIETS

Direction Distance Elevation

tion Site Database(s) EPA ID Number

# WEST 23RD CORPORATION PROPERTY (Continued)

U000282611

**EDR ID Number** 

Amt Assessed By Current Cycle:

Amount Curently Due:

Date Of NFA Letter:

I 1/2/1999

Is Tank Used For Emergency Generator:

No

Date Closure Notice Received:

Date Of Aprroval Letter:

1/2/1999

Firm Closing Tank: KINGSTON ENVIRONMENTAL SERVICES

Date Closure Report Received: 3/8/1999
Registration End Date: Not reported
LockOut Flag: No

Site Useage: Not reported Risk Type: Not reported Soil Type: Not reported GW Flow: Not reported Offsite Impact: Not reported Not reported Free Product: Drinking Water: Not reported Closed Under: Not reported

 No Drinking Wells:
 0

 No Buildings:
 0

 Vapor Barrier:
 0

 St Louis Mo:
 0

 Special Well Area:
 0

 No Excavation:
 0

Tank Compartment:

Tank Compartment PK: 7577
Tank PK: 7577
Compartment No: 1

Compartment Status: Removed
Compartment Temp Verified Dt: Not reported
Capacity: 1000

Pipe Installation Dt: Not reported Pipe System: Not reported Pipe Material: 1

Pipe Material Other:
Pipe Protection:
Pipe Protection Dt:
Not reported
Not reported
Not reported
Not reported
Not reported

Pipe Double Wall:

Substance:

Substance Other:

Hazardous Substance:

Case Number:

Not reported

Not reported

Not reported

 Mixture:
 0

 Date of Last Use:
 4/1/1988

 Spill Protection:
 0

 Tanks Use:
 0

Tank ID: 4
Tank Double Wall: 0

Tank Type: Below Ground
Tank Status: Removed
Meet 98 Update Requirements: No

Date Tank Installed: Not reported Tank Material: Steel

Other Type Of Tank Material: Not reported

Direction
Distance

Elevation Site Database(s) EPA ID Number

# WEST 23RD CORPORATION PROPERTY (Continued)

U000282611

**EDR ID Number** 

Tank Internal Protection: No

Not reported Other Tank Internal Protection: Tank Internal Protection Date: Not reported Tank External Protection: Unknown Other Type Tank Extrn Protec: Not reported Tank External Protec Date: Not reported 4/1/1988 Date Tank Last Used: Date Tank Permanently Closed/ Removed: 1/2/1999 Tank Fees Waived: No Expedite Closure On Tank?: No

Responsible Person Expediting Closure:

Temporary Status Verified Date:

Admin Fee 585:

Date Administratively Closed:

Not reported
Not reported
Not reported

Registration Fee 586: 0

Date Record Added: 6/30/1995
Date Record Edited: 1/7/1999

Person Adding/Editing Record: NREQHW-VIETS

Amt Assessed By Current Cycle:

Amount Curently Due:

Date Of NFA Letter:

1/2/1999

Is Tank Used For Emergency Generator:

No

Date Closure Notice Received:

12/22/1998

Date Closure Notice Received: 12/22/1998
Date Of Aprroval Letter: 1/2/1999

Firm Closing Tank: KINGSTON ENVIRONMENTAL SERVICES

Date Closure Report Received: 3/8/1999
Registration End Date: Not reported

LockOut Flag: No Site Useage: No

Site Useage: Not reported Risk Type: Not reported Soil Type: Not reported GW Flow: Not reported Offsite Impact: Not reported Free Product: Not reported Drinking Water: Not reported Closed Under: Not reported

 No Drinking Wells:
 0

 No Buildings:
 0

 Vapor Barrier:
 0

 St Louis Mo:
 0

 Special Well Area:
 0

 No Excavation:
 0

Tank Compartment:

Tank Compartment PK: 7578
Tank PK: 7578
Compartment No: 1

Compartment Status: Removed
Compartment Temp Verified Dt: Not reported
Capacity: 1000
Pipe Installation Dt: Not reported
Pipe System: Not reported

Pipe Material: 1

Pipe Material Other: Not reported Pipe Protection: Not reported Pipe Protection Dt: Not reported

Pipe Double Wall: 0
Substance: Other

Direction Distance

**EDR ID Number** Elevation Site Database(s) **EPA ID Number** 

#### WEST 23RD CORPORATION PROPERTY (Continued)

U000282611

U002012022

N/A

MO LUST

**MO UST** 

Substance Other: P.NEW OIL Hazardous Substance: Not reported Case Number: Not reported

Mixture:

Date of Last Use: 4/1/1988 Spill Protection: 0 Tanks Use: 0

**AUTOBAHN MOTORWORKS** 19 **ESE** 

**216 SW BLVD** 

1/4-1/2 KANSAS CITY, MO 64108

0.440 mi. 2321 ft.

LUST: Relative:

Facility ID: ST0008915 Lower

Region: KC

Actual: Spill Number: Not reported 793 ft. 9/3/1994 Release Date:

> Release Type: UNDERGROUND STORAGE TANK

Source: Not reported Not reported Media Affected: Date Cleanup Started: 9/3/1994 Date Cleanup Finished: Not reported

Expedite: No Active: No

Date Of NFA Letter From DNR: Not reported Date Record Meets Archive Criteria: Not reported Remediation ID: R004977 Funding Agency:

Rank: Not reported Emergeny Response Date: Not reported **Emergency Cleanup Start:** Not reported Referred To DGLS for Investigation: Not reported Contractor Performing Clean Up: Not reported Remediation Techniques: Excavation

**RBCA NFA:** 0 Project Manager:

Next Correspondence/Update With Fac: Not reported Date Added: 6/30/1995 Date Record Edited: 2/3/1998 Person Adding Or Editing Record: **N\$PERRT** Facility Sent To State Archive: Yes

Date Remediation Unit Closed The File: Not reported

Site Affectd By Funding Level From PSTIF: No Lust 2a Flag: Lust 2a Flag Date: 9/30/2003 Lust 2b Flag: -1 Lust 2b Flag Date: 9/30/2008 Lust 3a Flag:

9/30/2003 Lust 3a Flag Date: Lust 3b Flag: -1

Lust 3b Flag Date: 9/30/2008

Lust 4 Flag:

Lust 4 Flag Date: Not reported Lat/Long (dms): Not reported

3-6-95 - SJ - SITE CLOSED. Comments:

Direction Distance Elevation

tion Site Database(s) EPA ID Number

# **AUTOBAHN MOTORWORKS (Continued)**

U002012022

**EDR ID Number** 

UST:

Facility ID: ST0008915 Region: KC

Lat/Long: 39.08555 / -94.58385

Lat/Long (dms):

Easting:

Not reported

Northing:

Not reported

Not reported

Zip Code Centroid

Accuracy Of Geospatial Data: 8

Owner Of Geospatial Data: Hazardous Waste Program

Amount Of Deviation In Accuracy: Not reported Deviation In Meters; Feet; Pdop; Score: Not reported Geospatial Point Line Area Indicator: Not reported Geospatial Horizontal Reference Datum: Not reported Where Geospatial Data Collected On Site: Not reported Geospatial Source Data Location: Not reported Geospatial Data Collected By: Not reported Geospatial Elevation Method: Not reported Geospatial Elevation Refernce Datum: Not reported Date Gis Data Collected: Not reported

Owner:

Owner ID: OW06257
Owner Name: JOE SANDERSON

Owner Address: 216 SW BLVD

Owner City,St,Zip: KANSAS CITY, MO 64108

Owner County Code: 95 Owner Phone: 4742269

Mail Was Not Deliverable: No

Is Owner Active?: No

Date Registration Received: Not reported

Date Record Added: 6/30/1995 Date Record Edited: 1/30/1998

Name of Person Editing Record: N\$ATKIG

Comments: 2-3000 GAL GAS

Tank ID: 1
Tank Double Wall: 0

Tank Type: Below Ground

Tank Status: Removed

Meet 98 Update Requirements: No

Date Tank Installed: Not reported

Tank Material: Steel

Other Type Of Tank Material: Not reported

Tank Internal Protection: No

Other Tank Internal Protection: Not reported Tank Internal Protection Date: Not reported Tank External Protection: Unknown Other Type Tank Extrn Protec: Not reported Tank External Protec Date: Not reported Date Tank Last Used: 1/1/1970 Date Tank Permanently Closed/ Removed: 3/8/1995 Tank Fees Waived: Yes Expedite Closure On Tank?: No

Responsible Person Expediting Closure: Not reported Temporary Status Verified Date: Not reported

Direction Distance

**EDR ID Number** Elevation Site Database(s) **EPA ID Number** 

# **AUTOBAHN MOTORWORKS (Continued)**

U002012022

Admin Fee 585: Not reported Date Administratively Closed: Not reported

Registration Fee 586: 0

Date Record Added: 6/30/1995 Date Record Edited: 8/14/1996 Person Adding/Editing Record: N\$HOEGR

Amt Assessed By Current Cycle: 0 Amount Curently Due: 0 Date Of NFA Letter: 3/8/1995 Is Tank Used For Emergency Generator: No Date Closure Notice Received: 8/11/1994 3/8/1995 Date Of Aprroval Letter:

Firm Closing Tank: KINGSTON ENVIRONMENTAL

Date Closure Report Received: Not reported Registration End Date: Not reported

LockOut Flag: No

Site Useage: Not reported Risk Type: Not reported Soil Type: Not reported GW Flow: Not reported Offsite Impact: Not reported Free Product: Not reported Drinking Water: Not reported Closed Under: Not reported

No Drinking Wells: 0 No Buildings: 0 Vapor Barrier: 0 St Louis Mo: 0 Special Well Area: 0 No Excavation: 0

Tank Compartment:

Tank Compartment PK: 22179 Tank PK: 22179 Compartment No:

Compartment Status: Removed Compartment Temp Verified Dt: Not reported Capacity: 3000 Pipe Installation Dt: Not reported Not reported Pipe System: Pipe Material: Not reported Pipe Material Other: Not reported Pipe Protection: Not reported Pipe Protection Dt: Not reported

Pipe Double Wall:

Substance: Gasoline, Including Blends

Substance Other: Not reported Hazardous Substance: Not reported Not reported Case Number:

Mixture: 0 1/1/1970 Date of Last Use: Spill Protection: 0 Tanks Use: 0

Tank ID: 2 Tank Double Wall: 0

Direction Distance Elevation

Site Database(s) EPA ID Number

No

# **AUTOBAHN MOTORWORKS (Continued)**

U002012022

**EDR ID Number** 

Tank Type: Below Ground
Tank Status: Removed
Meet 98 Update Requirements:

Date Tank Installed: Not reported Tank Material: Steel

Other Type Of Tank Material: Not reported

Tank Internal Protection: No

Other Tank Internal Protection: Not reported Tank Internal Protection Date: Not reported Tank External Protection: Unknown Other Type Tank Extrn Protec: Not reported Tank External Protec Date: Not reported Date Tank Last Used: 1/1/1970 Date Tank Permanently Closed/ Removed: 3/8/1995 Tank Fees Waived: Yes Expedite Closure On Tank?: No

Responsible Person Expediting Closure:
Temporary Status Verified Date:
Admin Fee 585:
Date Administratively Closed:
Not reported
Not reported
Not reported

Registration Fee 586:

Date Record Added: 6/30/1995
Date Record Edited: 8/14/1996
Person Adding/Editing Record: N\$HOEGR

Amt Assessed By Current Cycle:

Amount Curently Due:

Date Of NFA Letter:

Is Tank Used For Emergency Generator:

Date Closure Notice Received:

Date Of Aprroval Letter:

0
3/8/1995

Firm Closing Tank: KINGSTON ENVIRONMENTAL

Date Closure Report Received:

Registration End Date:

Not reported

Not reported

LockOut Flag: No

Site Useage: Not reported Not reported Risk Type: Soil Type: Not reported GW Flow: Not reported Offsite Impact: Not reported Free Product: Not reported Drinking Water: Not reported Closed Under: Not reported

 No Drinking Wells:
 0

 No Buildings:
 0

 Vapor Barrier:
 0

 St Louis Mo:
 0

 Special Well Area:
 0

 No Excavation:
 0

Tank Compartment:

Tank Compartment PK: 22180
Tank PK: 22180
Compartment No: 1
Compartment Status: Removed
Compartment Temp Verified Dt: Not reported
Capacity: 3000
Pipe Installation Dt: Not reported
Pipe System: Not reported

Direction Distance

Elevation Site Database(s) EPA ID Number

**AUTOBAHN MOTORWORKS (Continued)** 

U002012022

**EDR ID Number** 

Pipe Material: Not reported
Pipe Material Other: Not reported
Pipe Protection: Not reported
Pipe Protection Dt: Not reported

Pipe Double Wall:

Substance: Gasoline, Including Blends

Substance Other: Not reported Hazardous Substance: Not reported Case Number: Not reported

Mixture:

Date of Last Use: 1/1/1970 Spill Protection: 0 Tanks Use: 0

20 BIRCH TELECOM STYRENE ODOR CERCLIS 1008377427 ESE 2115 CENTRAL AVENUE MON000705001

ESE 2115 CENTRAL AVENUE 1/4-1/2 KANSAS CITY, MO 64108

0.451 mi. 2383 ft.

Relative: CERCLIS:

**Lower** Site ID: 0705001

Federal Facility: Not a Federal Facility

Actual: NPL Status: Not on the NPL

780 ft. Non NPL Status: Removal Only Site (No Site Assessment Work Needed)

CERCLIS Site Contact Name(s):

Contact Name: Not reported
Contact Tel: Not reported
Contact Title: 72701

Site Description: Not reported CERCLIS Assessment History:

Action: PRP EMERGENCY REMOVAL

 Date Started:
 3/2/2005 0:00:00

 Date Completed:
 3/2/2005 0:00:00

 Priority Level:
 Cleaned up

\_\_\_\_\_

21 ROTO-ROOTER SEWER DRAIN SERVICE MO LUST U001162877
East 214 W 18TH ST MO UST N/A

1/4-1/2 KANSAS CITY, MO 64108

0.457 mi. 2415 ft.

Relative: LUST:

Lower Facility ID: ST0007466

Region: KC

Actual: Spill Number: Not reported 828 ft. Release Date: 7/8/1991

Release Type: UNDERGROUND STORAGE TANK

Source: Not reported
Media Affected: Not reported
Date Cleanup Started: 7/8/1991

Direction Distance Elevation

stance EDR ID Number evation Site Database(s) EPA ID Number

# ROTO-ROOTER SEWER DRAIN SERVICE (Continued)

U001162877

Date Cleanup Finished: 9/18/1991
Expedite: No
Active: No

Date Of NFA Letter From DNR:Not reportedDate Record Meets Archive Criteria:Not reportedRemediation ID:R002649Funding Agency:1

Rank: Not reported
Emergeny Response Date: Not reported
Emergency Cleanup Start: Not reported
Referred To DGLS for Investigation: Not reported
Contractor Performing Clean Up: Not reported
Remediator Techniques: Excavation

RBCA NFA: 0
Project Manager: L

Next Correspondence/Update With Fac:
Date Added:
Date Record Edited:

Not reported
6/30/1995
1/28/2000

Person Adding Or Editing Record: NREQHW-GARRV

Facility Sent To State Archive: Yes

Date Remediation Unit Closed The File: Not reported

Site Affectd By Funding Level From PSTIF: No
Lust 2a Flag: -1
Lust 2a Flag Date: 9/30/2003
Lust 2b Flag: -1
Lust 2b Flag Date: 9/30/2008

 Lust 26 Flag Date:
 9/30/2008

 Lust 3a Flag:
 -1

 Lust 3a Flag Date:
 9/30/2003

 Lust 3b Flag:
 -1

 Lust 3b Flag Date:
 9/30/2008

Lust 4 Flag: 0
Lust 4 Flag Date: Not reported

Lat/Long (dms):
Comments: Not reported

UST:

Facility ID: ST0007466 Region: KC

Lat/Long: 39.09306 / -94.58556 Lat/Long (dms): 39 5 35 / 94 35 8 Easting: 362879.9847 Northing: 4328300.19241

Method Data Was Obtained: GPS, Carrier Phase, Static Mode (SA Off

39 5 35 / 94 35 8

Accuracy Of Geospatial Data: 8

Owner Of Geospatial Data: Hazardous Waste Program

Amount Of Deviation In Accuracy: Not reported Deviation In Meters; Feet; Pdop; Score: Not reported Geospatial Point Line Area Indicator: Not reported Geospatial Horizontal Reference Datum: Not reported Where Geospatial Data Collected On Site: Not reported Geospatial Source Data Location: Not reported Geospatial Data Collected By: Not reported Geospatial Elevation Method: Not reported Geospatial Elevation Refernce Datum: Not reported Date Gis Data Collected: Not reported

Owner:

Map ID MAP FINDINGS
Direction

Distance

Elevation Site Database(s) EPA ID Number

#### ROTO-ROOTER SEWER DRAIN SERVICE (Continued)

U001162877

**EDR ID Number** 

Owner ID: OW03343

Owner Name: ROTO-ROOTER SEWER DRAIN SERVICE

Owner Address: 214 W 18TH STREET Owner City, St, Zip: KANSAS CITY, MO 64108

Owner County Code: 95 Owner Phone: 4720505

Mail Was Not Deliverable: No

Is Owner Active?: No

Date Registration Received: Not reported

Date Record Added: 6/30/1995
Date Record Edited: Not reported

Name of Person Editing Record: Not reported

Comments: CLOSED IN PLACE. LAB APPROVED CLOSURE.

Tank ID: 1
Tank Double Wall: 0

Tank Type: Below Ground

Tank Status: Permanently Closed in place

Meet 98 Update Requirements: No

Date Tank Installed: Not reported Tank Material: Steel

Other Type Of Tank Material: Not reported Tank Internal Protection: No Other Tank Internal Protection: Not reported Tank Internal Protection Date: Not reported Tank External Protection: Unknown Other Type Tank Extrn Protec: Not reported Tank External Protec Date: Not reported Date Tank Last Used: 9/25/1991 Date Tank Permanently Closed/ Removed: 9/25/1991 Tank Fees Waived: No Expedite Closure On Tank?: No

Responsible Person Expediting Closure:
Temporary Status Verified Date:
Admin Fee 585:
Date Administratively Closed:
Not reported
Not reported
Not reported

Registration Fee 586:

Date Record Added: 6/30/1995
Date Record Edited: Not reported
Person Adding/Editing Record: Not reported

Amt Assessed By Current Cycle: 0 Amount Curently Due: 0 9/25/1991 Date Of NFA Letter: Is Tank Used For Emergency Generator: No Date Closure Notice Received: 5/24/1991 Date Of Aprroval Letter: 9/25/1991 DOUBLE CHECK Firm Closing Tank: Date Closure Report Received: 9/18/1991 Registration End Date: Not reported LockOut Flag: No Site Useage: Not reported Not reported Risk Type: Soil Type: Not reported

Risk Type: Not reported
Soil Type: Not reported
GW Flow: Not reported
Offsite Impact: Not reported
Free Product: Not reported

Map ID MAP FINDINGS

Direction Distance

Elevation Site Database(s) EPA ID Number

## ROTO-ROOTER SEWER DRAIN SERVICE (Continued)

U001162877

**EDR ID Number** 

Drinking Water: Not reported Closed Under: Not reported

 No Drinking Wells:
 0

 No Buildings:
 0

 Vapor Barrier:
 0

 St Louis Mo:
 0

 Special Well Area:
 0

 No Excavation:
 0

Tank Compartment:

Tank Compartment PK: 18875
Tank PK: 18875
Compartment No: 1

Compartment Status: Permanently Closed in place

Compartment Temp Verified Dt: Not reported Capacity: 5000
Pipe Installation Dt: Not reported Pipe System: Not reported

Pipe Material:

Pipe Material Other: Not reported Pipe Protection: Not reported Pipe Protection Dt: Not reported

Pipe Double Wall: 0

Substance: Gasoline, Including Blends

Substance Other: Not reported Hazardous Substance: Not reported Case Number: Not reported

Mixture: 0

Date of Last Use: 9/25/1991
Spill Protection: 0
Tanks Use: 0

 22
 MANLEY INC
 RCRA-SQG
 1003876375

 East
 1920 WYANDOTTE ST
 CERC-NFRAP
 MOD007140734

1/4-1/2 0.464 mi. 2449 ft.

Relative: RCRA-SQG:

**Lower** Date form received by agency: 08/26/1993

KANSAS CITY, MO 64108

Facility name: MANLEY INC

Actual: Facility address: 1920 WYANDOTTE KANSAS CITY, MO 64108

EPA ID: MOD007140734
Mailing address: WYANDOTTE

KANSAS CITY, MO 64108

Contact: Not reported
Contact address: Not reported
Not reported
Contact country: Not reported
Contact telephone: Not reported
Contact email: Not reported

EPA Region: 07

Classification: Small Small Quantity Generator

Description: Handler: generates more than 100 and less than 1000 kg of hazardous

waste during any calendar month and accumulates less than 6000 kg of hazardous waste at any time; or generates 100 kg or less of hazardous

Map ID MAP FINDINGS

Direction Distance Elevation

e EDR ID Number on Site Database(s) EPA ID Number

MANLEY INC (Continued) 1003876375

waste during any calendar month, and accumulates more than 1000 kg of

hazardous waste at any time

Owner/Operator Summary:

Owner/operator name: MANLEYINC CHARLES G MANLEY PRESIDENT

Owner/operator address: Not reported Not reported Owner/operator country: Not reported

Owner/operator telephone: Not reported Legal status: Private Owner/Operator Type: Owner Owner/Op start date: Not reported Owner/Op end date: Not reported

Handler Activities Summary:

Unknown U.S. importer of hazardous waste: Mixed waste (haz. and radioactive): Unknown Recycler of hazardous waste: No Transporter of hazardous waste: No Treater, storer or disposer of HW: No Underground injection activity: No On-site burner exemption: Unknown Furnace exemption: Unknown Used oil fuel burner: No Used oil processor: No

Used oil processor:

User oil refiner:

Used oil fuel marketer to burner:

Used oil Specification marketer:

Used oil transfer facility:

No

Used oil transporter:

No

Off-site waste receiver: Commercial status unknown

Hazardous Waste Summary:

Waste code: NONE Waste name: None

Violation Status: No violations found

CERC-NFRAP:

Site ID: 0700866

Federal Facility: Not a Federal Facility NPL Status: Not on the NPL

Non NPL Status: NFRAP

CERCLIS-NFRAP Site Contact Name(s):

Contact Title: Not reported

Contact Name: JAMIE BERNARD DRAKEY

Contact Tel: (913) 551-7400

Contact Title: BUDGET COORDINATOR

Contact Name: TERI HANKINS Contact Tel: (913) 551-7118

Contact Title: SITE MANAGER
Contact Name: RON KING
Contact Tel: (913) 551-7568

MAP FINDINGS Map ID

Direction Distance

**EDR ID Number** Elevation Site Database(s) **EPA ID Number** 

**MANLEY INC (Continued)** 1003876375

CERCLIS-NFRAP Assessment History:

DISCOVERY Action: Date Started: Not reported Date Completed: 08/01/1980 Priority Level: Not reported

PRELIMINARY ASSESSMENT Action:

06/01/1984 Date Started: Date Completed: 08/01/1984

Priority Level: NFRAP: No further Remedial Action planned

ARCHIVE SITE Action: Date Started: Not reported Date Completed: 08/01/1984 Priority Level: Not reported

Action: 61

Date Started: Not reported Date Completed: 08/30/1984 Priority Level: Not reported

**ASSOCIATED BEARINGS COMPANY** 23

**ESE** 2029 WYANDOTTE ST 1/4-1/2 KANSAS CITY, MO 64108

0.479 mi. 2528 ft.

LUST: Relative:

Facility ID: ST0019546 Lower

Region: KC

Actual: Spill Number: Not reported 789 ft. Release Date: Not reported

UNDERGROUND STORAGE TANK Release Type:

Source: Not reported

Media Affected: SOIL, GROUND WATER

Date Cleanup Started: 11/24/1997 Date Cleanup Finished: 12/1/1997 Expedite: No Active: No

Date Of NFA Letter From DNR: Not reported Date Record Meets Archive Criteria: Not reported R005913 Remediation ID:

Funding Agency:

Rank: Not reported Emergeny Response Date: Not reported **Emergency Cleanup Start:** Not reported Referred To DGLS for Investigation: Not reported

Contractor Performing Clean Up: RAMSEY SHILLING CONSULTING GROUP, INC. Remediation Techniques: Phase I, Tank Closure, Monitoring, Excavation

**RBCA NFA:** Project Manager:

Next Correspondence/Update With Fac: Not reported Date Added: 1/16/1998 Date Record Edited: 6/16/1999

Person Adding Or Editing Record: NREQHW-GARRV

Facility Sent To State Archive: No

Date Remediation Unit Closed The File: Not reported **MO LUST** 

**MO UST** 

U003197976

N/A

Map ID MAP FINDINGS

Direction Distance

Elevation Site Database(s) EPA ID Number

# ASSOCIATED BEARINGS COMPANY (Continued)

U003197976

**EDR ID Number** 

Site Affectd By Funding Level From PSTIF: No

Lust 2a Flag: -1 Lust 2a Flag Date: 9/30/2003

 Lust 2b Flag:
 -1

 Lust 2b Flag Date:
 9/30/2008

 Lust 3a Flag:
 -1

Lust 3a Flag Date: 9/30/2003

Lust 3b Flag: -1 Lust 3b Flag Date: 9/30/2008

 Lust 4 Flag:
 0

 Lust 4 Flag Date:
 Not reported

 Lat/Long (dms):
 39 5 16 / 94 35 9

Comments: 10-8-98 vg reviewed gw. sampling results. groundwater clean. Site can be closed.

UST:

Facility ID: ST0019546 Region: KC

Lat/Long: 39.088831176 / -94.586242698

 Lat/Long (dms):
 39 5 16 / 94 35 9

 Easting:
 362812.746472

 Northing:
 4327831.90149

 Method Data Was Obtained:
 Street Centerline

Accuracy Of Geospatial Data: 8

Owner Of Geospatial Data: Hazardous Waste Program

Amount Of Deviation In Accuracy: 100 Deviation In Meters; Feet; Pdop; Score: Score Geospatial Point Line Area Indicator: 001 Geospatial Horizontal Reference Datum: NAD83 Where Geospatial Data Collected On Site: Not reported Geospatial Source Data Location: **HWP** Geospatial Data Collected By: ROBERTS, J Geospatial Elevation Method: Not reported Geospatial Elevation Refernce Datum: Not reported 1/15/2004 Date Gis Data Collected:

Owner:

Owner ID: OW09493

Owner Name: ASSOCIATED BUILDINGS
Owner Address: 2029 WYANDOTTE STREET
Owner City,St,Zip: KANSAS CITY, MO 64108

Owner County Code: 95 Owner Phone: 4210407

Mail Was Not Deliverable: No

Is Owner Active?: No

Date Registration Received: 10/22/1997

Date Record Added: 10/31/1997 Date Record Edited: 3/23/1999

Name of Person Editing Record: NREQHW-FASTT

No

Comments: Removed 1,000 (reg. as 500 gal.)

Tank ID: 1
Tank Double Wall: 0

Tank Type: Below Ground
Tank Status: Removed
Meet 98 Update Requirements:

Date Tank Installed: 1/1/1930

Map ID MAP FINDINGS

Direction Distance

Elevation Site Database(s) EPA ID Number

## ASSOCIATED BEARINGS COMPANY (Continued)

U003197976

**EDR ID Number** 

Tank Material: Steel

Other Type Of Tank Material: Not reported

Tank Internal Protection: No

Other Tank Internal Protection: Not reported Tank Internal Protection Date: Not reported Unknown Tank External Protection: Other Type Tank Extrn Protec: Not reported Not reported Tank External Protec Date: Date Tank Last Used: 1/1/1950 Date Tank Permanently Closed/ Removed: 12/6/1997 Tank Fees Waived: No Expedite Closure On Tank?: No

Responsible Person Expediting Closure:
Temporary Status Verified Date:
Admin Fee 585:
Date Administratively Closed:
Not reported
Not reported
Not reported

Registration Fee 586: 0

Date Record Added: 10/31/1997
Date Record Edited: Not reported
Person Adding/Editing Record: N\$ATKIG
Amt Assessed By Current Cycle: 0
Amount Curently Due: 0
Date Of NFA Letter: 12/6/1997

Date Of NFA Letter: 12/6/1997

Is Tank Used For Emergency Generator: No
Date Closure Notice Received: 10/22/1997
Date Of Aprroval Letter: 12/6/1997

Firm Closing Tank: RAMSEY SCHILLING CONSULTING GROUP

Date Closure Report Received: 1/30/1998
Registration End Date: Not reported
LockOut Flag: No

Site Useage: Not reported Risk Type: Not reported Soil Type: Not reported GW Flow: Not reported Not reported Offsite Impact: Free Product: Not reported Drinking Water: Not reported Closed Under: Not reported

 No Drinking Wells:
 0

 No Buildings:
 0

 Vapor Barrier:
 0

 St Louis Mo:
 0

 Special Well Area:
 0

 No Excavation:
 0

Tank Compartment:

Tank Compartment PK: 36193
Tank PK: 36195
Compartment No: 1
Compartment Status: Removed
Compartment Temp Verified Dt: Not reported
Capacity: 500

Pipe Installation Dt: 1/1/1930
Pipe System: 0
Pipe Material: 0

Pipe Material Other: Not reported Pipe Protection: Not reported Pipe Protection Dt: Not reported

MAP FINDINGS Map ID

Direction Distance

**EDR ID Number** Elevation Site Database(s) **EPA ID Number** 

## **ASSOCIATED BEARINGS COMPANY (Continued)**

U003197976

Pipe Double Wall: 0

Gasoline, Including Blends Substance:

Not reported Substance Other: Hazardous Substance: Not reported Case Number: Not reported

Mixture:

Date of Last Use: 1/1/1950 Spill Protection: 0 Tanks Use: 0

A24 **PCB INC - MISSOURI CERCLIS** 1000893544 MOD063670350

**ESE** 2100 WYANDOTTE ST 1/4-1/2 KANSAS CITY, MO 64108

0.492 mi.

2598 ft. Site 1 of 2 in cluster A

CERCLIS: Relative:

0702874 Lower Site ID:

Federal Facility: Not a Federal Facility Actual: NPL Status: Not on the NPL

783 ft. Non NPL Status: Referred to Removal - NFRAP

CERCLIS Site Contact Name(s):

Contact Name: Not reported Contact Tel: Not reported 70001 Contact Title:

Site Description: Not reported

**CERCLIS Assessment History:** 

**DISCOVERY** Action: Date Started: Not reported Date Completed: 6/1/1994 0:00:00 Priority Level: Not reported

Action: ISSUE REQ LTTRS (104e)

Date Started: Not reported 5/18/1995 0:00:00 Date Completed: Priority Level: Not reported

Action: ISSUE REQ LTTRS (104e)

Date Started: Not reported Date Completed: 5/18/1995 0:00:00 Priority Level: Not reported

ISSUE REQ LTTRS (104e) Action:

Date Started: Not reported 8/4/1995 0:00:00 Date Completed: Priority Level: Not reported

ISSUE REQ LTTRS (104e) Action:

Not reported Date Started: Date Completed: 8/4/1995 0:00:00 Priority Level: Not reported

ISSUE REQ LTTRS (104e) Action:

Date Started: Not reported Map ID MAP FINDINGS

Direction Distance Elevation

nce EDR ID Number ation Site Database(s) EPA ID Number

## PCB INC - MISSOURI (Continued)

1000893544

Date Completed: 8/4/1995 0:00:00
Priority Level: Not reported

Action: ISSUE REQ LTTRS (104e)

Date Started: Not reported
Date Completed: 8/4/1995 0:00:00
Priority Level: Not reported

Action: ISSUE REQ LTTRS (104e)

Date Started: Not reported
Date Completed: 8/5/1995 0:00:00
Priority Level: Not reported

Action: ISSUE REQ LTTRS (104e)

Date Started: Not reported
Date Completed: 6/14/1996 0:00:00
Priority Level: Not reported

Action: ISSUE REQ LTTRS (104e)

Date Started: Not reported
Date Completed: 6/21/1996 0:00:00
Priority Level: Not reported

Action: ISSUE REQ LTTRS (104e)

Date Started: Not reported
Date Completed: 6/21/1996 0:00:00
Priority Level: Not reported

Action: ISSUE REQ LTTRS (104e)

Date Started: Not reported
Date Completed: 6/25/1996 0:00:00
Priority Level: Not reported

Action: NEGOTIATION (GENERIC)

 Date Started:
 6/4/1996 0:00:00

 Date Completed:
 9/27/1996 0:00:00

 Priority Level:
 Not reported

Action: ADMIN ORDER ON CONSENT

Date Started: Not reported
Date Completed: 9/27/1996 0:00:00
Priority Level: Not reported

Action: ISSUE REQ LTTRS (104e)

Date Started: Not reported
Date Completed: 7/17/1997 0:00:00
Priority Level: Not reported

Action: Notice Letters Issued
Date Started: Not reported
Date Completed: 9/16/1997 0:00:00
Priority Level: Not reported

Action: Notice Letters Issued
Date Started: Not reported
Date Completed: 9/16/1997 0:00:00
Priority Level: Not reported

MAP FINDINGS Map ID

Direction Distance

**EDR ID Number** Elevation Site Database(s) **EPA ID Number** 

## PCB INC - MISSOURI (Continued)

1000893544

Action: Notice Letters Issued Date Started: Not reported Date Completed: 9/16/1997 0:00:00 Priority Level: Not reported

Notice Letters Issued Action: Date Started: Not reported 9/16/1997 0:00:00 Date Completed: Priority Level: Not reported

RISK/HEALTH ASSESSMENT Action:

11/10/1997 0:00:00 Date Started: Date Completed: 1/14/1998 0:00:00 Priority Level: Not reported

REMOVAL ASSESSMENT Action:

Date Started: 4/29/1997 0:00:00 1/16/1998 0:00:00 Date Completed: Priority Level: Cleaned up

Info Repository Established Action:

Date Started: Not reported Date Completed: 6/3/1998 0:00:00 Priority Level: Not reported

Action: Notice Letters Issued Date Started: Not reported Date Completed: 12/29/1998 0:00:00 Priority Level: Not reported

**ENGINEERING EVAL/COST ANALYSIS** Action:

Date Started: 9/27/1996 0:00:00 Date Completed: 6/7/2000 0:00:00 Priority Level: Not reported

Public Notice Published Action:

Date Started: Not reported 6/8/2000 0:00:00 Date Completed: Priority Level: Not reported

NON-BINDING ALLOCATION OF RESP Action:

Date Started: 11/3/1995 0:00:00 Date Completed: 8/4/2000 0:00:00 Priority Level: Not reported

NON-NPL PRP SEARCH Action: Date Started: 3/28/1995 0:00:00 Date Completed: 8/21/2000 0:00:00

Priority Level: Search Complete, Viable PRPs

**NEGOTIATION (GENERIC)** Action: Date Started: 9/16/1997 0:00:00 Date Completed: 9/29/2000 0:00:00

Priority Level: Not reported

Action: ADMIN ORDER ON CONSENT

Date Started: Not reported Map ID MAP FINDINGS

Direction Distance Elevation

vation Site Database(s) EPA ID Number

PCB INC - MISSOURI (Continued)

1000893544

**EDR ID Number** 

Date Completed: 9/29/2000 0:00:00

Priority Level: Multi-Site-Subsequent Site

Action: PRELIMINARY ASSESSMENT

Date Started: 2/20/2000 0:00:00
Date Completed: 11/5/2000 0:00:00

Priority Level: Referred to Removal, no further Rmdl Asmt

Action: PREPARATION OF COST DOCM PKGE

 Date Started:
 6/1/2000 0:00:00

 Date Completed:
 12/29/2000 0:00:00

 Priority Level:
 Not reported

Action: NEGOTIATION (GENERIC)

 Date Started:
 9/16/1997 0:00:00

 Date Completed:
 8/21/2001 0:00:00

 Priority Level:
 Not reported

Action: ADMIN ORDER ON CONSENT

Date Started: Not reported
Date Completed: 8/21/2001 0:00:00

Priority Level: Multi-Site-Subsequent Site

Action: NEGOTIATION (GENERIC)

 Date Started:
 3/6/2001 0:00:00

 Date Completed:
 2/4/2003 0:00:00

 Priority Level:
 Not reported

Action: ADMIN ORDER ON CONSENT

Date Started: Not reported
Date Completed: 2/4/2003 0:00:00

Priority Level: Multi-Site-Subsequent Site

Action: ADMIN ORDER ON CONSENT

Date Started: Not reported
Date Completed: 3/21/2003 0:00:00

Priority Level: Multi-Site-Subsequent Site

Action: ADMIN ORDER ON CONSENT

Date Started: Not reported
Date Completed: 3/21/2003 0:00:00

Priority Level: Multi-Site-Subsequent Site

Action: ADMIN ORDER ON CONSENT

Date Started: Not reported
Date Completed: 3/21/2003 0:00:00
Priority Level: Multi-Site-Subsequent Site

Action: CONSENT AGREEMENT (ADMINISTRATIVE)

Date Started: Not reported
Date Completed: 9/10/2003 0:00:00
Priority Level: Not reported

Action: CLAIM IN BANKRUPTCY PROCEEDING

 Date Started:
 1/15/2002 0:00:00

 Date Completed:
 11/17/2003 0:00:00

 Priority Level:
 Not reported

MAP FINDINGS Map ID Direction

Distance

**EDR ID Number** Elevation Site Database(s) **EPA ID Number** 

## PCB INC - MISSOURI (Continued)

1000893544

Action: **NEGOTIATION (GENERIC)** 12/3/2003 0:00:00 Date Started: Date Completed: 1/21/2004 0:00:00 Priority Level: Not reported

ADMIN ORDER ON CONSENT Action:

Not reported Date Started: 1/21/2004 0:00:00 Date Completed: Priority Level: Not reported

Action: REMOVAL 2/26/2001 0:00:00 Date Started: Date Completed: 2/18/2004 0:00:00 Priority Level: Cleaned up

Action: CONSENT AGREEMENT (ADMINISTRATIVE)

Not reported Date Started: 3/17/2004 0:00:00 Date Completed: Priority Level: Not reported

Action: COMMUNITY INVOLVEMENT

Date Started: 6/3/1986 0:00:00 Date Completed: 9/26/2005 0:00:00 Priority Level: Not reported

Action: ADMINISTRATIVE RECORDS

Date Started: 6/8/2000 0:00:00 Date Completed: 9/26/2005 0:00:00 Priority Level: Not reported

PRP REMOVAL Action: Date Started: 6/13/2003 0:00:00 Date Completed: 9/26/2005 0:00:00 Priority Level: Cleaned up

**NEGOTIATION (GENERIC)** Action:

Date Started: 10/9/2006 0:00:00 Date Completed: 12/13/2006 0:00:00 Priority Level: Not reported

ADMIN ORDER ON CONSENT Action:

Date Started: Not reported Date Completed: 12/13/2006 0:00:00 Priority Level: Not reported

**NEGOTIATION (GENERIC)** Action:

Date Started: 7/1/2005 0:00:00 Date Completed: 5/4/2007 0:00:00 Priority Level: Not reported

CONSENT AGREEMENT (ADMINISTRATIVE) Action:

Date Started: Not reported Date Completed: 5/4/2007 0:00:00 Priority Level: Not reported

Action: **NEGOTIATION (GENERIC)** 

Date Started: 6/14/2007 0:00:00 Map ID MAP FINDINGS

Direction Distance

**EDR ID Number** Elevation Site Database(s) **EPA ID Number** 

PCB INC - MISSOURI (Continued) 1000893544

Date Completed: 8/16/2007 0:00:00 Not reported Priority Level:

S107470836 A25 **WYANDOTTE INVESTORS** MO VCP **ESE** 2120 WYANDOTTE N/A

1/4-1/2 KANSAS CITY, MO 64108

0.497 mi.

2624 ft. Site 2 of 2 in cluster A

MO VCP: Relative:

Facility Status: Cert. of Completion Issued Lower

Activity Use: Not reported Actual: Manager: Rob Murphy 782 ft. Cert. of completion issued: 11/15/2005

Application Received: 10/26/2005 State Funded: Not reported Federal Funded: Not reported

Acreage:

Northing: 4327699.4050000003 362810.99900000001 Easting: Operable Unit: Wyandotte Investors

Site Description: Not reported Fuel-Heating Oil Contaminant:

1008407815 26 **KANSAS CITY FMGP #5 Manufactured Gas Plants** N/A

**SOUTHWEST STATION (SOUTH OF 25TH ST)** SW 1/2-1

KANSAS CITY, MO 64108 0.809 mi.

4272 ft.

Relative: Lower

Actual: 757 ft.

### ORPHAN SUMMARY

| City           | EDR ID     | Site Name                          | Site Address                   | Zip   | Database(s)           |
|----------------|------------|------------------------------------|--------------------------------|-------|-----------------------|
| KANSAS CITY    | 89113092   | 8TH ST. & SANTE FE IN WEST BOTTOMS | 8TH ST. & SANTE FE IN WEST BOT |       | ERNS                  |
| KANSAS CITY    | S107136108 | AMOCO PIPELINE OUTERBELT JUNCTION  | HIGHWAY 150 / RAYTOWN ROAD     |       | MO VCP                |
| KANSAS CITY    | S106976712 | HOPKINS ROBT. L, CLEANER, MITCHELL | 1705,1711.5 E. 18TH ST.        |       | MO DRYCLEANERS        |
| KANSAS CITY    | S106976921 | POWELL CLEANERS                    | 1210-1710 E. 18TH ST./TRACY/E. |       | MO DRYCLEANERS        |
| KANSAS CITY    | S106976470 | DRY CLEANING MACHINE, INC., FIELDE | 1807/3115 E. 31ST ST./WOODLAND |       | MO DRYCLEANERS        |
| KANSAS CITY    | U003981089 | BAMBOO HUT                         | 10111 E 40 HWY                 |       | MO UST                |
| KANSAS CITY    | U003981090 | CAMPER'S CORNER                    | 10005 E 40 HWY                 |       | MO UST                |
| KANSAS CITY    | 8717077    | 7 WEST 67TH TERRACE ST.            | 7 WEST 67TH TERRACE ST.        |       | ERNS                  |
| KANSAS CITY    | 91209927   | BURGER ST. WEST OF 11TH ST.        | BURGER ST. WEST OF 11TH ST.    |       | ERNS                  |
| KANSAS CITY    | S106976410 | CROSS TOWN CLEANERS, H & A CLEANER | 2605, 2617-2621 E. 18TH ST.    |       | MO DRYCLEANERS        |
| KANSAS CITY    | S106976681 | GOLDEN GEO CLEANER, GOLDEN CLEANER | 1602-1606, 1626 E. 18TH ST.    |       | MO DRYCLEANERS        |
| KANSAS CITY    | S106977108 | WAYNE BOB UNIFORM COMPANY, PARIS C | 2616.5, 2714-2718 E. 18TH ST.  |       | MO DRYCLEANERS        |
| KANSAS CITY    | S106976512 | FERN LAUNDRY AND DRY CLEANERS, GOL | 1603-1606, 1705 EAST 17TH STRE |       | MO DRYCLEANERS        |
| KANSAS CITY    | U003981088 | HALE TRAILER PARK                  | 10009 E HWY 40                 |       | MO UST                |
| KANSAS CITY    | U003165225 | CARTER-WATERS (JEFFREY B. HANES)   | 2425 JEFFERSON STREET (2440 W  | 64108 | MO UST                |
| KANSAS CITY    | 1012043231 | JEFFERSON DRUM SITE                | 2136 JEFFERSON ST              | 64108 | CERC-NFRAP            |
| KANSAS CITY    | 90188562   | NORTH OF HWY 9 & WEST OF GREEN HIL | NORTH OF HWY 9 & WEST OF GREEN |       | ERNS                  |
| KANSAS CITY    | 2002607102 | 1424 NORTH WEST 79TH ST            | 1424 NORTH WEST 79TH ST        |       | ERNS                  |
| JACKSON COUNTY | S106614830 | COURTNEY RIDGE LANDFILL            | TWO MILES NE OF SUGAR CREEK, E |       | MO SWF/LF, MO HIST LF |
| JACKSON COUNTY | S106614811 | RUMBLE SLF NO. 2 PHASE IV EXPANSIO | TWO MILES NE OF SUGAR CREEK OF |       | MO SWF/LF, MO HIST LF |

To maintain currency of the following federal and state databases, EDR contacts the appropriate governmental agency on a monthly or quarterly basis, as required.

**Number of Days to Update:** Provides confirmation that EDR is reporting records that have been updated within 90 days from the date the government agency made the information available to the public.

## STANDARD ENVIRONMENTAL RECORDS

#### Federal NPL site list

NPL: National Priority List

National Priorities List (Superfund). The NPL is a subset of CERCLIS and identifies over 1,200 sites for priority cleanup under the Superfund Program. NPL sites may encompass relatively large areas. As such, EDR provides polygon coverage for over 1,000 NPL site boundaries produced by EPA's Environmental Photographic Interpretation Center (EPIC) and regional EPA offices.

Date of Government Version: 06/29/2009 Source: EPA
Date Data Arrived at EDR: 07/31/2009 Telephone: N/A

Date Made Active in Reports: 09/21/2009 Last EDR Contact: 09/10/2009

Number of Days to Update: 52 Next Scheduled EDR Contact: 10/26/2009
Data Release Frequency: Quarterly

**NPL Site Boundaries** 

Sources

EPA's Environmental Photographic Interpretation Center (EPIC)

Telephone: 202-564-7333

EPA Region 1 EPA Region 6

Telephone 617-918-1143 Telephone: 214-655-6659

EPA Region 3 EPA Region 7

Telephone 215-814-5418 Telephone: 913-551-7247

EPA Region 4 EPA Region 8

Telephone 404-562-8033 Telephone: 303-312-6774

EPA Region 5 EPA Region 9

Telephone 312-886-6686 Telephone: 415-947-4246

EPA Region 10

Telephone 206-553-8665

Proposed NPL: Proposed National Priority List Sites

A site that has been proposed for listing on the National Priorities List through the issuance of a proposed rule in the Federal Register. EPA then accepts public comments on the site, responds to the comments, and places on the NPL those sites that continue to meet the requirements for listing.

Date of Government Version: 06/29/2009 Source: EPA
Date Data Arrived at EDR: 07/31/2009 Telephone: N/A

Number of Days to Update: 52 Next Scheduled EDR Contact: 10/26/2009
Data Release Frequency: Quarterly

NPL LIENS: Federal Superfund Liens

Federal Superfund Liens. Under the authority granted the USEPA by CERCLA of 1980, the USEPA has the authority to file liens against real property in order to recover remedial action expenditures or when the property owner received notification of potential liability. USEPA compiles a listing of filed notices of Superfund Liens.

Date of Government Version: 10/15/1991 Date Data Arrived at EDR: 02/02/1994 Date Made Active in Reports: 03/30/1994

Number of Days to Update: 56

Source: EPA Telephone: 202-564-4267 Last EDR Contact: 08/17/2009

Next Scheduled EDR Contact: 11/16/2009 Data Release Frequency: No Update Planned

#### Federal Delisted NPL site list

**DELISTED NPL: National Priority List Deletions** 

The National Oil and Hazardous Substances Pollution Contingency Plan (NCP) establishes the criteria that the EPA uses to delete sites from the NPL. In accordance with 40 CFR 300.425.(e), sites may be deleted from the NPL where no further response is appropriate.

Date of Government Version: 06/29/2009 Date Data Arrived at EDR: 07/31/2009 Date Made Active in Reports: 09/21/2009

Number of Days to Update: 52

Source: EPA Telephone: N/A

Last EDR Contact: 09/10/2009

Next Scheduled EDR Contact: 10/26/2009 Data Release Frequency: Quarterly

#### Federal CERCLIS list

CERCLIS: Comprehensive Environmental Response, Compensation, and Liability Information System

CERCLIS contains data on potentially hazardous waste sites that have been reported to the USEPA by states, municipalities, private companies and private persons, pursuant to Section 103 of the Comprehensive Environmental Response, Compensation, and Liability Act (CERCLA). CERCLIS contains sites which are either proposed to or on the National Priorities List (NPL) and sites which are in the screening and assessment phase for possible inclusion on the NPL.

Date of Government Version: 06/30/2009 Date Data Arrived at EDR: 08/11/2009 Date Made Active in Reports: 09/21/2009

Number of Days to Update: 41

Source: EPA

Telephone: 703-412-9810 Last EDR Contact: 09/30/2009

Next Scheduled EDR Contact: 01/11/2010 Data Release Frequency: Quarterly

#### Federal CERCLIS NFRAP site List

CERCLIS-NFRAP: CERCLIS No Further Remedial Action Planned

Archived sites are sites that have been removed and archived from the inventory of CERCLIS sites. Archived status indicates that, to the best of EPA's knowledge, assessment at a site has been completed and that EPA has determined no further steps will be taken to list this site on the National Priorities List (NPL), unless information indicates this decision was not appropriate or other considerations require a recommendation for listing at a later time. This decision does not necessarily mean that there is no hazard associated with a given site; it only means that, based upon available information, the location is not judged to be a potential NPL site.

Date of Government Version: 06/23/2009 Date Data Arrived at EDR: 09/02/2009 Date Made Active in Reports: 09/21/2009

Number of Days to Update: 19

Source: EPA

Telephone: 703-412-9810 Last EDR Contact: 09/09/2009

Next Scheduled EDR Contact: 12/14/2009 Data Release Frequency: Quarterly

# Federal RCRA CORRACTS facilities list

**CORRACTS: Corrective Action Report** 

CORRACTS identifies hazardous waste handlers with RCRA corrective action activity.

Date of Government Version: 06/30/2009 Date Data Arrived at EDR: 07/01/2009 Date Made Active in Reports: 09/21/2009

Number of Days to Update: 82

Source: EPA

Telephone: 800-424-9346 Last EDR Contact: 08/31/2009

Next Scheduled EDR Contact: 11/30/2009 Data Release Frequency: Quarterly

### Federal RCRA non-CORRACTS TSD facilities list

RCRA-TSDF: RCRA - Transporters, Storage and Disposal

RCRAInfo is EPA's comprehensive information system, providing access to data supporting the Resource Conservation and Recovery Act (RCRA) of 1976 and the Hazardous and Solid Waste Amendments (HSWA) of 1984. The database includes selective information on sites which generate, transport, store, treat and/or dispose of hazardous waste as defined by the Resource Conservation and Recovery Act (RCRA). Transporters are individuals or entities that move hazardous waste from the generator offsite to a facility that can recycle, treat, store, or dispose of the waste. TSDFs treat, store, or dispose of the waste.

Date of Government Version: 11/12/2008 Date Data Arrived at EDR: 11/18/2008 Date Made Active in Reports: 03/16/2009

Number of Days to Update: 118

Source: Environmental Protection Agency

Telephone: 913-551-7003 Last EDR Contact: 09/02/2009

Next Scheduled EDR Contact: 10/19/2009 Data Release Frequency: Quarterly

### Federal RCRA generators list

RCRA-LQG: RCRA - Large Quantity Generators

RCRAInfo is EPA's comprehensive information system, providing access to data supporting the Resource Conservation and Recovery Act (RCRA) of 1976 and the Hazardous and Solid Waste Amendments (HSWA) of 1984. The database includes selective information on sites which generate, transport, store, treat and/or dispose of hazardous waste as defined by the Resource Conservation and Recovery Act (RCRA). Large quantity generators (LQGs) generate over 1,000 kilograms (kg) of hazardous waste, or over 1 kg of acutely hazardous waste per month.

Date of Government Version: 11/12/2008 Date Data Arrived at EDR: 11/18/2008 Date Made Active in Reports: 03/16/2009

Number of Days to Update: 118

Source: Environmental Protection Agency

Telephone: 913-551-7003 Last EDR Contact: 09/02/2009

Next Scheduled EDR Contact: 10/19/2009 Data Release Frequency: Quarterly

#### RCRA-SQG: RCRA - Small Quantity Generators

RCRAInfo is EPA's comprehensive information system, providing access to data supporting the Resource Conservation and Recovery Act (RCRA) of 1976 and the Hazardous and Solid Waste Amendments (HSWA) of 1984. The database includes selective information on sites which generate, transport, store, treat and/or dispose of hazardous waste as defined by the Resource Conservation and Recovery Act (RCRA). Small quantity generators (SQGs) generate between 100 kg and 1,000 kg of hazardous waste per month.

Date of Government Version: 11/12/2008 Date Data Arrived at EDR: 11/18/2008 Date Made Active in Reports: 03/16/2009

Number of Days to Update: 118

Source: Environmental Protection Agency

Telephone: 913-551-7003 Last EDR Contact: 09/02/2009

Next Scheduled EDR Contact: 10/19/2009 Data Release Frequency: Quarterly

## RCRA-CESQG: RCRA - Conditionally Exempt Small Quantity Generators

RCRAInfo is EPA's comprehensive information system, providing access to data supporting the Resource Conservation and Recovery Act (RCRA) of 1976 and the Hazardous and Solid Waste Amendments (HSWA) of 1984. The database includes selective information on sites which generate, transport, store, treat and/or dispose of hazardous waste as defined by the Resource Conservation and Recovery Act (RCRA). Conditionally exempt small quantity generators (CESQGs) generate less than 100 kg of hazardous waste, or less than 1 kg of acutely hazardous waste per month.

Date of Government Version: 11/12/2008
Date Data Arrived at EDR: 11/18/2008
Date Made Active in Reports: 03/16/2009

Number of Days to Update: 118

Source: Environmental Protection Agency

Telephone: 913-551-7003 Last EDR Contact: 09/02/2009

Next Scheduled EDR Contact: 10/19/2009 Data Release Frequency: Varies

### Federal institutional controls / engineering controls registries

## US ENG CONTROLS: Engineering Controls Sites List

A listing of sites with engineering controls in place. Engineering controls include various forms of caps, building foundations, liners, and treatment methods to create pathway elimination for regulated substances to enter environmental media or effect human health.

Date of Government Version: 03/31/2009 Date Data Arrived at EDR: 04/22/2009 Date Made Active in Reports: 05/05/2009

Number of Days to Update: 13

Source: Environmental Protection Agency Telephone: 703-603-0695

Last EDR Contact: 09/18/2009

Next Scheduled EDR Contact: 12/28/2009 Data Release Frequency: Varies

US INST CONTROL: Sites with Institutional Controls

A listing of sites with institutional controls in place. Institutional controls include administrative measures, such as groundwater use restrictions, construction restrictions, property use restrictions, and post remediation care requirements intended to prevent exposure to contaminants remaining on site. Deed restrictions are generally required as part of the institutional controls.

Date of Government Version: 03/31/2009 Date Data Arrived at EDR: 04/22/2009 Date Made Active in Reports: 05/05/2009

Number of Days to Update: 13

Source: Environmental Protection Agency

Telephone: 703-603-0695 Last EDR Contact: 09/18/2009

Next Scheduled EDR Contact: 12/28/2009 Data Release Frequency: Varies

### Federal ERNS list

ERNS: Emergency Response Notification System

Emergency Response Notification System. ERNS records and stores information on reported releases of oil and hazardous substances.

Date of Government Version: 05/15/2009 Date Data Arrived at EDR: 07/21/2009 Date Made Active in Reports: 09/21/2009

Number of Days to Update: 62

Source: National Response Center, United States Coast Guard

Telephone: 202-267-2180 Last EDR Contact: 08/26/2009

Next Scheduled EDR Contact: 10/19/2009 Data Release Frequency: Annually

### State- and tribal - equivalent CERCLIS

MO HWS DETAIL: Registry Annual Report

Each site is described in detail in this annual report and includeds the following information: a general description of the site; a summary of any significant environmental problems at and near the site; a summary of any serious health problems in the immediate vicinity of the site; the status of any testing, monitoring or remedial actions in progress or recommended by the department.

Date of Government Version: 06/30/2008 Date Data Arrived at EDR: 04/23/2009 Date Made Active in Reports: 05/15/2009

Number of Days to Update: 22

Source: Department of Natural Resources

Telephone: 573-751-3176 Last EDR Contact: 09/18/2009

Next Scheduled EDR Contact: 07/02/5007 Data Release Frequency: Annually

MO SHWS: Registry of Confirmed Abandoned or Uncontrolled Hazardous Waste Disposal Sites

State Hazardous Waste Sites. State hazardous waste site records are the states' equivalent to CERCLIS. These sites may or may not already be listed on the federal CERCLIS list. Priority sites planned for cleanup using state funds (state equivalent of Superfund) are identified along with sites where cleanup will be paid for by potentially responsible parties. Available information varies by state.

Date of Government Version: 06/24/2009 Date Data Arrived at EDR: 06/25/2009 Date Made Active in Reports: 07/08/2009

Number of Days to Update: 13

Source: Department of Natural Resources

Telephone: 573-751-1990 Last EDR Contact: 09/15/2009

Next Scheduled EDR Contact: 12/21/2009 Data Release Frequency: Quarterly

KS SHWS: Identified Sites List

State Hazardous Waste Sites. State hazardous waste site records are the states' equivalent to CERCLIS. These sites may or may not already be listed on the federal CERCLIS list. Priority sites planned for cleanup using state funds (state equivalent of Superfund) are identified along with sites where cleanup will be paid for by potentially responsible parties. Available information varies by state.

Date of Government Version: 08/21/2009 Date Data Arrived at EDR: 08/21/2009 Date Made Active in Reports: 08/26/2009

Number of Days to Update: 5

Source: Department of Health and Environment

Telephone: 785-296-1660 Last EDR Contact: 08/03/2009

Next Scheduled EDR Contact: 11/02/2009 Data Release Frequency: Semi-Annually

### State and tribal landfill and/or solid waste disposal site lists

MO SWF/LF: Solid Waste Facility List

Solid Waste Facilities/Landfill Sites. SWF/LF type records typically contain an inventory of solid waste disposal facilities or landfills in a particular state. Depending on the state, these may be active or inactive facilities or open dumps that failed to meet RCRA Subtitle D Section 4004 criteria for solid waste landfills or disposal sites.

Date of Government Version: 06/15/2009 Date Data Arrived at EDR: 06/15/2009 Date Made Active in Reports: 07/08/2009

Number of Days to Update: 23

Source: Department of Natural Resources

Telephone: 573-751-5401 Last EDR Contact: 09/23/2009

Next Scheduled EDR Contact: 12/21/2009 Data Release Frequency: Quarterly

KS SWF/LF: Directory of Sanitary Landfills, Solid Waste Transfer Stations and Collector in Kansas

Solid Waste Facilities/Landfill Sites. SWF/LF type records typically contain an inventory of solid waste disposal facilities or landfills in a particular state. Depending on the state, these may be active or inactive facilities or open dumps that failed to meet RCRA Subtitle D Section 4004 criteria for solid waste landfills or disposal sites.

Date of Government Version: 08/13/2009 Date Data Arrived at EDR: 08/13/2009 Date Made Active in Reports: 08/18/2009

Number of Days to Update: 5

Source: Department of Health and Environment

Telephone: 785-296-1590 Last EDR Contact: 08/10/2009

Next Scheduled EDR Contact: 11/09/2009 Data Release Frequency: Annually

### State and tribal leaking storage tank lists

MO LUST: Leaking Underground Storage Tanks

Leaking Underground Storage Tank Incident Reports. LUST records contain an inventory of reported leaking underground storage tank incidents. Not all states maintain these records, and the information stored varies by state.

Date of Government Version: 06/24/2009 Date Data Arrived at EDR: 07/09/2009 Date Made Active in Reports: 07/30/2009

Number of Days to Update: 21

Source: Department of Natural Resources

Telephone: 573-751-0135 Last EDR Contact: 09/25/2009

Next Scheduled EDR Contact: 01/04/2010 Data Release Frequency: Semi-Annually

KS LUST: Leaking Underground Storage Tank Data

Leaking Underground Storage Tank Incident Reports. LUST records contain an inventory of reported leaking underground storage tank incidents. Not all states maintain these records, and the information stored varies by state.

Date of Government Version: 07/29/2009 Date Data Arrived at EDR: 09/03/2009 Date Made Active in Reports: 09/22/2009

Number of Days to Update: 19

Source: Department of Health and Environment

Telephone: 785-296-1685 Last EDR Contact: 07/27/2009

Next Scheduled EDR Contact: 10/26/2009 Data Release Frequency: Quarterly

MO LAST: Leaking Aboveground Storage Tanks
A listing of leaking aboveground storage tanks.

Date of Government Version: 06/24/2009 Date Data Arrived at EDR: 07/09/2009 Date Made Active in Reports: 07/30/2009

Number of Days to Update: 21

Source: Department of Natural Resources

Telephone: 573-751-6822 Last EDR Contact: 09/25/2009

Next Scheduled EDR Contact: 01/04/2010 Data Release Frequency: Quarterly

KS LAST: Leaking Aboveground Storage Tanks Leaking aboveground storage tank site locations.

Date of Government Version: 07/29/2009 Date Data Arrived at EDR: 09/03/2009 Date Made Active in Reports: 09/22/2009

Number of Days to Update: 19

Source: Department of Health & Environment

Telephone: 785-296-1685 Last EDR Contact: 07/27/2009

Next Scheduled EDR Contact: 10/26/2009 Data Release Frequency: Quarterly

INDIAN LUST R6: Leaking Underground Storage Tanks on Indian Land

LUSTs on Indian land in New Mexico and Oklahoma.

Date of Government Version: 08/24/2009 Date Data Arrived at EDR: 08/26/2009 Date Made Active in Reports: 09/21/2009

Number of Days to Update: 26

Source: EPA Region 6 Telephone: 214-665-6597 Last EDR Contact: 08/17/2009

Next Scheduled EDR Contact: 11/16/2009 Data Release Frequency: Varies

INDIAN LUST R7: Leaking Underground Storage Tanks on Indian Land

LUSTs on Indian land in Iowa, Kansas, and Nebraska

Date of Government Version: 03/24/2009 Date Data Arrived at EDR: 05/20/2009 Date Made Active in Reports: 06/17/2009

Number of Days to Update: 28

Source: EPA Region 7 Telephone: 913-551-7003 Last EDR Contact: 08/21/2009

Next Scheduled EDR Contact: 11/16/2009 Data Release Frequency: Varies

INDIAN LUST R4: Leaking Underground Storage Tanks on Indian Land LUSTs on Indian land in Florida, Mississippi and North Carolina.

Date of Government Version: 02/24/2009 Date Data Arrived at EDR: 03/03/2009 Date Made Active in Reports: 05/05/2009

Number of Days to Update: 63

Source: EPA Region 4 Telephone: 404-562-8677 Last EDR Contact: 08/17/2009

Next Scheduled EDR Contact: 11/16/2009 Data Release Frequency: Semi-Annually

INDIAN LUST R8: Leaking Underground Storage Tanks on Indian Land

LUSTs on Indian land in Colorado, Montana, North Dakota, South Dakota, Utah and Wyoming.

Date of Government Version: 06/01/2009 Date Data Arrived at EDR: 06/03/2009 Date Made Active in Reports: 06/17/2009

Number of Days to Update: 14

Source: EPA Region 8 Telephone: 303-312-6271 Last EDR Contact: 08/17/2009

Next Scheduled EDR Contact: 11/16/2009 Data Release Frequency: Quarterly

INDIAN LUST R9: Leaking Underground Storage Tanks on Indian Land LUSTs on Indian land in Arizona, California, New Mexico and Nevada

Date of Government Version: 06/08/2009 Date Data Arrived at EDR: 06/09/2009 Date Made Active in Reports: 09/21/2009

Number of Days to Update: 104

Source: Environmental Protection Agency

Telephone: 415-972-3372 Last EDR Contact: 08/17/2009

Next Scheduled EDR Contact: 11/16/2009 Data Release Frequency: Quarterly

INDIAN LUST R10: Leaking Underground Storage Tanks on Indian Land LUSTs on Indian land in Alaska, Idaho, Oregon and Washington.

Date of Government Version: 08/20/2009 Date Data Arrived at EDR: 08/21/2009 Date Made Active in Reports: 09/21/2009

Number of Days to Update: 31

Source: EPA Region 10 Telephone: 206-553-2857 Last EDR Contact: 08/17/2009

Next Scheduled EDR Contact: 11/16/2009 Data Release Frequency: Quarterly

INDIAN LUST R1: Leaking Underground Storage Tanks on Indian Land
A listing of leaking underground storage tank locations on Indian Land.

Date of Government Version: 02/19/2009 Date Data Arrived at EDR: 02/19/2009 Date Made Active in Reports: 03/16/2009

Number of Days to Update: 25

Source: EPA Region 1 Telephone: 617-918-1313 Last EDR Contact: 08/17/2009

Next Scheduled EDR Contact: 11/16/2009 Data Release Frequency: Varies

### State and tribal registered storage tank lists

MO UST: Petroleum Storage Tanks

Registered Underground Storage Tanks. UST's are regulated under Subtitle I of the Resource Conservation and Recovery Act (RCRA) and must be registered with the state department responsible for administering the UST program. Available information varies by state program.

Date of Government Version: 06/24/2009 Date Data Arrived at EDR: 07/09/2009 Date Made Active in Reports: 07/31/2009

Number of Days to Update: 22

Source: Department of Natural Resources

Telephone: 573-751-0135 Last EDR Contact: 09/25/2009

Next Scheduled EDR Contact: 01/04/2010 Data Release Frequency: Semi-Annually

KS UST: Underground Storage Tank Data

Registered Underground Storage Tanks. UST's are regulated under Subtitle I of the Resource Conservation and Recovery Act (RCRA) and must be registered with the state department responsible for administering the UST program. Available information varies by state program.

Date of Government Version: 09/02/2009 Date Data Arrived at EDR: 09/03/2009 Date Made Active in Reports: 09/23/2009

Number of Days to Update: 20

Source: Department of Health and Environment

Telephone: 785-296-1685 Last EDR Contact: 07/27/2009

Next Scheduled EDR Contact: 10/26/2009 Data Release Frequency: Quarterly

MO AST: Aboveground Petroleum Storage Tanks Registered Aboveground Storage Tanks.

Date of Government Version: 08/14/2009 Date Data Arrived at EDR: 08/14/2009 Date Made Active in Reports: 08/27/2009

Number of Days to Update: 13

Source: Department of Agriculture Telephone: 573-751-7062 Last EDR Contact: 09/23/2009

Next Scheduled EDR Contact: 01/04/2010 Data Release Frequency: Semi-Annually

KS AST: Aboveground Storage Tank Data Registered Aboveground Storage Tanks.

> Date of Government Version: 09/02/2009 Date Data Arrived at EDR: 09/03/2009 Date Made Active in Reports: 09/23/2009

Number of Days to Update: 20

Source: Department of Health and Environment

Telephone: 785-296-1685 Last EDR Contact: 07/27/2009

Next Scheduled EDR Contact: 10/26/2009 Data Release Frequency: Quarterly

INDIAN UST R5: Underground Storage Tanks on Indian Land

The Indian Underground Storage Tank (UST) database provides information about underground storage tanks on Indian land in EPA Region 5 (Michigan, Minnesota and Wisconsin and Tribal Nations).

Date of Government Version: 09/08/2008 Date Data Arrived at EDR: 09/19/2008 Date Made Active in Reports: 10/16/2008

Number of Days to Update: 27

Source: EPA Region 5 Telephone: 312-886-6136 Last EDR Contact: 08/17/2009

Next Scheduled EDR Contact: 11/16/2009 Data Release Frequency: Varies

INDIAN UST R6: Underground Storage Tanks on Indian Land

The Indian Underground Storage Tank (UST) database provides information about underground storage tanks on Indian land in EPA Region 6 (Louisiana, Arkansas, Oklahoma, New Mexico, Texas and 65 Tribes).

Date of Government Version: 08/24/2009 Date Data Arrived at EDR: 08/26/2009 Date Made Active in Reports: 09/21/2009

Number of Days to Update: 26

Source: EPA Region 6 Telephone: 214-665-7591 Last EDR Contact: 08/17/2009

Next Scheduled EDR Contact: 11/16/2009 Data Release Frequency: Semi-Annually

INDIAN UST R4: Underground Storage Tanks on Indian Land

The Indian Underground Storage Tank (UST) database provides information about underground storage tanks on Indian land in EPA Region 4 (Alabama, Florida, Georgia, Kentucky, Mississippi, North Carolina, South Carolina, Tennessee and Tribal Nations)

Date of Government Version: 02/24/2009 Date Data Arrived at EDR: 03/03/2009 Date Made Active in Reports: 05/05/2009

Number of Days to Update: 63

Source: EPA Region 4 Telephone: 404-562-9424 Last EDR Contact: 08/17/2009

Next Scheduled EDR Contact: 11/16/2009 Data Release Frequency: Semi-Annually

INDIAN UST R9: Underground Storage Tanks on Indian Land

The Indian Underground Storage Tank (UST) database provides information about underground storage tanks on Indian land in EPA Region 9 (Arizona, California, Hawaii, Nevada, the Pacific Islands, and Tribal Nations).

Date of Government Version: 06/04/2009 Date Data Arrived at EDR: 06/04/2009 Date Made Active in Reports: 09/21/2009

Number of Days to Update: 109

Source: EPA Region 9 Telephone: 415-972-3368 Last EDR Contact: 08/17/2009

Next Scheduled EDR Contact: 11/16/2009 Data Release Frequency: Quarterly

INDIAN UST R8: Underground Storage Tanks on Indian Land

The Indian Underground Storage Tank (UST) database provides information about underground storage tanks on Indian land in EPA Region 8 (Colorado, Montana, North Dakota, South Dakota, Utah, Wyoming and 27 Tribal Nations).

Date of Government Version: 06/01/2009 Date Data Arrived at EDR: 06/03/2009 Date Made Active in Reports: 06/17/2009

Number of Days to Update: 14

Source: EPA Region 8 Telephone: 303-312-6137 Last EDR Contact: 08/17/2009

Next Scheduled EDR Contact: 11/16/2009 Data Release Frequency: Quarterly

INDIAN UST R7: Underground Storage Tanks on Indian Land

The Indian Underground Storage Tank (UST) database provides information about underground storage tanks on Indian land in EPA Region 7 (Iowa, Kansas, Missouri, Nebraska, and 9 Tribal Nations).

Date of Government Version: 04/01/2008 Date Data Arrived at EDR: 12/30/2008 Date Made Active in Reports: 03/16/2009

Number of Days to Update: 76

Source: EPA Region 7 Telephone: 913-551-7003 Last EDR Contact: 08/21/2009

Next Scheduled EDR Contact: 11/16/2009 Data Release Frequency: Varies

INDIAN UST R10: Underground Storage Tanks on Indian Land

The Indian Underground Storage Tank (UST) database provides information about underground storage tanks on Indian land in EPA Region 10 (Alaska, Idaho, Oregon, Washington, and Tribal Nations).

Date of Government Version: 08/20/2009 Date Data Arrived at EDR: 08/21/2009 Date Made Active in Reports: 09/21/2009

Number of Days to Update: 31

Source: EPA Region 10 Telephone: 206-553-2857 Last EDR Contact: 08/17/2009

Next Scheduled EDR Contact: 11/16/2009 Data Release Frequency: Quarterly

INDIAN UST R1: Underground Storage Tanks on Indian Land

The Indian Underground Storage Tank (UST) database provides information about underground storage tanks on Indian land in EPA Region 1 (Connecticut, Maine, Massachusetts, New Hampshire, Rhode Island, Vermont and ten Tribal Nations).

Date of Government Version: 02/19/2009 Date Data Arrived at EDR: 02/19/2009 Date Made Active in Reports: 03/16/2009

Number of Days to Update: 25

Source: EPA, Region 1 Telephone: 617-918-1313 Last EDR Contact: 08/17/2009

Next Scheduled EDR Contact: 11/16/2009 Data Release Frequency: Varies

#### State and tribal institutional control / engineering control registries

MO AUL: Sites with Controls

Activity and use limitations include both engineering controls and institutional controls.

Date of Government Version: 07/06/2009 Date Data Arrived at EDR: 07/10/2009 Date Made Active in Reports: 07/30/2009

Number of Days to Update: 20

Source: Department of Natural Resources

Telephone: 573-751-3176 Last EDR Contact: 09/28/2009

Next Scheduled EDR Contact: 01/04/2010 Data Release Frequency: Varies

KS INST CONTROL: Institutional Controls Information

Sites that have institutional control information entered into the Identified Sites List database.

Date of Government Version: 08/21/2009 Date Data Arrived at EDR: 08/21/2009 Date Made Active in Reports: 08/26/2009

Number of Days to Update: 5

Source: Department of Health & Environment

Telephone: 785-296-8049 Last EDR Contact: 05/04/2009

Next Scheduled EDR Contact: 08/04/2009 Data Release Frequency: Quarterly

#### State and tribal voluntary cleanup sites

MO VCP: Sites Participating in the Voluntary Cleanup Program Sites participating in the Voluntary Cleanup Program.

Date of Government Version: 07/06/2009 Date Data Arrived at EDR: 07/10/2009 Date Made Active in Reports: 07/30/2009

Number of Days to Update: 20

Source: Department of Natural Resources

Telephone: 573-526-8913 Last EDR Contact: 09/28/2009

Next Scheduled EDR Contact: 01/04/2010 Data Release Frequency: Semi-Annually

INDIAN VCP R7: Voluntary Cleanup Priority Lisitng

A listing of voluntary cleanup priority sites located on Indian Land located in Region 7.

Date of Government Version: 03/20/2008 Date Data Arrived at EDR: 04/22/2008 Date Made Active in Reports: 05/19/2008

Number of Days to Update: 27

Source: EPA, Region 7 Telephone: 913-551-7365 Last EDR Contact: 04/20/2009

Next Scheduled EDR Contact: 07/20/2009 Data Release Frequency: Varies

INDIAN VCP R1: Voluntary Cleanup Priority Listing

A listing of voluntary cleanup priority sites located on Indian Land located in Region 1.

Date of Government Version: 04/02/2008 Date Data Arrived at EDR: 04/22/2008 Date Made Active in Reports: 05/19/2008

Number of Days to Update: 27

Source: EPA, Region 1 Telephone: 617-918-1102 Last EDR Contact: 07/20/2009

Next Scheduled EDR Contact: 10/19/2009

Data Release Frequency: Varies

KS VCP: Identified Sites List

Sites included in the Identified Sites List that are identified as Voluntary Cleanup sites.

Date of Government Version: 08/21/2009 Date Data Arrived at EDR: 08/21/2009 Date Made Active in Reports: 08/26/2009

Number of Days to Update: 5

Source: Department of Health & Environment

Telephone: 785-296-8049 Last EDR Contact: 08/03/2009

Next Scheduled EDR Contact: 11/02/2009 Data Release Frequency: Quarterly

#### State and tribal Brownfields sites

MO BROWNFIELDS: Brownfields Site List

Brownfields are sites where redevelopment and reuse is hampered by known or suspected contamination with hazardous substances. While many brownfield sites are minimally contaminated, potential environmental liability can be a problem for owners, operators, prospective buyers and financial institutions. Because of the large number of these sites, their economic impact especially in heavily industrial areas is substantial.

Date of Government Version: 07/06/2009 Date Data Arrived at EDR: 07/10/2009 Date Made Active in Reports: 07/30/2009

Number of Days to Update: 20

Source: Department of Natural Resources

Telephone: 573-526-8913 Last EDR Contact: 09/28/2009

Next Scheduled EDR Contact: 01/04/2010 Data Release Frequency: Semi-Annually

KS BROWNFIELDS: Identified Sites List

Sites included in the Identified Sites List that are identified as Brownfields sites.

Date of Government Version: 08/21/2009 Date Data Arrived at EDR: 08/21/2009 Date Made Active in Reports: 08/26/2009

Number of Days to Update: 5

Source: Department of Health & Environment

Telephone: 785-296-8049 Last EDR Contact: 08/03/2009

Next Scheduled EDR Contact: 11/02/2009 Data Release Frequency: Quarterly

## ADDITIONAL ENVIRONMENTAL RECORDS

### Local Brownfield lists

US BROWNFIELDS: A Listing of Brownfields Sites

Included in the listing are brownfields properties addresses by Cooperative Agreement Recipients and brownfields properties addressed by Targeted Brownfields Assessments. Targeted Brownfields Assessments-EPA's Targeted Brownfields Assessments (TBA) program is designed to help states, tribes, and municipalities--especially those without EPA Brownfields Assessment Demonstration Pilots--minimize the uncertainties of contamination often associated with brownfields. Under the TBA program, EPA provides funding and/or technical assistance for environmental assessments at brownfields sites throughout the country. Targeted Brownfields Assessments supplement and work with other efforts under EPA's Brownfields Initiative to promote cleanup and redevelopment of brownfields. Cooperative Agreement Recipients-States, political subdivisions, territories, and Indian tribes become Brownfields Cleanup Revolving Loan Fund (BCRLF) cooperative agreement recipients when they enter into BCRLF cooperative agreements with the U.S. EPA selects BCRLF cooperative agreement recipients based on a proposal and application process. BCRLF cooperative agreement recipients must use EPA funds provided through BCRLF cooperative agreement for specified brownfields-related cleanup activities.

Date of Government Version: 10/01/2008 Date Data Arrived at EDR: 11/14/2008 Date Made Active in Reports: 12/23/2008

Number of Days to Update: 39

Source: Environmental Protection Agency

Telephone: 202-566-2777 Last EDR Contact: 09/11/2009

Next Scheduled EDR Contact: 10/12/2009 Data Release Frequency: Semi-Annually

## Local Lists of Landfill / Solid Waste Disposal Sites

DEBRIS REGION 9: Torres Martinez Reservation Illegal Dump Site Locations

A listing of illegal dump sites location on the Torres Martinez Indian Reservation located in eastern Riverside County and northern Imperial County, California.

Date of Government Version: 01/12/2009 Date Data Arrived at EDR: 05/07/2009 Date Made Active in Reports: 09/21/2009

Number of Days to Update: 137

Source: EPA, Region 9 Telephone: 415-972-3336 Last EDR Contact: 09/23/2009

Next Scheduled EDR Contact: 12/21/2009 Data Release Frequency: Varies

ODI: Open Dump Inventory

An open dump is defined as a disposal facility that does not comply with one or more of the Part 257 or Part 258 Subtitle D Criteria.

Date of Government Version: 06/30/1985 Date Data Arrived at EDR: 08/09/2004 Date Made Active in Reports: 09/17/2004

Number of Days to Update: 39

Source: Environmental Protection Agency

Telephone: 800-424-9346 Last EDR Contact: 06/09/2004 Next Scheduled EDR Contact: N/A

Data Release Frequency: No Update Planned

MO HIST LF: Solid Waste Facility Database List

This database contains detailed information per site. It is no longer maintained by the Department of Natural Resources. For current information on solid waste facilities/landfills see the SWF/LF database.

Date of Government Version: 04/12/2005 Date Data Arrived at EDR: 07/19/2006 Date Made Active in Reports: 08/18/2006

Number of Days to Update: 30

Source: Department of Natural Resources

Telephone: 573-751-5401 Last EDR Contact: 01/12/2009

Next Scheduled EDR Contact: 04/13/2009 Data Release Frequency: No Update Planned

INDIAN ODI: Report on the Status of Open Dumps on Indian Lands

Location of open dumps on Indian land.

Date of Government Version: 12/31/1998 Date Data Arrived at EDR: 12/03/2007 Date Made Active in Reports: 01/24/2008

Number of Days to Update: 52

Source: Environmental Protection Agency

Telephone: 703-308-8245 Last EDR Contact: 08/26/2009

Next Scheduled EDR Contact: 11/23/2009 Data Release Frequency: Varies

## Local Lists of Hazardous waste / Contaminated Sites

US CDL: Clandestine Drug Labs

A listing of clandestine drug lab locations. The U.S. Department of Justice ("the Department") provides this web site as a public service. It contains addresses of some locations where law enforcement agencies reported they found chemicals or other items that indicated the presence of either clandestine drug laboratories or dumpsites. In most cases, the source of the entries is not the Department, and the Department has not verified the entry and does not guarantee its accuracy. Members of the public must verify the accuracy of all entries by, for example, contacting local law enforcement and local health departments.

Date of Government Version: 03/01/2009 Date Data Arrived at EDR: 06/22/2009 Date Made Active in Reports: 09/21/2009

Number of Days to Update: 91

Source: Drug Enforcement Administration

Telephone: 202-307-1000 Last EDR Contact: 03/26/2009

Next Scheduled EDR Contact: 06/22/2009 Data Release Frequency: Quarterly

MO DEL SHWS: Registry Sites Withdrawn or Deleted

A list of sites that were removed from the Registry or for which Registry action was suspended due to cleanup.

Date of Government Version: 06/28/2006 Date Data Arrived at EDR: 06/29/2006 Date Made Active in Reports: 07/18/2006

Number of Days to Update: 19

Source: Department of Natural Resources

Telephone: 573-522-3710 Last EDR Contact: 09/15/2009

Next Scheduled EDR Contact: 12/21/2009 Data Release Frequency: Annually

KS AOCONCERN: Area of Concern

The City of Wichita has taken the lead for the investigation and remediation efforts with the Kansas Department of Health & Environment, Bureau of Remediation. The primary contaminates of concern are chlorinated solvents and their degradation products.

Date of Government Version: N/A Date Data Arrived at EDR: 04/25/2002 Date Made Active in Reports: 06/28/2002 Number of Days to Update: 64

Source: Department of Environmental Health Telephone: 315-268-8351 Last EDR Contact: 03/13/2007 Next Scheduled EDR Contact: N/A Data Release Frequency: No Update Planned

MO CDL: Environmental Emergency Response System

Incidents reported to the Department of Natural Resources where drug lab materials were involved.

Date of Government Version: 07/07/2009 Date Data Arrived at EDR: 07/07/2009 Date Made Active in Reports: 07/30/2009

Number of Days to Update: 23

Source: Department of Natural Resources

Telephone: 573-751-3443 Last EDR Contact: 09/24/2009

Next Scheduled EDR Contact: 01/04/2010 Data Release Frequency: Varies

KS CDL: Clandestine Laboratory Data Clandestine meth lab location

> Date of Government Version: 07/02/2009 Date Data Arrived at EDR: 07/07/2009 Date Made Active in Reports: 07/29/2009

Number of Days to Update: 22

Source: Department of Health and Environment

Telephone: 785-368-7301 Last EDR Contact: 09/08/2009

Next Scheduled EDR Contact: 12/07/2009

Data Release Frequency: Varies

US HIST CDL: National Clandestine Laboratory Register

A listing of clandestine drug lab locations. The U.S. Department of Justice ("the Department") provides this web site as a public service. It contains addresses of some locations where law enforcement agencies reported they found chemicals or other items that indicated the presence of either clandestine drug laboratories or dumpsites. In most cases, the source of the entries is not the Department, and the Department has not verified the entry and does not quarantee its accuracy. Members of the public must verify the accuracy of all entries by, for example, contacting local law enforcement and local health departments.

Date of Government Version: 09/01/2007 Date Data Arrived at EDR: 11/19/2008 Date Made Active in Reports: 03/30/2009

Number of Days to Update: 131

Source: Drug Enforcement Administration

Telephone: 202-307-1000 Last EDR Contact: 03/23/2009

Next Scheduled EDR Contact: 06/22/2009 Data Release Frequency: No Update Planned

## Local Land Records

LIENS 2: CERCLA Lien Information

A Federal CERCLA ('Superfund') lien can exist by operation of law at any site or property at which EPA has spent Superfund monies. These monies are spent to investigate and address releases and threatened releases of contamination. CERCLIS provides information as to the identity of these sites and properties.

Date of Government Version: 08/18/2009 Date Data Arrived at EDR: 08/21/2009 Date Made Active in Reports: 09/21/2009

Number of Days to Update: 31

Source: Environmental Protection Agency

Telephone: 202-564-6023 Last EDR Contact: 08/17/2009

Next Scheduled EDR Contact: 11/16/2009

Data Release Frequency: Varies

LUCIS: Land Use Control Information System

LUCIS contains records of land use control information pertaining to the former Navy Base Realignment and Closure properties.

Date of Government Version: 12/09/2005 Date Data Arrived at EDR: 12/11/2006 Date Made Active in Reports: 01/11/2007

Number of Days to Update: 31

Source: Department of the Navy Telephone: 843-820-7326 Last EDR Contact: 09/08/2009

Next Scheduled EDR Contact: 12/07/2009 Data Release Frequency: Varies

## Records of Emergency Release Reports

HMIRS: Hazardous Materials Information Reporting System

Hazardous Materials Incident Report System. HMIRS contains hazardous material spill incidents reported to DOT.

Date of Government Version: 07/16/2009 Date Data Arrived at EDR: 07/16/2009 Date Made Active in Reports: 09/21/2009

Number of Days to Update: 67

Source: U.S. Department of Transportation

Telephone: 202-366-4555 Last EDR Contact: 09/11/2009

Next Scheduled EDR Contact: 10/12/2009 Data Release Frequency: Annually

MO SPILLS: Environmental Response Tracking Database

Releases of hazardous substances reported to the department's Environmental Emergency Response (EER) section.

Date of Government Version: 07/07/2009 Date Data Arrived at EDR: 07/07/2009 Date Made Active in Reports: 07/30/2009

Number of Days to Update: 23

Source: Department of Natural Resources

Telephone: 573-526-3349 Last EDR Contact: 09/24/2009

Next Scheduled EDR Contact: 01/04/2010 Data Release Frequency: Semi-Annually

KS SPILLS: Kansas Spills Database

All spills reported under the regulatory authority of the Department of Health & Environment and the Kansas Corporation Commission.

Date of Government Version: 06/04/2009 Date Data Arrived at EDR: 06/09/2009 Date Made Active in Reports: 06/18/2009

Number of Days to Update: 9

Source: Department of Health and Environment

Telephone: 785-296-1660 Last EDR Contact: 08/03/2009

Next Scheduled EDR Contact: 11/02/2009 Data Release Frequency: Semi-Annually

# Other Ascertainable Records

RCRA-NonGen: RCRA - Non Generators

RCRAInfo is EPA's comprehensive information system, providing access to data supporting the Resource Conservation and Recovery Act (RCRA) of 1976 and the Hazardous and Solid Waste Amendments (HSWA) of 1984. The database includes selective information on sites which generate, transport, store, treat and/or dispose of hazardous waste as defined by the Resource Conservation and Recovery Act (RCRA). Non-Generators do not presently generate hazardous waste.

Date of Government Version: 11/12/2008 Date Data Arrived at EDR: 11/18/2008 Date Made Active in Reports: 03/16/2009

Number of Days to Update: 118

Source: Environmental Protection Agency

Telephone: 913-551-7003 Last EDR Contact: 09/02/2009

Next Scheduled EDR Contact: 10/19/2009 Data Release Frequency: Varies

DOT OPS: Incident and Accident Data

Department of Transporation, Office of Pipeline Safety Incident and Accident data.

Date of Government Version: 05/14/2008 Date Data Arrived at EDR: 05/28/2008 Date Made Active in Reports: 08/08/2008

Number of Days to Update: 72

Source: Department of Transporation, Office of Pipeline Safety

Telephone: 202-366-4595 Last EDR Contact: 08/27/2009

Next Scheduled EDR Contact: 11/23/2009

Data Release Frequency: Varies

### DOD: Department of Defense Sites

This data set consists of federally owned or administered lands, administered by the Department of Defense, that have any area equal to or greater than 640 acres of the United States, Puerto Rico, and the U.S. Virgin Islands.

Date of Government Version: 12/31/2005 Date Data Arrived at EDR: 11/10/2006 Date Made Active in Reports: 01/11/2007

Number of Days to Update: 62

Source: USGS

Telephone: 703-692-8801 Last EDR Contact: 05/08/2009

Next Scheduled EDR Contact: 08/03/2009 Data Release Frequency: Semi-Annually

#### FUDS: Formerly Used Defense Sites

The listing includes locations of Formerly Used Defense Sites properties where the US Army Corps of Engineers is actively working or will take necessary cleanup actions.

Date of Government Version: 12/31/2007 Date Data Arrived at EDR: 09/05/2008 Date Made Active in Reports: 09/23/2008

Number of Days to Update: 18

Source: U.S. Army Corps of Engineers

Telephone: 202-528-4285 Last EDR Contact: 09/30/2009

Next Scheduled EDR Contact: 12/28/2009 Data Release Frequency: Varies

## CONSENT: Superfund (CERCLA) Consent Decrees

Major legal settlements that establish responsibility and standards for cleanup at NPL (Superfund) sites. Released periodically by United States District Courts after settlement by parties to litigation matters.

Date of Government Version: 04/24/2009 Date Data Arrived at EDR: 05/19/2009 Date Made Active in Reports: 09/21/2009

Number of Days to Update: 125

Source: Department of Justice, Consent Decree Library

Telephone: Varies

Last EDR Contact: 07/20/2009

Next Scheduled EDR Contact: 10/19/2009

Data Release Frequency: Varies

### ROD: Records Of Decision

Record of Decision. ROD documents mandate a permanent remedy at an NPL (Superfund) site containing technical and health information to aid in the cleanup.

Date of Government Version: 04/23/2009 Date Data Arrived at EDR: 04/28/2009 Date Made Active in Reports: 05/19/2009

Number of Days to Update: 21

Source: EPA

Telephone: 703-416-0223 Last EDR Contact: 09/22/2009

Next Scheduled EDR Contact: 12/28/2009 Data Release Frequency: Annually

### UMTRA: Uranium Mill Tailings Sites

Uranium ore was mined by private companies for federal government use in national defense programs. When the mills shut down, large piles of the sand-like material (mill tailings) remain after uranium has been extracted from the ore. Levels of human exposure to radioactive materials from the piles are low; however, in some cases tailings were used as construction materials before the potential health hazards of the tailings were recognized.

Date of Government Version: 01/05/2009 Date Data Arrived at EDR: 05/07/2009 Date Made Active in Reports: 05/08/2009

Number of Days to Update: 1

Source: Department of Energy Telephone: 505-845-0011 Last EDR Contact: 09/14/2009

Next Scheduled EDR Contact: 12/14/2009 Data Release Frequency: Varies

### MINES: Mines Master Index File

Contains all mine identification numbers issued for mines active or opened since 1971. The data also includes violation information.

Date of Government Version: 05/28/2009 Date Data Arrived at EDR: 06/23/2009 Date Made Active in Reports: 09/21/2009

Number of Days to Update: 90

Source: Department of Labor, Mine Safety and Health Administration

Telephone: 303-231-5959 Last EDR Contact: 09/18/2009

Next Scheduled EDR Contact: 12/21/2009 Data Release Frequency: Semi-Annually

TRIS: Toxic Chemical Release Inventory System

Toxic Release Inventory System. TRIS identifies facilities which release toxic chemicals to the air, water and land in reportable quantities under SARA Title III Section 313.

Date of Government Version: 12/31/2007 Date Data Arrived at EDR: 04/09/2009 Date Made Active in Reports: 06/17/2009

Number of Days to Update: 69

Source: EPA

Telephone: 202-566-0250 Last EDR Contact: 09/14/2009

Next Scheduled EDR Contact: 12/14/2009 Data Release Frequency: Annually

TSCA: Toxic Substances Control Act

Toxic Substances Control Act. TSCA identifies manufacturers and importers of chemical substances included on the TSCA Chemical Substance Inventory list. It includes data on the production volume of these substances by plant site.

Date of Government Version: 12/31/2002 Date Data Arrived at EDR: 04/14/2006 Date Made Active in Reports: 05/30/2006

Number of Days to Update: 46

Source: EPA

Telephone: 202-260-5521 Last EDR Contact: 07/14/2009

Next Scheduled EDR Contact: 10/12/2009 Data Release Frequency: Every 4 Years

FTTS: FIFRA/ TSCA Tracking System - FIFRA (Federal Insecticide, Fungicide, & Rodenticide Act)/TSCA (Toxic Substances Control Act) FTTS tracks administrative cases and pesticide enforcement actions and compliance activities related to FIFRA, TSCA and EPCRA (Emergency Planning and Community Right-to-Know Act). To maintain currency, EDR contacts the Agency on a quarterly basis.

Date of Government Version: 04/09/2009 Date Data Arrived at EDR: 04/16/2009 Date Made Active in Reports: 05/11/2009

Number of Days to Update: 25

Source: EPA/Office of Prevention, Pesticides and Toxic Substances

Telephone: 202-566-1667 Last EDR Contact: 09/10/2009

Next Scheduled EDR Contact: 12/14/2009 Data Release Frequency: Quarterly

FTTS INSP: FIFRA/ TSCA Tracking System - FIFRA (Federal Insecticide, Fungicide, & Rodenticide Act)/TSCA (Toxic Substances Control Act)
A listing of FIFRA/TSCA Tracking System (FTTS) inspections and enforcements.

Date of Government Version: 04/09/2009 Date Data Arrived at EDR: 04/16/2009 Date Made Active in Reports: 05/11/2009

Number of Days to Update: 25

Source: EPA

Telephone: 202-566-1667 Last EDR Contact: 09/10/2009

Next Scheduled EDR Contact: 12/14/2009 Data Release Frequency: Quarterly

HIST FTTS: FIFRA/TSCA Tracking System Administrative Case Listing

A complete administrative case listing from the FIFRA/TSCA Tracking System (FTTS) for all ten EPA regions. The information was obtained from the National Compliance Database (NCDB). NCDB supports the implementation of FIFRA (Federal Insecticide, Fungicide, and Rodenticide Act) and TSCA (Toxic Substances Control Act). Some EPA regions are now closing out records. Because of that, and the fact that some EPA regions are not providing EPA Headquarters with updated records, it was decided to create a HIST FTTS database. It included records that may not be included in the newer FTTS database updates. This database is no longer updated.

Date of Government Version: 10/19/2006 Date Data Arrived at EDR: 03/01/2007 Date Made Active in Reports: 04/10/2007

Number of Days to Update: 40

Source: Environmental Protection Agency

Telephone: 202-564-2501 Last EDR Contact: 12/17/2007

Next Scheduled EDR Contact: 03/17/2008 Data Release Frequency: No Update Planned

HIST FTTS INSP: FIFRA/TSCA Tracking System Inspection & Enforcement Case Listing

A complete inspection and enforcement case listing from the FIFRA/TSCA Tracking System (FTTS) for all ten EPA regions. The information was obtained from the National Compliance Database (NCDB). NCDB supports the implementation of FIFRA (Federal Insecticide, Fungicide, and Rodenticide Act) and TSCA (Toxic Substances Control Act). Some EPA regions are now closing out records. Because of that, and the fact that some EPA regions are not providing EPA Headquarters with updated records, it was decided to create a HIST FTTS database. It included records that may not be included in the newer FTTS database updates. This database is no longer updated.

Date of Government Version: 10/19/2006 Date Data Arrived at EDR: 03/01/2007 Date Made Active in Reports: 04/10/2007

Number of Days to Update: 40

Source: Environmental Protection Agency

Telephone: 202-564-2501 Last EDR Contact: 12/17/2008

Next Scheduled EDR Contact: 03/17/2008 Data Release Frequency: No Update Planned

SSTS: Section 7 Tracking Systems

Section 7 of the Federal Insecticide, Fungicide and Rodenticide Act, as amended (92 Stat. 829) requires all registered pesticide-producing establishments to submit a report to the Environmental Protection Agency by March 1st each year. Each establishment must report the types and amounts of pesticides, active ingredients and devices being produced, and those having been produced and sold or distributed in the past year.

Date of Government Version: 12/31/2007 Date Data Arrived at EDR: 05/19/2009 Date Made Active in Reports: 09/21/2009

Number of Days to Update: 125

Source: EPA

Telephone: 202-564-4203 Last EDR Contact: 09/29/2009

Next Scheduled EDR Contact: 01/11/2010 Data Release Frequency: Annually

ICIS: Integrated Compliance Information System

The Integrated Compliance Information System (ICIS) supports the information needs of the national enforcement and compliance program as well as the unique needs of the National Pollutant Discharge Elimination System (NPDES) program.

Date of Government Version: 03/20/2009 Date Data Arrived at EDR: 03/20/2009 Date Made Active in Reports: 05/05/2009

Number of Days to Update: 46

Source: Environmental Protection Agency

Telephone: 202-564-5088 Last EDR Contact: 09/28/2009

Next Scheduled EDR Contact: 01/11/2010 Data Release Frequency: Quarterly

PADS: PCB Activity Database System

PCB Activity Database. PADS Identifies generators, transporters, commercial storers and/or brokers and disposers of PCB's who are required to notify the EPA of such activities.

Date of Government Version: 05/27/2009 Date Data Arrived at EDR: 08/05/2009 Date Made Active in Reports: 09/29/2009

Number of Days to Update: 55

Source: EPA

Telephone: 202-566-0500 Last EDR Contact: 08/05/2009

Next Scheduled EDR Contact: 11/02/2009 Data Release Frequency: Annually

MLTS: Material Licensing Tracking System

MLTS is maintained by the Nuclear Regulatory Commission and contains a list of approximately 8,100 sites which possess or use radioactive materials and which are subject to NRC licensing requirements. To maintain currency, EDR contacts the Agency on a quarterly basis.

Date of Government Version: 07/06/2009 Date Data Arrived at EDR: 07/13/2009 Date Made Active in Reports: 09/21/2009

Number of Days to Update: 70

Source: Nuclear Regulatory Commission

Telephone: 301-415-7169 Last EDR Contact: 09/21/2009

Next Scheduled EDR Contact: 12/28/2009 Data Release Frequency: Quarterly

RADINFO: Radiation Information Database

The Radiation Information Database (RADINFO) contains information about facilities that are regulated by U.S. Environmental Protection Agency (EPA) regulations for radiation and radioactivity.

Date of Government Version: 07/28/2009 Date Data Arrived at EDR: 07/28/2009 Date Made Active in Reports: 09/21/2009

Number of Days to Update: 55

Source: Environmental Protection Agency

Telephone: 202-343-9775 Last EDR Contact: 07/28/2009

Next Scheduled EDR Contact: 10/26/2009 Data Release Frequency: Quarterly

### FINDS: Facility Index System/Facility Registry System

Facility Index System. FINDS contains both facility information and 'pointers' to other sources that contain more detail. EDR includes the following FINDS databases in this report: PCS (Permit Compliance System), AIRS (Aerometric Information Retrieval System), DOCKET (Enforcement Docket used to manage and track information on civil judicial enforcement cases for all environmental statutes), FURS (Federal Underground Injection Control), C-DOCKET (Criminal Docket System used to track criminal enforcement actions for all environmental statutes), FFIS (Federal Facilities Information System), STATE (State Environmental Laws and Statutes), and PADS (PCB Activity Data System).

Date of Government Version: 07/23/2009 Date Data Arrived at EDR: 07/28/2009 Date Made Active in Reports: 09/21/2009

Number of Days to Update: 55

Source: EPA

Telephone: (913) 551-7003 Last EDR Contact: 09/18/2009

Next Scheduled EDR Contact: 12/28/2009 Data Release Frequency: Quarterly

## RAATS: RCRA Administrative Action Tracking System

RCRA Administration Action Tracking System. RAATS contains records based on enforcement actions issued under RCRA pertaining to major violators and includes administrative and civil actions brought by the EPA. For administration actions after September 30, 1995, data entry in the RAATS database was discontinued. EPA will retain a copy of the database for historical records. It was necessary to terminate RAATS because a decrease in agency resources made it impossible to continue to update the information contained in the database.

Date of Government Version: 04/17/1995 Date Data Arrived at EDR: 07/03/1995 Date Made Active in Reports: 08/07/1995

Number of Days to Update: 35

Source: EPA

Telephone: 202-564-4104 Last EDR Contact: 06/02/2008

Next Scheduled EDR Contact: 09/01/2008 Data Release Frequency: No Update Planned

### **BRS: Biennial Reporting System**

The Biennial Reporting System is a national system administered by the EPA that collects data on the generation and management of hazardous waste. BRS captures detailed data from two groups: Large Quantity Generators (LQG) and Treatment, Storage, and Disposal Facilities.

Date of Government Version: 12/31/2007 Date Data Arrived at EDR: 02/19/2009 Date Made Active in Reports: 05/22/2009

Number of Days to Update: 92

Source: EPA/NTIS Telephone: 800-424-9346 Last EDR Contact: 09/09/2009

Next Scheduled EDR Contact: 12/07/2009 Data Release Frequency: Biennially

### MO UIC: Underground Injection Wells Database

A listing of underground injection well locations. The UIC Program is responsible for regulating the construction, operation, permitting, and closure of injection wells that place fluids underground for storage or disposal.

Date of Government Version: 08/25/2009 Date Data Arrived at EDR: 08/26/2009 Date Made Active in Reports: 09/02/2009

Number of Days to Update: 7

Source: Department of Natural Resources

Telephone: 573-368-2183 Last EDR Contact: 08/17/2009

Next Scheduled EDR Contact: 11/16/2009 Data Release Frequency: Varies

# KS UIC: Underground Injection Wells Database Listing

A listing of underground injection wells.

Date of Government Version: 08/21/2009 Date Data Arrived at EDR: 08/21/2009 Date Made Active in Reports: 08/26/2009

Number of Days to Update: 5

Source: Department of Health & Environment

Telephone: 785-296-1367 Last EDR Contact: 08/17/2009

Next Scheduled EDR Contact: 11/16/2009

Data Release Frequency: Varies

### MO DRYCLEANERS: Drycleaners in Missouri Listing

A listing of drycleaner facilities that are potentially eligible for reimbursement of department approved cleanup costs under the Drycleaning Environmental Response Trust Fund.

Date of Government Version: 07/20/2009 Date Data Arrived at EDR: 07/20/2009 Date Made Active in Reports: 07/30/2009

Number of Days to Update: 10

Source: Department of Natural Resources

Telephone: 573-526-8913 Last EDR Contact: 09/23/2009

Next Scheduled EDR Contact: 01/04/2010 Data Release Frequency: Varies

KS DRYCLEANERS: Registered Drycleaning Facilities

A listing of registered drycleaners.

Date of Government Version: 09/16/2009 Date Data Arrived at EDR: 09/16/2009 Date Made Active in Reports: 09/22/2009

Number of Days to Update: 6

Source: Department of Health & Environment

Telephone: 785-291-3250 Last EDR Contact: 09/15/2009

Next Scheduled EDR Contact: 12/21/2009 Data Release Frequency: Varies

MO RRC: Certified Hazardous Waste Resource Recovery Facilities

Facilities that take hazardous waste material, either from on-site or off-site, and make it re-usable.

Date of Government Version: 05/18/2009 Date Data Arrived at EDR: 06/15/2009 Date Made Active in Reports: 07/08/2009

Number of Days to Update: 23

Source: Department of Natural Resources

Telephone: 573-751-3176 Last EDR Contact: 09/08/2009

Next Scheduled EDR Contact: 12/07/2009 Data Release Frequency: Semi-Annually

MO NPDES: Permitted Facility Listing

A listing of permitted facilities from the Water Pollution Branch.

Date of Government Version: 07/29/2009 Date Data Arrived at EDR: 07/30/2009 Date Made Active in Reports: 08/17/2009

Number of Days to Update: 18

Source: Department of Natural Resources

Telephone: 573-751-7023 Last EDR Contact: 07/27/2009

Next Scheduled EDR Contact: 10/26/2009 Data Release Frequency: Varies

MO AIRS: Permit Facility Listing

A listing of Air Pollution Control Program permits.

Date of Government Version: 07/27/2009 Date Data Arrived at EDR: 07/27/2009 Date Made Active in Reports: 08/17/2009

Number of Days to Update: 21

Source: Department of Natural Resources

Telephone: 573-751-4817 Last EDR Contact: 09/23/2009

Next Scheduled EDR Contact: 01/04/2010

Data Release Frequency: Varies

INDIAN RESERV: Indian Reservations

This map layer portrays Indian administered lands of the United States that have any area equal to or greater than 640 acres.

Date of Government Version: 12/31/2005 Date Data Arrived at EDR: 12/08/2006 Date Made Active in Reports: 01/11/2007

Number of Days to Update: 34

Source: USGS

Telephone: 202-208-3710 Last EDR Contact: 05/08/2009

Next Scheduled EDR Contact: 08/03/2009 Data Release Frequency: Semi-Annually

SCRD DRYCLEANERS: State Coalition for Remediation of Drycleaners Listing

The State Coalition for Remediation of Drycleaners was established in 1998, with support from the U.S. EPA Office of Superfund Remediation and Technology Innovation. It is comprised of representatives of states with established drycleaner remediation programs. Currently the member states are Alabama, Connecticut, Florida, Illinois, Kansas, Minnesota, Missouri, North Carolina, Oregon, South Carolina, Tennessee, Texas, and Wisconsin.

Date of Government Version: 06/29/2009 Date Data Arrived at EDR: 06/29/2009 Date Made Active in Reports: 09/21/2009

Number of Days to Update: 84

Source: Environmental Protection Agency

Telephone: 615-532-8599 Last EDR Contact: 09/08/2009

Next Scheduled EDR Contact: 11/09/2009 Data Release Frequency: Varies

MO COAL ASH: Coal Ash Disposal Sites

A listing of power plants with coal ash ponds.

Date of Government Version: 07/24/2009 Date Data Arrived at EDR: 07/31/2009 Date Made Active in Reports: 08/17/2009

Number of Days to Update: 17

Source: Department of Natural Resources

Telephone: 573-526-1825 Last EDR Contact: 06/26/2009

Next Scheduled EDR Contact: 10/26/2009 Data Release Frequency: Varies

PCB TRANSFORMER: PCB Transformer Registration Database

The database of PCB transformer registrations that includes all PCB registration submittals.

Date of Government Version: 01/01/2008 Date Data Arrived at EDR: 02/18/2009 Date Made Active in Reports: 05/29/2009

Number of Days to Update: 100

Source: Environmental Protection Agency

Telephone: 202-566-0517 Last EDR Contact: 08/21/2009

Next Scheduled EDR Contact: 11/16/2009

Data Release Frequency: Varies

KS COAL ASH: Coal Ash Disposal Site Listing A listing of coal combustion waste landfills.

Date of Government Version: 01/20/2009 Date Data Arrived at EDR: 06/26/2009 Date Made Active in Reports: 07/08/2009

Number of Days to Update: 12

Source: Department of Health & Environment

Telephone: 785-296-1600 Last EDR Contact: 08/10/2009

Next Scheduled EDR Contact: 11/09/2009

Data Release Frequency: Varies

FEDLAND: Federal and Indian Lands

Federally and Indian administrated lands of the United States. Lands included are administrated by: Army Corps of Engineers, Bureau of Reclamation, National Wild and Scenic River, National Wildlife Refuge, Public Domain Land, Wilderness, Wilderness Study Area, Wildlife Management Area, Bureau of Indian Affairs, Bureau of Land Management, Department of Justice, Forest Service, Fish and Wildlife Service, National Park Service.

Date of Government Version: 12/31/2005 Date Data Arrived at EDR: 02/06/2006 Date Made Active in Reports: 01/11/2007

Number of Days to Update: 339

Source: U.S. Geological Survey Telephone: 888-275-8747 Last EDR Contact: 05/08/2009

Next Scheduled EDR Contact: 08/03/2009

Data Release Frequency: N/A

# **EDR PROPRIETARY RECORDS**

### **EDR Proprietary Records**

Manufactured Gas Plants: EDR Proprietary Manufactured Gas Plants

The EDR Proprietary Manufactured Gas Plant Database includes records of coal gas plants (manufactured gas plants) compiled by EDR's researchers. Manufactured gas sites were used in the United States from the 1800's to 1950's to produce a gas that could be distributed and used as fuel. These plants used whale oil, rosin, coal, or a mixture of coal, oil, and water that also produced a significant amount of waste. Many of the byproducts of the gas production, such as coal tar (oily waste containing volatile and non-volatile chemicals), sludges, oils and other compounds are potentially hazardous to human health and the environment. The byproduct from this process was frequently disposed of directly at the plant site and can remain or spread slowly, serving as a continuous source of soil and groundwater contamination.

Date of Government Version: N/A
Date Data Arrived at EDR: N/A
Date Made Active in Reports: N/A

Number of Days to Update: N/A

Source: EDR, Inc. Telephone: N/A Last EDR Contact: N/A

Next Scheduled EDR Contact: N/A

Data Release Frequency: No Update Planned

## OTHER DATABASE(S)

Depending on the geographic area covered by this report, the data provided in these specialty databases may or may not be complete. For example, the existence of wetlands information data in a specific report does not mean that all wetlands in the area covered by the report are included. Moreover, the absence of any reported wetlands information does not necessarily mean that wetlands do not exist in the area covered by the report.

CT MANIFEST: Hazardous Waste Manifest Data

Facility and manifest data. Manifest is a document that lists and tracks hazardous waste from the generator through transporters to a tsd facility.

Date of Government Version: 12/31/2007 Date Data Arrived at EDR: 08/26/2009 Date Made Active in Reports: 09/11/2009

Number of Days to Update: 16

Source: Department of Environmental Protection

Telephone: 860-424-3375 Last EDR Contact: 09/09/2009

Next Scheduled EDR Contact: 12/07/2009 Data Release Frequency: Annually

NY MANIFEST: Facility and Manifest Data

Manifest is a document that lists and tracks hazardous waste from the generator through transporters to a TSD

facility.

Date of Government Version: 07/28/2009 Date Data Arrived at EDR: 08/27/2009 Date Made Active in Reports: 09/21/2009

Number of Days to Update: 25

Source: Department of Environmental Conservation

Telephone: 518-402-8651 Last EDR Contact: 08/27/2009

Next Scheduled EDR Contact: 11/23/2009 Data Release Frequency: Annually

PA MANIFEST: Manifest Information

Hazardous waste manifest information.

Date of Government Version: 12/31/2007 Date Data Arrived at EDR: 09/11/2008 Date Made Active in Reports: 10/02/2008

Number of Days to Update: 21

Source: Department of Environmental Protection

Telephone: N/A

Last EDR Contact: 09/08/2009

Next Scheduled EDR Contact: 12/07/2009 Data Release Frequency: Annually

RI MANIFEST: Manifest information

Hazardous waste manifest information

Date of Government Version: 06/01/2009 Date Data Arrived at EDR: 06/12/2009 Date Made Active in Reports: 06/29/2009

Number of Days to Update: 17

Source: Department of Environmental Management

Telephone: 401-222-2797 Last EDR Contact: 09/14/2009

Next Scheduled EDR Contact: 12/14/2009 Data Release Frequency: Annually

WI MANIFEST: Manifest Information

Hazardous waste manifest information.

Date of Government Version: 12/31/2008 Date Data Arrived at EDR: 07/17/2009 Date Made Active in Reports: 08/10/2009

Number of Days to Update: 24

Source: Department of Natural Resources

Telephone: N/A

Last EDR Contact: 09/24/2009

Next Scheduled EDR Contact: 01/04/2010 Data Release Frequency: Annually

Oil/Gas Pipelines: This data was obtained by EDR from the USGS in 1994. It is referred to by USGS as GeoData Digital Line Graphs from 1:100,000-Scale Maps. It was extracted from the transportation category including some oil, but primarily gas pipelines.

Electric Power Transmission Line Data

Source: PennWell Corporation Telephone: (800) 823-6277

This map includes information copyrighted by PennWell Corporation. This information is provided on a best effort basis and PennWell Corporation does not guarantee its accuracy nor warrant its fitness for any particular purpose. Such information has been reprinted with the permission of PennWell.

Sensitive Receptors: There are individuals deemed sensitive receptors due to their fragile immune systems and special sensitivity to environmental discharges. These sensitive receptors typically include the elderly, the sick, and children. While the location of all sensitive receptors cannot be determined, EDR indicates those buildings and facilities - schools, daycares, hospitals, medical centers, and nursing homes - where individuals who are sensitive receptors are likely to be located.

#### AHA Hospitals:

Source: American Hospital Association, Inc.

Telephone: 312-280-5991

The database includes a listing of hospitals based on the American Hospital Association's annual survey of hospitals.

Medical Centers: Provider of Services Listing

Source: Centers for Medicare & Medicaid Services

Telephone: 410-786-3000

A listing of hospitals with Medicare provider number, produced by Centers of Medicare & Medicaid Services,

a federal agency within the U.S. Department of Health and Human Services.

Nursing Homes

Source: National Institutes of Health

Telephone: 301-594-6248

Information on Medicare and Medicaid certified nursing homes in the United States.

**Public Schools** 

Source: National Center for Education Statistics

Telephone: 202-502-7300

The National Center for Education Statistics' primary database on elementary

and secondary public education in the United States. It is a comprehensive, annual, national statistical database of all public elementary and secondary schools and school districts, which contains data that are comparable across all states.

Private Schools

Source: National Center for Education Statistics

Telephone: 202-502-7300

The National Center for Education Statistics' primary database on private school locations in the United States.

Daycare Centers: Licensed Child Care Facilities Source: Department of Health & Senior Services

Telephone: 573-751-2450

Flood Zone Data: This data, available in select counties across the country, was obtained by EDR in 1999 from the Federal Emergency Management Agency (FEMA). Data depicts 100-year and 500-year flood zones as defined by FEMA.

NWI: National Wetlands Inventory. This data, available in select counties across the country, was obtained by EDR in 2002 and 2005 from the U.S. Fish and Wildlife Service.

## STREET AND ADDRESS INFORMATION

© 2009 Tele Atlas North America, Inc. All rights reserved. This material is proprietary and the subject of copyright protection and other intellectual property rights owned by or licensed to Tele Atlas North America, Inc. The use of this material is subject to the terms of a license agreement. You will be held liable for any unauthorized copying or disclosure of this material.

# **GEOCHECK®-PHYSICAL SETTING SOURCE ADDENDUM**

#### **TARGET PROPERTY ADDRESS**

WEST HIGH COMPLEX 1829 MADISON AVENUE KANSAS CITY, MO 64108

## **TARGET PROPERTY COORDINATES**

Latitude (North): 39.09100 - 39° 5' 27.6" Longitude (West): 94.5946 - 94° 35' 40.5"

Universal Tranverse Mercator: Zone 15 UTM X (Meters): 362090.6 UTM Y (Meters): 4327877.0

Elevation: 895 ft. above sea level

## **USGS TOPOGRAPHIC MAP**

Target Property Map: 39094-A5 KANSAS CITY, MO

Most Recent Revision: 1996

EDR's GeoCheck Physical Setting Source Addendum is provided to assist the environmental professional in forming an opinion about the impact of potential contaminant migration.

Assessment of the impact of contaminant migration generally has two principle investigative components:

- 1. Groundwater flow direction, and
- 2. Groundwater flow velocity.

Groundwater flow direction may be impacted by surface topography, hydrology, hydrogeology, characteristics of the soil, and nearby wells. Groundwater flow velocity is generally impacted by the nature of the geologic strata.

# **GEOCHECK® - PHYSICAL SETTING SOURCE SUMMARY**

# **GROUNDWATER FLOW DIRECTION INFORMATION**

Groundwater flow direction for a particular site is best determined by a qualified environmental professional using site-specific well data. If such data is not reasonably ascertainable, it may be necessary to rely on other sources of information, such as surface topographic information, hydrologic information, hydrogeologic data collected on nearby properties, and regional groundwater flow information (from deep aquifers).

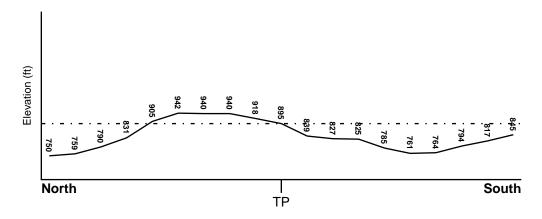
## **TOPOGRAPHIC INFORMATION**

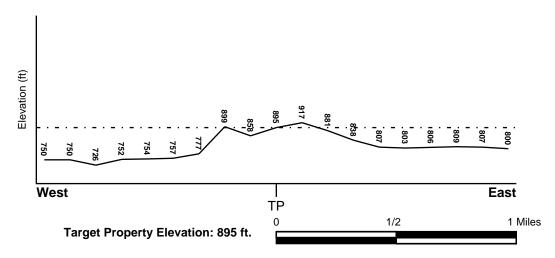
Surface topography may be indicative of the direction of surficial groundwater flow. This information can be used to assist the environmental professional in forming an opinion about the impact of nearby contaminated properties or, should contamination exist on the target property, what downgradient sites might be impacted.

### TARGET PROPERTY TOPOGRAPHY

General Topographic Gradient: General SSE

### SURROUNDING TOPOGRAPHY: ELEVATION PROFILES





Source: Topography has been determined from the USGS 7.5' Digital Elevation Model and should be evaluated on a relative (not an absolute) basis. Relative elevation information between sites of close proximity should be field verified.

# **GEOCHECK® - PHYSICAL SETTING SOURCE SUMMARY**

## HYDROLOGIC INFORMATION

Surface water can act as a hydrologic barrier to groundwater flow. Such hydrologic information can be used to assist the environmental professional in forming an opinion about the impact of nearby contaminated properties or, should contamination exist on the target property, what downgradient sites might be impacted.

Refer to the Physical Setting Source Map following this summary for hydrologic information (major waterways and bodies of water).

**FEMA FLOOD ZONE** 

FEMA Flood

Target Property County JACKSON, MO

Electronic Data
YES - refer to the Overview Map and Detail Map

Flood Plain Panel at Target Property:

2901730090B

Additional Panels in search area:

Not Reported

NATIONAL WETLAND INVENTORY

NWI Electronic

**NWI Quad at Target Property** 

Data Coverage

KANSAS CITY

YES - refer to the Overview Map and Detail Map

## **HYDROGEOLOGIC INFORMATION**

Hydrogeologic information obtained by installation of wells on a specific site can often be an indicator of groundwater flow direction in the immediate area. Such hydrogeologic information can be used to assist the environmental professional in forming an opinion about the impact of nearby contaminated properties or, should contamination exist on the target property, what downgradient sites might be impacted.

## **AQUIFLOW**®

Search Radius: 1.000 Mile.

EDR has developed the AQUIFLOW Information System to provide data on the general direction of groundwater flow at specific points. EDR has reviewed reports submitted by environmental professionals to regulatory authorities at select sites and has extracted the date of the report, groundwater flow direction as determined hydrogeologically, and the depth to water table.

MAP ID Not Reported LOCATION FROM TP GENERAL DIRECTION GROUNDWATER FLOW

#### **GROUNDWATER FLOW VELOCITY INFORMATION**

Groundwater flow velocity information for a particular site is best determined by a qualified environmental professional using site specific geologic and soil strata data. If such data are not reasonably ascertainable, it may be necessary to rely on other sources of information, including geologic age identification, rock stratigraphic unit and soil characteristics data collected on nearby properties and regional soil information. In general, contaminant plumes move more quickly through sandy-gravelly types of soils than silty-clayey types of soils.

#### GEOLOGIC INFORMATION IN GENERAL AREA OF TARGET PROPERTY

Geologic information can be used by the environmental professional in forming an opinion about the relative speed at which contaminant migration may be occurring.

#### **ROCK STRATIGRAPHIC UNIT**

#### **GEOLOGIC AGE IDENTIFICATION**

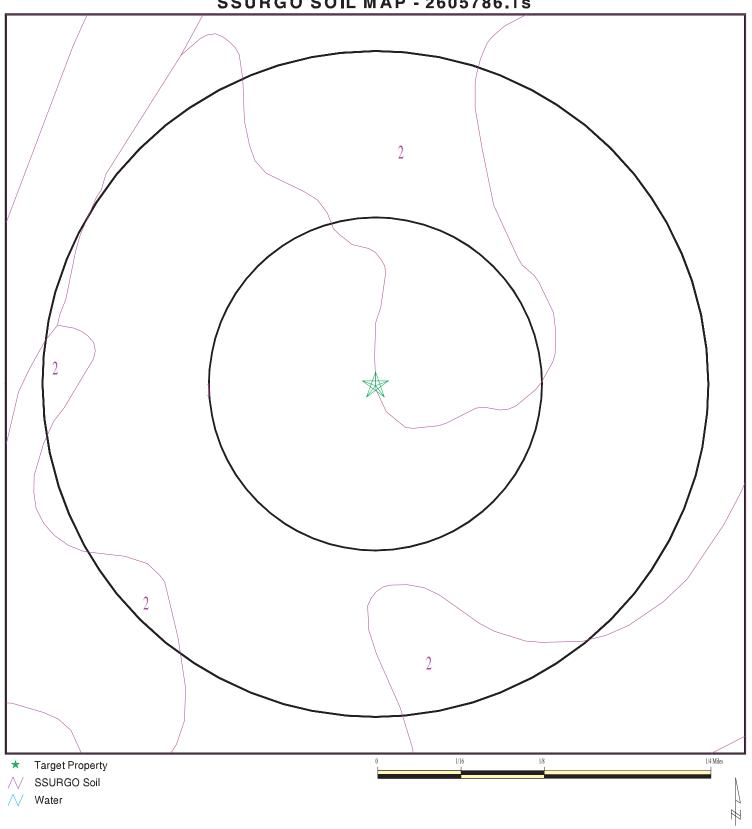
Era: Paleozoic Category: Stratifed Sequence

System: Pennsylvanian Series: Missourian Series

Code: PP3 (decoded above as Era, System & Series)

Geologic Age and Rock Stratigraphic Unit Source: P.G. Schruben, R.E. Arndt and W.J. Bawiec, Geology of the Conterminous U.S. at 1:2,500,000 Scale - a digital representation of the 1974 P.B. King and H.M. Beikman Map, USGS Digital Data Series DDS - 11 (1994).

# **SSURGO SOIL MAP - 2605786.1s**



SITE NAME: West High Complex ADDRESS: 1829 Madison Avenue Kansas City MO 64108 LAT/LONG:

39.0910 / 94.5946

CLIENT: Tetra Tech EMI CONTACT: Rachel Treanor Norto INQUIRY#: 2605786.1s

October 02, 2009 4:53 pm DATE:

#### DOMINANT SOIL COMPOSITION IN GENERAL AREA OF TARGET PROPERTY

> 0 inches

The U.S. Department of Agriculture's (USDA) Soil Conservation Service (SCS) leads the National Cooperative Soil Survey (NCSS) and is responsible for collecting, storing, maintaining and distributing soil survey information for privately owned lands in the United States. A soil map in a soil survey is a representation of soil patterns in a landscape. The following information is based on Soil Conservation Service SSURGO data.

Soil Map ID: 1

Soil Component Name: Urban land

Soil Surface Texture:

Hydrologic Group: Not reported

Soil Drainage Class: Hydric Status: Not hydric

Depth to Watertable Min:

Corrosion Potential - Uncoated Steel: Not Reported

Depth to Bedrock Min: > 0 inches

| Soil Layer Information |          |          |                    |              |                |              |                    |
|------------------------|----------|----------|--------------------|--------------|----------------|--------------|--------------------|
| Boundary Cla           |          |          |                    |              | Classification |              |                    |
| Layer                  | Upper    | Lower    | Soil Texture Class | AASHTO Group | Unified Soil   |              | Soil Reaction (pH) |
| 1                      | 0 inches | 5 inches |                    | Not reported | Not reported   | Max:<br>Min: | Max: Min:          |

Soil Map ID: 2

Soil Component Name: Urban land

Soil Surface Texture:

Hydrologic Group: Not reported

Soil Drainage Class: Hydric Status: Not hydric

Corrosion Potential - Uncoated Steel: Not Reported

Depth to Bedrock Min: > 0 inches

Depth to Watertable Min: > 0 inches

|       | Soil Layer Information                      |          |                    |              |              |              |                    |  |
|-------|---|----------|--------------------|--------------|--------------|--------------|--------------------|--|
|       | Boundary Classification Saturated hydraulic |          |                    |              |              |              |                    |  |
| Layer | Upper                                       | Lower    | Soil Texture Class | AASHTO Group | Unified Soil |              | Soil Reaction (pH) |  |
| 1     | 0 inches                                    | 5 inches |                    | Not reported | Not reported | Max:<br>Min: | Max: Min:          |  |

Soil Map ID: 3

Soil Component Name: Snead

Soil Surface Texture: flaggy silty clay loam

Hydrologic Group: Class D - Very slow infiltration rates. Soils are clayey, have a high

water table, or are shallow to an impervious layer.

Soil Drainage Class: Moderately well drained

Hydric Status: Not hydric

Corrosion Potential - Uncoated Steel: High

Depth to Bedrock Min: > 0 inches

Depth to Watertable Min: > 76 inches

| Soil Layer Information |           |           |                           |   |              |                             |                    |
|------------------------|-----------|-----------|---------------------------|---|--------------|-----------------------------|--------------------|
|                        | Boundary  |           |                           | Classification  |              | Saturated hydraulic         |                    |
| Layer                  | Upper     | Lower     | Soil Texture Class        | AASHTO Group  | Unified Soil | conductivity<br>micro m/sec | Soil Reaction (pH) |
| 1                      | 0 inches  | 11 inches | flaggy silty<br>clay loam | Silt-Clay<br>Materials (more<br>than 35 pct.<br>passing No.<br>200), Clayey<br>Soils. | Not reported | Max: 0.11<br>Min: 0         | Max: Min:          |
| 2                      | 11 inches | 40 inches | silty clay                | Silt-Clay<br>Materials (more<br>than 35 pct.<br>passing No.<br>200), Clayey<br>Soils. | Not reported | Max: 0.11<br>Min: 0         | Max: Min:          |
| 3                      | 40 inches | 50 inches | bedrock                   | Silt-Clay<br>Materials (more<br>than 35 pct.<br>passing No.<br>200), Clayey<br>Soils. | Not reported | Max: 0.11<br>Min: 0         | Max: Min:          |

## **LOCAL / REGIONAL WATER AGENCY RECORDS**

EDR Local/Regional Water Agency records provide water well information to assist the environmental professional in assessing sources that may impact ground water flow direction, and in forming an opinion about the impact of contaminant migration on nearby drinking water wells.

#### WELL SEARCH DISTANCE INFORMATION

DATABASE SEARCH DISTANCE (miles)

Federal USGS 1.000

Federal FRDS PWS Nearest PWS within 1 mile

State Database 1.000

#### FEDERAL USGS WELL INFORMATION

| MAP ID | WELL ID                 | LOCATION<br>FROM TP  |
|--------|-------------------------|----------------------|
| 1      | <del>USGS2626</del> 861 | 1/4 - 1/2 Mile North |
| A2     | USGS2626869             | 1/4 - 1/2 Mile NNW   |
| A3     | USGS2626870             | 1/4 - 1/2 Mile NNW   |
| A4     | USGS2626871             | 1/4 - 1/2 Mile NNW   |
| 5      | USGS2626875             | 1/4 - 1/2 Mile NNW   |
| B6     | USGS2626883             | 1/2 - 1 Mile NNW     |
| B7     | USGS2626890             | 1/2 - 1 Mile NNW     |
| C8     | USGS2626893             | 1/2 - 1 Mile NW      |
| C9     | USGS2626681             | 1/2 - 1 Mile NW      |
| D10    | USGS2626686             | 1/2 - 1 Mile NW      |
| E11    | USGS2626827             | 1/2 - 1 Mile West    |
| 12     | USGS2626746             | 1/2 - 1 Mile North   |
| E13    | USGS2626828             | 1/2 - 1 Mile WNW     |
| F14    | USGS2626833             | 1/2 - 1 Mile WNW     |
| D15    | USGS2626693             | 1/2 - 1 Mile NW      |
| F16    | USGS2626839             | 1/2 - 1 Mile WNW     |
| G17    | USGS2626694             | 1/2 - 1 Mile NW      |
| G18    | USGS2626695             | 1/2 - 1 Mile NW      |
| F19    | USGS2626842             | 1/2 - 1 Mile WNW     |
| H20    | USGS2626813             | 1/2 - 1 Mile West    |
| H21    | USGS2626805             | 1/2 - 1 Mile West    |
| 122    | USGS2626850             | 1/2 - 1 Mile WNW     |
| H23    | USGS2626803             | 1/2 - 1 Mile West    |
| H24    | USGS2626801             | 1/2 - 1 Mile West    |
| J25    | USGS2626795             | 1/2 - 1 Mile West    |
| J26    | USGS2626789             | 1/2 - 1 Mile West    |
| K27    | USGS2626696             | 1/2 - 1 Mile NW      |
| J28    | USGS2626990             | 1/2 - 1 Mile WSW     |
| K29    | USGS2626697             | 1/2 - 1 Mile NW      |
| K30    | USGS2626708             | 1/2 - 1 Mile NW      |
| L31    | USGS2626974             | 1/2 - 1 Mile WSW     |
| 132    | USGS2626856             | 1/2 - 1 Mile WNW     |
| M33    | USGS2626859             | 1/2 - 1 Mile WNW     |
| N34    | USGS2626687             | 1/2 - 1 Mile NW      |
| M35    | USGS2626862             | 1/2 - 1 Mile WNW     |
| L36    | USGS2626964             | 1/2 - 1 Mile WSW     |

## FEDERAL USGS WELL INFORMATION

| MAP ID | WELL ID     | LOCATION<br>FROM TP |
|--------|-------------|---------------------|
| O37    | USGS2626913 | 1/2 - 1 Mile WSW    |
| M38    | USGS2626876 | 1/2 - 1 Mile WNW    |
| P39    | USGS2626962 | 1/2 - 1 Mile WSW    |
| O40    | USGS2626909 | 1/2 - 1 Mile WSW    |
| N41    | USGS2626699 | 1/2 - 1 Mile NW     |
| N42    | USGS2626698 | 1/2 - 1 Mile NW     |
| O43    | USGS2626906 | 1/2 - 1 Mile WSW    |
| P44    | USGS2626950 | 1/2 - 1 Mile WSW    |
| 45     | USGS2626891 | 1/2 - 1 Mile WNW    |

#### FEDERAL FRDS PUBLIC WATER SUPPLY SYSTEM INFORMATION

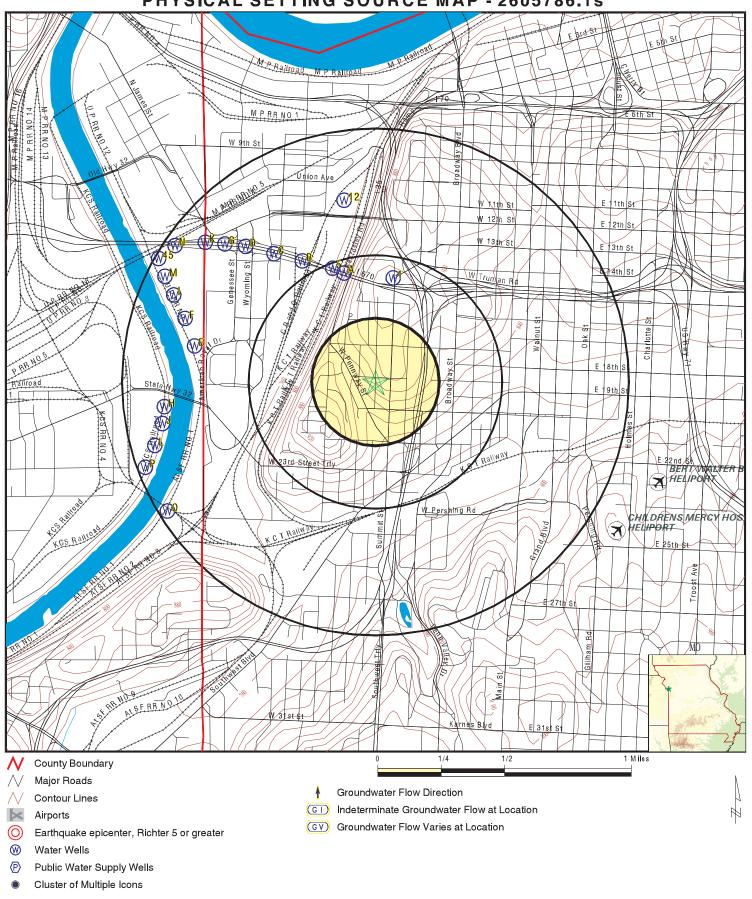
|                     |         | LOCATION |
|---------------------|---------|----------|
| MAP ID              | WELL ID | FROM TP  |
| No PWS System Found |         |          |

Note: PWS System location is not always the same as well location.

#### STATE DATABASE WELL INFORMATION

|                |         | LOCATION |
|----------------|---------|----------|
| MAP ID         | WELL ID | FROM TP  |
| No Wells Found |         |          |

# PHYSICAL SETTING SOURCE MAP - 2605786.1s



SITE NAME: West High Complex ADDRESS: 1829 Madison Avenue Kansas City MO 64108 LAT/LONG: 39.0910 / 94.5946 CLIENT: Tetra Tech EMI
CONTACT: Rachel Treanor Norto
INQUIRY#: 2605786.1s

DATE: October 02, 2009 4:53 pm

Map ID Direction Distance

Database EDR ID Number Elevation

North 1/4 - 1/2 Mile **FED USGS** USGS2626861

Higher

Agency cd: **USGS** Site no: 390549094353501

T49N R33W 06DAC Site name:

390549 Latitude: EDR Site id: USGS2626861 Longitude: 0943535 Dec lat: 39.09694887 Dec Ion: -94.59328942 Coor meth: Μ Coor accr: S Latlong datum: NAD27 Dec latlong datum: NAD83 District: 29 095

County: State: SWNESES06 T49N R33W 5 Country: US Land net:

KANSAS CITY Location map: Map scale: 24000

956.0 Altitude:

Altitude method: Level or other surveying method

29

Altitude accuracy: 0.1

Altitude datum: National Geodetic Vertical Datum of 1929

Hydrologic: Lower Kansas. Kansas, Missouri. Area = 1640 sq.mi.

Topographic: Flood plain

Site type: Ground-water other than Spring Date construction: Not Reported

Date inventoried: Not Reported Mean greenwich time offset: CST

Local standard time flag:

Type of ground water site: Test hole, not completed as a well

Not Reported Aquifer Type: Aquifer: Not Reported

Well depth: Not Reported Hole depth: 34

Source of depth data: Not Reported Project number: 452908100

Daily flow data begin date: Not Reported Real time data flag: Not Reported Daily flow data end date: Not Reported Daily flow data count: Not Reported Peak flow data begin date: Not Reported Peak flow data end date: Not Reported Peak flow data count: Not Reported Water quality data begin date: Not Reported Water quality data end date:Not Reported Water quality data count: Not Reported Ground water data begin date: Not Reported Ground water data end date: Not Reported

Ground water data count: Not Reported

Ground-water levels, Number of Measurements: 0

NNW 1/4 - 1/2 Mile Lower

**USGS** Site no: 390550094354601 Agency cd:

T49N R33W 06DBC5 Site name:

Latitude: 390550 EDR Site id: USGS2626869 Longitude: 0943546 Dec lat: 39.09722664 М

-94.59634506 Dec Ion: Coor meth: NAD27 Coor accr: S Latlong datum: NAD83 District: Dec latlong datum: 29 State: 29 County: 095

SWNWSES06 T49N R33W 5 Country: US Land net:

KANSAS CITY Location map: Map scale: 24000

**FED USGS** 

USGS2626869

Altitude: 854.6

Altitude method: Level or other surveying method

Altitude accuracy: 0.1

Altitude datum: National Geodetic Vertical Datum of 1929

Hydrologic: Lower Kansas, Missouri. Area = 1640 sq.mi.

Topographic: Flood plain

Site type: Ground-water other than Spring Date construction: Not Reported

Date inventoried: Not Reported Mean greenwich time offset: CST

Local standard time flag: Y

Type of ground water site: Test hole, not completed as a well

Aquifer Type: Not Reported Aquifer: Not Reported

Well depth: Not Reported Hole depth: 11.4

Source of depth data: Not Reported Project number: 452908100

Real time data flag: Not Reported Daily flow data begin date: Not Reported Daily flow data end date: Not Reported Daily flow data count: Not Reported Not Reported Peak flow data begin date: Not Reported Peak flow data end date: Peak flow data count: Not Reported Water quality data begin date: Not Reported Water quality data end date: Not Reported Water quality data count: Not Reported Ground water data end date: Not Reported Ground water data begin date: Not Reported

Ground water data count: Not Reported

Ground-water levels, Number of Measurements: 0

A3
NNW
FED USGS USGS2626870

1/4 - 1/2 Mile Lower

Agency cd: USGS Site no: 390550094354801

Site name: T49N R33W 06DBC2

EDR Site id: USGS2626870 Latitude: 390550 0943548 Longitude: Dec lat: 39.09722664 Dec Ion: -94.59690063 Coor meth: Μ Coor accr: S Latlong datum: NAD27

Dec latlong datum: NAD83 District: 29
State: 29 County: 095

Country: US Land net: SWNWSES06 T49N R33W 5

Location map: KANSAS CITY Map scale: 24000

Altitude: 772.0

Altitude method: Level or other surveying method

Altitude accuracy: 0.1

Altitude datum: National Geodetic Vertical Datum of 1929

Hydrologic: Lower Kansas, Missouri. Area = 1640 sq.mi.

Topographic: Flood plain

Site type: Ground-water other than Spring Date construction: Not Reported

Date inventoried: Not Reported Mean greenwich time offset: CST

Local standard time flag: Y

Type of ground water site: Test hole, not completed as a well

Aquifer Type: Not Reported

Aquifer: Not Reported

Well depth: Not Reported Hole depth: 9.4

Source of depth data: Not Reported

Project number: 452908100
Real time data flag: Not Reported

Real time data flag: Not Reported Daily flow data begin date: Not Reported Daily flow data end date: Not Reported Daily flow data count: Not Reported Peak flow data begin date: Not Reported Peak flow data end date: Not Reported

Peak flow data count:Not ReportedWater quality data begin date:Not ReportedWater quality data end date:Not ReportedWater quality data count:Not ReportedGround water data begin date: Not ReportedGround water data end date:Not Reported

Ground water data count: Not Reported

Ground-water levels, Number of Measurements: 0

A4
NNW
FED USGS USGS2626871
1/4 - 1/2 Mile

1/4 - 1/2 Mile Lower

Agency cd: USGS Site no: 390550094355001

Site name: T49N R33W 06DBC3

 Latitude:
 390550
 EDR Site id:
 USGS2626871

 Longitude:
 0943550
 Dec lat:
 39.09722664

 Dec Ion:
 -94.5974562
 Coor meth:
 M

 Coor accr:
 S
 Latlong datum:
 NAD27

 Dec latlong datum:
 NAD83
 District:
 29

 State:
 29
 County:
 095

Country: US Land net: SWNWSES06 T49N R33W 5

Location map: KANSAS CITY Map scale: 24000

Altitude: 749.6

Altitude method: Level or other surveying method

Altitude accuracy: 0.1

Altitude datum: National Geodetic Vertical Datum of 1929

Hydrologic: Lower Kansas, Missouri. Area = 1640 sq.mi.

Topographic: Flood plain

Site type: Ground-water other than Spring Date construction: Not Reported

Date inventoried: Not Reported Mean greenwich time offset: CST

Local standard time flag: Y

Type of ground water site: Test hole, not completed as a well

Aquifer Type: Not Reported

Aquifer: Not Reported

Well depth: Not Reported Hole depth: 23

Source of depth data: Not Reported Project number: 452908100

Real time data flag: Not Reported Daily flow data begin date: Not Reported Daily flow data end date: Not Reported Daily flow data count: Not Reported Peak flow data begin date: Not Reported Peak flow data end date: Not Reported Peak flow data count: Not Reported Water quality data begin date: Not Reported Water quality data end date:Not Reported Water quality data count: Not Reported Ground water data begin date: Not Reported Ground water data end date: Not Reported

Ground water data count: Not Reported

Ground-water levels, Number of Measurements: 0

NNW 1/4 - 1/2 Mile Lower FED USGS USGS2626875

Agency cd: USGS Site no: 390551094355101

Site name: T49N R33W 06DBC4

 Latitude:
 390551
 EDR Site id:
 USGS2626875

 Longitude:
 0943551
 Dec lat:
 39.09750441

 Dec Ion:
 -94.59773399
 Coor meth:
 M

 Coor accr:
 S
 Latlong datum:
 NAD27

 Dec latlong datum:
 NAD83
 District:
 29

 State:
 29
 County:
 095

Country: US Land net: SWNWSES06 T49N R33W 5

Location map: KANSAS CITY Map scale: 24000

Altitude: 749.0

Altitude method: Level or other surveying method

Altitude accuracy: 0.1

Altitude datum: National Geodetic Vertical Datum of 1929

Hydrologic: Lower Kansas, Missouri. Area = 1640 sq.mi.

Topographic: Flood plain

Site type: Ground-water other than Spring Date construction: Not Reported

Date inventoried: Not Reported Mean greenwich time offset: CST

Local standard time flag:

Type of ground water site: Test hole, not completed as a well

Aquifer Type: Not Reported

Aquifer: Not Reported

Well depth: Not Reported Hole depth: 56

Source of depth data: Not Reported Project number: 452908100

Real time data flag: Not Reported Daily flow data begin date: Not Reported Daily flow data end date: Not Reported Daily flow data count: Not Reported Peak flow data begin date: Not Reported Peak flow data end date: Not Reported Peak flow data count: Not Reported Water quality data begin date: Not Reported Water quality data end date:Not Reported Water quality data count: Not Reported Ground water data begin date: Not Reported Ground water data end date: Not Reported

Ground water data count: Not Reported

Ground-water levels, Number of Measurements: 0

B6 NNW FED USGS USGS2626883

1/2 - 1 Mile Lower

Agency cd: USGS Site no: 390552094355701

Site name: T49N R33W 06CAD

 Latitude:
 390552
 EDR Site id:
 USGS2626883

 Longitude:
 0943557
 Dec lat:
 39.09778219

Dec Ion: -94.5994007 Coor meth: M Coor accr: S Latlong datum: NAD27 Dec latlong datum: NAD83 29 District: 209 County: State: 20

Country: US Land net: SENESWS06 T49N R33W 5

Location map: KANSAS CITY Map scale: 24000

Altitude: 750.2

Altitude method: Level or other surveying method

Altitude accuracy: 0.1

Altitude datum: National Geodetic Vertical Datum of 1929

Hydrologic: Lower Kansas, Missouri. Area = 1640 sq.mi.

Topographic: Flood plain

Site type: Ground-water other than Spring Date construction: Not Reported

Date inventoried: Not Reported Mean greenwich time offset: CST

Local standard time flag: Y

Type of ground water site: Test hole, not completed as a well

Aquifer Type: Not Reported Aquifer: Not Reported

Well depth: Not Reported Hole depth: 67.2

Source of depth data: Not Reported Project number: 452908100

Real time data flag: Not Reported Daily flow data begin date: Not Reported Daily flow data end date: Not Reported Daily flow data count: Not Reported Peak flow data begin date: Peak flow data end date: Not Reported Not Reported Peak flow data count: Not Reported Water quality data begin date: Not Reported Water quality data end date:Not Reported Water quality data count: Not Reported Ground water data begin date: Not Reported Ground water data end date: Not Reported

Ground water data count: Not Reported

Ground-water levels, Number of Measurements: 0

B7
NNW
FED USGS USGS2626890
1/2 - 1 Mile

Lower

Agency cd: USGS Site no: 390553094360101

Site name: T49N R33W 06CAC4

 Latitude:
 390553
 EDR Site id:
 USGS2626890

 Longitude:
 0943601
 Dec lat:
 39.09805996

Dec Ion: -94.60051184 Coor meth: Μ S NAD27 Coor accr: Latlong datum: Dec latlong datum: NAD83 District: 29 State: 20 County: 209

Country: US Land net: SWNESWS06 T49N R33W 5

Location map: KANSAS CITY Map scale: 24000

Altitude: 748.7

Altitude method: Level or other surveying method

Altitude accuracy: 0.1

Altitude datum: National Geodetic Vertical Datum of 1929

Hydrologic: Lower Kansas. Kansas, Missouri. Area = 1640 sq.mi.

Topographic: Flood plain

Site type: Ground-water other than Spring Date construction: Not Reported

Date inventoried: Not Reported Mean greenwich time offset: CST

Local standard time flag: Y

Type of ground water site: Test hole, not completed as a well

Aquifer Type: Not Reported

Aquifer: Not Reported

Well depth: Not Reported Hole depth: 62.5

Source of depth data: Not Reported

Project number: 452908100

Not Reported Real time data flag: Not Reported Daily flow data begin date: Daily flow data end date: Not Reported Daily flow data count: Not Reported Peak flow data begin date: Not Reported Peak flow data end date: Not Reported Peak flow data count: Not Reported Water quality data begin date: Not Reported Water quality data end date: Not Reported Water quality data count: Not Reported Ground water data begin date: Not Reported Ground water data end date: Not Reported

Ground water data count: Not Reported

Ground-water levels, Number of Measurements: 0

Map ID Direction Distance

Elevation Database EDR ID Number

C8 NW FED USGS USGS2626893

1/2 - 1 Mile Lower

Agency cd: USGS Site no: 390554094360501

Site name: T49N R33W 06CAC2

Latitude: 390554 EDR Site id: USGS2626893 Longitude: 0943605 Dec lat: 39.09833773 Dec Ion: -94.60162299 Coor meth: Μ Coor accr: S Latlong datum: NAD27

Coor accr:SLatlong datum:NAD2Dec latlong datum:NAD83District:29State:20County:209

Country: US Land net: SWNESWS06 T49N R33W 5

Location map: KANSAS CITY Map scale: 24000

Altitude: 747.7

Altitude method: Level or other surveying method

Altitude accuracy: 0.1

Altitude datum: National Geodetic Vertical Datum of 1929

Hydrologic: Lower Kansas, Missouri. Area = 1640 sq.mi.

Topographic: Flood plain

Site type: Ground-water other than Spring Date construction: Not Reported

Date inventoried: Not Reported Mean greenwich time offset: CST

Local standard time flag: Y

Type of ground water site: Test hole, not completed as a well

Aquifer Type: Not Reported Aquifer: Not Reported

Well depth: Not Reported Hole depth: 63.5

Source of depth data: Not Reported Project number: 452908100

Daily flow data begin date: Not Reported Real time data flag: Not Reported Daily flow data end date: Not Reported Daily flow data count: Not Reported Peak flow data begin date: Not Reported Peak flow data end date: Not Reported Peak flow data count: Not Reported Water quality data begin date: Not Reported Water quality data count: Water quality data end date:Not Reported Not Reported Ground water data begin date: Not Reported Ground water data end date: Not Reported

Ground water data count: Not Reported

Ground-water levels, Number of Measurements: 0

C9
NW FED USGS USGS2626681

1/2 - 1 Mile Lower

Agency cd: USGS Site no: 390554094360801

Site name: T49N R33W 06CAC3

 Latitude:
 390554
 EDR Site id:
 USGS2626681

 Longitude:
 0943608
 Dec lat:
 39.09833773

Dec Ion: -94.60245634 Coor meth: М NAD27 Coor accr: S Latlong datum: NAD83 District: 29 Dec latlong datum: State: 20 County: 209

Country: US Land net: SWNESWS06 T49N R33W 5

Location map: KANSAS CITY Map scale: 24000

Altitude: 748.0

Altitude method: Level or other surveying method

Altitude accuracy: 0.1

Altitude datum: National Geodetic Vertical Datum of 1929

Hydrologic: Lower Kansas, Missouri. Area = 1640 sq.mi.

Topographic: Flood plain

Site type: Ground-water other than Spring Date construction: Not Reported

Date inventoried: Not Reported Mean greenwich time offset: CST

Local standard time flag: Y

Type of ground water site: Test hole, not completed as a well

Aquifer Type: Not Reported Aquifer: Not Reported

Well depth: Not Reported Hole depth: 66.5

Source of depth data: Not Reported Project number: 452908100

Real time data flag: Not Reported Daily flow data begin date: Not Reported Daily flow data end date: Not Reported Daily flow data count: Not Reported Not Reported Peak flow data begin date: Not Reported Peak flow data end date: Peak flow data count: Not Reported Water quality data begin date: Not Reported Water quality data end date: Not Reported Water quality data count: Not Reported Ground water data end date: Not Reported Ground water data begin date: Not Reported

Ground water data count: Not Reported

Ground-water levels, Number of Measurements: 0

1/2 - 1 Mile Lower

Agency cd: USGS Site no: 390555094361201

Site name: T49N R33W 06CBA3

EDR Site id: USGS2626686 Latitude: 390555 Longitude: 0943612 Dec lat: 39.0986155 Dec Ion: -94.60356749 Coor meth: Μ Coor accr: S Latlong datum: NAD27 Dec latlong datum: NAD83 District: 29 State: 20 County: 209

Country: US Land net: NENWSWS06 T49N R33W 5

Location map: KANSAS CITY Map scale: 24000

Altitude: 749.3

Altitude method: Level or other surveying method

Altitude accuracy: 0.1

Altitude datum: National Geodetic Vertical Datum of 1929

Hydrologic: Lower Kansas, Missouri. Area = 1640 sq.mi.

Topographic: Flood plain

Site type: Ground-water other than Spring Date construction: Not Reported

Date inventoried: Not Reported Mean greenwich time offset: CST

Local standard time flag: Y

Type of ground water site: Test hole, not completed as a well

Aquifer Type: Not Reported Aquifer: Not Reported

Well depth: Not Reported Hole depth: 65.8

Source of depth data: Not Reported Project number: 452908100

Real time data flag: Not Reported Daily flow data begin date: Not Reported Daily flow data end date: Not Reported Daily flow data count: Not Reported Peak flow data begin date: Not Reported Peak flow data begin date: Not Reported

Peak flow data count:Not ReportedWater quality data begin date:Not ReportedWater quality data end date:Not ReportedWater quality data count:Not ReportedGround water data begin date: Not ReportedGround water data end date:Not Reported

Ground water data count: Not Reported

Ground-water levels, Number of Measurements: 0

E11
West FED USGS USGS2626827

1/2 - 1 Mile Lower

Agency cd: USGS Site no: 390534094362701

Site name: T11S R25E 14CBA5

 Latitude:
 390534
 EDR Site id:
 USGS2626827

 Longitude:
 0943627
 Dec lat:
 39.09278225

 Dec lon:
 -94.60773428
 Coor meth:
 M

Coor accr: S Latlong datum: NAD27
Dec latlong datum: NAD83 District: 29
State: 20 County: 209

Country: US Land net: NENWSWS14 T11S R25E 5

Location map: KANSAS CITY Map scale: 24000

Altitude: 753.8

Altitude method: Level or other surveying method

Altitude accuracy: 0.1

Altitude datum: National Geodetic Vertical Datum of 1929

Hydrologic: Lower Kansas, Missouri. Area = 1640 sq.mi.

Topographic: Flood plain

Site type: Ground-water other than Spring Date construction: Not Reported

Date inventoried: Not Reported Mean greenwich time offset: CST

Local standard time flag: Y

Type of ground water site: Single well, other than collector or Ranney type

Aquifer Type: Not Reported

Aquifer: Not Reported

Well depth: 76 Hole depth: 76

Source of depth data: Not Reported
Project number: 452908100
Real time data floa: Not Reported

Real time data flag: Not Reported Daily flow data begin date: Not Reported Daily flow data end date: Not Reported Daily flow data count: Not Reported Peak flow data begin date: Not Reported Peak flow data end date: Not Reported Peak flow data count: Not Reported Water quality data begin date: Not Reported Water quality data end date:Not Reported Water quality data count: Not Reported Ground water data begin date: Not Reported Ground water data end date: Not Reported

Ground water data count: Not Reported

Ground-water levels, Number of Measurements: 0

North 1/2 - 1 Mile Lower

FED USGS USGS2626746

Agency cd: USGS Site no: 390605094354801

Site name: T49N R33W 06BDD

 Latitude:
 390605
 EDR Site id:
 USGS2626746

 Longitude:
 0943548
 Dec lat:
 39.10139325

 Dec Ion:
 -94.59690062
 Coor meth:
 M

 Coor accr:
 S
 Latlong datum:
 NAD27

 Dec latlong datum:
 NAD83
 District:
 29

 State:
 29
 County:
 095

Country: US Land net: SESENWS06 T49N R33W 5

Location map: KANSAS CITY Map scale: 24000

Altitude: 750.4

Altitude method: Level or other surveying method

Altitude accuracy: 0.1

Altitude datum: National Geodetic Vertical Datum of 1929

Hydrologic: Lower Kansas, Missouri. Area = 1640 sq.mi.

Topographic: Flood plain

Site type: Ground-water other than Spring Date construction: Not Reported

Date inventoried: Not Reported Mean greenwich time offset: CST

Local standard time flag:

Type of ground water site: Test hole, not completed as a well

Aquifer Type: Not Reported

Aquifer: Not Reported

Well depth: Not Reported Hole depth: 66

Source of depth data: Not Reported Project number: 452908100

Real time data flag: Not Reported Daily flow data begin date: Not Reported Daily flow data end date: Not Reported Daily flow data count: Not Reported Peak flow data begin date: Not Reported Peak flow data end date: Not Reported Peak flow data count: Not Reported Water quality data begin date: Not Reported Water quality data end date:Not Reported Water quality data count: Not Reported Ground water data begin date: Not Reported Ground water data end date: Not Reported

Ground water data count: Not Reported

Ground-water levels, Number of Measurements: 0

E13
WNW FED USGS USGS2626828
1/2 - 1 Mile

Lower

Agency cd: USGS Site no: 390536094362801

Site name: T11S R25E 14CBA2

 Latitude:
 390536
 EDR Site id:
 USGS2626828

 Longitude:
 0943628
 Dec lat:
 39.0933378

Dec Ion: -94.60801207 Coor meth: M Coor accr: S Latlong datum: NAD27 Dec latlong datum: NAD83 29 District: 209 County: State: 20

Country: US Land net: NENWSWS14 T11S R25E 5

Location map: KANSAS CITY Map scale: 24000

Altitude: 752.1

Altitude method: Level or other surveying method

Altitude accuracy: 0.1

Altitude datum: National Geodetic Vertical Datum of 1929

Hydrologic: Lower Kansas. Kansas, Missouri. Area = 1640 sq.mi.

Topographic: Flood plain

Site type: Ground-water other than Spring Date construction: Not Reported

Date inventoried: Not Reported Mean greenwich time offset: CST

Local standard time flag: Y

Type of ground water site: Single well, other than collector or Ranney type

Aquifer Type: Not Reported

Aquifer: Not Reported

Well depth: 100 Hole depth: 100

Source of depth data: Not Reported

Project number: 452908100

Real time data flag: Not Reported Daily flow data begin date: Not Reported Daily flow data end date: Not Reported Daily flow data count: Not Reported Peak flow data begin date: Not Reported Peak flow data end date: Not Reported Peak flow data count: Not Reported Water quality data begin date: Not Reported Water quality data end date:Not Reported Water quality data count: Not Reported Ground water data begin date: Not Reported Ground water data end date: Not Reported

Ground water data count: Not Reported

Ground-water levels, Number of Measurements: 0

F14
WNW FED USGS USGS2626833
1/2 - 1 Mile

Lower

Agency cd: USGS Site no: 390539094362901

Site name: T11S R25E 14CBA3

 Latitude:
 390539
 EDR Site id:
 USGS2626833

 Longitude:
 0943629
 Dec lat:
 39.09417112

Dec Ion: -94.60828985 Coor meth: Μ S NAD27 Coor accr: Latlong datum: Dec latlong datum: NAD83 District: 29 State: 20 County: 209

Country: US Land net: NENWSWS14 T11S R25E 5

Location map: KANSAS CITY Map scale: 24000

Altitude: 749.4

Altitude method: Level or other surveying method

Altitude accuracy: 0.1

Altitude datum: National Geodetic Vertical Datum of 1929

Hydrologic: Lower Kansas. Kansas, Missouri. Area = 1640 sq.mi.

Topographic: Flood plain

Site type: Ground-water other than Spring Date construction: Not Reported

Date inventoried: Not Reported Mean greenwich time offset: CST

Local standard time flag: Y

Type of ground water site: Single well, other than collector or Ranney type

Aquifer Type: Not Reported

Aquifer: Not Reported

Well depth: 102 Hole depth: 102

Source of depth data: Not Reported

Project number: 452908100

Not Reported Not Reported Real time data flag: Daily flow data begin date: Daily flow data end date: Not Reported Daily flow data count: Not Reported Peak flow data begin date: Not Reported Peak flow data end date: Not Reported Peak flow data count: Not Reported Water quality data begin date: Not Reported Water quality data end date: Not Reported Water quality data count: Not Reported Ground water data begin date: Not Reported Ground water data end date: Not Reported

Ground water data count: Not Reported

Ground-water levels, Number of Measurements: 0

Map ID Direction Distance

Elevation Database EDR ID Number

D15 NW FED USGS USGS2626693

1/2 - 1 Mile Lower

Agency cd: USGS Site no: 390556094361601

Site name: T49N R33W 06CBA2

Latitude: 390556 EDR Site id: USGS2626693 Longitude: 0943616 Dec lat: 39.09889327 Dec Ion: -94.60467863 Coor meth: Μ Coor accr: S Latlong datum: NAD27 29

Dec latlong datum: NAD83 District: 29
State: 20 County: 209

Country: US Land net: NENWSWS06 T49N R33W 5

Location map: KANSAS CITY Map scale: 24000

Altitude: 749.2

Altitude method: Level or other surveying method

Altitude accuracy: 0.1

Altitude datum: National Geodetic Vertical Datum of 1929

Hydrologic: Lower Kansas, Missouri. Area = 1640 sq.mi.

Topographic: Flood plain

Site type: Ground-water other than Spring Date construction: Not Reported

Date inventoried: Not Reported Mean greenwich time offset: CST

Local standard time flag: Y

Type of ground water site: Test hole, not completed as a well

Aquifer Type: Not Reported Aquifer: Not Reported

Well depth: Not Reported Hole depth: 65

Source of depth data: Not Reported Project number: 452908100

Daily flow data begin date: Not Reported Real time data flag: Not Reported Daily flow data end date: Not Reported Daily flow data count: Not Reported Peak flow data begin date: Not Reported Peak flow data end date: Not Reported Peak flow data count: Not Reported Water quality data begin date: Not Reported Water quality data count: Water quality data end date:Not Reported Not Reported Ground water data begin date: Not Reported Ground water data end date: Not Reported

Ground water data count: Not Reported

Ground-water levels, Number of Measurements: 0

F16
WNW FED USGS USGS2626839

1/2 - 1 Mile Lower

Agency cd: USGS Site no: 390541094363001

Site name: T11S R25E 14CBA4

 Latitude:
 390541
 EDR Site id:
 USGS2626839

 Longitude:
 0943630
 Dec lat:
 39.09472667

-94.60856764 Dec Ion: Coor meth: М NAD27 Coor accr: S Latlong datum: NAD83 District: Dec latlong datum: 29 State: 20 County: 209

Country: US Land net: NENWSWS14 T11S R25E 5

Location map: KANSAS CITY Map scale: 24000

Altitude: 747.8

Altitude method: Level or other surveying method

Altitude accuracy: 0.1

Altitude datum: National Geodetic Vertical Datum of 1929

Hydrologic: Lower Kansas, Missouri. Area = 1640 sq.mi.

Topographic: Flood plain

Site type: Ground-water other than Spring Date construction: Not Reported

Date inventoried: Not Reported Mean greenwich time offset: CST

Local standard time flag: Y

Type of ground water site: Single well, other than collector or Ranney type

Aquifer Type: Not Reported Aquifer: Not Reported

Well depth: 98.1 Hole depth: 98.1

Source of depth data: Not Reported Project number: 452908100

Real time data flag: Not Reported Daily flow data begin date: Not Reported Daily flow data end date: Not Reported Daily flow data count: Not Reported Not Reported Peak flow data begin date: Not Reported Peak flow data end date: Peak flow data count: Not Reported Water quality data begin date: Not Reported Water quality data end date: Not Reported Water quality data count: Not Reported Ground water data end date: Not Reported Ground water data begin date: Not Reported

Ground water data count: Not Reported

Ground-water levels, Number of Measurements: 0

G17 NW FED USGS USGS2626694

1/2 - 1 Mile Lower

Agency cd: USGS Site no: 390556094361901

Site name: 11S 25E 14ABA 01

USGS2626694 Latitude: 390556 EDR Site id: Longitude: 0943619 Dec lat: 39.09889327 Dec Ion: -94.60551199 Coor meth: Μ Coor accr: Т Latlong datum: NAD27 Dec latlong datum: NAD83 District: 20

 State:
 20
 County:
 209

Country: US Land net: NENWNES14 T11S R25E 6

Location map: Not Reported Map scale: Not Reported

Altitude: 750.00

Altitude method: Level or other surveying method

Altitude accuracy: 1

Altitude datum: National Geodetic Vertical Datum of 1929

Hydrologic: Lower Kansas, Missouri. Area = 1640 sq.mi.

Topographic: Valley flat

Site type: Ground-water other than Spring Date construction: Not Reported

Date inventoried: Not Reported Mean greenwich time offset: CST

Local standard time flag: Y

Type of ground water site: Single well, other than collector or Ranney type

Aquifer Type: Not Reported

Aquifer: Not Reported

Well depth: 67.0 Hole depth: Not Reported

Source of depth data: Not Reported

Project number: Not Reported

Real time data flag: 0 Daily flow data begin date: 0000-00-00

Daily flow data end date: 0000-00-00 Daily flow data count: 0

Peak flow data begin date: 0000-00-00 Peak flow data end date: 0000-00-00

Peak flow data count: 0 Water quality data begin date: 0000-00-00

Water quality data end date:0000-00-00 Water quality data count: 0

Ground water data begin date: 1944-07-01 Ground water data end date: 1944-07-01

Ground water data count: 1

Ground-water levels, Number of Measurements: 1

Feet below Feet to Date Surface Sealevel

-----

1944-07-01 24.20

NW FED USGS USGS2626695

1/2 - 1 Mile Lower

Agency cd: USGS Site no: 390556094362001

Site name: T49N R33W 06CBB4

 Latitude:
 390556
 EDR Site id:
 USGS2626695

 Longitude:
 0943620
 Dec lat:
 39.09889327

Dec Ion: -94.60578977 Coor meth: Μ S Latlong datum: NAD27 Coor accr: Dec latlong datum: NAD83 District: 29 State: 20 County: 209

Country: US Land net: NWNWSWS06 T49N R33W 5

Location map: KANSAS CITY Map scale: 24000

Altitude: 743.9

Altitude method: Level or other surveying method

Altitude accuracy: 0.1

Altitude datum: National Geodetic Vertical Datum of 1929

Hydrologic: Lower Kansas, Missouri. Area = 1640 sq.mi.

Topographic: Flood plain

Site type: Ground-water other than Spring Date construction: Not Reported

Date inventoried: Not Reported Mean greenwich time offset: CST

Local standard time flag: Y

Type of ground water site: Test hole, not completed as a well

Aquifer Type: Not Reported Aquifer: Not Reported

Well depth: Not Reported Hole depth:

Source of depth data: Not Reported Project number: 452908100

Real time data flag: Not Reported Daily flow data begin date: Not Reported Not Reported Daily flow data end date: Daily flow data count: Not Reported Peak flow data begin date: Not Reported Peak flow data end date: Not Reported Peak flow data count: Not Reported Water quality data begin date: Not Reported Water quality data end date:Not Reported Water quality data count: Not Reported Ground water data begin date: Not Reported Ground water data end date: Not Reported

Ground water data count: Not Reported

1/2 - 1 Mile Lower

Ground-water levels, Number of Measurements: 0

F19
WNW
FED USGS USGS2626842

62.8

Agency cd: USGS Site no: 390542094363101

Site name: T11S R25E 14BCD4

 Latitude:
 390542
 EDR Site id:
 USGS2626842

 Longitude:
 0943631
 Dec lat:
 39.09500444

 Dec Ion:
 -94.60884542
 Coor meth:
 M

 Coor accr:
 S
 Latlong datum:
 NAD27

 Dec latlong datum:
 NAD83
 District:
 29

 State:
 20
 County:
 209

Country: US Land net: SESWNWS14 T11S R25E 5

Location map: KANSAS CITY Map scale: 24000

Altitude: 746.2

Altitude method: Level or other surveying method

Altitude accuracy: 0.1

Altitude datum: National Geodetic Vertical Datum of 1929

Hydrologic: Lower Kansas, Missouri. Area = 1640 sq.mi.

Topographic: Flood plain

Site type: Ground-water other than Spring Date construction: Not Reported

Date inventoried: Not Reported Mean greenwich time offset: CST

Local standard time flag: `

Type of ground water site: Single well, other than collector or Ranney type

Aquifer Type: Not Reported

Aquifer: Not Reported

Well depth: 87.8 Hole depth: 87.8

Source of depth data: Not Reported Project number: 452908100

Real time data flag: Not Reported Daily flow data begin date: Not Reported Daily flow data end date: Not Reported Daily flow data count: Not Reported Peak flow data begin date: Not Reported Peak flow data end date: Not Reported Peak flow data count: Not Reported Water quality data begin date: Not Reported Water quality data end date:Not Reported Water quality data count: Not Reported Ground water data begin date: Not Reported Ground water data end date: Not Reported

Ground water data count: Not Reported

Ground-water levels, Number of Measurements: 0

H20
West FED USGS USGS2626813
1/2 - 1 Mile

1/2 - 1 Mi Lower

Agency cd: USGS Site no: 390524094363501

Site name: T11S R25E 14CCB3

 Latitude:
 390524
 EDR Site id:
 USGS2626813

 Longitude:
 0943635
 Dec lat:
 39.09000451

Dec Ion: -94.60995657 Coor meth: M Coor accr: S Latlong datum: NAD27 Dec latlong datum: NAD83 29 District: 209 County: State: 20

Country: US Land net: NWSWSWS14 T11S R25E 5

Location map: KANSAS CITY Map scale: 24000

Altitude: 754.8

Altitude method: Level or other surveying method

Altitude accuracy: 0.1

Altitude datum: National Geodetic Vertical Datum of 1929

Hydrologic: Lower Kansas, Missouri. Area = 1640 sq.mi.

Topographic: Flood plain

Site type: Ground-water other than Spring Date construction: Not Reported

Date inventoried: Not Reported Mean greenwich time offset: CST

Local standard time flag:

Type of ground water site: Single well, other than collector or Ranney type

Aquifer Type: Not Reported

Not Reported Aquifer:

Well depth: 100.4 Hole depth: 100.4

Source of depth data: Not Reported

Project number: 452908100 Real time data flag: Not Reported

Daily flow data begin date: Not Reported Daily flow data end date: Not Reported Daily flow data count: Not Reported Peak flow data begin date: Not Reported Peak flow data end date: Not Reported Peak flow data count: Not Reported Water quality data begin date: Not Reported Water quality data end date:Not Reported Water quality data count: Not Reported Ground water data begin date: Not Reported Ground water data end date: Not Reported

Ground water data count: Not Reported

Ground-water levels, Number of Measurements: 0

H21 **FED USGS** USGS2626805 West

1/2 - 1 Mile Lower

> Agency cd: **USGS** Site no: 390523094363501

T11S R25E 14CCB2 Site name:

Latitude: 390523 EDR Site id: USGS2626805 Longitude: 0943635 Dec lat: 39.08972674

Dec Ion: -94.60995657 Coor meth: Μ S NAD27 Coor accr: Latlong datum: Dec latlong datum: NAD83 District: 29 State: 20 County: 209

US Land net: NWSWSWS14 T11S R25E 5 Country:

Location map: KANSAS CITY Map scale: 24000

754.8 Altitude:

Altitude method: Level or other surveying method

Altitude accuracy: 0.1

Altitude datum: National Geodetic Vertical Datum of 1929

Hydrologic: Lower Kansas, Kansas, Missouri. Area = 1640 sq.mi.

Topographic: Flood plain

Site type: Ground-water other than Spring Date construction: Not Reported

Date inventoried: Not Reported Mean greenwich time offset: **CST** 

Local standard time flag:

Type of ground water site: Single well, other than collector or Ranney type

Aquifer Type: Not Reported Aquifer: Not Reported

Well depth: 99.6 Hole depth: 99.6

Source of depth data: Not Reported

Project number: 452908100

Not Reported Not Reported Real time data flag: Daily flow data begin date: Daily flow data end date: Not Reported Daily flow data count: Not Reported Peak flow data begin date: Not Reported Peak flow data end date: Not Reported Peak flow data count: Not Reported Water quality data begin date: Not Reported Water quality data end date: Not Reported Water quality data count: Not Reported Ground water data begin date: Not Reported Ground water data end date: Not Reported

Ground water data count: Not Reported

Ground-water levels, Number of Measurements: 0

Map ID Direction Distance

Elevation Database EDR ID Number

122 WNW 1/2 - 1 Mile

FED USGS USGS2626850

Lower

Agency cd: USGS Site no: 390544094363201

Site name: T11S R25E 14BCD2

Latitude: EDR Site id: USGS2626850 390544 Longitude: 0943632 Dec lat: 39.09555999 Dec Ion: -94.60912321 Coor meth: Μ Coor accr: S Latlong datum: NAD27 Dec latlong datum: NAD83 District: 29 209 20 County: State:

Country: US Land net: SESWNWS14 T11S R25E 5

Location map: KANSAS CITY Map scale: 24000

Altitude: 744.3

Altitude method: Level or other surveying method

Altitude accuracy: 0.1

Altitude datum: National Geodetic Vertical Datum of 1929

Hydrologic: Lower Kansas. Kansas, Missouri. Area = 1640 sq.mi.

Topographic: Flood plain

Site type: Ground-water other than Spring Date construction: Not Reported

Date inventoried: Not Reported Mean greenwich time offset: CST

Local standard time flag: Y

Type of ground water site: Single well, other than collector or Ranney type

Aquifer Type: Not Reported Aquifer: Not Reported

Well depth: 83.9 Hole depth: 83.9

Source of depth data: Not Reported Project number: 452908100

Daily flow data begin date: Not Reported Real time data flag: Not Reported Daily flow data end date: Not Reported Daily flow data count: Not Reported Peak flow data begin date: Not Reported Peak flow data end date: Not Reported Peak flow data count: Not Reported Water quality data begin date: Not Reported Water quality data end date:Not Reported Water quality data count: Not Reported Ground water data begin date: Not Reported Ground water data end date: Not Reported

Ground water data count: Not Reported

Ground-water levels, Number of Measurements: 0

H23

West 1/2 - 1 Mile Lower

Agency cd: USGS Site no: 390522094363601

Site name: T11S R25E 14CCB4

 Latitude:
 390522
 EDR Site id:
 USGS2626803

 Longitude:
 0943636
 Dec lat:
 39.08944897

 Dec lon:
 -94.61023436
 Coor meth:
 M

 Dec Ion.
 194.01025430
 Coof meth.
 IM

 Coor accr:
 S
 Latlong datum:
 NAD27

 Dec latlong datum:
 NAD83
 District:
 29

 State:
 20
 County:
 209

Country: US Land net: NWSWSWS14 T11S R25E 5

Location map: KANSAS CITY Map scale: 24000

**FED USGS** 

USGS2626803

Altitude: 756.4

Altitude method: Level or other surveying method

Altitude accuracy: 0.1

Altitude datum: National Geodetic Vertical Datum of 1929

Hydrologic: Lower Kansas, Missouri. Area = 1640 sq.mi.

Topographic: Flood plain

Site type: Ground-water other than Spring Date construction: Not Reported

Date inventoried: Not Reported Mean greenwich time offset: CST

Local standard time flag: Y

Type of ground water site: Single well, other than collector or Ranney type

Aquifer Type: Not Reported Aquifer: Not Reported

Well depth: 102 Hole depth: 102

Source of depth data: Not Reported Project number: 452908100

Real time data flag: Not Reported Daily flow data begin date: Not Reported Daily flow data end date: Not Reported Daily flow data count: Not Reported Not Reported Peak flow data begin date: Not Reported Peak flow data end date: Peak flow data count: Not Reported Water quality data begin date: Not Reported Water quality data end date: Not Reported Water quality data count: Not Reported Ground water data end date: Not Reported Ground water data begin date: Not Reported

Ground water data count: Not Reported

Ground-water levels, Number of Measurements: 0

H24
West FED USGS USGS2626801

1/2 - 1 Mile Lower

Agency cd: USGS Site no: 390521094363601

Site name: T11S R25E 14CCC5

EDR Site id: USGS2626801 Latitude: 390521 Longitude: 0943636 Dec lat: 39.08917119 Dec Ion: -94.61023436 Coor meth: Μ Coor accr: S Latlong datum: NAD27 Dec latlong datum: NAD83 District: 29

 State:
 20
 County:
 209

Country: US Land net: SWSWSWS14 T11S R25E 5

Location map: KANSAS CITY Map scale: 24000

Altitude: 756.4

Altitude method: Level or other surveying method

Altitude accuracy: 0.1

Altitude datum: National Geodetic Vertical Datum of 1929

Hydrologic: Lower Kansas, Missouri. Area = 1640 sq.mi.

Topographic: Flood plain

Site type: Ground-water other than Spring Date construction: Not Reported

Date inventoried: Not Reported Mean greenwich time offset: CST

Local standard time flag: Y

Type of ground water site: Single well, other than collector or Ranney type

Aquifer Type: Not Reported

Aquifer: Not Reported

Well depth: 101.3 Hole depth: 101.3

Source of depth data: Not Reported Project number: 452908100

Real time data flag: Not Reported Daily flow data begin date: Not Reported Daily flow data end date: Not Reported Daily flow data count: Not Reported Peak flow data begin date: Not Reported Peak flow data end date: Not Reported

Peak flow data count:Not ReportedWater quality data begin date:Not ReportedWater quality data end date:Not ReportedWater quality data count:Not ReportedGround water data begin date: Not ReportedGround water data end date:Not Reported

Ground water data count: Not Reported

Ground-water levels, Number of Measurements: 0

J25 West FED USGS USGS2626795

1/2 - 1 Mile Lower

Agency cd: USGS Site no: 390520094363601

Site name: T11S R25E 14CCC4

 Latitude:
 390520
 EDR Site id:
 USGS2626795

 Longitude:
 0943636
 Dec lat:
 39.08889342

 Dec Ion:
 -94.61023436
 Coor meth:
 M

 Coor accr:
 S
 Latlong datum:
 NAD27

 Dec latlong datum:
 NAD83
 District:
 29

 State:
 20
 County:
 209

Country: US Land net: SWSWSWS14 T11S R25E 5

Location map: KANSAS CITY Map scale: 24000

Altitude: 756.1

Altitude method: Level or other surveying method

Altitude accuracy: 0.1

Altitude datum: National Geodetic Vertical Datum of 1929

Hydrologic: Lower Kansas, Missouri. Area = 1640 sq.mi.

Topographic: Flood plain

Site type: Ground-water other than Spring Date construction: Not Reported

Date inventoried: Not Reported Mean greenwich time offset: CST

Local standard time flag: Y

Type of ground water site: Single well, other than collector or Ranney type

Aquifer Type: Not Reported Aquifer: Not Reported

Well depth: 101.5 Hole depth: 101.5

Source of depth data: Not Reported Project number: 452908100

Real time data flag: Not Reported Daily flow data begin date: Not Reported Daily flow data end date: Not Reported Daily flow data count: Not Reported Peak flow data begin date: Not Reported Peak flow data end date: Not Reported Peak flow data count: Not Reported Water quality data begin date: Not Reported Water quality data end date:Not Reported Water quality data count: Not Reported Ground water data end date: Ground water data begin date: Not Reported Not Reported

Ground water data count: Not Reported

Ground-water levels, Number of Measurements: 0

J26

West 1/2 - 1 Mile Lower

**FED USGS** 

USGS2626789

Agency cd: USGS Site no: 390519094363601

Site name: T11S R25E 14CCC3

 Latitude:
 390519
 EDR Site id:
 USGS2626789

 Longitude:
 0943636
 Dec lat:
 39.08861564

 Dec Ion:
 -94.61023436
 Coor meth:
 M

 Coor accr:
 S
 Latlong datum:
 NAD27

 Dec latlong datum:
 NAD83
 District:
 29

 State:
 20
 County:
 209

Country: US Land net: SWSWSWS14 T11S R25E 5

Location map: KANSAS CITY Map scale: 24000

Altitude: 754.7

Altitude method: Level or other surveying method

Altitude accuracy: 0.1

Altitude datum: National Geodetic Vertical Datum of 1929

Hydrologic: Lower Kansas, Missouri. Area = 1640 sq.mi.

Topographic: Flood plain

Site type: Ground-water other than Spring Date construction: Not Reported

Date inventoried: Not Reported Mean greenwich time offset: CST

Local standard time flag:

Type of ground water site: Single well, other than collector or Ranney type

Aquifer Type: Not Reported

Aquifer: Not Reported

Well depth: 99.9 Hole depth: 99.9

Source of depth data: Not Reported 452908100

Real time data flag: Not Reported Daily flow data begin date: Not Reported Daily flow data end date: Not Reported Daily flow data count: Not Reported Peak flow data begin date: Not Reported Peak flow data end date: Not Reported Peak flow data count: Not Reported Water quality data begin date: Not Reported Water quality data end date:Not Reported Water quality data count: Not Reported Ground water data begin date: Not Reported Ground water data end date: Not Reported

Ground water data count: Not Reported

Ground-water levels, Number of Measurements: 0

K27 NW FED USGS USGS2626696

1/2 - 1 Mile Lower

Agency cd: USGS Site no: 390556094362401

Site name: T49N R33W 06CBB2

 Latitude:
 390556
 EDR Site id:
 USGS2626696

 Longitude:
 0943624
 Dec lat:
 39.09889327

Dec Ion: -94.60690091 Coor meth: M Coor accr: S Latlong datum: NAD27 Dec latlong datum: NAD83 29 District: County: 209 State: 20

Country: US Land net: NWNWSWS06 T49N R33W 5

Location map: KANSAS CITY Map scale: 24000

Altitude: 743.2

Altitude method: Level or other surveying method

Altitude accuracy: 0.1

Altitude datum: National Geodetic Vertical Datum of 1929

Hydrologic: Lower Kansas, Missouri. Area = 1640 sq.mi.

Topographic: Flood plain

Site type: Ground-water other than Spring Date construction: Not Reported

Date inventoried: Not Reported Mean greenwich time offset: CST

Local standard time flag: Y

Type of ground water site: Test hole, not completed as a well

Aquifer Type: Not Reported Aquifer: Not Reported

Well depth: Not Reported Hole depth: 76

Source of depth data: Not Reported Project number: 452908100

Real time data flag: Not Reported Daily flow data begin date: Not Reported Daily flow data end date: Not Reported Daily flow data count: Not Reported Peak flow data begin date: Not Reported Peak flow data end date: Not Reported Peak flow data count: Not Reported Water quality data begin date: Not Reported Water quality data end date:Not Reported Water quality data count: Not Reported Ground water data begin date: Not Reported Ground water data end date: Not Reported

Ground water data count: Not Reported

Ground-water levels, Number of Measurements: 0

J28
WSW
FED USGS USGS2626990
1/2 - 1 Mile

Lower

Agency cd: USGS Site no: 390518094363601

Site name: T11S R25E 14CCC2

 Latitude:
 390518
 EDR Site id:
 USGS2626990

 Longitude:
 0943636
 Dec lat:
 39.08833787

Dec Ion: -94.61023436 Coor meth: Μ S NAD27 Coor accr: Latlong datum: Dec latlong datum: NAD83 District: 29 State: 20 County: 209

Country: US Land net: SWSWSWS14 T11S R25E 5

Location map: KANSAS CITY Map scale: 24000

Altitude: 756.6

Altitude method: Level or other surveying method

Altitude accuracy: 0.1

Altitude datum: National Geodetic Vertical Datum of 1929

Hydrologic: Lower Kansas. Kansas, Missouri. Area = 1640 sq.mi.

Topographic: Flood plain

Site type: Ground-water other than Spring Date construction: Not Reported

Date inventoried: Not Reported Mean greenwich time offset: CST

Local standard time flag: Y

Type of ground water site: Single well, other than collector or Ranney type

Aquifer Type: Not Reported Aquifer: Not Reported

Well depth: 97 Hole depth: 97

Source of depth data: Not Reported

Project number: 452908100

Not Reported Not Reported Real time data flag: Daily flow data begin date: Daily flow data end date: Not Reported Daily flow data count: Not Reported Peak flow data begin date: Not Reported Peak flow data end date: Not Reported Peak flow data count: Not Reported Water quality data begin date: Not Reported Water quality data end date: Not Reported Water quality data count: Not Reported Ground water data begin date: Not Reported Ground water data end date: Not Reported

Ground water data count: Not Reported

Ground-water levels, Number of Measurements: 0

Map ID Direction Distance

Elevation Database EDR ID Number

K29 NW FED USGS USGS2626697

1/2 - 1 Mile Lower

Agency cd: USGS Site no: 390556094362501

Site name: T49N R33W 06CBB3

390556 EDR Site id: USGS2626697 Latitude: Longitude: 0943625 Dec lat: 39.09889327 Dec Ion: -94.6071787 Coor meth: Μ Coor accr: S Latlong datum: NAD27 NAD83 Dec latlong datum: District: 29

Dec latlong datum:NAD83District:29State:20County:209

Country: US Land net: NWNWSWS06 T49N R33W 5

Location map: KANSAS CITY Map scale: 24000

Altitude: 743.3

Altitude method: Level or other surveying method

Altitude accuracy: 0.1

Altitude datum: National Geodetic Vertical Datum of 1929

Hydrologic: Lower Kansas, Missouri. Area = 1640 sq.mi.

Topographic: Flood plain

Site type: Ground-water other than Spring Date construction: Not Reported

Date inventoried: Not Reported Mean greenwich time offset: CST

Local standard time flag: Y

Type of ground water site: Test hole, not completed as a well

Aquifer Type: Not Reported Aquifer: Not Reported

Well depth: Not Reported Hole depth: 77

Source of depth data: Not Reported Project number: 452908100

Daily flow data begin date: Not Reported Real time data flag: Not Reported Daily flow data end date: Not Reported Daily flow data count: Not Reported Peak flow data begin date: Not Reported Peak flow data end date: Not Reported Peak flow data count: Not Reported Water quality data begin date: Not Reported Water quality data count: Water quality data end date: Not Reported Not Reported Ground water data begin date: Not Reported Ground water data end date: Not Reported

Ground water data count: Not Reported

Ground-water levels, Number of Measurements: 0

K30 NW FED USGS USGS2626708

1/2 - 1 Mile Lower

Agency cd: USGS Site no: 390557094362501

Site name: T11S R25E 14BBD2

 Latitude:
 390557
 EDR Site id:
 USGS2626708

 Longitude:
 0943625
 Dec lat:
 39.09917105

 Dec lon:
 -94.6071787
 Coor meth:
 M

 Dec Ion:
 -94.6071787
 Coor meth:
 M

 Coor accr:
 S
 Latlong datum:
 NAD27

 Dec latlong datum:
 NAD83
 District:
 29

 State:
 20
 County:
 209

Country: US Land net: SENWNWS14 T11S R25E 5

Location map: KANSAS CITY Map scale: 24000

745.6 Altitude:

Altitude method: Level or other surveying method

Altitude accuracy:

Altitude datum: National Geodetic Vertical Datum of 1929

Hydrologic: Lower Kansas. Kansas, Missouri. Area = 1640 sq.mi.

Topographic: Flood plain

Site type: Ground-water other than Spring Date construction: Not Reported

Date inventoried: Not Reported Mean greenwich time offset: CST

Local standard time flag:

Type of ground water site: Test hole, not completed as a well

Aquifer Type: Not Reported Aquifer: Not Reported

Well depth: Not Reported Hole depth: 78.8

Not Reported Source of depth data: 452908100 Project number:

Real time data flag: Not Reported Daily flow data begin date: Not Reported Daily flow data end date: Not Reported Daily flow data count: Not Reported Not Reported Peak flow data begin date: Not Reported Peak flow data end date: Peak flow data count: Not Reported Water quality data begin date: Not Reported Water quality data end date: Not Reported Water quality data count: Not Reported Ground water data end date: Not Reported Ground water data begin date: Not Reported

Ground water data count: Not Reported

Ground-water levels, Number of Measurements: 0

L31 **WSW FED USGS** USGS2626974 1/2 - 1 Mile

Lower

**USGS** 390516094363701 Agency cd: Site no:

Site name: T11S R25E 14CCC6

EDR Site id: USGS2626974 Latitude: 390516 0943637 Longitude: Dec lat: 39.08778232 Dec Ion: -94.61051215 Coor meth: Μ Coor accr: S Latlong datum: NAD27 Dec latlong datum: NAD83 District: 29

State: 20 County: 209

SWSWSWS14 T11S R25E 5 Country: US Land net:

Location map: KANSAS CITY Map scale: 24000

Altitude: 753.9

Altitude method: Level or other surveying method

Altitude accuracy: 0.1

Altitude datum: National Geodetic Vertical Datum of 1929

Hydrologic: Lower Kansas, Kansas, Missouri. Area = 1640 sq.mi.

Topographic: Flood plain

Site type: Ground-water other than Spring Date construction: Not Reported

Not Reported Date inventoried: Mean greenwich time offset: **CST** 

Local standard time flag:

Type of ground water site: Single well, other than collector or Ranney type

Aquifer Type: Not Reported

Not Reported Aquifer:

Well depth: 91.1 Hole depth: 91.1

Source of depth data: Not Reported

Project number: 452908100

Real time data flag: Not Reported Daily flow data begin date: Not Reported Daily flow data end date: Not Reported Daily flow data count: Not Reported Peak flow data begin date: Not Reported Peak flow data end date: Not Reported

Peak flow data count:Not ReportedWater quality data begin date:Not ReportedWater quality data end date:Not ReportedWater quality data count:Not ReportedGround water data begin date: Not ReportedGround water data end date:Not Reported

Ground water data count: Not Reported

Ground-water levels, Number of Measurements: 0

132
WNW FED USGS USGS2626856

1/2 - 1 Mile Lower

Agency cd: USGS Site no: 390547094363401

Site name: T11S R25E 14BCD3

 Latitude:
 390547
 EDR Site id:
 USGS2626856

 Longitude:
 0943634
 Dec lat:
 39.09639331

 Dec lon:
 -94.60967878
 Coor meth:
 M

 Coor geers:
 NAP37

Coor accr:SLatlong datum:NAD27Dec latlong datum:NAD83District:29State:20County:209

Country: US Land net: SESWNWS14 T11S R25E 5

Location map: KANSAS CITY Map scale: 24000

Altitude: 742.4

Altitude method: Level or other surveying method

Altitude accuracy: 0.1

Altitude datum: National Geodetic Vertical Datum of 1929

Hydrologic: Lower Kansas, Missouri. Area = 1640 sq.mi.

Topographic: Flood plain

Site type: Ground-water other than Spring Date construction: Not Reported

Date inventoried: Not Reported Mean greenwich time offset: CST

Local standard time flag: Y

Type of ground water site: Single well, other than collector or Ranney type

Aquifer Type: Not Reported

Aquifer: Not Reported

Well depth: 84 Hole depth: 84

Source of depth data: Not Reported Project number: 452908100

Real time data flag: Not Reported Daily flow data begin date: Not Reported Daily flow data end date: Not Reported Daily flow data count: Not Reported Peak flow data begin date: Not Reported Peak flow data end date: Not Reported Peak flow data count: Not Reported Water quality data begin date: Not Reported Water quality data end date:Not Reported Water quality data count: Not Reported Ground water data end date: Ground water data begin date: Not Reported Not Reported

Ground water data count: Not Reported

Ground-water levels, Number of Measurements: 0

M33 WNW 1/2 - 1 Mile Lower

FED USGS USGS2626859

Agency cd: USGS Site no: 390548094363501

Site name: T11S R25E 14BCB6

 Latitude:
 390548
 EDR Site id:
 USGS2626859

 Longitude:
 0943635
 Dec lat:
 39.09667108

 Dec Ion:
 -94.60995656
 Coor meth:
 M

 Coor accr:
 S
 Latlong datum:
 NAD27

 Dec latlong datum:
 NAD83
 District:
 29

 State:
 20
 County:
 209

Country: US Land net: NWSWNWS14 T11S R25E 5

Location map: KANSAS CITY Map scale: 24000

Altitude: 742.2

Altitude method: Level or other surveying method

Altitude accuracy: 0.1

Altitude datum: National Geodetic Vertical Datum of 1929

Hydrologic: Lower Kansas, Missouri. Area = 1640 sq.mi.

Topographic: Flood plain

Site type: Ground-water other than Spring Date construction: Not Reported

Date inventoried: Not Reported Mean greenwich time offset: CST

Local standard time flag:

Type of ground water site: Single well, other than collector or Ranney type

Aquifer Type: Not Reported

Aquifer: Not Reported

Well depth: 82.5 Hole depth: 82.5

Source of depth data: Not Reported 452908100

Real time data flag: Not Reported Daily flow data begin date: Not Reported Daily flow data end date: Not Reported Daily flow data count: Not Reported Peak flow data begin date: Not Reported Peak flow data end date: Not Reported Peak flow data count: Not Reported Water quality data begin date: Not Reported Water quality data end date:Not Reported Water quality data count: Not Reported Ground water data begin date: Not Reported Ground water data end date: Not Reported

Ground water data count: Not Reported

Ground-water levels, Number of Measurements: 0

N34 NW FED USGS USGS2626687

1/2 - 1 Mile Lower

Agency cd: USGS Site no: 390555094363001

Site name: T11S R25E 14BBD3

 Latitude:
 390555
 EDR Site id:
 USGS2626687

 Longitude:
 0943630
 Dec lat:
 39.0986155

Dec Ion: -94.60856763 Coor meth: M Coor accr: S Latlong datum: NAD27 Dec latlong datum: NAD83 29 District: 209 County: State: 20

Country: US Land net: SENWNWS14 T11S R25E 5

Location map: KANSAS CITY Map scale: 24000

Altitude: 746.1

Altitude method: Level or other surveying method

Altitude accuracy: 0.1

Altitude datum: National Geodetic Vertical Datum of 1929

Hydrologic: Lower Kansas, Missouri. Area = 1640 sq.mi.

Topographic: Flood plain

Site type: Ground-water other than Spring Date construction: Not Reported

Date inventoried: Not Reported Mean greenwich time offset: CST

Local standard time flag: Y

Type of ground water site: Test hole, not completed as a well

Aquifer Type: Not Reported Aquifer: Not Reported

Well depth: Not Reported Hole depth: 81

Source of depth data: Not Reported Project number: 452908100

Real time data flag: Not Reported Daily flow data begin date: Not Reported Daily flow data end date: Not Reported Daily flow data count: Not Reported Peak flow data begin date: Not Reported Peak flow data end date: Not Reported Peak flow data count: Not Reported Water quality data begin date: Not Reported Water quality data end date:Not Reported Water quality data count: Not Reported Ground water data begin date: Not Reported Ground water data end date: Not Reported

Ground water data count: Not Reported

Ground-water levels, Number of Measurements: 0

M35 WNW FED USGS USGS2626862 1/2 - 1 Mile

Lower

Agency cd: USGS Site no: 390549094363501

Site name: T11S R25E 14BCB2

 Latitude:
 390549
 EDR Site id:
 USGS2626862

 Longitude:
 0943635
 Dec lat:
 39.09694885

Dec Ion: -94.60995656 Coor meth: Μ S NAD27 Coor accr: Latlong datum: Dec latlong datum: NAD83 District: 29 State: 20 County: 209

Country: US Land net: NWSWNWS14 T11S R25E 5

Location map: KANSAS CITY Map scale: 24000

Altitude: 742.2

Altitude method: Level or other surveying method

Altitude accuracy: 0.1

Altitude datum: National Geodetic Vertical Datum of 1929

Hydrologic: Lower Kansas. Kansas, Missouri. Area = 1640 sq.mi.

Topographic: Flood plain

Site type: Ground-water other than Spring Date construction: Not Reported

Date inventoried: Not Reported Mean greenwich time offset: CST

Local standard time flag: Y

Type of ground water site: Single well, other than collector or Ranney type

Aquifer Type: Not Reported Aquifer: Not Reported

Well depth: 82.7 Hole depth: 82.7

Source of depth data: Not Reported

Project number: 452908100

Not Reported Not Reported Real time data flag: Daily flow data begin date: Daily flow data end date: Not Reported Daily flow data count: Not Reported Peak flow data begin date: Not Reported Peak flow data end date: Not Reported Peak flow data count: Not Reported Water quality data begin date: Not Reported Water quality data end date: Not Reported Water quality data count: Not Reported Ground water data begin date: Not Reported Ground water data end date: Not Reported

Ground water data count: Not Reported

Ground-water levels, Number of Measurements: 0

Map ID Direction Distance

Elevation Database EDR ID Number

L36
WSW
FED USGS USGS2626964
1/2 - 1 Mile

Lower

Agency cd: USGS Site no: 390513094363901

Site name: T11S R25E 23BBB2

Latitude: EDR Site id: USGS2626964 390513 Longitude: 0943639 Dec lat: 39.086949 Dec Ion: -94.61106772 Coor meth: Μ Coor accr: S Latlong datum: NAD27 Dec latlong datum: NAD83 District: 29 209 20 County: State:

Country: US Land net: NWNWNWS23 T11S R25E 5

Location map: KANSAS CITY Map scale: 24000

Altitude: 752.2

Altitude method: Level or other surveying method

Altitude accuracy: 0.1

Altitude datum: National Geodetic Vertical Datum of 1929

Hydrologic: Lower Kansas. Kansas, Missouri. Area = 1640 sq.mi.

Topographic: Flood plain

Site type: Ground-water other than Spring Date construction: Not Reported

Date inventoried: Not Reported Mean greenwich time offset: CST

Local standard time flag: Y

Type of ground water site: Single well, other than collector or Ranney type

Aquifer Type: Not Reported Aquifer: Not Reported

Well depth: 87.2 Hole depth: 87.2

Source of depth data: Not Reported Project number: 452908100

Daily flow data begin date: Not Reported Real time data flag: Not Reported Daily flow data end date: Not Reported Daily flow data count: Not Reported Peak flow data begin date: Not Reported Peak flow data end date: Not Reported Peak flow data count: Not Reported Water quality data begin date: Not Reported Water quality data count: Water quality data end date:Not Reported Not Reported Ground water data begin date: Not Reported Ground water data end date: Not Reported

Ground water data count: Not Reported

Ground-water levels, Number of Measurements: 0

037 WSW FED USGS USGS2626913 1/2 - 1 Mile

Lower

Agency cd: USGS Site no: 390502094363401

Site name: T11S R25E 23BBD2

 Latitude:
 390502
 EDR Site id:
 USGS2626913

 Longitude:
 0943634
 Dec lat:
 39.08389349

 Dec lon:
 -94 6096788
 Coor meth:
 M

 Dec Ion:
 -94.6096788
 Coor meth:
 M

 Coor accr:
 S
 Latlong datum:
 NAD27

 Dec latlong datum:
 NAD83
 District:
 29

 State:
 20
 County:
 209

Country: US Land net: SENWNWS23 T11S R25E 5

Location map: KANSAS CITY Map scale: 24000

Altitude: 759.0

Altitude method: Level or other surveying method

Altitude accuracy: 0.1

Altitude datum: National Geodetic Vertical Datum of 1929

Hydrologic: Lower Kansas, Missouri. Area = 1640 sq.mi.

Topographic: Flood plain

Site type: Ground-water other than Spring Date construction: Not Reported

Date inventoried: Not Reported Mean greenwich time offset: CST

Local standard time flag: Y

Type of ground water site: Test hole, not completed as a well

Aquifer Type: Not Reported Aquifer: Not Reported

Well depth: Not Reported Hole depth: 183.3

Source of depth data: Not Reported Project number: 452908100

Real time data flag: Not Reported Daily flow data begin date: Not Reported Daily flow data end date: Not Reported Daily flow data count: Not Reported Not Reported Peak flow data begin date: Not Reported Peak flow data end date: Peak flow data count: Not Reported Water quality data begin date: Not Reported Water quality data end date: Not Reported Water quality data count: Not Reported Ground water data end date: Not Reported Ground water data begin date: Not Reported

Ground water data count: Not Reported

Ground-water levels, Number of Measurements: 0

M38
WNW FED USGS USGS2626876

1/2 - 1 Mile Lower

Agency cd: USGS Site no: 390551094363601

Site name: T11S R25E 14BCB3

EDR Site id: USGS2626876 Latitude: 390551 Longitude: 0943636 Dec lat: 39.0975044 Dec Ion: -94.61023435 Coor meth: Μ Coor accr: S Latlong datum: NAD27 Dec latlong datum: NAD83 District: 29

 State:
 20
 County:
 209

 Country:
 US
 Land net:
 NWSWNWS14 T11S R25E 5

Location map: KANSAS CITY Map scale: 24000

Altitude: 760.4

Altitude method: Level or other surveying method

Altitude accuracy: 0.1

Altitude datum: National Geodetic Vertical Datum of 1929

Hydrologic: Lower Kansas, Missouri. Area = 1640 sq.mi.

Topographic: Flood plain

Site type: Ground-water other than Spring Date construction: Not Reported

Date inventoried: Not Reported Mean greenwich time offset: CST

Local standard time flag: Y

Type of ground water site: Single well, other than collector or Ranney type

Aquifer Type: Not Reported

Aquifer: Not Reported

Well depth: 87.9 Hole depth: 87.9

Source of depth data: Not Reported Project number: 452908100

Real time data flag: Not Reported Daily flow data begin date: Not Reported Daily flow data end date: Not Reported Daily flow data count: Not Reported Peak flow data begin date: Not Reported Peak flow data end date: Not Reported

Peak flow data count:Not ReportedWater quality data begin date:Not ReportedWater quality data end date:Not ReportedWater quality data count:Not ReportedGround water data begin date: Not ReportedGround water data end date:Not Reported

Ground water data count: Not Reported

Ground-water levels, Number of Measurements: 0

P39
WSW
FED USGS USGS2626962

1/2 - 1 Mile Lower

Agency cd: USGS Site no: 390511094364001

Site name: T11S R25E 23BBB3

 Latitude:
 390511
 EDR Site id:
 USGS2626962

 Longitude:
 0943640
 Dec lat:
 39.08639345

 Dec lon:
 -94.61134551
 Coor meth:
 M

Country: US Land net: NWNWNWS23 T11S R25E 5

Location map: KANSAS CITY Map scale: 24000

Altitude: 752.7

Altitude method: Level or other surveying method

Altitude accuracy: 0.1

Altitude datum: National Geodetic Vertical Datum of 1929

Hydrologic: Lower Kansas, Missouri. Area = 1640 sq.mi.

Topographic: Flood plain

Site type: Ground-water other than Spring Date construction: Not Reported

Date inventoried: Not Reported Mean greenwich time offset: CST

Local standard time flag: Y

Type of ground water site: Single well, other than collector or Ranney type

Aquifer Type: Not Reported

Aquifer: Not Reported

Well depth: 81.1 Hole depth: 81.1

Source of depth data: Not Reported
Project number: 452908100
Pool time data floa: Not Reported

Real time data flag: Not Reported Daily flow data begin date: Not Reported Daily flow data end date: Not Reported Daily flow data count: Not Reported Peak flow data begin date: Not Reported Peak flow data end date: Not Reported Peak flow data count: Not Reported Water quality data begin date: Not Reported Water quality data end date:Not Reported Water quality data count: Not Reported Ground water data end date: Ground water data begin date: Not Reported Not Reported

Ground water data count: Not Reported

Ground-water levels, Number of Measurements: 0

WSW 1/2 - 1 Mile Lower

FED USGS USGS2626909

Agency cd: USGS Site no: 390501094363501

Site name: T11S R25E 23BBD

 Latitude:
 390501
 EDR Site id:
 USGS2626909

 Longitude:
 0943635
 Dec lat:
 39.08361572

 Dec Ion:
 -94.60995658
 Coor meth:
 M

 Coor accr:
 S
 Latlong datum:
 NAD27

 Dec latlong datum:
 NAD83
 District:
 29

 State:
 20
 County:
 209

Country: US Land net: SENWNWS23 T11S R25E 5

Location map: KANSAS CITY Map scale: 24000

Altitude: 759.0

Altitude method: Level or other surveying method

Altitude accuracy: 0.1

Altitude datum: National Geodetic Vertical Datum of 1929

Hydrologic: Lower Kansas, Missouri. Area = 1640 sq.mi.

Topographic: Flood plain

Site type: Ground-water other than Spring Date construction: Not Reported

Date inventoried: Not Reported Mean greenwich time offset: CST

Local standard time flag:

Type of ground water site: Test hole, not completed as a well

Aquifer Type: Not Reported

Aquifer: Not Reported

Well depth: Not Reported Hole depth: 142

Source of depth data: Not Reported Project number: 452908100

Real time data flag: Not Reported Daily flow data begin date: Not Reported Daily flow data end date: Not Reported Daily flow data count: Not Reported Peak flow data begin date: Not Reported Peak flow data end date: Not Reported Peak flow data count: Not Reported Water quality data begin date: Not Reported Water quality data end date:Not Reported Water quality data count: Not Reported Ground water data begin date: Not Reported Ground water data end date: Not Reported

Ground water data count: Not Reported

Ground-water levels, Number of Measurements: 0

N41 NW FED USGS USGS2626699

1/2 - 1 Mile Lower

Agency cd: USGS Site no: 390556094363402

Site name: T11S R25E 14BBC6

 Latitude:
 390556
 EDR Site id:
 USGS2626699

 Longitude:
 0943634
 Dec lat:
 39.09889327

Dec Ion: -94.60967877 Coor meth: M Coor accr: S Latlong datum: NAD27 Dec latlong datum: NAD83 29 District: 209 County: State: 20

Country: US Land net: SWNWNWS14 T11S R25E 5

Location map: KANSAS CITY Map scale: 24000

Altitude: 758.6

Altitude method: Level or other surveying method

Altitude accuracy: 0.1

Altitude datum: National Geodetic Vertical Datum of 1929

Hydrologic: Lower Kansas, Missouri. Area = 1640 sq.mi.

Topographic: Flood plain

Site type: Ground-water other than Spring Date construction: Not Reported

Date inventoried: Not Reported Mean greenwich time offset: CST

Local standard time flag: Y

Type of ground water site: Single well, other than collector or Ranney type

Aquifer Type: Not Reported Aquifer: Not Reported

Well depth: Not Reported Hole depth: Not Reported

Source of depth data: Not Reported Project number: 452908100

Real time data flag: Not Reported Daily flow data begin date: Not Reported Not Reported Daily flow data count: Not Reported Daily flow data end date: Peak flow data begin date: Not Reported Peak flow data end date: Not Reported Peak flow data count: Not Reported Water quality data begin date: Not Reported Water quality data end date:Not Reported Water quality data count: Not Reported Ground water data begin date: Not Reported Ground water data end date: Not Reported

Ground water data count: Not Reported

Ground-water levels, Number of Measurements: 0

N42 NW FED USGS USGS2626698

1/2 - 1 Mile Lower

Agency cd: USGS Site no: 390556094363401

Site name: T11S R25E 14BBC7

 Latitude:
 390556
 EDR Site id:
 USGS2626698

 Longitude:
 0943634
 Dec lat:
 39.09889327

Dec Ion: -94.60967877 Coor meth: Μ S NAD27 Coor accr: Latlong datum: Dec latlong datum: NAD83 District: 29 State: 20 County: 209

Country: US Land net: SWNWNWS14 T11S R25E 5

Location map: KANSAS CITY Map scale: 24000

Altitude: 758.6

Altitude method: Level or other surveying method

Altitude accuracy: 0.1

Altitude datum: National Geodetic Vertical Datum of 1929

Hydrologic: Lower Kansas. Kansas, Missouri. Area = 1640 sq.mi.

Topographic: Flood plain

Site type: Ground-water other than Spring Date construction: Not Reported

Date inventoried: Not Reported Mean greenwich time offset: CST

Local standard time flag: Y

Type of ground water site: Test hole, not completed as a well

Aquifer Type: Not Reported

Aquifer: Not Reported

Well depth: Not Reported Hole depth: 87.7

Source of depth data: Not Reported

Project number: 452908100

Not Reported Real time data flag: Not Reported Daily flow data begin date: Daily flow data end date: Not Reported Daily flow data count: Not Reported Peak flow data begin date: Not Reported Peak flow data end date: Not Reported Peak flow data count: Not Reported Water quality data begin date: Not Reported Water quality data end date: Not Reported Water quality data count: Not Reported Ground water data begin date: Not Reported Ground water data end date: Not Reported

Ground water data count: Not Reported

Ground-water levels, Number of Measurements: 0

Map ID Direction Distance

Elevation Database EDR ID Number

O43
WSW FED USGS USGS2626906

1/2 - 1 Mile Lower

Agency cd: USGS Site no: 390500094363501

Site name: T11S R25E 23BCB

Latitude: EDR Site id: USGS2626906 390500 Longitude: 0943635 Dec lat: 39.08333795 Dec Ion: -94.60995658 Coor meth: Μ Coor accr: S Latlong datum: NAD27

Dec latlong datum: NAD83 District: 29
State: 20 County: 209

Country: US Land net: NWSWNWS23 T11S R25E 5

Location map: KANSAS CITY Map scale: 24000

Altitude: 758.9

Altitude method: Level or other surveying method

Altitude accuracy: 0.1

Altitude datum: National Geodetic Vertical Datum of 1929

Hydrologic: Lower Kansas, Missouri. Area = 1640 sq.mi.

Topographic: Flood plain

Site type: Ground-water other than Spring Date construction: Not Reported

Date inventoried: Not Reported Mean greenwich time offset: CST

Local standard time flag: Y

Type of ground water site: Test hole, not completed as a well

Aquifer Type: Not Reported Aquifer: Not Reported

Well depth: Not Reported Hole depth: 105.5

Source of depth data: Not Reported Project number: 452908100

Daily flow data begin date: Not Reported Real time data flag: Not Reported Daily flow data end date: Not Reported Daily flow data count: Not Reported Peak flow data begin date: Not Reported Peak flow data end date: Not Reported Peak flow data count: Not Reported Water quality data begin date: Not Reported Water quality data count: Water quality data end date:Not Reported Not Reported Ground water data begin date: Not Reported Ground water data end date: Not Reported

Ground water data count: Not Reported

Ground-water levels, Number of Measurements: 0

P44
WSW FED USGS USGS2626950

1/2 - 1 Mile Lower

Agency cd: USGS Site no: 390509094364101

Site name: T11S R25E 23BBC2

 Latitude:
 390509
 EDR Site id:
 USGS2626950

 Longitude:
 0943641
 Dec lat:
 39.08583791

 Dec lon:
 -94.61162329
 Coor meth:
 M

 Coor accr:
 S
 Latlong datum:
 NAD27

 Dec latlong datum:
 NAD83
 District:
 29

 State:
 20
 County:
 209

Country: US Land net: SWNWNWS23 T11S R25E 5

Location map: KANSAS CITY Map scale: 24000

Altitude: 753.4

Altitude method: Level or other surveying method

Altitude accuracy: 0.1

Altitude datum: National Geodetic Vertical Datum of 1929

Hydrologic: Lower Kansas, Missouri. Area = 1640 sq.mi.

Topographic: Flood plain

Site type: Ground-water other than Spring Date construction: Not Reported

Date inventoried: Not Reported Mean greenwich time offset: CST

Local standard time flag: Y

Type of ground water site: Single well, other than collector or Ranney type

Aquifer Type: Not Reported Aquifer: Not Reported

Well depth: 85.4 Hole depth: 85.4

Source of depth data: Not Reported Project number: 452908100

Real time data flag: Not Reported Daily flow data begin date: Not Reported Daily flow data end date: Not Reported Daily flow data count: Not Reported Not Reported Peak flow data begin date: Not Reported Peak flow data end date: Peak flow data count: Not Reported Water quality data begin date: Not Reported Water quality data end date: Not Reported Water quality data count: Not Reported Ground water data end date: Not Reported Ground water data begin date: Not Reported

Ground water data count: Not Reported

Ground-water levels, Number of Measurements: 0

45 WNW FED USGS USGS2626891 1/2 - 1 Mile

Lower

Agency cd: USGS Site no: 390553094363701

Site name: T11S R25E 14BCB4

EDR Site id: USGS2626891 Latitude: 390553 0943637 Longitude: Dec lat: 39.09805995 Dec Ion: -94.61051213 Coor meth: Μ Coor accr: S Latlong datum: NAD27 Dec latlong datum: NAD83 District: 29

 State:
 20
 County:
 209

 Country:
 US
 Land net:
 NWSWNWS14 T11S R25E 5

Location map: KANSAS CITY Map scale: 24000

Altitude: 751.0

Altitude method: Level or other surveying method

Altitude accuracy: 0.1

Altitude datum: National Geodetic Vertical Datum of 1929

Hydrologic: Lower Kansas, Missouri. Area = 1640 sq.mi.

Topographic: Flood plain

Site type: Ground-water other than Spring Date construction: Not Reported

Date inventoried: Not Reported Mean greenwich time offset: CST

Local standard time flag: Y

Type of ground water site: Single well, other than collector or Ranney type

Aquifer Type: Not Reported

Aquifer: Not Reported

Well depth: 80 Hole depth: 80

Source of depth data: Not Reported

Project number: 452908100

Real time data flag: Not Reported Daily flow data begin date: Not Reported Daily flow data end date: Not Reported Daily flow data count: Not Reported Peak flow data begin date: Not Reported Peak flow data end date: Not Reported

Peak flow data count: Not Reported Water quality data end date:Not Reported Ground water data begin date: Not Reported Ground water data count: Not Reported

Ground-water levels, Number of Measurements: 0

Water quality data begin date: Not Reported Water quality data count: Not Reported Ground water data end date: Not Reported

#### AREA RADON INFORMATION

State Database: MO Radon

Radon Test Results

| County  | Average | Max Pci/L   | Min Pci/L | Num Samples |
|---------|---------|-------------|-----------|-------------|
|         |         | <del></del> |           |             |
| JACKSON | 3.9     | 29.9        | <0.5      | 273         |

Federal EPA Radon Zone for JACKSON County: 1

Note: Zone 1 indoor average level > 4 pCi/L.

: Zone 2 indoor average level >= 2 pCi/L and <= 4 pCi/L.

: Zone 3 indoor average level < 2 pCi/L.

Federal Area Radon Information for Zip Code: 64108

Number of sites tested: 2

Area Average Activity % <4 pCi/L % 4-20 pCi/L % >20 pCi/L 2.250 pCi/L Living Area - 1st Floor 100% 0% 0% Living Area - 2nd Floor Not Reported Not Reported Not Reported Not Reported Not Reported Basement Not Reported Not Reported Not Reported

## PHYSICAL SETTING SOURCE RECORDS SEARCHED

#### **TOPOGRAPHIC INFORMATION**

USGS 7.5' Digital Elevation Model (DEM)

Source: United States Geologic Survey

EDR acquired the USGS 7.5' Digital Elevation Model in 2002 and updated it in 2006. The 7.5 minute DEM corresponds to the USGS 1:24,000- and 1:25,000-scale topographic quadrangle maps. The DEM provides elevation data with consistent elevation units and projection.

#### HYDROLOGIC INFORMATION

Flood Zone Data: This data, available in select counties across the country, was obtained by EDR in 1999 from the Federal Emergency Management Agency (FEMA). Data depicts 100-year and 500-year flood zones as defined by FEMA.

NWI: National Wetlands Inventory. This data, available in select counties across the country, was obtained by EDR in 2002 and 2005 from the U.S. Fish and Wildlife Service.

#### HYDROGEOLOGIC INFORMATION

AQUIFLOW<sup>R</sup> Information System

Source: EDR proprietary database of groundwater flow information

EDR has developed the AQUIFLOW Information System (AIS) to provide data on the general direction of groundwater flow at specific points. EDR has reviewed reports submitted to regulatory authorities at select sites and has extracted the date of the report, hydrogeologically determined groundwater flow direction and depth to water table information.

#### **GEOLOGIC INFORMATION**

Geologic Age and Rock Stratigraphic Unit

Source: P.G. Schruben, R.E. Arndt and W.J. Bawiec, Geology of the Conterminous U.S. at 1:2,500,000 Scale - A digital representation of the 1974 P.B. King and H.M. Beikman Map, USGS Digital Data Series DDS - 11 (1994).

STATSGO: State Soil Geographic Database

Source: Department of Agriculture, Natural Resources Conservation Services

The U.S. Department of Agriculture's (USDA) Natural Resources Conservation Service (NRCS) leads the national Conservation Soil Survey (NCSS) and is responsible for collecting, storing, maintaining and distributing soil survey information for privately owned lands in the United States. A soil map in a soil survey is a representation of soil patterns in a landscape. Soil maps for STATSGO are compiled by generalizing more detailed (SSURGO) soil survey maps.

SSURGO: Soil Survey Geographic Database

Source: Department of Agriculture, Natural Resources Conservation Services (NRCS)

Telephone: 800-672-5559

SSURGO is the most detailed level of mapping done by the Natural Resources Conservation Services, mapping scales generally range from 1:12,000 to 1:63,360. Field mapping methods using national standards are used to construct the soil maps in the Soil Survey Geographic (SSURGO) database. SSURGO digitizing duplicates the original soil survey maps. This level of mapping is designed for use by landowners, townships and county natural resource planning and management.

#### LOCAL / REGIONAL WATER AGENCY RECORDS

FEDERAL WATER WELLS

PWS: Public Water Systems

Source: EPA/Office of Drinking Water

Telephone: 202-564-3750

Public Water System data from the Federal Reporting Data System. A PWS is any water system which provides water to at least 25 people for at least 60 days annually. PWSs provide water from wells, rivers and other sources.

## PHYSICAL SETTING SOURCE RECORDS SEARCHED

PWS ENF: Public Water Systems Violation and Enforcement Data

Source: EPA/Office of Drinking Water

Telephone: 202-564-3750

Violation and Enforcement data for Public Water Systems from the Safe Drinking Water Information System (SDWIS) after

August 1995. Prior to August 1995, the data came from the Federal Reporting Data System (FRDS).

USGS Water Wells: USGS National Water Inventory System (NWIS)

This database contains descriptive information on sites where the USGS collects or has collected data on surface water and/or groundwater. The groundwater data includes information on wells, springs, and other sources of groundwater.

#### STATE RECORDS

Missouri Public Drinking Water Wells

Source: Department of Natural Resources

Telephone: 573-526-5448

#### OTHER STATE DATABASE INFORMATION

#### **RADON**

Area Radon Information

Source: USGS

Telephone: 703-356-4020

The National Radon Database has been developed by the U.S. Environmental Protection Agency

(USEPA) and is a compilation of the EPA/State Residential Radon Survey and the National Residential Radon Survey. The study covers the years 1986 - 1992. Where necessary data has been supplemented by information collected at

private sources such as universities and research institutions.

**EPA Radon Zones** 

Source: EPA

Telephone: 703-356-4020

Sections 307 & 309 of IRAA directed EPA to list and identify areas of U.S. with the potential for elevated indoor

radon levels.

#### OTHER

Airport Landing Facilities: Private and public use landing facilities

Source: Federal Aviation Administration, 800-457-6656

Epicenters: World earthquake epicenters, Richter 5 or greater

Source: Department of Commerce, National Oceanic and Atmospheric Administration

#### STREET AND ADDRESS INFORMATION

© 2009 Tele Atlas North America, Inc. All rights reserved. This material is proprietary and the subject of copyright protection and other intellectual property rights owned by or licensed to Tele Atlas North America, Inc. The use of this material is subject to the terms of a license agreement. You will be held liable for any unauthorized copying or disclosure of this material.